

August 6, 2019

Project Plan for the Creation of Tax Incremental District No. 17 (Lincoln West Corridor)



Organizational Joint Review Board Meeting Held:	June 28, 2019
Public Hearing Held:	July 9, 2019
Approval by Community Development Authority:	July 9, 2019
Adoption by Common Council:	August 6, 2019
Approval by the Joint Review Board:	August 13, 2019



Tax Incremental District No. 17 Project Plan City of West Allis Officials

Common Council

Dan Devine	Mayor
Michael Czaplewski	Council Member
Vincent Vitale	Council Member
Martin Weigel	Council Member
Gary Barczak	Council Member
Michael May	Council Member
Thomas Lajsic	Council Member
Daniel Roadt	Council Member
Rosalie Reinke	Council Member
Kevin Haass	Council Member
Tracy Stefanski	Council Member

City Staff

Rebecca N. Grill	City Administrator
John F. Stibal	Director of Community Development
Kail Decker	City Attorney
Peggy Steeno	Director of Finance/Comptroller/Treasurer
Steven A. Braatz, Jr.	City Clerk
Patrick Schloss	Community Development Manager

Community Development Authority

John F. Stibal, Executive Director	Wayne B. Clark
Gerald C. Matter, Chair	Karin M. Gale
Ald. Michael Czaplewski	Pete Hansen
Ald. Kevin Haass	Jason Metz

Joint Review Board

Dan Devine, Mayor Aaron Hertzberg, Economic Development Director Richard Busalacchi, V.P. – West Allis Campus Marty Lexmond, Superintendent Wayne B. Clark City Representative Milwaukee County Milwaukee Area Technical College District West Allis – West Milwaukee School District Public Member

Table of Contents

EXECUTIVE SUMMARY	4
TYPE AND GENERAL DESCRIPTION OF DISTRICT	6
PRELIMINARY MAPS OF PROPOSED DISTRICT BOUNDARY	7
MAPS SHOWING EXISTING USES AND CONDITIONS	9
PRELIMINARY PARCEL LIST AND ANALYSIS	11
EQUALIZED VALUE TEST	13
STATEMENT OF KIND, NUMBER AND LOCATION OF PROPOSED PUBLIC WORKS AND OTHER PROJECTS	
MAP SHOWING PROPOSED IMPROVEMENTS AND USES	19
DETAILED LIST OF PROJECT COSTS	20
ECONOMIC FEASIBILITY STUDY, FINANCING METHODS, AND THE TIME WHEN COSTS OR MONETARY OBLIGATIONS RELATED ARE TO BE INCURRED	21
ANNEXED PROPERTY	26
ESTIMATE OF PROPERTY TO BE DEVOTED TO RETAIL BUSINESS	26
PROPOSED ZONING ORDINANCE CHANGES	26
PROPOSED CHANGES IN MASTER PLAN, MAP, BUILDING CODES AND CITY OF WEST ALLIS ORDINANCES	26
RELOCATION	26
ORDERLY DEVELOPMENT OF THE CITY OF WEST ALLIS	27
LIST OF ESTIMATED NON-PROJECT COSTS	27
OPINION OF ATTORNEY FOR THE CITY OF WEST ALLIS ADVISING WHETHER THE PLAN IS COMPLETE AND COMPLIES WITH WISCONSIN STATUTES 66.1105	28
CALCULATION OF THE SHARE OF PROJECTED TAX INCREMENTS ESTIMATED TO BE PAID BY THE OWNERS OF PROPERTY IN THE OVERLYING TAXING JURISDICTIONS	

SECTION 1: Executive Summary

Description of District

Tax Incremental District ("TID") No. 17 ("District") is a proposed District in need of rehabilitation or conservation comprising approximately 21 acres and including certain parcels in an area bounded generally by West Lincoln Avenue, South 107th Street, West Hayes Avenue and the I-894 Freeway. The District will be created to pay the costs of incentives needed to facilitate development of a 107-room hotel, future medical office or office space and other potential redevelopment activities ("Project"). The first phase of redevelopment, the hotel is to be developed by Catalyst Partners and JNK Development ("Developer").

Estimated Total Project Cost Expenditures

The City anticipates making total expenditures of approximately \$2.8 million ("Project Costs") to undertake the projects listed in this Project Plan ("Plan"). Project Costs include an estimated \$2.45 million in incentive payments including \$1.45 million for the hotel development, \$750,000 for other incentives related to future redevelopment projects, and \$250,000 for residential rehabilitation assistance. The Plan also includes \$250,000 for potential public infrastructure rehabilitation and \$100,000 for District administrative expense to include cost to create the District.

Incremental Valuation

The City projects that new land and improvements value of approximately \$17 million will result from the Project. Creation of this additional value will be made possible by the Project Costs made within the District. Assumptions as to the development timing and associated values is included in Section 10 of this Plan.

Expected Termination of District

Based on the Economic Feasibility Study located within this Plan, the City anticipates that the District will generate enough tax increment to pay all Project Costs within nine years, reflecting eight years of actual tax increment collection given the interval between the time improvements are constructed and the time when taxes are first received. The District would be permitted to remain open for up to twenty-seven years if necessary.

Summary of Findings

As required by Wis. Stat. § 66.1005, and as documented in this Plan and the exhibits contained and referenced herein, the following findings are made:

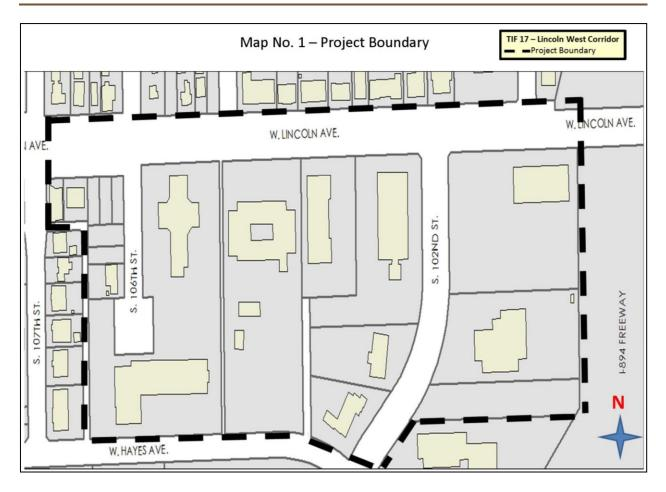
- 1. That "but for" the creation of this District, the development projected to occur as detailed in this Plan: 1) would not occur; or 2) would not occur in the manner, at the values, or within the timeframe desired by the City. In reaching this determination, the City has considered:
 - a) With respect to the proposed hotel project, the results of analysis prepared by independent consultants engaged by the City to review the project's sources and uses, cash flow and request for TIF assistance. The analysis indicated that the developer's assumptions as to construction costs, operating revenues and operating costs were reasonable, and that without TIF assistance the project would not generate a sufficient return on investment to attract the necessary investment capital.

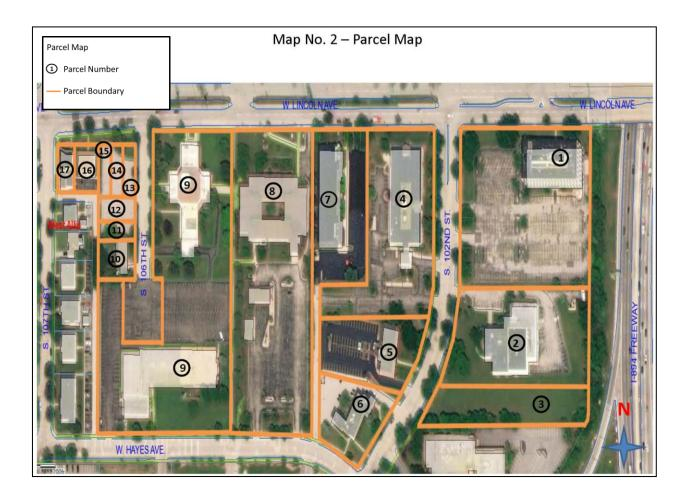
- b) Regarding other sites within the District, the church site and bank site have been for sale and have sat idle for an extended period of time and may require incentives to foster redevelopment that would meet the City's objectives for the District and area. For these sites, and any other sites within the District, the City will evaluate any TIF assistance requests received to confirm the necessity for incentives.
- 2. The economic benefits of the District, as measured by increased employment, business and personal income, and property value, are sufficient to compensate for the cost of the improvements. In making this determination, the City has considered that in addition to the creation of incremental value, the hotel development will result in short-term construction and long-term hospitality industry employment opportunities, room tax collections, availability of additional lodging and general improvement of the District area likely to enhance values of nearby property. Other potential redevelopment within the District is expected to provide similar employment opportunities, availability of commercial or office space and the opportunity for medical office or other uses to locate in the area which will benefit City and area residents.
- 3. The benefits of the proposal outweigh the anticipated tax increments to be paid by the owners of property in the overlying taxing jurisdictions. As required by Wis. Stat. § 66.1105(4)(i)4., a calculation of the share of projected tax increments estimated to be paid by the owners of property in the overlying taxing jurisdictions has been prepared and can be found in Appendix A of this plan. However, because the Project would not occur without the use of tax incremental financing, these tax increments would not be paid but for creation of the District. Accordingly, the City finds that the benefits expected to be realized as set forth in this Plan outweigh the value of the tax increments to be invested in the Project.
- 4. Not less than 50% by area of the real property within the District is in need of rehabilitation or conservation work as defined by Wis. Stat. § 66.1337(2m)(a).
- 5. Based on the foregoing finding, the District is designated as rehabilitation and conservation district.
- 6. The Project Costs relate directly to the rehabilitation and conservation of property and improvements in the District, consistent with the purpose for which the District is created.
- 7. Improvements to be made in the District are likely to significantly enhance the value of substantially all of the other real property in the District.
- 8. The equalized value of taxable property in the District, plus the incremental value of all existing tax incremental districts within the City does not exceed 12% of the total equalized value of taxable property within the City.
- 9. The City estimates that less than 35% of the territory within the District will be devoted to retail business at the end of the District's maximum expenditure period, pursuant to Wisconsin Statutes Section 66.1105(5)(b).
- 10. That there are no parcels to be included within the District that were annexed by the City within the three-year period preceding adoption of this Resolution.
- 11. The Plan for the District is feasible and is in conformity with the Master Plan of the City.

SECTION 2: Type and General Description of District

The District is proposed to be created as a district in need of rehabilitation or conservation comprising approximately 21 acres and including certain parcels in an area bounded generally by West Lincoln Avenue, South 107th Street, West Hayes Avenue and the I-894 Freeway. The District will be created to pay the costs of incentives needed to facilitate development of a 107-room hotel, future medical office or office space and other potential redevelopment activities.

SECTION 3: Preliminary Maps of Proposed District Boundary





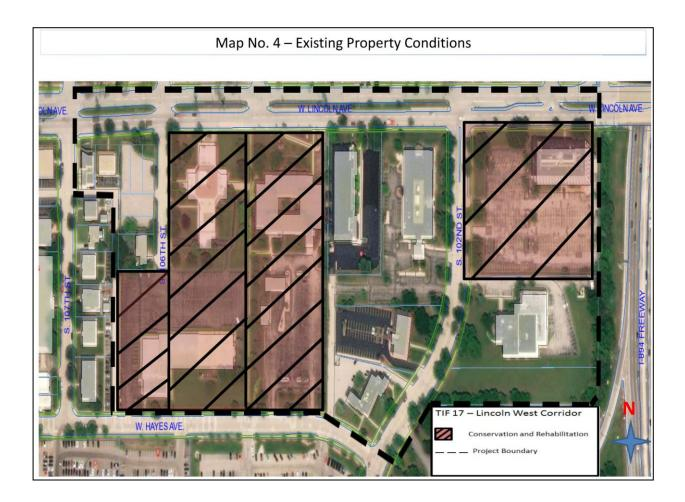
Parce	el Map
1	10201 W. Lincoln Ave.
2	2346-2356 S. 102 nd St.
3	2300 Block S. 102 nd St.
4	2323 S. 102 nd St.
5	2363 S. 102 nd St.
6	2387 S. 102 nd St.
1	10401 W. Lincoln Ave.
8	10427 W. Lincoln Ave.
9	2322-2360 S. 106th St10515 W. Lincoln Ave

Parcel Map

- (10) 2331 S. 106th St.
- (1) 2300 Block S. 106th St.
- (12) 2300 Block S. 106th St.
- (13) 10601 W. Lincoln Ave.
- 14 10600 Block W. Lincoln Ave.
- 15 10600 Block W. National Ave.
- 16 10621 W. Lincoln Ave.
- 17) 2304 S. 107th St.-10631 W. Lincoln Ave.

SECTION 4: Maps Showing Existing Uses and Conditions





SECTION 5: Preliminary Parcel List and Analysis

The table located on the following page identifies the parcels to be included in the District. The City funds that 12.12 acres, or 55% of the total area of the real property within the District is in need of rehabilitation or conservation as defined in Wis. Stat. § 66.1337(2m)(a). Specifically, the District consists of certain property where demolition, removal or rehabilitation of buildings and improvements on the property are necessary to eliminate unhealthful, unsanitary or unsafe conditions, to lessen density, to reduce traffic hazards, to eliminate obsolete or other uses detrimental to the public welfare, and to otherwise remove or prevent the spread of blight or deterioration.

City of West Allis

		strict # 17 (Lincoln West Corri													
Base P	roperty Inform	nation ¹													
	Property Information			Assessment Information			Equalized Value				District Classification				
Мар									Equalized Value						Rehab/
Ref #	Parcel Number	Street Address	Owner	Acreage	Land	Imp	PP	Total	Ratio ²	Land	Imp	PP	Total	Blighted	Conservation
1	485-9996-007	10201 W. Lincoln Avenue	CJN Investment Fam Ltd. Parnership	3.189	1,466,500	0		1,466,500	97.20%	1,508,745	0	0	1,508,745		3.189
2	485-9996-009	2346 - 2356 S. 102 St.	Schlafbrunnen Properties LLC	2.135	770,300	1,084,400		1,854,700	97.20%	792,490	1,115,638	0	1,908,128		
3	485-9996-014	2300 Block S. 102 St.	Schlafbrunnen Properties LLC	1.003	371,800	371,800		743,600	97.20%	382,510	382,510	0	765,021		
4	485-9995-013	2323 S. 102 St.	David R. Whitmore Trust	2.197	1,042,300	2,402,700		3,445,000	97.20%	1,072,325	2,471,914	0	3,544,239		
5	485-9995-014	2363 S. 102 St.	Midwest Property Management LLC	1.003	372,200	554,900		927,100	97.20%	382,922	570,885	0	953,807		
6	485-9995-011	2387 S. 102 St.	Hayes Medical Building LLC	0.717	342,500	401,800		744,300	97.20%	352,366	413,374	0	765,741		
7	485-9995-010	10401 W. Lincoln Ave.	Lincoln Center Associates, LLC	1.323	509,900	2,113,900		2,623,800	97.20%	524,588	2,174,794	0	2,699,383		2 727
8	485-9995-004	10427 W. Lincoln Ave.	Layton State Bank	3.737	1,328,000	266,800		1,594,800	97.20%	1,366,255	274,486	0	1,640,741		3.737
9	485-0036-002	2322-60 S. 106 St10515 W. Lincoln Ave.	Mary Queen of Heaven Church	4.641	0	0		0	97.20%	0	0	0	0		4.641
10 11	485-0035-000 485-0034-000	2331 S. 106th St. 2300 Block S. 106th St.	Gary & Deborah Pluckhahn Mary Queen of Heaven Church	0.220	28,100 0	117,900		146,000	97.20% 97.20%	28,909 0	121,296 0	0	150,206		
12	485-0033-000	2300 Block S. 106th St.	Mary Queen of Heaven Church	0.110	0	0		0	97.20%	0	0	0	0		
13	485-0032-000	10601 W. Lincoln Ave.	Mary Queen of Heaven Church	0.137	0	0		0	97.20%	0	0	0	0		
14	485-0031-000	10600 Block W. Lincoln Ave.	Mary Queen of Heaven Church	0.101	0	0		0	97.20%	0	0	0	0		
15	485-0030-000	10600 Block W. National Ave.	Mary Queen of Heaven Church	0.101	0	0		0	97.20%	0	0	0	0		
16		10621 W. Lincoln Ave.	Robert & Carol Doll	0.183	46,200	355,300		401,500	97.20%	47,531	365,535	0	413,066		
17	485-0027-000	2304 S. 107th St 10631 W. Lincoln Ave.	Carlyle G Paulsen	0.129	49,400	225,100		274,500	97.20%	50,823	231,584	0	282,407		
						-				-	-				
			Total Acrea	age 21.026	6,327,200	7,894,600	C	14,221,800		6,509,465	8,122,016	0		(0.00%	

NOTES:

¹Parcel numbers, addresses, owners, acreages and assessed valuations taken from City prepared spreadsheet "TID 17 Property List with values". Values listed are as of January 1, 2019. ²Ratio shown is for 2018 valuations per Wis. DOR Final Major Class Comparison report dated 2-15-2019.

SECTION 6: Equalized Value Test

The following calculations demonstrate that the City expects to be in compliance with Wis. Stat. § 66.1105(4)(gm)4.c., which requires that the equalized value of the taxable property in the proposed District, plus the value increment of all existing tax incremental districts, does not exceed 12% of the total equalized value of taxable property within the City.

City of West Allis									
Tax Increment District # 17 (Lincoln West Corridor)									
Valuation Test Compliance Calculation									
District Creation Date	8/6/2019								
	Valuation Data Currently Available 2018	Percent Change	Valuation Data Est. Creation Date						
Total EV (TID In)	3,820,597,600		3,820,597,600						
12% Test	458,471,712		458,471,712						
Increment of Existing TIDs	100,006,700		100,006,700						
Projected Base of New or Amended District	14,631,481	3.00%	15,070,426						
Total Value Subject to 12% Test	114,638,181		115,077,126						
Compliance	PASS		PASS						

SECTION 7: Statement of Kind, Number and Location of Proposed Public Works and Other Projects

Project Costs are any expenditure made, estimated to be made, or monetary obligations incurred or estimated to be incurred as outlined in this Plan. Project Costs will be diminished by any income, special assessments or other revenues, including user fees or charges, other than tax increments, received or reasonably expected to be received in connection with the implementation of the Plan. If Project Costs incurred benefit territory outside the District, a proportionate share of the cost is not a Project Cost. Costs identified in this Plan are preliminary estimates made prior to design considerations and are subject to change after planning, design and construction is completed.

With all Project Costs, the costs of engineering, design, survey, inspection, materials, construction, restoring property to its original condition, apparatus necessary for public works, legal and other consultant fees, testing, environmental studies, permits, updating City ordinances and plans, judgments or claims for damages and other expenses are included as Project Costs.

The following is a list of public works and other tax incremental financing eligible Project Costs that the City expects to make, or may need to make, in conjunction with the implementation of the District's Plan. The map found in Section 8 of this Plan along with the Detailed List of Project Costs found in Section 9 provide additional information as to the kind, number and location of potential Project Costs.

Property, Right-of-Way and Easement Acquisition

Property Acquisition for Development

To promote and facilitate development the City may acquire property within the District. The cost of property acquired, and any costs associated with the transaction, are eligible Project Costs. Following acquisition, other Project Costs within the categories detailed in this Section may be incurred to make the property suitable for development. Any revenue received by the City from the sale of property acquired pursuant to the execution of this Plan will be used to reduce the total project costs of the District. If total Project Costs incurred by the City to acquire property and make it suitable for development exceed the revenues or other consideration received from the sale or lease of that property, the net amount shall be considered "real property assembly costs" as defined in Wis. Stat. § 66.1105(2)(f)1.c., and subject to recovery as an eligible Project Cost.

Acquisition of Rights-of-Way

The City may need to acquire property to allow for installation of streets, driveways, sidewalks, utilities, stormwater management practices and other public infrastructure. Costs incurred by the City to identify, negotiate and acquire rights-of-way are eligible Project Costs.

Acquisition of Easements

The City may need to acquire temporary or permanent easements to allow for installation and maintenance of streets, driveways, sidewalks, utilities, stormwater management practices and other public infrastructure. Costs incurred by the City to identify, negotiate and acquire easement rights are eligible Project Costs.

Relocation Costs

If relocation expenses are incurred in conjunction with the acquisition of property, those expenses are eligible Project Costs. These costs may include but are not limited to: preparation of a relocation plan; allocations of staff time; legal fees; publication of notices; obtaining appraisals; and payment of relocation benefits as required by Wis. Stat. Chapter 32 and Wis. Admin. Code ADM 92.

Site Preparation Activities

Environmental Audits and Remediation

If it becomes necessary to evaluate any land or improvement within the District, any cost incurred by the City related to environmental audits, testing, and remediation are eligible Project Costs.

Demolition

To make sites suitable for development, the City may incur costs related to demolition and removal of structures or other land improvements, to include abandonment of wells or other existing utility services.

Site Grading

Land within the District may require grading to make it suitable for development, to provide access, and to control stormwater runoff. The City may need to remove and dispose of excess material or bring in fill material to provide for proper site elevations. Expenses incurred by the City for site grading are eligible Project Costs.

Utilities

Sanitary Sewer System Improvements

To allow development to occur, the City may need to construct, alter, rebuild or expand sanitary sewer infrastructure within the District. Eligible Project Costs include, but are not limited to, construction, alteration, rebuilding or expansion of: collection mains; manholes and cleanouts; service laterals; force mains; interceptor sewers; pumping stations; lift stations; wastewater treatment facilities; and all related appurtenances. To the extent sanitary sewer projects undertaken within the District provide direct benefit to land outside of the District, the City will make an allocation of costs based on such benefit. Those costs corresponding to the benefit allocated to land within the District, and necessitated by the implementation of the Project Plan, are eligible Project Costs. Implementation of the Project Plan may also require that the City construct, alter, rebuild or expand sanitary sewer infrastructure located outside of the District. That portion of the costs of sanitary sewer system projects undertaken outside the District which are necessitated by the implementation of the Project Costs. The improvements to the wastewater treatment facilities, although not within the ¹/₂ mile radius, is an eligible project cost under Wis. Stat. § 66.1105(2)(f)1 k.

Water System Improvements

To allow development to occur, the City may need to construct, alter, rebuild or expand water system infrastructure within the District. Eligible Project Costs include, but are not limited to, construction, alteration, rebuilding or expansion of: distribution mains; manholes and valves; hydrants; service laterals; pumping stations; wells; water treatment facilities; storage tanks and reservoirs; and all related appurtenances. To the extent water system projects undertaken within the District provide direct benefit to land outside of the District, the City will make an allocation of costs based on such benefit. Those costs corresponding to the benefit allocated to land within the District, and necessitated by the implementation of the Project Plan, are eligible Project Costs. Implementation of the Project Plan may also require that the City construct, alter, rebuild or expand water system infrastructure located outside of the District. That portion of the costs of water system projects undertaken outside the District which are necessitated by the implementation of the Project Plan are eligible Project Plan are eligible Project Costs.

Stormwater Management System Improvements

Development within the District will cause stormwater runoff. To manage this stormwater runoff, the City may need to construct, alter, rebuild or expand stormwater management infrastructure within the District. Eligible Project Costs include, but are not limited to, construction, alteration, rebuilding or expansion of: stormwater collection mains; inlets, manholes and valves; service laterals; ditches; culvert pipes; box culverts; bridges; stabilization of stream and river banks; and infiltration, filtration and detention Best Management Practices (BMP's). To the extent stormwater management system projects undertaken within the District provide direct benefit to land outside of the District, the City will make an allocation of costs based on such benefit. Those costs corresponding to the benefit allocated to land within the District, and necessitated by the implementation of the Project Plan, are eligible Project Costs. Implementation of the Project Plan may also require that the City construct, alter, rebuild or expand stormwater management system projects undertaken outside of the District. That portion of the costs of stormwater management system project Plan are eligible Project Costs.

Electric Service

To create sites suitable for development, the City may incur costs to provide, relocate or upgrade electric services. Relocation may require abandonment and removal of existing poles or towers, installation of new poles or towers, or burying of overhead electric lines. Costs incurred by the City to undertake this work are eligible Project Costs.

Gas Service

To create sites suitable for development, the City may incur costs to provide, relocate or upgrade gas mains and services. Costs incurred by the City to undertake this work are eligible Project Costs.

Communications Infrastructure

To create sites suitable for development, the City may incur costs to provide, relocate or upgrade infrastructure required for voice and data communications, including, but not limited to: telephone lines, cable lines and fiber optic cable. Costs incurred by the City to undertake this work are eligible Project Costs.

Streets and Streetscape

Street Improvements

To allow development to occur, the City may need to construct or reconstruct streets, highways, alleys, access drives and parking areas. Eligible Project Costs include, but are not limited to: excavation; removal or placement of fill; construction of road base; asphalt or concrete paving or repaving; installation of curb and gutter; installation of sidewalks and bicycle lanes; installation of culverts, box culverts and bridges; rail crossings and signals; utility relocation, to include burying overhead utility lines; street lighting; installation of traffic control signage and traffic signals; pavement marking; right-of-way restoration; installation of retaining walls; and installation of fences, berms, and landscaping.

Streetscaping and Landscaping

To attract development and/or redevelopment consistent with the objectives of this Plan, the City may install amenities to enhance development sites, rights-of-way and other public spaces. These amenities include but are not limited to: landscaping; lighting of streets, sidewalks, parking areas and public areas; installation of planters, benches, clocks, tree rings, trash receptacles and similar items; and installation of brick or other decorative walks, terraces and street crossings. These and any other similar amenities installed by the City are eligible Project Costs.

Community Development

Cash Grants (Development Incentives)

The City may enter into agreements with property owners, lessees, or developers of land located within the District for sharing costs to encourage the desired kind of improvements and assure tax base is generated sufficient to recover Project Costs. No cash grants will be provided until the City executes a developer agreement with the recipient of the cash grant. Any payments of cash grants made by the City are eligible Project Costs.

<u>Revolving Loan/Grant Program</u> (Development Incentives)

To encourage private development consistent with the objectives of this Plan, the City, through its CDA may provide loans or grants to eligible property owners in the District. Eligible improvements will be those that are likely to improve the value of the property, enhance the visual appearance of the property and surrounding area, correct safety deficiencies, or as otherwise specified by the CDA in the program manual. Any funds returned to the CDA from the repayment of loans made are not considered revenues to the District and will not be used to offset District Project Costs. Instead, these funds may be placed into a revolving fund and will continue to be used for the program purposes stated above. Any funds provided to the CDA for purposes of implementing this program are considered eligible Project Costs.

Contribution to Community Development Authority (CDA).

As provided for in Wis. Stat. § 66.1105(2)(f)1.h and Wis. Stat. § 66.1333(13), the City may provide funds to its CDA to be used for administration, planning operations, and capital costs, including but not limited to real property acquisition, related to the purposes for which it was established in furtherance of any redevelopment or urban renewal project. Funds provided to the CDA for this purpose are eligible Project Costs.

Miscellaneous

Projects Outside the Tax Increment District

Pursuant to Wis. Stat. § 66.1105(2)(f)1.n, the City may undertake projects within territory located within one-half mile of the boundary of the District provided that: 1) the project area is located within the City's corporate boundaries; and 2) the projects are approved by the Joint Review Board. The cost of projects completed outside the District pursuant to this section are eligible project costs and may include any project cost that would otherwise be eligible if undertaken within the District. Implementation of the Plan may require the City to make the following project cost expenditures outside the District:

- 1. Payment of development incentives to encourage redevelopment projects.
- 2. Payment of development incentives for residential property rehabilitation.
- 3. Payment of the cost of public infrastructure rehabilitation.

Professional Service and Organizational Costs

The costs of professional services rendered, and other costs incurred, in relation to the creation, administration and termination of the District, and the undertaking of the projects contained within this Plan, are eligible Project Costs. Professional services include but are not limited to: architectural; environmental; planning; engineering; legal; audit; financial; and the costs of informing the public with respect to the creation of the District and the implementation of the Plan.

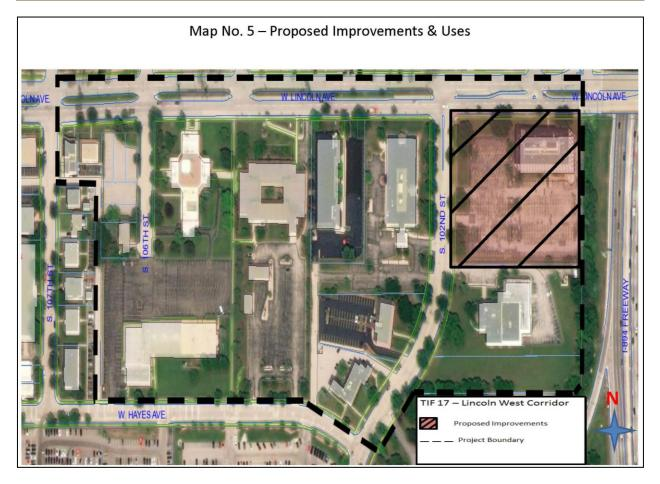
Administrative Costs

The City may charge to the District as eligible Project Costs reasonable allocations of administrative costs, including, but not limited to, employee salaries. Costs allocated will bear a direct connection to the time spent by City employees relating to the implementation of the Plan.

Financing Costs

Interest expense, debt issuance expenses, redemption premiums, and any other fees and costs incurred in conjunction with obtaining financing for projects undertaken under this Plan are eligible Project Costs.

SECTION 8: Map Showing Proposed Improvements and Uses



The proposed improvements identified on the map reflect the location of the proposed hotel development and future medical office, or other office space. Additional redevelopment activity is expected to occur within the District with locations and timing to be determined.

District Project Costs, consisting of development incentives and public infrastructure rehabilitation needs may be made throughout the District.

SECTION 9: Detailed List of Project Costs

The following list identifies the Project Costs that the City currently expects to incur in implementing the District's Plan. All projects identified, and related costs reflect the best estimates available as of the date of preparation of this Plan. All costs are preliminary estimates and may increase or decrease. Certain Project Costs listed may become unnecessary, and other Project Costs not currently identified may need to be made. (Section 7 details the general categories of eligible Project Costs). Changes in Project Cost totals or the types of Project Costs to be incurred will not require that this Plan be amended. This Plan is not meant to be a budget nor an appropriation of funds for specific Project Costs, but a framework within which to manage Project Costs.

Tax Increment District # 17 (Lincoln West Corridor) Estimated Project List									
Project ID	Project Name/Type	Phase I 2019 - 2020	Phase II 2021 +	Total					
1									
1	Development Incentives Hotel Project	1,450,000		1,450,000					
- 3	Other Future Incentives ¹	2) 100,000	750,000	750,000					
4	Residential Rehabiliation ¹		250,000	250,000					
5	Public Infrastructure ¹		250,000	250,000					
6	Administration	40,000	60,000	100,000					
7				C					
8				C					
9				C					
10				0					
Total Projects		1,490,000	1,310,000	2,800,000					

SECTION 10: Economic Feasibility Study, Financing Methods, and the Time When Costs or Monetary Obligations Related are to be Incurred

This Section includes a forecast of the valuation increases expected within the District, the associated tax increment collections, a summary of how Project Costs would be financed, and a projected cash flow demonstrating that the District is economically feasible.

Key Assumptions

The Project Costs the City plans to make are expected to create \$17 million in incremental value by January 1, 2023. Of this total, approximately two-thirds or a net of \$11 million in improvements are expected to be completed by January 1, 2021 following completion of the hotel construction. The timing and valuation of the balance of anticipated redevelopment in the District is an assumption for planning purposes only, however, additional development is not needed to fund the Project Costs related to the hotel development. The development projects, estimated valuations and timing are included in **Table 1**. Assuming the City's current equalized TID Interim tax rate of \$28.56 per thousand of equalized value, and no economic appreciation or depreciation, the Project would generate \$12,351,193 in incremental tax revenue over the 27-year term of the District as shown in **Table 2**.

		nt District # 1 Development		ŕ		
	Map ID #1	Map ID #1	Map ID #9			
Construction Year	Hotel ¹	Office/ Medical Office ²	Church Site Redevelop. ³	Annual Total	Constru Yea	
4 2040	107 Room	15,000 S.F.		2 7 4 7 04 4	2010	
1 2019 2 2020	2,747,814			2,747,814	2019	1
2 2020 3 2021	8,243,441			8,243,441 0	2020 2021	2 3
4 2022		3,500,000	2,500,000	6,000,000	2021	3 4
5 2023		3,300,000	2,300,000	0,000,000	2022	5
6 2024				0	2023	6
7 2025				0	2025	7
8 2026				0	2026	8
9 2027				0	2027	9
10 2028				0	2028	10
11 2029				0	2029	11
12 2030				0	2030	12
13 2031				0	2031	13
14 2032				0	2032	14
15 2033				0	2033	15
16 2034				0	2034	16
17 2035				0	2035	17
18 2036				0	2036	18
19 2037				0	2037	19
20 2038				0	2038	20
21 2039 22 2040				0 0	2039 2040	21 22
22 2040 23 2041				0	2040	23
24 2042				0	2041	24
25 2043				0	2043	25
26 2044				0	2044	26
27 2045				0	2045	27
Totals	10,991,255	3,500,000	2,500,000	16,991,255		

planning purposes only.

³Timing and valuation are an estimate for planning purposes only.

Table 1 – Development Assumptions

City of West Allis

Tax Increment District # 17 (Lincoln West Corridor)

Tax Increment Projection Worksheet

Rehabilitation					
August 6, 2019					
Jan 1,	2019				
27					
22	8/6/2041				
27	2047				
Yes 3					
Yes					

Type of District **District Creation Date** Valuation Date Expenditure Period/Termination Revenue Periods/Final Year Extension Eligibility/Year Eligible Recipient Distric

Construction

ear	27	2047				
ars	Yes	3				
rict	Ye	S				
		Inflation	Total			
ed	Valuation Year	Increment	Increment	Revenue Year	Tax Rate	Tax Ind
814	2020	0	2,747,814	2021	\$28.56	
41	2021	0	10,991,255	2022	\$28.56	
0	2022	0	10,991,255	2023	\$28.56	
000	2023	0	16,991,255	2024	\$28.56	
0	2024	0	16,991,255	2025	\$28.56	
0	2025	0	16,991,255	2026	\$28.56	
0	2026	0	16,991,255	2027	\$28.56	
0	2027	0	16,991,255	2028	\$28.56	
0	2028	0	16,991,255	2029	\$28.56	
0	2029	0	16,991,255	2030	\$28.56	
0	2030	0	16,991,255	2031	\$28.56	
0	2031	0	16,991,255	2032	\$28.56	
0	2032	0	16,991,255	2033	\$28.56	
0	2033	0	16,991,255	2034	\$28.56	

Base Value

Appreciation Factor

Rate Adjustment Factor

Base Tax Rate¹

12,868,313

0.00% \$28.56

Max Life (Years)

	Year	Value Added	Valuation Year	Increment	Increment	Revenue Year	Tax Rate	Tax Increment
1	2019	2,747,814	2020	0	2,747,814	2021	\$28.56	78,467
2	2020	8,243,441	2021	0	10,991,255	2022	\$28.56	313,870
3	2021	0	2022	0	10,991,255	2023	\$28.56	313,870
4	2022	6,000,000	2023	0	16,991,255	2024	\$28.56	485,208
5	2023	0	2024	0	16,991,255	2025	\$28.56	485,208
6	2024	0	2025	0	16,991,255	2026	\$28.56	485,208
7	2025	0	2026	0	16,991,255	2027	\$28.56	485,208
8	2026	0	2027	0	16,991,255	2028	\$28.56	485,208
9	2027	0	2028	0	16,991,255	2029	\$28.56	485,208
10	2028	0	2029	0	16,991,255	2030	\$28.56	485,208
11	2029	0	2030	0	16,991,255	2031	\$28.56	485,208
12	2030	0	2031	0	16,991,255	2032	\$28.56	485,208
13	2031	0	2032	0	16,991,255	2033	\$28.56	485,208
14	2032	0	2033	0	16,991,255	2034	\$28.56	485,208
15	2033	0	2034	0	16,991,255	2035	\$28.56	485,208
16	2034	0	2035	0	16,991,255	2036	\$28.56	485,208
17	2035	0	2036	0	16,991,255	2037	\$28.56	485,208
18	2036	0	2037	0	16,991,255	2038	\$28.56	485,208
19	2037	0	2038	0	16,991,255	2039	\$28.56	485,208
20	2038	0	2039	0	16,991,255	2040	\$28.56	485,208
21	2039	0	2040	0	16,991,255	2041	\$28.56	485,208
22	2040	0	2041	0	16,991,255	2042	\$28.56	485,208
23	2041	0	2042	0	16,991,255	2043	\$28.56	485,208
24	2042	0	2043	0	16,991,255	2044	\$28.56	485,208
25	2043	0	2044	0	16,991,255	2045	\$28.56	485,208
26	2044	0	2045	0	16,991,255	2046	\$28.56	485,208
27	2045	0	2046	0	16,991,255	2047	\$28.56	485,208
	Totals	16,991,255		0		Future V	/alue of Increment	12,351,193

Table 2 – Tax Increment Projection Worksheet

Financing and Implementation

Expected District Project Costs consist of development incentives in an estimated amount of \$2.45 million including \$1.45 million for the hotel development, \$750,000 for other incentives related to future redevelopment projects, and \$250,000 for residential rehabilitation assistance. The Plan also includes \$250,000 for potential public infrastructure rehabilitation and \$100,000 for District administrative expense to include cost to create the District. All Project Costs will be paid from tax increment as it is received, and the City's obligation to make development incentive payments will be limited to tax increment generated by the Project and subject to annual appropriation. The City will advance funds as needed to pay District administrative expenses prior to the availability of tax increments.

Based on the valuations and costs assumed, the District is projected to accumulate enough funds by the year 2028 to pay off all Project related District liabilities and obligations. The projected early closure is based on the various assumptions noted in this Plan and will vary dependent on actual Project Costs incurred and the actual amount of tax increments collected. A projection of District cash flows is found on **Table 3**.

Year	Cash Flow Projection												
Year	DIA .	ected Kevenues	8	Municipal Rev. Obligations ¹	Obligations ¹	Expenditures	litures				balances		
		Interest			D								
locr	Tax	Earnings/	Total	Hotal Droiact	Other	Residential Bahah	Public Infractructure	Admin	Total Evnenditures	leilaa		MRO Principal	Vear
		110001		75%	75%						Cullularive	Cutstanung	1001
2019			0					30,000	30,000	(30,000)		2,200,000	2019
2020		(009)	(009)					10,000	10,000	(10,600)	(40,600)	2,200,000	2020
2021	78,467	(812)	77,655	58,851	0			10,000	68,851	8,805	(31,795)	2,141,149	2021
2022	313,870	(636)	313,234	235,402	0			10,000	245,402	67,832	36,036	1,905,747	2022
2023	313,870	721	314,591	235,402	0			10,000	245,402	69,188	105,225	1,670,345	2023
2024	485,208	2,104	487,312	235,402	128,503			10,000	373,906	113,406	218,631	1,306,439	2024
2025	485,208	4,373	489,580	235,402	128,503	50,000	250,000	10,000	673,906	(184,325)	34,306	942,533	2025
2026	485,208	686	485,894	235,402	128,503	100,000		10,000	473,906	11,988	46,294	578,627	2026
2027	485,208	926	486,134	214,138	128,503	100,000		10,000	452,641	33,492	79,786	235,986	2027
2028	485,208	1,596	486,803		128,503				128,503	358,300	438,086	107,482	2028
2029	485,208	8,762	493,969		107,482				107,482	386,487	824,573	0	2029
2030	485,208	16,491	501,699						0	501,699		0	2030
2031	485,208	26,525	511,733						0	511,733		0	2031
2032	485,208	36,760	521,968						0	521,968	2,359,973	0	2032
2033	485,208	47,199	532,407						0	532,407	2,892,380	0	2033
2034	485,208	57,848	543,055						0	543,055	3,435,436	0	2034
2035	485,208	68,709	553,916						0	553,916	3,989,352	0	2035
2036	485,208	79,787	564,995						0	564,995	4,554,347	0	2036
2037	485,208	91,087	576,295						0	576,295	5,130,642	0	2037
2038	485,208	102,613	587,821						0	587,821	5,718,462	0	2038
2039	485,208	114,369	599,577						0	599,577	6,318,039	0	2039
2040	485,208	126,361	611,569						0	611,569	6,929,608	0	2040
2041	485,208	138,592	623,800						0	623,800	7,553,408	0	2041
2042	485,208	151,068	636,276						0	636,276	8,189,683	0	2042
2043	485,208	163,794	649,001						0	649,001	8,838,685	0	2043
2044	485,208	176,774	661,981						0	661,981	9,500,666	0	2044
2045	485,208	190,013	675,221						0	675,221	10,175,887	0	2045
2046	485,208	203,518	688,725						0	688,725	10,864,613	0	2046
2047	485,208	217,292	702,500	(0)	0	0			0	702,500	11,567,113	(0)	2047
Total 12	13 361 103	7 075 970	11 277 112	1 450 000	750,000	250,000	350.000	110,000	000 010 0			Ī	Total
	00-11-001-			000/00-1-	200/00	000/001	000/007	000/011	000/070/2				2
											Projected TID Closure	Closure	
Notes:											•		

Table 3 – Cash Flow

SECTION 11: Annexed Property

A tax incremental district cannot include annexed territory unless at least three years have elapsed since the annexation, or certain other requirements are met. None of the property within the proposed District boundary was annexed during the past three years.

SECTION 12: Estimate of Property to be Devoted to Retail Business

Pursuant to Wis. Stat. § 66.1105(5)(b), the City estimates that less than 35% of the territory within the District will be devoted to retail business at the end of the District's maximum expenditure period.

SECTION 13: Proposed Zoning Ordinance Changes

The proposed Plan is in general conformance with the City's current zoning ordinances. Individual properties may require rezoning at the time of development.

SECTION 14: Proposed Changes in Master Plan, Map, Building Codes and City of West Allis Ordinances

The proposed Plan is in general conformance with the City's Comprehensive Plan identifying the area as appropriate for a combination of commercial, public and semi-public uses. Development within the District will be required to conform to State Building Codes and will be subject to the City's permitting and inspection procedures. The proposed Plan conforms to all relevant State and local ordinances, plans, and codes. No changes to the existing regulations are proposed or needed

SECTION 15: Relocation

Should implementation of this Plan require relocation of individuals or business operations, relocations will be handled in compliance with Wis. Stat. Chapter 32 and Wis. Admin. Code ADM 92.

SECTION 16: Orderly Development of the City of West Allis

Creation of the District and the implementation of the projects in its Plan will promote the orderly development of the City by rehabilitating and conserving property, providing necessary public infrastructure improvements, and providing appropriate financial incentives for private development projects. Through use of tax increment financing, the City can attract new investment that results in increased tax base. Development will occur in an orderly fashion in accordance with approved plans so that the Projects will be compatible with adjacent land uses. Development of a hotel in the District will add to the tax base and will generate positive secondary impacts in the community such as short-term construction and long-term hospitality industry employment opportunities, room tax collections, availability of additional lodging and general improvement of the District is expected to provide similar employment opportunities, availability of commercial or office space and the opportunity for medical office or other uses to locate in the area which will benefit City and area residents.

SECTION 17: List of Estimated Non-Project Costs

Non-project costs are public works projects which only partly benefit the District. Costs incurred that do not benefit the District may not be paid with tax increments. Examples of non-project costs are:

- A public improvement made within the District that also benefits property outside the District. That portion of the total Project Costs allocable to properties outside of the District would be a non-project cost.
- A public improvement made outside the District that only partially benefits property within the District. That portion of the total Project Costs allocable to properties outside of the District would be a non-project cost.
- Projects undertaken within the District as part of the implementation of this Project Plan, the costs of which are paid fully or in part by impact fees, grants, special assessments, or revenues other than tax increments.

No improvements to be made within the District will benefit property outside the District. Furthermore, there will be no improvements made outside the District that will only partially benefit the District.

SECTION 18: Opinion of Attorney for the City of West Allis Advising Whether the Plan is Complete and Complies with Wisconsin Statutes 66.1105



City Attorney's Office attorney@westalliswi.gov Office: 414,302.8450 Fax: 414,302.8444

Kail Decker City Attorney Sheryl L. Kuhary Deputy City Attorney Nicholas S. Cerwin Rebecca Hammock Principal Assistant City Attorneys

August 6, 2019

Mayor Dan Devine City of West Allis 7525 West Greenfield Avenue West Allis, WI 53214

RE: Opinion required by Wis. Stat. § 66.1105(4)(f) Tax Incremental District No. 17 (Lincoln West Corridor)

Dear Mayor Devine:

As City Attorney for the City of West Allis, I have reviewed the Project Plan dated August 6, 2019, for the creation of Tax Incremental District No. 17 (Lincoln West Corridor) and, in my opinion, have determined that it is complete and complies with Wisconsin Statute § 66.1105.

Sincerely,

KAIL DECKER City Attorney

City of West Allis • 7525 West Greenfield Avenue • West Allis, WI 53214 • www.westalliswi.gov

Exhibit A: Calculation of the Share of Projected Tax Increments Estimated to be Paid by the Owners of Property in the Overlying Taxing Jurisdictions

	DOR Form PC-202			ay by Jurisdictic 2018/19	Percentage		
	Milwaukee Coun	ty		18,246,935	17.17%		
	MMSD			6,305,977	5.94%		
	City of West Allis			41,646,347	39.20%		
	West Allis Schoo	District		35,487,283	33.40%		
	MATC			4,559,845	4.29%		
	Total			106,246,388			
	Milwaukee		City of West	West Allis			
Revenue Year	County	MMSD	Allis	School District	MATC	Total	Revenue Yea
2021	13,476	4,657	30,758	26,209	3,368	78,467	2021
2022	53,905	18,629	123,030	104,835	13,471	313,870	2022
2023	53,905	18,629	123,030	104,835	13,471	313,870	2023
2024	83,330	28,798	190,191	162,064	20,824	485,208	2024
2025	83,330	28,798	190,191	162,064	20,824	485,208	2025
2026	83,330	28,798	190,191	162,064	20,824	485,208	2026
2027	83,330	28,798	190,191	162,064	20,824	485,208	2027
2028	83,330	28,798	190,191	162,064	20,824	485,208	2028
2029	83,330	28,798	190,191	162,064	20,824	485,208	2029
2030	83,330	28,798	190,191	162,064	20,824	485,208	2030
2031	83,330	28,798	190,191	162,064	20,824	485,208	2031
2032	83,330	28,798	190,191	162,064	20,824	485,208	2032
2033	83,330	28,798	190,191	162,064	20,824	485,208	2033
2034	83,330	28,798	190,191	162,064	20,824	485,208	2034
2035	83,330	28,798	190,191	162,064	20,824	485,208	2035
2036	83,330	28,798	190,191	162,064	20,824	485,208	2036
2037	83,330	28,798	190,191	162,064	20,824	485,208	2037
2038	83,330	28,798	190,191	162,064	20,824	485,208	2038
2039	83,330	28,798	190,191	162,064	20,824	485,208	2039
2040	83,330	28,798	190,191	162,064	20,824	485,208	2040
2041	83,330	28,798	190,191	162,064	20,824	485,208	2041
2042	83,330	28,798	190,191	162,064	20,824	485,208	2042
2043	83,330	28,798	190,191	162,064	20,824	485,208	2043
2044	83,330	28,798	190,191	162,064	20,824	485,208	2044
2045	83,330	28,798	190,191	162,064	20,824	485,208	2045
2046	83,330	28,798	190,191	162,064	20,824	485,208	2046
2047	83,330	28,798	190,191	162,064	20,824	485,208	2047
Total	2,121,215	733,073	4,841,407	4,125,413	530,084	12,351,193	
	_,,		.,=-1,-1,07	.,0,110			•