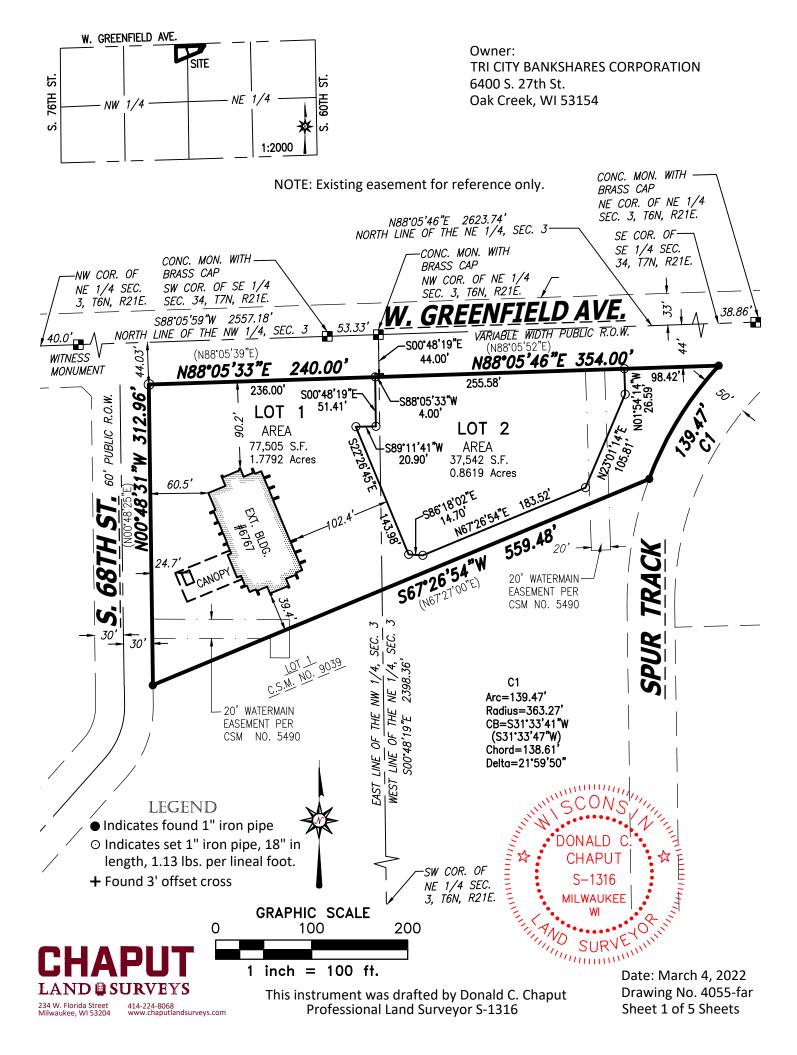
# CERTIFIED SURVEY MAP NO.

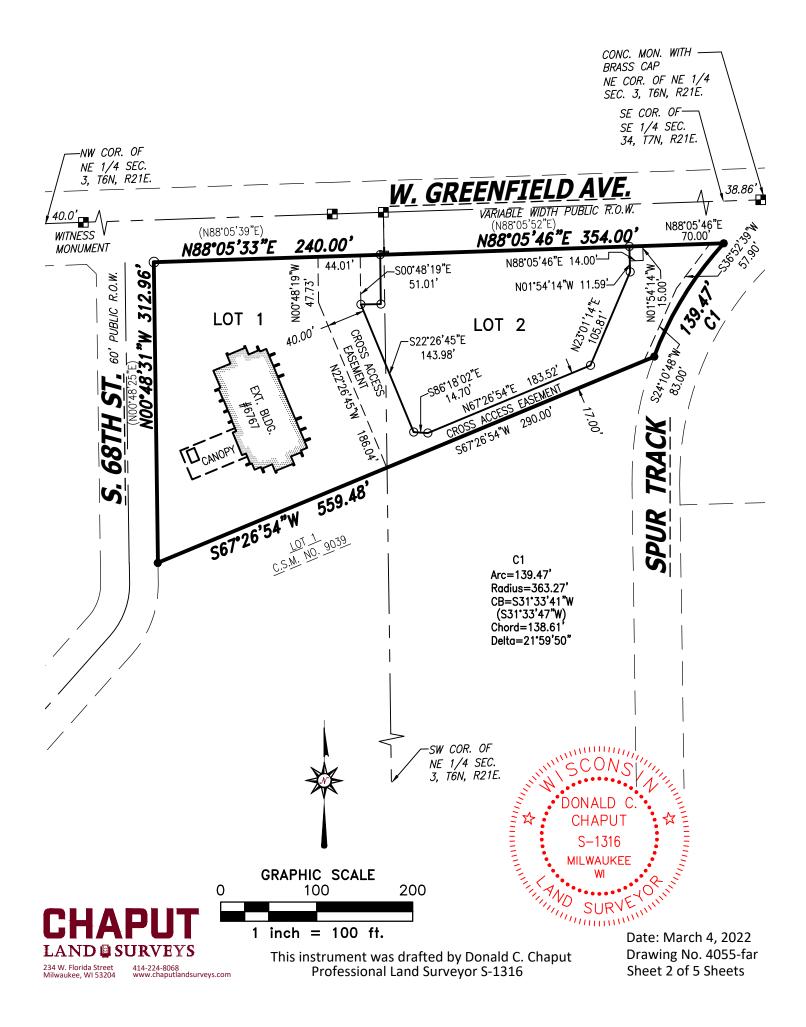
A redivision of Parcel 1 of Certified Survey Map No. 5490, being a part of the Northeast 1/4 of the Northwest 1/4 and Northwest 1/4 of the Northeast 1/4 of Section 3, Township 6 North, Range 21 East, in the City of West Allis, County of Milwaukee, State of Wisconsin.

Bearings are referenced to the Wisconsin State Plane Coordinate System (South Zone) NAD 27 (Jan. 2016 Datum), in which the North line of the Northeast 1/4 of Section 3 bears N88°05'46"W.



### CERTIFIED SURVEY MAP NO.

A redivision of Parcel 1 of Certified Survey Map No. 5490, being a part of the Northeast 1/4 of the Northwest 1/4 and Northwest 1/4 of the Northeast 1/4 of Section 3, Township 6 North, Range 21 East, in the City of West Allis, County of Milwaukee, State of Wisconsin.



# CERTIFIED SURVEY MAP NO.\_

A redivision of Parcel 1 of Certified Survey Map No. 5490, being a part of the Northeast 1/4 of the Northwest 1/4 and Northwest 1/4 of the Northeast 1/4 of Section 3, Township 6 North, Range 21 East, in the City of West Allis, County of Milwaukee, State of Wisconsin.

#### SURVEYOR'S CERTIFICATE

STATE OF WISCONSIN

MILWAUKEE COUNTY}

I, DONALD C. CHAPUT, Professional Land Surveyor, do hereby certify:

THAT I have surveyed, divided and mapped a redivision of Parcel 1 of Certified Survey Map No. 5490, being a part of the Northeast 1/4 of the Northwest 1/4 and Northwest 1/4 of the Northeast 1/4 of Section 3, Township 6 North, Range 21 East, in the City of West Allis, County of Milwaukee, State of Wisconsin, which is bounded and described as follows:


COMMENCING at the Northwest corner of said Northeast 1/4 Section; thence South 00°48'19" East along the West line of said Northeast 1/4 Section, 44.00 feet to a point in South line of West Greenfield Avenue and the point of beginning of lands described hereinafter; thence North 88°05'46" East along said South line 354.00 feet to a point in the West line of Spur Track right-of-way; thence Southwesterly 139.47 feet along said West line and arc of a curve, whose center lies to the Southeast, whose radius is 363.27 feet, and whose chord bears South 31°33'41" West 138.61 feet to a point in the South line of said Parcel 1 of Certified Survey Map No. 5490; thence South 67°26'54" West along said South line 559.48 feet to a point in the East line of South 68th Street; thence North 00°48'31" West along said East line 312.96 feet to a point in South line of West Greenfield Avenue; thence North 88°05'33" East along said South line 240.00 feet to the point of beginning.

Said lands contains 115,047 square feet, or 2.6411 acres.

THAT I have made the survey, land division and map by the direction of TRI CITY BANKSHARES CORPORATION, owner.

THAT the map is a correct representation of all the exterior boundaries of the land surveyed and the land division thereof made.

THAT I have fully complied with Chapter 236 of the Wisconsin Statutes and the Land Division Regulations of the City of West Allis in surveying, dividing and mapping the same.



DONALD C. CHAPUT REGISTERED LAND SURVEYOR S-1316



March 4, 2022

DATE

This instrument was drafted by Donald C. Chaput Professional Land Surveyor S-1316 Date: March 4, 2022 Drawing No. 4055-far Sheet 3 of 5 Sheets

### CERTIFIED SURVEY MAP NO.\_\_

A redivision of Parcel 1 of Certified Survey Map No. 5490, being a part of the Northeast 1/4 of the Northwest 1/4 and Northwest 1/4 of the Northeast 1/4 of Section 3, Township 6 North, Range 21 East, in the City of West Allis, County of Milwaukee, State of Wisconsin.

#### CORPORATE OWNER'S CERTIFICATE

STATE OF WISCONSIN

MILWAUKEE COUNTY}

TRI CITY BANKSHARES CORPORATION, a corporation duly organized and existing under and by virtue of the laws of the State of Wisconsin, as owner, certifies that said corporation caused the land described on this Certified Survey Map to be surveyed, divided and mapped as represented on this map or plat in accordance with the subdivision regulations of the City of West Allis and Chapter 236 of the Wisconsin Statutes.

TRI CITY BANKSHARES CORPORATION, does further certify that this map is required by S.236.10 or 236.12 to be submitted to the following for approval or objection: City of West Allis.

IN WITNESS WHEREOF, the TRI CITY BANKSHARES CORPORATION has caused these presents to be signed by the hand of \_\_\_\_\_\_, 2022.

TRI CITY BANKSHARES CORPORATION

Ву: \_\_\_\_\_ Its: \_\_\_\_\_

STATE OF WISCONSIN}

MILWAUKEE COUNTY}

Personally came before me this \_\_\_ day of \_\_\_\_\_, 2022, \_

the \_\_\_\_\_\_ of the above named corporation, to me known as the person who executed the foregoing instrument and acknowledged that he/she executed the foregoing instrument as such officer on behalf of entity, by its authority.

Notary Signature: \_\_\_\_\_

.55

Notary Name: \_\_\_\_\_

Notary Public, State of \_\_\_\_\_\_\_. My commission expires: \_\_\_\_\_\_

(Notary Seal)





This instrument was drafted by Donald C. Chaput Professional Land Surveyor S-1316 Date: March 4, 2022 Drawing No. 4055-far Sheet 4 of 5 Sheets

# CERTIFIED SURVEY MAP NO.\_\_

A redivision of Parcel 1 of Certified Survey Map No. 5490, being a part of the Northeast 1/4 of the Northwest 1/4 and Northwest 1/4 of the Northeast 1/4 of Section 3, Township 6 North, Range 21 East, in the City of West Allis, County of Milwaukee, State of Wisconsin.

#### COMMON COUNCIL CERTIFICATE OF APPROVAL

Be is resolved by the Common Council of the City of West Allis, Wisconsin, that Certified Survey Map of a Parcel of land being a redivision of Parcel 1 of Certified Survey Map No. 5490, being a part of the Northeast 1/4 of the Northwest 1/4 and Northwest 1/4 of the Northeast 1/4 of Section 3, Township 6 North, Range 21 East, in the City of West Allis, County of Milwaukee, State of Wisconsin.

Approved: \_\_\_\_\_

Adopted: \_\_\_\_\_

DAN DEVINE, MAYOR

REBECCA GRILL, CPM, CMC, MBA CITY ADMINISTRATOR/CLERK

#### CITY CLERK'S CERTIFICATE

I, Rebecca Grill, do hereby certify that I am the duly appointed, qualified City Clerk of the City of West Allis, and the foregoing is a true and correct copy of a resolution adopted by the Common Council of the City of West Allis, Wisconsin on \_\_\_\_ day of \_\_\_\_\_, 2022.

Date

REBECCA GRILL, CPM, CMC, MBA CITY ADMINISTRATOR/CLERK

#### CERTIFICATE OF CITY TREASURER

I, Corinne Zurad, being the duly appointed, qualified and acting Finance Director/Comptroller/City Treasurer of the City of West Allis do hereby certify that in accordance with the records in my office there are no unpaid special assessments as of \_\_\_\_\_\_on any of the lands included in this Certified Survey Map.

DATE

CORINNE ZURAD CITY TREASURER





This instrument was drafted by Donald C. Chaput Professional Land Surveyor S-1316 Date: March 4, 2022 Drawing No. 4055-far Sheet 5 of 5 Sheets