

# City of West Allis Meeting Agenda Common Council

Mayor Dan Devine, Chair
Alderperson Thomas G. Lajsic, Council President
Alderpersons: Suzzette Grisham, Kevin Haass, Danna Kuehn, Thomas G. Lajsic, Rosalie L. Reinke,
Daniel J. Roadt, Tracy Stefanski, Angelito Tenorio, Vincent Vitale, and Martin J. Weigel

Tuesday, October 18, 2022

7:00 PM

City Hall, Common Council Chambers 7525 W. Greenfield Avenue

#### **REGULAR MEETING**

- A. CALL TO ORDER
- **B. ROLL CALL**
- C. PLEDGE OF ALLEGIANCE

Led by Ald. Lajsic.

#### D. PUBLIC HEARINGS

1. O-2022-0142 Ordinance updating zoning code amending Chapter 19.

**Sponsors:** Safety and Development Committee

2. O-2022-0145 Ordinance to amend section 19.01, the Official West Allis Zoning Map, for

certain properties along the W. Beloit Road and W. Lincoln Avenue corridor in

alignment with the 2040 Comprehensive Plan.

**Sponsors:** Safety and Development Committee

3. R-2022-0737 Resolution to approve the Year 2023 Operating Plan for the Downtown West

Allis Business Improvement District and to adopt the Special Assessment

Method as stated therein (Final).

**4.** <u>2022-0394</u> Report of CDBG COVID 1, 2, and 3 Funds.

#### **E. CITIZEN PARTICIPATION**

The Common Council may receive information from members of the public during this 30-minute period. Each speaker must announce to the council his or her name and address, sign in at the podium, and limit comments to one statement of no more than 5 minutes. The council cannot take action on topics raised by speakers and will not discuss topics with speakers.

#### F. ANNOUNCEMENT OF RECESS MEETINGS OF STANDING COMMITTEES

New and Previous Matters referred to Committees may be considered and acted upon by Committees during the Common Council recess. Unless otherwise announced during the meeting, the standing Committees of the Common Council will meet during recess in the following rooms and in the following order:

Art Gallery - Administration & Finance and Safety & Development

Room 128 - License & Health, Public Works & Advisory

The general public may contact the Committee Chair relative to an agenda item of interest that could be discussed or acted on during the recess meetings simultaneously occurring in different conference rooms. Additionally, if a member has interest in multiple agenda items which are scheduled for discussion or action during the recess meetings simultaneously occurring, they should contact the chair of the committee to inform of such interest.

#### G. MAYOR'S REPORT

This item is a report from the Mayor to the public regarding recent events attended, awards and commendations, and upcoming events. No discussion or action shall take place by members of the Council unless otherwise listed below.

#### H. ALDERPERSON'S REPORT

This item is a report from individual Alderpersons to the public regarding recent events attended, awards and commendations, and upcoming events. No discussion or action shall take place by members of the Council unless otherwise listed below.

#### I. APPROVAL OF MINUTES

5. 2022-1033 October 4, 2022 Draft Common Council Minutes.

Recommendation: Approve

#### J. STANDING COMMITTEE REPORTS

None.

#### K. ITEMS NOT REFERRED TO COMMITTEE (CONSENT AGENDA)

**6.** R-2022-0749 Resolution of Commendation for Alderperson Angelito Tenorio.

Recommendation: Adopt

7. <u>0-2022-0149</u> Ordinance moving certain mechanic positions and fleet manager position to

higher salary grades.

Recommendation: Pass

**Sponsors:** Alderperson Haass

8. O-2022-0158 Ordinance to re-organize standing committees.

Recommendation: Pass

**Sponsors:** Alderperson Stefanski

**9.** R-2022-0745 Resolution to re-organize standing committees.

Recommendation: Adopt

**Sponsors:** Alderperson Stefanski

10. R-2022-0702 Resolution proclaiming the week of October 23rd to October 31st, 2022, as

"Red Ribbon Week."

Recommendation: Adopt

Sponsors: Alderperson Lajsic

11. R-2022-0713 Resolution approving the 2023 calendar of meeting dates of the West Allis

Common Council.

Recommendation: Adopt

12. R-2022-0733 Resolution to authorize the purchase of one 2023 Ram 1500 Tradesman 4x2

pick-up truck from Ewald Automotive Group for a sum of \$34,693.50.

Recommendation: Adopt

**Sponsors:** Public Works Committee

13. R-2022-0735 Resolution to authorize the purchase of one 2023 Municipal Cleaning Vehicle

(MCV) from Triverus LLC for a sum of \$234,131.95.

Recommendation: Adopt

Sponsors: Public Works Committee

**14.** R-2022-0736 Resolution to declare the use of the fieldhouse and a portion of Liberty

Heights Park by the Liberty Heights Park Neighborhood Association for ice skating on various dates in January through March of 2023, as a community

event.

Recommendation: Adopt

Sponsors: Alderperson Vitale

15. R-2022-0750 Resolution to accept the proposals of various nurseries for furnishing and

delivering 223 trees for fall planting for a total net sum of \$22,699.

**Recommendation:** Adopt

**Sponsors:** Public Works Committee

**16.** 2022-1022 September 2022 Municipal Judge Report, consisting of all fines, costs and

fees collected by the City of West Allis in the sum of \$81,546.14.

Recommendation: Place on File

17. <u>2022-1026</u> <u>Recommendation:</u>	Finance Director/Comptroller submitting report for September 2022 indicating City of West Allis checks issued in the amount of \$5,108,050.70. Place on File
18. <u>2020-0557</u> <u>Recommendation:</u>	Department of Workforce Development Notice of Complaint Open Housing Law of Portia Wright ERD Case No. CR202001716.  Place on File
19. <u>2022-0802</u> <u>Recommendation:</u>	Claim by Robert Arneson regarding reimbursement of towing fees from an incident at the 7300 block of Greenfield Avenue on July 1, 2022.  Deny
20. <u>2022-0883</u> <u>Recommendation:</u>	Claim by Wisconsin Bell, Inc., DBA AT&T Wisconsin for damages occurring on or about June 2, 2022.  Deny
21. 2022-0981  Recommendation:	Claim by Kristie Ford for vehicle towing reimbursement at 1464 S. 79th Street on August 6, 2022.  Deny
<b>22.</b> <u>2022-0906</u>	Claim by Raistlin Jacobs regarding vehicle damage at 1653 S. 62nd Street on July 22, 2022.

#### L. COMMON COUNCIL RECESS

Recommendation:

#### M. NEW AND PREVIOUS MATTERS

#### **ADMINISTRATION & FINANCE COMMITTEE**

Deny

23.	R-2022-0737	Resolution to approve the Year 2023 Operating Plan for the Downtown West Allis Business Improvement District and to adopt the Special Assessment Method as stated therein (Final).
24.	2022-0394	Report of CDBG COVID 1, 2, and 3 Funds.
25.	2022-1002	2023 City of West Allis Mayor's Recommended Budget.
<u> </u>	Recommendation:	Discussion Purposes Only

#### **PUBLIC WORKS COMMITTEE**

R-2022-0738 Resolution Constituting a Relocation Order, Pursuant to Secs. 62.22 and

32.05(1) of the Wisconsin Statutes, for the Laying Out, Relocation and

Improvement of West Lincoln Avenue from S. 93rd Street to S. 96th Street.

Adopt Recommendation:

Sponsors: Public Works Committee

**27**. R-2022-0739 Resolution authorizing the City Engineer to amend an existing Contract with

> Single Source, Inc. for Real Estate Consulting Services related to the WisDOT reconstruction project on Lincoln Avenue for an amount not to

exceed \$65,000.

Adopt Recommendation:

Sponsors: Public Works Committee

#### **CLOSED SESSION**

28. 2021-0042 Deliberating the repair or replacement of the Public Works Facility currently

located at 6300 W. McGeoch Avenue.

For agenda item #28, the Committee of the Whole may convene in closed session pursuant to the provisions of Wis. Stat. Section 19.85(1)(e) for the purpose of deliberating or negotiating the purchasing of public properties or the investing of public funds. The Committee of the Whole may reconvene in open session after completion of the closed

session to consider the balance of the agenda.

#### SAFETY & DEVELOPMENT COMMITTEE

#### Public Hearing Items (Safety & Development Committee)

29. O-2022-0142 Ordinance updating zoning code amending Chapter 19.

Sponsors: Safety and Development Committee

30. O-2022-0145 Ordinance to amend section 19.01, the Official West Allis Zoning Map, for

certain properties along the W. Beloit Road and W. Lincoln Avenue corridor in

alignment with the 2040 Comprehensive Plan.

Sponsors: Safety and Development Committee

#### **New & Previous Matters**

31. O-2022-0150 Ordinance to adopt parking restrictions on the west side of the 1400 block of

S. 92nd Street from 200' South of W. Greenfield Avenue to W. Orchard

Street.

Pass Recommendation:

Sponsors: Alderperson Kuehn

32.	R-2022-0734	Resolution approving Certified Survey Map to split the existing lot located at
		10230-10288 W. National Avenue into two (2) lots, submitted by Patrick Shay
		d/b/a Advanced Building Corporation.

**Recommendation:** Adopt

#### **LICENSE & HEALTH COMMITTEE**

33.	2022-0956	2022-2024 New Operator's License (Bartender/Class D Operator) application for Jessica Nankin. (BART 356) Held due to non-appearance at October 4, 2022 License & Health meeting.
34.	<u>2022-1028</u>	2022-2024 New Operator's License (Bartender/Class D Operator) application for Carvelle Coleman, III. (BART 377)
35.	<u>2022-1029</u>	2022-2024 New Operator's License (Bartender/Class D Operator) application for Dawn Bonek. (BART 383)
36.	<u>2022-1030</u>	2022-2024 New Operator's License (Bartender/Class D Operator) application for Abimael Torres Garcia. (BART 382)
37.	2022-1019	New Class B Tavern License application for HayKar Z LLC, d/b/a Brass Boar's Den, 7127 W. National Avenue. Agent: Frank Zoboroski. (ALC 22 205)
38.	2022-1020	New Class A Beer License application for Badger State Petroleum Inc., d/b/a Oklahoma BP, 10731 W. Oklahoma Avenue. Agent: Jasmeet Kang. (ALC 22 208)
39.	<u>2022-1021</u>	New Class B Tavern License application for The Fan Zone Inc., d/b/a Fan Zone Sports Bar, 6741 W. Lincoln Avenue. Agent: Asia Beckum. (ALC 22 206)

#### **ADVISORY COMMITTEE**

None.

#### N. ADJOURNMENT



All meetings of the Common Council are public meetings. In order for the general public to make comments at the committee meetings, the individual(s) must be scheduled (as an appearance) with the chair of the committee or the appropriate staff contact; otherwise, the meeting of the committee is a working session for the committee itself, and discussion by those in attendance is limited to committee members, the mayor, other alderpersons, staff and others that may be a party to the matter being discussed.

#### NOTICE OF POSSIBLE QUORUM

It is possible that members of, and possibly a quorum of, members of other governmental bodies of the municipality may be in attendance at the above-stated meeting to gather information. No action will be taken by any governmental body at the above-stated meeting other than the governmental body specifically referred to above in this notice.

#### NON-DISCRIMINATION STATEMENT

The City of West Allis does not discriminate against individuals on the basis of race, color, religion, age, marital or veterans' status, sex, national origin, disability or any other legally protected status in the admission or access to, or treatment or employment in, its services, programs or activities.

#### AMERICANS WITH DISABILITIES ACT NOTICE

Upon reasonable notice the City will furnish appropriate auxiliary aids and services when necessary to afford individuals with disabilities an equal opportunity to participate in and to enjoy the benefits of a service, program or activity provided by the City.

#### LIMITED ENGLISH PROFICIENCY STATEMENT

It is the policy of the City of West Allis to provide language access services to populations of persons with Limited English Proficiency (LEP) who are eligible to be served or likely to be directly affected by our programs. Such services will be focused on providing meaningful access to our programs, services and/or benefits.

## **Attachment A**



## **Allocations and Balance of Funds**

COVID Funding	Amount	Balance
CDBG 1	\$762,000	\$383,407.09
CDBG 2	\$323,847	\$3,847
CDBG -3	\$303,902	\$5



# COVID 1 - Balance

	Budget	PTD Expenses	Balance
Administration	\$ 76,200.00	\$ 8,730.94	\$ 67,469.06
Health Department Awareness Program	\$ 186,885.00	\$ 19,423.00	\$ 167,462.00
Food & Meal Delivery	\$ 3,615.00	\$ 3,615.00	\$ -
Community Advocates	\$ 224,480.00	\$ 118,938.97	\$ 105,541.03
"Restart" ED Loan Assistance	\$ 210,320.00	\$ 167,385.00	\$ 42,935.00
WWBIC	\$ 60,500.00	\$ 60,500.00	\$ -
Total	\$ 762,000.00	\$ 378,592.91	\$ 383,407.09



ACCOMPLISHMENTS	People/Business Assisted	Comments
Health Department Awareness Program		Computer software purchased
Food & Meal Delivery	Program was canceled and combined with I	Health Department Awareness Program
Community Advocates	78 non duplicated	Avg. assistance was \$1,349.10
	Round 1 – 27 application - 11 businesses assisted - 11 jobs retained or created	Round 1 –Avg grant - \$5,000
"Restart" ED Ln Assistance	Round 2 – 23 applications 17 –businesses assisted 17 jobs retained or created	Round 2 – Avg. grant - \$5,000
	Round 3 - 13 applications 13 - businesses assisted 13 jobs retained or created	Round 3 Avg. Grant - \$4,045
WWBIC	11 jobs/11 businesses	Avg. assistance was \$5,000

### COVID 2 - Balance

	Funded	PTD Expenses	Balance
ECONOMIC Development Assistance West Allis	\$323,847	\$320,000	\$3,847.12

Three loans approved totaling \$320,000

Full-time jobs - Jobs retained/created

Holiday Inn – 16 jobs Grebe's - 10 jobs Rupena's - 8.5 jobs

Total - 34.5



## **COVID 3 – Balance and Achievements**

Economic Development Assistance West Allis	\$253,902	\$253,902	\$ 0.00
Economic Development Assistance <i>WWBIC</i>	\$50,000	\$ 44,495	\$ 5.00

- WWBIC 27 applications received, 11 funded, with avg. grant of
- City received 41 applications, funded 33 applications with an average grant of \$14,389, provided assistance
- Total number of jobs created or retained = 41 one jobs created or retained



#### **NOTICE OF PUBLIC HEARING**

On Progress and Allocation of COMMUNITY DEVELOPMENT BLOCK GRANT COVID – 1, 2, and 3 Funds Tuesday, March 15, 2022, at 7:00 P.M.

NOTICE IS HEREBY GIVEN that the Common Council will conduct a public hearing in the Common Council Chambers of West Allis City Hall, 7525 West Greenfield Avenue, West Allis, Wisconsin, on Tuesday, March 15, 2022, at 7:00 p.m., or as soon thereafter as the matter may be heard, upon:

1) Report on the Status and deployment of CDBG COVID 1, 2, 3 Funds

The purpose of this public hearing is to provide interested citizens an opportunity to express their views on the allocation and use of CDBG-CV 1, 2, and 3 funds and to provide citizens with information on how these funds were and/or are to be utilized. For further information on the report, please contact the Planning and Zoning Manager at planning@westalliswi.gov of the City of West Allis.

Dated at West Allis, Wisconsin, this 1st day of March 2022.

Publish: March 4, 2022

I/CDBG Programs/2021/PH/COVID

### 2022-0394

#### PROOF OF PUBLICATION

STATE OF WISCONSIN

s.s

MILWAUKEE COUNTY

Joe Yovino, being the first duly sworn on oath, says that he or she is the Associate Publisher/Editor of THE DAILY REPORTER, which is a public newspaper of general circulation, printed and published daily in the English language in the City of Milwaukee, in said county, and fully complying with the laws of Wisconsin, relating to the publication of legal notices; that the notice of which the printed one attached is a true copy, which was clipped from the said newspaper, was inserted and published in said newspaper on

Mar. 4, 2022

Joe Yovino, Associate Publisher/Editor

Sworn to me this 4th day of March 2022

NOTICE OF PUBLIC HEARING

On Progress and Allocation of COMMUNITY DEVELOPMENT BLOCK GRANT COVID – 1, 2, and 3

> Funds Tuesday, March 15, 2022, at 7:00 P.M.

NOTICE IS HEREBY GIVEN that the Common Council will conduct a public hearing in the Common Council Chambers of West Allis City Hall, 7525 West Greenfield Avenue, West Allis, Wisconsin, on Tuesday, March 15, 2022, at 7:00 p.m., or as soon thereafter as the matter may be heard, upon:

Report on the Status and deployment of CDBG COVID 1, 2, 3

Funds

The purpose of this public hearing is to provide interested citizens an opportunity to express their views on the allocation and use of CDBG-CV 1, 2, and 3 funds and to provide citizens with information on how these funds were and/or are to be utilized. For further information on the report, please contact the Planning and Zoning Manager at planning@westalliswi.gov of the City of West Allis.

Dated at West Allis, Wisconsin, this 1st day of March 2022.

12095523/3-4

Russell A. Klingaman

Notary Public, Milwaukee County, Wisconsin My Commission Is Permanent

PROOF OF PUBLICATION

RECEIVED

MAR 9 2022

CITY OF WEST ALLIS CITY CLERK



Economic Development economicdevelopment@westalliswi.gov 414,302.8460

March 15, 2022

Mayor and Honorable Members of the Common Council 7525 W. Greenfield Avenue West Allis, WI 53214

Dear Mayor Devine and Common Council Members:

The City of West Allis received three allocations of Community Development Block Grant Funds to address the impacts of COVID pandemic. The three allocations were provided totaling \$1,389,749 that were as follows:

 1. CDBG-CV 1 - \$762, 000
 Awarded:
 July 14, 2020

 2. CDBG-CV 2 - \$323,847
 Awarded:
 August 20, 2021

 3. CDBG -CV 3 - \$303,902
 Awarded:
 February 18, 2021

To date, \$337,984 were disbursed leaving a program balance of \$424,016. Another \$220,000 has been encumbered with between two commitment letters to local businesses. Please refer to Attachment A for more details. A few highlights include a total of 43 businesses were assisted to create or retain jobs for low to moderate income individuals and 78 individuals were assisted with rent assistance. The Common Council approved the necessary budgets and allocations for the disbursement of these funds. The attached pages represent the current balance of funds, status of funds, and what were the results of funds disbursed "to date."

If you have any questions, please do not hesitate to email or to contact either the Planning or Economic Development Program office.

Sincerely.

Steve Schaer, Manager of Planning and Zoning

Sincerely

Patrick Schloss, Economic Development Executive Director

Enclosures



### City of West Allis Meeting Minutes

#### **Common Council**

Mayor Dan Devine, Chair Alderperson Thomas G. Lajsic, Council President

Alderpersons: Suzzette Grisham, Kevin Haass, Danna Kuehn, Thomas G. Lajsic, Rosalie L. Reinke, Daniel J. Roadt, Tracy Stefanski, Angelito Tenorio, Vincent Vitale, and Martin J. Weigel

Tuesday, October 4, 2022

7:00 PM

City Hall, Common Council Chambers 7525 W. Greenfield Avenue

#### **REGULAR MEETING**

#### A. CALL TO ORDER

Mayor Devine called the meeting to order at 7:00 p.m.

#### **B. ROLL CALL**

Present 9 - Grisham, Haass, Kuehn, Lajsic, Reinke, Roadt, Stefanski, Vitale, and Weigel

Excused 1 - Tenorio

#### C. PLEDGE OF ALLEGIANCE

Led by Ald. Kuehn.

#### D. PUBLIC HEARINGS

None.

#### **E. CITIZEN PARTICIPATION**

None.

#### F. ANNOUNCEMENT OF RECESS MEETINGS OF STANDING COMMITTEES

Mayor Devine announced that the following Standing Committees would meet during recess: Administration & Finance, Public Works, Safety & Development, License & Health, and Advisory.

#### G. MAYOR'S REPORT

Mayor Devine spoke about New businesses opening in West Allis, to include a boutique on 81st & National, Jost Jewelry on 109th & National and Bread Pedalers on 92nd St.

#### H. ALDERPERSON'S REPORT

Ald. Weigel spoke about the Hank Aaron Trail construction.

#### I. APPROVAL OF MINUTES

1. 2022-0998 September 20, 2022 Draft Common Council Minutes.

Ald. Lajsic moved to approve, Ald. Stefanski seconded, motion carried.

#### J. STANDING COMMITTEE REPORTS

None.

#### K. ITEMS NOT REFERRED TO COMMITTEE (CONSENT AGENDA)

#### **Passed The Block Vote**

Ald. Lajsic moved to approve the Consent Agenda, items #2 - #23, Ald. Reinke seconded, motion carried by roll call vote:

Aye: 9 - Grisham, Haass, Kuehn, Lajsic, Reinke, Roadt, Stefanski, Vitale, and Weigel

**No:** 0

2. <u>0-2022-0143</u> Ordinance to remove specific fee amounts and correct legislative errors.

**Sponsors:** Alderperson Haass

**Pass** 

3. O-2022-0146 Ordinance to establish traffic control for eastbound traffic on Arthur Avenue

at W. Fillmore Drive.

Sponsors: Alderperson Vitale

**Passed** 

4. R-2022-0658 Resolution Amending Fee Schedule - October 2022.

**Adopted** 

5. Resolution approving Certified Survey Map to adjust the existing parcels

located at 1657-73 S. 108th St. and 109\*\* W. Mitchell St.

(Tax Key Nos. 448-9979-006 and 448-9979-007)

**Adopted** 

**6.** Resolution to amend Policy No. 1410 relating to change in status

notification requirements for benefit coverage eligibility.

**Sponsors:** Administration and Finance Committee

**Adopted** 

7. Resolution to amend Policy No. 1413 relating to change in status

notification requirements for benefit coverage eligibility.

**Sponsors:** Administration and Finance Committee

Adopted

8. R-2022-0701 Resolution relative to continuing the contract with Cities & Villages Mutual

Insurance Company (CVMIC) for furnishing worker's compensation third

party administrative services.

Adopted

R-2022-0703 9.

Resolution to accept the proposals of Bobcat Plus, Inc. for furnishing and delivering two (2) UW56 Bobcat Tool Cats and attachments for a total sum of \$202,225.

**Sponsors:** Public Works Committee

**Adopted** 

**10**. R-2022-0704

Resolution accepting work of MJ Construction for private property work in various locations and authorizing and directing settlement of said contract in accordance with contract terms of 2021 Project No. 8 for final payment in the amount of \$1,000.

Sponsors: Public Works Committee

**Adopted** 

R-2022-0705

Resolution to approve the Year 2023 Operating Plan for the Downtown West Allis Business Improvement District and to adopt the Special Assessment Method as stated therein (Preliminary).

**Adopted** 

12. R-2022-0706 Resolution authorizing the City of West Allis Planning and Zoning office to accept the Community Development Block Grant (CDBG) in the amount of \$1,251,694 from the Department of Housing and Urban Development (HUD).

Sponsors: Administration and Finance Committee

**Adopted** 

R-2022-0707 13.

Resolution accepting work of Macemon and Sons Inc. for razing contract work in 1475 S. 94th St. and authorizing and directing settlement of said contract in accordance with contract terms of 2022 Project No. 8 for final payment in the amount of \$2,367.13.

Sponsors:

**Public Works Committee** 

**Adopted** 

R-2022-0708

Resolution amending the existing professional services contract with AECOM Technical Services, Inc. (ATS) to provide consulting services relative to Wisconsin Administrative Code NR 216 Stormwater Permit compliance requirements for 2022 for an additional sum not to exceed \$10,500.

**Sponsors:** Public Works Committee

Adopted

15.	R-2022-0710	Resolution to approve bid of MJ Construction, Inc. for storm sewer install & sanitary spot relays in S. 73rd St. from 120' south of W. Greenfield Ave. to W. Greenfield Ave. and various locations around the City of West Allis in the amount of \$61,503.
	Sponsors:	Public Works Committee
		Adopted
16.	2022-0930	Claim by Darius L. Wade regarding personal and vehicle injuries at N. 60th St. and W. Chambers St. on November 16, 2021.
		Referred to City Attorney
17.	2022-0972	Claim by Maureen Klitz-Sopa for property damage at 2033-2035 S. 57th St. on September 20, 2022.
		Referred to City Attorney
18.	2022-0977	Claim by Thomas and Peggy Miller for property damage at 11106 W. Madison St. on August 10, 2022.
		Referred to City Attorney
19.	2022-0981	Claim by Kristie Ford for vehicle towing reimbursement at 1464 S. 79th St. on August 6, 2022.
		Referred to City Attorney
20.	2022-0987	Class B Tavern Temporary Premise Extension request for a one-day event for John Starr, d/b/a Broken Starr Saloon, 1100 S. 60th St. on October 22, 2022. (TEMP 22 25)
		Granted
21.	2022-0992	Communication from Angelito Tenorio, Alderperson of the 1st district, announcing his resignation effective October 31, 2022.
		Placed on file
22.	2022-0997	Reappointments by Mayor Devine of Jeff Gebhardt, Robyn Krimke, Barbara Jones and Alex Geiger to the Downtown West Allis Business Improvement District Board of Directors, with a 3-year term to expire October 10, 2025.
		Approved
23.	2022-0966	August 2022 Municipal Judge Report, consisting of all fines, costs and fees collected by the City of West Allis in the sum of \$78,680.88.
		Placed on File

#### L. COMMON COUNCIL RECESS

Ald. Lajsic moved that the Council recess until completion of the Standing Committee meetings, Ald. Stefanski seconded, motion carried.

The Council recessed at 7:11 p.m. and returned at 8:03 p.m.

Roll Call was taken and the following were present:

Present 9 - Grisham, Haass, Kuehn, Lajsic, Reinke, Roadt, Stefanski, Vitale & Weigel.

#### M. NEW AND PREVIOUS MATTERS

#### **ADMINISTRATION & FINANCE COMMITTEE**

None.

#### **PUBLIC WORKS COMMITTEE**

24. Resolution to approve water tower license agreement with Verizon

Wireless for installation of wireless network equipment at 11515 W.

Rogers St.

Meeting called to order at 7:14 p.m.

**Committee Action:** 

Ald. Grisham moved to adopt, Ald. Reinke seconded, motion carried.

Ald. Stefanski moved to adjourn at 7:16 p.m., Ald. Grishham seconded, motion

carried.

**Council Action: Adopted** 

#### **SAFETY & DEVELOPMENT COMMITTEE**

**25.** Resolution relative to the determination for a Conditional Use permit for

Biggby Coffee, a proposed restaurant with drive-through service, to be located within a portion of the property at 10230-10288 W. National Ave.

**Sponsors:** Safety and Development Committee

Meeting called to order at 7:14 p.m.

**Committee Action:** 

Ald. Weigel moved to adopt, Ald. Haass seconded, motion carried.

Meeting adjourned at 7:22 p.m.

**Council Action: Adopted** 

#### **LICENSE & HEALTH COMMITTEE**

#### **Passed The Block Vote**

Ald. Vitale moved to approve the actions on items #26 - #27 and #30 - #32, motion carried by roll call vote:

Aye: 9 - Grisham, Haass, Kuehn, Lajsic, Reinke, Roadt, Stefanski, Vitale, and Weigel

No: 0

**26.** 2022-0943 New Class B Tavern License application for 6325 Mithli LLC, d/b/a 6325 Mithli, 6325 W. National Avenue. Agent: Marla Poytinger. (ALC 22 200)

B license #126

Meeting called to order at 7:16 p.m.

**Committee Action:** 

Ald. Grisham moved to grant, Ald. Reinke seconded, motion carried.

**Council Action: Granted** 

27. 2022-0967 New Class B Beer / Class C Wine License application for Flour Girl &

Flame LLC, d/b/a Flour Girl & Flame, 8121-8125 W. National Ave. Agent:

Daniel P. Nowak. (ALC 22 203)

**Committee Action:** 

Ald. Reinke moved to grant, Ald. Grisham seconded, motion carried.

**Council Action: Granted** 

**30.** 2022-2024 New Operator's License (Bartender/Class D Operator)

application for Haley Weeks. (BART 347)

**Committee Action:** 

Ald. Grisham moved to deny due to second non-appearance and police report,

Ald. Stefanski seconded, motion carried.

**Council Action: Denied** 

31. 2022-0955 2022-2024 New Operator's License (Bartender/Class D Operator)

application for Stephanie Halbrucker. (BART 348)

**Committee Action:** 

Ald. Stefanski moved to hold due to second non-appearance, Ald. Grisham

seconded, motion carried.

**Council Action: Held** 

32. 2022-0956 2022-2024 New Operator's License (Bartender/Class D Operator)

application for Jessica Nankin. (BART 356)

Held due to non-appearance at October 4, 2022 License & Health

meeting.

Committee Action:

Ald. Stefanski moved to hold due to second non-appearance, Ald. Grisham

seconded, motion carried.

Council Action: Held

28. 2022-0968 New Class B Tavern License application for Rupena's Inc, d/b/a Villa Del

Rupena's, 7621 W. Beloit Rd. Agent: Maria E Rupena Karczewski. (ALC

22 204)

B license #127

**Committee Action:** 

Ald. Reinke moved to grant, Ald. Grisham seconded, motion carried.

Council Action: Granted as amended

Ald. Grisham moved to grant subject to the following amendment (1-day outdoor premises extension on October 15, 2022 only), Ald. Stefanski seconded, motion

carried.

29. 2022-2024 Renewal Operator's License (Bartender/Class D Operator)

application for Michael Nichols. (BART 339)

**Committee Action:** 

Ald. Grisham motioned to send to Council, Ald. Stefanski seconded, motion

carried.

**Council Action:** 

Ald. Grisham moved to grant, motion carried by roll call vote:

Aye: 6 - Grisham, Haass, Kuehn, Lajsic, Stefanski, and Weigel

No: 3 - Reinke, Roadt, and Vitale

#### **ADVISORY COMMITTEE**

**33.** 2022-1004 Appointment by Mayor Devine of Barbara Lindner to the Commission on

Aging, with a three-year term to expire October 4, 2025.

Meeting called to order at 8:02 p.m.

**Committee Action:** 

Ald. Grisham moved to approve, Ald. Stefanski seconded, motion carried.

**Council Action: Approved** 

#### **34**. 2022-1005

Appointment by Mayor Devine of Michael Suter to the Community Development Authority, with a four-year term to expire October 4, 2026.

**Committee Action:** 

Ald. Grisham moved to approve, Ald. Stefanski seconded, motion carried.

Meeting adjourned at 8:03 p.m.

**Council Action: Approved** 

#### N. ADJOURNMENT

Ald. Lajsic moved to adjourn at 8:18 p.m., Ald. Stefanski seconded, motion carried.

Next scheduled meeting is October 18, 2022 at 7:00 p.m.

YouTube Meeting Links for October 4, 2022:

**Common Council Part 1** 

https://www.youtube.com/watch?v=7OjQr-6i6SA

Recess - Administration & Finance / Safety & Development

https://www.youtube.com/watch?v=V7juNMHAGOA

Recess - License & Health, Public Works & Advisory

https://www.youtube.com/watch?v=1D-DamuyQZw

**Common Council Part 2** 

https://www.youtube.com/watch?v=3K3-Vgf1Azc



All meetings of the {bdName} are public meetings. In order for the general public to make comments at the committee meetings, the individual(s) must be scheduled (as an appearance) with the chair of the committee or the appropriate staff contact; otherwise, the meeting of the committee is a working session for the committee itself, and discussion by those in attendance is limited to committee members, the mayor, other alderpersons, staff and others that may be a party to the matter being discussed.

#### NON-DISCRIMINATION STATEMENT

The City of West Allis does not discriminate against individuals on the basis of race, color, religion, age, marital or veterans' status, sex, national origin, disability or any other legally protected status in the admission or access to, or treatment or employment in, its services, programs or activities.

#### **AMERICANS WITH DISABILITIES ACT NOTICE**

Upon reasonable notice the City will furnish appropriate auxiliary aids and services when necessary to afford individuals with disabilities an equal opportunity to participate in and to enjoy the benefits of a service, program or activity provided by the City.

#### LIMITED ENGLISH PROFICIENCY STATEMENT

It is the policy of the City of West Allis to provide language access services to populations of persons with Limited English Proficiency (LEP) who are eligible to be served or likely to be directly affected by our programs. Such services will be focused on providing meaningful access to our programs, services and/or benefits.

#### CITY OF WEST ALLIS RESOLUTION R-2022-0749

### RESOLUTION OF COMMENDATION FOR ALDERPERSON ANGELITO TENORIO

**WHEREAS**, Alderperson Angelito Tenorio is resigning as Alderperson of the First District as of October 31, 2022 after two and a half years of Aldermanic service to the City of West Allis; and,

**WHEREAS,** Angelito served as a member of the City's Administration and Finance Committee, Committee of the Whole, Safety and Development Committee, and the West Allis Library Board; and,

WHEREAS, Angelito earned his undergraduate degree in Political Science from the University of Wisconsin-Madison as well as enlisting in the Wisconsin Army National Guard at that time. During his professional career, Angelito worked in political finance for a number of years before joining the environmental group, Wisconsin Conservation Voters where his focus included fighting for environmental justice by organizing supporters and advocating for conservation principles; and,

**WHEREAS,** as 1st District Alderperson, Angelito was a champion for leading the effort to combat climate change, supporting affordable housing initiatives, and advocating for racial justice and LGBTQ+ rights; and,

**WHEREAS**, believing in equality and opportunities for all people, Angelito spearheaded movements for diversity and inclusion including an ordinance to ban conversion therapy involving children and a resolution in opposition to conversion therapy; and,

WHEREAS, throughout his time on the City's Common Council, Angelito has been instrumental in implementing the City's strategic plan through proactive decisions. This includes prioritizing residents' health and safety during COVID-19 with an ordinance to require face coverings in public, a resolution condemning violence against the Asian American and Pacific Islander communities and minorities of all factions of society, and an ordinance to amend the noise regulation variance process for the community; and,

**WHEREAS**, Angelito contributed his expertise and skills to the creation of the new 2022–2026 strategic plan for the City of West Allis; and,

**WHEREAS,** as a longtime resident of the City of West Allis, Angelito is an active participant and advocate for the West Allis community; and,

**WHEREAS,** Angelito has served with honesty, integrity, mindfulness, and a deep responsibility to the well-being and needs of West Allis residents; and,

Page 1 32

**WHEREAS,** Angelito has dedicated his time, expertise, and compassion to the City of West Allis for its betterment through his skills and commitment which has made it a more developed, advanced, and enriched place to live, work, and visit.

**NOW THEREFORE,** may it be known that I, Dan Devine, Mayor of the City of West Allis, State of Wisconsin, do hereby designate October 18, 2022 A DAY OF RECOGNITION OF ANGELITO TENORIO In West Allis; and be it further proclaimed that all citizens of West Allis join me in recognizing Angelito's accomplishments, dedication, and contributions to the City of West Allis, and join me in extending to Angelito our best wishes for his next life adventure.

**SECTION 1:** <u>ADOPTION</u> "R-2022-0749" of the City Of West Allis Municipal Resolutions is hereby *added* as follows:

ADOPTION

R-2022-0749(*Added*)

Page 2 33

#### PASSED AND ADOPTED BY THE CITY OF WEST ALLIS COUNCIL

	AYE	NAY	ABSENT	ABSTAIN
Ald. Angelito Tenorio				
Ald. Vince Vitale				
Ald. Tracy Stefanski				
Ald. Marty Weigel				
Ald. Suzzette Grisham				
Ald. Danna Kuehn				
Ald. Thomas Lajsic				
Ald. Dan Roadt				
Ald. Rosalie Reinke				
Ald. Kevin Haass				
Attest		Presidi	ng Officer	
Rebecca Grill, City Clerk, City Of West Allis	_	Dan De	vine, Mayor, City	y Of West

Page 3 34

#### CITY OF WEST ALLIS ORDINANCE 0-2022-0149

### ORDINANCE MOVING CERTAIN MECHANIC POSITIONS AND FLEET MANAGER POSITION TO HIGHER SALARY GRADES

#### AMENDING SALARY SCHEDULE

**WHEREAS**, the City is authorized to enact a salary schedule for city employees and officers; and

**WHEREAS,** the City periodically adjusts salary grades and position titles within salary grades based on labor market considerations; and

**WHEREAS**, the City finds it necessary to make adjustments to the salary grades for certain position titles based on current labor market considerations;

**NOW THEREFORE,** the common council of the City of West Allis do ordain as follows:

Equipment Mechanic is retitled Equipment Mechanic I

Equipment Mechanic I shall be moved from Salary Grade F to Salary Grade G

Equipment Mechanic II is created and set as Salary Grade H

Lead Equipment Mechanic shall be moved from Salary Grade H to Salary Grade I

Fleet Manager shall be moved from Salary Grade I to Salary Grade J

Lead Electrical Mechanic shall be moved from Salary Grade I to Salary Grade J

**SECTION 1:** <u>AMENDMENT</u> "Salary Schedule" of the City Of West Allis Municipal Code is hereby *amended* as follows:

#### AMENDMENT

#### Salary Schedule

- 1. Establishment. City employees and officers shall receive compensation based on the salary schedule in this ordinance, the terms of an employment contract, or the terms of a collective bargaining agreement.
- 2. Automatic Cost of Living Adjustments. This salary schedule does not include an automatic adjustment for personnel in conformity with fluctuations upwards and downwards in the cost of living.
- 3. Employee and Appointed Officer Salaries. Each City employee and officer who holds a position recognized within the salary schedule below shall receive compensation within the range

Page 1 35

assigned to the salary grade for that employee's or officer's position.

Page 2 36

Start Date	End Date	Salary Schedule	Ordinance
10/16/22	None	<u>Link</u>	O-2022-0149
9/18/22	10/15/22None	<u>Link</u>	O-2022-0140
9/4/22	9/17/22	<u>Link</u>	O-2022-0128
7/12/22	9/3/22	<u>Link</u>	O-2022-0107
6/7/22	7/11/22	<u>Link</u>	O-2022-0090
5/3/22	6/6/22	<u>Link</u>	O-2022-0084
4/19/22	5/2/22	<u>Link</u>	O-2022-0075
4/7/22	4/18/22	<u>Link</u>	O-2022-0047
2/2/22	4/6/22	<u>Link</u>	O-2022-0036
1/11/22	2/1/22	<u>Link</u>	O-2022-0012
10/3/21	1/10/22	<u>Link</u>	O-2021-0076
7/13/21	10/2/21	<u>Link</u>	O-2021-0051
6/15/21	7/12/21	<u>Link</u>	O-2021-0049
6/1/21	6/14/21	<u>Link</u>	O-2021-0042
3/2/21	5/31/21	<u>Link</u>	O-2021-0022
2/2/21	3/1/21	<u>Link</u>	
12/15/20	2/1/21	<u>Link</u>	
10/18/20	12/17/20	<u>Link</u>	
9/1/20	10/17/20	<u>Link</u>	
3/17/20	8/31/20	<u>Link</u>	
3/3/20	3/16/20	<u>Link</u>	
1/7/20	3/2/20	<u>Link</u>	
8/6/19	1/6/20	<u>Link</u>	
3/19/19	8/5/19	<u>Link</u>	
10/16/18	3/18/19	<u>Link</u>	
10/2/18	10/15/18	Link	
6/19/18	10/1/18	<u>Link</u>	
4/17/18	6/18/18	<u>Link</u>	
3/6/18	4/16/18	<u>Link</u>	
1/14/18	3/5/18	<u>Link</u>	

Page 3 37

- 4. Elected Officer Salaries. Elected officers shall receive annual salaries as indicated in this subsection. Salaries for elected officers shall be paid in biweekly payments in the same manner as employees and appointed officers.
  - a. Alderperson

Date	Annual Salary
Effective 4/21/2020	\$10,000
Effective 1/1/2021	\$10,200
Effective 1/1/2022	\$10,400
Effective 1/1/2023	\$10,600
Effective 1/1/2024	\$10,800

#### b. Mayor

Date	Annual Salary
Effective 4/21/2020	\$73,583.75
Effective 4/20/2021	\$75,791.26
Effective 4/19/2022	\$78,065.00
Effective 4/18/2023	\$80,406.95

#### c. Municipal Judge

Date	Annual Salary	
Effective 5/1/2019	\$69,603.82	

5. Hourly Employee Pay Rates. Each City employee who holds a position recognized below shall receive compensation within the range assigned. The rates assigned to any position marked with an asterisk shall increase by 4.5% if the employee is a City resident.

Position	Minimum Hourly Pay	Maximum Hourly Pay	
Code Enforcement Part-Time Inspector*	\$24.51	\$29.41	
Co-Facilitator (WISH)*	\$25.00	\$30.00	
College Co-op/Intern	\$12.00	\$17.50	
Community Service Officer*	\$11.76	\$14.71	
Crossing Guard	\$11.00	\$13.00	
High School Co-op	\$8.00	\$9.00	
Lead Library Page*	\$10.00	\$15.00	
Library Page*	\$8.33	\$10.50	
Market Attendant*	\$17.56	\$24.08	
Neighborhood Partnership Specialist*	\$18.00	\$23.00	
Night Parker Taker*	\$7.84	\$9.80	
Part-Time Cleaner*	\$12.00	\$17.00	
Police Background Investigator*	\$24.51	\$29.41	
Security Installers*	\$11.76	\$14.71	
Special Voting Deputy*	\$9.80	\$9.80	
Temporary Seasonal Laborer*	\$13.00	\$16.00	
WISH Child Care Provider*	\$9.80	\$14.71	

- 6. Election Official Pay Rates. Any person who is appointed as an election official under Wis. Stat. 7.30 or seeking that appointment shall receive compensation of:
  - a. \$125.00 per full day of work on election day as an inspector. The city clerk may authorize up to \$50.00 in additional pay for meeting performance metrics established by the city clerk.
  - b. \$150.00 per full day of work on election day as an assistant chief inspector. The city clerk may authorize up to \$75.00 in additional pay for meeting performance metrics established by the city clerk.
  - c. \$175.00 per full day of work on election day as a chief inspector of a polling place. The city clerk may authorize up to \$100.00 in additional pay for meeting performance metrics established by the city clerk.
  - d. \$25.00 for attending an instructional meeting prior to election day.
  - e. \$15.00 per hour for any of the following:
    - i. training prior to election day.
    - ii. working as a special voting deputy under Wis. Stat. 6.875.
  - f. \$350.00 per full day of work on election day as chief inspector of the location canvassing absentee ballots under Wis. Stat. 7.52. The city clerk may authorize up to \$100.00 in additional pay for meeting performance metrics established by the city clerk.
- 7. Unlisted Positions. Each City employee and officer who holds a position not recognized within

Page 5

this salary schedule shall receive compensation in the manner described in that employee's or officer's employment contract or collective bargaining agreement.

Fire Department Salary Schedule - Effective 4/5/20-12/31/21 (Link)

Wis. Stat. 7.03, 62.09(6), 66.0507, 755.04

**SECTION 2:** EFFECTIVE DATE This Ordinance shall be in full force and effect on October 16, 2022.

PASSED AND ADOPTED BY THE CITY OF WEST ALLIS COUNCIL				
	AYE	NAY	ABSENT	ABSTAIN
Ald. Angelito Tenorio				
Ald. Vince Vitale				
Ald. Tracy Stefanski				
Ald. Marty Weigel				
Ald. Suzzette Grisham				
Ald. Danna Kuehn				
Ald. Thomas Lajsic				
Ald. Dan Roadt				
Ald. Rosalie Reinke				
Ald. Kevin Haass				
Attest		Presiding Officer		
Rebecca Grill, City Clerk, City (	Of West	Dar	n Devine, Mayor,	City Of West A
Allis		2		- ·J = · · • • • · ·

Page 6 40

#### CITY OF WEST ALLIS ORDINANCE O-2022-0158

#### ORDINANCE TO RE-ORGANIZE STANDING COMMITTEES

**WHEREAS**, the common council has reviewed its standing committee structure and wishes to re-organize the committees and balance workload out more evenly;

**NOW THEREFORE,** the common council of the City of West Allis do ordain as follows:

**SECTION 1:** <u>AMENDMENT</u> "1.08 Tax Collection" of the City Of West Allis Municipal Code is hereby *amended* as follows:

#### AMENDMENT

#### 1.08 Tax Collection

- 1. Real Property Taxes.
  - a. Real property taxes shall be paid in one of the following ways:
    - i. In full, on or before 5:00 p.m., January 31; or,
    - ii. In installments under paragraph (b).
  - b. Real property taxes may be paid in three (3) installments. On any installment date, a taxpayer may pay the balance of the real property taxes due. Each installment is due on or before 5:00 p.m. on the last day of the following designated months:
    - i. The first installment January; one-third (1/3) of the aggregate real property tax levied and due shall be paid on or before 5:00 p.m. on the last day of January.
    - ii. The second installment March; one-third (1/3) of the aggregate real property tax levied and due shall be paid on or before 5:00 p.m. on the last day of March.
    - iii. The third installment May; one-third (1/3) of the aggregate real property tax levied and due shall be paid on or before 5:00 p.m. on the last day of May.
  - c. The minimum payment amount for installments is one hundred dollars (\$100) and the taxpayer may pay the remaining unpaid balance on any installment date.
- 2. Special Assessments, Special Charges and Other Taxes.
  - a. All special assessments, special charges and special taxes that are placed on the tax roll shall be paid in full on or before 5:00 p.m. on January 31 and any amounts unpaid as of that time and date are delinquent as of February 1.

- b. All taxes on personal property shall be paid in full on or before 5:00 p.m. on January 31 and any amounts unpaid as of that time and date are delinquent as of February 1.
- c. If any special assessments, special charges or special taxes are entered in the tax roll as charges against a parcel of real property and are delinquent under paragraph (a), the entire annual amount of real property taxes on that parcel which is unpaid is delinquent as of February 1.
- d. The due date for the payment of the manufactured/mobile home community/municipal monthly permit fee shall be the 10th of the month following the month for which the monthly permit fee is due, except for the January payment, which shall be due on February 25 of each year. [Ord. O-2010-0019, 6/1/2010]

#### 3. Delinquent Installment.

- a. Delinquent First Installments. If the first installment of real property taxes is not paid on or before 5:00 p.m. on January 31, the entire amount of the remaining unpaid taxes on that parcel is delinquent as of February 1.
- b. Delinquent Second or Subsequent Installments. If the second or any subsequent installment payment of real property taxes is not paid by 5:00 p.m. of the due date, specified in subparagraph (1)(b), the entire amount of the taxes that remain unpaid on that parcel is delinquent as of February 1.
- 4. Delinquent Payments with Interest and Penalty; To Whom Paid.
  - a. All real property taxes, special assessments, special charges and special taxes that become delinquent and are paid on or before 5:00 p.m. on July 31, and all delinquent personal property taxes, whenever paid, shall be paid together with interest and penalties charges from the preceding February 1, to the City Treasurer.
  - b. All real property taxes, special assessments, special charges and special taxes that become delinquent and are not paid under paragraph (a) shall be paid, together with interest and penalties charged from the preceding February 1 to the County Treasurer.

#### 5. Payment Priority.

- a. If the City Treasurer receives a payment from a taxpayer which is not sufficient to pay all amounts due, the Treasurer shall apply the payment to the amounts due, including interest and penalties in the following order:
  - i. Personal Property Taxes.
  - ii. Delinquent Utility Charges.
  - iii. Special Charges.
  - iv. Special Assessments.
  - v. Special Taxes.
  - vi. Real Property Taxes.
- b. The allocation under paragraphs (a)(i) to (vi) is conclusive for purposes of settlement, under secs. 74.25 to 74.31 of the Wisconsin Statutes, and for determining delinquencies under this section.
- 6. Delinquent Taxes Returned; Collection by County. The City Treasurer shall retain the tax roll and make collections through July 31. On or before August 15, the City

Treasurer shall return the real estate tax roll to the County Treasurer. The County Treasurer shall collect all returned delinquent real property taxes, special assessments, special charges and special taxes, together with interest and penalty assessed from the previous February 1, as provided under sec. 74.47 of the Wisconsin Statutes.

- 7. Interest and Penalty on Delinquent Amounts.
  - a. An interest rate of one percent (1%) per month or a fraction of a month shall be charged on delinquent real estate property taxes, personal property taxes, special charges, special assessments and special taxes.
  - b. A penalty of one-half percent (0.5%) per month or fraction of a month, in addition to the interest rate specified in paragraph (a) is imposed on all real estate property taxes, personal property taxes, special charges, special assessments and special taxes.
  - c. The City Treasurer is hereby authorized to waive the interest and/or penalty on delinquent real estate accounts based on certain unique circumstances involving missing the five-day grace period. [Ord. O-2008-0042, 10/21/2008 (repealed); Ord. O-2012-0025, 9/4/2012]
- 8. Twenty-Four-Hour Depository.
  - a. The City Treasurer shall maintain a twenty-four-hour depository located on the south side of City Hall immediately east of the main level entrance. The purpose of the depository is to receive any correspondence or payments, including but not limited to, real property taxes, personal property taxes, special assessments, special charges, and other taxes or payments. The depository may also be used for the receipt of any correspondence with respect to City Hall business.
  - b. The City Hall depository is to be available for use twenty-four (24) hours a day, seven (7) days a week, subject to conditions beyond reasonable control. The Treasurer's Office shall remove deposited items at 8:00 a.m. and 5:00 p.m. each business day. The two (2) stated times are a minimum requirement and, at the discretion of the Treasurer's Office, items may be removed at any other time.
  - c. The twenty-four-hour City Hall depository is deemed under the control of the City Treasurer's Office, and the City Treasurer or Deputy City Treasurer shall have final determination of acceptability and timing of deposited items.
- 9. Licenses and Permits to be Withheld for Non-Payment. [Ord. O-2008-0042, 10/21/2008; Ord. O-2014-0046, 8/5/2014]
  - a. No City license or permit shall be issued unless the applicant shall first have paid the appropriate fee for said license or permit or any delinquent real, personal property, or room tax obligation owed to the City at the time the license or permit is to be issued.
  - b. No City license or permit shall be issued unless the applicant shall first have paid any outstanding forfeiture or civil judgment or any delinquent utility charge, false alarm charges, ambulance fee, inspection fee, special assessment or charge owed to the City at the time the license or permit is to be issued. [Ord. O-2018-0015, 4/4/2018]
  - c. Real estate taxes will not be considered to be delinquent under Subsection (a)

- until such time as they are forwarded to Milwaukee County and are paid by the County under Section 74.29 of the Wisconsin Statutes.
- d. Subsections (a) and (b) notwithstanding, the License and Health Committee designated to hear a license or permit application is authorized to approve payment plans that will pay off the outstanding amount owed to the City during the that license or permit year for which application is being made. Failure to abide by such payment plan shall be grounds for suspension, revocation or nonrenewal of the license or permit.
- e. Failure to pay the license or permit fee shall result in the immediate cessation of the licensed or permitted occupation. Failure to pay shall include payment that is returned as "insufficient funds" or through some other cause that results in nonpayment to the City. Renewal applicants who have not been issued a license or permit for reasons other than nonpayment of the fee shall be permitted to continue operating under their license or permit until afforded a hearing as provided in Section 9.51 of the Revised Municipal Code.

<del>[Ord. 6063, 12/7/1993]</del>

**SECTION 2:** <u>AMENDMENT</u> "1.12 Hotel And Motel Room Tax" of the City Of West Allis Municipal Code is hereby *amended* as follows:

#### **AMENDMENT**

## 1.12 Hotel And Motel Room Tax

- 1. Imposition; Rate; Definitions. For the privilege of furnishing at retail, rooms or lodging to transients by hotel keepers, motel operators or other persons furnishing accommodations that are available to the public, irrespective of whether membership is required for use of the accommodations, a tax of the gross receipts from the lease or rental of such accommodations, imposed upon the retailers at the rate of six percent (6%) until December 31, 2018; seven percent (7%) from January 1, 2019 to December 31, 2019; and eight percent (8%) commencing January 1, 2020 and thereafter.
- 2. Monthly Report of Gross Receipts. Each retailer engaged in furnishing such accommodations, rooms or lodging, as defined in this Chapter, shall submit a monthly report to the City of West Allis Finance Division showing the gross receipts from furnishing such accommodations, rooms or lodging, along with a copy of the corresponding monthly State of Wisconsin sales tax report for the business, along with the tax of six percent (6%) until December 31, 2018, seven percent (7%) from January 1, 2019 to December 31, 2019, and eight percent (8%) commencing January 1, 2020, from the gross receipts as reported, by no later than twenty-five (25) days from the end of each calendar month for the receipts of the past calendar month.
- 3. Exemption from Selective Sales Tax. Any tax imposed, as provided in Section 1.08, shall not be subject to the selective sales tax proposed by Sec. 77.52(2)(a)1 of the

Page 4 44

Wisconsin Statutes.

- 4. Unpaid Tax; Interest Rate; Late Filing Penalty. All unpaid taxes shall bear interest at the rate of twelve percent (12%) per annum from the due date of the return. Failure to pay the taxes, or delinquent payment of such taxes, shall be subject to a late filing penalty of ten dollars (\$10) in addition to the interest imposed in this section. Furthermore, any payment not received on or before the 25th of the preceding month shall be deemed as delinquent. The City may suspend, revoke or not renew any permits or licenses issued to the establishments defined herein for any delinquent balance on their room tax account after notice of the charges to the license/permit holder and an opportunity to be heard before the <a href="License and HealthEconomic Development">License and HealthEconomic Development Committee</a>.
- 5. Penalty Assessment. If any person fails to timely file a return, as required by this code, the Finance Division shall make an estimate of the amount of the gross receipts upon which the tax is determined. Such estimate shall be made for the period for which such person failed to make a return and shall be based upon any information that is in the Finance Division's possession or may come into its possession or such other information as may have a bearing upon the determination of gross receipts. On the basis of this estimate, the Finance Division shall compute and determine the amount required to be paid to the City, adding to the sum thus arrived at a penalty equal to ten percent (10%) thereof. Such determination may be made for each month period for which no return is filled. Such penalty shall be due upon written notice to the business entity or person owing the tax and shall not be in lieu of the tax due hereunder.
- 6. Liability for Unpaid Tax. The room tax imposed hereunder shall be a continuing liability upon the business entity or person upon whom it is imposed until paid in full.
- 7. False or Fraudulent Return; Penalty. If a false or fraudulent return is filed with the intent in either case to defeat or evade the tax imposed by this Chapter, a penalty of fifty percent (50%) of the tax due shall be paid in addition to the tax interest and late filing penalty. Such conduct shall also constitute grounds for the suspension, revocation or nonrenewal of any license or permit held by the establishment.
- 8. Confidentiality. The reports and information submitted by retailers in compliance with Subsection (3) are confidential and shall not be released or disclosed to any person, except those using the information in the discharge of duties imposed by law or the duties of their office or by order of the court. Statistics or other information published by the City relating to hotel and motel room taxes will not disclose the identity of particular returns.
- 9. Penalty. Any violation of, or noncompliance with, any of the provisions of this code for which a penalty has not been prescribed herein shall subject the violator to a forfeiture of not less than one hundred dollars (\$100) nor more than five hundred dollars (\$500), together with the costs of prosecution and, in default of payment thereof, to imprisonment in the county jail until such forfeiture has been paid, but not to exceed fifteen (15) days. Each day of violation or noncompliance shall constitute a separate offense.

[Ord. 6637, 11/4/2002; Ord. O-2010-0009, 2/2/2010; Ord. O-2018-0041, 11/5/2018]

Page 5 45

**SECTION 3:** <u>AMENDMENT</u> "2.38 City Plan Commission" of the City Of West Allis Municipal Code is hereby *amended* as follows:

## **AMENDMENT**

# 2.38 City Plan Commission

- 1. How Constituted. The City Plan Commission shall consist of the Mayor and seven (7) citizens, who do not hold any City office or employment. The Mayor may also appoint up to two (2) additional citizens as alternates to the Commission who shall serve for a period of three (3) years in instances when regular members are unable to attend Plan Commission meetings. The citizen members shall be persons having an interest in and an understanding of the duties and responsibilities of the Plan Commission. They shall receive such compensation as the Common Council may provide. The City Engineer, Code Enforcement Director, City Planner and chair of the Public Safety Committee Chairman of the Safety and Development Committee of the Common Council shall be advisors to the Commission but shall have no voting power. [Ord. O-2018-0035, 8/7/2018]
- 2. Appointment and Terms of Office. The citizen members shall be appointed by the Mayor, subject to confirmation by the Common Council. In making such appointments, the Mayor shall, insofar as practicable, make such appointments from a list of applicants who have submitted their qualifications to fill such positions. Appointment shall be for a term of three (3) years and made initially in such manner that the terms of not more than two (2) members expire in any one year. A vacancy in the membership shall be filled for the unexpired term. Terms for the citizen members shall commence on the first day of May. The term of the Mayor shall be for the term of his office as Mayor.
- 3. Organization and Procedure.
  - a. The Mayor shall serve as Chairman of the Plan Commission. The Mayor shall not be counted toward determining the quorum. The Mayor shall have no voting power except in the case of a tie vote among citizen members, when he/she shall cast the deciding votes. A citizen member shall be designated as Vice-Chairperson by the Plan Commission. [Ord. O-2008-0039, 9/2/2008]
  - b. Meetings shall be held regularly at least once a month and additionally as required at the call of the Chairman or a majority of the entire Commission. Meetings shall be held at a time and place specified by the Commission with advance notice to the City Clerk and shall be open to the public.
  - c. A quorum shall be four (4) members, not including the Mayor, and all official actions shall require a majority vote. [Ord. O-2008-0039, 9/2/2008]
  - d. The Chairman shall designate one of the members as Secretary. The Commission may delegate the responsibility of taking and maintaining the minutes and records of the Commission to the City Planner.
  - e. Written minutes shall be kept showing all actions taken, resolutions, findings, determinations, transactions and recommendations made; a copy of such

Page 6 46

- minutes shall be filed with the City Clerk.
- f. The Commission may adopt additional rules not inconsistent herewith, for the transaction of its business.
- g. All Plan Commission decisions shall be appealed to the Common Council. [Ord. O-2010-0047, 11/16/2010]
- 4. Powers. The Commission shall have such powers as provided by state law and as may be necessary to enable it to perform its functions and duties and to promote municipal planning. Such powers shall include the following:
  - a. To employ experts and a staff, and to pay for their services and such other expenses as may be necessary and proper, not exceeding, in all, the appropriation that may be made for such Commission by the Common Council, or placed at its disposal through gift, and subject to any ordinance or resolution enacted by the governing body.
  - b. To make reports and recommendations relating to the plan and development of the municipality to public officials, agencies, utilities and other organizations and citizens.
  - c. To recommend public improvement programs and financing thereof to the Common Council.
  - d. To request available information from any public official to be furnished within a reasonable time as it may require for its work.
  - e. The Commission, its members and employees, in the performance of its functions, may enter upon any land, make examinations and surveys and place and maintain necessary monuments and marks thereon.
- 5. Duties. The Commission shall have the following functions and duties:
  - a. Make and adopt a master plan for the physical development of the City and such other functions and duties in relation thereto, in accordance with Sec. 62.23(2) and (3) of the Wisconsin Statutes.
  - b. Recommend an official map to the Common Council and such other functions and duties in relation thereto, in accordance with Sec. 62.23(6) of the Wisconsin Statutes.
  - c. Recommend a zoning district plan and regulations to the Common Council, in accordance with sec. 62.23(7) of the Wisconsin Statutes.
  - d. Recommend land division regulations to the Common Council, in accordance with sec. 236.45 of the Wisconsin Statutes.
  - e. Recommend changes to the master plan, official map, zoning, land division and fire prevention ordinances that it deems necessary or desirable.
  - f. Consider and report or recommend on all matters referred to it.
- 6. Referrals. The Common Council or other public body or officer of the City having final authority thereon shall refer to the Commission, for its consideration and report before final action is taken, the following matters:
  - a. Location and architectural design of any public building, statue or other memorial.
  - b. Location, acceptance, extension, alteration, vacation, abandonment, change of use, sale, acquisition or lease of land for any street, alley or other public way, park, playground, airport, parking area or other memorial or public grounds.

- c. Location, extension, abandonment or authorization for any public utility, whether publicly or privately owned.
- d. Location, character and extent, or acquisition, leasing or sale of lands for public or semipublic housing, slum clearance, relief of congestion or vacation camps for children.
- e. Proposed fire limits and fire prevention regulations.
- f. All annexations, incorporations or consolidations affecting the City.
- g. All divisions of lands within the City's platting jurisdiction.
- h. All proposed or requested changes and amendments to the masterplan, official map, zoning, land division and fire prevention ordinances.
- 7. Additional Powers and Duties. The Commission shall have all additional powers and duties granted or assigned to it by the Common Council. All the powers and duties granted or assigned by the Wisconsin Statutes to City Plan Commissions are hereby granted or assigned to the Commission.

**SECTION 4:** <u>AMENDMENT</u> "2.415 Public Beautification Committee" of the City Of West Allis Municipal Code is hereby *amended* as follows:

#### AMENDMENT

#### 2.415 Public Beautification Committee

- 1. The Public Beautification Committee shall consist of the Forestry and Grounds Maintenance Superintendent, as Chairman, and ten (10) citizens to be appointed by the Mayor and confirmed by the Common Council. Of the ten (10) citizen members, two (2) selected from each Ward, in such manner that the initial term of five (5) members shall be one (1) year and the remaining five (5) members shall be for two (2) years. All future appointments shall be for a term of two (2) years. Term of the Forestry and Grounds Maintenance Superintendent shall be indefinite; all others shall terminate on December 31 of each year following their appointment. The Committee shall meet at least once a month and report periodically to the <a href="Public Works Committee-Advisory Committee of the Common Council">Public Works Committee Advisory Committee of the Common Council</a> and to the Mayor.
- 2. The Public Beautification Committee shall:
  - a. Study and analyze conditions, needs and problems in West Allis and recommend improvements in the quality or urban environment.
  - b. Help unite citizens toward a common goal of civic pride.
  - c. Prepare a program to continually improve the attractiveness of our City, thus encouraging the kind of neighborhood and community pride that is the best defense against blight and decay. [Ord. 6264, 10/29/1996; Ord. 6265, 10/29/1996]

Page 8 48

**SECTION 5:** <u>AMENDMENT</u> "2.49 Capital Improvement Committee" of the City Of West Allis Municipal Code is hereby *amended* as follows:

#### AMENDMENT

# 2.49 Capital Improvement Committee

- 1. Establishment. The Capital Improvement Committee is created to recommend, review and update a capital improvement program for the City.
- 2. How Constituted.
  - a. The Capital Improvement Committee shall consist of the following members.
    - i. The Mayor.
    - ii. A member of the Board of Public Works Public Works Committee.
    - iii. A member of the Administration and Finance Committee.
    - iv. A member of the Plan Commission.
    - v. Two (2) citizen members.
    - vi. The City Administrator.
    - vii. The Finance Director/Comptroller and Treasurer or their designees.
    - viii. The Director of Public Works or designee.
    - ix. The Director of Development Executive Director or designee.
    - x. The City Engineer or designee.
  - b. The member of the Board of Public Works Committee, the member of the Administration and Finance Committee, the member of the Plan Commission, and the two (2) citizen members shall be appointed by the Mayor. The member of the Administration and Finance Committee and the member of the Board of Public Works Committee shall be appointed annually. The citizen members shall be appointed for terms of three (3) years each. All appointments by the Mayor are subject to the confirmation of the Common Council.
- 3. Organization and Procedure.
  - a. The Chairman of the Committee shall be designated by the Mayor.
  - b. Meetings shall be held biannually in conjunction with the budget process, or more frequently, as necessary, at the call of the Chairman or a majority of the entire Committee. The meetings shall be held at a time and place specified by the Committee and shall be open to the public.
  - c. A quorum shall consist of six (6) members, and all official actions shall require a majority vote.
  - d. Written minutes shall be kept showing all action taken and recommendations made; the City Clerk shall provide staff for the Committee.
  - e. The Committee may adopt additional rules, not inconsistent herewith, for the transaction of its business.
- 4. Definitions.
  - a. "Capital Assets" are known as fixed assets and include land, land

Page 9 49

improvements, easements, buildings and improvements, equipment, technological software, capital leases, technology equipment, recycling and waste management equipment, parks and open spaces, infrastructure (streets, roads, alleys, bridges; tunnels; water, drainage and sewer systems; lighting systems, traffic control, underground conduit and wired communications), and other similar items that the Common Council may from time to time require.

- b. "Capital Equipment" means any single asset/single piece of equipment.
- c. "Capital Improvement Plan" or "Capital Improvement Program" means a plan/prioritization of capital projects and capital equipment, their costs, and methods of financing.
- d. "Capital Project" is a project for the construction, transformation, or renovation of permanent infrastructure.
- e. "Capital Outlay" means money spent to fund a capital project, also known as capital expenditures. It does not include incidental repair or maintenance of a capital asset.
- 5. Duties and Responsibilities. The Committee shall:
  - a. Annually, prior to September 1, develop and recommend a five-year capital improvement plan for submittal to the Common Council for action. The plan shall be based on capital project requests submitted by City departments and shall include items described under (5) below.
  - b. Establish criteria to determine the priority of requests including, but not limited to:
    - i. Risk to health, safety and environment and regulatory or mandated requirement.
    - ii. Existing asset condition, recurring maintenance and repair costs, and expected lifecycle.
    - iii. The effect of the request on the achievement of any goal in the City's strategic plan, comprehensive plan or other plans the Common Council has approved.
    - iv. The interrelationship of each capital program/project with other capital projects.
    - v. The capacity of the request to fit within funding and debt service targets as determined by the City's fiscal policies.
    - vi. Impact on City operational finances, including operational costs savings, revenue generation, etc. due to program or project completion and economic sustainability of the program or project.
    - vii. Purpose/reason for the program or project.
    - viii. Program or project encourages economic development/maintains or grows tax base.
    - ix. Program or project maintains or increases the level of efficiency of City services.
    - x. Environmental sustainability of the program or project.
  - c. Consider and report or recommend on such other matters as may be referred to it from time to time by the Common Council.
  - d. Oversee a park subcommittee for parks and open spaces within the City as

#### follows:

- i. The parks subcommittee shall investigate and make recommendations to the Capital Improvements Committee and/or the appropriate Common Council Committee concerning city parks and open spaces relating to administrative operation policies; rental programs, contracts, memorandums of understandings, guidelines, and fees; budget allocations, capital improvements, maintenance, repairs and construction; work with the various departments of the city and with the various state and federal agencies dealing with parks; and to make recommendations concerning the programs that it administers as they relate to this committee.
- ii. The parks subcommittee shall consist of the following members:
  - (1) Chair of Public Works Committee or member of Public Works Committee.
  - (2) City of West Allis Public Works Director or designee, who shall also serve as Chair (indefinite term as ex officio).
  - (3) One (1) representative of the West Allis West Milwaukee School District Recreation Department (indefinite term as ex officio).
  - (4) One (1) Member of the Capital Improvement Committee (whose term shall coincide with their Capital Improvement Committee Term).
  - (5) One (1) representative of the West Allis community (two-year term).
  - (6) The Mayor, or their designee (indefinite term as ex officio).
  - (7) The City Administrator, or their designee (indefinite term as ex officio).
- iii. The parks subcommittee may recommend to the Common Council or one of its committees adjustments to the fees and rates for use or rental of all or portions of parks and open spaces through a resolution to update the Fee Schedule.
- 6. Authority. The Capital Improvement Program shall include requests for capital assets, equipment and projects having a useful life of more than one year; and a cost of at least ten thousand dollars (\$10,000).
- 7. Reports.
  - a. Prepare status reports of the status of approved capital projects for submission to the Common Council as requested.
- 8. Committee Requests. All City departments and agencies shall cooperate with the Committee and provide assistance whenever the Committee so requests.

[Ord. O-2016-0019, 4/4/2016; Ord. O-2018-0024, 5/15/2018]

Page 11 51

**SECTION 6:** <u>AMENDMENT</u> "2.54 Legislative Committee" of the City Of West Allis Municipal Code is hereby *amended* as follows:

#### AMENDMENT

# 2.54 Legislative Committee

- 1. Purposes. The Committee shall have the following purposes:
  - a. To review and prepare recommendations relative to the City's official position on state and federal legislation, as well as state and federal administrative rules and policies.
  - b. To coordinate and monitor all City Department activities with respect to state and federal legislation, as well as administrative rules and regulations.
- 2. How Constituted. The Committee shall consist of five (5) members as follows: [Ord. O-2005-0010, 2/1/2005]
  - a. The Mayor, who shall serve as Chair.
  - b. The Chairperson of the Advisory Administration Committee, or his/her designee of another member of the Advisory Committee, who shall serve as Vice Chairperson. [Ord. O-2012-0018, 6/5/2012]
  - c. The City Administrator.
  - d. The City Attorney.
  - e. The Finance Director/Comptroller.
- 3. Appointments and Terms of Office. Appointments and terms of office are indefinite and follow the incumbency for the positions.
- 4. Organization and Procedure.
  - a. The City Administratorive Officer shall serve as Secretary to the Committee, being responsible for minutes, referrals, and communications.
  - b. The meetings shall be held regularly during State legislative sessions, at the call of the Chair or majority of the Committee.
  - c. A quorum shall consist of three (3) members and all official actions shall require a majority vote.
  - d. The Mayor, as Chair, shall be the official spokesperson on all state and federal legislation and rulemaking. The Mayor is authorized to testify and send written communications on behalf of the City, consistent with the official position of the Legislative Committee and/or Common Council.
  - e. Only upon specific delegation of such authority by the Mayor, Departments and Divisions of the City may testify and send written communications on behalf of the City, consistent with the official position of the Legislative Committee and/or the Common Council.
  - f. The Legislative Committee, in the conduct of its routine review of legislative and rulemaking matters, shall concentrate its focus on those items that are of significance to City policy and operations. [Ord. O-2015-0024, 4/7/2015]
  - g. When the City has no official position, when the City's official position is

Page 12 52

- unclear, or when time is of the essence, the Mayor shall confer with the Common Council President, or President's designee, and the Chair of the appropriate Common Council policy committee, and then testify and send written communications on legislation and rulemaking. The Mayor shall file a report with the Common Council monthly on such activity.
- h. The City Administrator shall provide a copy of the minutes of each Legislative Committee session to each Alderperson, but the minutes shall not be referred to the Common Council for action. Any Alderperson who wishes to take a stance differing from that taken by the Legislative Committee may do so. [Ord. O-2015-0024, 4/7/2015]
- i. The Committee may adopt additional rules, not inconsistent herewith, for the transaction of its business.

[Ord. 6277, 12/3/1996]

**SECTION 7:** <u>AMENDMENT</u> "2.67 Purchasing Procedures" of the City Of West Allis Municipal Code is hereby *amended* as follows:

#### **AMENDMENT**

# 2.67 Purchasing Procedures

- 1. Purchase Orders and Separate Written Contracts.
  - a. Except as may be permitted by Office rule, purchases must be completed on a preprinted purchase order form or by separate written contract. All such order forms and contracts, with the exception of contracts for professional services, must be signed by the Purchasing Office Supervisor or designee. Professional services contracts shall be signed by the department head charged with the responsibility for administration of any such contract.
  - b. All order forms and contracts shall be countersigned by the City Comptroller and approved as to form by the City Attorney. The Comptroller's signature certifies sufficient funds have been budgeted and are available for the purchase. A facsimile of the signatures of the City Comptroller and Attorney, adopted by such persons and approved by the Common Council, may be used in lieu of their personal signatures on preprinted order forms.
- 2. Compliance With Laws. In addition to the requirements of this section, the Office shall comply with all applicable federal, state and local laws, statutes, ordinances, rules, regulations and policies.
- 3. Payments. All payments for purchases shall be made in accordance with Sec. 2.65 of the RMC.
- 4. Records. The Office shall keep a complete and detailed record of all purchases, including orders issued, quotations received, basis for award and any and all information required for audit purposes. All such records shall be open to public

Page 13 53

- inspection and retained by the Office as required by law.
- 5. Written Specifications. When appropriate, the Office shall prepare, in consultation with the appropriate agency, written standards and specifications for the purchase of equipment, material, supplies and services. All such standards and specifications shall permit competition whenever practicable.
- 6. Amount of Purchase.
  - a. Purchases Under Five Thousand Dollars (\$5,000). Purchases of equipment, materials, supplies and services under five thousand dollars (\$5,000) shall be made pursuant to Office rules.
  - b. Purchases Over Five Thousand Dollars (\$5,000) But Less Than Twenty-Five Thousand Dollars (\$25,000). Purchases of equipment, materials, supplies and services that cost more than five thousand dollars (\$5,000) but less than twenty-five thousand dollars (\$25,000), shall be made by written, electronic or oral proposal, pursuant to Office rules. The award shall be made by the Office to the party who has submitted the lowest responsible and responsive proposal that is determined to be in the best interest of the City by the Office.
  - c. Purchases Twenty-Five Thousand Dollars (\$25,000) and Over. Purchases of equipment, materials, supplies and services that cost twenty-five thousand dollars (\$25,000) and over shall be made by written or electronic competitive bid or request for proposals. Requirements of the competitive process include:
    - i. Issuance of an invitation for bids or request for proposals with written standards and specifications and all contractual terms and conditions applicable to the purchase. All such invitations shall be approved as to form by the City Attorney.
    - ii. Advertising a request for bids or proposals by publishing a Class I notice, pursuant to Chapter 985 of the Wisconsin Statutes.
    - iii. A public, contemporaneous opening of bids or proposals at a predesignated time and place.
    - iv. Unconditioned acceptance of a bid or proposals without alteration, conditions, exceptions or corrections.
    - v. The award shall be made by the Common Council to the party who submits a responsible and responsive bid or proposal that is determined to be in the best interest of the City by the Common Council. When an award is not made on the basis of the lowest bid or proposal submitted, a complete statement of reasons therefor shall be made a part of the bid or proposal file.
    - vi. The Common Council may reject any and all bids or proposals submitted, waive technicalities and advertise for new bids, or otherwise proceed to make the purchase if, in its sole judgment, the best interests of the City will be served or otherwise promoted thereby.
    - vii. The Office may require, in connection with any particular purchase, that the parties submitting a bid or proposal be prequalified.
    - viii. The Office may obtain all necessary equipment, materials, supplies and services from intergovernmental entities, or in cooperation with

Page 14 54

- such entities or upon the same terms or conditions in other existing governmental contracts.
- d. Separation of Bids. For purposes of this section, the dollar amount of any purchase shall be determined by the estimated price of the total purchase. Equipment, supplies, materials and services for any one purpose or project may be purchased separately or in units, as determined by the Office to be in the best interests of the City. However, such separation of purchases may not be made for the sole purpose of avoiding the public bid requirement, as set forth herein, and shall be approved by the Common Council.
- 7. Exceptions to the Bid and Proposal Process: Purchases Over Five Thousand Dollars (\$5,000). Those items inappropriate for bid or proposal selection due to the nature of the items, time restraint or other factors, including sole source procurements, may be purchased by other methods upon the recommendation of the Office and approval of the Administration—and Finance Committee of the Common Council. The Office shall conduct negotiations, as appropriate, as to price, delivery and items. The Office shall maintain as a public record a written statement of reasons for the authorization to make any purchase under this section.

**SECTION 8:** <u>AMENDMENT</u> "3.05 Rules Of Procedure For Common Council" of the City Of West Allis Municipal Code is hereby *amended* as follows:

#### AMENDMENT

# 3.05 Rules Of Procedure For Common Council

- 1. Standing Committees. <del>[Ord. O-2006-0009, 2/7/2006; Ord. O-2007-0019, 6/5/2007; Ord. O-2013-0029, 6/18/2013; Ord. O-2014-0025, 5/20/2014; Ord. O-2018-0019, 5/15/2018]</del>
  - a. Standing Committees of the Common Council, and the number of Alderpersons assigned to each Committee shall be as follows:
    - i. Public Works Committee: five (5) members.
    - ii. Safety and Development Public Safety Committee: five (5) members.
    - iii. License and Health Committee Economic Development Committee: five (5) members.
    - iv. Administration and Finance Committee: five (5) members.
    - v. Advisory: five (5) members.
  - b. Appointments to Standing Committees. Appointments shall be made according to City of West Allis Policies and Procedures Policy No. 301, Committees of the Common Council.
  - c. Functional Responsibilities. Functional responsibilities are contained in City of West Allis Policies and Procedures Policy No. 301, Committees of the Common Council.
- 2. Committee Of The Whole. Any member of the Council may move to go into a

Page 15 55

- Committee of the Whole to consider and report on any matter pending before the Council. A majority vote of the Council shall be required to convene a Committee of the Whole. The President of the Common Council shall preside as Chair of the Committee. The Committee shall consider any matter referred to it and make written report and recommendations thereon to the Council.
- 3. Select Or Special Committees. Select or Special Committees may be provided for on motion or by resolution, designating the number and object and, unless otherwise ordered, shall be appointed by the Mayor or other presiding officer of the Council.
- 4. Decorum and Points of Order. [Ord. O-2011-0010, 3/15/2011]
  - a. The Mayor or other presiding officer shall preserve order and decorum, decide all questions of order and shall inform the Council, when necessary, on any point of order or practice. He/she may speak to points of order in preference to others and seek the advice of the City Attorney on such points of order or practice.
  - b. The Mayor or other presiding officer shall ensure that no signs, placards, banners, or other similar items are displayed in the Council chambers during a Council meeting. Any person failing to remove such items shall be considered to have caused a disturbance under Subsection 3.01(9) of the West Allis Revised Municipal Code.
- 5. Cameras, Sound Equipment And Lighting. Cameras and sound recording devices may be used in the Council Chambers, but only in such a manner as will cause a minimum of interference with or disturbance of the proceedings of the Common Council. Supplemental lighting for television, cable or video shall be used only with the exercise of extreme discretion in regard to the intensity and duration of such lighting with a view to creating the least amount of disturbance to the proceedings of the Council and the least amount of discomfort to members of the public in attendance.
- 6. Appealing Decisions Of Chair. Any member shall have the right to appeal from the decision of a presiding officer. No appeal shall be debatable and the appeal shall be sustained by a majority vote of the members present, exclusive of the presiding officer.
- 7. Introduction Of Matters To Council.
  - a. Alderpersons To Present. No business shall be considered by the Council unless presented by a member of the Council, a Standing Committee of Council or by a City Board, Commission or Committee. All matters shall be introduced in a manner consistent with this chapter.
  - b. Privilege Of Council Floor. The privilege of the floor of the Council shall be limited to members of the Council, except for public hearings and statements of citizens authorized in the order of Council business. Any member of the Council may yield the privilege of the floor to a City officer or employee or to a member of a City Board, Commission or Committee. The privilege of the floor may be granted to other persons upon approval of the Council.
  - c. New Matters. All communications, petitions, proposed resolutions, proposed ordinances and other papers addressed to or intended for the Council shall be sent to the Clerk who shall prepare and note on the file a brief statement of their contents.
- 8. Reference Of Ordinances, Resolutions, Communications, Etc.

Page 16 56

- a. All communications and petitions directed to the Common Council shall be referred to the appropriate Standing Committee. However, any unsigned or anonymous correspondence or any communication that does not concern the City as a municipal corporation or the operation of the City shall not be introduced and referred. When a question arises as to whether a communication should be introduced, the Clerk, in consultation with the Council president and the City Attorney, shall determine whether a matter shall be introduced. [Ord. O-2014-0076, 11/18/2014]
- b. Every ordinance, resolution, communication and every matter appropriating money or creating a charge against any City funds (excepting motions approving claims duly audited by the Comptroller) shall be referred to an appropriate Committee or Committees by the presiding officer and shall not be acted upon by the Council until reported back from the Committee. Such referral and report back may be conducted at the same Council meeting. Legal claims and process shall be referred directly to the City Attorney pursuant to Policy No. 801.
- c. Objections To Reference. Whenever any matter is referred by the presiding officer to any Committee, any member of the Council may object to its being so referred and may make a motion for some other proper disposition thereof. Whenever any matter is referred to any Committee which required reference, any member, at the time it is so referred, may move to have such matter referred to a different Committee than the one named.
- 9. Reports Of Committees; Second Reading.
  - a. Written Report. The Committee to whom a matter has been referred shall consider the same and submit a written report and recommendations thereon to the Council when it has completed its consideration or when requested by the Council. Upon the submission of the Committee report to the Council, the ordinance, resolution or other matter reported on by the Committee shall be read at length, if requested by any member of the Council.
  - b. Time For Report. If the matter referred is not disposed of by the Committee within a reasonable length of time, the Council may fix a time within which the committee shall make its report thereon to the Council. The City Clerk shall make a quarterly report of all matters pending before each Committee at the second regular Council meeting in January, April, July and October of each year for the preceding three (3) months.
  - c. Recall To Full Council. Whenever, in the judgment of the Council, the Committee having a matter in charge has failed to report thereon with due diligence, the Council may at any meeting recall any matter referred to such Committee and refer the same to another or Special Committee or take other appropriate action. The Council may designate a time within which any Committee having a matter in charge shall report thereon and may, if the circumstances warrant such action, extend such time.
- 10. Procedure On Veto. Objections of the Mayor to any act (ordinance, resolution, motion) of the Council shall be presented to the Council attached, in the case of an ordinance or resolution, to the act of the Council to which objection is made. The written

Page 17 57

objections of the Mayor shall be treated as a communication. For the act of the Council to which such objections have been made to become effective, a vote by seven (7) members of the Council shall be required in favor of a motion that the act be made effective, notwithstanding the objections of the Mayor.

# 11. Council Agenda.

- a. Regular Agenda. The City Clerk shall prepare a written agenda in advance of each meeting of the Common Council. This regular agenda shall contain an itemized listing, in the form provided herein, of all new matters to be introduced and all Committee reports to be acted upon by the Common Council. The regular agenda for each scheduled meeting of the Common Council shall be closed at 5:00 p.m. on the third working day prior to the day of the meeting. The agenda shall be available to the entire Council, staff, the press and the public forty-eight (48) hours in advance of each Council meeting.
- b. Supplemental Agenda. Following preparation of the regular agenda, additions to it may be prepared as a supplemental agenda. No supplemental agenda for any meeting of the Common Council shall be prepared by the City Clerk unless authorized by the Mayor or an Alderperson. The supplemental agenda, when authorized, shall be in the form of the original Council agenda. A twenty-four hour notice shall be given for supplemental agendas. However, if twenty-four (24) hours is impossible due to an emergency situation or impractical due to some overwhelming consideration, a minimum of at least two (2) hours must be given. Proper notice of all supplemental agendas must be provided to the City's official newspaper and any news media requesting it, as well as Alderpersons and appropriate City officials.

# c. New Matters.

- i. New matters shall be placed on the agenda by listing the summary statements attached to each item with notations for the proposed reference thereof. All or any of such items may, upon adoption of a motion to approve the proposed reference or upon order of the presiding officer in the absence of such motion, be referred as indicated upon such agenda without separate reading of each item, in full or by summary, by the Clerk
- ii. Any member of the Common Council, upon request and without motion, shall obtain separate consideration of one or more new items upon such agenda for the purpose of having such items read at length by the City Clerk or his/her designee or to request or move for a different referral or to put any motion relating thereto authorized by the rules of the Council.

# d. Committee Reports.

i. The reports and recommendations of each Committee on all items upon which it has completed its consideration, and which are to be included on the agenda, shall be prepared in cumulative written form and submitted to the Clerk in advance of the next succeeding meeting of the Council. All such written reports shall contain an itemized

Page 18 58

- summary of each matter to be reported on, shall contain the Committee's recommendation thereon and shall show, for each matter, the Committee vote thereon. Reports and recommendations of the Committees shall be signed by the Chair on behalf of the Committee's action or, in the absence of the Chair, the Vice Chair or Acting Chair shall sign. Official voting shall be recorded.
- ii. The Council may act upon the entire Committee report upon motion to adopt, or at the request of any member, without motion, shall separately consider any item. Upon consideration of such written committee report by the Council, a motion to adopt any or all of the items upon such report within the scope of the motion, including the passage of an ordinance or the adoption of a resolution, and also including any amendments or substitutions to such ordinance or resolution recommended by the committee and contained upon such report.
- iii. No Committee shall be precluded from orally presenting any or all of its report and recommendations to the Council on any matters.
- iv. The Committee may act on any of the Council agenda items during the recess meetings and report them out as a recess meeting Standing Committee report.
- e. Items on the regular and supplemental agenda may be deleted or corrected upon motion and action by the Council prior to and/or as a part of the approval to establish the agenda for that meeting.
- 12. Comments From Members Of Committees. In case all the members of any Committee required or entitled to report on any subject referred to them cannot agree upon a report, any member of the Committee may express his/her views accordingly.
- 13. Roll Call Vote.
  - a. On Ordinances And Appropriations. On adoption of all ordinances and those resolutions, reports of Committees, regulations or other matters, appropriating moneys or creating any charge against any of the funds of the City, renewing taxes, renewing the appropriation of moneys or releasing, discharging or commuting a claim or demand of the City, the question shall be taken by call of the roll and shall be passed or adopted by a majority vote of all members of the Council.
  - b. On City Officers. When voting for any City officer or on the confirmation of an appointment, the voting shall be by call of the roll.
  - c. On Other Matters. On any other matter, it shall be in order to call for the ayes and noes, unless a roll call be requested by a member of the Council.
  - d. Vote To Be Recorded. All roll call votes shall be duly entered in the journal by the Clerk or his/her designee.
  - e. Call Of The Vote. The Clerk or his/her designee shall call the roll at each meeting in a descending alphabetical sequence commencing in order and continuing at each subsequent meeting with the next name in such order and ending with the name of the member who voted first at the preceding meeting.
- 14. Members Who Shall Vote. Every member, when a question is put, shall vote, unless

- the Council shall, for special cause, excuse him/her; but, it shall not be in order for a member to be excused after the Council has commenced voting.
- 15. Tie Vote; Mayor To Vote. The Mayor shall not vote, except in the case of a tie vote in the Council, when he/she shall cast the deciding vote.
- 16. Stating Of Motions Before Debate. When a motion is made, it shall be stated by the presiding officer or read by the Clerk or his/her designee, previous to debate, upon request of any member.
- 17. Recognition For Debate. Whenever a member is to speak in debate or deliver any matter to the Council, he/she shall address himself/herself to the presiding officer and confine his/her remarks to the question under debate and avoid personalities.
- 18. Presiding Officer To Name First To Speak. When two (2) or more members seek recognition at the same time, the presiding officer shall name the member who is first to speak.
- 19. Member May Speak Twice. No member shall speak more than twice on any question, except by leave of the Council.
- 20. Motions In Order During Debate. When a question is under debate, no motion shall be received except:
  - a. To adjourn.
  - b. To lay on the table.
  - c. For the previous question.
  - d. To postpone to a certain day.
  - e. To commit to a Standing Committee.
  - f. To commit to Select Committee.
  - g. To amend.
  - h. To postpone indefinitely.

These several motions shall have precedence in the order in which they stand in this rule.

- 21. Motions To Adjourn; Lay On Table. A motion to adjourn shall always be in order; and, a motion to adjourn, to lay on the table and call for the previous question shall be decided without debate.
- 22. Motion For Reconsideration. It shall be in order for any member voting in the majority to move for a reconsideration of the vote on any question at the same or next succeeding meeting. A motion to reconsider being put and lost shall not be renewed.
- 23. Division Of The Question. Any member may call for a division of the question when the same can be separated into two (2) or more distinct propositions.
- 24. Moving Previous Question. Any member desirous of terminating the debate may call the previous question, when the question to be announced by the presiding officer shall be: "Shall the main question now be put?" Such motion shall be decided without debate. If a majority of the members present vote in the affirmative, the main question shall be taken without further debate and its effect shall be to put an end to all debate and bring the Council to a direct vote, first upon the pending amendment, if any, and then upon the main question.
- 25. Accounts To Be Audited And Verified. Every account presented to the Council to be

audited shall be verified, as provided by law, and shall not be allowed or directed to be passed until it shall have been examined and certified as correct by the Committee on Administration & Finance, which shall be composed of five (5) members, and reported and audited by the Council.

## 26. Call Of The House.

- a. When Made. Any three (3) members of the Common Council may make a call of the house and require absent members to be sent for. A call of the house may only be used to establish a quorum.
- b. Putting Question On Call Of House. On a call of the house being moved, the presiding officer shall say: "It requires three (3) members to order the call of the house," and if three (3) or more shall agree, the call shall thereby be ordered.
- c. Doors To Be Closed. The officer acting as sergeant-at-arms shall close the doors and no member shall be allowed to leave the room.
- d. Absentees, How Brought In. The Clerk or his/her designee shall immediately call the roll and shall furnish a list of the absentees without leave to the sergeant-at-arms, who shall forthwith proceed to find and bring in such absentees.
- e. Procedure While Under Call. While the Council is under call, no business shall be transacted except to receive and act on the report of the sergeant-at-arms, and no other motion shall be in order except to adjourn and motion to suspend further proceedings under the call, which motions shall be determined by ayes and noes and the motion to suspend further proceedings under the call shall not be adopted unless a majority of the members elect to vote in favor thereof, but a majority of those present may adjourn.
- f. Call Raised When Absentees Present. When the sergeant-at-arms shall report that all who were absent without leave are present, the call shall be at an end and the business or motion pending at the time the call was made shall be proceeded with.
- 27. Quorum. The quorum for the Council shall be seven (7) Alderpersons.
- 28. Voting. A simple majority of those present constituting a quorum shall be necessary to take action. A minimum of seven (7) members voting aye or nay is required for official action. A member voting present on any action shall not be included when counting a quorum for that item.
- 29. Suspension Of Rules. These rules may be suspended by a vote of not less than seven (7) members of the Council. Unless unanimous consent is given, the vote on suspension shall be by vote on call of the roll.
- 30. Robert's Rules Of Order. The rules of parliamentary practice set forth in Robert's Rules of Order Newly Revised shall be the standard in all cases, to which they are applicable, and in which they are not inconsistent with these rules.
- 31. Motion to Place on File. Such a motion shall mean to take no action on the matter (other than that which may be appended to the motion) and to remove the matter from the Common Council agenda permanently. [Ord. O-2016-0015, 3/1/2016]
- 32. Exclusion of Certain Members from Certain Closed Session Committee Meetings. Pursuant to the authority set forth in Section 19.89, Wis. Stat., no member who has a

Page 21 **61** 

- claim or pending/threatened litigation against the City, or a pending quasi-judicial matter to be decided by the City may appear at a closed session of the Standing Committee, Committee of the Whole, or other select or special committee where the member's claim, pending/threatened litigation, or matter will be discussed. If more than one matter is being discussed during a closed session, this exclusion applies only to the portion of the closed session related to the discussion of the member's claim, pending/threatened litigation, or matter. '
- 33. Appearing Remotely. With the consent of the presiding officer of any governmental body subject to open meetings laws, an official may attend a meeting of that governmental body using telephonic or video conferencing. The type of technology used shall display or project the official's voice and image, if any, so any person who wishes to observe the proceedings is reasonably able to do so. The official appearing under this provision may participate to the same extent as though the official was appearing in person.

**SECTION 9:** <u>AMENDMENT</u> "3.4 Financial Disclosure" of the City Of West Allis Municipal Code is hereby *amended* as follows:

#### AMENDMENT

#### 3.4 Financial Disclosure

- 1. Officials. A statement of economic interest shall be filed with the Board by each official and individual who is a candidate for any elective City office, unless that person is required to file a statement of economic interests under Wis. Stat. 19.44(1).
- 2. Spouses. Any official or candidate required to file a statement of economic interest by subsection (a) shall also file a statement of economic interest on behalf of his or her spouse, to the best of the official's or candidate's knowledge, information and belief.
- 3. Filing requirements. Officials and candidates required to file under subsection (a) shall file statements of economic interest with the Board as follows:
  - a. Any candidate for elective City office shall file a statement of economic interest at the time of filing nomination papers. The information contained on the statement shall be current as of the date of filing nomination papers.
  - b. Any newly appointed or employed City official shall file a statement of economic interest within thirty (30) days after the commencement of appointment or employment. The information on the statement shall be current as of the date he or she assumes office or commences employment.
  - c. Each individual who, in January of any year, is an official required to file, shall file a statement of economic interest no later than April 30 of that year. The information contained on such statement shall be current as of the preceding December 31.
  - d. If an individual required to file has failed to file a statement of economic interest within the required time, no salary or compensation may be paid to

Page 22 62

- such official until he or she files the required statement. The Board shall officially inform the <u>Finance Director/Comptroller Director of Administration</u> and Finance when it has determined that an official's salary or compensation should be withheld.
- e. If a candidate for elective City office fails to file a statement of economic interest within the required time, the candidate's name shall be omitted from the election ballot.
- f. The Board may, for good cause, grant to an official an extension of time to file a statement of economic interest not to exceed sixty (60) days from and after the filing date. An extension of time to file may only be considered upon application made to the Board prior to the filing date.
- 4. Disclosure. Whenever a dollar amount is required to be reported on a statement of economic interest, it shall be sufficient to report whether the amount is not more than fifty thousand dollars (\$50,000) or more than fifty thousand dollars (\$50,000).

**SECTION 10:** <u>AMENDMENT</u> "3.01 Council Meetings" of the City Of West Allis Municipal Code is hereby *amended* as follows:

#### **AMENDMENT**

# 3.01 Council Meetings

- 1. Regular Meetings. Regular meetings of the Common Council of the City of West Allis shall be held at the Council Chambers in the City Hall or such other place as the Common Council may designate on the first and third Tuesdays of each month or such other days that the Common Council may agree upon. The time of the Common Council meeting shall be established by the Common Council at its convenience. Public hearings may be taken up out of the regular order of business. Following a regular City election, the new Council shall first meet on the third Tuesday of April.
- 2. Special Meetings. Special meetings of the Common Council may be called by the Mayor (or in his/her absence, by the President of the Council), at such time as he/she may appoint, by written notice of the purpose and time thereof, to each member delivered to him/her personally or left at his/her usual abode, at least six (6) hours before the meeting. Upon petition of five (5) or more members of the Council, the Mayor (or in his/her absence, the President of the Council) shall call a special meeting of the Common Council. No other business shall be considered or transacted at any special meeting other than that for which the special meeting was called.
- 3. Adjournments. Any regular or special meeting may be adjourned by a majority of the members present.
- 4. Meetings Shall Be Public. All meetings of the Council shall be open and public and all of its procedure shall be recorded by the City Clerk, or under his/her authorization, in record books kept for that purpose.

Page 23 63

- 5. Call To Order. "The Mayor or President or Acting President of the Council (as the case may be) shall promptly call each meeting of the Council to order at the hour fixed for the holding of such meeting."
  - The direct line of succession and order shall be as follows: Chairpersons of the Administration & Finance Committee Chairpersons of the Board of Public Works Committee Chairpersons of the Public Safety & Development Committee Chairpersons of the Economic Development License & Health Committee Chairpersons of the Advisory Committee
- 6. Roll Calls And Quorum. Before proceeding to business, the roll of the members of the Council shall be called alphabetically, and the names of those present and those absent shall be recorded in the proceedings of the Council. Seven (7) members of the Council, or any greater number, shall constitute a quorum for transaction of business; but, a lesser number can adjourn and shall have the power to compel the attendance of absent members. The Mayor shall not be counted in determining whether a quorum is present.
- 7. Attendance; Leave Of Absence. No member of the Council, the City Clerkor his/her designee, or other City official, Chief of Police or police officer, whose duty it shall be to attend, shall absent himself/herself from the meetings of the Council, unless for illness or other good cause.
- 8. Committee Members To Remain At Meeting. No members of any Committee shall, during a meeting of the Council, have the privilege of absenting themselves from such meeting by reason of membership in such Committee, except by special leave then given.
- 9. Disturbance; How Suppressed. Whenever any disturbance or disorderly conduct shall occur in the Council Chambers or rooms or halls adjacent thereto, the Mayor or other presiding officer of the Council shall have power and authority, with the aid of the Chief of Police, or other police officer in attendance upon the meeting of the Council, to cause the same to be cleared of those persons, as required or authorized by law.
- 10. Notice Of Meetings. Notice of meetings of the Common Council shall be given in accordance with the Open Meetings Law, Subchapter V, Chapter 19, Wisconsin Statutes.

[Ord. 6386, 2/17/1998; Ord. 6527, 8/1/2000; Ord. O-2003-0039, 6/3/2003; Ord. O-2003-0071, 11/18/2003]

**SECTION 11:** <u>AMENDMENT</u> "3.015 Council President" of the City Of West Allis Municipal Code is hereby *amended* as follows:

AMENDMENT

3.015 Council President

Page 24 64

- 1. Selection And Duties. The Council, at its first meeting subsequent to the regular election and qualification of new members, shall, after organization, choose from its members a President who, in the absence of the Mayor, shall preside at meetings of the Council and, during the absence or inability of the Mayor, shall have the power and duties of the Mayor, except that he shall not have power to approve an act of the Council which the Mayor has disapproved by filing objections with the Clerk. He shall, when so officiating, be styled "Acting Mayor."
- 2. Successor In Office. In the event the President of the Common Council is unable to act or perform any of his duties because of illness, other disability or absence from the City, by a direct line of succession and in the order herein set forth, the persons elected or appointed to the following offices or positions shall act as President of the Common Council and have and exercise the powers and discharge all of the duties of the President of the Common Council, until such time as the President of the Common Council shall resume his duties and, while so acting as President of the Common Council, such person shall be styled as "Acting President of the Common Council"; provided, that if any person lower on the list of succession or order, as herein set forth, shall be exercising such powers and discharging such duties and a person higher on the list of succession or order shall become available to serve, such powers and duties are forthwith vested in the person higher on the list or order. "The direct line of succession and order shall be as follows: {Ord. 6527, amend, 8/1/2000}

Chairpersons of the Administration & Finance Committee Chairpersons of the Board of Public Works Committee Chairpersons of the Public Safety & Development Committee Chairpersons of the Economic Development License & Health Committee Chairpersons of the Advisory Committee"

- 3. Vacancy. In the event of the death or resignation of the President of the Common Council, or his succession to the office of the Mayor in the case of a vacancy in the office of the Mayor, the Common Council shall, at the next meeting after the occurrence of such event, elect a successor to fill the office of President of the Common Council, who shall preside over their meetings for the remainder of the term of office to which members of the Common Council were elected.
- 4. Vacancy In The Office Of The Mayor. In the event of a vacancy in the office of the Mayor, as set forth in sec. 17.03 of the Wisconsin Statutes, the President of the Common Council shall succeed to the office of the Mayor until a new Mayor is elected and qualified. A new Mayor shall be elected for the residue of the unexpired term on the first Tuesday of April next after the vacancy happens, in case it happens no later than December 1, preceding the first Tuesday in April; but, if the vacancy happens after December 1, preceding the first Tuesday in April, before such date, then the successor shall be elected on the first Tuesday in April of the next ensuing year, but no election to fill a vacancy in such office may be held at the time of holding the regular election for that office. The provisions of this subsection are subject to sec. 9.10 of the Wisconsin Statutes.
- 5. Selection of Council President. Following the election of a new Common Council and in the event of a vacancy in the office of Council President, the following procedure shall be used to select the Council President: [Ord. O-2016-0026; 5/3/2016]

Page 25 65

- a. The Common Council shall meet as a Committee of the Whole to select the Council President.
- b. The meeting shall be open.
- c. The City Clerk or his/her designee shall chair the meeting but shall not vote and shall be governed by a majority vote of the Committee of the Whole on all procedural matters.
- d. The City Clerk shall ask for nominations and after alderpersons cease putting forth nominations, shall ask one time if there are any other nominations. Alderpersons may then make any further nominations and upon no additional response, nominations shall be closed.
- e. Balloting shall be open unless it is moved and seconded that balloting be by secret ballot pursuant to Section 19.88(1) of the Wisconsin Statutes and a majority vote to have secret balloting.
- f. A majority of all members shall be required to elect the Council President. In case of a tie vote or where a member fails to attain a majority vote, voting shall continue until a member attains a majority.

**SECTION 12:** <u>AMENDMENT</u> "7.035 Noise Control Regulations" of the City Of West Allis Municipal Code is hereby *amended* as follows:

### **AMENDMENT**

## 7.035 Noise Control Regulations

- 1. Statement of Purpose. The City of West Allis recognizes that excessive noise and vibration are serious threats to the public health and welfare, public safety, quality of life and property values. Current science and technology permit abatement of noise and vibration sources which were not available in the past. Therefore, it is the policy of the City to prevent and abate excessive noise and vibration which may jeopardize the public health, safety or welfare or which would cause harm to property values or which would impair the quality of life within the City.
- 2. Definitions. All terminology used in this section, not defined below or elsewhere within the West Allis Revised Municipal Code, shall be given the definitions provided by applicable publications of the American National Standards Institute (hereinafter "ANSI") or its successor body.
  - a. "A-Weighted Sound Level" means the sound pressure level in decibels as measured on a sound level meter using the "A" weighting network. The level so read is designated as db(A) or dB(A).
  - b. "Ambient Noise" means the sound level of the all-encompassing sound associated with a given environment, being usually a composite of sounds from many sources from near and far.
  - c. "Authorized Emergency Vehicle" means the definition of this term as set forth in Sec. 340.01(3), Wis. Stats., and any subsequent modification, revision, or

Page 26 66

- amendment of that term as set forth in that section of the Wisconsin Statutes.
- d. "Commercial District" means any area of the City designated on the official West Allis Zoning Map, pursuant to Chapter **12** of this Code, as C-1, C-2, C-3, C-4, or PDD-2.
- e. "Construction" means any activity necessary or incidental to the erection, demolition, assembling, altering, installing, repairing or equipping of buildings, roadways, or utilities, including land clearing, grading, excavating and filling.
- f. "Day" means the hours between 7:00 a.m. and 9:59 p.m.
- g. "dB(A)" means the symbol designation of a noise level, reported in decibels, using the A-weighting network of a sound level meter, as defined in ANSI S1.4, Specification for Sound Level Meters. For example, noise will be reported as seventy-two (72) dB(A). For purposes of this section, the noise shall be measured using the slow exponential time weighting characteristic of the sound level meter unless otherwise noted.
- h. "Decibel" means a unit of measure of the volume of a sound.
- i. "Emergency Work" means short-term operations which are necessary to protect the public health, safety and welfare of the citizens, including emergency utility and public works operations.
- j. "Impulse Noise" means any sound of short duration, usually less than one (1) second, with an abrupt increase, rapid decay, and a peak value that exceeds the ambient noise level by more than ten (10) dB(A). Examples of sources of impulse noise include explosions, drop forge impacts, and the discharge of firearms.
- k. "Manufacturing District" means any area of the City designated on the official West Allis Zoning Map, pursuant to Chapter **12** of this Code, as M-1.
- l. "Maximum Sound Level" (hereinafter "Lmax") means the maximum sound level over a measurement interval determined by using a sound level meter set to "fast" response time.
- m. "Motor Vehicle" means any vehicle, including a combination of two (2) or more vehicles or an articulated vehicle, that is self-propelled, except a vehicle operated exclusively on a rail.
- n. "Night" means the hours between 10:00 p.m. and 6:59 a.m.
- o. "Noise Disturbance" means any sound or vibration which:
  - i. May disturb or annoy reasonable persons of normal sensitivities; or
  - ii. Causes, or tends to cause, an adverse effect on the public health and welfare; or
  - iii. Endangers or injures people; or
  - iv. Endangers or injures personal or real property.
- p. "Person" means any individual, association, partnership, joint venture, company, or corporation.
- q. "Place of Public Entertainment" means any building that is open to the public for entertainment purposes.
- r. "Plainly Audible Sound" means any sound for which the information content is unambiguously communicated to the listener, such as, but not limited to,

Page 27 67

- understandable speech, comprehension of whether a voice is raised or normal, repetitive bass sounds, or comprehension of musical rhythms, without the aid of any listening device.
- s. "Power Tool" means any device powered mechanically, by electricity, by gasoline, by diesel fuel, or by any other fuel, which is intended to be used, or is actually used for, but shall not be limited to, the performance of such functions as cutting, nailing, stapling, sawing, vacuuming or drilling.
- t. "Real Property Boundary" means an imaginary line along the ground surface and its vertical extension which separates the real property owned by one person from that owned by another person, but not including intra-building real property divisions.
- u. "Residential District" means any area of the City, designated on the official West Allis Zoning Map, pursuant to Chapter **12** of this Code, as RE, RA-1, RA-2, RA-3, RA-4, RB-1, RB-2, RC-1, RC-2, or PDD-1.
- v. "Root Mean Square" (hereinafter "RMS") means the square root of the mean-square value of an oscillating waveform, where the mean-square value is obtained by squaring the value of amplitudes at each instant of time and then averaging these values over the sample time.
- w. "Sound" means a temporal and spatial oscillation in pressure, or other physical quantity, in a medium resulting in compression and rarefaction of that medium and which propagates at finite speed to distant locations. The description of sound may include any characteristics of such sound, including duration, intensity, and frequency.
- x. "Sound Level Meter" means an instrument, either Type I or Type II, as defined by the most current ANSI specifications. A sound level meter for purposes of this section shall contain at least an A-scale and both fast and slow response.
- y. "Sound Pressure" means the instantaneous difference between the actual pressure and the average or barometric pressure at a given point in space as produced by sound energy.
- z. "Sound Reproduction Device" means any device, instrument, mechanism, equipment or apparatus for the amplification of any sounds from any radio, computer, stereo, CD player, musical instrument, television, loudspeaker or other sound-making or sound-producing device or any device or apparatus for the reproduction or amplification of the human voice or other sound.
- aa. "Stationary Noise" means noise the source of which is either affixed to or operated upon a fixed point of land, building, or other real property.
- ab. "VdB" means the vibration level as measured in decibels. The reference velocity in the United States is one (1) micro-inch per second. It is calculated as  $VdB = 20 \times log10(v / (1 \times 10-6 in./sec.))$ , where "v" is the RMS velocity amplitude, calculated as the average of the squared amplitude of the vibration, measured in inches per second.
- ac. "Vibration" means a temporal and spatial oscillation of displacement, velocity, and acceleration in a solid material.
- ad. "Vibration Velocity Level" (hereinafter "Lv") means ten (10) times the

Page 28 68

common logarithm of the ratio of the square of the amplitude of the RMS vibration velocity to the square of the amplitude of the reference RMS vibration velocity.

- 3. Scope and Enforcement. This section, in addition to other ordinances and statutes, shall apply to the control of noise and vibration originating within the City of West Allis. The West Allis Health Department is the primary agency responsible for the enforcement of this section, and the West Allis Police Department may also enforce the provisions of this section. The City of West Allis's policy is to comply with this section in its own operations and in the operations of its contractors and subcontractors.
- 4. Determining Sound Levels. Sound levels shall be measured using the following procedures:
  - a. All persons conducting sound measurements to assess compliance with this section must be trained in the current techniques and principles of sound measurement equipment and instrumentation.
  - b. Sound level shall be measured with a Type 1 or Type 2 sound level meter that shall, as a minimum standard, conform to the specifications of ANSI S1.4-1983 (Revised 2001) with Amendments S1.4A-1995 for Type 1 or Type 2 sound level meters and be capable of both fast and slow meter response.
  - c. The following steps must be followed when preparing to take sound level measurements:
    - i. The sound level meter manufacturer's specific instructions for preparation and use of the sound level meter shall be followed.
    - ii. The sound level meter shall be calibrated periodically, in accordance with the manufacturer's instructions.
    - iii. When outdoor measurements are taken, a windscreen shall be placed over the microphone of the sound level meter in accordance with the manufacturer's instructions.
    - iv. The sound level meter shall be placed at an angle to the sound source, as specified by the manufacturer's instructions, and placed at least four (4) feet above the ground. The meter shall be placed so as not to be interfered with during the taking of sound measurements.
    - v. Impulsive noise shall be measured with the sound level meter set for fast meter response; all other noise shall be measured with the sound level meter set for slow meter response.
    - vi. All sound level measurements shall be made using an "A" weighted network of the sound level meter.
- 5. Determining Vibration Levels. Vibration levels shall be measured using the following procedures:
  - a. All persons conducting vibration measurements to assess compliance with this section must be trained in the current techniques and principles of vibration measurement equipment and instrumentation.
  - b. The instrument manufacturer's specific instructions for preparation and use of the instrument shall be followed.
- 6. Maximum Permissible Sound Levels.
  - a. General Limitations. Except as enumerated in Subsection (8) of this section

Page 29 69

below, in the following zoning districts, the noise emitted from any source of stationary noise shall not exceed the following dB(A) limits at any point beyond one hundred twenty-five (125) feet outside of the real property boundary of the source of the stationary noise or beyond one hundred twenty-five (125) feet of the noise source on public property:

Sound Pressure Level			
Zone	Time	Decibel (dB(A) Level	
Residential, Park District	10:00 p.m. to 6:59 a.m.	55 dB(A)	
	7:00 a.m. to 9:59 p.m.	65 dB(A)	
Commercial, Manufacturing	10:00 p.m. to 6:59 a.m.	60 dB(A)	
	7:00 a.m. to 9:59 p.m.	70 dB(A)	

- b. A reduction of five (5) dB(A) will apply to each of the limitations set forth under Subsection (6)(a) for all impulse noises.
- c. When the ambient level is two (2) dB(A) or more above a noise limitation, a source may add no more than three (3) dB(A) to the ambient level.
- 7. Public Nuisance. Excessive noise and vibration, as defined in this section, is hereby deemed and declared to be a public nuisance and may be subject to summary abatement procedures, as provided in Section 7.03(3) and Section 18.04 of this Code. Such abatement shall be in addition to administrative proceedings, forfeitures, and penalties provided in this section.
- 8. Noise Disturbance Prohibited. No person shall make, continue, or cause to be made or continued, any noise disturbance. No person shall make, continue, or cause to be made or continued any noise which exceeds the noise limitations as set forth in this section.

Unamplified, noncommercial public speaking and public assembly activities conducted at conversational voice levels on any public property or public right-of-way shall be exempt from the operation of this article if such sound is not plainly audible beyond one hundred fifty (150) feet or does not infringe on the legitimate rights of others.

- a. Sound Reproduction Devices. No person shall operate, play, or permit the operation of or playing of any sound reproduction device at night that is plainly audible across a real property boundary. No person shall operate, play, or permit the operation of or playing of any sound reproduction device during the day that is plainly audible from one hundred fifty (150) feet beyond the real property line of the premises from which it emanates or from the source if located in a public street, public park, or other public place.
- b. Sound Amplification Device. No person shall use or operate any sound amplification device, loudspeaker, public address system, or similar device at

Page 30 **70** 

- night that is plainly audible across a real property boundary. No person shall use or operate any sound amplification device, loudspeaker, public address system, or similar device during the day that is plainly audible at a distance of one hundred fifty (150) feet.
- c. Loading and Unloading. No person shall load, unload, open, close, or otherwise handle boxes, crates, containers, building materials, garbage cans, or similar objects at night, in a manner that is plainly audible across a real property boundary.
- d. Domestic Power Tools. No person shall operate or permit the operation of any mechanically powered saw, drill, sander, grinder, lawn or garden tool, leaf blower, or similar device at night.
  - i. This subsection does not apply to snowblowers being used to remove snow that has fallen within the past twenty-four (24) hours.
- e. Tampering. No person shall remove or render inoperative any noise control device, element of design, or noise label of any product other than for the purpose of maintenance, repair, or replacement; no person shall modify or replace any noise control device to increase the sound pressure level of the device.
- f. Multifamily dwellings. No person shall make, continue, or cause to be made or continued any noise disturbance at night that is plainly audible in another occupied space within any multifamily dwelling within the real property boundary.
- g. Places of Public Entertainment. No person shall operate, play or permit the operation or playing of any sound reproduction device, sound amplifier, or similar device, or any combination thereof, which produces, reproduces, or amplifies sound in any place of public entertainment at a sound level greater than one hundred (100) dB(A), as read by the slow response on a sound level meter at any point that is normally occupied by a customer, unless a conspicuous and legible sign which is at least two hundred twenty-five (225) square inches in area is placed outside such place, near each public entrance, stating: "WARNING: SOUND LEVELS WITHIN MAY CAUSE PERMANENT HEARING IMPAIRMENT."
- h. Train Warning Devices. No person owning or operating any railroad, or any of its agents and employees, shall cause the ringing of any bell or the blowing of any whistle or horn within the City limits on any locomotive under his/her control, except in the event of an emergency to avoid an impending accident or where otherwise permitted by state or federal law.
- i. Motor Vehicles.
  - i. Light Motor Vehicles. No person shall create or cause or permit noise levels from the operation of any motor vehicle of ten thousand (10,000) pounds' gross vehicle weight rating or less, including but not limited to passenger automobiles, light trucks or motorcycles, in excess of eighty (80) dB(A) at any location within the corporate limits of the City of West Allis. Measurement shall be made at a distance of fifteen (15) feet or more from the closest approach of the vehicle.

Page 31 **71** 

ii. Heavy Motor Vehicles. No person shall create or cause or permit noise levels from the operation of any motor vehicle of more than ten thousand (10,000) pounds' gross vehicle weight rating in excess of eighty-six (86) dB(A) in a zone with a speed limit of more than thirty-five (35) miles per hour. Measurement shall be made at a distance of fifty (50) feet from the closest approach of the vehicle in use.

# iii. Stationary Testing.

- (1) Light Motor Vehicles. Motor vehicles of ten thousand (10,000) pounds' gross vehicle weight rating or less shall not exceed ninety-five (95) dB(A) at twenty (20) inches in a stationary run-up test. Such tests shall conform to the Society of Automotive Engineers Recommended Practices SAE J1169, a copy of which is on file in the office of the Health Commissioner.
- (2) Heavy Motor Vehicles. Motor vehicles of more than ten thousand (10,000) pounds' gross vehicle weight rating shall not exceed eighty-eight (88) dB(A) measured at fifty (50) feet in a stationary run-up test. Stationary run-up tests shall conform to the Society of Automotive Engineers SAE Standard J366b, a copy of which is on file in the office of the Health Commissioner.
- j. Refuse Collection Vehicles and Compacting Equipment.
  - i. No person shall collect refuse or permit the collection of refuse with a refuse collection truck at night.
  - ii. No person shall operate or permit the operation of the compacting equipment mechanism of any motor vehicle which compacts refuse at night.
- k. Vibration. No person shall operate or permit the operation of any device or combination of devices that creates vibration which exceeds the amounts listed in the table below, as measured at or across a real property boundary of the premises from which it emanates or from the source if located in a public street, public park, or other public place.

<b>Event Frequency</b>	Lv (VdB)
Frequent (more than 70 events per day)	72
Occasional	75
Infrequent (less than 30 events per day)	80

- 9. Exemptions. The provisions of this section shall not apply to the following:
  - a. The emission of sound for the purpose of alerting persons to the existence of an emergency, or the emission of sound in the performance of emergency work, or the emission of sound brought about by emergency conditions where

Page 32 **72** 

- such sound is a byproduct of activities necessary for the preservation of public safety or the protection of the health, safety and welfare of any person or property.
- b. Warning devices necessary for the protection of public safety, the emission of any noise necessary for the protection of the health, safety, or welfare of person or property or to any noise which is either necessary or required by law.
- c. The operation of authorized emergency vehicles.
- d. Public works projects, at or adjacent to the construction site, as authorized by the United States government, the State of Wisconsin, and/or other political subdivisions.
- e. Limited Exemptions for Construction Noise. The provisions of this section shall not apply to equipment used in commercial construction activities when such equipment has sound control devices no less effective than those provided in the original equipment, a muffled exhaust, and are in compliance with the pertinent standards of the United States Environmental Protection Agency.
  - i. No person shall operate or permit the operation of any equipment used in construction work at night or on Sunday.
    - (1) Emergency Work. The hour limitations in this subsection shall not apply to emergency work.
- f. Special events permitted under section 6.032 of this Code.
- g. Aircraft operations.
- h. Any fireworks display permitted under and operated in compliance with Wis. Stat. Section 167.10.
- i. Any bells or chimes of any building clock, public or private school building, church, synagogue, or other place of religious worship.

## 10. Notice of Violation.

- a. When the ambient noise or vibration level of a noise producing device equals or exceeds the decibel limits provided in this section, the Health Commissioner or his/her designee shall serve a notice, by first-class mail, on the owner and occupant of the premises that is creating or maintaining the noise. The notice shall be dated, contain a description of the violation, require the person to remove or abate the condition described in the order within the time specified therein, and advise such person of the right to apply for a variance permit and the office or person to whom the variance permit application shall be filed.
- b. For violations of Subsection (8)(a) through (g), officers of the West Allis Police Department may issue a citation without prior notice of the violation.

#### 11. Variance.

a. Application for Variance Permit. The owner or occupant of the premises may seek a variance from the regulations under this section. A new or renewal application for a variance shall be filed with the clerk along with payment of the fee listed on the Fee Schedule. The proper filing of an application shall toll all penalties provided in this section for any such violation until a final

Page 33 **73** 

- decision has been issued on the merits of such application. Such application shall specify the grounds upon which the variance permit is sought and the date by which the source of any excess noise or vibration for which the variance is sought shall be brought into compliance with this section.
- b. Public Hearing. Upon receiving an application under this subsection, the clerk shall schedule the matter for a public hearing before the common council. The clerk shall notify the variance applicant by mail or email of the hearing at least 10 days before the hearing. The clerk shall notify any property owners within 200 feet of the subject property by mail or email at least 10 days before the hearing.

# c. Procedure at Hearing

- i. The mayor or a designee shall describe the variance sought. Then, the variance applicant may provide comments to the council.
- ii. After the variance applicant has an opportunity to comment, any member of the public may provide comments to the council.
- iii. Any city staff may provide comments to the common council in writing prior to the public hearing, verbally during the beginning of the hearing as the mayor's designee, or verbally during the public comment portion of the hearing.
- iv. (Reserved).
- v. The amount of time for comments by the applicant and the public shall be set by the mayor prior to the beginning of the hearing.
- vi. (Reserved).
- vii. (Reserved)
- d. Recommendation to the Common Council.
  - i. After the close of the hearing, the license & health committee Public Safety Committee shall recommend to the council whether a variance permit should be issued and, if issued, impose any conditions necessary to protect the public health, safety and welfare, including a schedule for achieving compliance with any noise and vibration limitations and an expiration date for the permit. In deciding whether to recommend granting the permit, the eCommittee shall balance the hardship to the applicant, the community, and other persons; the impact on the health, safety, and welfare of the community; the effect on the property in the area; and any other impact that the granting of the variance may have.
- e. Common Council Determination.
  - i. (Reserved).
  - ii. (Reserved).
  - iii. The Common Council shall determine whether to adopt the recommendation of the Committee or make such modification as is deemed appropriate.
- f. Revocation. Noncompliance with any conditions imposed on the variance shall be grounds to revoke the permit using the same procedure to revoke a

Page 34 **74** 

- license under WAMC 9.51.
- g. Extension and Modification. Application for extension of time limits or modification of other conditions specified in the variance permit shall be treated like an application for an initial variance.
- 12. Penalties. Any person violating any provision of this section shall, upon conviction, be subject to a forfeiture of not less than one hundred dollars (\$100) nor more than five hundred dollars (\$500) for each offense, together with the costs of prosecution. In default of payment thereof, the person shall be imprisoned in the Milwaukee County House of Correction until such forfeiture and costs are paid, but not more than the number of days set forth in Section 800.095(1)(b)1 of the Wisconsin Statutes. Each day that any violation continues shall be considered a separate offense.
- 13. Severability. If any provision, clause, sentence, paragraph, or phrase of this section or the application thereof to any person or circumstances is held, for any reason, by a court of competent jurisdiction, to be invalid or unconstitutional, such decision shall not affect the validity of other provisions or applications of the provisions of this section which can be given effect without the invalid provision or application, and to this end, the provisions of this section are declared to be severable.

[Ord. 6225, 4-11-1996; Ord. O-2006-0030, 6-6-2006; Ord. O-2013-0047, 11-19-2013]

**SECTION 13:** <u>AMENDMENT</u> "7.12 Animals, Fowls And Birds" of the City Of West Allis Municipal Code is hereby *amended* as follows:

## AMENDMENT

- 7.12 Animals, Fowls And Birds
  - 1. Keeping of Certain Animals Prohibited. [Ord. 6158, 4/18/1995; Ord. O-2015-0014, 2/17/2015]
    - a. Definitions.
      - i. Wild Animal. Those species of animal that are not typically domesticated by humans and usually live in nature. Wild animals include, but are not limited to, animals belonging to any or all of the following orders and families.
        - (1) Class Mammalia.
          - (A) Order Chiroptera (bats).
          - (B) Order Artiodactyla (e.g., hippopotamuses, giraffes, camels, deer, cattle, swine, sheep, goats, alpaca, and llama).
          - (C) Order Carnivora.
            - (a) Family Felidae (e.g., lions, tigers, cougars, leopards, ocelots, servals), but not domestic cats.

Page 35 **75** 

- (b) Family Canidae (e.g., wolves, wolf-dog hybrids, coyotes, foxes, jackals), but not domestic dogs.
- (c) Family Ursidae (e.g., bears).
- (d) Family Mustelidae (e.g., weasels, skunks, martens, minks, wild ferrets), but not the domestic ferret species, mustela putorius furo.
- (e) Family Procyonidae (e.g., raccoons, coatis).
- (f) Family Hyaenidae (e.g., hyenas).
- (g) Family Viverridae (e.g., civets, genets).
- (h) Family Mephitidae (e.g., skunks).
- (i) Family Herpestidae (e.g., mongooses).
- (D) Order Edentata (e.g., anteaters, armadillos, sloths).
- (E) Order Marsupialia (e.g., opossums, kangaroos, wallabies), except sugar gliders.
- (F) Order Perissodactyla (e.g., rhinoceroses, tapirs, horses, donkeys).
- (G) Order Primates (e.g., lemurs, monkeys, chimpanzees, gorillas), except humans.
- (H) Order Proboscidea (e.g., elephants).
- (I) Order Rodentia (e.g., squirrels, beavers, porcupines, prairie dogs), but not guinea pigs, rats, mice, gerbils and hamsters.
- (2) Class Reptilia.
  - (A) Order Squamata.
    - (a) Family Helodermatidae (e.g., Gila Monsters and Mexican beaded lizards).
    - (b) Family Varanidae (e.g., monitor lizard).
    - (c) Family Elapidae (e.g., coral snakes, cobras, mambas).
    - (d) Family Viperidae (e.g., copperheads, cottonmouths, rattlesnakes).
    - (e) Subfamily Atractaspidinae (e.g., burrowing asps).
  - (B) Order Crocodilia (e.g., crocodiles, alligators, caimans, gavials).
  - (C) Any constricting snake greater than four (4) feet in length or twenty (20) pounds in weight.
  - (D) Any venomous snake.
- (3) Class Aves.
  - (A) Order Falconiformes (e.g., eagles, hawks, vultures).
  - (B) Order Rheiformes (e.g., rheas).
  - (C) Order Struthioniformes (e.g., ostriches).
  - (D) Order Casuariiformes (e.g., cassowaries and emus).

Page 36 **76** 

- (E) Order Strigiformes (e.g., owls).
- (F) Order Galliformes (e.g., turkeys, chickens).
- (G) Order Anseriformes (e.g., ducks, geese).
- (4) Class Arachnida.
  - (A) Order Scorpiones.
  - (B) Any of the following members of Order Araneae, Family Therididae:
    - (a) Argentina red widow spider: Latrodectus coralinus.
    - (b) Brown widow spider: Latrodectus geometricus.
    - (c) Red-black widow: Latrodectus hasselti.
    - (d) Red widow spider: Latrodectus bishop.
    - (e) Black widow spider: Latrodectus mactans.
    - (f) Western widow: Latrodectus Hesperus.
  - (C) Brown recluse spider: Loxosceles reclusa.
- (5) Class Chilopoda.
  - (A) Any of the following members of Order Scolopendromorpha, Family Scolopendridae:
    - (a) Amazon giant banded centipede: Scolopendra giganea.
    - (b) Arizona Tiger Centipede: Scolopendra viridis.
    - (c) Florida keys centipede: Scolopendra alternans.
  - (B) Any other venomous chilopoda that is not native to Wisconsin.
- (6) Any species of the class Insecta that is not native to Wisconsin.
- (7) Any federal or state endangered or threatened species.
- ii. Person. Any person, firm, partnership, association, corporation, company, or organization of any kind.
- iii. Possess. To own, possess, keep, harbor, or have custody or control of an animal.
- b. Intent. It is the intent of the City of West Allis to protect the public against health and safety risks that wild animals pose to the community. By their very nature, wild animals are potentially dangerous and do not adjust well to a captive environment.
- c. Possession of Wild Animals. No person shall possess a wild animal.
  - i. Exceptions. This subsection shall not apply to institutions accredited by the American Zoo and Aquarium Association, licensed veterinarians, licensed veterinary hospitals or clinics, licensed circuses, licensed or accredited research or medical institutions, licensed or accredited educational institutions, an animal certified as having been specially trained to assist an individual with a disability,

Page 37 **77** 

- any government-owned or -operated facility, volunteers working on behalf of a government-owned or -operated facility, a person with a valid federal permit to possess a particular wild animal, or a person temporarily transporting a wild animal through the City if the transit time is not more than twenty-four (24) hours and the wild animal is at all times maintained within a confinement sufficient to prevent the wild animal from escaping.
- ii. Registration. Any person that meets the exceptions listed in Subsection (1)(c) 1 shall register each wild animal that he/she possesses and is kept within the City of West Allis with the Health Commissioner.
- iii. Escape. If a wild animal escapes the possession of a person, the person shall notify the West Allis Police Department immediately of the following information: the type of wild animal; a description of the wild animal, including size, color, and name of the animal; the nature of how the wild animal escaped; the name and address of the wild animal's owner or custodian; and the location and time where the wild animal was last observed. If the wild animal returns to the possession of a person after notification to the West Allis Police Department, the person shall notify the West Allis Police Department immediately that the wild animal has returned to the person's possession.
  - (1) Costs. Upon the escape of a wild animal, any person possessing such wild animal shall be responsible for the costs of the capture or destruction of the wild animal and any City response to the report of escape.
- d. Keeping of Ferrets. All domestic ferrets kept or harbored in the City of West Allis shall be vaccinated against rabies in compliance with the Compendium of Animal Rabies Control of the National Association of State Public Health Veterinarians. Upon request by a law enforcement officer or employee of the West Allis Health Department, the person owning or keeping the ferret shall demonstrate proof of vaccination.
- 2. Keeping of Rabbits. [Ord. 6158, 4/18/95; Ord. O-2015-0014, 2/17/2015]
  - a. Rabbits shall be kept in compliance with the provisions of this subsection. The keeping of more than two (2) adult rabbits in any outside or yard area of any dwelling or any building structure accessory thereto is prohibited. For purposes of this ordinance rabbits shall not be considered adults until they have reached the age of five (5) months.
  - b. The Health Commissioner may grant exceptions to the number of rabbits allowed in Subsection (2)(a) on a case-by-case basis upon written application. The Health Commissioner's decision to grant or deny an exception shall be based upon the number of rabbits to be kept; the reason(s) for the request; an informal survey of neighborhood residents; and any other factors the Health Commissioner deems relevant.
  - c. Persons to whom an exception is granted are required to obtain a rabbit permit from the Health Department. The cost shall be listed in the Fee Schedule, and

Page 38 **78** 

the permit shall be for one (1) calendar year. Permits may be revoked or denied renewal for cause. The revocation procedure shall be the same as set forth in Section 9.51 of this Code. Any permittee or applicant that requires a reinspection during the licensing year due to the Health Department finding a violation of this section, or state statute or state regulation relating to rabbit health or sanitation, or finding a health nuisance, as defined in Section 7.03 of the Revised Municipal Code, shall pay the fee listed in the Fee Schedule.

d. Appeals of the decision of the Health Commissioner shall be submitted in writing to the License and HealthPublic Safety Committee of the Common Council within thirty (30) days of notification of the Health Commissioner's decision. The License and HealthPublic Safety Committee shall schedule a hearing on the matter within thirty (30) days of receiving the appeal. The hearing shall be conducted as set forth in Wis. Stat. Section 68.11. The License and HealthPublic Safety Committee shall issue a written decision within twenty (20) days of completion of the hearing, and a copy of the decision shall be mailed to the appellant. The License and HealthPublic Safety Committee's decision shall be the final determination.

# 3. Cruelty to Animals Prohibited.

- a. Cruelty Prohibited. No person shall cruelly beat, frighten, overburden or abuse any animal or bird, or use any device or chemical substance, except in connection with efforts to control species determined by the Health Commissioner to be a public health hazard or nuisance, if pain, suffering or death may be caused. Reasonable force, however, may be used to drive off vicious or trespassing animals.
- b. Improper Transport, Abandonment Prohibited. No person shall carry or transport in any vehicle or over any street, alley, sidewalk or public ground in the City any animal or bird so tied and placed as to inflict torture thereto, nor shall animals be abandoned for any reason within the City.
- c. Food and Water. No person owning or having custody of any animal or bird shall neglect or fail to provide it with necessary nourishing food at least once daily and provide a constant supply of clean water to sustain the animal or bird in good health.
- d. Proper Shelter Required. No person shall fail to provide any animal or bird in his charge with shelter from inclement weather to insure the protection and comfort of the animal or bird. When sunlight is likely to cause overheating or discomfort to any animal or bird, shade shall be provided by natural or artificial means to allow protection from the direct rays of the sun. Dogs and cats kept outdoors for more than one hour at a time must be provided with moisture-proof and windproof shelter of a size which allows the animal to turn freely and to easily sit, stand and lie in a normal position and to keep the animal clean, dry and comfortable. Automobiles or garages shall not be used as animal shelters, except that during winter months a dog house may be placed inside a garage for shelter. Whenever the outdoor temperature is below 40° Fahrenheit, clean bedding material shall be provided in such shelters for

Page 39 **79** 

- insulation and to retain the body heat of the animal.
- e. Leashes. Chains, ropes or leashes shall be so placed or attached that they cannot be entangled with another animal or object, and shall be of sufficient length in proportion to the size of the animal to allow the animal proper exercise and convenient access to food, water and shelter. Such leash shall be located so as not to allow such animal to trespass on public property or private property belonging to others nor in such a manner as to cause harm or danger to persons or other animals.
- f. Enforcement. This section and sections 7.121 (Dogs and Dog Licenses), 7.122 (Cats and Cat Licenses), 7.123 (Animal Fancier Permit), and 9.61 (Animal Sales and Services License) may be enforced by the Health Commissioner, law enforcement (police) officers, or the Animal Control Officers of the Milwaukee Area Animal Domestic Control Corporation. [Ord. O-2003-0055, 8/5/2003]
- 4. Waste Products and Fecal Accumulations. The owner or person in charge of any animal shall not permit solid fecal matter of such animal to be deposited on any street, alley or other public or private property, unless such fecal matter is immediately removed therefrom by said owner or person in charge. At all times when an animal is exercised away from the premises of the owner or person in charge, that individual shall have available for use, and prominently displayed, an appropriate device for removing, containing and transporting feces which may be deposited, until such feces can be properly disposed of by wrapping and placing them into an appropriate refuse container. The owner or person in charge of any private property shall not permit solid fecal matter of animals to accumulate on such property, including the space between the street or curb and the sidewalk adjacent to such property, for a period in excess of twenty-four (24) hours.

#### 5. Animal Bites.

- a. Whenever a dog, cat or other domesticated animal, or wild animal held captive, bites a person within the City of West Allis, and such bite penetrates or lacerates the skin of the person bitten, such dog, cat, other domesticated animal or wild animal held captive, shall be restricted to the premises of its owner, if within the City, or to a veterinarian's care within Milwaukee County, as a suspect rabies case for a period of ten (10) days.
- b. If during the restricted time, said animal shows signs of illness, lameness or paralysis, the owner or veterinarian shall immediately report such condition to the West Allis Health Department.
- c. During the restricted period, said animal shall not be removed from the restricted premises except to be placed under a veterinarian's care. No such animal shall be placed back into community living before it has been inspected and released by the West Allis Heath Department. If the animal has spent the ten (10) day confinement period in the care of a veterinarian, upon its release, a veterinarian's report regarding the disposition of said dog shall be made to the West Allis Health Department.
- d. In the case of an animal bite, the Health Commissioner may issue such other rules and orders which, in his judgment, are necessary to safeguard the health

and welfare of any person suffering an animal bite.

- 6. Elimination of Pigeon Harborages.
  - a. Homeless pigeon harborages are hereby declared to constitute a public nuisance.
  - b. Homeless pigeon harborages shall mean any place where pigeons, which do not wear any type of ownership identification tag or band, or are not confined in an escape proof cage or pen, are permitted to live, gather or nest.
  - c. It shall be the duty of the owner of any premises in the City, or his agent, to make such premises reasonably pigeon proof to prevent such premises from being a homeless pigeon harborage.
  - d. In all cases where the Health Commissioner finds a homeless pigeon harborage existing, he shall serve upon the owner of such premises, or his agent, an order requiring such owner or agent, within ten (10) days of receipt of said order, to eliminate such harborage and to take whatever steps are deemed necessary by the Health Commissioner to prevent its recurrence, including the covering of openings, eaves or other places in any building with appropriate wire screenings or other suitable material to prevent pigeons from entering into such building or gathering or nesting thereon. In the event such owner or agent shall neglect or refuse to comply with such order to the satisfaction of the Health Commissioner, such owner or agent shall be subject to the penalties provided for violation of this section; and, in addition, the Health Commissioner may cause the elimination work to be done and the cost thereof shall be assessed against the real estate involved as a special tax and collected as are other special taxes.

# 7. Pigeon Keeping. [Ord. 6171, 6/20/1995]

- a. Definitions. As used in this ordinance, the following terms shall have the following meanings, unless the context clearly indicates a different meaning is intended:
  - i. "Pigeon" means a member of the family Columbidae, and shall include "Racing Pigeons," "Fancy Pigeons" and "Sporting Pigeons," as defined in this section.
  - ii. "Racing Pigeon" means a pigeon which, through selective breeding, has developed the distinctive characteristics as to enable it to return to its home after having been released a considerable distance therefrom, and which is accepted as such by the American Racing Pigeon Union, Inc., or the International Federation of Racing Pigeon Fanciers. Also, commonly known as Racing Homer, Homing Pigeon or Carrier Pigeon.
  - iii. "Fancy Pigeon" means a pigeon which, through selective breeding, has developed certain distinctive physical and performing characteristics as to be clearly identified and accepted as such by the National Pigeon Association, the American Pigeon Club or the Rare Breeds Pigeon Club. Examples: Fantails, Pouters, Trumpeters.
  - iv. "Sporting Pigeon" means a pigeon which, through selective breeding,

- has developed the ability to fly in a distinctive manner, such as aerial acrobatics or endurance flying. Examples: Rollers, Tipplers.
- v. "Loft" means a structure for the keeping or housing of pigeons which is located inside a house or garage.
- vi. "Mature Pigeon" means a pigeon aged six (6) months or older.
- vii. "Owner" means the person who keeps or has the care, custody or control of a pigeon or pigeons.
- b. Conditions for Keeping of Pigeons. The keeping, breeding, maintenance and flying of pigeons shall be permitted, on the following conditions:
  - i. The loft shall be of such sufficient size and design and constructed of such material, that it can be maintained in a clean and sanitary condition.
  - ii. There shall be at least one (1) square foot of floor space in any loft for each mature pigeon kept therein.
  - iii. The construction and location of the loft shall not conflict with the requirements of any Building Code or Zoning Code of the City.
  - iv. All feed for said pigeons shall be stored in such containers as to protect against intrusion by rodents and other vermin.
  - v. The loft shall be maintained in a sanitary condition and in compliance with all applicable health regulations of the City.
  - vi. All pigeons shall be confined to the loft, except for limited periods necessary for exercise, training and competition; and, at no time shall pigeons be allowed to perch or linger on the buildings or property of others.
  - vii. All pigeons shall be fed within the confines of the loft.
  - viii. No one shall release pigeons to fly for exercise, training or competition, except in compliance with the following rules:
    - (1) The owner of the pigeons must be a member in good standing of an organized pigeon club, such as the American Racing Pigeon Union, Inc., the International Federation of Racing Pigeon Fanciers, the National Pigeon Association, the American Tippler Society, the International Roller Association, the Rare Breeds Pigeon Club, or a local club which has rules that will help preserve the peace and tranquility of the neighborhood.
    - (2) Pigeons will not be released for flying within four (4) hours of feeding.
  - ix. No owner may have more than twenty-five (25) pigeons in a residentially zoned area.
  - x. No person may own any type of pigeon other than those defined in sec. 7.12(7)(a).
- c. Pigeon Permit. Any person owning a pigeon in the City of West Allis shall first obtain a permit. The Health Commissioner may issue an original or renewal pigeon permit upon submission of a completed application, payment of a fee listed in the Fee Scheduleand inspection and approval of the premises

Page 42 82

for which the permit is to be issued. As part of the inspection process, the Health Commissioner shall conduct an informal survey of neighborhood residents to determine their concerns, if any, regarding pigeons being kept in the area. All permits shall expire on March 31, following the date of issuance, unless sooner revoked for cause. permit may be issued for any premises upon which three (3) or more dwelling units are located. Any permittee or applicant that requires a reinspection during the licensing year due to the Health Department finding a violation of this section, or state statute or state regulation relating to bird health or sanitation, or finding a health nuisance, as defined in Section 7.03 of the Revised Municipal Code, shall pay a reinspection fee listed in the Fee Schedule.

- d. Right of Entry for Inspection. The Health Commissioner or his designee may enter and inspect any property or loft at any reasonable time for the purpose of investigating either an actual or suspected violation or to ascertain compliance or noncompliance with this ordinance.
- e. Severability. If any section, subsection, sentence, clause, phrase or portion of this ordinance is, for any reason, held invalid or unconstitutional by any court of competent jurisdiction, such portion shall be deemed a separate, distinct and independent provision and such holding shall not affect the validity of the remaining portion of this ordinance.

# 8. Feeding of Wild Animals. [Ord. O-2010-0017, 5/18/2010; Ord. O-2011-0080, 2/21/2012]

- a. Definitions.
  - i. As used in this section, "feeding" means to place any material to feed or attract animals in or from the wild.
  - ii. As used in this section, "wild animal" is defined as any nondomesticated animal that lives in nature, including, but not limited to squirrels, raccoons, and deer.
- b. The feeding of wild animals is prohibited in the City of West Allis.
- c. This subsection shall not apply to wild birds. Feeding of wild birds shall be done in a manner to ensure that other wild animals are unable to access the bird feed. Premises upon which bird feed is provided shall be cleaned at least once during each twenty-four-hour period to remove food material that has fallen to the ground. The Health Commissioner or his/her designee may order a property owner/occupant to cease the feeding of wild birds if an inspection reveals that evidence of rat activity is present on the property where bird feeding is occurring or on an adjacent property within three hundred (300) feet of the property line where rat activity is present. Such order shall be mailed or served in person to the property owner(s) of the affected properties and posted in a conspicuous place on the affected properties. Any person who continues to feed wild birds after receiving such an order shall be subject to the penalties in Section 7.16. Any person affected by the order may petition the Health Commissioner to lift the order if sixty (60) days have passed since the issuance of the order and the person can demonstrate to the Health Commissioner or

Page 43 83

- his/her designee that no rat activity exists on the property. [Ord. O-2014-0020, 4/1/2014]
- d. This subsection shall not apply to feeding a cat by a person who relinquished possession of that cat in accordance with WAMC 7.122(1)(a), but only if theifthe feeding takes place under direct observation of the person feeding the cat between the hours of sunrise and sunset.
- 9. Dogs Prohibited at Rogers Playground. [Ord. O-2011-0015; 5/17/2011]
  - a. No person shall allow any dog to enter or remain at the Rogers Playground, located at South 56th Street and West Rogers Street in the City of West Allis.

**SECTION 14:** <u>AMENDMENT</u> "7.159 Appeal By Operator" of the City Of West Allis Municipal Code is hereby *amended* as follows:

## **AMENDMENT**

# 7.159 Appeal By Operator

Any establishment operator aggrieved by an order of the Department may make appeal to the License and Health Public Safety Committee of the Common Council within thirty (30) days after issuance of the order. A written request for appeal, briefly stating the basis upon which it is requested, shall be submitted to the Health Commissioner, who shall notify the Committee of the appeal and schedule a hearing at which the operator has the option of appearing. The Health Commissioner, or a representative, shall attend the hearing but shall have no vote. The findings of the Committee to reaffirm, set aside or modify the order shall be conveyed to the appellant by the Health Commissioner, in writing, within fifteen (15) working days of the hearing.

**SECTION 15:** <u>AMENDMENT</u> "8.13 Permits" of the City Of West Allis Municipal Code is hereby *amended* as follows:

## **AMENDMENT**

# 8.13 Permits

1. Permit Required. No person shall operate or utilize a weight and measuring device or system, including a pricing system and timing device, or any accessories relating thereto, which are used commercially within the City in determining the weight, measure, or count of commodities or items sold or purchased or offered or exposed for sale on the basis of weight, measure, or count without first obtaining a Weighing/Measuring Equipment Operation Permit from the West Allis Health Commissioner. Each device requires its own permit. Only a person who complies with

Page 44 84

- the requirements of this section shall be entitled to receive and retain a permit. Permits shall be issued only in the name of the operator of the weight and measuring devices and shall not be transferable.
- 2. Permit Application. A written application for the permit(s) required by this section shall be filed with the Health Commissioner upon forms provided by the Health Commissioner. Initial permit fees shall be paid at the time the application is filed. Renewal permit fees shall be paid prior to the expiration of a permit, and no person shall operate any weights and measuring device until all renewal fees have been paid. Any renewal permit fee paid on July 1 or later shall be subject to a late fee as listed in the Fee Schedule. A permittee or applicant shall notify the Health Commissioner in writing if any information listed in the application form has changed within ten (10) days of such change. [Ord. O-2017-0018, 4/18/2017]
  - a. All matters submitted in writing to the City by any applicant or permittee pertaining to any permit issued under this section shall be true.
- 3. Permit Expiration. All permits shall expire on June 30.
- 4. Permit Fees. All permittees shall pay an annual fee for each weights and measuring device as listed in the Fee Schedule.
- 5. Conditions of Permit.
  - a. Every applicant procuring a permit thereby consents to the entry of the Health Department, police or other duly authorized representatives of the City at all reasonable hours for the purpose of inspection and search, and consents to the removal from said premises of all things and articles there had in violation of City ordinances or state laws.
  - b. The permittee and/or employees and agents of the permittee shall cooperate with the Health Department and police investigations. "Cooperate," as used in this subsection, shall mean calling the police when a disturbance of the peace or other violation occurs on the permitted premises and providing complete and truthful responses to police and Health Department inquires. A permittee shall also appear before the <a href="License and HealthPublic Safety">License and HealthPublic Safety</a> Committee when requested to do so and shall otherwise follow the lawful directives of the <a href="License and HealthPublic Safety">License and HealthPublic Safety</a> Committee.
  - c. The permittee shall comply with all other provisions of this section and all other ordinances of the City of West Allis and the laws of the State of Wisconsin.

<del>[Ord. O-2015-0021, 4/7/2015]</del>

**SECTION 16:** <u>AMENDMENT</u> "8.14 Suspension, Revocation, And Nonrenewal Of Permit" of the City Of West Allis Municipal Code is hereby *amended* as follows:

AMENDMENT

Page 45 85

# 8.14 Suspension, Revocation, And Nonrenewal Of Permit

#### 1. Revocation of Permit.

- a. Any permit issued under this section may be suspended, revoked, or nonrenewed for cause by the Common Council after notice to the permittee and a hearing. Permits may be suspended, revoked, or not renewed for the following causes:
  - i. The making of any material false statement in any application for a permit.
  - ii. The violation of any of the applicable provisions of Chapter **8** of the West Allis Revised Municipal Code.
  - iii. The violation of any of the applicable provisions of Wisconsin Statutes Chapter 98, ATCP Chapters 90, 91, and 92 of the Wisconsin Administrative Code, or the National Institute of Standards and Technology Handbook, as related to weights and measures.
  - iv. The failure to pay any of the items listed in Section 1.08(9)(a) and (b) of this Code.
- b. Commencement of Proceedings. Suspension, revocation, or nonrenewal proceedings may be instituted by the <u>License and HealthPublic Safety</u> Committee of the Common Council upon its own motion or upon sworn written charges made and filed with the City Clerk by the Health Commissioner.

# c. Procedure.

- i. Upon receipt of a sworn complaint, either from the Health Commissioner or upon directive of the Committee, the License and Health Public Safety Committee shall direct the City Attorney to prepare a summons and have the summons and complaint served upon the permittee pursuant to § 801.11 of the Wisconsin Statutes.
- ii. The summons and complaint shall contain the date and time for appearance by the permittee; a statement of the Common Council's intention to suspend, revoke, or not renew the permit in the event any of the allegations are found to be true; a statement of the reasons for suspension, revocation, or nonrenewal; notification to the permittee of an opportunity to be heard, respond to and challenge the reasons for suspension, revocation, or nonrenewal and to present and cross examine witnesses under oath; and notification to the permittee of the right to be represented by counsel of the permittee's choice and at the permittee's expense.
- iii. If the permittee fails to appear on the date and time designated in the summons, the License and HealthPublic Safety Committee may enter a default judgment and take the allegations of the complaint to be true. The License and HealthPublic Safety Committee shall then deliberate on what sanction, if any, to impose.
- iv. If the permittee appears before the License and Health Public Safety

  Committee at the date and time designated in the summons and denies

Page 46 **86** 

the material charges contained in the complaint, an evidentiary hearing shall be scheduled. If the permittee does not appear or appears but does not deny the material charges contained in the complaint, the complaint may be taken as true and the Committee shall hear the arguments of the complainant and, if applicable, the permittee in connection with whether to nonrenew, revoke, or suspend the permit and the length of the suspension.

- v. If the matter proceeds to hearing before the Committee, the following procedures shall apply:
  - (1) The complainant shall first present evidence in support of the complaint.
  - (2) After the complainant rests, the permittee may present evidence in opposition to the charges.
  - (3) The complainant and permittee may subpoena and present witnesses. All witnesses shall testify under oath or affirmation and shall be subject to cross examination.
  - (4) The complainant and permittee shall each be limited to one (1) hour for testimony unless the Chair, subject to approval of the Committee, extends the time to assure a full and fair presentation.
  - (5) Questions by Committee members or the advising City Attorney, and answers to such questions, shall not be counted against the time limitations.
  - (6) At the close of testimony, the complainant and permittee shall be given a reasonable time to make arguments upon the evidence produced at hearing.
- d. Miscellaneous Procedural Matters.
  - i. At all stages of the proceedings, the permittee shall be entitled to appear in person or by an attorney at his or her own expense.
  - ii. If the complaint is in the name of the Committee or is brought by a City official in his/her official capacity, the complainant shall be represented by a prosecuting City Attorney.
  - iii. The Committee shall be, when required, advised by an advisory City Attorney who shall not be the same individual as the prosecuting City Attorney.
  - iv. The Chair of the License and Health Public Safety Committee shall be the presiding officer. The Chair shall direct that oaths and affirmations be administered and subpoenas issued upon request of either side. The Chair shall ensure that an orderly hearing is conducted in accordance with the provisions of this section. The Chair shall rule on objections to the admissibility of evidence. Any ruling of the Chair shall be final unless appealed to the Committee and a majority vote of those members present and voting reverses such ruling.
  - v. An audio recording or stenographic record shall be made of all proceedings at the hearing. Any interested party may obtain a copy of

Page 47 87

the recording or transcript at his or her own expense.

# e. Findings and Recommendations.

- i. After the close of the hearing, the Committee shall deliberate and reach a decision. The Committee shall prepare findings on factual matters, conclusions of law, and a recommendation on what action, if any, should be taken with regard to the permit(s) at issue. The report shall be filed with the City Clerk, with a copy to the permittee and complainant. The findings and recommendations shall be distributed to each member of the Common Council.
- ii. The permittee and complainant may file a written statement or response to the findings and recommendations, including objections, exceptions, and arguments of fact and law. A written statement must be filed with the City Clerk before the close of business on a day that is at least three (3) working days prior to the date set for determination by the Common Council. Copies of written statements shall be provided to each member of the Common Council at least twenty-four (24) hours before any vote on the matter is scheduled before the Common Council.

## f. Common Council Action.

- i. Not less than five (5) working days prior to the matter being scheduled before the Common Council, the City Clerk shall notify the permittee and complainant by United States first-class mail, postage prepaid, sent to the last known address, that the Common Council will convene to determine the matter.
- ii. Unless an Alderperson states that he/she has not read the findings and recommendations and written statements, if any, the matter shall proceed to debate amongst members of the Common Council. Neither the complainant nor the permittee shall be permitted to make oral arguments.
- iii. The Common Council shall determine by a majority vote of those in attendance and voting whether to adopt the recommendation of the Committee or make such modification as is deemed appropriate. Such vote shall be a roll call vote. Upon an affirmative vote suspending, revoking, or not renewing the permit(s), the Clerk shall give notice to the person whose permit is affected. If the Common Council finds the complaint to be untrue or unsupported by sufficient evidence, the proceedings shall be dismissed without cost to the accused.

# g. Surrender of Permit.

- i. A permittee may, at any time during the permit year, surrender a permit to the Health Department, along with a statement, in writing, that the permittee no longer wishes to conduct permitted activity at the permitted premises.
- ii. Except as set forth in Subsection (g)(3) below, the surrender shall operate to extinguish any right the permittee had to the permit or to conduct permitted activity at the premises listed in the permit.

Page 48 88

- iii. If a summons and complaint has been issued against the permittee seeking suspension, revocation, or nonrenewal of the permit, the surrender of the permit shall be deemed a request and the matter shall be referred to the License and Health Public Safety Committee. The Committee may approve the request or deny the request and proceed to hearing.
- iv. Any request to have a surrendered permit returned shall be treated as a new permit application and the requestor must fill out the required applications and pay the required fees. The request shall thereafter be treated as all other new permit applications.
- h. Prohibition on Future Issuance. If a permit is revoked or not renewed due to action by the License and Health Public Safety Committee, at least two (2) years shall elapse before another permit may be given to the same permittee.

[Ord. O-2015-0021, 4/7/2015]

**AMENDMENT** "9.47 General Provisions" of the City Of **SECTION 17:** West Allis Municipal Code is hereby *amended* as follows:

#### AMENDMENT

# 9.47 General Provisions

- 1. Vicarious Liability. A licensee is liable for any violations of any provision of this chapter committed in the course of conducting the licensed activity by the licensee's employee, agent, or contractor. Each licensee has the affirmative duty to see that every regulation is obeyed by employees, agents, and contractors. The licensee may be convicted for a violation committed by an employee, agent, or contractor only in a civil forfeiture action. None of the following are defenses to the liability imposed under this section:
  - a. The licensee was deceived about or ignorant of the violation.
  - b. The licensee was absent at the time of the violation.
  - c. The licensee had prohibited employees, agents, and contractors from doing the act that resulted in a violation.
- 2. State Law Applicable. Any duty or authority assigned by state law to a City body, officer, or department shall be in effect unless explicitly declined or rejected in this code. Nothing in this chapter may be construed to implicitly preclude, decline, or reject any authority or duty in state law.
- 3. License List. The table below indicates by type of license which city officer issues the license, whether the issuing officer may grant the license without council approval, whether a record check is required, the term of the license, and which city departments receive notification of an application for that license.

89 Page 49

		Issui			Departments Notified										
Туре	Issuing Officer	ng Offi cer May Gra nt (a)		Expir es	BI NS	Cle rk	Engi neer	Fire	Hea lth	Plan ning	Poli ce	Pub lic Wor ks			
Adult- Oriente d Entertai nment	Clerk	No	Yes	June 30	X	X		X	X		X				
Alcohol Beverag es															
Class "B" Beer (provisio nal)	Clerk	Yes(b)		60 days	X	X		X	X		X				
Class "B" Beer (regular)	Clerk	No		June 30	X	X		X	X		X				
Class "B" Beer (tempora ry)	Clerk	Yes	No	As state d on licen se		X					X				
"Class B" Liquor (provisio nal)	Clerk	Yes(b)		60 days	X	X		X	X		X				
"Class B" Liquor (regular)	Clerk	No		June 30	X	X		X	X		X				

"Class B" Wine (tempora ry)	Clerk	Yes	No	As state d on licen se		X				X	
"Class C" Wine (provisio nal)	Clerk	Yes(b)		60 days	X	X	X	X		X	
"Class C" Wine (regular)	Clerk	No		June 30	X	X	X	X		X	
Extensio n of Premises	Clerk	No		As state d on licen se	X	X		X	X	X	
Operator 's (provisio nal)	Clerk	Yes(c)		60 days		X				X	
Operator 's (regular)	Clerk	Yes( f)		Ever y other June 30		X				X	
Operator 's (tempora ry)	Clerk	Yes		1-14 days		X				X	
Animal Sales and Service	Health Commi ssioner	Yes		June 30				X			
Bed and Breakfa st Establis	Health Commi ssioner	Yes		June 30 (e)				X			

hment										
Body Piercing	Health Commi ssioner	Yes		June 30				X		
Campg round and Campin g Resort	Health Commi ssioner	Yes		June 30(e)				X		
Cigarett e and Tobacco Product s Retailer	Clerk	Yes		June 30		X				
Concret e Contrac tor	Clerk	Yes		June 30		X	X			
Entertai nment Device Distribu tor	Clerk	Yes		June 30		X			X	
Escort Service	Clerk	No	Yes	June 30		X			X	
Fitness Center	Health Commi ssioner	Yes		June 30				X		
Hotel or Motel	Health Commi ssioner	Yes		June 30(e)				X		
Junk Picker	Clerk	Yes		4 mont hs		X			X	X
Lodgin g House	Health Commi ssioner	Yes		June 30	X			X		

Manufa ctured and Mobile Home Commu nity	Clerk	Yes		1 Year	X	X				X	
Nicotine Product s Retailer	Clerk	Yes		June 30	X	X		X		X	
Pawnbr oker	Clerk	No		Dec.		X				X	
Public Entertai nment											
Regular	Clerk	No	Yes	June 30	X	X	X	X	X	X	
Tempora ry	Clerk	No	Yes (d)	As state d on licen se						X	
Public Swimmi ng Pool	Health Commi ssioner	Yes		June 30(e)				X			
Recreat ional and Educati onal Camp	Health Commi ssioner	Yes		June 30(e)				X			
Retail Food Establis hment	Health Commi ssioner	Yes		June 30(e)				X			
Second hand Article Dealer	Clerk	No		Dec.		X				X	

Second hand Jewelry Dealer	Clerk	No	Dec. 31		X			X	
Tattoo	Health Commi ssioner	Yes	June 30				X		
Tourist Roomin g House	Health Commi ssioner	Yes	June 30(e)	X			X		
Transie nt Mercha nt	Clerk	Yes	4 mont hs		X		X	X	

- a. The issuing officer may only grant a license to an applicant who is clearly qualified.
- b. The issuing officer shall grant a provisional retail license under <u>Wis. Stat.</u> <u>125.185</u> only to applicants whose applications are pending before the common council and all the following applies:
  - i. The License & Health Public Safety Committee has recommended granting the license.
  - ii. The applicant has obtained all required licenses and permits.
  - iii. The applicant has passed all required inspections.
- c. The issuing officer shall grant a provisional operator's license to any applicant who meets the qualifications under Wis. Stat. 125.17(5).
- d. No record check is required for a temporary public entertainment license if the applicant already holds a Class "B" license.
- e. Licenses initially issued during the period beginning on April 1 and ending on June 30 expire on June 30 of the following year.
- f. The issuing officer may grant and issue a regular operator's license only if the applicant does not have any of the following:
  - i. A pending criminal charge for any offense under Wis. Stat. 111.335(4)

    (a)
  - ii. A conviction for an offense counted under <u>Wis. Stat. 343.307</u> within two years of the application date
  - iii. A second or subsequent conviction for an offense counted under <u>Wis.</u> <u>Stat. 343.307</u> within five years of the application date
  - iv. Convictions for three or more violations of Wis. Stat. 343.44 within two years of the application date
  - v. A conviction for any offense under <u>Wis. Stat. Ch. 125</u> or any offense for which the consumption, possession, or sale of alcohol is an

Page 54 94

- element within ten years of the application date, except no violation of Wis. Stat. 125.07 may be considered unless the applicant has committed two or more violations within one year;
- vi. A conviction for a felony offense where the sentence for confinement, extended supervision, or probation has ended within five years of the application date; or
- vii. Convictions for three or more misdemeanors within five years of the application date.
- 4. Fees. An applicant for a license shall pay any applicable fees listed in the <u>Fee</u> Schedule.

**SECTION 18:** <u>AMENDMENT</u> "9.51 Discipline Process" of the City Of West Allis Municipal Code is hereby *amended* as follows:

#### **AMENDMENT**

# 9.51 Discipline Process

This process only applies to a license that adopts this section.

- 1. Disciplinary Events. A license may be suspended for up to 60 days, revoked, or non-renewed if any of the following disciplinary events applies to the licensee or the licensee's members, shareholders, or owners:
  - a. The person is disqualified under WAMC 9.49.
  - b. The person failed to maintain order on the premises.
  - c. The person has not exercised the activities authorized by the license for 30 consecutive days.
  - d. The activities on the premises have caused a public nuisance.
  - e. The licensee has not complied with the conditions under which it was granted.
- 2. Complaint. Based on allegations against a licensee submitted to the license and health Public Safety eCommittee by any person, an alderperson who finds the allegations are sufficient to justify a hearing may approve the issuance and service of a summons and complaint against the identified licensee. The complaint shall contain the allegations that, if proven, would constitute at least one disciplinary event. The summons shall state the date on which and location where the licensee must appear for a preliminary hearing on the complaint. The preliminary hearing may be held before the license and health Public Safetye Committee or the common council. The summons shall be signed by the chair of the body conducting the hearing, and the complaint shall be signed by an attorney for the City who shall prosecute the complaint and be the complainant. Service shall be in the manner provided under Wis. Stat. Ch. 801 for

Page 55 95

service in civil actions in circuit court and accomplished at least 3 days prior to the preliminary hearing date.

# 3. Preliminary Hearing

- a. If the licensee either does not appear as required by the summons or appears as required by the summons and admits to the allegations in the complaint, the allegations in the complaint shall be taken as true and, if the body holding the preliminary hearing finds the allegations constitute at least one disciplinary event, the license shall be suspended for up to 60 days, revoked, or non-renewed. The parties who are present shall have an opportunity to make argument prior to the body's decision. No decision by a committee is effective unless approved by the common council.
- b. If the licensee appears as required by the summons and denies any part of the complaint, the complainant and licensee shall appear at a quasi-judicial hearing on the parts of the complaint that were denied. Any part of the complaint admitted as true shall be taken as true during the quasi-judicial hearing.

# 4. Quasi-Judicial Hearing

- a. Procedure and Burden. The complainant shall enter evidence first. The licensee may enter evidence after the close of the complainant's evidence. The complainant and licensee may produce witnesses, cross-examine witnesses, submit evidence, and be represented by counsel. The complainant must prove by a preponderance of the evidence that a disciplinary event has occurred before the common council may suspend, revoke, or non-renew a license.
- b. Committee Hearing. If the quasi-judicial hearing is held before a committee of the common council, the committee and common council shall follow the process below:
  - i. The committee shall determine if a disciplinary event has occurred and submit a report to the common council with findings of fact and conclusions of law. The report shall recommend dismissal of the complaint or suspension for up to 60 days, revocation, or nonrenewal of the license. The committee shall provide the complainant and the licensee with a copy of the report. The complainant or licensee may file with the clerk a written objection to the report, which shall identify any dispute with the report and legal argument in support of the objector's position. The complainant or licensee may file a response to any objection filed by the other. If any objection is filed, the common council may hear oral argument from the complainant and licensee or make a decision based on the written objection and any response.
  - ii. After considering the committee's report and any arguments presented by the complainant and the licensee, the common council shall either:
    - (1) Suspend for up to 60 days, revoke, or non-renew the license if a disciplinary event has occurred, or
    - (2) Dismiss the complaint.
- c. Common Council Hearing. If the quasi-judicial hearing is held before the

Page 56 96

common council, the common council shall follow the process below:

- i. The council shall determine if a disciplinary event has occurred.
- ii. After conducting the hearing, the common council shall either:
  - (1) Suspend for up to 60 days, revoke, or non-renew the license if a disciplinary event has occurred, or
  - (2) Dismiss the complaint
- d. Transcript. After the quasi-judicial hearing and upon request, the City shall provide a written transcript of the hearing to the licensee at the licensee's expense.
- 5. Surrender. A licensee may surrender a license at any time prior to the suspension, revocation, or nonrenewal of the license.
- 6. Stipulation. The complainant and licensee may adjust or amend any procedural requirement by mutual agreement other than final resolution of a complaint. The complainant and licensee may, at any time, present the common council or a committee with a stipulate final resolution of the matter. The common council or committee may approve or reject the terms of that stipulation.
- 7. Notice of Adverse Decision. The municipal clerk shall give notice of each suspension, revocation, or non-renewal to the person whose license is suspended, revoked, or non-renewed.
- 8. Judicial Review. The suspension, revocation, or non-renewal of any license may be reviewed by writ of certiorari to the Milwaukee County Circuit Court.

**SECTION 19:** <u>AMENDMENT</u> "9.60 Alcohol Beverage" of the City Of West Allis Municipal Code is hereby *amended* as follows:

## **AMENDMENT**

# 9.60 Alcohol Beverage

- 1. License Required. Wis. Stat. 125.04(1) is adopted.
- 2. Exceptions. Wis. Stat. 125.06 is adopted.
- 3. Application Process. The application process under <u>Wis. Stat. Ch. 125</u> is adopted, except as modified below:
  - a. License Fee. An applicant shall pay the applicable license fee listed in the <u>Fee Schedule</u> prior to date on which the license is to be issued. If a license is not granted, any paid license fee shall be refunded.
  - b. New License Applications. At the time of filing a new application for a Class "A" license under Wis. Stat. 125.25(1), a "Class A" license under Wis. Stat. 125.51(2), a Class "B" license under Wis. Stat. 125.26(1), a "Class B" license under Wis. Stat. 125.51(3), or a "Class C" license under Wis. Stat. 125.51(3m), the applicant shall submit:
    - i. A nonrefundable inspection fee in the amount stated on the <u>Fee</u> Schedule

Page 57 97

- ii. A detailed floor plan for each floor of the premises, which shall include the following as applicable:
  - (1) Area in square feet and dimensions of the premises
  - (2) All entrances and exits to the premises together with a description of how patrons will enter the premises, the proposed location of the waiting line, and the location where security searches or identification verification will occur
  - (3) Locations of all seating areas, bars, and food preparation areas
  - (4) Locations and dimensions of any alcohol beverage storage and display areas
  - (5) Locations and dimensions of any outdoor areas available at the premises for the sale, service, or consumption of alcohol beverages
  - (6) Location and dimensions of any outside area that where customers, employees, or persons associated with the premises may smoke
  - (7) The location of exterior and interior trash receptacles
  - (8) Any other reasonable and pertinent information the License and Health Public Safety Committee may require either for all applicants or in a particular case
- iii. A completed plan of operation for the business, which shall include as applicable:
  - (1) The hours of operation for the premises
  - (2) The legal capacity of the premises
  - (3) Methods for maintaining the appearance and operation of the premises with respect to noise and litter
  - (4) Any other business that will be conducted in connection with the premises.
  - (5) Any other licenses and permits sought for the premises.
  - (6) The number of security personnel expected to be on the premises, their responsibilities, and the equipment they will use in carrying out their duties.
  - (7) Any other reasonable information the License and Health Public Safety Committee may require either for all applicants or in a particular case.
- c. Time of Filing and Issuance. Pursuant to <u>Wis. Stat. 125.04(3)(f)2.</u>, an application for a license to sell alcohol beverages shall be filed with the city clerk at least 15 days prior to the granting of the license, except an application for a license issued under <u>Wis. Stat. 125.26(6)</u> or <u>125.51(10)</u> shall be filed at least 5 business days prior to the granting of the license.
- d. Liquor Sales at Fuel Stations. No "Class A" license may be granted for any premises where gasoline or diesel fuel is sold at retail in connection with the premises, except that this restriction does not apply if any of the following applies:

Page 58 98

- i. The "Class A" license contains the condition that retail sales of intoxicating liquor are limited to cider
- ii. The premises for which the "Class A" license is issued is connected to premises where gasoline or diesel fuel is sold at retail by a secondary doorway that serves as a safety exit and is not the primary entrance to the "Class A" premises.
- e. Extension of Premises Application
  - i. Temporary Extension
    - (1) A licensee may apply for a temporary extension of premises by submitting a request to the city clerk in a form approved by the clerk and paying the fee listed on the <u>Fee Schedule</u>.
    - (2) Each licensee shall provide a description of the temporary premises and any other information required by the city clerk. The request shall list specific dates for which the licensee requests an extension of premises or list a range of dates not to exceed 6 months for which the licensee requests an extension of premises.
    - (3) The common council shall determine whether to grant a request for temporary extension of premises under the same standards as a new license application. A temporary extension of premises creates a property interest only for the dates and times approved by the common council. Upon expiration of a temporary extension of premises, the temporary premises ceases to exist. Approval of a temporary extension of premises does not create a right to future approval.
  - ii. Permanent Extension. A licensee requesting a permanent extension shall pay the fee listed in the <u>Fee Schedule</u> at the time of the request. The council shall determine whether to grant the request for permanent extension of premises under the same standards as a new license application.
- 4. Regulations. The regulations in <u>Wis. Stat. Ch. 125</u> are adopted, except as modified below:
  - a. "Class B" Authorizations. Pursuant to <u>Wis. Stat. 125.51(3)(b)</u>, a retail "Class B" license authorizes the sale of intoxicating liquor to be consumed by the glass on the premises where sold or off the premises if the licensee seals the container of intoxicating liquor with a tamper-evident seal before the intoxicating liquor is removed from the premises. The "Class B" license also authorizes the sale of intoxicating liquor in the original package or container, in any quantity, to be consumed off the premises where sold.
  - b. Outdoor Premises
    - i. Containers. No licensee may allow glass beverage containers in an outdoor premises.
    - ii. Noise Limit. No outdoor premises may be the source of sound that measures over 100 decibels (A-weighted) within 100 feet from the outdoor premises. The common council may set different noise limits

Page 59 99

- for a particular outdoor premises if the licensee agrees to those alternate noise limits.
- iii. Bordering. The border of any outdoor premises shall be physically marked with fencing, vegetation, barriers, or other objects or markings accurately indicating the limits of the outdoor premises.
- iv. Lighting. Any lighting for an outdoor premises may not project directly to an area beyond the indoor and outdoor premises.
- v. Closing Hours. No outdoor premises may remain open between the hours of 10 p.m. and 10 a.m. The common council may set different closing hours for a particular outdoor premises if the licensee agrees to those alternate closing hours.
- c. Conditions Specific to Licensee. The common council may impose the following conditions upon a particular new retail alcohol license at the time the license is granted or impose the following conditions upon a particular existing retail alcohol licensee only with the licensee's consent. No licensee may violate any condition specifically imposed upon that retail alcohol license.
  - i. The licensee shall conduct a principal business on the premises particularly described by the common council. Examples include those types of businesses described in <a href="Wis. Stat. 125.32(3m">Wis. Stat. 125.32(3m)</a>.
  - ii. The licensee shall maintain the property and premises so it is consistent with the landscaping and architectural design plans approved by the common council.
  - iii. The licensee shall video record all activities taking place on the premises, except within bathrooms and areas inaccessible to customers, and retain a copy of that video for at least 7 days. The video resolution must have at least 640 pixels horizontally and 480 pixels vertically. The licensee shall provide a copy of any video recording in the licensee's possession within 48 hours after receiving a request for video from a law enforcement officer.
  - iv. The licensee shall maintain certain security measures particularly described by the common council. Examples include lighting requirements, staffing minimums, and photographic identification scanners.
  - v. The licensee may not promote or conduct certain activities particularly described by the common council. Examples include live music and drink specials.
- d. Hours of Sale Limited. Between 9:00 p.m. and 8:00 a.m., no person may do any of the following:
  - i. Sell alcohol beverages on a Class "A" or "Class A" premises.
  - ii. Sell alcohol beverages on a Class "B" or "Class B" premises in an original unopened package, container, or bottle.
  - iii. Sell alcohol beverages on a Class "B" or "Class B" premises for consumption off the premises.
- e. Presence After Hours. No licensee may allow any person to enter or remain

Page 60 100

on a premises licensed for retail alcohol sales during hours when the premises are not open for business, unless that person is the licensee, employees of the licensee, salespersons for the licensee, or service personnel for the licensee if those persons are performing job-related activities.

- f. Underage Persons on Premises
  - i. No licensee may allow underage person to enter or remain on Class "B" or "Class B" premises under <u>Wis. Stat. 125.07(3)(a)10.</u> unless the licensee has notified the police chief at least 7 days in advance of the times underage persons will be allowed on the premises.
  - ii. A licensee may allow an underage person to enter or remain on a temporary Class "B" premises under Wis. Stat. 125.26(6).
  - iii. A licensee may allow an underage person to enter or remain on a temporary "Class B" premises under Wis. Stat. 125.51(10) only for the purpose of acting as a designated driver and only if the licensee requires the underage person to display a means of identification, such as a wrist band, to identify underage persons as designated drivers.
- 5. Discipline Process. Wis. Stat. 125.12 is adopted.

**SECTION 20:** <u>AMENDMENT</u> "10.106 Residential Daytime Parking Privileges" of the City Of West Allis Municipal Code is hereby *amended* as follows:

# AMENDMENT

# 10.106 Residential Daytime Parking Privileges

1. Intent. The Common Council recognizes that certain residential premises in the City, improved prior to May 21, 1985, do not permit location of the minimum off-street parking spaces required under Section 12.20 of this Code; and, in such cases, parking time restrictions may unduly inconvenience occupants of such premises with respect to parking of their automobiles; and, a limited daytime parking privilege, as hereinafter provided for the occupants of such premises, will not adversely affect the public interest in lessening traffic congestion on City streets. [Ord. O-2010-0053, 12/21/2010]

# 2. Permit.

- a. The permit shall permit parking of the automobile for which it is issued on the street and in the block where the permit applicant resides, regardless of posted time limits, during those hours when all night parking prohibitions are not in effect.
- b. The City Engineer shall issue the permit upon receipt of a proper application and the required fee and verification of eligibility for the permit.
- c. The permit shall display the number, date of issue and expiration date of the permit, the license number, make and year of the automobile for which issued and the street and block in which the permit allows parking.

Page 61 101

- 3. Application. The application form shall contain the name and address of applicant, the license number, make and year of the applicant's automobile, the location where the vehicle is to be parked, the month of issuance and the date of expiration of the permit applied for and a sworn statement that the information contained in the applicant is true and correct. Falsification of any of the above information shall be grounds for the immediate revocation of the parking permit.
- 4. Permit Fee. Permits shall be issued for each month, calendar quarter or semiannual period. There shall be no proration or refund of the required fee. The fee shall be listed in the Fee Schedule. However, if the applicant has a valid all-night parking permit under Section 10.105 of this Code for the same month, calendar quarter or semiannual period for which application is made, the corresponding fee shall be waived. [Ord. 6180 (repeal & recreate), 9/5/1995]
- 5. Eligibility.
  - a. The permit shall be issued to an occupant of a residential lot containing not more than three (3) dwelling units, only if: [Ord. O-2010-0053, 12/21/2010]
    - i. The lot does not have the minimum off-street parking places required by Sec. 12.20 of this Code; and
    - ii. As a result of lot size, configuration or building improvements, the minimum number of off-street parking spaces required by Sec. 12.20 of this Code cannot be provided on the lot.
  - b. The total number of permits issued for each residential lot shall not exceed the deficiency in the number of off street parking spaces determined under subparagraph (a); however, in no event shall more than one permit be issued for any one dwelling unit.
- 6. No Guarantee. Permits issued under this section shall not be construed as a guarantee of a parking space, shall not be transferable and shall not be applicable to any other parking restriction exemptions.
- 7. Display of Permit. The permit shall be placed in the lower left hand corner of the windshield, or in such other conspicuous place as the Police Department may designate, while the motor vehicle is in a parked position. Failure to properly display the permit shall be deemed a waiver of the parking privileges conferred by the permit.
- 8. Temporary Contractor Permits. [Ord. O-2014-0014, 2/18/2014]
  - a. "Contractor" means a person, business, corporation or other entity that undertakes a contract to provide materials or labor to perform a service or do a job at a location in the City.
  - b. Subsection (5) notwithstanding, a contractor is eligible for up to three (3) permits for an identified vehicle or vehicles per address per month. Such permit(s) shall be valid for one (1) month, with a one-month extension if the criteria set forth in Subsections (c) and (d) are met.
  - c. A fee listed in the Fee Schedule is paid.
  - d. The permit shall describe the block of the street for which the permit is valid, and the contractor shall be limited to parking on that block.
  - e. Any contractor wishing to extend a permit beyond the two-month period set forth in Subsection (8)(b) shall first receive the concurrence of the Alderpersons representing the district in which the block is located. Such

Page 62 102

- permits may be extended by aldermanic approval for an additional two (2) months for a total of four (4) months.
- f. Any person aggrieved by the issuance or nonissuance of a permit under this subsection may appeal to the <u>Public WorksSafety and Development</u> Committee of the Common Council.

**SECTION 21:** <u>AMENDMENT</u> "10.107 Residential Parking Privileges For Commuter Impacted Areas" of the City Of West Allis Municipal Code is hereby *amended* as follows:

#### AMENDMENT

10.107 Residential Parking Privileges For Commuter Impacted Areas

- 1. Purpose. To reduce commuter traffic, encourage the use of mass transit facilities, reduce the hazards to health and safety associated with heavy commuter traffic and to provide parking for residents who do not have adequate off-street parking facilities available to them, it is declared necessary to establish a permit system, as hereinafter provided, whereby vehicles bearing a valid residential parking permit may park in excess of posted time limits on certain designated streets between the hours of 8:00 a.m. and 9:00 p.m. of any day. It is intended that this reduction will reduce automobile commuting and its accompanying energy waste and air pollution, reduce the total vehicle miles of travel in the affected area and alleviate traffic congestion, illegal parking and related health and safety standards. [Ord. 6211, 3/5/1996]
- 2. Definitions.
  - a. "Residential parking area" shall mean a contiguous or nearly contiguous area containing public street(s) or portion thereof primarily abutted by residential property or residential and non-business property, such as schools, parks, churches, hospitals and nursing homes.
  - b. "Commuter vehicle" shall mean a motor vehicle parked in a residential area by a person not a resident thereof.
  - c. "Dwelling unit" shall mean one or more rooms which are arranged, designed or used as living quarters for one family only. Individual bathrooms and complete single kitchen facilities, permanently installed, shall be included with each dwelling unit.
- 3. Area and Street Eligibility. A residential street(s) or part(s) thereof shall be deemed eligible for designation as a residential parking area, if each of the following criteria are met:
  - a. At least one side or fifty percent (50%) of each street or portion for which residential parking is requested must be zoned residential.
  - b. On streets that have restricted parking, a majority of the on-street parking spaces must be occupied by commuter vehicles a majority of the time between 8:00 a.m. and 6:00 p.m., except Sunday and holidays.

Page 63 103

- The City Engineer, or his designee, shall prepare and file with the Common Council a written report regarding eligibility of a street(s) or portion thereof for designation as a residential parking area. No hearing shall be held and no area designated unless it is not found that the criteria set forth above are met.
- 4. Area and Street Designation. The Common Council shall designate residential parking areas or remove the designation in the case of an established permit parking area. Prior to designation or withdrawal of such designation once it is established, the Common Council, upon due notice, shall hold a public hearing. During such hearing, any interested person shall be entitled to appear and be heard. In determining whether an area identified as eligible for residential permit parking shall be designated, or such designation removed, as residential permit parking area, the Common Council shall consider:
  - a. The likelihood of alleviating traffic congestion, illegal parking and related health and safety hazards.
  - b. The willingness of the residents of the street or portion thereof to pay the cost for residential permit parking.
- 5. Issuance of Permit. Following designation of residential permit parking area, the City Engineer shall issue appropriate permits, as hereinafter provided. A permit shall be issued upon application and payment of the applicable fee, only to the owner or operator of a motor vehicle who resides on property immediately adjacent to the street(s) or portion(s) thereof within the residential permit parking area. Not more than one residential parking permit may be issued to each dwelling unit in the residential parking area. A duplicate permit shall be issued only if all or part of the original permit is produced at the time that the duplicate permit is applied for, or if proof of theft of the vehicle is demonstrated to the satisfaction of the City Engineer. A residential parking permit will not be issued to the owner or operator of a motor vehicle having an outstanding parking warrant.
- 6. Application. The application for a permit shall contain the name of the owner or operator of the motor vehicle, residential address, the motor vehicle's make, model, registration number and the number of the applicant's operator's permit. The motor vehicle's registration and the operator's drivers license or operator's affidavit of residence shall be required to be presented to the City Engineer at the time of making said application in order to verify that the applicant legally resides at the address for which the permit is requested. The owner or operator of any motor vehicle applying for a residential parking permit shall have valid State of Wisconsin motor vehicle license plates on the vehicle. Only one residential parking permit shall be issued per dwelling unit. The permit shall be renewed monthly upon such conditions and procedures as the City Engineer shall specify. The permit shall display the motor vehicle's license and expiration date.
- 7. Parking Permits. A residential parking permit is valid only when visible and properly displayed on the vehicle when parked in the designated area where the resident resides. Use of said permit shall be restricted to streets designated for residential permit parking within the designated area. While a vehicle for which a residential parking permit has been issued is so parked, such permit shall be displayed on the rear left side window of the vehicle. A residential parking permit shall not guarantee or reserve to

Page 64 104

the holder a parking space on residential streets designed for permit parking. A residential parking permit shall not authorize the holder thereof to stand or park a motor vehicle in such places or during such times as the stopping, standing or parking of motor vehicles is prohibited or set aside to specific types of vehicles, nor exempt the holder from the observance of any parking or traffic regulation other than the specified hourly parking limit. Residential parking permit privileges may be temporarily suspended by the City for snow removal, emergency or construction purposes.

- 8. Transferability and Violations.
  - a. Only the registered motor vehicle named on the residential parking permit shall be eligible to display the permit. Any transference of this permit to a vehicle other than that named on the permit shall constitute a violation of this section.
  - b. It shall constitute a violation of this section for any person to falsely represent himself/herself as eligible for a residential parking permit or to furnish any false information in an application to the City Engineer in order to obtain a residential parking permit.
  - c. The City Engineer is authorized and directed to revoke the residential parking permit of any permittee found to be in violation of this section and, upon written notification thereof, the permittee shall surrender such permit to the Engineer. Failure, when so requested to surrender a revoked parking permit, shall constitute a violation of this section.
  - d. It shall be a violation of this section for any person to copy, reproduce or resell a permit.
- 9. Permit Fees. Permits shall be issued for each month, calendar quarter or semiannual period. There shall be no proration or refund of the required fee. The fee shall be listed in the Fee Schedule. However, if the applicant has a valid all-night parking permit under Section 10.105 of this Code for the same month, calendar quarter or semiannual period for which application is made, the corresponding fee shall be waived. [Ord. 6180 (repeal & recreate), 9/5/1995]
- 10. Severability. The provisions of this section shall be severable. If any provision of this section is invalid or if the application thereof to any person or circumstances is held invalid, such invalidity shall not affect the other provisions or application which can be given effect without the invalid provision or application. It is expressly declared that if any provision of this section is declared invalid that, notwithstanding, the Common Council would have passed the other provisions of this section.
- 11. Temporary Contractor Permits. [Ord. O-2014-0014, 2/18/2014]
  - a. "Contractor" means a person, business, corporation or other entity that undertakes a contract to provide materials or labor to perform a service or do a job at a location in the City.
  - b. Subsection (5) notwithstanding, a contractor is eligible for up to three (3) permits for an identified vehicle or vehicles per address per month. Such permit(s) shall be valid for one (1) month, with a one-month extension if the criteria set forth in Subsections (c) and (d) are met.
  - c. A fee listed in the Fee Schedule is paid.
  - d. The permit shall describe the block of the street for which the permit is valid,

Page 65 105

- and the contractor shall be limited to parking on that block.
- e. Any contractor wishing to extend a permit beyond the two-month period set forth in Subsection (11)(b) shall first receive the concurrence of the Alderpersons representing the district in which the block is located. Such permits may be extended by aldermanic approval for an additional two (2) months for a total of four (4) months.
- f. Any person aggrieved by the issuance or nonissuance of a permit under this subsection may appeal to the Safety and DevelopmentPublic Works

  Committee of the Common Council.

[Ord. 6211, 3/5/1996]

**SECTION 22:** <u>AMENDMENT</u> "10.13 Off-Street Parking Lots" of the City Of West Allis Municipal Code is hereby *amended* as follows:

#### AMENDMENT

# 10.13 Off-Street Parking Lots

- 1. Regulation: Construction Requirements.
  - a. Definitions. Off-street parking lots are hereby defined as follows:
    - i. Vacant lots or lands upon which motor vehicles in any number, with or without fee, are habitually parked or stored.
    - ii. Residential lots or lands upon which a principal residential building is located and upon which motor vehicles in excess of three (3) are habitually parked or stored.
    - iii. Commercial, business or industrial lots or lands upon which a principal building (nonresidential) is located and upon which more than three (3) motor vehicles are habitually parked or stored.
    - iv. Included in the definition of off-street parking lots are used car lots and parking or storage lots maintained in conjunction with an industrial or commercial building or business. This enumeration is not exclusive. Not included are parking lots maintained in conjunction with a church, school or playground where use is occasional rather than daily, and safety and other problems are minimized.
  - b. (Reserved).
  - c. (Reserved).
  - d. Minimum Construction and Maintenance Standards. Off-street parking lots shall be designed, constructed and maintained with macadam, concrete, sealcoat or similar suitable surface to eliminate dust, dirt and mud. Entrances and exits shall be clearly visible and marked where, in the judgment of the Building Inspector, safety requires it. The Building Inspector may impose such additional construction and maintenance requirements as are necessary to

Page 66 106

eliminate dust, mud and dirt and to safeguard the public safety. Lots and adjoining sidewalks and driveways shall be kept reasonably clean. No vehicles shall be permitted to project into the public sidewalk, alley or street, not shall any vehicles be allowed to encroach upon abutting premises owned by others. Wheel chocks, guard rails or bumper posts, so designed and permanently constructed as to prevent the intentional or accidental movement of any automobile from the premises onto or across the public highway or public sidewalk or onto premises owned by others, shall be provided on each off-street parking lot, as herein defined.

- e. Issuance of Permit. Upon an application properly executed and minimum construction and maintenance standards being duly met, the Code Enforcement Director shall issue an off-street parking lot license.
- f. Exceptions.
  - i. Parking Emergencies. The Chief of Police may declare off-street parking emergencies during such times as State Fair week and similar events, during which the provisions of this subsection shall not apply.
  - ii. Churches, Schools, Playgrounds. Off-street parking lots maintained in conjunction with a church, school or playground, where the use is occasional, and dust, dirt, mud and safety and other problems are minimized, shall be exempt from the provisions of this subsection.
  - iii. Municipal Parking Lots. Off-street parking lots owned or operated by the City shall conform to minimum construction and maintenance standards, but shall not be required to be licensed.
- 2. Vocational School Parking Lot. No motor vehicle shall be parked in the parking lot immediately adjacent to the West Allis Vocational School, 1216 S. 71 St., and commonly known as the Vocational School parking lot, unless permission has been obtained from the Director of the Vocational School and the vehicle has been marked with an identifying tag or insignia issued for that purpose.
- 3. Municipal Market Site.
  - a. No operator of any vehicle shall park a vehicle on the Municipal Market Site for a period of time longer than one (1) hour from May 1 to December 1 on market days only, between the hours of 1 p.m. and 9 p.m.
  - b. Parking at any other time on the Municipal Market Site shall be prohibited, except at such times and under such terms and regulations as the Market Commission may establish.
- 4. Library Parking Lots.
  - a. The following regulations are established for parking on lots operated in connection with municipal branch libraries:
    - i. Parking of vehicles shall be restricted to library patrons and employees.
    - ii. Vehicles may be parked only between the hours of 8:00 a.m. and 10:00 p.m. Parking during any other hours is prohibited.
- 5. Extensions.
  - a. Application. The owner or owners of lots or lands ordered improved by the Code Enforcement Director to conform with the surfacing and/or drainage

Page 67 107

- requirements of this section may apply to the Safety & DevelopmentPublic Safety Committee for an extension of time in which to comply with any such order. All such orders shall contain a statement regarding an owner's rights under the provisions of this subsection. Applications for an extension shall be filed with City Clerk within thirty (30) days of the date of the service of the order for improvement.
- b. Hearings. The Safety & DevelopmentPublic Safety Committee shall fix a reasonable time for a hearing of an application. Notice of hearing shall be mailed to the applicant and to the owners of the land immediately adjacent to the land included in the application extending one hundred fifty (150) feet therefrom and the owners of the land directly opposite thereto extending one hundred fifty (150) feet from the street frontage of such opposite land. In addition, notice shall be published in the official City newspaper as a Class 1 notice, pursuant to Chapter 985 of the Wisconsin Statutes. The Safety & DevelopmentPublic Safety Committee shall have the power to adjourn the hearing at the request of the applicant for good and sufficient reason. At the hearing, the applicant and any parties in interest may appear and may offer testimony which is relevant to the hearing. The proceedings at such hearing, including the findings and decision of the Committee, shall be summarized, reduced to writing and entered as a matter of public record in the office of the City Clerk.
- c. Grant of Extension. Within a reasonable time after hearing, the Safety & DevelopmentPublic Safety Committee shall grant an extension for a period not to exceed three (3) years from the date of the order for improvement, if it finds that any such extension will not have a substantial adverse effect upon the health, safety or property interests of individual persons or the public generally. In making its findings, the Safety & DevelopmentPublic Safety Committee shall consider, among other things, hazards or injury to persons or property which may result in the absence of proper drainage and/or proper surfacing. In granting any such extension, the Committee may stipulate such conditions as may be necessary for the protection of any such health, safety or property interests. Only one extension shall be granted for any off-street parking lot. A copy of the decision of the Committee shall be mailed to or served on the applicant and other persons appearing of record at the hearing.
- d. Application Fee. A fee listed in the Fee Schedule shall accompany an application to defray a portion of the publication and administrative costs in processing the application. The fee shall not be refunded in whole or in part under any circumstances.
- e. Penalties. The proper filing of an application for extension within the time provided herein shall toll all penalties provided for any violations of the order for improvements until a final decision has been issued on the merits of such application.
- f. Exceptions. This subsection shall not apply to off-street parking lot improvements required in connection with the erection, enlargement or expansion of any building or structure.

Page 68 108

**SECTION 23:** <u>AMENDMENT</u> "12.70 FC - Flood Control District" of the City Of West Allis Municipal Code is hereby *amended* as follows:

#### AMENDMENT

#### 12.70 FC - Flood Control District

- 1. Statutory Authorization, Finding of Fact, Statement of Purpose, Title and General Provisions.
  - a. Statutory Authorization. This ordinance is adopted pursuant to the authorization in secs. 61.35 and 62.23, for villages and cities; secs. 59.69, 59.692, and 59.694 for counties; and the requirements in sec. 87.30, Wis. Stats.
  - b. Finding of Fact. Uncontrolled development and use of the floodplains and rivers of this municipality would impair the public health, safety, convenience, general welfare and tax base.
  - c. Statement of Purpose. This ordinance is intended to regulate floodplain development to:
    - i. Protect life, health and property;
    - ii. Minimize expenditures of public funds for flood control projects;
    - iii. Minimize rescue and relief efforts undertaken at the expense of the taxpayers;
    - iv. Minimize business interruptions and other economic disruptions;
    - v. Minimize damage to public facilities in the floodplain;
    - vi. Minimize the occurrence of future flood blight areas in the floodplain;
    - vii. Discourage the victimization of unwary land and homebuyers;
    - viii. Prevent increases in flood heights that could increase flood damage and result in conflicts between property owners; and
    - ix. Discourage development in a floodplain if there is any practicable alternative to locate the activity, use or structure outside of the floodplain.
  - d. Title. This section shall be known as the Floodplain Zoning Ordinance for the City of West Allis, Wisconsin.
  - e. General Provisions.
    - i. Areas to be Regulated. This ordinance regulates all areas that would be covered by the regional flood or base flood. Note: Base flood elevations are derived from the flood profiles in the Flood Insurance Study. Regional flood elevations may be derived from other studies. Areas covered by the base flood are identified as A-Zones on the Flood Insurance Rate Map.
    - ii. Official Maps and Revisions. The boundaries of all floodplain districts are designated as floodplains or A Zones on the maps listed below and the revisions in the City of West Allis Floodplain Appendix. Any

Page 69 109

change to the base flood elevations (BFE) in the Flood Insurance Study (FIS) or on the Flood Insurance Rate Map (FIRM) must be reviewed and approved by the DNR and FEMA before it is effective. No changes to regional flood elevations (RFEs) on non-FEMA maps shall be effective until approved by the DNR. These maps and revisions are on file in the office of the Engineering Department, City of West Allis. If more than one map or revision is referenced, the most restrictive information shall apply. [Ord. O-2008-0033, 7/1/2008]

OFFICIAL MAPS: Based on the Milwaukee County Flood Insurance Study (FIS), dated September 2008, volume numbers (55079CV001A, 55079CV002A, 55079CV003A, 55079CV004A, 55079CV005A

(1) Milwaukee County Flood Insurance Rate Map (FIRM), panel numbers 55079C0064E, 55079C0068E, 55079C0069E, 55079C0127E, 55079C0131E, 55079C0132E and 55079C0151E, dated September 26, 2008, with corresponding profiles that are based on the FIS.

Approved by: The DNR and FEMA

- iii. Establishment of Districts. The regional floodplain areas are divided into three districts as follows:
  - (1) The Floodway District (FW) is the channel of a river or stream and those portions of the floodplain adjoining the channel required to carry the regional floodwaters.
  - (2) The Floodfringe District (FF) is that portion of the floodplain between the regional flood limits and the floodway.
  - (3) The General Floodplain District (GFP) is those areas that have been or may be covered by floodwater during the regional flood.
- iv. Locating Floodplain Boundaries. Discrepancies between boundaries on the official Floodplain Zoning Map and actual field conditions shall be resolved using the criteria in Paragraphs a or b below. If a significant difference exists, the map shall be amended according to Subsection (8). The Zoning Administrator can rely on a boundary derived from a profile elevation to grant or deny a land use permit, whether or not a map amendment is required. The Zoning Administrator shall be responsible for documenting actual predevelopment field conditions and the basis upon which the district boundary was determined and for initiating any map amendments required under this section. Disputes between the Zoning Administrator and an applicant over the district boundary line shall be settled according to Subsection (7)(c)(iii) and the criteria in Paragraphs a and b below.
  - (1) If flood profiles exist, the map scale and the profile elevations

Page 70 110

- shall determine the district boundary. The regional or base flood elevations shall govern if there are any discrepancies.
- (2) Where flood profiles do not exist, the location of the boundary shall be determined by the map scale, visual on-site inspection and any information provided by the Department.

Note: Where the flood profiles are based on established base flood elevations from a FIRM, FEMA must also approve any map amendment pursuant to Subsection (8)(a)(vi).

- v. Removal of Lands from Floodplain. Compliance with the provisions of this section shall not be grounds for removing land from the floodplain unless it is filled at least two (2) feet above the regional or base flood elevation, the fill is contiguous to land outside the floodplain, and the map is amended pursuant to Subsection (8). Note: This procedure does not remove the requirements for the mandatory purchase of flood insurance. The property owner must contact FEMA to request a Letter of Map Change (LOMC).
- vi. Compliance. Any development or use within the areas regulated by this ordinance shall be in compliance with the terms of this section, and other applicable local, state, and federal regulations.
- vii. Municipalities and State Agencies Regulated. Unless specifically exempted by law, all cities, villages, towns, and counties are required to comply with this ordinance and obtain all necessary permits. State agencies are required to comply if sec. 13.48(13), Wis. Stats., applies. The construction, reconstruction, maintenance and repair of state highways and bridges by the Wisconsin Department of Transportation is exempt when sec. 30.2022, Wis. Stats., applies.
- viii. Abrogation and Greater Restrictions.
  - (1) This ordinance supersedes all the provisions of any municipal zoning ordinance enacted under secs. 59.69, 59.692 or 59.694 for counties; sec. 62.23 for cities; or sec. 61.35 for villages; or sec. 87.30, Wis. Stats., which relate to floodplains. If another ordinance is more restrictive than this ordinance, that ordinance shall continue in full force and effect to the extent of the greater restrictions, but not otherwise.
  - (2) This ordinance is not intended to repeal, abrogate or impair any existing deed restrictions, covenants or easements. If this ordinance imposes greater restrictions, the provisions of this ordinance shall prevail.
- ix. Interpretation. In their interpretation and application, the provisions of this ordinance are the minimum requirements liberally construed in favor of the governing body and are not a limitation on or repeal of any other powers granted by the Wisconsin Statutes. If a provision of this ordinance, required by Chapter NR 116, Wis. Adm. Code, is unclear, the provision shall be interpreted in light of the standards in

Page 71 111

- effect on the date of the adoption of this ordinance or in effect on the date of the most recent text amendment to this ordinance.
- x. Warning and Disclaimer of Liability. The flood protection standards in this ordinance are based on engineering experience and scientific research. Larger floods may occur or the flood height may be increased by man made or natural causes. This ordinance does not imply or guarantee that non-floodplain areas or permitted floodplain uses will be free from flooding and flood damages. Nor does this ordinance create liability on the part of, or a cause of action against, the municipality or any officer or employee thereof for any flood damage that may result from reliance on this ordinance.
- xi. Severability. Should any portion of this ordinance be declared unconstitutional or invalid by a court of competent jurisdiction, the remainder of this ordinance shall not be affected.
- xii. General Development Standards. The community shall review all permit applications to determine whether proposed building sites will be reasonably safe from flooding. If a proposed building site is in a flood-prone area, all new construction and substantial improvements shall be designed or modified and adequately anchored to prevent flotation, collapse, or lateral movement of the structure resulting from hydrodynamic and hydrostatic loads; be constructed with materials resistant to flood damage; be constructed by methods and practices that minimize flood damages, and be constructed with electrical, heating, ventilation, plumbing, and air-conditioning equipment and other service facilities designed and/or located so as to prevent water from entering or accumulating within the components during conditions of flooding. Subdivisions shall be reviewed for compliance with the above standards. All subdivision proposals (including manufactured home parks) shall include regional flood elevation and floodway data for any development that meets the subdivision definition of this ordinance.
- 2. General Standards Applicable to All Floodplain Districts.
  - a. Hydraulic and Hydrologic Analyses.
    - i. Except as allowed in Paragraph (iii) below, no floodplain development shall:
      - (1) Obstruct flow, defined as development which blocks the conveyance of floodwaters by itself or with other development, increasing regional flood height; or
      - (2) Increase regional flood height due to floodplain storage area lost, which equals or exceeds one-tenth (one-tenth (0.01)) foot
    - ii. The Zoning Administrator shall deny permits if it is determined the proposed development will obstruct flow or increase regional flood heights one-tenth (one-tenth (0.01)) foot or more, based on the officially adopted FIRM or other adopted map, unless the provisions

Page 72 112

of Paragraph (iii) are met.

and the DNR.

- iii. Obstructions or increases equal to or greater than one-tenth (0.01) foot may only be permitted if amendments are made to this ordinance, the official floodplain zoning maps, floodway lines and water surface profiles, in accordance with Subsection (8).

  Note: This section refers to obstructions or increases in base flood elevations as shown on the officially adopted FIRM or other adopted map. Any such alterations must be reviewed and approved by FEMA
- b. Watercourse Alterations. No land use permit to alter or relocate a watercourse in a mapped floodplain shall be issued until the local official has notified in writing all adjacent municipalities, the Department and FEMA regional offices and required the applicant to secure all necessary state and federal permits. The flood carrying capacity of any altered or relocated watercourse shall be maintained.
  - As soon as is practicable, but not later than six months after the date of the watercourse alteration or relocation, the Zoning Administrator shall notify FEMA of the changes by submitting appropriate technical or scientific data in accordance with NFIP guidelines that shall be used to revise the FIRM, risk premium rates and floodplain management regulations as required.
- c. Chapters 30 and 31, Wis. Stats., Development. Development which requires a permit from the Department, under Chapters 30 and 31, Wis. Stats., such as docks, piers, wharves, bridges, culverts, dams and navigational aids, may be allowed if the necessary permits are obtained and amendments to the floodway lines, water surface profiles, BFE's established in the FIS, or other data from the officially adopted FIRM, or other floodplain zoning maps or the floodplain zoning ordinance are made according to Subsection (8).
- d. Public or Private Campgrounds. Public or private campgrounds shall have a low flood damage potential and shall meet the following provisions:
  - i. The campground is approved by the Department of Health and Family Services.
  - ii. A land use permit for the campground is issued by the Zoning Administrator.
  - iii. The character of the river system and the elevation of the campground is such that a seventy-two (72) hour warning of an impending flood can be given to all campground occupants.
  - iv. There is an adequate flood warning procedure for the campground that offers the minimum notice required under this section to all persons in the campground. This procedure shall include a written agreement between the campground owner, the municipal emergency government coordinator and the chief law enforcement official which specifies the flood elevation at which evacuation shall occur, personnel responsible for monitoring flood elevations, types of warning systems to be used and the procedures for notifying at-risk parties, and the methods and personnel responsible for conducting the

Page 73 113

- evacuation.
- v. This agreement shall be for no more than one (1) calendar year, at which time the agreement shall be reviewed and updated, by the officials identified in Paragraph (iv), to remain in compliance with all applicable regulations, including those of the State Department of Health and Family Services and all other applicable regulations.
- vi. Only camping units are allowed.
- vii. The camping units may not occupy any site in the campground for more than one hundred eighty (180) consecutive days, at which time the camping unit must be removed from the floodplain for a minimum of twenty-four (24) hours.
- viii. All camping units that remain on site for more than thirty (30) days shall be issued a limited authorization by the campground operator, a written copy of which is kept on file at the campground. Such authorization shall allow placement of a camping unit for a period not to exceed one hundred eighty (180) days and shall ensure compliance with all the provisions of this section.
- ix. The municipality shall monitor the limited authorizations issued by the campground operator to assure compliance with the terms of this section.
- x. All camping units that remain in place for more than one hundred eighty (180) consecutive days must meet the applicable requirements in either Subsection (3) or (4) for the floodplain district in which the structure is located.
- xi. The campground shall have signs clearly posted at all entrances warning of the flood hazard and the procedures for evacuation when a flood warning is issued.
- xii. All service facilities, including but not limited to refuse collection, electrical service, natural gas lines, propane tanks, sewage systems and wells shall be properly anchored and placed at or floodproofed to the flood protection elevation.
- 3. Floodway District (FW).
  - a. Applicability. This subsection applies to all floodway areas on the floodplain zoning maps and those identified pursuant to Subsection (5)(d).
  - b. Permitted Uses. The following open space uses are allowed in the floodway district and the floodway areas of the general floodplain district, if
    - they are not prohibited by any other ordinance; they meet the standards in Subsection (3)(c) and (d); and all permits or certificates have been issued according to Subsection (7)(a):
      - i. Agricultural uses, such as farming, outdoor plant nurseries, horticulture, viticulture and wild crop harvesting.
      - ii. Nonstructural industrial and commercial uses, such as loading areas, parking areas and airport landing strips.

Page 74 114

- iii. Nonstructural recreational uses, such as golf courses, tennis courts, archery ranges, picnic grounds, boat ramps, swimming areas, parks, wildlife and nature preserves, game farms, fish hatcheries, shooting, trap and skeet activities, hunting and fishing areas and hiking and horseback riding trails, subject to the fill limitations of Subsection (3) (c)(iv).
- iv. Uses or structures accessory to open space uses, or classified as historic structures that comply with Subsections (3)(c) and (d).
- v. Extraction of sand, gravel or other materials that comply with Subsection (3)(c)(iv).
- vi. Functionally water dependent uses, such as docks, piers or wharves, dams, flowage areas, culverts, navigational aids and river crossings of transmission lines, and pipelines that comply with Chapters 30 and 31. Wis. Stats.
- vii. Public utilities, streets and bridges that comply with Subsection (3)(c) (iii).
- c. Standards for Developments in Floodway Areas.
  - i. General.
    - (1) Any development in floodway areas shall comply with Subsection (2) and have a low flood damage potential.
    - (2) Applicants shall provide the following data to determine the effects of the proposal according to Subsection (2)(a):
      - (A) A cross section elevation view of the proposal, perpendicular to the watercourse, showing if the proposed development will obstruct flow; or
      - (B) An analysis calculating the effects of this proposal on regional flood height.
    - (3) The Zoning Administrator shall deny the permit application if the project will increase flood elevations upstream or downstream one-tenth (0.01) foot or more, based on the data submitted for Paragraph b. above.
  - ii. Structures. Structures accessory to permanent open space uses, classified as historic structures, or functionally dependent on a waterfront location may be allowed by permit if the structures comply with the following criteria:
    - (1) The structures are not designed for human habitation and do not have a high flood damage potential;
    - (2) The structures are constructed and placed on the building site so as to increase flood heights less than one-tenth (0.01) foot and minimally obstruct the flow of floodwaters. Structures shall be constructed with the long axis parallel to the flow of floodwaters and on the same line as adjoining structures;
    - (3) The structures are properly anchored to prevent them from floating away and restricting bridge openings or other restricted sections of the stream or river; and

Page 75 115

- (4) The structures have all service facilities at or above the flood protection elevation.
- iii. Public Utilities, Streets and Bridges. Public utilities, streets and bridges may be allowed by permit, if:
  - (1) Adequate floodproofing measures are provided to the flood protection elevation; and
  - (2) Construction meets the development standards of Subsection (2)(a).
- iv. Fills or Deposition of Materials. Fills or deposition of materials may be allowed by permit, if:
  - (1) The requirements of Subsection (2)(a) are met;
  - (2) No material is deposited in the navigable channel unless a permit is issued by the Department pursuant to Chapter 30, Wis. Stats., and a permit pursuant to Section 404 of the Federal Water Pollution Control Act, Amendments of 1972, 33 U.S.C. § 1344 has been issued, if applicable, and the other requirements of this section are met;
  - (3) The fill or other materials will be protected against erosion by riprap, vegetative cover, sheet piling or bulkheading; and
  - (4) The fill is not classified as a solid or hazardous material.
- d. Prohibited Uses. All uses not listed as permitted uses in Subsection (3)(b) are prohibited, including the following uses:
  - i. Habitable structures, structures with high flood damage potential, or those not associated with permanent open-space uses;
  - ii. Storing materials that are buoyant, flammable, explosive, injurious to property, water quality, or human, animal, plant, fish or other aquatic life:
  - iii. Uses not in harmony with or detrimental to uses permitted in the adjoining districts;
  - iv. Any private or public sewage systems, except portable latrines that are removed prior to flooding and systems associated with recreational areas and Department-approved campgrounds that meet the applicable provisions of local ordinances and Chapter COMM 83, Wis. Adm. Code.
  - v. Any public or private wells which are used to obtain potable water, except those for recreational areas that meet the requirements of local ordinances and Chapters NR 811 and NR 812, Wis. Adm. Code;
  - vi. Any solid or hazardous waste disposal sites;
  - vii. Any wastewater treatment ponds or facilities, except those permitted under sec. NR 110.15(3)(b), Wis. Adm. Code;
  - viii. Any sanitary sewer or water supply lines, except those to service existing or proposed development located outside the floodway which complies with the regulations for the floodplain area occupied.
- 4. Floodfringe District (FF).

Page 76 116

- a. Applicability. This subsection applies to all floodfringe areas shown on the floodplain zoning maps and those identified pursuant to Subsection (5)(d).
- b. Permitted Uses. Any structure, land use, or development is allowed in the floodfringe district if the standards in Subsection (4)(c) are met, the use is not prohibited by this or any other ordinance or regulation and all permits or certificates specified in Subsection (7)(a) have been issued.
- c. Standards for Development in Floodfringe Areas. Subsection (2)(a) shall apply in addition to the following requirements according to the use requested.
  - i. Residential Uses. Any habitable structure, including a manufactured home, which is to be erected, constructed, reconstructed, altered, or moved into the floodfringe area, shall meet or exceed the following standards;
    - (1) The elevation of the lowest floor, excluding the basement or crawlway, shall be at or above the flood protection elevation on fill. The fill shall be one (1) foot or more above the regional flood elevation extending at least fifteen (15) feet beyond the limits of the structure. The Department may authorize other floodproofing measures if the elevations of existing streets or sewer lines makes compliance with the fill standards impractical;
    - (2) The basement or crawlway floor may be placed at the regional flood elevation if it is floodproofed to the flood protection elevation. No basement or crawlway floor is allowed below the regional flood elevation;
    - (3) Contiguous dryland access shall be provided from a structure to land outside of the floodplain, except as provided in Paragraph d.
    - (4) In developments where existing street or sewer line elevations make compliance with Paragraph c impractical, the municipality may permit new development and substantial improvements where access roads are at or below the regional flood elevation, if:
      - (A) The municipality has written assurance from police, fire and emergency services that rescue and relief will be provided to the structure(s) by wheeled vehicles during a regional flood event; or
      - (B) The municipality has a natural disaster plan approved by Wisconsin Emergency Management and the Department.
  - ii. Accessory Structures or Uses. An accessory structure or use not connected to a principal structure shall be constructed with its lowest floor at or above the regional flood elevation, subject to flood velocities of no more than two (2) feet per second, and shall meet all the provisions of Subsections (3)(c)(ii)a, b, c and d and sub. (vi) below.

Page 77 117

- iii. Commercial Uses. Any commercial structure which is erected, altered or moved into the floodfringe area shall meet the requirements of Subsection (4)(c)(i). Subject to the requirements of sub. (vi), storage yards, surface parking lots and other such uses may be placed at lower elevations if an adequate warning system exists to protect life and property.
- iv. Manufacturing and Industrial Uses. Any manufacturing or industrial structure which is erected, altered or moved into the floodfringe area shall be protected to the flood protection elevation using fill, levees, floodwalls, or other flood proofing measures in Subsection (7)(e). Subject to the requirements of sub. (vi), storage yards, surface parking lots and other such uses may be placed at lower elevations if an adequate warning system exists to protect life and property.
- v. Storage of Materials. Materials that are buoyant, flammable, explosive, or injurious to property, water quality or human, animal, plant, fish or aquatic life shall be stored at or above the flood protection elevation or floodproofed in compliance with Subsection (7)(e). Adequate measures shall be taken to ensure that such materials will not enter the water body during flooding.
- vi. Public Utilities, Streets and Bridges. All utilities, streets and bridges shall be designed to be compatible with comprehensive floodplain development plans; and
  - (1) When failure of public utilities, streets and bridges would endanger public health or safety, or where such facilities are deemed essential, construction of and substantial improvements to such facilities may only be permitted if they are floodproofed in compliance with Subsection (7)(e) to the flood protection elevation;
  - (2) Minor roads or nonessential utilities may be constructed at lower elevations if they are designed to withstand flood forces to the regional flood elevation.
- vii. Sewage Systems. All on site sewage disposal systems shall be floodproofed, pursuant to Subsection (7)(e), to the flood protection elevation and shall meet the provisions of all local ordinances and Chapter COMM 83, Wis. Adm. Code.
- viii. Wells. All wells shall be floodproofed, pursuant to Subsection (7)(e), to the flood protection elevation and shall meet the provisions of Chapters NR 811 and NR 812, Wis. Adm. Code.
- ix. Solid Waste Disposal Sites. Disposal of solid or hazardous waste is prohibited in floodfringe areas.
- x. Deposition of Materials. Any deposited material must meet all the provisions of this section.
- xi. Manufactured Homes.
  - (1) Owners or operators of all manufactured home parks and subdivisions shall provide adequate surface drainage to

Page 78 118

- minimize flood damage, and prepare, secure approval and file an evacuation plan, indicating vehicular access and escape routes, with local emergency management authorities.
- (2) In existing manufactured home parks, all new homes, replacement homes on existing pads, and substantially improved homes shall:
  - (A) Have the lowest floor elevated to the flood protection elevation; and
  - (B) Be anchored so they do not float, collapse or move laterally during a flood.
- (3) Outside of existing manufactured home parks, including new manufactured home parks and all single units outside of existing parks, all new, replacement and substantially improved manufactured homes shall meet the residential development standards for the floodfringe in Subsection (4) (c)(i).
- xii. Mobile Recreational Vehicles. All mobile recreational vehicles that are on site for one hundred eighty (180) consecutive days or more or are not fully licensed and ready for highway use shall meet the elevation and anchoring requirements in Subsection (4)(c)(xi)bi and ii. A mobile recreational vehicle is ready for highway use if it is on its wheels or jacking system, is attached to the site only by quick-disconnect utilities and security devices and has no permanently attached additions.
- 5. General Floodplain District (GFP).
  - a. Applicability. The provisions for this district shall apply to all floodplains for which flood profiles are not available or where flood profiles are available but floodways have not been delineated. Floodway and floodfringe districts shall be delineated when adequate data is available.
  - b. Permitted Uses. Pursuant to Subsection (5)(d), it shall be determined whether the proposed use is located within a floodway or floodfringe area.

    Those uses permitted in floodway [Subsection (3)(b)] and floodfringe areas [Subsection (4)(b)] are allowed within the general floodplain district, according to the standards of Subsection (5)(c), provided that all permits or certificates required under Subsection (7)(a) have been issued.
  - c. Standards for Development in the General Floodplain District. Subsection (3) applies to floodway areas, Subsection (4) applies to floodfringe areas. The rest of this section applies to either district.
  - d. Determining Floodway and Floodfringe Limits. Upon receiving an application for development within the general floodplain district, the Zoning Administrator shall:
    - i. Require the applicant to submit two (2) copies of an aerial photograph or a plan which shows the proposed development with respect to the general floodplain district limits, stream channel, and existing

Page 79 119

- floodplain developments, along with a legal description of the property, fill limits and elevations, building floor elevations and flood proofing measures;
- ii. Require the applicant to furnish any of the following information deemed necessary by the Department to evaluate the effects of the proposal upon flood height and flood flows, regional flood elevation and to determine floodway boundaries:
  - (1) A typical valley cross-section showing the stream channel, the floodplain adjoining each side of the channel, the cross sectional area to be occupied by the proposed development, and all historic high water information;
  - (2) Plan (surface view) showing elevations or contours of the ground; pertinent structure, fill or storage elevations; size, location and layout of all proposed and existing structures on the site; location and elevations of streets, water supply, and sanitary facilities; soil types and other pertinent information;
  - (3) Profile showing the slope of the bottom of the channel or flow line of the stream;
  - (4) Specifications for building construction and materials, floodproofing, filling, dredging, channel improvement, storage, water supply and sanitary facilities.
- iii. Transmit one (1) copy of the information described in Paragraphs (i) and (ii) to the Department Regional office along with a written request for technical assistance to establish regional flood elevations and, where applicable, floodway data. Where the provisions of Subsection (7)(a)(ii)c apply, the applicant shall provide all required information and computations to delineate floodway boundaries and the effects of the project on flood elevations.

#### 6. Nonconforming Uses.

- a. General.
  - i. Applicability. If these standards conform with sec. 59.69(10), Wis. Stats., for counties or sec. 62.23(7)(h), Wis. Stats., for cities and villages, they shall apply to all modifications or additions to any nonconforming use or structure and to the use of any structure or premises which was lawful before the passage of this section or any amendment thereto.
  - ii. The existing lawful use of a structure or its accessory use which is not in conformity with the provisions of this section may continue subject to the following conditions:
    - (1) No modifications or additions to a nonconforming use or structure shall be permitted unless they comply with this section. The words "modification" and "addition" include, but are not limited to, any alteration, addition, modification, structural repair, rebuilding or replacement of any such existing use, structure or accessory structure or use, Ordinary

Page 80 120

maintenance repairs are not considered an extension, modification or addition; these include painting, decorating, paneling and the replacement of doors, windows and other nonstructural components and the maintenance, repair or replacement of existing private sewage or water supply systems or connections to public utilities. Ordinary maintenance repairs do not include any costs associated with the repair of a damaged structure.

The construction of a deck that does not exceed 200 square feet and that is adjacent to the exterior wall of a principal structure is not an extension, modification or addition. The roof of the structure may extend over a portion of the deck in order to provide safe ingress and egress to the principal structure.

- (2) If a nonconforming use or the use of a nonconforming structure is discontinued for twelve (12) consecutive months, it is no longer permitted and any future use of the property, and any structure or building thereon, shall conform to the applicable requirements of this ordinance;
- (3) The municipality shall keep a record which lists all nonconforming uses and nonconforming structures, their present equalized assessed value, the cost of all modifications or additions which have been permitted, and the percentage of the structure's total current value those modifications represent;
- (4) No modification or addition to any nonconforming structure or any structure with a nonconforming use, which over the life of the structure would exceed fifty percent (50%) of its present equalized assessed value, shall be allowed unless the entire structure is permanently changed to a conforming structure with a conforming use in compliance with the applicable requirements of this section. Contiguous dry land access must be provided for residential and commercial uses in compliance with Subsection (4)(c)(i). The costs of elevating a nonconforming building or a building with a nonconforming use to the flood protection elevation are excluded from the fifty percent (50%) provisions of this paragraph;
- (5) (A) Except as provided in Paragraph 2, if any nonconforming structure or any structure with a nonconforming use is destroyed or is substantially damaged, it cannot be replaced, reconstructed or rebuilt unless the use and the structure meet the current ordinance requirements. A structure is

Page 81 121

- considered substantially damaged if the total cost to restore the structure to its predamaged condition exceeds fifty percent (50%) of the structure's present equalized assessed value.
- (B) For nonconforming buildings that are damaged or destroyed by a nonflood disaster, the repair or reconstruction of any such nonconforming building may be permitted in order to restore it after the nonflood disaster, provided that the nonconforming building will meet all of the minimum requirements under 44 CFR Part 60, or under the regulations promulgated thereunder.
- (6) A nonconforming historic structure may be altered if the alteration will not preclude the structures continued designation as a historic structure, the alteration will comply with Subsection (3)(c)(i), flood resistant materials are used, and construction practices and floodproofing methods that comply with Subsection (7)(e) are used.

#### b. Floodway Areas.

- i. No modification or addition shall be allowed to any nonconforming structure or any structure with a nonconforming use in a floodway area, unless such modification or addition:
  - (1) Has been granted a permit or variance which meets all ordinance requirements;
  - (2) Meets the requirements of Subsection (6)(a);
  - (3) Will not increase the obstruction to flood flows or regional flood height;
  - (4) Any addition to the existing structure shall be floodproofed, pursuant to Subsection (7)(e), by means other than the use of fill, to the flood protection elevation;
  - (5) The portions of the structure located below the Regional Flood Elevation must be constructed of flood resistant materials;
  - (6) It must be designed to allow for the automatic entry of flood waters; and
  - (7) Its use must be limited to parking and/or limited storage.
- ii. No new on site sewage disposal system, or addition to an existing on site sewage disposal system, except where an addition has been ordered by a government agency to correct a hazard to public health, shall be allowed in a floodway area. Any replacement, repair or maintenance of an existing on site sewage disposal system in a floodway area shall meet the applicable requirements of all municipal ordinances and Chapter COMM 83, Wis. Adm. Code.
- iii. No new well or modification to an existing well used to obtain potable water shall be allowed in a floodway area. Any replacement,

Page 82 122

repair or maintenance of an existing well in a floodway area shall meet the applicable requirements of all municipal ordinances and Chapters NR 811 and NR 812, Wis. Adm. Code.

# c. Floodfringe Areas.

- i. No modification or addition shall be allowed to any nonconforming structure or any structure with a nonconforming use unless such modification or addition has been granted a permit or variance by the municipality, and the modification or addition shall be placed on fill or floodproofed to the flood protection elevation in compliance with the standards for that particular use in Subsection (4)(c), except where Subsection (6)(c)(ii) is applicable.
- ii. Where compliance with the provisions of Paragraph (i) would result in unnecessary hardship and only where the structure will not be used for human habitation or be associated with a high flood damage potential, the Board of Adjustment/Appeals, using the procedures established in Subsection (7)(c), may grant a variance from those provisions of Paragraph (i) for modifications or additions, using the criteria listed below. Modifications or additions which are protected to elevations lower than the flood protection elevation may be permitted if:
  - (1) No floor is allowed below the regional flood elevation for residential or commercial structures;
  - (2) Human lives are not endangered;
  - (3) Public facilities, such as water or sewer, will not be installed;
  - (4) Flood depths will not exceed two (2) feet;
  - (5) Flood velocities will not exceed two (2) feet per second; and
  - (6) The structure will not be used for storage of materials as described in Subsection (4)(c)(vi).
- iii. If neither the provisions of Paragraph (i) or (ii) above can be met, one (1) addition to an existing room in a nonconforming building or a building with a nonconforming use may be allowed in the floodfringe, if the addition:
  - (1) Meets all other regulations and will be granted by permit or variance;
  - (2) Does not exceed sixty (60) square feet in area; and
  - (3) In combination with other previous modifications or additions to the building, does not exceed fifty percent (50%) of the present equalized assessed value of the building.
- iv. All new private sewage disposal systems, or addition to, replacement, repair or maintenance of a private sewage disposal system shall meet all the applicable provisions of all local ordinances and Chapter COMM 83, Wis. Adm. Code.
- v. All new wells, or addition to, replacement, repair or maintenance of a well shall meet the applicable provisions of this section and Chapters

Page 83 123

#### NR 811 and NR 812, Wis. Adm. Code.

- 7. Administration. Where a Zoning Administrator, planning agency or a board of adjustment/appeals has already been appointed to administer a zoning ordinance adopted under sec. 59.69, 59.692 or 62.23(7), Wis. Stats., these officials shall also administer this ordinance.
  - a. Zoning Administrator.
    - i. The Zoning Administrator is authorized to administer this section and shall have the following duties and powers:
      - (1) Advise applicants of the ordinance provisions, assist in preparing permit applications and appeals, and assure that the regional flood elevation for the proposed development is shown on all permit applications.
      - (2) Issue permits and inspect properties for compliance with provisions of this ordinance, and issue certificates of compliance where appropriate.
      - (3) Inspect all damaged floodplain structures and perform a substantial damage assessment to determine if substantial damage to the structures has occurred.
      - (4) Keep records of all official actions such as:
        - (A) All permits issued, inspections made, and work approved;
        - (B) Documentation of certified lowest floor and regional flood elevations for floodplain development;
        - (C) Records of water surface profiles, floodplain zoning maps and ordinances, nonconforming uses and structures including changes, appeals, variances and amendments.
        - (D) All substantial damage assessment reports for floodplain structures.
      - (5) Submit copies of the following items to the Department Regional office:
        - (A) Within ten (10) days of the decision, a copy of any decisions on variances, appeals for map or text interpretations, and map or text amendments;
        - (B) Copies of any case by case analyses, and any other information required by the Department including an annual summary of the number and types of floodplain zoning actions taken.
        - (C) Copies of substantial damage assessments performed and all related correspondence concerning the assessments.

Note: Information on conducting substantial damage assessments is available on the DNR website - http://dnr.wi.gov/org/water/wm/dsfm/flood/title.htm

Page 84 124

- (6) Investigate, prepare reports, and report violations of this ordinance to the municipal zoning agency and attorney for prosecution. Copies of the reports shall also be sent to the Department Regional office.
- (7) Submit copies of text and map amendments and biennial reports to the FEMA Regional office.
- ii. Land Use Permit. A land use permit shall be obtained before any new development or any repair or change in the use of a building or structure, including sewer and water facilities, may be initiated. Application to the Zoning Administrator shall include:
  - (1) General Information.
    - (A) Name and address of the applicant, property owner and contractor;
    - (B) Legal description, proposed use, and whether it is new construction or a modification;
  - (2) Site Development Plan. A site plan drawn to scale shall be submitted with the permit application form and shall contain:
    - (A) Location, dimensions, area and elevation of the lot;
    - (B) Location of the ordinary highwater mark of any abutting navigable waterways;
    - (C) Location of any structures with distances measured from the lot lines and street center lines;
    - (D) Location of any existing or proposed on site sewage systems or private water supply systems;
    - (E) Location and elevation of existing or future access roads:
    - (F) Location of floodplain and floodway limits as determined from the official floodplain zoning maps;
    - (G) The elevation of the lowest floor of proposed buildings and any fill using National Geodetic and Vertical Datum (NGVD);
    - (H) Data sufficient to determine the regional flood elevation in NGVD at the location of the development and to determine whether or not the requirements of Subsections (3) or (4) are met; and
    - (I) Data to determine if the proposed development will cause an obstruction to flow or an increase in regional flood height or discharge according to Subsection (2)(a). This may include any of the information noted in Subsection (3)(c)(i).
  - (3) Data Requirements to Analyze Developments.
    - (A) The applicant shall provide all survey data and computations required to show the effects of the project on flood heights, velocities and floodplain

Page 85 125

storage, for all subdivision proposals, as "subdivision" is defined in sec. 236, Wis. Stats., and other proposed developments exceeding five (5) acres in area or where the estimated cost exceeds one hundred twenty-five thousand dollars (\$125,000). The applicant shall provide:

- (a) An analysis of the effect of the development on the regional flood profile, velocity of flow and floodplain storage capacity;
- (b) A map showing location and details of vehicular access to lands outside the floodplain; and
- (c) A surface drainage plan showing how flood damage will be minimized. The estimated cost of the proposal shall include all structural development, landscaping, access and road development, utilities, and other pertinent items, but need not include land costs.
- (4) Expiration. All permits issued under the authority of this section shall expire sixty (60) days after issuance.
- iii. Certificate of Compliance. No land shall be occupied or used, and no building which is hereafter constructed, altered, added to, modified, repaired, rebuilt or replaced shall be occupied until a certificate of compliance is issued by the Zoning Administrator, except where no permit is required, subject to the following provisions:
  - (1) The certificate of compliance shall show that the building or premises or part thereof, and the proposed use, conform to the provisions of this ordinance;
  - (2) Application for such certificate shall be concurrent with the application for a permit;
  - (3) If all ordinance provisions are met, the certificate of compliance shall be issued within ten (10) days after written notification that the permitted work is completed;
  - (4) The applicant shall submit a certification signed by a registered professional engineer, architect or land surveyor that the fill, lowest floor and floodproofing elevations are in compliance with the permit issued. Floodproofing measures also require certification by a registered professional engineer or architect that floodproofing measures meet the requirements of Subsection (7)(e).
- iv. Other Permits. The applicant must secure all necessary permits from federal, state, and local agencies, including those required by the United States Army Corps of Engineers under Section 404 of the Federal Water Pollution Control Act, Amendments of 1972, 33

Page 86 126

U.S.C. § 1344.

- b. Zoning Agency.
  - i. The Plan Commission shall:
    - (1) Oversee the functions of the office of the Zoning Administrator; and
    - (2) Review and advise the governing body on all proposed amendments to this section, maps and text.
  - ii. This Zoning Agency shall not:
    - (1) Grant variances to the terms of the ordinance in place of action by the Board of Adjustment/Appeals; or
    - (2) Amend the text or zoning maps in place of official action by the Governing body.
- c. Board of Adjustment/Appeals. The Board of Adjustment/Appeals, created under sec. 59.694, Wis. Stats., for counties or sec. 62.23(7)(e), Wis. Stats., for cities or villages, is hereby authorized or shall be appointed to act for the purposes of this section. The Board shall exercise the powers conferred by Wisconsin Statutes and adopt rules for the conduct of business. The Zoning Administrator may not be the secretary of the Board.
  - i. Powers and Duties. The Board of Adjustment/Appeals shall:
    - (1) Appeals Hear and decide appeals where it is alleged there is an error in any order, requirement, decision or determination made by an administrative official in the enforcement or administration of this ordinance.
    - (2) Boundary Disputes Hear and decide disputes concerning the district boundaries shown on the official floodplain zoning map.
    - (3) Variances Hear and decide, upon appeal, variances from the ordinance standards.
  - ii. Appeals to the Board.
    - (1) Appeals to the Board may be taken by any person aggrieved, or by any officer or department of the municipality affected by any decision of the Zoning Administrator or other administrative officer. Such appeal shall be taken within thirty (30) days unless otherwise provided by the rules of the Board, by filing with the official whose decision is in question, and with the Board, a notice of appeal specifying the reasons for the appeal. The official whose decision is in question shall transmit to the Board all records regarding the matter appealed.
    - (2) Notice and Hearing for Appeals Including Variances.
      - (A) Notice The board shall:
        - (a) Fix a reasonable time for the hearing;
        - (b) Publish adequate notice pursuant to Wisconsin Statutes, specifying the date, time, place and subject of the hearing;

Page 87 127

- (c) Assure that notice shall be mailed to the parties in interest and the Department Regional office at least ten (10) days in advance of the hearing.
- (B) Hearing Any party may appear in person or by agent. The board shall:
  - (a) Resolve boundary disputes according to Subsection (7)(c)(iii).
  - (b) Decide variance applications according to Subsection (7)(c)(iv).
  - (c) Decide appeals of permit denials according to Subsection (7)(d).
- (3) Decision: The final decision regarding the appeal or variance application shall:
  - (A) Be made within a reasonable time;
  - (B) Be sent to the Department Regional office within ten (10) days of the decision;
  - (C) Be a written determination signed by the Chairman or Secretary of the Board;
  - (D) State the specific facts which are the basis for the Board's decision;
  - (E) Either affirm, reverse, vary or modify the order, requirement, decision or determination appealed, in whole or in part, dismiss the appeal for lack of jurisdiction or grant or deny the variance application;
  - (F) Include the reasons for granting an appeal, describing the hardship demonstrated by the applicant in the case of a variance, clearly stated in the recorded minutes of the Board proceedings.
- iii. Boundary Disputes. The following procedure shall be used by the Board in hearing disputes concerning floodplain district boundaries:
  - (1) If a floodplain district boundary is established by approximate or detailed floodplain studies, the flood elevations or profiles shall prevail in locating the boundary. If none exist, other evidence may be examined.
  - (2) In all cases, the person contesting the boundary location shall be given a reasonable opportunity to present arguments and technical evidence to the Board.
  - (3) If the boundary is incorrectly mapped, the Board should inform the zoning committee or the person contesting the boundary location to petition the governing body for a map amendment according to Subsection (8).
- iv. Variance.
  - (1) The Board may, upon appeal, grant a variance from the

Page 88 128

standards of this ordinance if an applicant convincingly demonstrates that:

- (A) Literal enforcement of the ordinance provisions will cause unnecessary hardship;
- (B) The hardship is due to adoption of the floodplain ordinance and unique property conditions, not common to adjacent lots or premises. In such case the ordinance or map must be amended;
- (C) The variance is not contrary to the public interest; and
- (D) The variance is consistent with the purpose of this ordinance in Subsection (1)(c).
- (2) In addition to the criteria in Paragraph a, to qualify for a variance under FEMA regulations, the following criteria must be met:
  - (A) The variance may not cause any increase in the regional flood elevation;
  - (B) Variances can only be granted for lots that are less than one-half (1/2) acre and are contiguous to existing structures constructed below the RFE;
  - (C) Variances shall only be granted upon a showing of good and sufficient cause, shall be the minimum relief necessary, shall not cause increased risks to public safety or nuisances, shall not increase costs for rescue and relief efforts and shall not be contrary to the purpose of the ordinance.
- (3) A variance shall not:
  - (A) Grant, extend or increase any use prohibited in the zoning district.
  - (B) Be granted for a hardship based solely on an economic gain or loss.
  - (C) Be granted for a hardship which is self created.
  - (D) Damage the rights or property values of other persons in the area.
  - (E) Allow actions without the amendments to this ordinance or map(s) required in Subsection (8)(a).
  - (F) Allow any alteration of an historic structure, including its use, which would preclude its continued designation as an historic structure.
- (4) When a floodplain variance is granted the Board shall notify the applicant in writing that it may increase flood insurance premiums and risks to life and property. A copy shall be maintained with the variance record.
- d. To Review Appeals of Permit Denials.
  - i. The Zoning Agency [Subsection (7)(b)] or Board shall review all data

Page 89 129

related to the appeal. This may include:

- (1) Permit application data listed in Subsection (7)(a)(ii).
- (2) Floodway/floodfringe determination data in Subsection (5) (d).
- (3) Data listed in Subsection (3)(c)(i)bii where the applicant has not submitted this information to the Zoning Administrator.
- (4) Other data submitted with the application, or submitted to the Board with the appeal.
- ii. For appeals of all denied permits the Board shall:
  - (1) Follow the procedures of Subsection (7)(c);
  - (2) Consider zoning agency recommendations; and
  - (3) Either uphold the denial or grant the appeal.
- iii. For appeals concerning increases in regional flood elevation the Board shall:
  - (1) Uphold the denial where the Board agrees with the data showing an increase in flood elevation. Increases equal to or greater than one-tenth (0.01) foot may only be allowed after amending the flood profile and map and all appropriate legal arrangements are made with all adversely affected property owners.
  - (2) Grant the appeal where the Board agrees that the data properly demonstrates that the project does not cause an increase equal to or greater than one-tenth (0.01) foot provided no other reasons for denial exist.

# e. Floodproofing.

- i. No permit or variance shall be issued until the applicant submits a plan certified by a registered professional engineer or architect that the floodproofing measures will protect the structure or development to the flood protection elevation.
- ii. Floodproofing measures shall be designed to:
  - (1) Withstand flood pressures, depths, velocities, uplift and impact forces and other regional flood factors;
  - (2) Protect structures to the flood protection elevation;
  - (3) Anchor structures to foundations to resist flotation and lateral movement; and
  - (4) Insure that structural walls and floors are watertight to the flood protection elevation, and the interior remains completely dry during flooding without human intervention.
- iii. Floodproofing measures could include:
  - (1) Reinforcing walls and floors to resist rupture or collapse caused by water pressure or floating debris.
  - (2) Adding mass or weight to prevent flotation.
  - (3) Placing essential utilities above the flood protection elevation.
  - (4) Installing surface or subsurface drainage systems to relieve

Page 90 130

- foundation wall and basement floor pressures.
- (5) Constructing water supply wells and waste treatment systems to prevent the entry of flood waters.
- (6) Putting cutoff valves on sewer lines or eliminating gravity flow basement drains.

#### f. Public Information.

- i. Place marks on structures to show the depth of inundation during the regional flood.
- ii. All maps, engineering data and regulations shall be available and widely distributed.
- iii. All real estate transfers should show what floodplain zoning district any real property is in.

#### 8. Amendments.

- a. General. The governing body may change or supplement the floodplain zoning district boundaries and this section in the manner provided by law. Actions which require an amendment include, but are not limited to, the following:
  - i. Any change to the official floodplain zoning map, including the floodway line or boundary of any floodplain area.
  - ii. Correction of discrepancies between the water surface profiles and floodplain zoning maps.
  - iii. Any fill in the floodplain which raises the elevation of the filled area to a height at or above the flood protection elevation and is contiguous to land lying outside the floodplain.
  - iv. Any fill or floodplain encroachment that obstructs flow, increasing regional flood height one-tenth (0.01) foot or more.
  - v. Any upgrade to a floodplain zoning ordinance text required by sec. NR 116.05, Wis. Adm. Code, or otherwise required by law, or for changes by the municipality.
  - vi. All channel relocations and changes to the maps to alter floodway lines or to remove an area from the floodway or the floodfringe that is based on a base flood elevation from a FIRM requires prior approval by FEMA.

Note: Consult the FEMA web site - www.fema.gov - for the map change fee schedule.

- b. Procedures. Ordinance amendments may be made upon petition of any interested party according to the provisions of sec. 62.23, Wis. Stats., for cities and villages, or sec. 59.69, Wis. Stats., for counties. Such petitions shall include all necessary data required by Subsections (5)(d) and (7)(a)(ii).
  - i. The proposed amendment shall be referred to the Zoning Agency for a public hearing and recommendation to the governing body. The amendment and notice of public hearing shall be submitted to the Department Regional office for review prior to the hearing. The

Page 91 131

- amendment procedure shall comply with the provisions of sec. 62.23, Wis. Stats., for cities and villages or sec. 59.69, Wis. Stats., for counties.
- ii. No amendments shall become effective until reviewed and approved by the Department.
- iii. All persons petitioning for a map amendment that obstructs flow, increasing regional flood height one-tenth (0.01) foot or more, shall obtain flooding easements or other appropriate legal arrangements from all adversely affected property owners and notify local units of government before the amendment can be approved by the governing body.
- iv. For amendments in areas with no water surface profiles, the Zoning Agency or Board shall consider data submitted by the Department, the Zoning Administrator's visual on site inspections and other available information. [See Subsection (1)(e)(iv).]
- 9. Enforcement and Penalties. Any violation of the provisions of this section by any person shall be unlawful and shall be referred to the Municipal Attorney who shall expeditiously prosecute all such violators. A violator shall, upon conviction, forfeit to the municipality a penalty of not less than one hundred dollars (\$100) and not more than five hundred dollars (\$500), together with a taxable cost of such action. Each day of continued violation shall constitute a separate offense. Every violation of this section is a public nuisance and the creation may be enjoined and the maintenance may be abated by action at suit of the municipality, the state, or any citizen thereof pursuant to sec. 87.30, Wis. Stats.
- 10. Definitions. Unless specifically defined, words and phrases in this ordinance shall have their common law meaning and shall be applied in accordance with their common usage. Words used in the present tense include the future, the singular number includes the plural and the plural number includes the singular. The word "may" is permissive, "shall" is mandatory and is not discretionary.
  - a. A-Zones. Those areas shown on the Official Floodplain Zoning Map which would be inundated by the regional flood. These areas may be numbered or unnumbered A Zones. The A Zones may or may not be reflective of flood profiles, depending on the availability of data for a given area.
  - b. Accessory Structure or Use. A facility, structure, building or use which is accessory or incidental to the principal use of a property, structure or building.
  - c. Base Flood. Means the flood having a one percent (1%) chance of being equaled or exceeded in any given year, as published by FEMA as part of a FIS and depicted on a FIRM.
  - d. Basement. Any enclosed area of a building having its floor subgrade, i.e., below ground level, on all sides.
  - e. Building. See Structure.
  - f. Bulkhead Line. A geographic line along a reach of navigable water that has been adopted by a municipal ordinance and approved by the Department pursuant to sec. 30.11, Wis. Stats., and which allows limited filling between this bulkhead line and the original ordinary highwater mark, except where

Page 92 132

- such filling is prohibited by the floodway provisions of this ordinance.
- g. Campground. Any parcel of land which is designed, maintained, intended or used for the purpose of providing sites for nonpermanent overnight use by four (4) or more camping units, or which is advertised or represented as a camping area.
- h. Camping Unit. Any portable device, no more than four hundred (400) square feet in area, used as a temporary shelter, including but not limited to a camping trailer, motor home, bus, van, pick-up truck, tent or other mobile recreational vehicle.
- i. Certificate of Compliance. A certification that the construction and the use of land or a building, the elevation of fill or the lowest floor of a structure is in compliance with all of the provisions of this section.
- j. Channel. A natural or artificial watercourse with definite bed and banks to confine and conduct normal flow of water.
- k. Crawlways or crawl space. An enclosed area below the first usable floor of a building, generally less than five (5) feet in height, used for access to plumbing and electrical utilities.
- l. Deck. An unenclosed exterior structure that has no roof or sides, but has a permeable floor which allows the infiltration of precipitation.
- m. Department. The Wisconsin Department of Natural Resources.
- n. Development. Any artificial change to improved or unimproved real estate, including, but not limited to, the construction of buildings, structures or accessory structures; the construction of additions or alterations to buildings, structures or accessory structures; the repair of any damaged structure or the improvement or renovation of any structure, regardless of percentage of damage or improvement; the placement of buildings or structures; subdivision layout and site preparation; mining, dredging, filling, grading, paving, excavation or drilling operations; the storage, deposition or extraction of materials or equipment; and the installation, repair or removal of public or private sewage disposal systems or water supply facilities.
- o. Dryland Access. A vehicular access route which is above the regional flood elevation and which connects land located in the floodplain to land outside the floodplain, such as a road with its surface above regional flood elevation and wide enough for wheeled rescue and relief vehicles.
- p. Encroachment. Any fill, structure, equipment, building, use or development in the floodway.
- q. Existing Manufactured Home Park or Subdivision. A parcel of land, divided into two (2) or more manufactured home lots for rent or sale, on which the construction of facilities for servicing the lots is completed before the effective date of this section. At a minimum, this would include the installation of utilities, the construction of streets and either final site grading or the pouring of concrete pads.
- r. Expansion to Existing Mobile/Manufactured Home Park. The preparation of additional sites by the construction of facilities for servicing the lots on which

Page 93 133

- the manufactured homes are to be affixed. This includes installation of utilities, construction of streets and either final site grading, or the pouring if concrete pads.
- s. Federal Emergency Management Agency (FEMA). The federal agency that administers the National Flood Insurance Program.
- t. Flood Insurance Rate Map (FIRM). A map of a community on which the Federal Insurance Administration has delineated both special flood hazard areas (the floodplain) and the risk premium zones applicable to the community. This map can only be amended by the Federal Emergency Management Agency.
- u. Flood or Flooding. A general and temporary condition of partial or complete inundation of normally dry land areas caused by one of the following conditions:
  - i. The overflow or rise of inland waters;
  - ii. The rapid accumulation or runoff of surface waters from any source;
  - iii. The inundation caused by waves or currents of water exceeding anticipated cyclical levels along the shore of Lake Michigan or Lake Superior; or
  - iv. The sudden increase caused by an unusually high water level in a natural body of water, accompanied by a severe storm, or by an unanticipated force of nature, such as a seiche, or by some similarly unusual event.
- v. Flood Frequency. The probability of a flood occurrence which is determined from statistical analyses. The frequency of a particular flood event is usually expressed as occurring, on the average, once in a specified number of years or as a percent (%) chance of occurring in any given year.
- w. Floodfringe. That portion of the floodplain outside of the floodway which is covered by flood waters during the regional flood and associated with standing water rather than flowing water.
- x. Flood Hazard Boundary Map. A map designating approximate flood hazard areas. Flood hazard areas are designated as unnumbered A Zones and do not contain floodway lines or regional flood elevations. This map forms the basis for both the regulatory and insurance aspects of the National Flood Insurance Program (NFIP) until superseded by a Flood Insurance Study and a Flood Insurance Rate Map.
- y. Flood Insurance Study. A technical engineering examination, evaluation, and determination of the local flood hazard areas. It provides maps designating those areas affected by the regional flood and provides both flood insurance rate zones and base flood elevations and may provide floodway lines. The flood hazard areas are designated as numbered and unnumbered A Zones. Flood Insurance Rate Maps, that accompany the Flood Insurance Study, form the basis for both the regulatory and the insurance aspects of the National Flood Insurance Program.
- z. Floodplain. Land which has been or may be covered by flood water during

Page 94 134

- the regional flood. It includes the floodway and the floodfringe, and may include other designated floodplain areas for regulatory purposes.
- aa. Floodplain Island. A natural geologic land formation within the floodplain that is surrounded, but not covered, by floodwater during the regional flood.
- ab. Floodplain Management. Policy and procedures to insure wise use of floodplains, including mapping and engineering, mitigation, education, and administration and enforcement of floodplain regulations.
- ac. Flood Profile. A graph or a longitudinal profile line showing the relationship of the water surface elevation of a flood event to locations of land surface elevations along a stream or river.
- ad. Floodproofing. Any combination of structural provisions, changes or adjustments to properties and structures, water and sanitary facilities and contents of buildings subject to flooding, for the purpose of reducing or eliminating flood damage.
- ae. Flood Protection Elevation. An elevation of two (2) feet of freeboard above the water surface profile elevation designated for the regional flood. (Also see: Freeboard.)
- af. Flood Storage. Those floodplain areas where storage of floodwaters has been taken into account during analysis in reducing the regional flood discharge.
- ag. Floodway. The channel of a river or stream and those portions of the floodplain adjoining the channel required to carry the regional flood discharge.
- ah. Freeboard. A safety factor expressed in terms of a specified number of feet above a calculated flood level. Freeboard compensates for any factors that cause flood heights greater than those calculated, including ice jams, debris accumulation, wave action, obstruction of bridge openings and floodways, the effects of watershed urbanization, loss of flood storage areas due to development and aggregation of the river or stream bed.
- ai. Habitable Structure. Any structure or portion thereof used or designed for human habitation.
- aj. Hearing Notice. Publication or posting meeting the requirements of Chapter 985, Wis. Stats. For appeals, a Class 1 notice, published once at least one (1) week [seven (7) days] before the hearing, is required. For all zoning ordinances and amendments, a Class 2 notice, published twice, once each week consecutively, the last at least a week [seven (7) days] before the hearing. Local ordinances or bylaws may require additional notice, exceeding these minimums.
- ak. High Flood Damage Potential. Damage that could result from flooding that includes any danger to life or health or any significant economic loss to a structure or building and its contents.
- al. Historic Structure. Any structure that is either:
  - i. Listed individually in the National Register of Historic Places or preliminarily determined by the Secretary of the Interior as meeting the requirements for individual listing on the National Register,
  - ii. Certified or preliminarily determined by the Secretary of the Interior

Page 95 135

- as contributing to the historical significance of a registered historic district or a district preliminarily determined by the Secretary to qualify as a registered historic district,
- iii. Individually listed on a state inventory of historic places in states with historic preservation programs which have been approved by the Secretary of the Interior, or
- iv. Individually listed on a local inventory of historic places in communities with historic preservation programs that have been certified either by an approved state program, as determined by the Secretary of the Interior; or by the Secretary of the Interior in states without approved programs.
- am. Increase in Regional Flood Height. A calculated upward rise in the regional flood elevation, equal to or greater than one-tenth (0.01) foot, based on a comparison of existing conditions and proposed conditions which is directly attributable to development in the floodplain but not attributable to manipulation of mathematical variables such as roughness factors, expansion and contraction coefficients and discharge.
- an. Land Use. Any nonstructural use made of unimproved or improved real estate. (Also see Development.)
- ao. Manufactured Home. A structure transportable in one or more sections, which is built on a permanent chassis and is designed to be used with or without a permanent foundation when connected to required utilities. The term "manufactured home" includes a mobile home but does not include a "mobile recreational vehicle."
- ap. Mobile Recreational Vehicle. A vehicle which is built on a single chassis, four hundred (400) square feet or less when measured at the largest horizontal projection, designed to be self-propelled, carried or permanently towable by a licensed, light-duty vehicle, is licensed for highway use if registration is required and is designed primarily not for use as a permanent dwelling, but as temporary living quarters for recreational, camping, travel or seasonal use. Manufactured homes that are towed or carried onto a parcel of land, but do not remain capable of being towed or carried, including park model homes, do not fall within the definition of "mobile recreational vehicles."
- aq. Municipality or Municipal. The county, City or village governmental units enacting, administering and enforcing this section.
- ar. NGVD or National Geodetic Vertical Datum. Elevations referenced to mean sea level datum, 1929 adjustment.
- as. New Construction. For floodplain management purposes, "new construction" means structures for which the start of construction commenced on or after the effective date of floodplain zoning regulations adopted by this community and includes any subsequent improvements to such structures. For the purpose of determining flood insurance rates, it includes any structures for which the "start of construction" commenced on or after the effective date of an initial FIRM or after December 31, 1974, whichever is later, and includes any subsequent improvements to such structures.

Page 96 136

- at. Nonconforming Structure. An existing lawful structure or building which is not in conformity with the dimensional or structural requirements of this ordinance for the area of the floodplain which it occupies. (For example, an existing residential structure in the floodfringe district is a conforming use. However, if the lowest floor is lower than the flood protection elevation, the structure is nonconforming.)
- au. Nonconforming Use. An existing lawful use or accessory use of a structure or building which is not in conformity with the provisions of this ordinance for the area of the floodplain which it occupies. (Such as a residence in the floodway.)
- av. Obstruction to Flow. Any development which blocks the conveyance of floodwaters such that this development alone or together with any future development will cause an increase in regional flood height.
- aw. Official Floodplain Zoning Map. That map, adopted and made part of this ordinance, as described in Subsection (1)(e)(ii), which has been approved by the Department and FEMA.
- ax. Open Space Use. Those uses having a relatively low flood damage potential and not involving structures.
- ay. Ordinary Highwater Mark. The point on the bank or shore up to which the presence and action of surface water is so continuous as to leave a distinctive mark such as by erosion, destruction or prevention of terrestrial vegetation, predominance of aquatic vegetation, or other easily recognized characteristic.
- az. Person. An individual, or group of individuals, corporation, partnership, association, municipality or state agency.
- ba. Private Sewage System. A sewage treatment and disposal system serving one (1) structure with a septic tank and soil absorption field located on the same parcel as the structure. It also means an alternative sewage system approved by the Department of Commerce, including a substitute for the septic tank or soil absorption field, a holding tank, a system serving more than one structure or a system located on a different parcel than the structure.
- bb. Public Utilities. Those utilities using underground or overhead transmission lines such as electric, telephone and telegraph, and distribution and collection systems such as water, sanitary sewer and storm sewer.
- bc. Reasonably Safe From Flooding. Means base flood waters will not inundate the land or damage structures to be removed from the special flood hazard area and that any subsurface waters related to the base flood will not damage existing or proposed buildings.
- bd. Regional Flood. A flood determined to be representative of large floods known to have occurred in Wisconsin. A regional flood is a flood with a one percent (1%) chance of being equaled or exceeded in any given year, and if depicted on the FIRM, the RFE is equivalent to the BFE.
- be. Start of Construction. The date the building permit was issued, provided the actual start of construction, repair, reconstruction, rehabilitation, addition, placement, or other improvement was within one hundred eighty (180) days

Page 97 137

- of the permit date. The actual start means either the first placement of permanent construction on a site, such as the pouring of slab or footings, the installation of piles, the construction of columns, or any work beyond initial excavation, or the placement of a manufactured home on a foundation. Permanent construction does not include land preparation, such as clearing, grading and filling, nor does it include the installation of streets and/or walkways, nor does it include excavation for a basement, footings, piers or foundations or the erection of temporary forms, nor does it include the installation on the property of accessory buildings, such as garages or sheds not occupied as dwelling units or not part of the main structure. For an alteration, the actual start of construction means the first alteration of any wall, ceiling, floor or other structural part of a building, whether or not that alteration affects the external dimensions of the building.
- bf. Structure. Any man-made object with form, shape and utility, either permanently or temporarily attached to, placed upon or set into the ground, stream bed or lake bed, including, but not limited to, roofed and walled buildings, gas or liquid storage tanks, bridges, dams and culverts.
- bg. Subdivision. Has the meaning given in sec. 236.02(12), Wis. Stats.
- bh. Substantial Damage. Damage of any origin sustained by a structure, whereby the cost of restoring the structure to its pre-damaged condition would equal or exceed fifty percent (50%) of the equalized assessed value of the structure before the damage occurred.
- bi. Unnecessary Hardship. Where special conditions affecting a particular property, which were not self created, have made strict conformity with restrictions governing areas, setbacks, frontage, height or density unnecessarily burdensome or unreasonable in light of the purposes of the ordinance.
- bj. Variance. An authorization by the Board of Adjustment or Appeals for the construction or maintenance of a building or structure in a manner which is inconsistent with dimensional standards (not uses) contained in the floodplain zoning ordinance.
- bk. Violation. The failure of a structure or other development to be fully compliant with the floodplain zoning ordinance. A structure or other development without required permits, lowest floor elevation documentation, floodproofing certificates or required floodway encroachment calculations is presumed to be in violation until such time as that documentation is provided.
- bl. Watershed. The entire region contributing runoff or surface water to a watercourse or body of water.
- bm. Water Surface Profile. A graphical representation showing the elevation of the water surface of a watercourse for each position along a reach of river or stream at a certain flood flow. A water surface profile of the regional flood is used in regulating floodplain areas.
- bn. Well. Means an excavation opening in the ground made by digging, boring, drilling, driving or other methods, to obtain groundwater regardless of its

Page 98 138

intended use.

# [Ord. O-2006-0001, 1/17/2006]

**SECTION 24:** <u>AMENDMENT</u> "15.071 Regulatory Board Established" of the City Of West Allis Municipal Code is hereby *amended* as follows:

#### **AMENDMENT**

15.071 Regulatory Board Established

Regulatory Board Established. The License and Health Public Safety Committee of the Common Council is hereby designated and established as a Cable Television System Regulatory Board.

**SECTION 25:** <u>AMENDMENT</u> "17.01 Definitions And Rules For Construction" of the City Of West Allis Municipal Code is hereby *amended* as follows:

#### **AMENDMENT**

17.01 Definitions And Rules For Construction

The following definitions and rules of construction shall be observed in interpretation of this Revised Municipal Code, unless otherwise expressly provided in any section hereof or unless the context of any section clearly requires otherwise.

- Revised Municipal Code. The term "Revised Municipal Code," or the work "Code," unless context otherwise requires, shall be deemed to mean the same as "Revised Municipal Code of the City of West Allis, Wisconsin."
- 2. City. The word "City" shall be deemed to mean the City of West Allis, a municipal corporation in the State of Wisconsin.
- 3. Council and City Council. The word "Council" and the terms "City Council" or "Common Council" shall be deemed to mean the Common Council of the City of West Allis, a legislative branch of the City of West Allis.
- 4. Gender. When any subject matter, party or person is described or referred to by words importing the masculine, females, as well as males, firms, associations and corporate organizations, as well as individuals, shall be deemed to be included.
- 5. Number. When any subject matter, party or person is described or referred to by words importing the singular number, the plural and persons and bodies corporate shall be deemed to be included.
- 6. Person. The word "person shall include a firm, corporation, association or other organization acting as a group or unit, as well as an individual. It shall also include an

Page 99 139

- executor, administrator, trustee, receiver or other representative appointed according to law. Whenever the word "person" is used in any section of this Revised Municipal Code prescribing a penalty or fine, as to firms, associations and other organizations, the words shall include the partners, members or agents who are responsible for any violation of said section thereof and, as to corporations, shall include the officers, agents or members thereof who are responsible for any violation of said section.
- 7. Evidence. Any printed copy of the Revised Municipal Code or any printed supplement thereto, containing a printed certificate of the City Clerk as to correctness, shall be received in evidence in any court for the purpose of proving any charter and ordinances therein contained with like effect and for the same purpose as the original ordinances, minutes or journals would be received.
- 8. Reference to Wisconsin Statutes. All references in this Code to any sections of the Wisconsin Statutes shall be taken to mean the most recently revised and published edition of the Wisconsin Statutes, as from time to time amended, modified, repealed or otherwise altered by the State Legislature.
- 9. Health Commissioner. Whenever the title "Health Officer" is used in this Code it shall be taken to mean "Health Commissioner." From time to time hereafter, as pages from this Code are reprinted, the City Clerk shall substitute the title of "Health Commissioner" for the title "Health Officer."
- 10. Wards and Aldermanic Districts. Wherever the word "Ward" is used in this Code it shall be taken to mean "Aldermanic District," until such time as the page where such reference is contained is reprinted. Following such new printing of a Code page, the word "Ward" shall mean that which was formerly denominated "Precinct," as used in this Code, it shall be taken to mean "Ward." From time to time hereafter, as pages from this Code are reprinted, the City Clerk shall substitute "Aldermanic District" or "Aldermanic Districts" for "Wards," and "Ward" or "Wards" for "Precinct" or "Precincts."
- 11. License and Health Committee. Whenever the term "Public Welfare Committee" is used in this Code, it shall be taken to mean "License and Health Committee." From time to time hereafter, as pages from this Code are reprinted, the City Clerk shall substitute the term "License and Health Committee" for "Public Welfare Committee (Reserved.)"
- 12. Administration and Finance Committee. Whenever the term "Public Administration Committee" is used in this Code, it shall be taken to mean "Administration and Finance Committee." From time to time hereafter, as pages from this Code are reprinted, the City Clerk shall substitute the term "Administration and Finance Committee" for "Public Administration Committee (Reserved.)"
- 13. Director of Planning & Housing. Whenever the title "City Planner" is used in this Code, it shall be taken to mean "Director of Planning & Housing." From time to time hereafter, as pages of this Code are reprinted, the City Clerk shall substitute the title of "Director of Planning & Housing" for the title "City Planner."
- 14. (Reserved.)
- 15. Safety and Development Committee. Whenever the term "Public Safety Committee" is used in this Code, it shall be taken to mean "Safety and Development Committee."

  From time to time hereafter, as pages from this Code are reprinted, the City Clerk shall

Page 100 140

# substitute the term "Safety and Development Committee" for "Public Safety Committee (Reserved.)"

- 16. Alderpersons. Whenever the term "Alderman" is used in this Code, it shall be taken to mean "Alderperson." From time to time hereafter, as pages of this Code are reprinted, the City Clerkshall substitute the term "Alderperson" for "Alderman." [Ord. O-2003-0075, 11/18/2003]
- 17. (Reserved.)
- 18. (Reserved.)

**SECTION 26:** <u>AMENDMENT</u> "18.12 Surveillance Systems Required On Nuisance Commercial Properties" of the City Of West Allis Municipal Code is hereby *amended* as follows:

#### AMENDMENT

- 18.12 Surveillance Systems Required On Nuisance Commercial Properties
  - 1. Findings. In order to promote safe and orderly public places and commercial properties, the Common Council finds that any commercial property that has facilitated or been the location of three (3) or more nuisance activities in a one-hundred-eighty-day period, may be required to install a security camera system to help ensure the safety and welfare of the people of the City of West Allis.
  - 2. Definitions.
    - a. "Commercial Property" means use of property that is not classified by the City Assessor as residential and includes classifications of mixed use, multifamily, commercial, manufacturing, industrial and institutional property classifications.
    - b. "Incident" means separate acts of nuisance activity. A single incident that incorporates multiple nuisance activities at the same time will only be counted as one (1) incident. Multiple separate incidents in one (1) day will constitute separate incidents for counting purposes.
    - c. "Occupant" means one who has possessory rights in, or control over, certain property or premises.
    - d. "Owner" means each person or legal entity who jointly or severally is vested with all or part of legal title to (or beneficial ownership of) the premises, and who has the right to use and enjoyment of the premises. The term includes, but is not limited to, a mortgagee in possession, a trustee, a trust, a life estate holder, a condominium association, a land-contract buyer, a general partnership, a limited partnership, a limited liability company, a cooperative, and a corporation or other property ownership type.
    - e. "Nuisance Activities" includes those activities or acts as described in Subsection 18.03(2). "Nuisance activities" also includes:
      - i. Acts against life or bodily security as enumerated in Sections 940.01 through 940.32, Wis. Stat.

Page 101 141

- ii. Acts against property as enumerated in Sections 943.01 through 943.50, Wis. Stat.
- iii. Acts involving illegal possession or use of firearms as enumerated in Ch. 941 and Section 948.60, Wis. Stat.
- iv. Keeping a place of prostitution as defined in Section 944.34, Wis. Stat., or leasing a building that is being used to violate Section 944.34, Wis. Stat.
- 3. Procedure. Whenever the Police Chief or one of his/her designees identifies that three (3) or more nuisance activities have occurred at a commercial property in separate incidents during a one-hundred-eighty-day period, the Police Chief, designee, or the City Attorney may issue the premises owner or occupant a written order to install and maintain a surveillance system for a nuisance commercial property (hereafter "order"), to notify the owner or occupant of his/her requirement to install a security camera system in compliance with Subsection (4) of this section. The premises owner or occupant shall have sixty (60) days from the date of the notification to install and maintain for two (2) years, a security camera pursuant to Subsection (4).
  - a. This notice shall be deemed properly delivered if sent by either first class mail to the premises owner's or occupant's last known address or if delivered in person to the premises owner or occupant. If the premises owner or occupant cannot be located, the notice shall be deemed to be properly delivered if a copy is left at the premises owner's or occupant's usual place of abode in the presence of some competent member of the family at least fourteen (14) years of age or a competent adult currently residing there. If a current address cannot be located, it shall be deemed sufficient if a copy of the notice is sent by first-class mail to the last known address of the owner as identified by records kept by the West Allis Assessor's Office.
  - b. The notice shall contain: the legal description or street address of the premises; a description of the nuisance activities that have occurred at the premises; a statement indicating that the cost of future enforcement may be assessed as a special charge against the premises via Section 18.04 for ongoing nuisance activity; a statement that the premises owner or occupant shall within sixty (60) days from the date of notification, comply with the requirements of Subsection (4); and a notice of the premises owner's or occupant's right to appeal pursuant to Subsection (5).
  - c. Failure of the commercial property owner or occupant to comply with the order for a security system as outlined in this section may constitute grounds for nonrenewal, suspension, or revocation of a license or permit for the premises and/or declaration that the property is a chronic public nuisance under West Allis RMC Section 18.04 of this code.
- 4. Security Camera Requirements. Any premises owner or occupant subject to Subsection (3) shall comply with the following regulations:
  - a. Security cameras shall be installed and maintained in proper working order and operate during all hours that the commercial property is open to customers or employees. Each security camera shall display an accurate date and time stamp on each image and produce retrievable images suitable for permanent

Page 102 142

- police records.
- b. Security cameras shall be installed so as to provide clear images of the entire premises including areas as specified on a license or permit as well as the public right-of-way abutting the premises and any off-street parking lot used by patrons and/or employees. In addition, at least one security camera shall provide an overall view of each counter and register area, and at least one security camera shall be positioned to provide a clear, identifiable, full-frame image of the face of each person entering and leaving commercial properties at each entrance and exit. Security camera view shall not be obstructed by premises fixtures or displays. The police may encourage the commercial property to position and use additional security cameras to bolster overall crime-prevention efforts.
- c. Surveillance video quality must be of a sufficient resolution for persons to be easily identified by law enforcement and to aid in the investigation of incidents at the premises. If the surveillance video system implemented by the premises owner or occupant is of insufficient video quality, the Police Department, <a href="License and HealthEconomic Development">License and HealthEconomic Development</a> Committee, or <a href="Public Safety-and Development">Public Safety-and Development</a> Committee may require additional action by the premises owner or occupant to bring the surveillance video system up to sufficient quality and/or the noncompliance may result in a violation and penalties for violating the ordinance.
- d. If a time lapse surveillance system is used, said system and interval of image recording must be approved by the Chief of Police or his/her designee to ensure that the system is sufficiently capable of providing sufficiently reliable surveillance. Once approved, the interval of recording shall not be changed without approval of the Chief of Police or his/her designee.
- e. All security camera footage recordings shall be stored and maintained by the owner or occupant in good viewing order for at least thirty (30) days after the original recording.
- f. All camera footage shall be made available upon request, within the requested time frame, to the <a href="License and HealthEconomic Development">License and HealthEconomic Development</a> Committee, the <a href="Public Safety-and Development">Public Safety-and Development</a> Committee, and/or to law enforcement officers. Employees at the commercial property must be able to make duplicate copies of video recordings during hours that the property is open to customers or employees.
- g. Security camera systems shall be capable of copying all images in an accessible form while maintaining the native format. Digital video recordings made by security camera systems on a disk storage format, such as CDs or DVDs, shall be copied onto a disk storage format whenever the system's video recording media reaches capacity, but not less frequently than once every thirty (30) days. All security camera footage requested by the <a href="License and HealthEconomic Development">License and HealthEconomic Development</a> Committee, the <a href="Public Safety-and Development">Public Safety-and Development</a> Committee, or law enforcement officers shall be provided on a disk storage format, such as CD-Rs or DVD-Rs. Security camera system playback software needed to view recorded images shall be copied onto each

Page 103 143

- disk storage format used to store recorded video images.
- h. On-duty commercial property employees or managers, whether employed by the premises owner or premises occupant, shall provide a copy of recorded digital images to law enforcement officers immediately upon request. If the request cannot be immediately complied with, no surveillance footage may be deleted or purged from the system until the officer's request for surveillance recordings has been fulfilled.
- i. The surveillance security cameras shall be maintained in proper working order for a period of at least two (2) years from the date of delivery of the notice in Subsection (3).
- 5. Order to remain. The order to install and maintain a surveillance system for a nuisance commercial property shall remain with either the owner or the occupant for the duration of the time prescribed in Subsection (3) unless the owner or occupant is granted relief under Subsection (7) applies.
  - a. If the order to install and maintain a surveillance system for a nuisance commercial property has been made to an occupant of a nuisance commercial property, said order will remain with that occupant for the time prescribed in Subsection (3) so long as that entity remains in the City of West Allis. An occupant or entity subject to said order cannot circumvent the order by moving to a new location within the City of West Allis.
  - b. If the order to install and maintain a surveillance system for a nuisance commercial property has been made to an owner of a nuisance commercial property, said order will remain on the nuisance commercial property location for the time prescribed in Subsection (3).
- 6. Relief from Order. An owner or occupant subject to an order by the Police Chief or his/her designee pursuant to Subsection (3) may submit a petition for relief from order to the Administrative Appeals Review Board pursuant to Section 2.48 of the Revised Municipal Code.
- 7. Procedure for Petition for Relief from Order. Any person affected by an order issued under this section shall, within thirty (30) days of the date of service or publication of the order, or within thirty (30) days of a change in occupancy or ownership, or circumstances of the commercial property subject to the order, apply to the Administrative Appeals Review Board for review of the order, or be forever barred. The Board shall determine the reasonableness of the order. Any person aggrieved by the determination of the Administrative Appeals Review Board shall appeal to the Circuit Court as provided in Wisconsin Statutes Chapter 68.
- 8. Penalties. Any commercial property owner or occupant who violates any of the provisions of this section shall, upon conviction, forfeit not less than five hundred dollars (\$500) nor more than one thousand dollars (\$1,000), and in default of payment thereof, be imprisoned as provided by law. Each and every day of the violation constitutes a separate offense.

[Ord. O-2017-0039, 11/7/2017]

Page 104 144

**SECTION 27: EFFECTIVE DATE** This Ordinance shall be in full force and effect on and after the required approval and publication according to law.

# PASSED AND ADOPTED BY THE CITY OF WEST ALLIS COUNCIL

	AYE	NAY	ABSENT	ABSTAIN	
Ald. Angelito Tenorio					
Ald. Vince Vitale					
Ald. Tracy Stefanski					
Ald. Marty Weigel					
Ald. Suzzette Grisham					
Ald. Danna Kuehn					
Ald. Thomas Lajsic					
Ald. Dan Roadt					
Ald. Rosalie Reinke					
Ald. Kevin Haass					
Attest		Presidi	Presiding Officer		
Rebecca Grill, City Clerk, City Of			Dan Devine, Mayor, City Of West		
West Allis		Allis			

Page 105 145

# CITY OF WEST ALLIS RESOLUTION R-2022-0745

#### RESOLUTION TO RE-ORGANIZE STANDING COMMITTEES

#### AMENDING POLICY # 301

**WHEREAS**, the common council has reviewed its standing committee structure and wishes to re-organize the committees and balance workload out more evenly;

**NOW THEREFORE,** be it resolved by the Council of the City Of West Allis, in the State of Wisconsin, as follows:

**SECTION 1:** <u>AMENDMENT</u> "301 Committees Of The Common Council" of the City Of West Allis Policies & Procedures is hereby *amended* as follows:

#### AMENDMENT

#### 301 Committees Of The Common Council

#### 1. PURPOSE

To describe the composition, responsibilities and procedures of the committees of the Common Council.

#### 2. ORGANIZATIONS AND PERSONS AFFECTED

This policy applies to the Common Council and to all City of West Allis Departments, Boards, Commissions, and the general public.

#### 3. POLICY

It is the policy of the City of West Allis Common Council to utilize committees in performing its duties.

#### 4. REFERENCES

Section 62.11, Wisconsin Statutes. Section 3.05, City of West Allis Revised Municipal Code.

### 5. PROCEDURES

#### a. RESPONSIBILITY

The Common Council shall have the management and control of the City property, finances, highways, navigable waters, and the public service. The Common Council shall have the power to act for the government and good order of the City, for its commercial benefit, and for the health, safety, and welfare of the public. The Common Council may carry out its powers by license, regulation, suppression, borrowing of money, tax levy, appropriation, fine, imprisonment, confiscation, and other necessary or convenient means. To facilitate the meeting of these responsibilities, the Common Council shall utilize a system of committees.

Page 1 146

#### b. GENERAL POLICIES STANDING COMMITTEES

- i. Standing Committees; Responsibilities; Composition. Standing committees of the Common Council, the number of Alderpersons assigned to each committee, and the areas of basic responsibility for such committees shall be as follows: Standing Committees. The following standing committees are formally constituted subunits of the common council, each of which may handle the matters described:
  - (1) Administration Committee
    - (A) Any matters primarily assigned to the city administrator, assistant city administrator, city assessor, city attorney, city clerk, city treasurer, communications director, finance director/comptroller, and information technology director, including the confirmation of the appointment of those city officers, as applicable
    - (B) Any matters related to the board of review, civil service commission, employee benefit committee, ethics board, library board, and tourism commission including the confirmation of the appointment of those city officers, as applicable
    - (C) Litigation and claims filed under Wis. Stat. 893.80
  - (2) Economic Development Committee
    - (A) Any matters primarily assigned to the development executive director and planning and zoning manager, including the confirmation of the appointment of those city officers, as applicable
    - (B) Any matters related to the business improvement districts, community development authority (and resident advisory board), community development block grant committee, economic development loan task force, and plan commission, including the confirmation of the appointment of those city officers, as applicable
    - (C) Granting or denying business licenses issued by the city clerk
    - (D) Purchasing or conveying title to real estate
  - (3) Public Safety Committee
    - (A) Any matters primarily assigned to the code enforcement director, fire chief, police chief, and health commissioner, including the confirmation of the appointment of those city officers, as applicable
    - (B) Any matters related to the administrative review appeals board, board of zoning appeals, board of health, commission on aging, fair housing board,

Page 2 147

- historical commission, and board of police and fire commissioners, including the confirmation of the appointment of those city officers, as applicable
- (C) Granting or denying operators' licenses under Wis.

  Stat. 125.17 or any business licenses issued by the health commissioner
- (D) Ordinance regulating persons, vehicles (except parking regulations), real property, and public nuisances

# (4) Public Works Committee

- (A) Any matters primarily assigned to the city engineer or public works director, including the confirmation of the appointment of those city officers, as applicable
- (B) Any matters related to the beautification commission and capital improvement commission, including the confirmation of the appointment of those city officers, as applicable
- (C) All duties of the public works board under Wis. Stat. 62.14
- (D) Management of city-owned real estate
- (E) Vehicle parking regulations and street signage
  - (a) Advisory Committee. The Advisory
    Committee shall have five (5) members. The
    Advisory Committee's functional
    responsibilities are: Common Council rules,
    legislative issues, special matters,
    confirmation of Common Council citizen
    committee appointments, celebrations, ethics,
    and elections. The Advisory Committee's
    liaison responsibilities are with the following
    Boards, Commissions and Committees
    Celebrations Committee, Ethics Board,
    Legislative Committee, and Youth
    Commission.

Public Works Committee. The Public Works
Committee shall have five (5) members. The Public
Works Committee's functional responsibilities are:
Sanitary sewers, storm sewers, water, claims related to sewer or water rates, streets, sidewalks, alleys, street lighting, bridges, under passes, grades, public utilities, purchases, cemeteries, railroads, garbage, rubbish, weed control, public buildings, parking utility, forestry, public grounds, recycling and solid waste, and parksSafety & Development Committee.
The Safety & Development Committee shall have

Page 3 148

five (5) members. The Committee's functional responsibilities are: Safety, traffic, zoning, building inspection, building codes, regulatory ordinances, master planning, housing, tax increment financing, development and redevelopmentLicense and Health Committee. The License and Health Committee shall have five (5) members. The License and Committee's functional responsibilities are: Licenses, health, public assistance, weights and measures, and cable televAdministration and Finance Committee. The Administration and Finance Committee shall have five (5) members. The Administration and Finance Committee's functional responsibilities are: Municipal budget, capital improvement financing, all claims other than sewer or water rates, collections, deposits, investments, financial accounting, auditing, insurance, land account, ad valorem assessments, negotiations, legal matters, human resources, purchasing, information technology, library service, confirmation of department head appointments., . The Public Works Committee's liaison responsibilities are with the following departments - Engineering and Public Works; and the following Boards, Commissions or Committees - and . & DevelopmentBuilding Inspection and Neighborhood Services, Development, Community **Development Authority (including the Resident** Advisory Board), Community Development Block Grant Committee, Plan Commissionthe. ision.License and HealthCity Clerk and HealthBoard of Health, and Commission on Aging, and Finance, Capital Improvement Committee, Economie Developmental Loan Task Force

- ii. Appointment to Standing Committees. Chair of the committees and Vice Chair and members of all committees shall be appointed by tOn the third Tuesday of April after an election, or soon thereafter as practicable, the Mayor shall appoint 5 alderpersons to serve on each standing committee and appoint the chair and vice chair of each standing committee from that committee's membershipon the third Tuesday of April after each municipal election or as soon thereafter as may be. No alderman alderperson shall be Chair of more than one (1) committee. Each standing committee shall have one member from each Aldermanic District.
- iii. Chair and Vice Chair Responsibilities.The Chair of the Committee shall have authority to set the agendas for

Page 4 149

meetings. In addition, the Chair shall direct the Committee staff to take appropriate actions as determined by the Committee. Finally, the Chair shall (if they wish) participate with the City Administrator in conducting the annual performance review of the appropriate department heads (does not include performance reviews conducted by the Police and Fire Commission or the Library Board). The Vice Chair of the Committee shall have the authority of the Chair in his/her absence. In the event that a new Alderperson is appointed or elected to fill a vacancy for the remainder of the term, the newly appointed or elected Alderperson shall serve on the standing committees to which their predecessor was appointed to by the Mayor unless approved by a majority of the Common Council.

- iv. Sub Committees. Any committee of the Common Council may in its discretion, perform a part of its duties through sub committees, which shall in all cases report directly to their respective committees. Each committee and sub committee shall have available to it the services of any City officer or employee which it deems necessary.
- v. Departmental Oversight. Committees of the Common Council shall exercise legislative oversight and provide for liaison with those City Offices, Departments, Boards, Committees, and Commissions designated within their areas of basic responsibility. Review of departmental budgets prior to formal hearing by the Common Council shall be performed by the Administration and Finance Committee and with the liaison committee as requested.
- vi. Committee Meetings. Each committee of the Council shall convene at the discretion of the Chair or upon a date established by the committee. The City Clerk shall post and also publish in the official City newspaper, the schedule of all such regular meetings. In addition, the City Clerk shall post in the City Hall, all matters pending before each committee, prior to regular public meetings of Council committees; shall make available for public inspection, the minutes of all public meetings of Council committees; and shall separately notify any interested parties of scheduled committee meetings specifically affecting them. Nothing contained in this subsection shall be construed as a limitation on any Committee in considering any other business which may properly come before it.
- vii. Committee of the Whole. Any member of the Council may move to go into a Committee of the Whole to consider and report on any matter pending before the Council. The Committee of the Whole may be convened by a majority vote of the Council or it may be convened by the President of the Common Council. The President of the Common Council shall preside as Chair of the Committee. The Committee shall consider any matter referred to it, and make written report and recommendations thereon to the Council.
- viii. Special Committees. Select or special committees may be provided for

Page 5 150

- on motion or by resolution, designating the number and object, and unless otherwise ordered, shall be appointed by the Mayor or other presiding officer of the Council.
- ix. Quorum. The quorum for all standing committees shall be three (3) member alderpersons, and the quorum for any other committee is a majority of the appointed members.
- x. Voting. A simple majority of those present constituting a quorum shall be necessary to take action. For the standing committees, a minimum of three (3) members voting aye or nay is required for official action. A member voting present on any action shall not be included when counting a quorum for that item. A tie vote will result in a Committee report to Council without recommendation.

Effective Date: 1/1/82 Revision Date: 5/15/18

#### PASSED AND ADOPTED BY THE CITY OF WEST ALLIS COUNCIL

	AYE	NAY	ABSENT	ABSTAIN
Ald. Angelito Tenorio				
Ald. Vince Vitale				
Ald. Tracy Stefanski				
Ald. Marty Weigel				
Ald. Suzzette Grisham				
Ald. Danna Kuehn				
Ald. Thomas Lajsic				
Ald. Dan Roadt				
Ald. Rosalie Reinke				
Ald. Kevin Haass				
Attest		Presidi	ng Officer	
Rebecca Grill, City Clerk, City Of West Allis		Dan De Allis	vine, Mayor, Cit	y Of West

Page 6 151

#### CITY OF WEST ALLIS RESOLUTION R-2022-0702

# RESOLUTION PROCLAIMING THE WEEK OF OCTOBER 23RD TO OCTOBER 31ST, 2022, AS "RED RIBBON WEEK"

WHEREAS, alcohol and drug abuse affect individuals, families, and communities across the nation; and

**WHEREAS,** , it is imperative that visible, unified efforts by community members be launched to prevent drug abuse; and

**WHEREAS**, the City of West Allis is in Milwaukee County, and the City of West Allis has been adversely impacted by the Opiate epidemic, with Milwaukee County having an opiate death rate of 44.6 per 100,000, which is far in excess of the Wisconsin state-wide average of 21.1 opiate related deaths per 100,000; and

**WHEREAS**, Red Ribbon Week offers citizens the opportunity to demonstrate their commitment to drug-free lifestyles; and

**WHEREAS**, Red Ribbon Week will be celebrated in communities across the nation from October 23rd to October 31st, 2022; and

**WHEREAS**, businesses, government, law enforcement, media, health care providers, religious institutions, schools, and other community-based organizations will demonstrate their commitment to healthy, drug-free lifestyles by wearing red ribbons and participating in drug prevention activities; and

**WHEREAS**, the community of West Allis further commits its resources to ensure the success of Red Ribbon Week;

**NOW THEREFORE,** BE IT RESOLVED, by the Mayor and Common Council of the City of West Allis that the week of October 23rd to October 31st, 2022, is proclaimed as RED RIBBON WEEK, and citizens are encouraged to participate in drug prevention education activities, not only during Red Ribbon Week, but also throughout the year, making a visible statement that we are strongly committed to a drug-free lifestyle.

**SECTION 1:** <u>ADOPTION</u> "R-2022-0702" of the City Of West Allis Municipal Resolutions is hereby *added* as follows:

ADOPTION

R-2022-0702(*Added*)

Page 1 152

## PASSED AND ADOPTED BY THE CITY OF WEST ALLIS COUNCIL

AYE	NAY	ABSENT	ABSTAIN
		<u></u>	
		<u></u>	
	Presidi	ing Officer	
		vine, Mayor, City	y Of West
	AYE	Presid	Presiding Officer  Dan Devine, Mayor, City

Page 2 153

#### CITY OF WEST ALLIS RESOLUTION R-2022-0713

# RESOLUTION APPROVING THE 2023 CALENDAR OF MEETING DATES OF THE WEST ALLIS COMMON COUNCIL

**WHEREAS,** Wis. Stat. 62.11(2) says the council shall meet at least once a month, and on the first Tuesday unless a different day be fixed by the council, but allows more frequent regular meetings may be established by the council; and

**WHEREAS**, the council desires to schedule regular meetings more frequently than once per month and on dates other than the first Tuesday of each month;

**NOW THEREFORE**, be it resolved by the Council of the City Of West Allis, in the State of Wisconsin, that the attached calendar setting regular common council meetings for the year 2023 is fixed and established.

**SECTION 1:** <u>ADOPTION</u> "R-2022-0713" of the City Of West Allis Municipal Resolutions is hereby *added* as follows:

ADOPTION

R-2022-0713(Added)

Page 1 154

## PASSED AND ADOPTED BY THE CITY OF WEST ALLIS COUNCIL

	AYE	NAY	ABSENT	ABSTAIN
Ald. Angelito Tenorio				
Ald. Vince Vitale				
Ald. Tracy Stefanski				
Ald. Marty Weigel				
Ald. Suzzette Grisham				
Ald. Danna Kuehn				
Ald. Thomas Lajsic				
Ald. Dan Roadt				
Ald. Rosalie Reinke				
Ald. Kevin Haass				
Attest		Presidi	ng Officer	
Pahaga Grill City Clark City Of	_	Don Do	vina Mayor City	v Of West
Rebecca Grill, City Clerk, City Of West Allis		Allis	vine, Mayor, City	y O1 west

Page 2 155

# 2023

I A N I	UAR	V					EED	RUA	DV				
S	M	T	W	Т	F	S	S	M	T	VV	Т	F	S
1	2	3	4	5	6	7	3	IVI		1	2	3	4
8	9	10	11	12	13	, 14	5	6	7	8	9	3 10	11
15	16	17	18	19	20	21	12	13	14	15	16	17	18
22	23	24	25	26	27	28	19	20	21	22	23	24	25
29	30	31	20	20	21	20	26	27	28		20	2-7	20
29	30	31					20	21	20				
MAF	RCH						APF	RIL					
S	IVI	Т	W	Т	F	S	S	M	Т	VV	Т	F	S
			1	2	3	4							1
5	6	7	8	9	10	11	2	3	4	5	6	7	8
12	13	14	15	16	17	18	9	10	11	12	13	14	15
19	20	21	22	23	24	25	16	17	18	19	20	21	22
26	27	28	29	30	31		23	24	25	26	27	28	29
							30						
MAY	1						JUN	ΙE					
S	M	Т	W	Т	F	S	S	M	Т	VV	Т	F	S
	1	2	3	4	5	6					1	2	3
7	8	9	10	11	12	13	4	5	6	7	8	9	10
14	15	16	17	18	19	20	11	12	13	14	15	16	17
21	22	23	24	25	26	27	18	19	20	21	22	23	24
28	29	30	31				25	26	27	28	29	30	
JUL	Y						AUC	3US1	Γ				
S	IVI	Т	W	Т	F	S	S	IVI	Т	W	Т	F	S
						1			1	2	3	4	5
						8	6	_					
2	3	4	5	6	7	0		7	8	9	10	11	12
2 9	3 10	4 11	5 12	6 13	7 14	15	13	14	8 15	9 16	10 17	11 18	12 19
								$\overline{}$					
9	10	11	12	13	14	15	13	14	15	16	17	18	19
9 16	10 17	11 18	12 19	13 20	14 21	15 22	13 20	14 21	15 22	16 23	17 24	18	19
9 16 23 30	10 17 24 31	11 18 25	12 19	13 20	14 21	15 22	13 20 27	14 21 28	15 22 29	16 23	17 24	18	19
9 16 23 30 SEP	10 17 24 31	11 18 25 BER	12 19 26	13 20 27	14 21 28	15 22 29	13 20 27	14 21 28	15 22 29	16 23 30	17 24 31	18 25	19 26
9 16 23 30	10 17 24 31	11 18 25	12 19	13 20	14 21 28	15 22 29 S	20 27	14 21 28	15 22 29 ER	16 23 30 W	17 24 31	18 25	19 26
9 16 23 30 <b>SEP</b> S	10 17 24 31 <b>TEM</b> M	11 18 25 BER T	12 19 26 W	13 20 27	14 21 28 F 1	15 22 29 S 2	13 20 27 OCT S 1	14 21 28 FOBE M 2	15 22 29 ER T	16 23 30 W 4	17 24 31 T 5	18 25 F 6	19 26 S 7
9 16 23 30 SEP S	10 17 24 31 <b>TEM</b> M	11 18 25 BER T	12 19 26 W	13 20 27 T	14 21 28 F 1 8	15 22 29 S 2 9	13 20 27 OCT S 1 8	14 21 28 FOBE M 2 9	15 22 29 ER T 3	16 23 30 W 4 11	17 24 31 T 5 12	18 25 F 6 13	19 26 S 7 14
9 16 23 30 SEP S	10 17 24 31 <b>TEM</b> M	11 18 25 BER T 5 12	12 19 26 W 6 13	13 20 27 T 7 14	14 21 28 F 1 8	15 22 29 5 2 9 16	13 20 27 OCT S 1 8 15	14 21 28 FOBE M 2 9 16	15 22 29 ER T 3 10	16 23 30 W 4 11 18	17 24 31 T 5 12	18 25 F 6 13 20	19 26 S 7 14 21
9 16 23 30 SEP S	10 17 24 31 TEM M 4 11 18	11 18 25 BER T 5 12	12 19 26 W 6 13 20	13 20 27 T 7 14 21	14 21 28 F 1 8 15 22	15 22 29 \$ 2 9 16 23	13 20 27 OCT S 1 8 15 22	14 21 28 70BE M 2 9 16 23	15 22 29 ER T 3 10 17 24	16 23 30 W 4 11	17 24 31 T 5 12	18 25 F 6 13	19 26 S 7 14
9 16 23 30 SEP S	10 17 24 31 <b>TEM</b> M	11 18 25 BER T 5 12	12 19 26 W 6 13	13 20 27 T 7 14	14 21 28 F 1 8	15 22 29 5 2 9 16	13 20 27 OCT S 1 8 15	14 21 28 FOBE M 2 9 16	15 22 29 ER T 3 10	16 23 30 W 4 11 18	17 24 31 T 5 12	18 25 F 6 13 20	19 26 S 7 14 21
9 16 23 30 SEP S	10 17 24 31 TEM M 4 11 18	11 18 25 BER T 5 12	12 19 26 W 6 13 20	13 20 27 T 7 14 21	14 21 28 F 1 8 15 22	15 22 29 \$ 2 9 16 23	13 20 27 OCT S 1 8 15 22	14 21 28 70BE M 2 9 16 23	15 22 29 ER T 3 10 17 24	16 23 30 W 4 11 18	17 24 31 T 5 12	18 25 F 6 13 20	19 26 S 7 14 21
9 16 23 30 SEP S 3 10 17 24	10 17 24 31 <b>TEM</b> M 4 11 18 25	11 18 25 BER T 5 12 19 26	12 19 26 W 6 13 20	13 20 27 T 7 14 21	14 21 28 F 1 8 15 22	15 22 29 \$ 2 9 16 23	13 20 27 OCT S 1 8 15 22 29	14 21 28 M 2 9 16 23 30	15 22 29 ER T 3 10 17 24 31	16 23 30 W 4 11 18	17 24 31 T 5 12	18 25 F 6 13 20	19 26 S 7 14 21
9 16 23 30 SEP S 3 10 17 24	10 17 24 31 TEM M 4 11 18 25	11 18 25 BER T 5 12 19 26	12 19 26 W 6 13 20 27	13 20 27 T 7 14 21 28	14 21 28 F 1 8 15 22 29	15 22 29 S 2 9 16 23 30	13 20 27 OCT S 1 8 15 22 29	14 21 28 70BB M 2 9 16 23 30	15 22 29 ER T 3 10 17 24 31	16 23 30 W 4 11 18 25	17 24 31 T 5 12 19 26	18 25 F 6 13 20 27	19 26 S 7 14 21 28
9 16 23 30 SEP S 3 10 17 24	10 17 24 31 <b>TEM</b> M 4 11 18 25	11 18 25 BER T 5 12 19 26	12 19 26 W 6 13 20 27	13 20 27 T 7 14 21 28	14 21 28 F 1 8 15 22 29	15 22 29 8 2 9 16 23 30	13 20 27 OCT S 1 8 15 22 29	14 21 28 M 2 9 16 23 30	15 22 29 ER T 3 10 17 24 31	16 23 30 W 4 11 18	17 24 31 T 5 12	18 25 F 6 13 20 27 F	19 26 S 7 14 21 28
9 16 23 30 SEP S 3 10 17 24	10 17 24 31 TEM M 4 11 18 25	11 18 25 BER T 5 12 19 26	12 19 26 W 6 13 20 27	13 20 27 T 7 14 21 28 T 2	14 21 28 F 1 8 15 22 29	15 22 29 8 2 9 16 23 30	13 20 27 OCT S 1 8 15 22 29	14 21 28 70BB M 2 9 16 23 30	15 22 29 ER T 3 10 17 24 31	16 23 30 W 4 11 18 25	17 24 31 T 5 12 19 26 T	18 25 F 6 13 20 27 F 1	19 26 \$ 7 14 21 28
9 16 23 30 SEP S 3 10 17 24	10 17 24 31 TEM M 4 11 18 25	11 18 25 BER T 5 12 19 26	12 19 26 W 6 13 20 27	13 20 27 T 7 14 21 28 T 2 9	14 21 28 F 1 8 15 22 29 F 3 10	15 22 29 \$ 2 9 16 23 30 \$ \$ 4 11	13 20 27 OCT S 1 8 15 22 29 DEC S	14 21 28 70BE M 2 9 16 23 30	15 22 29 ER T 3 10 17 24 31	16 23 30 W 4 11 18 25	17 24 31 T 5 12 19 26 T 7	18 25 F 6 13 20 27 F 1 8	19 26 \$ 7 14 21 28 \$ \$ \$ 2
9 16 23 30 SEP S 3 10 17 24 NOV S	10 17 24 31 TEM M 4 11 18 25	11 18 25 BER T 5 12 19 26 T 7	12 19 26 W 6 13 20 27 W 1 8 15	13 20 27 T 7 14 21 28 T 2 9	14 21 28 F 1 8 15 22 29 F 3 10	15 22 29 8 2 9 16 23 30	13 20 27 OCT 8 1 8 15 22 29 DEC 8	14 21 28 M 2 9 16 23 30 EEME M	15 22 29 ER T 3 10 17 24 31 SER T	16 23 30 W 4 11 18 25	17 24 31 T 5 12 19 26 T 7 14	18 25 F 6 13 20 27	19 26 \$ 7 14 21 28 \$ \$ 2 9
9 16 23 30 SEP S 3 10 17 24	10 17 24 31 TEM M 4 11 18 25	11 18 25 BER T 5 12 19 26	12 19 26 W 6 13 20 27	13 20 27 T 7 14 21 28 T 2 9	14 21 28 F 1 8 15 22 29 F 3 10	15 22 29 \$ 2 9 16 23 30 \$ \$ 4 11	13 20 27 OCT S 1 8 15 22 29 DEC S	14 21 28 70BE M 2 9 16 23 30	15 22 29 ER T 3 10 17 24 31	16 23 30 W 4 11 18 25	17 24 31 T 5 12 19 26 T 7	18 25 F 6 13 20 27 F 1 8	19 26 \$ 7 14 21 28 \$ \$ \$ 2

Holidays - City Offices Closed

Election Days

**Common Council Meeting** 

For Reference

WAWM School District Spring Break

Wisconsin State Fair

Election Details

Spring Primary - Tuesday, February 21 (If Needed)

Spring Election - Tuesday, April 4

#### CITY OF WEST ALLIS RESOLUTION R-2022-0733

# RESOLUTION TO AUTHORIZE THE PURCHASE OF ONE 2023 RAM 1500 TRADESMAN 4X2 PICK-UP TRUCK FROM EWALD AUTOMOTIVE GROUP FOR A SUM OF \$34,693.50

**WHEREAS**, the Public Works Water Division is in need of replacing a 14 year old pick-up truck #77, with a new, more efficient and functional pick-up truck; and,

**WHEREAS**, the 2022 approved budget includes \$35,150 for the purchase of the pickup truck; and,

**WHEREAS,** Ewald Automotive Group, the State of Wisconsin contract holder, has provided pricing for the 2023 pick-up truck vehicle for the Public Works Water Division of the City of West Allis; and,

**WHEREAS**, the Fleet Services Division of the Department of Public Works has determined that this contract meets all desired specifications, and the proposal received is reasonable; and,

**WHEREAS**, the Common Council deems it to be in the best interests of the City of West Allis that the proposal of Ewald Automotive Group be accepted.

**NOW THEREFORE,** BE IT RESOLVED by the Mayor and Common Council of the City of West Allis that the proposal dated September 28, 2022 by Ewald Automotive Group for furnishing and delivering one (1) 2023 Ram 1500 Tradesman 4x2 pick-up truck for a total net sum of \$34,693.50 be and is hereby accepted.

NOW, THEREFORE, BE IT RESOLVED by the Mayor and Common Council of the City of West Allis that the purchase of the above described item, for an amount of \$34,693.50, is hereby authorized. Funding for this purchase has been budgeted and is available in the Capital Improvement Program Budget in the amount of \$34,693.50. The purchases will be charged to Account Number 268-8616-537.75-01, equipment.

BE IT FURTHER RESOLVED that the Finance Department be and is hereby authorized to enter into a contract for the aforesaid equipment.

**SECTION 1:** <u>ADOPTION</u> "R-2022-0733" of the City Of West Allis Municipal Resolutions is hereby *added* as follows:

#### ADOPTION

R-2022-0733(*Added*)

Page 1 157

## PASSED AND ADOPTED BY THE CITY OF WEST ALLIS COUNCIL

	AYE	NAY	ABSENT	ABSTAIN
Ald. Angelito Tenorio				
Ald. Vince Vitale				
Ald. Tracy Stefanski				
Ald. Marty Weigel				
Ald. Suzzette Grisham				
Ald. Danna Kuehn				
Ald. Thomas Lajsic				
Ald. Dan Roadt				
Ald. Rosalie Reinke				
Ald. Kevin Haass				
Attest		Presidi	ng Officer	
Rebecca Grill, City Clerk, City Of West Allis		Dan De Allis	vine, Mayor, City	y Of West

Page 2 158

# **City of West Allis**

Prepared For: Brett Wollenzien

414-302-8807

BWollenzien@westalliswi.gov

Vehicle: [Fleet] 2023 Ram 1500 Classic (DS1L62) Tradesman 4x2 Reg Cab 8' Box



Scott Kussow | 262-567-5555 | skfleet@ewaldauto.com

Vehicle: [Fleet] 2023 Ram 1500 Classic (DS1L62) Tradesman 4x2 Reg Cab 8' Box ( ✓ Complete )

#### **Quote Worksheet**

		MSRP
Base Price		\$30,110.00
Dest Charge		\$1,795.00
Total Options		\$6,888.50
	Subtotal	\$38,793.50
Subtotal	Pre-Tax Adjustments	\$0.00
Less Customer Discount		(\$4,100.00)
	Subtotal Discount	(\$4,100.00)
Trade-In		\$0.00
	Subtotal Trade-In	\$0.00
	Taxable Price	\$34,693.50
Sales Tax		\$0.00
	Subtotal Taxes	\$0.00
Subtotal F	Post-Tax Adjustments	\$0.00
	Total Sales Price	\$34,693.50

#### Comments:

2023 Ram 1500 Classic Regular Cab 2wd to your specs as detailed, (s	similar to '22 order).	Registration fees are included.	Delivery can not
be anticipated due to current market conditions.			

2023 Model year ordering due to open up in October.

State Contract # 505ENT-M21-VEHICLES-03

Dealer Signature / Date	Customer Signature / Date

This document contains information considered Confidential between GM and its Clients uniquely. The information provided is not intended for public disclosure. Prices, specifications, and availability are subject to change without notice, and do not include certain fees, taxes and charges that may be required by law or vary by manufacturer or region. Performance figures are guidelines only, and actual performance may vary. Photos may not represent actual vehicles or exact configurations. Content based on report preparer's input is subject to the accuracy of the input provided.

Data Version: 17573. Data Updated: Sep 27, 2022 6:54:00 PM PDT.



Vehicle: [Fleet] 2023 Ram 1500 Classic (DS1L62) Tradesman 4x2 Reg Cab 8' Box ( ✓ Complete )

## **Standard Equipment**

Mechanical	
	Engine: 3.6L V6 24V VVT (STD)
	Transmission: 8-Speed Automatic (850RE) (STD)
	3.21 Rear Axle Ratio (STD)
	GVWR: 6,600 lbs
	50 State Emissions
	Transmission w/Driver Selectable Mode and Oil Cooler
	Rear-Wheel Drive
	Engine Oil Cooler
	730CCA Maintenance-Free Battery
	160 Amp Alternator
	Class III Towing Equipment -inc: Hitch and Trailer Sway Control
	Trailer Wiring Harness
	1910# Maximum Payload
	HD Shock Absorbers
	Front Anti-Roll Bar
	Electric Power-Assist Steering
	32 Gal. Fuel Tank
	Single Stainless Steel Exhaust
	Short And Long Arm Front Suspension w/Coil Springs
	Solid Axle Rear Suspension w/Coil Springs
	4-Wheel Disc Brakes w/4-Wheel ABS, Front Vented Discs, Brake Assist and Hill Hold Control
Exterior	
	Wheels: 17" x 7" Steel (STD)
	Tires: P265/70R17 BSW AS (STD)
	Regular Box Style
	Center Hub
	Steel Spare Wheel
	Full-Size Spare Tire Stored Underbody w/Crankdown
	Clearcoat Paint

This document contains information considered Confidential between GM and its Clients uniquely. The information provided is not intended for public disclosure. Prices, specifications, and availability are subject to change without notice, and do not include certain fees, taxes and charges that may be required by law or vary by manufacturer or region. Performance figures are guidelines only, and actual performance may vary. Photos may not represent actual vehicles or exact configurations. Content based on report preparer's input is subject to the accuracy of the input provided.

Data Version: 17573. Data Updated: Sep 27, 2022 6:54:00 PM PDT.



Scott Kussow | 262-567-5555 | skfleet@ewaldauto.com

Vehicle: [Fleet] 2023 Ram 1500 Classic (DS1L62) Tradesman 4x2 Reg Cab 8' Box ( ✓ Complete )

Exterior	
	Black Front Bumper w/Black Rub Strip/Fascia Accent
	Black Rear Step Bumper
	Black Side Windows Trim and Black Front Windshield Trim
	Black Door Handles
	Black Manual Side Mirrors w/Manual Folding
	Fixed Rear Window
	Light Tinted Glass
	Variable Intermittent Wipers
	Galvanized Steel/Aluminum Panels
	Black Grille
	Active Grille Shutters
	Tailgate Rear Cargo Access
	Manual Tailgate/Rear Door Lock
	Auto On/Off Aero-Composite Halogen Headlamps w/Delay-Off
	Cargo Lamp w/High Mount Stop Light
	Tip Start
Entertainment	
	Radio w/Seek-Scan, Clock, Voice Activation, Radio Data System and External Memory Control
	Radio: Uconnect 3 w/5" Display
	6 Speakers
	Streaming Audio
	Fixed Antenna
	Audio Input Jack for Mobile Devices
	1 LCD Monitor In The Front
Interior	
	4-Way Driver Seat
	4-Way Passenger Seat
	Manual Tilt Steering Column
	Gauges -inc: Speedometer, Odometer, Voltmeter, Oil Pressure, Engine Coolant Temp, Tachometer, Oil Temperature, Transmission Fluid Temp, Engine Hour Meter and Trip Odometer
	Compass

This document contains information considered Confidential between GM and its Clients uniquely. The information provided is not intended for public disclosure. Prices, specifications, and availability are subject to change without notice, and do not include certain fees, taxes and charges that may be required by law or vary by manufacturer or region. Performance figures are guidelines only, and actual performance may vary. Photos may not represent actual vehicles or exact configurations. Content based on report preparer's input is subject to the accuracy of the input provided.

Data Version: 17573. Data Updated: Sep 27, 2022 6:54:00 PM PDT.



Scott Kussow | 262-567-5555 | skfleet@ewaldauto.com

Vehicle: [Fleet] 2023 Ram 1500 Classic (DS1L62) Tradesman 4x2 Reg Cab 8' Box ( ✓ Complete )

Interior	
IIILETIOI	Crosing Control w/Ota aring Whatel Controls
	Cruise Control w/Steering Wheel Controls
	Manual Air Conditioning
	Glove Box
	Interior Trim -inc: Deluxe Sound Insulation, Metal-Look Instrument Panel Insert and Chrome/Metal-Look Interior Accents
	Full Cloth Headliner
	Urethane Gear Shifter Material
	Heavy Duty Vinyl 40/20/40 Split Bench Seat
	Day-Night Rearview Mirror
	Mini Overhead Console and 1 12V DC Power Outlet
	Fade-To-Off Interior Lighting
	Full Vinyl/Rubber Floor Covering
	Pickup Cargo Box Lights
	GPS Antenna Input
	Remote USB Port
	Integrated Voice Command w/Bluetooth
	Rotary Shifter-Black
	Electronic Shift
	Instrument Panel Bin, Dashboard Storage, Driver And Passenger Door Bins
	Manual 1st Row Windows
	Delayed Accessory Power
	Systems Monitor
	Outside Temp Gauge
	Analog Appearance
	Seats w/Vinyl Back Material
	Manual Adjustable Front Head Restraints
	Manual Adjust Seats
	40/20/40 Split Bench Seat
	Front Armrest w/3 Cupholders
	Sentry Key Immobilizer
	1 12V DC Power Outlet

This document contains information considered Confidential between GM and its Clients uniquely. The information provided is not intended for public disclosure. Prices, specifications, and availability are subject to change without notice, and do not include certain fees, taxes and charges that may be required by law or vary by manufacturer or region. Performance figures are guidelines only, and actual performance may vary. Photos may not represent actual vehicles or exact configurations. Content based on report preparer's input is subject to the accuracy of the input provided.

Data Version: 17573. Data Updated: Sep 27, 2022 6:54:00 PM PDT.



Interior

# **Ewald Automotive Group**

Scott Kussow | 262-567-5555 | skfleet@ewaldauto.com

Vehicle: [Fleet] 2023 Ram 1500 Classic (DS1L62) Tradesman 4x2 Reg Cab 8' Box ( ✓ Complete )

^	( ~	Complete	,

	Air Filtration
Safety-Mechanical	
	Electronic Stability Control (ESC)
	ABS And Driveline Traction Control
Safety-Exterior	
	Side Impact Beams
Safety-Interior	
	Dual Stage Driver And Passenger Seat-Mounted Side Airbags
	Tire Specific Low Tire Pressure Warning
	Dual Stage Driver And Passenger Front Airbags

Outboard Front Lap And Shoulder Safety Belts -inc: Height Adjusters and Pretensioners

ParkView Back-Up Camera

#### WARRANTY

Basic Years: 3

Basic Miles/km: 36,000 Drivetrain Years: 5

Curtain 1st Row Airbags
Airbag Occupancy Sensor

Drivetrain Miles/km: 60,000

Corrosion Years: 5

Corrosion Miles/km: Unlimited Roadside Assistance Years: 5

Roadside Assistance Miles/km: 60,000

This document contains information considered Confidential between GM and its Clients uniquely. The information provided is not intended for public disclosure. Prices, specifications, and availability are subject to change without notice, and do not include certain fees, taxes and charges that may be required by law or vary by manufacturer or region. Performance figures are guidelines only, and actual performance may vary. Photos may not represent actual vehicles or exact configurations. Content based on report preparer's input is subject to the accuracy of the input provided.

Data Version: 17573. Data Updated: Sep 27, 2022 6:54:00 PM PDT.



Scott Kussow | 262-567-5555 | skfleet@ewaldauto.com

Vehicle: [Fleet] 2023 Ram 1500 Classic (DS1L62) Tradesman 4x2 Reg Cab 8' Box ( ✓ Complete )

	del and Options	
MODEL		
CODE	MODEL	MSRP
DS1L62	2023 Ram 1500 Classic Tradesman 4x2 Reg Cab 8' Box	\$30,110.00
COLORS		
CODE	DESCRIPTION	
PW7	Bright White Clearcoat	
ENGINE		
CODE	DESCRIPTION	MSRP
EZH	Engine: 5.7L V8 HEMI MDS VVT -inc: Next Generation Engine Controller, Engine Oil Heat Exchanger, Hemi Badge, Electronically Controlled Throttle, Heavy Duty Engine Cooling	\$2,495.00
TRANSMISSIO	ON	
CODE	DESCRIPTION	MSRP
DFK	Transmission: 8-Speed Automatic (8HP70) (DFK)	\$500.00
CPOS PKG		
CODE	DESCRIPTION	MSRP
26B	Quick Order Package 26B Tradesman -inc: Engine: 5.7L V8 HEMI MDS VVT, Transmission: 8-Speed Automatic (8HP70) (DFK), Tradesman Package	\$0.00
AXLE RATIO		
CODE	DESCRIPTION	MSRP
DMC	3.21 Rear Axle Ratio (STD)	\$0.00
WHEELS		
CODE	DESCRIPTION	MSRP
WFP	Wheels: 17" x 7" Steel (STD)	\$0.00
TIRES		
CODE	DESCRIPTION	MSRP

This document contains information considered Confidential between GM and its Clients uniquely. The information provided is not intended for public disclosure. Prices, specifications, and availability are subject to change without notice, and do not include certain fees, taxes and charges that may be required by law or vary by manufacturer or region. Performance figures are guidelines only, and actual performance may vary. Photos may not represent actual vehicles or exact configurations. Content based on report preparer's input is subject to the accuracy of the input provided.

\$0.00

Data Version: 17573. Data Updated: Sep 27, 2022 6:54:00 PM PDT.

Tires: P265/70R17 BSW AS (STD)

TTM



Scott Kussow | 262-567-5555 | skfleet@ewaldauto.com

Vehicle: [Fleet] 2023 Ram 1500 Classic (DS1L62) Tradesman 4x2 Reg Cab 8' Box (

	4	
(	$\checkmark$	Complete

\$6,888.50

PRIMARY PA	AINT	
CODE	DESCRIPTION	MSRP
PW7	Bright White Clearcoat	\$0.00
SEAT TYPE		
CODE	DESCRIPTION	MSRP
TXX8	Diesel Gray/Black, Heavy Duty Vinyl 40/20/40 Split Bench Seat	\$0.00
ADDITIONAL	L EQUIPMENT - PACKAGE	
CODE	DESCRIPTION	MSRP
AJH	Power & Remote Entry Group -inc: Exterior Mirrors w/Heating Element, Power Windows w/Front 1 -Touch Down, Power Heated Fold-Away Mirrors, Black Exterior Mirrors, Premium Vinyl Door Trim w/Map Pocket, Power Locks, Remote Keyless Entry w/All-Secure	\$735.00
ADDITIONAL	L EQUIPMENT - MECHANICAL	
CODE	DESCRIPTION	MSRP
DSA	Anti-Spin Differential Rear Axle	\$495.00
XFH	Class IV Receiver Hitch	\$345.00
XHC	Trailer Brake Control	\$295.00
ADDITIONAL	L EQUIPMENT - EXTERIOR	
CODE	DESCRIPTION	MSRP
MRU	MOPAR Black Tubular Side Steps	\$695.00
XMF	MOPAR Spray In Bedliner	\$595.00
CUSTOM EC	QUIPMENT	
CODE	DESCRIPTION	MSRP
DI-1	Backup Alarm	\$75.00
DI-2	Rustproof and Undrecoat	\$489.00
DI-3	Registration fees (new Municipal plates)	\$169.50

This document contains information considered Confidential between GM and its Clients uniquely. The information provided is not intended for public disclosure. Prices, specifications, and availability are subject to change without notice, and do not include certain fees, taxes and charges that may be required by law or vary by manufacturer or region. Performance figures are guidelines only, and actual performance may vary. Photos may not represent actual vehicles or exact configurations. Content based on report preparer's input is subject to the accuracy of the input provided.

Data Version: 17573. Data Updated: Sep 27, 2022 6:54:00 PM PDT.

**Options Total** 

Sep 28, 2022 <sup>F</sup>166



Scott Kussow | 262-567-5555 | skfleet@ewaldauto.com

Vehicle: [Fleet] 2023 Ram 1500 Classic (DS1L62) Tradesman 4x2 Reg Cab 8' Box ( ✓ Complete )

## **Price Summary**

PRICE SUMMARY				
	MSRP			
Base Price	\$30,110.00			
Total Options	\$6,888.50			
Vehicle Subtotal	\$36,998.50			
Destination Charge	\$1,795.00			
Grand Total	\$38,793.50			

This document contains information considered Confidential between GM and its Clients uniquely. The information provided is not intended for public disclosure. Prices, specifications, and availability are subject to change without notice, and do not include certain fees, taxes and charges that may be required by law or vary by manufacturer or region. Performance figures are guidelines only, and actual performance may vary. Photos may not represent actual vehicles or exact configurations. Content based on report preparer's input is subject to the accuracy of the input provided.

Data Version: 17573. Data Updated: Sep 27, 2022 6:54:00 PM PDT.

Sep 28, 2022 <sup>F</sup>167

#### CITY OF WEST ALLIS RESOLUTION R-2022-0735

# RESOLUTION TO AUTHORIZE THE PURCHASE OF ONE 2023 MUNICIPAL CLEANING VEHICLE (MCV) FROM TRIVERUS LLC FOR A SUM OF \$234,131.95

**WHEREAS**, the Public Works Streets Division has a need for this equipment to perform routine maintenance on our pervious paver surfaces located throughout the "Green" areas of the City. MMSD and DNR standards are in place with the pervious pavers to ensure reduced water runoff which allows for groundwater recharge and limits the surface's contribution to stormwater.

**WHEREAS**, the 2022 approved Capital Improvement Program budget includes \$215,000 for a Triverus MCV; and,

**WHEREAS**, due to the increase in global markets which have increased the pricing for the MCV; and,

**WHEREAS**, additional funding is needed for the increase of pricing of said equipment in the amount of \$19,131.95, which will be funded by excess funds from the 2022 CIP Public Works projects using Account Number 540-1801-538.70-03 of the Capital Equipment Budget; and,

**WHEREAS**, a proposal has been received for delivering one (1) Triverus MCV Cleaning System with start-up kit for the Public Works Streets Division of the City of West Allis; and,

**WHEREAS**, the Fleet Services Division of the Department of Public Works has determined that this contract meets all desired specifications, and that the proposal received is reasonable; and,

**WHEREAS**, the Common Council deems it to be in the best interests of the City of West Allis that the proposal of Triverus LLC be accepted.

**NOW THEREFORE,** BE IT RESOLVED by the Mayor and Common Council of the City of West Allis that the purchase of the above described item, for an amount of \$234,131.95, is hereby authorized. Funding for this purchase has been budgeted and is available in the Capital Improvement Program Budget in the amount of \$234,131.95. The purchase will be charged to Account Number 540-1801-538.70-03, equipment.

BE IT FURTHER RESOLVED that the Finance Department be and is hereby authorized to enter into a contract for the aforesaid equipment.

Page 1 168

**SECTION 1:** <u>ADOPTION</u> "R-2022-0735" of the City Of West Allis Municipal Resolutions is hereby *added* as follows:

#### ADOPTION

R-2022-0735(Added)

## PASSED AND ADOPTED BY THE CITY OF WEST ALLIS COUNCIL

	AYE	NAY	ABSENT	ABSTAIN
Ald. Angelito Tenorio				
Ald. Vince Vitale				
Ald. Tracy Stefanski				
Ald. Marty Weigel			<del></del>	
Ald. Suzzette Grisham				
Ald. Danna Kuehn				
Ald. Thomas Lajsic				
Ald. Dan Roadt				
Ald. Rosalie Reinke				
Ald. Kevin Haass				
Attest		Presidi	ng Officer	
Rebecca Grill, City Clerk, City Of		Dan Da	vine, Mayor, Cit	w Of West
West Allis		Allis	ville, iviayol, Cit	y O1 West

Page 2 169



October 7, 2022

City of West Allis ATTN Bret Wollenzien 6300 West McGeough Ave West Allis, WI 53219

Hello, Bret:

Thank you for the opportunity to provide you a quotation on a new, unused MCV. This pricing is based on our current price list, includes your specific Toolcat chassis requests with options, and the listed cleaning system options from the current Triverus MCV price list.

Base Unit (See attached detailed specification)

Options (Toolcat) (see attached detailed specification

Deluxe Road Package
High flow hydraulics package
29 x 10.5 Trac Tires
Heavy Duty Battery
Attachment Control
Power Bob-tach hitch
Radio Option
Traction Control
Interior Trim
Rear camera kit, (lower) frame mounted

Base MCV Cleaning System & Rear Module (see attached detailed Specification

Options (MCV) (see attached detailed Specification

Top cab mounted flashing strobe (84 inches overall height)

Walkaway remote cleaning unit with recovery with

25 ft umbilical connections, and carrying rack

High intensity LED work Lighting package (exact configuration TBD)

Chassis cab soundproofing upgrade kit, installed

**Start-up kit (includes):** two (2) sacrificial front deck caster plates; Two (2) swivels; Two (2) swivel seal kits; Four (4) spare spray bars; Eight (8) 15-degree spray nozzles; Eight (8) 0-degree spray nozzles; One (1) swivel break-in spray bar with nozzles; Two (2) Primary mesh strainers; Two (2) Final mesh strainers; Eight (8) 200 series manifold gaskets; Four (4) 100 series manifold gaskets.

Unit Total, excluding taxes, if any:	\$220,601.95
Freight, FOB West Allis	<u> \$ 13,530.00</u>
Grand Total	\$234,131.95

These prices include 1 set paper manuals, basic operator and maintenance training at your location at the beginning of your cleaning season, and 12-month warranty. See attached warranty statements.

Availability: approximately 180 days after receipt of purchase order.

Thank you, Bret. Please review the other attachments and the quotation above. If you have any question, please feel free to contact me at your convenience.

Best Regards,

Triverus LLC Steve Karlin

Marketing Director

Steve far lin

661 East Steel Loop Palmer, AK 99645



# ENVIRONMENTAL MOBILE CLEANING SYSTEM MINIMUM REQUIREMENTS

The desired machine shall be designed for wide usage for cleaning hard surfaces, including porous asphalt pavement and permeable concrete. It shall include a mobile chassis carrier with a mounted, but removable, surface cleaning system based on clean water only, a reservoir, high pressure water spray, vacuum recovery, and contaminant containment in the recovery reservoir. The mobile chassis carrier shall allow for routine transportation of recovered waste and hygienic disposal of recovered contaminants according to local conditions. The cleaning system shall be removable within a reasonable time to allow usage of the carrier for other purposes on an asneeded basis.

(Standard equipment listed in BLACK FONT below. Optional equipment listed in RED FONT.

#### **CLEANING SYSTEM CHASSIS:**

See original Toolcat description, included

 Additional cab sound proofing for additional operator protection required within the cab lining

#### **REQUIRED CLEANING SYSTEM**

- Cleaning module shall be mounted to rear lift hydraulic cylinders which shall have the capacity to lift the module for maintenance access in any allowable operational condition.
- Rear module shall be equipped with lifting eyes at each corner to enable easy removal of module from the chassis.
- Independent Electronic control system shall be provided to control cleaning system separate from chassis system.
- Amber strobe required on top of vehicle with on/off rocker switch in cab
- High intensity LED work Lighting package to include:
  - Exact configuration TBD
- Quick disconnect hose and electrical connections between rear module and cleaning platform required with provisions to release internal system pressure for attach/detach.
- 200-gallon clean water capacity reservoir and separate 200-gallon capacity recovery tank.
- Fill level indicator and automatic pressure relief valve required on clean water tank.
- Minimum two (2) 2-inch camlock fill connections with caps on clean water reservoir, one each side, equipped with check valves.
- Minimum one (1) valved clean water reservoir drain.
- Minimum one (1) 2-inch camlock pump-out connection with cap on recovery tank.
- Pressure discharge required for decant at up to 50 gpm from recovery tank.

- Fill level indicator required for clean water tank.
- Recovery tank sensor to shut off vacuum recovery when tank is full.
- Clean water pre-screen between water tank and water transfer pump.
- Low pressure pump at outlet of clean water tank to prime high-pressure water pump through a required water filtration system that meets or exceeds high pressure pump filtration requirements.
- Low point drains required.
- Safety shut off for high-pressure pump in the event of low priming pressure at pump inlet.
- Valved gravity drain required on recovery tank.
- Internal spray washdown system required inside recovery tank.
- High pressure water pump shall have minimum rated capacity of 8.5 gpm @ 3800 psi.
- High pressure unloader valve required, returning water to clean water reservoir.
- High pressure water pressure readout required in cab.
- Both high pressure water pump and vacuum recovery fan shall be driven hydraulically by the chassis hydrostatic pump system.
- A hydraulic flow divider system shall be provided to assure optimum wash and recovery operations.
- Water path shall include all stainless-steel fittings on high pressure water hoses.
- Front cleaning platform mounted to front lift arms shall provide a minimum cleaning path 60-inch-wide cleaning path.
- Front platform shall include a left/right oscillation feature to allow tracking of hard surface to be cleaned (swivel-tach) independent of chassis horizontal position.
- A selector valve shall allow water from cleaning platform to be diverted to a hand wand with 50-ft hose reel mounted on top of cleaning deck.
- Minimum clearance of 1.5 inches between rotating cleaning parts and the ground.
- Cleaning platform to be kept out of contact with hard surface by four swiveling casters, one at each corner.
- Cleaning platform shall be designed with a minimum of eight (8) spray nozzles for contained surface pressure washing.
- A swivel isolation valve shall allow use of ½ the cleaning path for special applications.
- A remote, hand-operated walkaway cleaning attachment is required, with provisions to carry the unit on the mobile vehicle.
  - Unit shall cover an approximate 20-inch cleaning path.
  - o Unit shall have on / off control of pressurized water at the attachment itself.
  - o Minimum 25-ft umbilical system for both pressurized water and vacuum recovery.
  - Provisions to attach the umbilical to the onboard system at the passenger side of the vehicle.
- Recovery of water / pollutant slurry by means of minimum 1000 cfm rated vacuum fan that shall pull cleaning slurry to recovery tank.
- 6-inch minimum recovery hose diameter at front cleaning platform
- Air / water separator at the recovery fan.
- Gross solids dewatering separator required below the vacuum fan before cleaning water / slurry falls to recovery tank sump.
- Start-up kit, over and above fully operable vehicle as delivered, to include as a minimum:
  - Two sacrificial front cleaning platform caster mounts
  - Two spray swivels, complete
  - Two swivel (seal) repair kits

- Four spare spray bars
- o One break in spray bar with appropriate nozzle to break in new swivels.
- o Two (2) primary filter strainer elements
- Two (2) secondary filter strainer elements
- o Four (4) primary filter gaskets
- Eight (8) secondary filter gaskets.
- Eight (8) 15-degree spray nozzles
- Eight (8) 0-degree spray nozzles

#### **DELIVERY, SERVICE AND WARRANTY**

- Electronic manuals for chassis and cleaning system required.
- Factory trained technician shall come to purchaser site for machine set up, operational testing, operator and maintenance training within one week of machine delivery. Minimum 3 days of on-site training.
- One-year warranty, see enclosed warranty statement







The Municipal Cleaning Vehicle (MCV) packs high efficiency cleaning capacity into a compact and versatile standards-based platform.

The 5 ft wide cleaning path provides for excellent productivity while still performing tasks inside parking facilities, sidewalks and other spaces where size and maneuverability count.

Triverus vehicles use high efficiency cleaning and recovery technology that takes outdoor hard surface cleaning to a new level of effectiveness. Vehicle configurations range from compact solutions for municipal spaces and parking structures to flight decks on aircraft carriers and airfield ramp and runway maintenance.

# **Triverus MCV Specification Sheet**

Chassis: Multipurpose All-Wheel Steer

Wheelbase: 88"

Overall Width: 66" (includes side mounted recovery hose but not mirrors)

Overall Length: 180" (including cleaning platform)


Engine: 61 HP Tier 4 Diesel

Transmission: Hydrostatic Drive (All wheel drive and all wheel steer)

Travel Speed: 0-17 MPH Work Speed: 0-8 MPH Empty Weight: 6,500 lbs Fuel Capacity: 20 Gallons

Patent Numbers: 7,735,186 8,393,049 and Patents Pending. All Rights

Reserved.



## **RECOVERY SYSTEM**

Vacuum: 1000+ CFM

Water Recovery Tank: 200 Gallons

Solids Collection: removable gross solids collection tray in recovery tank available

Offload Pump: 50+ GPM Pumping mechanism that enables a

5-minute vehicle fill/waste removal cycle for incredible productivity

## **HIGH PRESSURE WATER SYSTEM**

9.5 GPM @ 5800 PSI Pump capacity

Cleaning Path: 60" (Up to 8.5 GPM @ 4,500 PSI using standard nozzle configuration)

Filtration: Dual Level Mesh System (30 mesh prescreen, 100 mesh

Clean Water Tank: 200 Gallons Max

# **KEY FEATURES**

Single engine system with dual range hydrostatic drive:

This system allows precise control for low speed operation but still allows the vehicle to quickly traverse the work site when needed. High flow vacuum recovery system: provides excellent recovery of water and debris even on grooved and pervious surfaces. Integrated HMI/control system: provides visual feedback of system operating parameters and includes integrated interlocks. Multifunction capability: the cleaning platform and recovery module can be removed to allow other attachments to be fitted for multifunction operation.

Dual level high pressure pump filtration protection with inlet pressure lockout.

Remote hand wand with Storage Reel.

Optional: front FOD Magnet and Walk Away Cleaning Head with recovery.

# **APPLICATIONS**

# **Airports / Municipal Spaces**

The MCV is built for city cleaning and environmental programs. The chassis is maintainable and familiar to typical grounds/ equipment maintenance facilities. Parts and service are readily available for a rigorous daily operations tempo.

- \* Pervious rejuvenation and effective maintenance
- \* Paint prep: captures adhered fines and loose paint
- \* Crack seal prep: cleans below the surface
- \* Spill response and containment
- \* Aesthetic cleaning for street markings and decorative paved areas
- \* Parking garages and other facilities
- \* Lifts and contains oil and grease accumulations
- \* Excellent maneuverability through 4-wheel steer, includes crab mode for closer edge cleaning
- \* Out-front cleaning platform location for reach into single parking spots
- \* Easily removable Triverus modules for seasonal chassis use with other attachments

# **ENVIRONMENTAL PERVIOUS / NON-PERVIOUS**

MCV environmental applicability is based on its ability to recover small and adhered particles that contribute to storm water pollution. This ability is proven to far exceed results from typical vacuum or regen sweeping.

The MCV is suited for:

- \* SWP source control: (cleaning areas with known surface contamination such as solids leading to TSS problems, Copper and Zinc)
- \* Pervious surface restoration: pervious surfaces can be cleaned with MCV technology and surface percolation functionality can be restored.
- \* Pervious surface maintenance: the MCV can maintain pervious concrete/asphalt and porous paver installations.





(866) 670-7117 | Triverus.com | inquire@triverus.com Rev: 9-2021

#### CITY OF WEST ALLIS RESOLUTION R-2022-0736

# RESOLUTION TO DECLARE THE USE OF THE FIELDHOUSE AND A PORTION OF LIBERTY HEIGHTS PARK BY THE LIBERTY HEIGHTS PARK NEIGHBORHOOD ASSOCIATION FOR ICE SKATING ON VARIOUS DATES IN JANUARY THROUGH MARCH OF 2023, AS A COMMUNITY EVENT

WHEREAS, the Common Council of the City of West Allis declares the use of the fieldhouse and a portion of Liberty Heights Park by the Liberty Heights Park Neighborhood Association for ice skating on various dates in January through March of 2023 as a community event and will provide the necessary permits to host the events and other support as necessary; and,

**WHEREAS**, by being a City sponsored event, the City of West Allis agrees to waive all permit fees for holding such an event;

**NOW THEREFORE,**BE IT RESOLVED, that the Common Council of the City of West Allis declares the use of the fieldhouse and a portion of Liberty Heights Park by the Liberty Heights Park Neighborhood Association for ice skating as a community event for various dates in January through March of 2023.

**SECTION 1:** <u>ADOPTION</u> "R-2022-0736" of the City Of West Allis Municipal Resolutions is hereby *added* as follows:

ADOPTION

R-2022-0736(Added)

Page 1 179

## PASSED AND ADOPTED BY THE CITY OF WEST ALLIS COUNCIL

	AYE	NAY	ABSENT	ABSTAIN
Ald. Angelito Tenorio				
Ald. Vince Vitale				
Ald. Tracy Stefanski				
Ald. Marty Weigel				
Ald. Suzzette Grisham				
Ald. Danna Kuehn				
Ald. Thomas Lajsic				
Ald. Dan Roadt				
Ald. Rosalie Reinke				
Ald. Kevin Haass				
Attest		Presidi	ng Officer	
Rebecca Grill, City Clerk, City Of West Allis	<del></del>	Dan De Allis	vine, Mayor, City	y Of West

Page 2 180



October 7, 2022

Mayor Dan Devine and Common Council Members City of West Allis, City Hall 7525 West Greenfield Avenue West Allis, WI 53214

Dear Honorable Mayor Devine and Common Council Members:

The Liberty Heights Park Neighborhood Association would like to request use of Liberty Heights Park to provide ice skating to the public again for 2023. We provided this event last winter, with great success, and would like to offer it to the community again this vear.

We are requesting that the city and Department of Public Works would assist in this community event. We are requesting assistance in staging the ice rink again in the open space just northeast of the facility. We would need assistance from the Water Division to fill the ice rink using applicable water at that location. During these scheduled events, we would like to request access to the Liberty Heights facility for children and parents to have restroom access, an area to warm up, and a place for us to loan out ice skates and hockey equipment. As Mr. Wepking informed us, the facility would be limited in heat given current equipment issues. We would continue to use only the designated area within the facility, specified by the Director, and assist with refuse/cleaning inside the facility and outside area during these events.

We have discussed this event with Alderman Vitale, and he is in support of this event. We are requesting that any applicable fees be waived to support this event. Please feel free to reach out to us if you have any question or need further information.

Listed below are the dates and times we are requesting use of the Liberty Heights Park for these ice skating events. These days/times are dependent upon volunteer availability, and we will be in contact with DPW about any changes.

6:00 PM - 9:00 PM Friday, January 20, 2023 Winter Week Event Saturdays from January 21 – March 4, 2023 12:00 PM - 3:00 PM **Open Skating** Tuesdays and Thursdays from January 24 – March 2, 2023 3:30 PM - 6:30 PM **Open Skating** Wednesdays from January 25 - March 1, 2023 4:00 PM - 6:00 PM Open Skating - Hockey

Sincerely,

Tasha Cowap **LHPNA Board Member** 

Cc: Dave Wepking, Cindy Rauch, Alderman Vincent Vitale







#### CITY OF WEST ALLIS RESOLUTION R-2022-0750

# RESOLUTION TO ACCEPT THE PROPOSALS OF VARIOUS NURSERIES FOR FURNISHING AND DELIVERING 223 TREES FOR FALL PLANTING FOR A TOTAL NET SUM OF \$22.699

**WHEREAS**, the Finance/Purchasing Department has reported that it was advertised as a request for proposal for various species of trees for the Department of Public Works of the City of West Allis, that the proposals received as shown on the attached bid report were reasonable: and,

**WHEREAS**, the Common Council deems it to be in the best interests of the City of West Allis that the proposals hereinafter mentioned be accepted.

**NOW THEREFORE,** BE IT RESOLVED by the Mayor and Common Council of the City of West Allis that the proposals submitted by Chestnut Ridge Nursery for 58 trees at \$5,246, Kanakee for 40 trees at \$4,708, McKay Nursery for 32 trees at \$3,500, Schichtel's Nursery for 93 trees at \$9,245, for 223 trees for a total net amount of \$22,699. The purchase of the trees is from the following accounts: CDBG (220-7522-563-53-16) (project C22401) 86 trees at \$9548, Forestry budget (100-4301-563-53-02) 137 trees at \$13,151 in accordance with City of West Allis RFP #22-0009 be and is hereby accepted.

BE IT FURTHER RESOLVED, that the Finance/Purchasing Department be and is hereby authorized to enter into a contract for the aforesaid trees.

**SECTION 1:** <u>ADOPTION</u> "R-2022-0750" of the City Of West Allis Municipal Resolutions is hereby *added* as follows:

ADOPTION

R-2022-0750(Added)

Page 1 182

## PASSED AND ADOPTED BY THE CITY OF WEST ALLIS COUNCIL

AYE	NAY	ABSENT	ABSTAIN
		<u></u>	
		<u></u>	
	Presidi	ing Officer	
		vine, Mayor, City	y Of West
	AYE	Presid	Presiding Officer  Dan Devine, Mayor, City

Page 2 183

#### RFP # 22-0009 Fall Trees for 2022

Item#	QTY	<u>Description</u>	NEW QTY	<u>Price</u>	Low Bid	<u>Total</u>	
1	5	Acer platanoides 'Columnare', Columnare Norway Maple, $1-1/2-1-3/4$ " BR	5	\$84.00	Schichtel	\$420.00	
2	1	Acer platanoides 'Deborah', Deborah Norway Maple, $1-1/2-1-3/4$ " BR	1	\$82.00	Chestnut	\$82.00	
3	4	Acer platanoides 'Emerald Queen' or 'Emerald Lustre', Emerald Queen or Emerald Lustre Norway Maple, 1-1/2-1- 3/4" BR	4	\$82.00	Chestnut	\$328.00	
4	1	Acer saccharum 'Legacy' Legacy Sugar Maple, 1-1/2 – 1-3/4" BR	1	\$86.00	Schichtel	\$86.00	
5	4	Acer truncatun x A.platanoides 'JFS-KW202', Crimson Sunset Hybrid Maple, 1- $1/2 - 1-3/4$ " B&B,cont,bag	4	\$140.00	Kankakee	\$560.00	
6	3	Acer truncatun x A.platanoides 'Warrenred', Pacific Sunset Hybrid Maple, 1-1/2 – 1-3/4" BR	3	\$82.00	Chestnut	\$246.00	
7	1	Aesculus x 'Homestead', Homestead Buckeye, 1-1/2 - 1-3/4" B&B,cont,bag	1	\$110.00	Chestnut	\$110.00	
8	20	Amelanchier arborea 'Autumn Brillance' Autumn Brillance Serviceberry 1-1/2-1-3/4" BR	20	\$85.00	Mckay	\$1,700.00	
9	17	Amelanchier laevis 'Cumulus' Cumulus Serviceberry 1-1/2-1-3/4" BR	17	\$90.00	Schichtel	\$1,530.00	
10	2	Catalpa speciosa, Northern Catalpa, 1-1/2 – 1-3/4" B&B,Cont,Bag	2	\$100.00	Kankakee	\$200.00	
11	2	Cladrastis kentukea, American Yellowwood, 1/2 - 1-3/4" BR	2	\$90.00	Schichtel	\$180.00	
12	1	Cornus mas 'Golden Glory', Golden Glory Corneliancherry Dogwood, 1-1/2 - 1- 3/4" BR	1	\$90.00	Chestnut	\$90.00	
13	3	Crataegus crusgalli inermis, Thornless Cockspur Hawthorn, 1-1/2 – 1-3/4" B&B,cont,bag	3	\$139.00	Schichtel	\$417.00	
14	1	Eucommia ulmoides, Hardy Rubber Tree, 1-1/2 - 1-3/4" B&B,cont,bag	1	\$145.00	Chestnut	\$145.00	
15	12	Ginkgo biloba 'Princeton Sentry', Princeton Sentry Ginkgo, 1-1/2 - 1-3/4" B&B,Cont,Bag	12	\$150.00	Mckay	\$1,800.00	
16	15	Ginkgo biloba 'Princeton Sentry', Princeton Sentry Ginkgo, 1-1/2 - 1-3/4" BR	15	\$95.00	Chestnut	\$1,425.00	
17	20	Gleditsia tricanthos 'Skyline', Skyline Honeylocust, 1-1/2 - 1-3/4" BR	20	\$79.00	Chestnut	\$1,580.00	

18	19	Gleditsia tricanthos 'Draves', Street Keeper Honeylocust, 1-1/2 - 1-3/4"	19	\$139.00	Schichtel	\$2,641.00	
		B&B,cont,bag					
19	3	Gymnocladus dioicus 'Espresso', Espresso Kentucky Coffeetree', 1-1/2 – 1-	3	\$135.00	Kankakee	\$405.00	
		3/4" B&B,cont,bag					
20	1	Maackia amurensis 'MaacNificent',  Maacificent Amur Maackia, 1-  1/2 - 1-3/4" B&B,cont,bag	1	\$160.00	Schichtel	\$160.00	
-							
21	2	Maclura pomifera 'white shield', White Shield Osage Orange, 1-1/2 - 1-3/4" BR	2	\$85.00	Chestnut	\$170.00	
		Maclura pomifera 'white shield', White					
22	4	Shield Osage Orange, 1-1/2 · 1-3/4" B&B,cont,bag	4	\$149.00	Chestnut	\$596.00	
		Magnolia acuminata Cucumbertree 1-1/2 -"					
23	4	B&B,cont,bag	4	\$160.00	Schichtel	\$640.00	
24	3	Malus 'Adams', Adams Crabapple, 1-1/2 – 1-3/4" BB,cont,bag	3	\$105.00	Kankakee	\$315.00	
25	7	Malus 'Adirondak', Adirondak Crabapple, 1- 1/2 – 1-3/4" BR	7	\$76.00	Schichtel	\$532.00	
26	3	Malus 'Firebird', Firebird Crabapple, 1-1/2 – 1-3/4" BR	3	\$76.00	Schichtel	\$228.00	
27	7	Malus 'Ivory Spear' Ivory Spear Crabapple, 1-1/2 – 1-3/4" B&B,cont,bag	7	\$125.00	Kankakee	\$875.00	
28	8	Malus 'Raspberry Spear' Raspberry Spear Crabapple, 1-1/2 – 1-3/4" B&B,cont,bag	8	\$125.00	Kankakee	\$1,000.00	
		Crabappic, 1 1/2 1 3/4 B&B,cont,bag					
29	3	Pyrus calleryana 'Jack' Jack Callery Pear, 1- 1/2 - 1-3/4" BR	3	\$87.00	Schichtel	\$261.00	
30	6	Syringa reticulata 'Ivory Silk', Ivory Silk  Japanese Lilac, 1-1/2 –	6	\$76.00	Schichtel	\$456.00	
		1-3/4" BR		,,,,,,,		φ 130.00	
		Taxodium distichum 'Mickelson', Shawnee					
31	5	Brave Baldcypress, 1-1/2 - 1-3/4" B&B,	5	\$130.00	Kankakee	\$650.00	
		Cont. or Grow Bag		·		,	
22	г	Tilia Americana 'Redmond', Redmond	Е	¢77.00	Schichtel	¢395.00	
32	5	Linden, 1-1/2 – 1-3/4" BR	5	\$77.00	Schichtei	\$385.00	
33	4	Tilia cordata 'Corzam', Corinthian Littleleaf Linden, 1-1/2 – 1-3/4" BR	4	\$77.00	Schichtel	\$308.00	
		Tilia cordata 'Glenleven', Glenleven					
34	13	Littleleaf Linden, 1-1/2	13	\$77.00	Schichtel	\$1,001.00	
		– 1-3/4" BR					
35	2	Ulmus 'Prospector', Prospector Elm,	2	\$79.00	Chestnut	\$158.00	
		1-1/2 – 1-3/4" BR		\$75.00	Chestriat	7138.00	
•	_	Ulmus x 'New Horizon', New Horizon	_	фо <b>г</b> 00		4505.00	1
36	7	Hybrid Elm, 1-1/2 - 1- 3/4" B&B,cont,bag	7	\$85.00	Kankakee	\$595.00	1
		Ulmus x 'Emerald Sunshine', Emerald					1
37	4	Sunshine Elm, 1-1/2 – 1-3/4"				\$0.00	i
-	•	B&B,cont,bag				7 3 - 5	1
20	<i>A</i>	Ulmus Triumph, Triumph Elm, 1-1/2	Л	¢70.00	Chastrut	\$216.00	
38	4	– 1-3/4" BR	4	\$79.00	Chestnut	\$316.00	
39	1	Ulmus Accolade, Accolade Elm, 1-1/2 - 1-3/4" B&B,cont,bag	1	\$108.00	Kankakee	\$108.00	
							-

P-Card Acceptance	P-Card	Acce	ptanc
-------------------	--------	------	-------

' `	ear a receptance	
Total Trees	Total Trees	_
227	223	\$22,699.00
BR	4 no bid	
Cont		CDBG
B&B		
Total		

ACORN	CHESTNUT	GOODMARK	<u>JOHNSONS</u>	<u>KANKAKEE</u>	LAKE COUNTRY	LEAVES INSPIRED	
no bid	\$89.00		no bid	\$95.00		no bid	
no bid	\$82.00		no bid	\$90.00		no bid	
\$107 BB	\$82.00		no bid	\$85.00		no bid	
no bid	no bid		no bid	\$140 Sub GN MT BB		no bid	
\$118.00	\$169.00		\$190.00	140 B&B		\$151.00	
\$110 BB	\$82.00		no bid	no bid		\$112.00	
no bid	110 B&B		\$295.00	\$145 sub Ear Glow		no bid	
\$119 BB	\$92.00		no bid	\$105.00		no bid	
\$119 BB	\$95.00		no bid	\$165 BB		no bid	
\$106.00	\$130.00		\$170.00	100 Grow Bag		\$139.00	
\$120 BB	\$93.00		\$190 BB	\$150 BB		\$124.00	
\$125 BB	\$90.00		\$165 BB	no bid		no bid	
\$120.00	no bid		\$140.00	no bid		no bid	
no bid	145 B&B		no bid	no bid		\$174.00	
\$125.00	\$172.00		\$245.00	\$170.00		no bid	
\$125 BB	\$95.00		\$245 BB	no bid		no bid	
\$120 BB	\$79.00		\$165 BB	\$85.00		\$86.00	

no bid	\$180	0.00		\$180.00	no bid		no bid	
\$110.00	\$180	0.00		\$215.00	135 Container		no bid	
\$120.00	no	bid		no bid	no bid		\$156.00	
\$110 BB	\$85	.00		no bid	no bid		no bid	
\$110.00	149	в&в		no bid	no bid		no bid	
no bid	no	bid		no bid	no bid		no bid	
no bid	\$149	9.00		no bid	105 B&B		no bid	
\$105 BB	\$80	.00		\$155 BB	\$130 BB		no bid	
\$105 BB	\$99	.00		\$165 BB	\$90 sub Tina cont		\$116.00	
\$110.00	\$170	0.00		no bid	125 Container		no bid	
\$110.00	\$170	0.00		no bid	125 Container		\$157.00	
no bid	\$88	.00		\$155 BB	\$90.00		\$121.00	
\$116 BB	\$87	.00		\$190 cont	\$150 BB		no bid	
no bid	no	bid		\$190.00	130 Container		\$142.00	
\$112 cont	\$80	.00		\$155 BB	\$82.00		\$119.00	
\$115 BB	\$93	.00		no bid	\$105 sub Gn Spire		\$117.00	
\$115 BB	\$93	.00		no bid	\$85.00		\$119.00	
\$108 BB	\$79	.00		no bid	\$110 BB		\$142.00	
\$109.00	\$170	0.00		\$155.00	125 B&B		\$135.00	
no bid	no	bid		no bid	\$125 sub Princeton		no bid	
\$108 BB	\$79	.00		no bid	\$125 cont		\$170 BB	
\$108.00	\$170	0.00		no bid	125 B&B		no bid	

\$9000 min.

Acorn		Chestnut	Goodmark	Johnson		Kankakee	Leaves
\$4,980.00	58	\$5,246.00			40	\$4,708.00	only 1 tree
Did not meet min	27	¢2.660.00			7	¢025.00	
	27	\$2,668.00			7	\$835.00	

223 \$22,699.00

							ı	
MEACHAM	<u>MidPark</u>	McKA	<u>Y</u>	SCHICHTEL	TILLMANN	TIMBER LINE	WAYSIDE	
no bid		no bi	d	\$84.00	\$165 BB		\$110.00	
\$99.00		\$100.0	00	\$84.00	\$150 BB		\$110.00	
\$94 sub S. Glenn		\$100.	00	\$90.00	\$165 BB		\$110.00	
\$114 sub Grn Mt		no bi	d	\$86.00	no bid		no bid	
\$145 sub Pacific		no bi	d	no bid	no bid		\$175.00	
\$104.00		no bi	d	\$94.00	\$165 BB		\$150.00	
\$162 sun Ohio B		no bi	d	\$160.00	no bid		no bid	
\$104.00		\$85.0	0	\$90.00	\$160 BB		\$145.00	
no bid		no bi	d	\$90.00	no bid		no bid	
no bid		no bi	d	\$139.00	no bid		\$160.00	
no bid		no bi	d	\$90.00	no bid		no bid	
\$90 sub Pagda		no bi	d	\$90.00	no bid		\$140.00	
no bid		no bi	d	139 B&B	\$150.00		\$140.00	
no bid		no bi	d	no bid	no bid		no bid	
\$170.00		150 onta	iner	\$160.00	\$180.00		\$265.00	
\$125.00		no bi	d	\$96.00	no bid		\$250.00	
\$90.00		\$85.0	0	\$86.00	\$160 BB		\$140.00	

\$134 sub sky line	\$140.00	139 B&B	\$145.00		\$170.00
\$145 sub common	no bid	\$160.00	\$180.00		\$225.00
\$177 sub Strburst	no bid	160 B&B	no bid		no bid
no bid	no bid	\$96.00	no bid		no bid
no bid	no bid	\$160.00	no bid		no bid
no bid	no bid	160 B&B	no bid		no bid
\$130 sub Red Jewel	no bid	\$110.00	\$140.00		\$120.00
no bid	no bid	\$76.00	\$130 BB		\$100.00
no bid	no bid	\$76.00	\$130 BB		\$115.00
\$120 sub Hargozam	no bid	\$245.00 only	no bid		\$155.00
\$120 sun Indn Summer	no bid	\$170.00	no bid		\$155.00
\$81 sub Clvlnd Slct	no bid	\$87.00	\$135 BB		no bid
\$90.00	\$85.00	\$76.00	\$160 BB		\$170.00
no bid	no bid	no bid	no bid		no bid
\$95.00	\$85.00	\$77.00	\$170 BB		\$150.00
\$95 sub Grnspr	no bid	\$77.00	\$170 BB		no bid
\$95.00	\$85.00	\$77.00	no bid		no bid
\$81 sub Vlly Frg	no bid	\$86.00	no bid		\$140.00
\$130.00	85 BR	\$140.00	\$135.00		\$150.00
\$130 sub VIIy Frg	no bid	no bid	no bid		no bid
\$81.00	\$85.00	\$86.00	\$135 BB		\$140.00
\$135.00	no bid	\$140.00	\$135.00		\$150.00

\$550 Freight \$325 freight

Meacham		Mckay		Schichtel	Tillman	Timberline	
	32	\$3,500.00	93	\$9,245.00			
	12	\$1,800.00	40	\$4,245.00			
	86	\$9,548.00					

	<u>CD</u>		<u>STREET</u>
5	\$420.00	0	\$0.00
	\$0.00	1	\$82.00
	\$0.00	4	\$328.00
	\$0.00	1	\$86.00
	\$0.00	4	\$560.00
3	\$246.00	0	\$0.00
	\$0.00	1	\$110.00
	\$0.00	20	\$1,700.00
2	\$180.00	15	\$1,350.00
	\$0.00	2	\$200.00
2	\$180.00	0	\$0.00
	\$0.00	1	\$90.00
	\$0.00	3	\$417.00
	\$0.00	1	\$145.00
12	\$1,800.00	0	\$0.00
15	\$1,425.00	0	\$0.00
	\$0.00	20	\$1,580.00

17	\$2,363.00	2	\$278.00
	\$0.00	3	\$405.00
	\$0.00	1	\$160.00
1	\$85.00	1	\$85.00
4	\$596.00	0	\$0.00
	\$0.00	4	\$640.00
3	\$315.00	0	\$0.00
	\$0.00	7	\$532.00
	\$0.00	3	\$228.00
	\$0.00	7	\$875.00
	\$0.00	8	\$1,000.00
3	\$261.00	0	\$0.00
6	\$456.00	0	\$0.00
4	\$520.00	1	\$130.00
5	\$385.00	0	\$0.00
	\$0.00	4	\$308.00
	\$0.00	13	\$1,001.00
	\$0.00	2	\$158.00
	\$0.00	7	\$595.00
	\$0.00	0	\$0.00
4	\$316.00	0	\$0.00
	\$0.00	1	\$108.00

C22401

220-7522-563-53-16 100-4301-563-53-02

86 \$9,548.00 137 \$13,151.00

Item#	<u>QTY</u>	<u>Description</u>	NEW QTY	<u>Price</u>	Low Bid	<u>Total</u>	SCHICHTEL
1	5	Acer platanoides 'Columnare', Columnare Norway Maple, 1-1/2 – 1- 3/4" BR	5	\$84.00	Schichtel	\$420.00	\$84.00
4	1	Acer saccharum 'Legacy' Legacy Sugar Maple, 1-1/2 – 1-3/4" BR	1	\$86.00	Schichtel	\$86.00	\$86.00
9	17	Amelanchier laevis 'Cumulus' Cumulus Serviceberry 1-1/2-1-3/4" BR	17	\$90.00	Schichtel	\$1,530.00	\$90.00
11	2	Cladrastis kentukea, American Yellowwood, 1/2 - 1-3/4" BR	2	\$90.00	Schichtel	\$180.00	\$90.00
13	3	Crataegus crusgalli inermis, Thornless Cockspur Hawthorn, 1-1/2 – 1-3/4" B&B,cont,bag	3	\$139.00	Schichtel	\$417.00	139 B&B
18	19	Gleditsia tricanthos 'Draves', Street Keeper Honeylocust, 1-1/2 - 1-3/4" B&B,cont,bag	19	\$139.00	Schichtel	\$2,641.00	139 B&B
20	1	Maackia amurensis 'MaacNificent', Maacificent Amur Maackia, 1- 1/2 - 1-3/4" B&B,cont,bag	1	\$160.00	Schichtel	\$160.00	160 B&B
23	4	Magnolia acuminata Cucumbertree 1-1/2 -" B&B,cont,bag	4	\$160.00	Schichtel	\$640.00	160 B&B
25	7	Malus 'Adirondak', Adirondak Crabapple, 1- 1/2 – 1-3/4" BR	7	\$76.00	Schichtel	\$532.00	\$76.00
26	3	Malus 'Firebird', Firebird Crabapple, 1-1/2 - 1-3/4" BR	3	\$76.00	Schichtel	\$228.00	\$76.00
29	3	Pyrus calleryana 'Jack' Jack Callery Pear, 1- 1/2 - 1-3/4" BR	3	\$87.00	Schichtel	\$261.00	\$87.00
30	6	Syringa reticulata 'Ivory Silk', Ivory Silk Japanese Lilac, 1-1/2 – 1-3/4" BR	6	\$76.00	Schichtel	\$456.00	\$76.00
32	5	Tilia Americana 'Redmond', Redmond Linden, 1-1/2 – 1-3/4" BR	5	\$77.00	Schichtel	\$385.00	\$77.00
33	4	Tilia cordata 'Corzam', Corinthian Littleleaf Linden, 1-1/2 – 1-3/4" BR	4	\$77.00	Schichtel	\$308.00	\$77.00
34	13	Tilia cordata 'Glenleven', Glenleven Littleleaf Linden, 1-1/2 – 1-3/4" BR	13	\$77.00	Schichtel	\$1,001.00	\$77.00

#### Payment Terms

Total Trees	Total Trees	Schichtel
93	93	\$9,245.00 93 \$9,245.00

Item#	<u>QTY</u>	<u>Description</u>	NEW QTY	<u>Price</u>	Low Bid	<u>Total</u>	<u>McKAY</u>
8	20	Amelanchier arborea 'Autumn Brillance' Autumn Brillance Serviceberry 1-1/2-1-3/4" BR	20	\$85.00	Mckay	\$1,700.00	\$85.00
15	12	Ginkgo biloba 'Princeton Sentry', Princeton Sentry Ginkgo, 1-1/2 - 1-3/4" B&B,Cont,Bag	12	\$150.00	Mckay	\$1,800.00	150 ontainer

#### Payment Terms

Total Trees	Total Trees			Mckay
32	32	\$3,500.00	32	\$3,500.00

Item#	<u>QTY</u>	<u>Description</u>	NEW QTY	<u>Price</u>	Low Bid	<u>Total</u>	KANKAKEE	
5	4	Acer truncatun x A.platanoides 'JFS- KW202', Crimson Sunset Hybrid Maple, 1- 1/2 – 1-3/4" B&B,cont,bag	4	\$140.00	Kankakee	\$560.00	140 B&B	
10	2	Catalpa speciosa, Northern Catalpa, 1-1/2 – 1-3/4" B&B,Cont,Bag	2	\$100.00	Kankakee	\$200.00	100 Grow Bag	
19	3	Gymnocladus dioicus 'Espresso', Espresso Kentucky Coffeetree', 1-1/2 – 1- 3/4" B&B,cont,bag	3	\$135.00	Kankakee	\$405.00	135 Container	
24	3	Malus 'Adams', Adams Crabapple, 1-1/2 – 1-3/4" BB,cont,bag	3	\$105.00	Kankakee	\$315.00	105 B&B	
27	7	Malus 'Ivory Spear' Ivory Spear Crabapple, 1-1/2 – 1-3/4" B&B,cont,bag	7	\$125.00	Kankakee	\$875.00	125 Container	
28	8	Malus 'Raspberry Spear' Raspberry Spear Crabapple, 1-1/2 – 1-3/4" B&B,cont,bag	8	\$125.00	Kankakee	\$1,000.00	125 Container	
31	5	Taxodium distichum 'Mickelson', Shawnee Brave Baldcypress, 1-1/2 - 1-3/4" B&B, Cont. or Grow Bag	5	\$130.00	Kankakee	\$650.00	130 Container	
36	7	Ulmus x 'New Horizon', New Horizon Hybrid Elm, 1-1/2 - 1- 3/4" B&B,cont,bag	7	\$85.00	Kankakee	\$595.00	125 B&B	
39	1	Ulmus Accolade, Accolade Elm, 1-1/2 - 1-3/4" B&B,cont,bag	1	\$108.00	Kankakee	\$108.00	125 B&B	_

#### Payment Terms

Total Trees	Total Trees	Kankakee
40	40	\$4,708.00

Item#	<u>QTY</u>	<u>Description</u>	NEW QTY	CHESTNUT	total
2	1	Acer platanoides 'Deborah', Deborah Norway Maple, 1-1/2 – 1- 3/4" BR	1	\$82.00	\$82.00
3	4	Acer platanoides 'Emerald Queen' or 'Emerald Lustre', Emerald Queen or Emerald Lustre Norway Maple, 1-1/2-1- 3/4" BR	4	\$82.00	\$328.00
6	3	Acer truncatun x A.platanoides 'Warrenred', Pacific Sunset Hybrid Maple, 1-1/2 – 1-3/4" BR	3	\$82.00	\$246.00
7	1	Aesculus x 'Homestead', Homestead Buckeye, 1-1/2 - 1-3/4" B&B,cont,bag	1	\$110.00	\$110.00
12	1	Cornus mas 'Golden Glory', Golden Glory Corneliancherry Dogwood, 1-1/2 - 1- 3/4" BR	1	\$90.00	\$90.00
14	1	Eucommia ulmoides, Hardy Rubber Tree, 1- 1/2 - 1-3/4" B&B,cont,bag	1	\$145.00	\$145.00
16	15	Ginkgo biloba 'Princeton Sentry', Princeton Sentry Ginkgo, 1-1/2 - 1-3/4" BR	15	\$95.00	\$1,425.00
17	20	Gleditsia tricanthos 'Skyline', Skyline Honeylocust, 1-1/2 - 1-3/4" BR	20	\$79.00	\$1,580.00
21	2	Maclura pomifera 'white shield', White Shield Osage Orange, 1-1/2 1-3/4" BR	. 2	\$85.00	\$170.00
22	4	Maclura pomifera 'white shield', White Shield Osage Orange, 1-1/2 1-3/4" B&B,cont,bag	4	\$149.00	\$596.00
35	2	Ulmus 'Prospector', Prospector Elm, 1-1/2 – 1-3/4" BR	2	\$79.00	\$158.00
38	4	Ulmus Triumph, Triumph Elm, 1-1/2 - 1-3/4" BR	4	\$79.00	\$316.00

### Payment Terms

Total Trees	Total Trees	_
58	58	\$5,246.00



STATE CONTROLLER'S OFFICE-CMO 101 E. WILSON STREET, 5th FL PO BOX 7932 MADISON, WI 53707-7932 (608) 261-7749

## MUNICIPAL COURT MONTHLY FINANCIAL REPORT

County Name Milwaukee				Code Number		Report for Month/Year  Sept. 2022			
Municipal Name West Allis Municipal Court			Municipal Code Number 292			Telephone Number 414-302-8181		744	
I. MUNICIPAL COURT OFFICIAL	Т	otal Amount Collected	Share to be retained by Municipality			are to be sent to County	Sha	Share to be sent to State	
Forfeitures for Municipal Ordinance Violations     (Except for Municipal Ordinances in     Conformity with Ch 348,Stats.)	\$	40,157.61	\$	40,157.61					
Adjustment (if applicable)	\$	.00	S	.00					
Municipal Court Costs     (Chapter 814, Subchapter II, s. 814.65, Stats.)	\$	12,384.72	s	10,746.58			\$	1,638.14	
Adjustment (if applicable)	S	.00	S	.00			s	.00	
3. Penalty Surcharges (s. 757.05, Stats.)	s	8,987.76					S	8,987.76	
Adjustment (if applicable)	\$	.00					s	.00	
4. County Jail Surcharges (s. 302.46(1)(a), Stats.)	\$	3,326.05			S	3,326.05			
Adjustment (if applicable)	S	.00			s	.00			
5. Driver Improvement Surcharges (s. 346.655, Stats.)	\$	10,741.87			s	5,539.99	s	5,201.88	
Adjustment (if applicable)	\$	.00			s	.00	S	.00	
6. Crime Lab and Drug Enforcement Surcharges (s. 165.755(4), Stats.)	\$	4,309.86					s	4,309.86	
Adjustment (if applicable)	\$	.00					s	.00	
7. Domestic Abuse Surcharges (s. 973.055(2)(b), Stats.)	s	.00					s	.00	
Adjustment (if applicable)	S	.00					s	.00	
8. Truck Weight Restrictions (Municipal Ordinances in Conformity with Ch. 348. Stats., s. 66.12(3)(c))	S	.00	S	.00			S	.00	
Adjustment (if applicable)	\$	.00	\$	.00			s	.00	
). Ignition Interlock Device Surcharge (s. 343.301(5), Stats.)	\$	471.00			s	471.00			
Adjustment (if applicable)	\$	.00			s	.00			
GPS Tracking Surcharge (for violations of ordinances conforming to s. 813.12 or s.813.125, Stats.)	\$	.00					s	.00	
Adjustment (if applicable)	s	.00						.00	
1. Safe Ride Program (s. 85.55, Stats.)	\$	1,167.27					s	1,167.27	
Adjustment (if applicable)	\$	.00					\$	.00	
2. Totals	s	81,546.14	ş	50,904.19	S	9,337.04		his Amount 21,304.91	

Continue onto the next page.

STATE OF WISCONSIN DEPARTMENT OF ADMINISTRATION DIVISION OF EXECUTIVE BUDGET AND FINANCE DOA-2778 (R03/2019)



STATE CONTROLLER'S OFFICE-CMO 101 E. WILSON STREET, 5th FL PO BOX 7932 MADISON, WI 53707-7932 (608) 261-7749

#### MUNICIPAL COURT MONTHLY FINANCIAL REPORT

I hereby certify that this	UNICIPAL COURT OFFICIAL s report reflects all actions requiring forfeiture	es, court costs and surcharges collected during the month designated.
Name: Paul M.	Musply Signature: Paul Mi	2. My / pate: 10-3-22
III. TREASURER'S CERTIF	FICATION above amount due the state has been received	/
Administration with this		Date: 10-4-22
In the event the Departm	nent of Administration has questions about th	is report and payment, who should we contact?
Name:	Telephone #	Email Address
Ann Drosen	414-302-8181	adrosen@westalliswi.gov

#### Payment Date: 09/01/2022

Check#	Vendor	GL Account	Proj No		Description	Amount
30389	A. GALENA, LLC	223-7602-563.43-03	1 10) 140	HAPRENT-9-22	Description	1,192.00
	Summary	220 7002 000.10 00		TIVE TREATED BY		1,192.00
30390	ADSIT, CHRIS	223-7602-563.43-03		HAPRENT-9-22		934.00
	Summary	220-7002-000.40-00		TIAI INLINI-5-22		934.00
30391	AMBROSELLI, DOMINIC	223-7602-563.43-03		HAPRENT-9-22		882.00
	Summary	223-7002-303.43-03		HAPKENT-9-22		882.00
		000 7000 500 40 00		LIADDENT 0.00		
30392	AMU-PLUS, LLC	223-7602-563.43-03		HAPRENT-9-22		463.00
	Summary					463.00
30393	ANDERSON, JEFFREY	223-7602-563.43-03		HAPRENT-9-22		892.00
	Summary					892.00
30394	ANDERSON, JEFFREY	223-7602-563.43-03		HAPRENT-9-22		1,834.00
30394 -	Summary					1,834.00
30395	APPLETON RENTAL HOMES LLC	223-7602-563.43-03		HAPRENT-9-22		408.00
30395 -	Summary					408.00
30396	ASPENWOOD GLEN	226-7605-563.43-08		HAPRENT-9-22		544.00
30396 -	Summary					544.00
30397	ATD RENTALS 80 LLC	223-7602-563.43-03		HAPRENT-9-22		585.00
30397 -	Summary					585.00
30398	ATID PROPERTIES	223-7602-563.43-03		HAPRENT-9-22		489.00
30398 -	Summary					489.00
30399	AUTUMN GLEN LLC	223-7602-563.43-03		HAPRENT-9-22		879.00
30399 -	Summary					879.00
30400	AVILA, JORGE	223-7602-563.43-03		HAPRENT-9-22		815.00
	Summary					815.00
30401	BAJIC, LUISEC/O BIECK MANAGEMENT	226-7605-563.43-08		HAPRENT-9-22		450.00
	Summary	220 7000 000.10 00		TIVE TREATED EX		450.00
30402	BAKER, BRADLEY	223-7602-563.43-03		HAPRENT-9-22		1,200.00
	Summary	220 7002 000.40 00		TIVE INC. IN THE STATE OF THE S		1,200.00
30402	BAM RENTALS, LLC	223-7602-563.43-03		HAPRENT-9-22		514.00
		223-7002-303.43-03		HAPKENT-9-22		514.00
	Summary	000 7000 500 40 00		LIADDENT 0.00		
30404	BARTSCH MANAGEMENT, LLC	223-7602-563.43-03		HAPRENT-9-22		1,475.00
	Summary					1,475.00
30405	BAYER, WERNER	223-7602-563.43-03		HAPRENT-9-22		1,807.00
	Summary					1,807.00
30406	BECHER APARTMENTS, INC	223-7602-563.43-03		HAPRENT-9-22		1,552.00
	Summary					1,552.00
30407	BECHER PROPERTY LLC	223-7602-563.43-03		HAPRENT-9-22		775.00
30407 -	Summary					775.00
30408	BELOIT ROAD SENIOR APARTMENTS LLC	223-7602-563.43-07		HAPRENT-9-22	2	41,537.00
30408 -	Summary					41,537.00
30409	BERRADA PROPERTIES MGT INC	226-7605-563.43-08		HAPRENT-9-22		671.00
30409 -	Summary					671.00
30410	BIECK MANAGEMENT, INC.	223-7602-563.43-03		HAPRENT-9-22		567.00
30410 -	Summary					567.00
30411	BILL HOAG PROPERTIES, LLC	223-7602-563.43-03		HAPRENT-9-22		551.00
30411 -	Summary					551.00
30412	BLAKE-WEISE MGT DBA FRENCH QUARTER	223-7602-563.43-03		HAPRENT-9-22		600.00
001.2	BLAKE-WEISE MGT DBA FRENCH QUARTER	226-7605-563.43-08		HAPRENT-9-22		1,103.00
30412 -	Summary					1,703.00
30413	BRAMBILA, EXSIQUIA RUBIO	226-7605-563.43-08		HAPRENT-9-22		845.00
	Summary					845.00
30414	BRELL INVESTMENTS	226-7605-563.43-08		HAPRENT-9-22		387.00
	Summary	220-7000-000.40-00		170 100111-3-22		387.00
30414	BRUCKNER, DAN	223-7602-563.43-03		HAPRENT-9-22		437.00
	· · · · · · · · · · · · · · · · · · ·	223-1002-303.43-03		TIMENT-9-22		
30415 -	Summary					437.00

		осрасные		
Check#		GL Account	Proj No	Description Amount
30416	BUCKHORN STATION HARMONY HSG, LLC	226-7605-563.43-08	HAPRENT-9-22	292.00
	Summary			292.00
30417	BURNHAM HILL APTS	226-7605-563.43-08	HAPRENT-9-22	3,295.00
	Summary			3,295.00
30418	BUSKA, CHARLOTTE	226-7605-563.43-08	HAPRENT-9-22	539.00
	Summary			539.00
30419	BUTTITTA, NICK	223-7602-563.43-03	HAPRENT-9-22	568.00
30419 - 8	Summary			568.00
30420	CARNEGIE PLACE	223-7602-563.43-03	HAPRENT-9-22	1,411.00
	CARNEGIE PLACE	226-7605-563.43-08	HAPRENT-9-22	1,405.00
	Summary			2,816.00
30421	CARRAN, CARL	223-7602-563.43-03	HAPRENT-9-22	1,543.00
	CARRAN, CARL	226-7605-563.43-08	HAPRENT-9-22	825.00
	Summary			2,368.00
30422	CITY OF WEST ALLIS-FSS DEPOSITS	223-7602-563.43-09	FSSRENT-9-22	121.00
	Summary			121.00
30423	CITYWIDE RENTALS &PROPERTY MGMT LLC	223-7602-563.43-03	HAPRENT-9-22	2,450.00
	Summary			2,450.00
30424	CLARKE SQUARE TERRACE HOUSING LLC	226-7605-563.43-08	HAPRENT-9-22	506.00
30424 - \$	Summary			506.00
30425	COBALT SUPREME - CP, LLC	223-7602-563.43-03	HAPRENT-9-22	184.00
30425 - \$	Summary			184.00
30426	COBALT SUPREME-CP, LLC	223-7602-563.43-03	HAPRENT-9-22	524.00
30426 - 5	Summary			524.00
30427	COLON, JORGE	223-7602-563.43-03	HAPRENT-9-22	492.00
30427 - 8	Summary			492.00
30428	CORNERSTONE MANAGEMENT ASSOC	226-7605-563.43-08	HAPRENT-9-22	1,490.00
30428 - 8	Summary			1,490.00
30429	COTTRELL, JEFF	223-7602-563.43-03	HAPRENT-9-22	568.00
30429 - 5	Summary			568.00
30430	CREAM CITY CAPITAL LLC	226-7605-563.43-08	HAPRENT-9-22	700.00
30430 - 8	Summary			700.00
30431	DAYFORTH APARTMENTS LLP	226-7605-563.43-08	HAPRENT-9-22	725.00
30431 - 8	Summary			725.00
30432	EBERLE, JOSEPH	223-7602-563.43-03	HAPRENT-9-22	834.00
30432 - \$	Summary			834.00
30433	EDWARDS REAL ESTATE LLC	226-7605-563.43-08	HAPRENT-9-22	189.00
30433 - 5	Summary			189.00
30434	ELITE PROPERTIES INC	223-7602-563.43-03	HAPRENT-9-22	441.00
	ELITE PROPERTIES INC	226-7605-563.43-08	HAPRENT-9-22	402.00
30434 - \$	Summary			843.00
30435	ENHANCED PROPERTIES LLC	223-7602-563.43-03	HAPRENT-9-22	636.00
30435 - 8	Summary			636.00
30436	ENIGMA PROPERTIES - 8420	226-7605-563.43-08	HAPRENT-9-22	750.00
	Summary			750.00
30437	FABISZAK, MEL	223-7602-563.43-03	HAPRENT-9-22	630.00
	Summary			630.00
30438	FILIATRAULT, MARK	223-7602-563.43-03	HAPRENT-9-22	525.00
	Summary			525.00
30439	FLESSAS, JOHN	223-7602-563.43-03	HAPRENT-9-22	650.00
	Summary	220 7 002-000.40-00	1031 IVEN1-9-22	650.00
30439 - 3	FRONT GATE PROPERTIES, LLC	223-7602-563.43-03	HAPRENT-9-22	847.00
	, , , , , , , , , , , , , , , , , , ,	223-1002-303.43-03	HAFRENT-9-22	
	Summary	222 7602 502 42 02	HADDENT C.CC	847.00
30441	GALOVIC, STEFAN	223-7602-563.43-03	HAPRENT-9-22	552.00
	Summary	000 7000 500 10 5	IIIA BRENT O SE	552.00
30442	GRAD, FRANK	223-7602-563.43-03	HAPRENT-9-22	1,135.00
30442 - 8	Summary			1,135.00

Check#	Vendor	GL Account	Proj No	Description Amount
30443	GRANDLICH, DANIEL	223-7602-563.43-03	HAPRENT-9-22	381.00
30443 -	Summary			381.00
30444	GREENFIELD GARDEN, LLC	223-7602-563.43-03	HAPRENT-9-22	1,250.00
30444 - 3	Summary			1,250.00
30445	GREENFIELD SENIOR APARTMENTS, LLC	226-7605-563.43-08	HAPRENT-9-22	992.00
30445 - 3	Summary			992.00
30446	HAYMARKET LOFTS LP	226-7605-563.43-08	HAPRENT-9-22	1,009.00
30446 -	Summary			1,009.00
30447	HEARTLAND-WEST ALLIS COURTYARD LLC	223-7602-563.43-03	HAPRENT-9-22	4,068.00
30447 - 3	Summary			4,068.00
30448	HENDRICKSON, BARBARA	226-7605-563.43-08	HAPRENT-9-22	1,712.00
	Summary			1,712.00
30449	HERITAGE WEST ALLIS	223-7602-563.43-03	HAPRENT-9-22	4,853.00
	Summary	220 : 002 000: 10 00	13 11 112111 0 22	4,853.00
30450	HERTEL, MR STACY	223-7602-563.43-03	HAPRENT-9-22	259.00
	Summary	220-1002-300.40-03	TIAI INLINT-3-22	259.00
30451	HISTORIC LOFTS ON KILBOURN	226-7605-563.43-08	HAPRENT-9-22	372.00
	Summary	220-7003-303.43-00	HAFILLINI-9-22	372.00
		202 7002 502 42 02	HADDENT 0.00	
30452	HOCHSCHILD, LAWRENCE HOCHSCHILD, LAWRENCE	223-7602-563.43-03 226-7605-563.43-08	HAPRENT-9-22 HAPRENT-9-22	1,077.00 523.00
20452	•	220-7003-303.43-06	HAFKENT-9-22	
	Summary	202 7002 502 42 02	HADDENT 0.00	1,600.00
30453	HOFMAN, EDWARD	223-7602-563.43-03	HAPRENT-9-22	750.00
	Summary			750.00
30454	HOOKER, SUSAN	223-7602-563.43-03	HAPRENT-9-22	1,458.00
	Summary	_		1,458.00
30455	HOSPEL, BRIAN	226-7605-563.43-08	HAPRENT-9-22	246.00
30455 - 3	Summary			246.00
30456	HOUSE, ASHLEY	223-7602-563.43-03	HAPRENT-9-22	362.00
30456 - 3	Summary			362.00
30457	IMMEKUS, MICHAEL	223-7602-563.43-03	HAPRENT-9-22	775.00
30457 - 3	Summary			775.00
30458	IRIZARRY, JOSEPH	223-7602-563.43-03	HAPRENT-9-22	404.00
30458 - 3	Summary			404.00
30459	JJKRAHN INVESTMENTS, LLC	223-7602-563.43-03	HAPRENT-9-22	986.00
30459 -	Summary			986.00
30460	JOHN ELLIOTT REALTY	223-7602-563.43-03	HAPRENT-9-22	549.00
30460 -	Summary			549.00
30461	JTS PROPERTIES, LLC	223-7602-563.43-03	HAPRENT-9-22	335.00
30461 - 3	Summary			335.00
30462	K.B. CO INVESTMENTS	226-7605-563.43-08	HAPRENT-9-22	1,222.00
30462 - 3	Summary			1,222.00
30463	KEOUGH, MATTHEW	223-7602-563.43-03	HAPRENT-9-22	177.00
	Summary	220 7002 000.10 00	THU THE TO EE	177.00
30464	KEY WAY RENTALS, LLC	223-7602-563.43-03	HAPRENT-9-22	1,707.00
	Summary	220 7002 000.40 00	TIVUT TELLT 5 ZZ	1,707.00
		226 7605 562 42 00	HADDENT 0.22	
30465	KIEFER RATH, JANE	226-7605-563.43-08	HAPRENT-9-22	516.00
	Summary	000 7000 500 40 00	HADDENT C CC	516.00
30466	KLEIN, CAROL J	223-7602-563.43-03	HAPRENT-9-22	656.00
	Summary		==	656.00
30467	KLOSE JR, JOHN P.	223-7602-563.43-03	HAPRENT-9-22	1,000.00
	Summary			1,000.00
30468	KNITTING FACTORY HARMONY HOUSING LL	226-7605-563.43-08	HAPRENT-9-22	1,665.00
30468 - 3	Summary			1,665.00
30469	KORONKA, HELEN	223-7602-563.43-03	HAPRENT-9-22	504.00
30469 - 3	Summary			504.00
30470	KRUEGER, RONALD	223-7602-563.43-03	HAPRENT-9-22	379.00

Check#	Vendor	GL Account	Proj No	Description	Amount
	Summary		, , , ,		379.00
30471	KTI, LLC	223-7602-563.43-03		HAPRENT-9-22	725.00
	Summary			1	725.00
30472	LADEWIG, GAVIN	223-7602-563.43-03		HAPRENT-9-22	595.00
30472 -	Summary				595.00
30473	LAKE, CHRIS	223-7602-563.43-03		HAPRENT-9-22	636.00
30473 -	Summary				636.00
30474	LEJA, LARRY	223-7602-563.43-03		HAPRENT-9-22	377.00
30474 -	Summary				377.00
30475	LINCOLN CREST APARTMENTS	223-7602-563.43-03		HAPRENT-9-22	11,248.00
	LINCOLN CREST APARTMENTS	226-7605-563.43-08		HAPRENT-9-22	689.00
	Summary				11,937.00
30476	LOGIC PROPERTIES, LLC	223-7602-563.43-03		HAPRENT-9-22	567.00
	Summary				567.00
30477	LUTZ LAND MANAGEMENT	223-7602-563.43-03		HAPRENT-9-22	630.00
	Summary	000 7000 500 40 00		LIABBENIT O OO	630.00
30478	MAHNKE, JACK	223-7602-563.43-03		HAPRENT-9-22	1,103.00
30478 -	Summary MAIER, NATE	222 7602 562 42 02		HAPRENT-9-22	1,103.00 590.00
	Summary	223-7602-563.43-03		HAPRENT-9-22	590.00
30480	METRO RENTAL MGMT	226-7605-563.43-08		HAPRENT-9-22	365.00
	Summary	220-7000-303.43-00		HAFILINI-9-22	365.00
30481	METROPOLITAN ASSOCIATES	223-7602-563.43-03		HAPRENT-9-22	27,259.00
30401	METROPOLITAN ASSOCIATES	226-7605-563.43-08		HAPRENT-9-22	2,640.00
30481 -	Summary				29,899.00
30482	MIAO, XIANGDONG	223-7602-563.43-03		HAPRENT-9-22	1,053.00
30482 -	Summary				1,053.00
30483	MILWAUKEE INVESTMENTS II, LLC	223-7602-563.43-03		HAPRENT-9-22	1,983.00
30483 -	Summary				1,983.00
30484	MORRISON, TOM	223-7602-563.43-03		HAPRENT-9-22	1,413.00
	MORRISON, TOM	226-7605-563.43-08		HAPRENT-9-22	850.00
	Summary				2,263.00
30485	MY PLACE RENTALS, LLC	223-7602-563.43-03		HAPRENT-9-22	540.00
	Summary				540.00
30486	NASH, BRYAN	223-7602-563.43-03		HAPRENT-9-22	399.00
	Summary				399.00
30487	NATIONAL AVE LOFTS LLC	226-7605-563.43-08		HAPRENT-9-22	424.00
	Summary	000 7005 500 40 00		LIADDENIT O OO	424.00
30488	NAWROCKI, GREGORY	226-7605-563.43-08		HAPRENT-9-22	802.00 802.00
30488 -	Summary NORTHERN MANAGEMENT LLC	222 7602 562 42 02		HADDENT 0.22	
	NORTHERN MANAGEMENT, LLC Summary	223-7602-563.43-03		HAPRENT-9-22	621.00 621.00
30490	NYMAN, MICHAEL	223-7602-563.43-03		HAPRENT-9-22	309.00
	Summary	223-7002-303.43-03		HAFILINI-9-22	309.00
30491	O'CONNELL. KAYE	223-7602-563.43-03		HAPRENT-9-22	632.00
	Summary	220 7002 000.40 00		TIVE RELATE S ZZ	632.00
30492	OCTANE CAPITAL PARTNERS, LLC	226-7605-563.43-08		HAPRENT-9-22	514.00
	Summary	220 1000 000.10 00		, , , , , , , , , , , , , , , , , , ,	514.00
30493	OLSZEWSKI, PATRICE	223-7602-563.43-03		HAPRENT-9-22	631.00
	Summary				631.00
30494	ORTH, JOSEPH OR LONI	223-7602-563.43-03		HAPRENT-9-22	550.00
30494 -	Summary				550.00
30495	OTT, DONALD	223-7602-563.43-03		HAPRENT-9-22	605.00
30495 -	Summary				605.00
30496	PATTEE, RYAN	223-7602-563.43-03		HAPRENT-9-22	874.00
30496 -	Summary				874.00
30497	PECSI, PAUL	223-7602-563.43-03		HAPRENT-9-22	983.00

Check#	Vendor	GL Account	Proj No Description	Amount
30497	PECSI, PAUL	226-7605-563.43-08	HAPRENT-9-22	1,218.00
30497 -	Summary			2,201.00
30498	PERFORMANCE ASSET MANAGEMENT	226-7605-563.43-08	HAPRENT-9-22	1,270.00
30498 -	Summary			1,270.00
30499	PETERS, ROBERT & NANCY	226-7605-563.43-08	HAPRENT-9-22	599.00
30499 -	Summary			599.00
30500	PICKART, ,KAY	223-7602-563.43-03	HAPRENT-9-22	728.00
	Summary			728.00
30501	PLENNES, TIMOTHY	223-7602-563.43-03	HAPRENT-9-22	825.00
30501 -	Summary			825.00
30502	PORCH LIGHT PROPERTY MGMT	223-7602-563.43-03	HAPRENT-9-22	2,249.00
	PORCH LIGHT PROPERTY MGMT	226-7605-563.43-08	HAPRENT-9-22	496.00
30502 -	Summary			2,745.00
30503	REIS PROPERTY MANAGEMENT	223-7602-563.43-03	HAPRENT-9-22	694.00
30503 -	Summary			694.00
30504	RENT ME WISCONSIN	223-7602-563.43-03	HAPRENT-9-22	1,091.00
30504 -	Summary			1,091.00
30505	REVIVING HOMES, LLC	223-7602-563.43-03	HAPRENT-9-22	786.00
	Summary			786.00
30506	RICH FIELD PROPERTY	223-7602-563.43-03	HAPRENT-9-22	794.00
	Summary			794.00
30507	RITTENHOUSE, KARYN	223-7602-563.43-03	HAPRENT-9-22	460.00
30507 -	Summary			460.00
30508	ROBINSON, EDWARD (TED)	223-7602-563.43-03	HAPRENT-9-22	454.00
30508 -	Summary			454.00
30509	ROBINSON, TRAMAINE	223-7602-563.43-03	HAPRENT-9-22	687.00
30509 -	Summary			687.00
30510	RODIEZ, TIM	226-7605-563.43-08	HAPRENT-9-22	1,127.00
30510 -	Summary			1,127.00
30511	ROEGLIN, MARY	226-7605-563.43-08	HAPRENT-9-22	600.00
30511 -	Summary			600.00
30512	ROGICH, EARL & SHARON	223-7602-563.43-03	HAPRENT-9-22	489.00
30512 -	Summary			489.00
30513	ROGOWSKI, DAVID	223-7602-563.43-03	HAPRENT-9-22	650.00
	Summary			650.00
30514	ROTAB LLC	223-7602-563.43-03	HAPRENT-9-22	602.00
	Summary	220 1 002 000110 00		602.00
30515	ROZMAN, GLORIA	223-7602-563.43-03	HAPRENT-9-22	951.00
00010	ROZMAN, GLORIA	226-7605-563.43-08	HAPRENT-9-22	575.00
30515 -	Summary			1,526.00
30516	RUIZ, HECTOR	223-7602-563.43-03	HAPRENT-9-22	891.00
	Summary			891.00
30517	RUPENA. MATTHEW	226-7605-563.43-08	HAPRENT-9-22	2,985.00
	Summary			2,985.00
30518	S. 13TH STREET LLC	226-7605-563.43-08	HAPRENT-9-22	281.00
	Summary	220 1000 000:10 00	THE REST OF LE	281.00
30519	SCHELL, EVAN	226-7605-563.43-08	HAPRENT-9-22	591.00
	Summary	220 7 000 000.40 00	THU INCINITION ZZ	591.00
30520	SCHMALL, PETER	223-7602-563.43-03	HAPRENT-9-22	548.00
	Summary	220-1002-000.40-00	11/11/11/11/07/2/2	548.00
30521	SCHMID, THERESA SCHLUETER	223-7602-563.43-03	HAPRENT-9-22	574.00
	,	223-1002-303.43-03	TAFRENI-9-22	
	SCHUELE, RONALD	222 7602 562 42 02	HADDENT 0.22	574.00
30522	,	223-7602-563.43-03	HAPRENT-9-22	1,049.00
	Summary	000 7000 500 40 00	HADDENT 0.00	1,049.00
30523	SCRIMA, KELLY	223-7602-563.43-03	HAPRENT-9-22	1,024.00
	Summary	000 7000 700 10 10	LIADDENT O.C.	1,024.00
30524	SMART ASSET REALTY	223-7602-563.43-03	HAPRENT-9-22	1,688.00

Check#	Vendor	GL Account	Droi Mo		Description	Amount
30524	SMART ASSET REALTY	226-7605-563.43-08	Proj No	HAPRENT-9-22	Description	Amount 550.00
	Summary	220-7003-303.43-06		HAPKENT-9-22		2,238.00
		222 7602 562 42 02		HADDENT 0.22		
30525	SORMRUDE, JULIAN	223-7602-563.43-03		HAPRENT-9-22		339.00
	Summary					339.00
30526	SOUTHEAST WISCONSIN PROP MGMT	223-7602-563.43-03		HAPRENT-9-22		1,870.00
	SOUTHEAST WISCONSIN PROP MGMT	226-7605-563.43-08		HAPRENT-9-22		631.00
	Summary					2,501.00
30527	STAMOS, JANA	223-7602-563.43-03		HAPRENT-9-22		704.00
30527 -	Summary					704.00
30528	STEFANIAK, PETER	223-7602-563.43-03		HAPRENT-9-22		262.00
30528 -	Summary					262.00
30529	STEFANOVICH, SUSAN	223-7602-563.43-03		HAPRENT-9-22		605.00
30529 -	Summary					605.00
30530	STRYEWA, LLC	223-7602-563.43-03		HAPRENT-9-22		397.00
30530 -	Summary					397.00
30531	SUV PROPERTIES LLC	223-7602-563.43-03		HAPRENT-9-22		725.00
	Summary	220 1002 000.40 00		TIVUT INCLIVIT O ZZ		725.00
		202 7002 502 42 02		LIADDENIT 0.00		
30532	S2 REAL ESTATE GROUP 2 LLC	223-7602-563.43-03		HAPRENT-9-22		478.00
	Summary					478.00
30533	TADDEY, RONALD & MARCIA	223-7602-563.43-03		HAPRENT-9-22		475.00
30533 -	Summary					475.00
30534	TEWLESS SEED	226-7605-563.43-08		HAPRENT-9-22		792.00
30534 -	Summary					792.00
30535	THE BERKSHIRE-WEST ALLIS	223-7602-563.43-03		HAPRENT-9-22		9,652.00
	THE BERKSHIRE-WEST ALLIS	226-7605-563.43-08		HAPRENT-9-22		5,605.00
30535 -	Summary					15,257.00
30536	TJH ENTERPRISES, LLC	223-7602-563.43-03		HAPRENT-9-22		484.00
30536 -	Summary			<u>'</u>		484.00
30537	TOOHEY, JOHN JR	223-7602-563.43-03		HAPRENT-9-22		931.00
	Summary	220 1002 000.10 00				931.00
30538	TWG CLYDE LLC	226-7605-563.43-08		HAPRENT-9-22		571.00
		220-7003-303.43-06		HAFRENT-9-22		
	Summary	000 7000 500 40 00		LIABBENIT O CO		571.00
30539	URBAN, JEFFERY	223-7602-563.43-03		HAPRENT-9-22		570.00
	Summary					570.00
	VAN DORF, DAVID	223-7602-563.43-03		HAPRENT-9-22		291.00
30540 -	Summary					291.00
30541	VETERANS PARK LLCLANDMARKOF WESTALL	223-7602-563.43-03		HAPRENT-9-22		2,604.00
	VETERANS PARK LLCLANDMARKOF WESTALL	226-7605-563.43-08		HAPRENT-9-22		1,259.00
30541 -	Summary					3,863.00
30542	VIEYRA, MICHAEL	223-7602-563.43-03		HAPRENT-9-22		539.00
30542 -	Summary					539.00
30543	VP INVESTORS LLC	223-7602-563.43-03		HAPRENT-9-22		630.00
30543 -	Summary					630.00
30544	WE ENERGIES	223-7602-563.43-04		URRENT-9-22		1,224.00
30344	WE ENERGIES	226-7605-563.43-04		URRENT-9-22		859.00
20544	Summary	220 7 000 000.40 04		OTTICE TO 22		2,083.00
	WEINGART, NANCY	222 7602 662 42 02		HAPRENT-9-22		821.00
30545	•	223-7602-563.43-03		HAPREN 1-9-22		
	Summary					821.00
30546	WELLSTON APARTMENTS	226-7605-563.43-08		HAPRENT-9-22		780.00
30546 -	Summary					780.00
30547	WENKER, GARY	223-7602-563.43-03		HAPRENT-9-22		311.00
30547 -	Summary					311.00
30548	WESLEY SCOTT HARMONY HOUSING,	226-7605-563.43-08		HAPRENT-9-22		2,501.00
30 <u>548 -</u>	Summary					2,501.00
30549	WIESNER, BENJAMIN	223-7602-563.43-03		HAPRENT-9-22		705.00
	Summary					705.00
30550	WIESNER, JOHN	223-7602-563.43-03		HAPRENT-9-22		480.00
30330	VVILOINLIX, JOHN	220-1002-000.40-00		HAFINENT-9-22		400.00

Check#	Vendor	GL Account	Proj No		Description	Amount
30550 -	Summary					480.00
30551	WILLIAM A PASSAVANT LLC	226-7605-563.43-08		HAPRENT-9-22		511.00
30551 -	Summary					511.00
30552	WILLIAMSTOWN BAY-CUDAHY LLC	226-7605-563.43-08		HAPRENT-9-22		523.00
30552 -	Summary					523.00
30553	WINDWARD RENTALS LLC	223-7602-563.43-03		HAPRENT-9-22		426.00
30553 -	Summary					426.00
30554	WOOD PROPERTY MANAGEMENT, LLC	223-7602-563.43-03		HAPRENT-9-22		621.00
30554 -	Summary					621.00
30555	WRIGHT, MEGAN	223-7602-563.43-03		HAPRENT-9-22		542.00
30555 -	Summary					542.00
30556	ZAGRODNIK, ROBERT AND DOROTHY	223-7602-563.43-03		HAPRENT-9-22		642.00
30556 -	Summary					642.00
30557	ZASTROW, DANIEL	223-7602-563.43-03		HAPRENT-9-22		593.00
30557 -	Summary					593.00
30558	ZAWAHIR, BILLIE JO	223-7602-563.43-03		HAPRENT-9-22		122.00
30558 -	Summary					122.00
30559	ZOCCOLI, MARCO	223-7602-563.43-03		HAPRENT-9-22		7,642.00
	ZOCCOLI, MARCO	226-7605-563.43-08		HAPRENT-9-22		5,802.00
30559 -	Summary					13,444.00
30560	ZORIC, LUKA	223-7602-563.43-03		HAPRENT-9-22		510.00
30560 -	Summary					510.00
30561	1422, LLC	223-7602-563.43-03		HAPRENT-9-22		61.00
30561 -	Summary					61.00
30562	15 LLC	223-7602-563.43-03		HAPRENT-9-22		460.00
	15 LLC	226-7605-563.43-08		HAPRENT-9-22		799.00
30562 -	Summary					1,259.00
30563	2401 S. 92ND ST. LLC	223-7602-563.43-03		HAPRENT-9-22		615.00
30563 -	Summary					615.00
30564	2453 N. 17TH ST., LLC	223-7602-563.43-03		HAPRENT-9-22		2,184.00
30564 -	Summary					2,184.00
30565	3317-19 WOLLMER LLC	223-7602-563.43-03		HAPRENT-9-22		542.00
30565 -	Summary					542.00
09/01/20	22 - Summary					268,627.00

#### Payment Date: 09/07/2022

Check#	Vendor	GL Account	Proj No	Description	Amount
30566	FUEL SYSTEMS INC	100-0000-141.01-00		PO NUM 144797	231.04
	FUEL SYSTEMS INC	100-0000-141.01-00		PO# 144797	38.20
30566 -	Summary				269.24
30567	GRAINGER	100-0000-141.01-00		PO NUM 144798	197.60
30567 -	Summary				197.60
30568	HUMPHREY SERVICE PARTS INC	100-0000-141.01-00		PO NUM 144800	339.70
30568 -	Summary				339.70
30569	COREY OIL LTD	100-4501-533.44-08		(5) 55 gallon drums/DEF	815.50
30569 -	Summary				815.50
30570	DC ELLINGTON COMPANY	100-2201-522.54-02		OCCUPANCY LOAD SIGN	20.00
30570 -	Summary				20.00
30571	DEVINE, DAN	100-0201-513.56-01		Summer Chief Exec Worksho	200.00
30571 -	Summary				200.00
30572	FELDHUSEN, PETER	100-3004-541.56-01		Mileage 2022	161.05
30572 -	Summary				161.05
30573	GRAY, JAMIE	100-3003-541.56-01		Mileage	57.89
30573 -	Summary				57.89
30574	HENG, GARRETT	255-8101-521.56-03	I21538	Heng travel	298.75
30574 -	Summary				298.75
30575	HILL, BRIAN	100-4218-531.56-02		2022 roadeo hotel	119.00

Charlett	Vanda	Ol Assessment	Due: No	Description	A
Check#	Vendor Summary	GL Account	Proj No	Description	Amount 119.00
30576	KRUEGER, JEFFREY	100-5212-517.30-04		DPW Safety Shoe Reimb.	150.00
	Summary	100-3212-317.30-04		Dr W Salety Silve Neillib.	150.00
30577	MANIACI, NOCOLO	100-3002-541.56-01		MILEAGE AUGUST	51.88
	Summary	100-3002-341.30-01		WILLAGE ACCOUNT	51.88
30578	NORTHERN LAKE SERVICE INC	501-2603-537.59-02		HALOACETIC ACIDS & TTHM	619.52
	Summary	001 2000 001.00 02		TIMEOMOETIO MOIDO & TITIM	619.52
30579	PACKERLAND RENT A MAT INC	255-8101-521.30-04	122534	Mat rental	69.92
	Summary	200 0101 021.00 04	122004	Wat Tortal	69.92
30580	RAMBOLL ENVIRON US CORPORATION	315-6606-563.30-02	T15010	TIF 15 - EPA	945.00
	Summary	313-0000-303.30-02	113010	III 13-LFA	945.00
30581	ROACH, REGINALD	100-5212-517.30-04		DPW Safety Shoe Reimb.	150.00
	Summary	100-3212-317.30-04		Dr W Salety Silve Neillib.	150.00
30582	SAFE & SOUND, INC.	240 7045 542 24 02	L10101	JUNE 2021 UNPAID INVOICE	
	· ·	240-7915-542.31-02	півіоі	JONE 2021 ONPAID INVOICE	2,000.00
	Summary	400 4040 504 50 00		CF a and hat min	2,000.00
30583	SHERWIN INDUSTRIES INC SHERWIN INDUSTRIES INC	100-4218-531.53-02 100-4218-531.53-02		S5 sand hot mix tack in pails	418.50 141.00
	SHERWIN INDUSTRIES INC	100-4218-531.53-02		S5 Sand Hot Mix	360.45
	SHERWIN INDUSTRIES INC	100-4218-531.53-02		S5 & tack in pails	1,053.85
	SHERWIN INDUSTRIES INC	501-2707-537.53-08		S1 binder asphalt hot mix	817.32
	SHERWIN INDUSTRIES INC	540-1801-538.53-02		S5	225.45
30583 -	Summary				3,016.57
30584	WE ENERGIES	100-2110-521.41-04		addl electric bill	7,925.09
	WE ENERGIES	100-2110-521.41-04		August elec trng house	17.29
	WE ENERGIES	100-2110-521.41-05		Aug Gas	3,030.64
	WE ENERGIES	100-2201-522.41-04		ST 63/ELECTRIC BILL	1,433.02
	WE ENERGIES WE ENERGIES	100-4101-533.41-04 100-4101-533.41-04		1631 S 96 St 9651 W Lapham	39.93 37.78
	WE ENERGIES WE ENERGIES	501-2601-537.41-04		5636 W National Elec	34.18
	WE ENERGIES	501-2601-537.41-04		801 S 77 St	28.24
	WE ENERGIES	501-2601-537.41-04		1725 S 96 St	27.22
	WE ENERGIES	501-2601-537.41-05		1725 S 96 Gas	24.65
	WE ENERGIES	501-2601-537.41-05		1981 S 84 St	9.57
30584 -	Summary				12,607.61
185679	AIRGAS USA LLC	100-0000-141.01-00		PO NUM 144784	625.01
	AIRGAS USA LLC	100-0000-141.01-00		PO# 144784	34.93
185679 -	- Summary				659.94
185680	AUTO PAINT & SUPPLY CO	100-0000-141.01-00		PO NUM 145008	272.22
185680 -	- Summary				272.22
185681	BOWER'S PRODUCE	100-5007-552.38-01		AUGUST SNAP TOKENS	263.00
	BOWER'S PRODUCE	100-5007-552.38-02		AUGUST MMM COUPONS	250.00
185681 -	- Summary				513.00
185682	CE FARMS	100-5007-552.38-01		AUGUST SNAP TOKENS	14.00
	CE FARMS	100-5007-552.38-02		AUGUST MMM COUPONS	17.00
185682 -	- Summary				31.00
185683	CENTGRAF FARMS	100-5007-552.38-01		AUGUST SNAP TOKENS	401.00
	CENTGRAF FARMS	100-5007-552.38-02		AUGUST MMM COUPONS	155.00
185683 -	- Summary				556.00
185684	CHANG, FONG AND UE X	100-5007-552.38-01		AUGUST SNAP TOKENS	60.00
185684 -	- Summary				60.00
185685	CERTIFIED LABORATORIES	100-0000-141.01-00		PO NUM 145009	229.95
185685 -	- Summary				229.95
185686	CINDY'S GREENHOUSE AND FRESH	100-5007-552.38-01		AUGUST SNAP TOKENS	1,652.00
	CINDY'S GREENHOUSE AND FRESH	100-5007-552.38-02		AUGUST MMM COUPONS	423.00
185686 -	- Summary				2,075.00
185687	CORE AND MAIN	501-0000-141.01-00		PO NUM 144789	915.21
185687 -	- Summary				915.21
185688	EICKSTEDT PRODUCE LLC	100-5007-552.38-01		AUGUST SNAP TOKENS	275.00
	EICKSTEDT PRODUCE LLC	100-5007-552.38-02		AUGUST MMM COUPONS	46.00

Check#	Vendor	GL Account	Proj No	Description	Amount
185 <u>688 -</u>	Summary				321.00
185689	ERTL, JOSEPH	100-5007-552.38-01		AUGUST SNAP TOKENS	160.00
	ERTL, JOSEPH	100-5007-552.38-02		AUGUST MMM COUPONS	45.00
185689 -	Summary				205,00
	FABICK	100-0000-141.01-00		PO NUM 145014	514.83
100000	FABICK	501-2901-537.44-03		Return Credit	(2.52)
185690 -	Summary			, , , , , , , , , , , , , , , , , , , ,	512.31
	FASTENAL COMPANY	100-0000-141.01-00		PO NUM 144795	1,090.10
	Summary	100-0000-141.01-00		FO NOW 144793	1,090.10
	·	400 5007 550 20 04		ALICHET CNAD TOKENS	
	FER-LI MEATS & SAUSAGE LLC	100-5007-552.38-01		AUGUST SNAP TOKENS	653.00
	Summary				653.00
	FERGUSON WATERWORKS #1476	501-0000-141.01-00		PO NUM 144796	5,606.24
185693 -	Summary				5,606.24
185694	GOODYEAR COMMERCIAL TIRE & SERVICE	100-0000-141.01-00		PO NUM 144817	370.00
185694 -	Summary				370.00
185695	HOEKSTRA'S MARKET & GREENHOUSE	100-5007-552.38-01		AUGUST SNAP TOKENS	369.00
	HOEKSTRA'S MARKET & GREENHOUSE	100-5007-552.38-02		AUGUST MMM COUPONS	171.00
185695 -	Summary				540.00
185696	HONEY GROVE APIARIES	100-5007-552.38-01		AUGUST SNAP TOKENS	206.00
1856 <u>96</u> -	Summary				206.00
185697	JERRY'S PRODUCE LLC	100-5007-552.38-01		AUGUST SNAP TOKENS	119.00
	Summary			1.10.000.000	119.00
185698	JOHNSON'S VEGETABLES	100-5007-552.38-01		AUGUST SNAP TOKENS	221.00
103030	JOHNSON'S VEGETABLES	100-5007-552.38-02		AUGUST MMM COUPONS	121.00
185698 -	Summary	.00 000. 002.00 02		7,100007,1111111110000,0110	342.00
185699	JX PETERBILT -WAUKESHA	100-0000-141.01-00		PO NUM 144801	223.98
	, ·	100-0000-141.01-00		FO NOW 144801	
	Summary	100 0000 111 01 00		DO 111114 444000	223.98
	KAESTNER AUTO ELECTRIC CO	100-0000-141.01-00		PO NUM 144802	407.26
	Summary				407.26
185701	KROKOWSKI'S FARM LLC	100-5007-552.38-01		AUGUST SNAP TOKENS	93.00
	KROKOWSKI'S FARM LLC	100-5007-552.38-02		AUGUST MMM COUPONS	62.00
185701 -	Summary				155.00
185702	MCNEILUS TRUCK & MFG CO	100-0000-141.01-00		PO NUM 145013	1,554.65
185702 -	Summary				1,554.65
185703	NAPA AUTO PARTS- WEST ALLIS	100-0000-141.01-00		PO NUM 144816	734.13
	NAPA AUTO PARTS- WEST ALLIS	100-4101-533.44-08		PO# 144816	44.13
	NAPA AUTO PARTS- WEST ALLIS	100-4218-531.44-08		AUTO BODIES PARTS	0.00
185703 -	Summary				778.26
185704	NATIONAL SPRING INC	100-0000-141.01-00		PO NUM 145015	21.58
185704 -	Summary				21.58
185705	NORTH SHORE BOULANGEIE	100-5007-552.38-01		AUGUST SNAP TOKENS	80.00
185705 -	Summary				80.00
185706	POLZIN FARMS	100-5007-552.38-01		AUGUST SNAP TOKENS	164.00
	POLZIN FARMS	100-5007-552.38-02		AUGUST MMM COUPONS	17.00
185706 -	Summary				181.00
	R. S. PAINT & TOOLS LLC	100-0000-141.01-00		PO NUM 144807	104.88
	Summary	100-0000-141.01-00		1 O NOW 144007	104.88
	<u> </u>	400 5007 550 00 04		ALIQUOT ON A DITOL/ENIO	
185708	RIVER VALLEY RANGULATE	100-5007-552.38-01		AUGUST MANA COUPONS	164.00
105700-	RIVER VALLEY RANCH LTD	100-5007-552.38-02		AUGUST MMM COUPONS	109.00
	Summary	100 = 5 = = = =			273.00
185709	SCHOLBE FARMS	100-5007-552.38-01		AUGUST SNAP TOKENS	13.00
	SCHOLBE FARMS	100-5007-552.38-02		AUGUST MMM COUPONS	20.00
185709 -	Summary				33.00
185710	SILVER MOON SPRINGS LLC III	100-5007-552.38-01		AUGUST SNAP TOKENS	567.00
185710 -	Summary				567.00
185711	T & A INDUSTRIAL LTD	100-0000-141.01-00		PO NUM 144813	85.61
					05.04
185 <u>711 -</u>	Summary				85.61

Check#	Vendor	GL Account	Proj No	Description	Amount
185712 -	Summary				639.47
	VANG, SENG	100-5007-552.38-01		AUGUST SNAP TOKENS	85.00
	Summary				85.00
185714	WESTON AND WESTON	100-5007-552.38-01		AUGUST SNAP TOKENS	96.00
100711	WESTON AND WESTON	100-5007-552.38-02		AUGUST MMM COUPONS	23.00
185714 -	Summary				119.00
	WITTE'S VEGETABLE MARKET LLC	100-5007-552.38-01		AUGUST SNAP TOKENS	21.00
	WITTE'S VEGETABLE MARKET LLC	100-5007-552.38-02		AUGUST MMM COUPONS	5.00
185715 -	Summary	, , , , , , , , , , , , , , , , , , , ,		, , , , , , , , , , , , , , , , , , , ,	26.00
	XIONG'S PRODUCE	100-5007-552.38-01		AUGUST SNAP TOKENS	27.00
1007 10	XIONG'S PRODUCE	100-5007-552.38-02		AUGUST MMM COUPONS	14.00
185716 -	Summary				41.00
	YANG, CHUE GE	100-5007-552.38-01		AUGUST SNAP TOKENS	117.00
	YANG, CHUE GE	100-5007-552.38-02		AUGUST MMM COUPONS	53.00
185717 -	Summary				170.00
	YANG, PANG	100-5007-552.38-01		AUGUST SNAP TOKENS	200.00
1007 10	YANG, PANG	100-5007-552.38-02		AUGUST MMM COUPONS	79.00
185718 -	Summary				279.00
	YOUA'S GARDEN	100-5007-552.38-01		AUGUST SNAP TOKENS	11.00
1007 10	YOUA'S GARDEN	100-5007-552.38-02		AUGUST MMM COUPONS	16.00
185719 -	Summary	100 0001 002.00 02		7/10/00/07 11111111111111111111111111111	27.00
185720	ZOLL MEDICAL CORPORATION	100-2201-522.53-41		MEDICAL SUPPLIES	144.00
	Summary	100-2201-322.33-41		MEDICAL SOFFEILS	144.00
	<u>'</u>	E40 4007 E20 20 02		Tana Jahua Stammayatan nay	
185721	AECOM TECHNICAL SERVICES INC AECOM TECHNICAL SERVICES INC	540-1807-538.30-02 540-1807-538.30-02	DNID020	Taco Johns Stormwater rev Storm Sewer	162.03 4,251.87
	AECOM TECHNICAL SERVICES INC	540-1807-538.30-02			810.57
195721 -	Summary	040 1007 000.00 02	DIVITOZO	Clothi Sewei	5,224.47
	AMERICAN PUBLIC WORKS ASSN	100-4001-533.57-01		rausch, rittenhouse	200.04
		100-4001-333.37-01		rauscri, ritterinouse	200.04
	Summary	204 5404 547 20 04		ETE Face Deinting	
185723	ARMSTRONG, SHAY ARMSTRONG, SHAY	201-5101-517.30-04 257-5701-517.51-09		FTF Face Painting	350.00 550.00
105700	Summary	237-3701-317.31-09	SF 0004	1 11 Tace Fainting	900.00
	AT & T LONG DISTANCE	255 9404 524 20 04	122520	DEN 0764	
		255-8101-521.30-04	122330	PEN 0761	825.00
	Summary	100 1101 517 11 00		ATOT O : O !	825.00
185725		100-1101-517.41-06		AT\$T Senior Center	96.21
	Summary				96.21
	AT&T	255-8101-521.30-04	122549	Long distance	56.03
	Summary				56.03
185727	AURORA HEALTH CARE	100-2001-523.59-01		new hire med evals	195.00
185727 -	Summary				195.00
185728	AUTOGLASS GUYS	501-2901-537.44-03		Windshield Replacement	355.00
185728 -	Summary				355.00
185729	Badger Underground Inc	100-0000-229.04-00		1311 S 115 ST	1,874.30
185729 -	Summary				1,874.30
185730	Bohmann & Vick Inc.	100-0000-229.04-00		345 S 116 St	1,984.00
185730 -	Summary				1,984.00
185731	BADGER LAUNDRY MACHINERY INC	100-2201-522.44-02		ST 62/WASHER REPAIR	120.00
	Summary	100 220 1 022 1 1 1 02			120.00
185732	BADGER METER INC	501-2709-537.71-05		2 CSM WATER METERS QTY 2	2,956.20
	Summary Summary	JU 1-21 UB-JJ1.1 1-UD		2 JOIN WATER WEILING QTT 2	2,956.20
		257-5701-517.51-09	SD0004	Food Truck Fri 9/2 Entert	
185733	BEANE, ROXIE	201-0101-017.51-09	3F0004	1 OOU TIUCK FIT 9/2 ETILETL	200.00
	Summary	400 4004 7			200.00
185734	BELL OPTICAL	100-4001-533.60-02		Wasielewski	122.00
405304	BELL OPTICAL	100-4001-533.60-02		Hintzman Safety glasses	108.00
	Summary	400 4004 777			230.00
	BILL'S POWER CENTER INC	100-4301-533.44-08		Repair Parts	179.49
	Summary				179.49
185736	BOND TRUST SERVICES CORPORATION	305-6606-563.80-04		Paying Agent Fee	285.05

Check#	Vendor	GL Account	Proj No	Description	Amount
185736	BOND TRUST SERVICES CORPORATION	306-6306-563.80-04		Paying Agent Fee	38.19
	BOND TRUST SERVICES CORPORATION	310-6606-563.80-04	T10010	Paying Agent Fee	35.15
	BOND TRUST SERVICES CORPORATION	311-6606-563.80-04		Paying Agent Fee	249.26
	BOND TRUST SERVICES CORPORATION	314-6606-563.80-04		Paying Agent Fee	115.59
	BOND TRUST SERVICES CORPORATION	401-4801-571.80-04		Paying Agent Fee	453.60
	BOND TRUST SERVICES CORPORATION	501-2901-537.80-04		Paying Agent Fee	151.13
	BOND TRUST SERVICES CORPORATION	510-3803-536.80-04		Paying Agent Fee	272.03
05700		010 0000 000.00 04		T dying Agent Tee	
	Summary				1,600.00
85737	BOUND TREE MEDICAL LLC	100-2201-522.53-41		MEDICAL SUPPLIES	856.01
	BOUND TREE MEDICAL LLC	100-2201-522.53-41		MEDICAL SUPPLIES/ST 62	294.66
85737 -	Summary				1,150.67
85738	BRAKE AND EQUIPMENT	100-2201-522.44-03		BRAKE PADS/UNIT 4211	496.97
85738 -	Summary				496.97
		204 5404 547 20 04		Aut on the Diene Demons	
85739	BYRNE, DEREK	201-5101-517.30-04	00000	Art on the Plaza Dancers	100.00
	BYRNE, DEREK	257-5701-517.51-09	SP0006	Art on the Plaza Band	500.00
85739 -	Summary				600.00
85740	CARE-PLUS DENTAL PLANS INC	100-5211-517.21-70		September premiums	18,821.90
85740 -	Summary				18,821.90
		400 2004 544 57 02		C LOD DECICEDATION	
85741	CARRICO AQUATIC RESOURCES INC	100-3004-541.57-02		C. LOR REGISTRATION	325.00
85741 -	Summary				325.00
85742	CDW-G	255-8101-521.51-09	122549	Pelican case	592.00
	CDW-G	255-8101-521.51-09	122549	Axis camera	852.44
857 <i>1</i> 2 -	Summary				1,444.44
		400 0500 555 50 07		IN IN COLOTE #70000050	
85743	CENGAGE LEARNING INC	100-3502-555.52-27		INVOICE #78282358	145.55
	CENGAGE LEARNING INC	100-3502-555.52-27		INVOICE #78321262	26.39
	CENGAGE LEARNING INC	100-3502-555.52-27		INVOICE #78681237	100.00
	CENGAGE LEARNING INC	100-3502-555.52-27		INVOICE #78370465	24.80
	CENGAGE LEARNING INC	100-3502-555.52-27		INVOICE #78523594	24.00
	CENGAGE LEARNING INC	100-3502-555.52-27		INVOICE #78370375	23.20
85743 -	Summary				343.94
85744	CERTAPRO PAINTERS	396-6307-563.31-67		Painting - completed	4,647.27
	Summary	, , , , , , , , , , , , , , , , , , , ,			4,647.27
		055 0404 504 00 04	100540		
85745	CHARTER COMMUNICATIONS	255-8101-521.30-04	122549	Internet	307.89
85745 -	Summary				307.89
85746	CINTAS CORPORATION NO. 2	100-2101-521.51-07		Towels and mats 8/4/22	71.9
	CINTAS CORPORATION NO. 2	100-2101-521.51-07		Mop and mats 8/11/22	70.19
	CINTAS CORPORATION NO. 2	100-2101-521.51-07		Mops and Mats	59.99
	CINTAS CORPORATION NO. 2	100-2201-522.51-07		Mops and towels 8/4/22	67.19
	CINTAS CORPORATION NO. 2	100-3001-541.51-06		Mops 8/4/22	5.47
	CINTAS CORPORATION NO. 2	100-4101-533.51-09		CRT and Mop 8/12	7.40
	CINTAS CORPORATION NO. 2	100-4101-533.51-09		Mops 8/4/22	8.22
		100-4101-533.51-09		CRT and Uniform 8/11/22	2.29
	CINTAS CORPORATION NO. 2				
	CINTAS CORPORATION NO. 2	100-4101-533.51-09		CRT and uniform 8/4/22	41.89
	CINTAS CORPORATION NO. 2	100-4101-533.51-09		CRT and mop 7/29/22	7.40
	CINTAS CORPORATION NO. 2	100-4101-533.51-09		Mats 8/12/22	96.00
	CINTAS CORPORATION NO. 2	100-4101-533.51-09		Mat 8/4/22	17.79
	CINTAS CORPORATION NO. 2	100-4101-533.51-09		Mats 7/29/22	96.00
	CINTAS CORPORATION NO. 2	100-4101-533.51-09		Uniforms 8/18/22	2.29
	CINTAS CORPORATION NO. 2	100-4118-531.51-09		Mop and Mat 8/4/22	7.59
	CINTAS CORPORATION NO. 2	100-4118-531.51-09		mop and mat 8/18/22	7.59
	CINTAS CORPORATION NO. 2	100-4201-535.51-09		Uniforms 8/11/22	18.3
	CINTAS CORPORATION NO. 2	100-4201-535.51-09		Uniforms 8/18/22	18.34
	CINTAS CORPORATION NO. 2	100-4201-535.51-09		Uniforms 8/4/22	18.34
	CINTAS CORPORATION NO. 2	100-4501-533.51-09		Uniforms 8/18/22	191.08
	CINTAS CORPORATION NO. 2	100-4501-533.51-09		Uniform 8/4/22	191.08
	CINTAS CORPORATION NO. 2			Uniforms 8/11/22	
		100-4501-533.51-09			191.08
	CINTAS CORPORATION NO. 2	501-2601-537.51-07		Uniforms 8/18/22	42.23
	CINTAS CORPORATION NO. 2	501-2601-537.51-07		Uniforms 8/11/22	42.23
	CINTAS CORPORATION NO. 2	501-2601-537.51-07		Uniforms 8/4/22	42.22
	OINTAG CONT CIVATION NO. 2				
85746 <u>-</u>	Summary				1,324.1
85746 - 85747		100-4101-533.32-04		Hist Soc-semiannual alarm	1,324.13 249.33

		September			
Check#	Vendor	GL Account	Proj No	Description	Amount
185747	CINTAS FIRE PROTECTION	100-4101-533.32-04		Health-semi annual alarm	257.32
	CINTAS FIRE PROTECTION	501-2706-537.44-54		Water pump-semiannual ala	249.32
	CINTAS FIRE PROTECTION	501-2706-537.44-54		Resv-semiannual alarm ins	249.32
	CINTAS FIRE PROTECTION	501-2706-537.44-54		Water Resv alarm call	45.32
185747 -	Summary				1,885.27
185748	CITY OF WEST ALLIS	316-6606-563.41-01	T16010	Water 3361-528272 Sept	54.15
	CITY OF WEST ALLIS	316-6606-563.41-01	T16010	TIF 16 Sept-Water	514.47
185748 -	Summary				568.62
185749	CORE AND MAIN	501-2707-537.44-56		HYMAX COUPLINGS, QTY 2	305.96
	Summary	001 2707 007.44 00		TITIMU OCCUPENCO, QTT 2	305.96
		400 4440 504 50 00		ADO ELACITEDI	
185750	CRESCENT ELECTRIC SUPPLY COMPANY	100-4118-531.53-02		ARC FLASH LBL	14.90
	CRESCENT ELECTRIC SUPPLY COMPANY	100-4118-531.53-02		5PK ARC FLASH LBL	14.90
185750 -	Summary				29.80
185751	CUMMINS ALLISON	255-8101-521.30-04	122549	Printer maintenance	420.47
185751 -	Summary				420.47
185752	CUMMINS SALES AND SERVICE	100-2201-522.44-03		FLEET MAINTENANCE/#4211	3,272.59
	Summary				3,272.59
	· ·	400 4504 500 50 04		Halandad and Discal Fred	
185753	EDWARD H. WOLF & SONS, INC.	100-4501-533.53-01		Unleaded and Diesel Fuel	61,182.70
185753 -	Summary				61,182.70
185754	ELLIOTT'S ACE HARDWARE	100-2101-521.51-09		cust supply	6.29
	ELLIOTT'S ACE HARDWARE	100-2101-521.51-09		hdwre/sanitz disp/lobby	24.28
	ELLIOTT'S ACE HARDWARE	100-2101-521.51-09		Mis hardware trng	60.95
	ELLIOTT'S ACE HARDWARE	100-2101-521.51-09		keys/custodian	49.30
	ELLIOTT'S ACE HARDWARE	100-2101-521.51-09		misc hardware FTSU Det Sg	39.16
	ELLIOTT'S ACE HARDWARE	100-2201-522.51-08		SHOP/ST 62 RETURN	(5.39)
	ELLIOTT'S ACE HARDWARE	100-2201-522.51-08		BENCH VISE	134.99
	ELLIOTT'S ACE HARDWARE	100-2201-522.51-08		SHOP/ST 62	5.39
	ELLIOTT'S ACE HARDWARE	100-2201-522.51-08		SHOP TOOLS/BEHRS	16.72
	ELLIOTT'S ACE HARDWARE	100-2201-522.51-08		SHOP TOOL/DRAVES	54.97
	ELLIOTT'S ACE HARDWARE	100-2201-522.51-09		WEED KILLER/ARMOR ALL	122.28
	ELLIOTT'S ACE HARDWARE	100-2201-522.53-27		ELECTRICAL TAPE	8.98
185754 -	Summary				517.92
	ENERGENECS INC	E04 2706 E27 44 E4		haskun dialar/ahana lina	
185755		501-2706-537.44-54		backup dialer/phone line	1,603.24
185755 -	Summary				1,603.24
185756	FABICK	100-4218-531.44-08		Repair Parts	503.79
185756 -	Summary				503.79
185757	FEDEX	255-8101-521.30-04	122534	Shipping	6.66
	Summary			11 3	6.66
	· ·	400 0004 500 44 00		ELAO DEDAIDIOT CO	
185758	FLAG CENTER	100-2201-522.44-08		FLAG REPAIR/ST 63	194.32
185758 -	Summary				194.32
185759	Gene Wagner	100-0000-229.04-00		845 S 84 St	367.00
185759 -	Summary				367.00
185760	Gene Wagner Plumbing	100-0000-229.04-00		1903 S 62 St	896.90
	Summary	100 0000 223.04 00		1300 0 02 01	896.90
	· · · · · · · · · · · · · · · · · · ·				
185761	GENERAL COMMUNICATIONS	100-2101-521.70-02		squad set up	4,069.74
185761 -	Summary				4,069.74
185762	GENERAL FIRE EQUIP CO INC	100-2201-522.44-02		SHOP/AIR COUPLER	60.01
185762 -	Summary				60.01
185763	GERBER LEISURE PRODUCTS INC	100-4101-533.44-08		LH-ada swing seat repair	64.00
		100 - 101-000.44-00		2.1 add Swing Scattepail	
	Summary				64.00
185764	GLOBAL WATER TECHNOLOGY	100-4101-533.53-02		CH-HVAC-cooling tower	460.00
185764 -	Summary				460.00
185765	GOODYEAR COMMERCIAL TIRE & SERVICE	100-2201-522.44-03		DRIVE TIRES/UNIT 4211	2,301.40
	GOODYEAR COMMERCIAL TIRE & SERVICE	100-4301-533.44-08		Repair Parts	1,404.00
185765 -	Summary				3,705.40
	· ·	240 7020 540 54 00	EE0400	DANNEDS FOR COVID OF INTOC	
185766	GRAPHIC INNOVATIONS, LLC	240-7936-542.51-09	EF2108	BANNERS FOR COVID CLINICS	296.00
185766 -	Summary				296.00
185767	GRAYBAR	354-6051-517.31-02	M2220M	com mtr ped 100a	9,328.13
185767 -	Summary				9,328.13

				l .	
Check#		GL Account	Proj No	Description	Amount
185768	GREAT MIDWEST LAMINATING SERVICE	100-2201-522.30-04		(5) STATE FAIR MAPS	120.00
	Summary				120.00
185769	HASTINGS AIR-ENERGY CONTROL	100-2201-522.44-02		PLYMOVENT REPAIR/ST 61/63	1,863.57
185769 -	Summary				1,863.57
185770	HILLER FORD INC	100-2110-521.44-03		sqd parts	16.22
	HILLER FORD INC	100-2110-521.44-03		sqd 63 parts	8.92
185770 -	Summary				25.14
185771	HOOPSTER PERFORMANCE INC	100-2101-521.70-02		squad graphics	1,000.00
185771 -	Summary				1,000.00
185772	HUCKSTORF DIESEL PUMP &INJECTOR SER	100-4218-531.44-08		Repair Parts	268.00
185772 -	Summary				268.00
185773	HUMANA WELLNESS	602-5601-517.30-04		Rewards	3,626.00
	HUMANA WELLNESS	602-5601-517.30-04		Administrative Fee	1,135.75
185773 -	Summary				4,761.75
185774	Infinity Exterior	100-0000-229.04-00		1001 S 102 St	100.00
185774 -	Summary				100.00
185775	INTERGOVERNMENTAL COOPERATION	100-0101-511.57-01		2022 ICC Annual Dues	350.00
185775 -	Summary				350.00
185776	JANISCH, CHRIS	257-5701-517.51-09	SP0005	Summer Concert Series 4-1	150.00
185776 -	Summary				150.00
185777	JX PETERBILT -WAUKESHA	100-4201-535.44-08		Repair Parts	151.98
	JX PETERBILT -WAUKESHA	100-4201-535.44-08		Cap screw (6)	41.82
	JX PETERBILT -WAUKESHA	100-4201-535.44-08		Parts Not Picked Up	(34.99)
	JX PETERBILT -WAUKESHA	100-4201-535.44-08		Oil pan bolts	49.80
185777 -	Summary				208.61
185778	KAESTNER AUTO ELECTRIC CO	100-2201-522.44-03		STARTER/#4212	539.00
185778 -	Summary				539.00
185779	KL ENGINEERING	354-6051-517.31-02	M2220M	KL Inspection	33,405.09
185779 -	Summary				33,405.09
185780	KM GOLDEN	501-0000-229.03-00		HYD-22-16 PermitFeeRefund	1,500.00
185780 -	· Summary				1,500.00
185781	L & S ELECTRIC, INC	100-4501-533.30-04		Electrical Motor Rebuild	3,362.00
185781 -	· Summary				3,362.00
185782	Lynn Sidabras	207-0615-544.51-09		Stained glass supplies	12.64
	Summary				12.64
185783	LALONDE CONTRACTORS INC	350-6008-531.31-01	P2234S	Mitchell 92-96 Streets	22,112.56
.00.00	LALONDE CONTRACTORS INC	501-2901-537.75-01		Mitchell 92-96 Water	328,709.50
	LALONDE CONTRACTORS INC	510-3803-536.75-01	P2234N	Mitchell 92-96 Sanitary	86,782.50
	LALONDE CONTRACTORS INC	540-1807-538.75-01	P2234R	Mitchell 92-96 Storm	54,682.00
185783 -	Summary				492,286.56
185784	LEGACY RECYCLING	550-4233-535.41-09		july ecycling	2,755.00
185784 -	Summary				2,755.00
185785	LIFE-ASSIST, INC	100-2201-522.53-41		MEDICAL SUPPLIES	762.12
	LIFE-ASSIST, INC	100-2201-522.53-41		MEDICAL SUPPLIES/ST 62	144.55
185785 -	Summary				906.67
185786	LYNGSOE SYSTEMS	100-3501-555.32-01		INVOICE #005120	22,980.00
	Summary				22,980.00
185787	Mid City Corporation	100-0000-229.04-00		9427 W Greenfield Ave	630.00
	Summary			·	630.00
185788	MACQUEEN EQUIPMENT	100-2201-522.44-02		MSA REPAIRS	1,024.46
	MACQUEEN EQUIPMENT	540-1801-538.44-08		Repair Parts	121.83
185 <u>788</u> -	Summary				1,146.29
185789	MENARDS - WEST ALLIS	100-2201-522.51-06		(2) BOXES GARBAGE BAGS	53.98
	MENARDS - WEST ALLIS	100-2201-522.51-09		(2) SHOWER CURTAINS	11.98
	MENARDS - WEST ALLIS		M2220M	C 8PK ENERGIZER	16.86
40E700	Summary				82.82
185 <u>/89</u> -					
185790	MID-STATE EQUIPMENT	100-4301-533.44-08		Repair Part	79.25

		Осртстве			
Check#	Vendor	GL Account	Proj No	Description	Amount
185791	MIDLAND PAPER	260-8202-517.51-02		paper	1,131.15
185791 -	Summary				1,131.15
185792	MIDWEST TAPE	100-3502-555.52-22		INVOICE #502534190	77.98
	MIDWEST TAPE	100-3502-555.52-22		INVOICE #502586034	213.96
	MIDWEST TAPE	100-3502-555.52-55		INVOICE #502534190	29.99
	MIDWEST TAPE	100-3502-555.52-55		INVOICE #502586034	22.99
	MIDWEST TAPE	100-3502-555.52-55		INVOICE #502568441	39.99
185792 -	Summary				384.91
185793	MIKE 7 LLC	396-6307-563.31-67	T11988	TIF 11 -Storefront Grant	30,000.00
185793 -	Summary				30,000.00
185794	MILWAUKEE BREWERS BASEBALL CLUB	100-5002-517.30-04		Independence Day Parade	1,325.00
185794 -	Summary				1,325.00
185795	MILWAUKEE CNTY REG OF DEEDS	224-7701-563.31-02		Recording financial docs	60.00
185795 -	Summary				60.00
185796	MILWAUKEE CNTY REG OF DEEDS	100-2301-523.30-04		CSM REVIEW - BIGGBY COFFE	75.00
	Summary	100 2001 020.00 01		SOM NEVIEW BIGGET GOTTE	75.00
185797	MILWAUKEE CNTY REG OF DEEDS	220-7534-563.31-01	C20200	Recording Financial Docs	60.00
		220-7554-505.51-01	C20300	Recording Financial Docs	
	Summary			1=	60.00
185798	MILWAUKEE CNTY REG OF DEEDS	220-7534-563.31-01	C21315	Recording financial docs	30.00
185798 -	Summary				30.00
185799	MILWAUKEE CNTY REG OF DEEDS	224-7701-563.31-02		Recording financial docs	60.00
185799 -	Summary				60.00
185800	MILWAUKEE COUNTY CLERK OF COURTS	100-0000-229.11-10		BAIL	2,950.00
185800 -	Summary				2,950.00
185801	MONROE TRUCK EQUIPMENT INC	501-2901-537.44-03		Repair Parts	855.92
	Summary				855.92
185802	MOTION INDUSTRIES	100-4201-535.44-08		orings for 819	15.36
	Summary	100-4201-333.44-00		onings for 619	15.36
	· · · · · · · · · · · · · · · · · · ·	000 7004 500 50 04		a flavor and details	
185803	NAN MCKAY & ASSOC INC	222-7601-563.52-01		software update	478.00
	Summary				478.00
185804	NAPA AUTO PARTS- WEST ALLIS	100-2401-524.44-03		Core Credit	(37.00)
	NAPA AUTO PARTS- WEST ALLIS	100-2401-524.44-03		Warranty Credit	(131.04)
	NAPA AUTO PARTS- WEST ALLIS	100-2401-524.44-03		Resonator & gasket	78.21
	NAPA AUTO PARTS WEST ALLIS	100-4201-535.44-08		Fuel filter	116.99
	NAPA AUTO PARTS- WEST ALLIS NAPA AUTO PARTS- WEST ALLIS	100-4201-535.44-08 100-4218-531.44-08		Repair Parts Repair Parts	63.35 257.78
	NAPA AUTO PARTS- WEST ALLIS	100-4216-531.44-08		Repair Parts	145.50
	NAPA AUTO PARTS- WEST ALLIS	100-4301-533.44-08		Air filter	126.10
	NAPA AUTO PARTS- WEST ALLIS	100-4501-533.44-08		Repair Parts	117.38
185804 -	Summary	, , , , , , , , , , , , , , , , , , , ,		1. 1.   F   1. 1. 1. 1. 1. 1. 1. 1. 1. 1. 1. 1. 1.	737.27
185805	NATIONAL LEAGUE OF CITIES	100-0101-511.57-01		Member dues 10/22-9/22	2,908.00
103003	NATIONAL LEAGUE OF CITIES	258-3102-565.57-01		Member dues 10/22-9/22 Member dues 10/22-9/22	2,908.00
105005	Summary	200 0102 000.07 01		Welliber dues 10/22 5/22	5,816.00
	· · · · · · · · · · · · · · · · · · ·	400 4040 504 44 00		Demain Dente	
185806	NATIONAL SPRING INC	100-4218-531.44-08		Repair Parts	32.90
185806 -	Summary				32.90
185807	NEW BERLIN POLICE DEPARTMENT	250-8011-521.31-02	G22404	DOT Speed Grant July Reim	2,403.88
185807 -	Summary				2,403.88
185808	ONTECH SYSTEMS, INC	100-1101-517.30-02		Security Evaluation	12,695.00
185808 -	Summary				12,695.00
185809	Patrick McNally	100-0000-229.04-00		1201 S 115 St	100.00
185809 -	Summary				100.00
185810	POMP'S TIRE SERVICE INC	100-2201-522.44-03		TIRE PRESSURE SENSORS	320.20
	Summary	.00 2201 022.17 00			320.20
		100 4104 522 22 04		Lib Habta ADA BA Lta 0/6	
185811	PORT-A-JOHN INC PORT-A-JOHN INC	100-4101-533.32-04 100-4101-533.32-04		Lib Hghts ADA PAJ to 9/6 McKin PAJ ADA to 9/6/22	144.00 144.00
	PORT-A-JOHN INC	100-4101-533.32-04		Skate park to 8/14/22	96.00
	PORT-A-JOHN INC	100-4101-533.32-04		Vets PAJ (ADA) to 9/6/22	144.00
	PORT-A-JOHN INC	100-4101-533.32-04		Rogers Pk PAJ(r) to 9/6/2	96.00
	PORT-A-JOHN INC	100-4101-533.32-04		Skate Park PAJ to 9/14/22	96.00
	· · · · · · · · · · · · · · · · · · ·			The state of the s	

Check#	Vendor	GL Account	Proj No	Description	Amount
185811	PORT-A-JOHN INC	100-4201-535.30-04		Trans. Station POJ	96.00
	PORT-A-JOHN INC	100-4201-535.30-04		Transfer Station POJ	96.00
	PORT-A-JOHN INC	550-4233-535.32-03		Morgan Dump POJ	96.00
185811 -	Summary				1,008.00
185812	PRO ELECTRIC INC	354-6051-517.31-01	M2220M	Street Lighting M-1 N-4	294,727.11
185812 -	Summary				294,727.11
185813	R. S. PAINT & TOOLS LLC	100-4601-533.51-09		Marking Paint	493.20
185813 -	Summary				493.20
185814		100-0000-229.04-00		5919 W Rogers St	100.00
	Summary	100 0000 ======			100.00
	Rozga Plumbing Corp	100-0000-229.04-00		2177 S 85 St	1,171.26
	,	100-0000-229.04-00		2177 3 03 31	1,171.26
	Summary	400 4004 500 44 00		Chima	
185816	REINDERS INC	100-4301-533.44-08		Shims	6.09
405040	REINDERS INC	100-4301-533.44-08		Misc. mower parts	1,893.14
	Summary			1.0.	1,899.23
185817	RELIANCE STANDARD LIFE INSURANCE CO	100-5217-517.21-11		Sept 2022 premium	5,385.18
185817 -	Summary				5,385.18
185818	RELIANT FIRE APPARATUS INC	100-2201-522.44-03		#4208 REPAIRS	723.32
185818 -	Summary				723.32
185819	RHYME BUSINESS PRODUCTS LLC	100-1101-517.30-13		Rhyme July invoice	5,828.49
185819 -	Summary				5,828.49
185820	RITTER TECHNOLOGY LLC	100-2110-521.51-08		hydraulic hoses/lift	271.81
185820 -	Summary			, ,	271.81
185821	RNOW INC	540-1801-538.44-08		Repair Parts	915.88
	Summary	0.00.000.000.000		, .cpu aa	915.88
185822	ROAD & CONSTRUCTION MATERIALS	501-2707-537.53-08		clean fill, 1-axle load	175.00
103022	ROAD & CONSTRUCTION MATERIALS	540-1801-538.53-02		clean fill, 1-axle load	75.00
185822 -	Summary	040 1001 000.00 02		olean IIII, T axio load	250.00
185823		501-2707-537.44-56		residential water jetting	525.00
		301-2707-337.44-30		residential water jetting	
	Summary			a	525.00
185824	SIDELLO PROPERTY SERVICES INC	100-2406-524.30-31		Grass cutting	1,265.00
	Summary		,		1,265.00
185825	STARK PAVEMENT CORP	100-4218-531.53-02		3/8 surface	263.61
	STARK PAVEMENT CORP	501-2707-537.53-08		3/8 surface	214.38
	Summary				477.99
185826	STENSTROM PETROLEUM SERVICES GROUP	100-4401-533.30-04		Fuel Is-overfill alarm	335.00
185826 -	Summary				335.00
185827	STRYKER MEDICAL	100-2201-522.44-02		BUTTON ASSY/LABOR/TRAVEL	259.41
185827 -	Summary				259.41
185828	T-MOBILE USA, INC.	100-2101-521.30-04		crim invest tool	50.00
185828 -	Summary				50.00
185829	TAPCO	100-2101-521.32-01		Aug mtce/supp E tix	375.00
185829 -	Summary			, ,	375.00
185830	TEREK, ANDREA	257-5701-517.51-09	SP0005	Summer Concert Series 4.2	350.00
	Summary	201 0101 011.01 00	01 0000	Cultimor Contest Conces 4.2	350.00
	<u> </u>	260 0614 517 20 04		Delegation Plan Convince	
185831	TERRA VENTURE ADVISORS, LLC	268-8614-517.30-04		Relocation Plan Services	10,457.84
	Summary				10,457.84
185832	THOMSON REUTERS - WEST	100-0303-516.52-01		Acct#1000616368	515.15
185832 -	Summary				515.15
185833	TOM KRUEGER PHOTOGRAPHY	201-5101-517.30-04		event photos	962.50
185833 -	Summary				962.50
185834	TRUCK COUNTRY	100-4218-531.44-08		Misc. engine parts	732.97
	TRUCK COUNTRY	100-4218-531.44-08		Repair Parts	354.00
	TRUCK COUNTRY	100-4301-533.44-08		Repair Part	50.77
	TRUCK COUNTRY	540-1801-538.44-08		Repair Parts	49.25
185834 -	Summary				1,186.99
185835	US GOVERNMENT PUBLISHING OFFICE	100-3502-555.52-33		INVOICE #22130SOZ799	500.00

Check#	Vendor	GL Account	Proj No	Description	Amount
	Summary	OL Account	1 10) 140	Безоприон	500.00
185836	US POSTAL SERVICE	260-8201-517.51-01		postage for meter machine	20,000.00
	Summary	200 0201 011.01 01		postago for motor masimio	20,000.00
185837	VERIZON WIRELESS	100-1401-515.41-06		July Verizon	13,747.28
	Summary				13,747.28
185838	VILLAGE OF WEST MILWAUKEE	250-8011-521.31-02	G22404	Speed Grant July Reimb	449.12
	Summary			, ,	449.12
185839	WAHA DISTRICT 1	222-7601-563.57-02		WAHA Conference	485.00
185839 -	Summary				485.00
185840	WALHDAB	240-7939-542.51-09	EF2107	MEMBERSHIP DUES	510.00
185840 -	Summary		'		510.00
185841	WEBER, ALISSA	257-5701-517.51-09	SP0005	Summer Concert Series #3	500.00
185841 -	Summary				500.00
185842	WEST ALLIS HEATING & AIR CONDITIONI	220-7534-563.31-01	C21315	Payment to Contractor	13,557.00
185842 -	Summary				13,557.00
	WEST MICHIGAN INVESTMENTS, LLC	255-8101-521.43-03	121534	08/22 rent	47,406.60
	Summary				47,406.60
185844	WESTRUM LEAK DETECTION	501-2708-537.44-57		2022 leak detectionsurvey	13,900.00
185844 -	Summary				13,900.00
185845	ZIGNEGO READY MIX INC	501-2707-537.44-56		base course 1.25	121.21
	ZIGNEGO READY MIX INC	501-2707-537.53-08		1.25 base course	360.08
	ZIGNEGO READY MIX INC	501-2708-537.44-57		base course 1.25	121.20
	ZIGNEGO READY MIX INC	540-1801-538.53-02		1.25 base course	115.13
185845 -	Summary				717.62
185846	ZOLL MEDICAL CORPORATION	100-2201-522.53-41		MEDICAL SUPPLIES	144.00
	ZOLL MEDICAL CORPORATION	100-2201-522.53-41		MEDICAL SUPPLIES/ST 62	72.00
185846 -	Summary				216.00
185847	1-800-RADIATOR	100-4218-531.44-08		Repair Parts	795.00
185847 -	Summary				795.00
185848	4IMPRINT	240-7936-542.51-09	EF2108	OUTREACH SUPPLIES	1,327.74
185848 -	Summary				1,327.74
185849	6325 MITHLI LLC	283-8414-563.30-02	D22001	SAG GRANT - DRAW 1	25,170.00
185849 -	Summary				25,170.00
185850	AOK LIVING LLC	100-0000-229.01-00		Overpaid Tax 4380430001	3.66
185850 -	Summary				3.66
185851	CITY OF WEST ALLIS	100-0000-229.01-00		Overpaid Tax 4880147000	0.00
185851 -	Summary				0.00
185852	CITY OF WEST ALLIS	100-0000-229.01-00		Overpaid Tax Various	1.43
185852 -	Summary				1.43
185853	CORELOGIC TAX SERVICES LLC	100-0000-229.01-00		Overpaid Tax 4520303000	0.00
185853 -	Summary				0.00
185854	CORELOGIC TAX SERVICES LLC	100-0000-229.01-00		Overpaid Tax 4430377002	22.80
185854 -	Summary				22.80
185855	JESSIE NIES	100-0000-229.01-00		Overpaid Tax 4510201000	8.43
185855 -	Summary				8.43
185856	MARY ROEGLIN	100-0000-229.01-00		Overpaid Tax 4380222000	8.40
185856 -	Summary				8.40
185857	PGA PROPERITES LLC	100-0000-229.01-00		Overpaid Tax 4802001000	201.79
18 <u>58</u> 57 -	Summary				201.79
185858	PHILLIP MAGER	100-0000-229.01-00		Overpaid Tax 4380595000	0.00
	Summary				0.00
185859	PRISM TITLE MIDWEST LLC	100-0000-229.01-00		Overpaid Tax 4430170000	0.00
	Summary				0.00
185860	WEST QUARTER EAST LLC	100-0000-229.01-00		Overpaid Tax 4399002000	0.00
	Summary				0.00
	22 - Summary				1,276,682.57
03/01/20	22 - Summary				1,270,002.37

#### Payment Date: 09/10/2022

Check#	Vendor	GL Account Pr	roj No	Description	Amount
30592	US BANK - PCARD	100-0000-229.07-00		IN *HYTRY REFRIGERATION,	186.50
	US BANK - PCARD	100-0000-441.08-00		DOJ EPAY RECORDS CHECK	441.00
	US BANK - PCARD	100-0304-516.56-02		PAYPAL *WIWC FORUM	139.00
	US BANK - PCARD	100-0501-517.52-02		COSTAR GROUP INC	400.00
	US BANK - PCARD	100-0501-517.52-02		REALTOR ASSOCIATION/MLS	64.00
	US BANK - PCARD	100-1101-517.32-01		GITHUB	240.00
	US BANK - PCARD	100-1101-517.32-01		DROPBOX*763SJ8GKHJ2W	125.00
	US BANK - PCARD	100-1101-517.44-08		CDW GOVT #CF05676	280.92
	US BANK - PCARD	100-1101-517.51-02		BATTERIES PLUS #600	6.99
	US BANK - PCARD	100-1101-517.51-02		THE HOME DEPOT #4902	53.92
	US BANK - PCARD	100-1101-517.51-02		AMZN MKTP US*H89UU3H53	153.05
	US BANK - PCARD	100-1101-517.51-02		AMZN MKTP US*Y18YN5613	22.01
	US BANK - PCARD	100-1101-517.51-11		STRIPE TERMINAL	257.00
	US BANK - PCARD	100-1101-517.57-02		EB NETMOTION PLATFORM	2,754.00
	US BANK - PCARD	100-1301-517.52-03		ZOOM.US 888-799-9666	158.15
	US BANK - PCARD	100-1301-517.54-02		FACEBK *R7AGYFTRY2	79.88
	US BANK - PCARD	100-1301-517.54-02		LINKEDIN-809*4070764	34.00
	US BANK - PCARD	100-1301-517.54-02		LINKEDIN 7273625366	42.19
	US BANK - PCARD	100-1301-517.57-02		HARVARD HKS ONLINE LEARN	995.00
	US BANK - PCARD	100-1401-515.51-02		OFFICEMAX/DEPOT 6869	25.61
	US BANK - PCARD	100-1401-515.51-02		B&H PHOTO 800-606-6969	58.33
	US BANK - PCARD	100-1401-515.54-02		BRIDGETOWER ADS	57.51
	US BANK - PCARD	100-1401-515.57-01		GOVERNMENT FINANCE OFFIC	595.00
	US BANK - PCARD	100-1501-517.54-02		BRIDGETOWER ADS	418.22
	US BANK - PCARD	100-1502-514.51-02		OFFICEMAX/DEPOT 6869	59.58
	US BANK - PCARD	100-1502-514.51-02		AMZN MKTP US*JH1A49YV3	97.92
	US BANK - PCARD	100-1502-514.51-09		DOMINO'S 2093	115.90
	US BANK - PCARD	100-2001-523.56-03		SQ *WEST ALLIS CHEESE & S	171.37
	US BANK - PCARD	100-2101-521.30-04		GDP*ES LABORATORY LLC	216.02
	US BANK - PCARD	100-2101-521.30-04		REAGENTS HOLDINGS	159.57
	US BANK - PCARD	100-2101-521.30-04		SHRED-IT USA LLC	60.08
	US BANK - PCARD	100-2101-521.32-01		TDS METROCOM	335.93
	US BANK - PCARD	100-2101-521.44-01		AMAZON.COM AMZN.COM/BILL	(184.99
	US BANK - PCARD	100-2101-521.44-01		AMAZON.COM*UB1O632Q3 AMZN	369.98
	US BANK - PCARD	100-2101-521.44-01		AMZN MKTP US*5571539Y3	37.99
	US BANK - PCARD	100-2101-521.44-01		EBAY O*25-08993-28436	53.54
	US BANK - PCARD	100-2101-521.44-04		RADIOPARTS.COM	2,778.18
	US BANK - PCARD	100-2101-521.44-08		AMAZON.COM*RX7B55WN3 AMZN	211.3
	US BANK - PCARD	100-2101-521.44-08		AMZN MKTP US*B35HI7UM3	13.98
	US BANK - PCARD	100-2101-521.51-01		PB LEASING	198.27
	US BANK - PCARD	100-2101-521.51-01		THE UPS STORE 6257	11.92
	US BANK - PCARD	100-2101-521.51-02		OFFICEMAX/DEPOT 6869	100.40
	US BANK - PCARD	100-2101-521.51-09		WALGREENS #3882	12.17
	US BANK - PCARD	100-2101-521.51-09		GRAINGER	49.60
	US BANK - PCARD	100-2101-521.56-02		CITY OF GREEN BAY	5.10
	US BANK - PCARD	100-2101-521.56-02		HYATT REGENCY GREEN BAY	384.00
	US BANK - PCARD	100-2101-521.60-02		ULINE *SHIP SUPPLIES	122.36
	US BANK - PCARD	100-2101-521.70-01		AMZN MKTP US*RH3GD26V3	178.26
	US BANK - PCARD	100-2101-521.70-01		AMZN MKTP US*169DS4ZU3	25.49
	US BANK - PCARD	100-2101-521.70-01		AMZN MKTP US*9368E2443	37.52
				AXON	
	US BANK - PCARD US BANK - PCARD	100-2107-521.51-05		RAY O HERRON CO INC	469.50
		100-2107-521.51-05 100-2107-521.51-09			245.49
	US BANK - PCARD			BED BATH & BEYOND #402	21.58
	US BANK - PCARD	100-2107-521.51-09		SVDP WAUKESHA	35.2
	US BANK - PCARD	100-2107-521.51-09		ST VINCENT DE PAUL GREENF	23.5
	US BANK - PCARD	100-2107-521.51-09		TARGET 00021998	66.00
	US BANK - PCARD	100-2107-521.57-02		NATIONAL ASSOCIATION OF S	520.00
	US BANK - PCARD	100-2107-521.57-02		FVTC STUDENT FINANCE	705.0
	US BANK - PCARD	100-2107-521.60-01		WALGREENS #3882	21.4
	US BANK - PCARD	100-2107-521.60-01		ULINE *SHIP SUPPLIES	81.00
	US BANK - PCARD	100-2107-521.60-01		STREICHER'S MO	6,702.2
	US BANK - PCARD US BANK - PCARD	100-2110-521.51-06 100-2110-521.51-06		AMZN MKTP US*W13JS0TN3 AMZN MKTP US*N46X39PH3	187.50 247.52

Check#	Vendor	GL Account F	Proj No	Description	Amount
592	US BANK - PCARD	100-2110-521.51-06		NASSCO INC.	510.80
	US BANK - PCARD	100-2114-521.51-03		EVIDENT INC	887.65
	US BANK - PCARD	100-2201-522.44-01		AMZN MKTP US*0B4SO9VX3	29.98
	US BANK - PCARD	100-2201-522.44-03		MILWAUKEE POWERSPORTS	112.98
	US BANK - PCARD	100-2201-522.44-03		AMZN MKTP US*NS5A93FW3	42.67
	US BANK - PCARD	100-2201-522.44-04		CDW GOVT #CF51076	90.05
	US BANK - PCARD	100-2201-522.44-04		APPLE.COM/US	51.70
	US BANK - PCARD	100-2201-522.51-04		COSTCO WHSE #1212	508.45
	US BANK - PCARD	100-2201-522.51-04		NASSCO INC.	381.40
	US BANK - PCARD	100-2201-522.51-04		STARBUCKS 800-782-7282	11.02
	US BANK - PCARD	100-2201-522.51-04		WM SUPERCENTER #5697	283.30
	US BANK - PCARD	100-2201-522.51-06		FASTENAL COMPANY 01WIGOV	89.21
	US BANK - PCARD	100-2201-522.51-06		AMZN MKTP US*Z71FF1MF3	74.20
	US BANK - PCARD	100-2201-522.51-06		NASSCO INC.	1,366.22
	US BANK - PCARD	100-2201-522.51-07		NASSCO INC.	50.96
	US BANK - PCARD	100-2201-522.51-08		FASTENAL COMPANY 01WIGOV	41.40
	US BANK - PCARD	100-2201-522.51-11		AMZN MKTP US*2N1UU8DP3	65.97
	US BANK - PCARD	100-2201-522.52-01		MILWAUKEE JOURNAL	14.99
	US BANK - PCARD	100-2201-522.53-27		AMZN MKTP US*YS8FK31U3	37.38
	US BANK - PCARD	100-2201-522.53-27		AMZN MKTP US*1G6G96GI3	20.98
	US BANK - PCARD	100-2201-522.53-27		AMZN MKTP US*UE4TC3QW3	435.21
	US BANK - PCARD	100-2201-522.53-27		AMZN MKTP US*8Z4CL93A3	267.98
	US BANK - PCARD	100-2201-522.53-27		AMZN MKTP US*DI7ZM2QH3	224.98
	US BANK - PCARD	100-2201-522.53-27		AMZN MKTP US*5I1953HY3	7.58
	US BANK - PCARD	100-2201-522.53-27		AMZN MKTP US*5N9702WX3	27.98
	US BANK - PCARD	100-2201-522.53-41		AMZN MKTP US*E15LN04Q3	76.99
	US BANK - PCARD	100-2201-522.57-01		AMERICAN HEART SHOPCPR	17.00
	US BANK - PCARD	100-2201-522.57-01		CENTER FOR PUBLIC SAFETY	174.95
	US BANK - PCARD	100-2501-515.51-02		AMZN MKTP US*Z00JV5VV3 AM	4.99
	US BANK - PCARD	100-2501-515.51-02		AMAZON.COM*IG9VT37P3 AMZN	45.51
	US BANK - PCARD	100-2501-515.57-01		GOVERNMENT FINANCE OFFIC	150.00
	US BANK - PCARD	100-2501-515.57-02		LOCAL GOVERNMENT EDUCATIO	299.00
	US BANK - PCARD	100-3001-541.51-02		AMZN MKTP US*6D3YX2AT3	56.00
	US BANK - PCARD	100-3001-541.51-02		AMZN MKTP US*1R6IC1JG3	54.75
	US BANK - PCARD	100-3001-541.51-06		AMZN MKTP US*R920F4823	23.40
	US BANK - PCARD	100-3001-541.51-06		AMZN MKTP US*1R6IC1JG3	213.76
	US BANK - PCARD	100-3001-541.51-06		AMZN MKTP US*7Q17U44G3	15.88
	US BANK - PCARD	100-3003-541.53-41		AMZN MKTP US*G58TD6JO3	23.00
	US BANK - PCARD	100-3004-541.53-40		AMZN MKTP US*569LT3ME3	54.32
	US BANK - PCARD	100-3004-541.57-01		NATIONAL ENVIRONMENTAL HE	100.00
	US BANK - PCARD	100-3004-541.57-02		MLAIC TRAIN	1,540.00
	US BANK - PCARD	100-3101-565.51-02		OFFICEMAX/DEPOT 6175	91.54
	US BANK - PCARD	100-3101-565.70-01		AMZN MKTP US*3G0PY6FI3	421.99
	US BANK - PCARD	100-3101-565.70-01		AMZN MKTP US*2E4FQ87Q3	99.70
	US BANK - PCARD	100-3401-544.30-04		SQ *HUFF-N-PUFF FITNESS R	1.00
	US BANK - PCARD	100-3401-544.51-02		AMAZON.COM*JA7200ED3 AMZN	15.50
	US BANK - PCARD	100-3401-544.51-06		AMZN MKTP US*LQ7NE4YT3	34.75
	US BANK - PCARD	100-3401-544.51-06		AMAZON.COM*TQ1AK0VU3	25.94
	US BANK - PCARD	100-3401-544.51-06		AMZN MKTP US*4X6A50HQ3	19.98
	US BANK - PCARD	100-3501-555.51-01		USPS PO 5687650214	6.48
	US BANK - PCARD	100-3501-555.51-02		AMZN MKTP US*1R4F64Z23	32.99
	US BANK - PCARD	100-3501-555.51-02		DEMCO INC	186.80
	US BANK - PCARD	100-3501-555.51-02		AMAZON.COM*8M6B93I03	26.97
	US BANK - PCARD	100-3501-555.51-02		AMZN MKTP US	(65.98
	US BANK - PCARD	100-3501-555.51-02		AMZN MKTP US*4Y9AU1153	32.99
					255.00
	US BANK - PCARD	100-3501-555.57-01		WISCONSIN LIBRARY ASSOCIA	
	US BANK - PCARD	100-3501-555.70-01		SAN-A-CARE	2,588.24
	US BANK - PCARD	100-3501-555.70-01		NASSCO INC.	796.59
	US BANK - PCARD	100-3502-555.52-21		BAKER & TAYLOR - BOOKS	910.46
	US BANK - PCARD	100-3502-555.52-23		BAKER & TAYLOR - BOOKS	463.87
	US BANK - PCARD	100-3502-555.52-28		AMZN MKTP US*YM2493IF3	9.99
	US BANK - PCARD	100-3502-555.52-28		BAKER & TAYLOR - BOOKS	6,185.95
		466 6866 5		DALCED A TANCOS DOCUME	
	US BANK - PCARD US BANK - PCARD	100-3502-555.52-30 100-3502-555.52-31		BAKER & TAYLOR - BOOKS HGTV MAGAZINE	282.03 34.97

Check#	Vendor	GL Account	Proj No	Description	Amount
592	US BANK - PCARD	100-3502-555.52-36		CAMPAIGNMONITOR	24.65
	US BANK - PCARD	100-3502-555.52-38		BAKER & TAYLOR - BOOKS	3,473.65
	US BANK - PCARD	100-3502-555.52-40		BAKER & TAYLOR - BOOKS	24.54
	US BANK - PCARD	100-3502-555.52-45		BAKER & TAYLOR - BOOKS	45.93
	US BANK - PCARD	100-3502-555.52-48		BAKER & TAYLOR - BOOKS	2,568.4
	US BANK - PCARD	100-3502-555.52-57		BAKER & TAYLOR - BOOKS	185.8
	US BANK - PCARD	100-3504-555.51-02		DEMCO INC	893.2
	US BANK - PCARD	100-3506-555.51-09		PICK N SAVE #847	137.3
	US BANK - PCARD	100-3506-555.51-09		AMZN MKTP US*YI93L63R3	8.9
	US BANK - PCARD	100-3506-555.51-09		AMZN MKTP US*YM2493IF3	21.3
	US BANK - PCARD	100-3506-555.51-09		WALMART.COM AA	48.0
	US BANK - PCARD	100-3506-555.51-09		DOLLAR TREE	22.5
	US BANK - PCARD	100-3506-555.51-09		DOLLAR TREE, INC.	41.9
	US BANK - PCARD	100-3506-555.51-09		OTC BRANDS INC	73.9
	US BANK - PCARD	100-3506-555.51-09		TARGET.COM *	10.6
	US BANK - PCARD	100-3506-555.51-09		AMZN MKTP US*7K9V29RC3	7.3
	US BANK - PCARD	100-3506-555.51-09		AMZN MKTP US*QP6SV5E33	31.9
	US BANK - PCARD	100-3506-555.51-09		AMZN MKTP US*263H86Y43	34.9
	US BANK - PCARD	100-3507-555.51-06		JETZ 4525	10.0
	US BANK - PCARD	100-3507-555.51-06		SAN-A-CARE	102.6
	US BANK - PCARD	100-3507-555.51-06		NASSCO INC.	808.0
	US BANK - PCARD	100-4101-533.44-08		FERGUSON ENT #1020	3.5
	US BANK - PCARD	100-4101-533.44-08		MARK'S PLUMBING PARTS	65.7
	US BANK - PCARD	100-4101-533.44-08		MENARDS WEST ALLIS WI	157.2
	US BANK - PCARD	100-4101-533.44-08		HAJOCA ABLE DIST 353	72.9
	US BANK - PCARD	100-4101-533.44-08		THE HOME DEPOT 4902	83.8
	US BANK - PCARD	100-4101-533.51-09		AMZN MKTP US*9W5Q136Z3	96.0
	US BANK - PCARD	100-4101-533.53-02		MENARDS WEST ALLIS WI	21.9
	US BANK - PCARD	100-4101-533.53-02		MENARDS WEST MILWAUKEE WI	27.9
	US BANK - PCARD	100-4101-533.53-02		JOE WILDE COMPANY, LLC	26.0
	US BANK - PCARD	100-4101-533.53-02		DC PACE/NORMS DOOR SVC	199.0
	US BANK - PCARD	100-4101-533.53-02		BUILDERS HARDWARE AND HOL	485.8
	US BANK - PCARD	100-4101-533.53-02		AMZN MKTP US*0B80I5BL3	25.4
	US BANK - PCARD	100-4101-533.53-02		FLAG CENTER	56.0
					175.0
	US BANK - PCARD	100-4101-533.53-02		ARO LOCK & DOOR MILW	
	US BANK - PCARD	100-4118-531.51-09		RADIOBOSS	526.9
	US BANK - PCARD	100-4118-531.53-02		AMZN MKTP US*1E1V63I13	201.0
	US BANK - PCARD	100-4118-531.59-02		HI-LINE 7813	115.9
	US BANK - PCARD	100-4118-531.59-02		UPS*1ZE703Y90395361983	19.7
	US BANK - PCARD	100-4201-535.51-02		AMZN MKTP US*699VY85J3	12.4
	US BANK - PCARD	100-4218-531.51-02		AMZN MKTP US*PX1KW9UJ3	34.3
	US BANK - PCARD	100-4218-531.56-02		APWA - CHAPTERS	80.0
	US BANK - PCARD	100-4301-533.44-08		L&R LAWN EQUIPMENT & REP	15.7
	US BANK - PCARD	100-4301-533.51-09		SPRINKLER WAREHOUSE	449.0
	US BANK - PCARD	100-4301-533.51-09		SAFETY PLAY	108.0
	US BANK - PCARD	100-4301-533.51-09		ELLIOTT ACE HDWE	38.4
	US BANK - PCARD	100-4301-533.51-09		MENARDS WEST MILWAUKEE WI	109.5
	US BANK - PCARD	100-4301-533.53-02		LIESENER SOILS	390.0
	US BANK - PCARD	100-4301-533.53-02		CERTIFIED PRODUCTS II	4,541.0
	US BANK - PCARD	100-4401-533.51-09		AMZN MKTP US*KN6NF3SD3	53.4
	US BANK - PCARD	100-4401-533.64-03		UPS*BILLING CENTER	71.9
	US BANK - PCARD	100-4601-533.51-02		AMZN MKTP US*DN4LY1WN3	25.6
	US BANK - PCARD	100-4601-533.51-09		AMZN MKTP US*B00ZR37I3	93.9
	US BANK - PCARD	100-4601-533.58-01		DSPS E SERVICE FEE REN	1.1
	US BANK - PCARD	100-4601-533.58-01		WI DSPS LICENSURE	55.0
	US BANK - PCARD	100-5002-517.51-09		WISCONSIN STATE FAIR	134.0
	US BANK - PCARD	100-5007-552.51-09		4IMPRINT, INC	567.1
	US BANK - PCARD	100-5212-517.30-04	WA0101		456.0
	US BANK - PCARD			AURORA PATIENT PAYMENT	1,605.0
	US BANK - PCARD			AURORA PATIENT PAYMENT	475.0
	US BANK - PCARD	100-5212-517.30-04			62.0
					296.0
		100-2717-217-30-04	vv <del>/\4</del> IU	AURORA PATIENT PAYMENT	∠90.0
	US BANK - PCARD			ALIDODA DATICALE DAVAJOALE	F00.0
	US BANK - PCARD US BANK - PCARD	100-5212-517.30-04 100-8813-517.30-04		AURORA PATIENT PAYMENT ZOOM.US 888-799-9666	566.0 199.9

Check#	Vendor	GL Account	Proj No	Description	Amount
30592	US BANK - PCARD	201-5101-517.54-03		QUAD GRAPHICS INC	2,350.00
	US BANK - PCARD	206-0601-544.64-05		SQ *PETE'S POPS	291.50
	US BANK - PCARD	206-0601-544.64-05		SPECTRUM	12.23
	US BANK - PCARD	206-0601-544.64-05		WWW.MPLC.ORG	378.78
	US BANK - PCARD	207-0612-544.51-09		PICK N SAVE #847	51.23
	US BANK - PCARD	215-0801-521.64-05		FEIN BROTHERS	789.14
	US BANK - PCARD	217-0901-522.64-05	FR0005	AMZN MKTP US*YX2FC4GF3	87.08
	US BANK - PCARD	220-7522-563.31-02	C22202	THE HOME DEPOT #4902	149.00
	US BANK - PCARD	220-7522-563.51-09	C22218	ZOOM.US 888-799-9666	14.99
	US BANK - PCARD	220-7533-563.31-02	C22301	OFFICEMAX/DEPOT 6869	45.00
	US BANK - PCARD	222-7601-563.30-04		DOJ EPAY RECORDS CHECK	35.00
	US BANK - PCARD	222-7601-563.31-02		JIMMY JOHNS - 1495 - ECOM	62.8
	US BANK - PCARD	222-7601-563.51-02		OFFICEMAX/DEPOT 6869	26.8
	US BANK - PCARD	222-7601-563.56-02		LAKELAWN RESORT ROOMS	131.00
	US BANK - PCARD	224-7701-563.51-02		OFFICEMAX/DEPOT 6869	45.00
	US BANK - PCARD	240-7904-542.31-02	H22004	VISTAPRINT	268.46
	US BANK - PCARD	240-7904-542.51-02		AMZN MKTP US*JW0IY3M03	193.36
	US BANK - PCARD	240-7904-542.51-02		AMZN MKTP US*7M43S1KC3	90.04
	US BANK - PCARD	240-7904-542.51-02		AMZN MKTP US*G26Q18513	231.9
	US BANK - PCARD	240-7904-542.52-02		AMZN MKTP US*IT7YJ54L3	17.75
	US BANK - PCARD	240-7911-542.31-02		SIGNUPGENIUS	29.99
	US BANK - PCARD	240-7936-542.51-09		4IMPRINT, INC	156.19
	US BANK - PCARD			,	
		240-7936-542.51-09		CERMAK MILWAUKEE  AMZN MKTP US*QQ8987K23	5,000.00
	US BANK - PCARD	240-7937-542.53-41			55.47
	US BANK - PCARD	240-7937-542.53-41		AMZN MKTP US*CA5MC3RF3	453.56
	US BANK - PCARD	240-7937-542.53-41		AMZN MKTP US*569LT3ME3	72.15
	US BANK - PCARD	255-8101-521.30-04		STAMPS.COM	17.99
	US BANK - PCARD	255-8101-521.30-04		AMAZON WEB SERVICES	10.06
	US BANK - PCARD	255-8101-521.51-09		OFFICEMAX/DEPOT 6869	186.77
	US BANK - PCARD	255-8101-521.51-09		OFFICE DEPOT #141	0.00
	US BANK - PCARD	257-5701-517.51-09	SP0003	IN *GRAPHIC INNOVATIONS,	75.00
	US BANK - PCARD	258-3102-565.51-04		SQ *ALPHONSO'S THE ORIGIN	518.97
	US BANK - PCARD	258-3102-565.51-04		KINDLY COFFEE	8.45
	US BANK - PCARD	258-3102-565.51-04		OKC CONVENTION CNTR F&B	9.00
	US BANK - PCARD	258-3102-565.51-04		CAMINO BAR WEST ALLIS	118.0
	US BANK - PCARD	258-3102-565.51-04		CVS/PHARMACY #08765	48.54
	US BANK - PCARD	258-3102-565.56-02		SQ *MUSTANSAR LODHI	41.70
	US BANK - PCARD	258-3102-565.56-02		ZTL*CARL&APOS S TAXI/SHUT	39.00
	US BANK - PCARD	258-3102-565.56-02		UNITED 0161598640417	35.00
	US BANK - PCARD	258-3102-565.56-02		HOLIDAY INN EXPRESS OKC	521.41
	US BANK - PCARD	258-3102-565.56-02		UNITED 0161599150752	35.00
	US BANK - PCARD	258-3102-565.56-02		UNITED 0169996074617	18.00
	US BANK - PCARD	258-3102-565.56-02		UNITED 0167827757637	755.20
	US BANK - PCARD	258-3102-565.57-01		COMMERCIAL ASSOC OF REALT	750.00
	US BANK - PCARD	258-3102-565.57-02		WEDA	377.00
	US BANK - PCARD	258-3102-565.57-02		WWBIC	1,000.00
	US BANK - PCARD	258-3102-565.57-02		ICMA ONLINE	200.00
	US BANK - PCARD	260-8201-517.30-04		BUNNY STUDIO BUNNY STU	660.00
	US BANK - PCARD	260-8201-517.32-01		SPROUT SOCIAL, INC	323.00
	US BANK - PCARD	260-8201-517.54-03		FACEBK *R7AGYFTRY2	349.2
	US BANK - PCARD	260-8201-517.57-01		3CMA ONLIN* INV-1832	845.0
	US BANK - PCARD	260-8202-517.32-01		RISEVISION	31.50
	US BANK - PCARD	260-8202-517.32-01		ADOBE ACROPRO SUBS	222.5
	US BANK - PCARD	260-8202-517.32-01		LUMEN5.COM	79.0
	US BANK - PCARD	260-8202-517.32-01		WWW.TABLEGROUP.COM	25.00
	US BANK - PCARD	260-8202-517.32-01		STK*SHUTTERSTOCK	209.9
	US BANK - PCARD	260-8202-517.32-01		MAILCHIMP	97.9
	US BANK - PCARD	260-8202-517.32-01		DNH*GODADDY.COM	21.1
	US BANK - PCARD	260-8202-517.51-02		WESTERN STATES ENVELOPE	447.9
	US BANK - PCARD	260-8202-517.51-09		GAN*NEWSPAPERSUBSCRIPT	7.9
	US BANK - PCARD	263-5001-517.51-09		MARCOS PIZZA - 3516	48.2
	US BANK - PCARD	266-8350-522.70-03		SP H6 TACTICAL INC	454.70
	US BANK - PCARD	397-6307-563.31-67		OFFICEMAX/DEPOT 6869	45.1
	US BANK - PCARD	501-2602-537.44-51		HAJOCA ABLE DIST 353	7.96
	US BANK - PCARD	501-2706-537.44-54		TEAMVIEWER.COM	644.61

Check#	Vendor	GL Account	Proj No	Description	Amount
30592	US BANK - PCARD	501-2706-537.44-54		BATTERIES PLUS #0546	47.54
	US BANK - PCARD	501-2706-537.44-54		FERGUSON ENT #1020	54.19
	US BANK - PCARD	501-2706-537.44-54		MARK'S PLUMBING PARTS	316.01
	US BANK - PCARD	501-2706-537.44-54		AMAZON.COM*4V0S64PS3 AMZN	50.12
	US BANK - PCARD	501-2709-537.44-59		HAJOCA ABLE DIST 353	511.84
	US BANK - PCARD	501-2802-537.32-01		TIMETAP	39.95
	US BANK - PCARD	501-2901-537.51-02		AMZN MKTP US*I33UZ1P53	65.37
	US BANK - PCARD	501-2901-537.51-02		AMAZON.COM*H74CX36C3	30.38
	US BANK - PCARD	501-2901-537.51-06		THE LIGHTING SOURCE LL	157.96
	US BANK - PCARD	501-2901-537.51-08		ELLIOTT ACE HDWE	29.29
	US BANK - PCARD	501-2901-537.51-08		THE HOME DEPOT #4902	19.92
	US BANK - PCARD	501-2901-537.51-08		EGELHOFF LAWNMOWER SERVIC	50.20
	US BANK - PCARD	501-2901-537.57-02		WIAWWA	420.00
	US BANK - PCARD	501-2901-537.57-02		UWCC REGISTRATIONS	295.00
	US BANK - PCARD	501-2901-537.60-02		THE HOME DEPOT 4902	97.00
	US BANK - PCARD	510-3801-536.53-02		AMZN MKTP US*699VY85J3	47.65
	US BANK - PCARD	550-4233-535.51-09		AMZN MKTP US*KN6NF3SD3	59.44
	US BANK - PCARD	550-4233-535.51-09		STRIPE TERMINAL	136.00
0592 - Summary					
09/10/2022 - Summary					

#### Payment Date: 09/16/2022

Check#	Vendor	GL Account	Proj No	Description	Amount	
30585	BERKSHIRE HATHAWAY HOMESERVICES	223-7602-563.43-03		HAPRENT-9-22	374.00	
30585 - 8	Summary				374.00	
30586	BURNHAM HILL APTS	226-7605-563.43-08		HAPRENT-9-22	825.00	
30586 - 5	Summary				825.00	
30587	ELITE PROPERTIES INC	226-7605-563.43-08		HAPRENT-9-22	283.00	
30587 - 8	Summary				283.00	
30588	HUBINGER, ROBERT	223-7602-563.43-03		HAPRENT-9-22	974.00	
30588 - 5	Summary				974.00	
30589	K.B. CO INVESTMENTS	226-7605-563.43-08		HAPRENT-9-22	242.00	
30589 - 5	Summary				242.00	
30590	METROPOLITAN ASSOCIATES	223-7602-563.43-03		HAPRENT-9-22	1,618.00	
30590 - 8	Summary				1,618.00	
09/16/202	09/16/2022 - Summary					

#### Payment Date: 09/21/2022

Check#	Vendor	GL Account	Proj No	Description	Amount	
30593	COREY OIL LTD	100-0000-141.01-00		PO NUM 144791	1,609.00	
30593 - S	Gummary				1,609.00	
30594	FUEL SYSTEMS INC	100-0000-141.01-00		PO# 144797	91.26	
	FUEL SYSTEMS INC	100-0000-141.01-00		PO NUM 144797	2,312.36	
30594 - S	Summary				2,403.62	
30595	GRAINGER	100-0000-141.01-00		PO NUM 144798	628.75	
30595 - S	Gummary				628.75	
30596	HUMPHREY SERVICE PARTS INC	100-0000-141.01-00		PO NUM 144800	703.41	
	HUMPHREY SERVICE PARTS INC	100-4218-531.44-08		Core Credit	(68.22)	
30596 - S	Summary				635.19	
30597	LOCAL 342 - CONDUIT FUND	100-0000-202.08-00		PAYROLL SUMMARY	440.00	
30597 - S	Gummary				440.00	
30598	NASSCO INC	100-0000-141.01-00		PO NUM 144803	310.95	
30598 - S	Gummary				310.95	
30599	AB DATA	501-2802-537.51-01		WTR STATEMENT PLUS INSERT	376.11	
	AB DATA	510-3803-536.51-01		WATER UTILITY STATEMENT	302.09	
	AB DATA	540-1807-538.51-01		WATER UTILITY STATEMENT	302.09	
	AB DATA	550-4233-535.51-01		WATER UTILITY STATEMENT	302.09	
30599 - S	30599 - Summary					
30600	ALBRECHT, SCOTT	255-8101-521.56-03	121548	Green Bay travel	457.26	

		Осртспівст			
Check#		GL Account	Proj No	Description	Amount
	Summary				457.26
30601	ARING EQUIPMENT COMPANY INC	100-4218-531.44-08		Repair Parts	734.32
	Summary			1	734.32
30602	BOHN, JAMES	255-8101-521.56-03	122534	Boise travel	1,639.78
	Summary				1,639.78
30603	COREY OIL LTD	100-2201-522.44-03		(2) CS WINDSHIELD WASH	36.50
	COREY OIL LTD	100-2201-522.53-01		(3) CASES CASTROL OIL	356.46
	Summary				392.96
30604	DZIEKAN, JAMES	100-5212-517.30-04		DPW Safety Shoe Reimb.	49.48
	Summary				49.48
30605	ELECTION SYSTEMS & SOFTWARE INC	100-1502-514.32-01		Elect Service Contracts	8,661.25
30605 -	Summary				8,661.25
30606	GRAINGER	100-4101-533.60-02		safety labels for ladders	50.15
30606 -	Summary				
30607	HOFFMAN, JAMES	255-8101-521.56-03	122538	August, 2022 mileage	341.25
30607 -	Summary				341.25
30608	HUMPHREY SERVICE PARTS INC	100-4201-535.44-08		Repair Parts	339.37
	HUMPHREY SERVICE PARTS INC	100-4218-531.44-08		Repair Parts	68.09
30608 -	Summary				407.46
30609	JANCZAK, STEVEN	100-5212-517.30-04		DPW Safety Shoe Reimb.	126.95
30609 -	Summary				126.95
30610	LEUNG, FRANK	100-4601-533.14-10		Franks August Mileage	85.63
	LEUNG, FRANK	100-4601-533.14-10		Franks July Mileage	38.13
30610 -	Summary				123.76
30611	LINCOLN CONTRACTORS SUPPLY INC	100-4218-531.44-08		Repair Parts	65.00
	Summary	100 1210 00 1111 00		, repair raise	65.00
30612	N & S TOWING INC	100-2101-521.30-04		towed acura tsx	274.00
00012	N & S TOWING INC	100-2101-521.30-04		towed buick lacrosse	125.00
	N & S TOWING INC	100-2101-521.30-04		towed chevy silverado	140.00
	N & S TOWING INC	100-2101-521.30-04		towed jetta	77.00
	N & S TOWING INC	100-2101-521.30-04		towed kia sportage	228.00
	N & S TOWING INC	100-2101-521.30-04		towed audi	235.00
	N & S TOWING INC	100-2101-521.30-04		towed dodge ram	140.00
30612 -	Summary				1,219.00
30613	NELSON, LINSEY	255-8101-521.56-03	122538	August, 2022 mileage	380.00
30613 -	Summary				380.00
30614	NELTON, BETH	240-7904-542.51-01	H22047	NERI MAILING JULY	199.10
	NELTON, BETH	240-7904-542.51-01	H22047	NERI MAILING AUGUST	331.41
30614 -	Summary				530.51
30615	PALEN, TIMOTHY	100-1101-517.14-10		TP Mileage July-Aug	73.50
30615 -	Summary				73.50
30616	RUTTER, FRED	255-8101-521.56-03	122538	Denver travel	2,326.08
30616 -	Summary				2,326.08
30617	SANFILIPPO, JAMES	255-8101-521.56-03	122534	EB meeting in MN	651.60
	Summary			···	651.60
30618	SCHLOSS, PATRICK	258-3102-565.56-02		8/16-8/19 - US EPA	170.55
	Summary	200 0102-000.00-02		5, 10-0, 10 - 00 El A	170.55
		100 4604 522 44 42		August Mileage	
30619	SCHWARTZ, DAN	100-4601-533.14-10		August Mileage	65.38
	Summary	400 4040 504 50 33		OF Condition with	65.38
30620	SHERWIN INDUSTRIES INC	100-4218-531.53-02		S5 - Sand hot mix	546.75
20000	SHERWIN INDUSTRIES INC	501-2707-537.53-08		S5 - Sand hot mix	211.95
	Summary				758.70
30621	STEALTH PARTNER GROUP, LLC	602-9101-517.21-60		Sept Stop Loss premium	78,299.60
	Summary				78,299.60
30622	THOMAS, MELISSA	100-3003-541.56-01		MADISON STI CLINIC TRAV	95.00
30622 -	Summary				95.00
30623	WE ENERGIES	100-2110-521.41-04		1545 S 69 Elec	520.41
	WE ENERGIES	100-2110-521.41-05		1545 S 69 Gas	10.23

Check#	Vendor	GL Account	Proj No	Description	Amount
30623	WE ENERGIES	100-2201-522.41-04		FIRE ADMIN/ELECTRIC BILL	2,440.81
30623	WE ENERGIES	100-2201-522.41-04		2040 S 67 PI	2,685.70
	WE ENERGIES	100-2201-522.41-05		STATION 61/GAS BILLING	166.83
	WE ENERGIES	100-2201-522.41-05		FIRE ADMIN/GAS BILL	78.36
	WE ENERGIES	100-2201-522.41-05		2040 S 67 Gas	150.99
	WE ENERGIES	100-3001-541.41-04		7120 W Natl	1,204.75
	WE ENERGIES	100-3001-541.41-05		7120 W Natl	59.34
	WE ENERGIES	100-3401-544.41-04		7001 W Natl	954.22
	WE ENERGIES	100-3401-544.41-05		7001 W Natl	75.31
	WE ENERGIES	100-3507-555.41-04		7421 W Natl Elec	71.21
	WE ENERGIES	100-3507-555.41-04		7421 W Natl	5,110.74
	WE ENERGIES	100-3507-555.41-05		7421 W Natl	232.93
	WE ENERGIES	100-4101-533.41-04		8435 W Natl	38.09
	WE ENERGIES	100-4101-533.41-04		6300 McGeoch Elec	50.99
				1530 S 62 Elec	689.89
	WE ENERGIES	100-4101-533.41-04			
	WE ENERGIES	100-4101-533.41-04		Group Bill	4,405.52
	WE ENERGIES	100-4101-533.41-04		Park Burnham St	30.19
	WE ENERGIES	100-4101-533.41-04		2651 S 72	54.24
	WE ENERGIES	100-4101-533.41-04		1000 S 72	83.97
	WE ENERGIES	100-4101-533.41-04		1718 S 84 ST	93.96
	WE ENERGIES	100-4101-533.41-04		7525 W Greenfield	6,599.72
	WE ENERGIES	100-4101-533.41-04		1647 S 76	21.24
	WE ENERGIES	100-4101-533.41-04		8405 W Natl	82.37
	WE ENERGIES	100-4101-533.41-05		1530 S 62 Gas	23.75
	WE ENERGIES	100-4101-533.41-05		6200 W Beloit Rd.	10.89
	WE ENERGIES	100-4101-533.41-05		8405 W Natl	24.65
	WE ENERGIES	100-4101-533.41-05		1000 S 72	11.56
	WE ENERGIES	100-4101-533.41-05		6300 W McGeoch Gas	284.67
	WE ENERGIES	100-4101-533.41-05		8435 W Natl	9.57
	WE ENERGIES	100-4101-533.41-05		City Hall	34.59
	WE ENERGIES	100-4118-531.41-04		1425 S 71	24.56
	WE ENERGIES	100-4118-531.41-04		6991 W Orchard	33.95
	WE ENERGIES	100-4118-531.41-04		57 and Mineral	132.43
	WE ENERGIES	100-4118-531.41-04		6133 W Mitchell St Light	203.94
	WE ENERGIES	100-4118-531.41-04		Group Bill Elec	3,778.97
	WE ENERGIES	100-4118-531.41-04		76th and Natl	107.92
	WE ENERGIES	100-4118-531.41-04		Group Lighting	15,888.89
	WE ENERGIES	100-4118-531.41-04		2700 S 84 St	68.46
	WE ENERGIES WE ENERGIES	100-4118-531.41-04			77.13
				1490 S 85 ST	21.66
	WE ENERGIES	100-4118-531.41-04		1426 S 74 St	
	WE ENERGIES	100-4118-531.41-04		2307 S 92 St	24.27
	WE ENERGIES	100-4118-531.41-04		Lighting	355.66
	WE ENERGIES	100-4118-531.41-04		5822 W Lapham	130.20
	WE ENERGIES	100-4118-531.41-04		1422 S 73	47.38
	WE ENERGIES	100-5007-552.41-04		1559 S 65 St.	272.26
	WE ENERGIES	305-6606-563.31-02		6426 W Greenfield	48.16
	WE ENERGIES	305-6606-563.31-02		6424 W Greenfield	16.25
	WE ENERGIES	501-2601-537.41-04		Group Bill	12,802.07
	WE ENERGIES	501-2601-537.41-04		2009 S 84 St	101.54
	WE ENERGIES	510-3801-536.41-04		7012 Burnham	24.56
	WE ENERGIES	540-1801-538.41-04		2179 S 111	316.68
	WE ENERGIES	540-1801-538.41-05		2179 S 111	22.85
0623 - 5	Summary				60,811.48
	<u> </u>	400 2402 524 50 04		Dines Evens Mike Weignight	
0624	WEISNICHT, MICHAEL	100-2402-524.58-01		Plmg Exam-Mike Weisnicht	25.50
	WEISNICHT, MICHAEL	100-2402-524.58-01		Plmg Cert-Mike Weisnicht	39.95
0624 - 5	Summary				65.45
85861	AFLAC	100-0000-202.14-01		PAYROLL SUMMARY	54.77
858 <u>61</u> -	Summary				54.77
85862	AIRGAS USA LLC	100-0000-141.01-00		PO# 144784	152.12
00002	AIRGAS USA LLC	100-0000-141.01-00		PO NUM 144784	42.05
		100-0000-141.01-00		FONUIVI 144704	
85862 -	Summary				194.17
85863	BADGER METER INC	501-0000-141.01-00		PO NUM 144787	4,436.08
8586 <u>3 -</u>	Summary				4,436.08
85864	CABLECOM LLC	255-8101-521.70-01 I	120549	PO# 144948	56,556.49
30007		250 0101 021.70-01		. = "	55,000.40

Check#	Vendor	GL Account	Proj No	Description	Amount
185864	CABLECOM LLC	255-8101-521.70-01	I21549	BLD MNT,INSTALLATION&REPA	1,409.58
185864 -	Summary				57,966.07
185865	CE FARMS	100-5007-552.38-01		SEPTEMBER SNAP TOKENS	59.00
	CE FARMS	100-5007-552.38-02		SEPTEMBER MMM COUPONS	87.00
185865 -	Summary				146.00
185866	CENTGRAF FARMS	100-5007-552.38-01		SEPTEMBER SNAP TOKENS	65.00
	CENTGRAF FARMS	100-5007-552.38-02		SEPTEMBER MMM COUPONS	61.00
185866 -	Summary				126.00
185867	CINDY'S GREENHOUSE AND FRESH	100-5007-552.38-01		SEPTEMBER SNAP TOKENS	493.00
	CINDY'S GREENHOUSE AND FRESH	100-5007-552.38-02		SEPTEMBER MMM COUPONS	548.00
185867 -	Summary				1,041.00
	CON-COR COMPANY INC	100-0000-141.01-00		PO NUM 144788	446.50
	Summary				446.50
	CORE AND MAIN	501-0000-141.01-00		PO NUM 144789	4,567.56
	Summary	301-0000-141.01-00		FO NOW 144709	4,567.56
		255 0404 524 70 04	100504	ELIDALITUDE, OFFICE	
	CREATIVE BUSINESS INTERIORS INC	255-8101-521.70-01	120534	FURNITURE: OFFICE	93,146.91
	Summary				93,146.91
	DOBBERSTEIN LAW FIRM, LLC	100-0000-202.07-00		B TAKACH #2010SC004072	20.89
185871 -	Summary				20.89
185872	EICKSTEDT PRODUCE LLC	100-5007-552.38-01		SEPTEMBER SNAP TOKENS	22.00
	EICKSTEDT PRODUCE LLC	100-5007-552.38-02		SEPTEMBER MMM COUPONS	30.00
185872 -	Summary				52.00
185873	ERTL, JOSEPH	100-5007-552.38-01		SEPTEMBER SNAP TOKENS	251.00
	ERTL, JOSEPH	100-5007-552.38-02		SEPTEMBER MMM COUPONS	124.00
185873 -	Summary				375.00
185874	ETNA SUPPLY	501-0000-141.01-00		PO NUM 144793	653.40
185874 -	Summary				653.40
185875	FACTORY MOTOR PARTS CO	100-0000-141.01-00		PO NUM 144794	1,246.50
	FACTORY MOTOR PARTS CO	100-2110-521.44-03		credit sqd part	(52.44)
	FACTORY MOTOR PARTS CO	100-4501-533.44-08		Core Return	(8.00)
	FACTORY MOTOR PARTS CO	510-3801-536.44-08		Core Return	(8.00)
185875 -	Summary				1,178.06
185876	FASTENAL COMPANY	100-0000-141.01-00		PO NUM 144795	92.14
185876 -	Summary				92.14
185877	FER-LI MEATS & SAUSAGE LLC	100-5007-552.38-01		SEPTEMBER SNAP TOKENS	391.00
185877 -	Summary				391.00
	FERGUSON WATERWORKS #1476	501-0000-141.01-00		PO NUM 144796	1,242.26
185878 -	Summary				1,242.26
185879	FIRE COMPANY FUND	100-0000-202.16-00		PAYROLL SUMMARY	686.00
	Summary	100 0000 202.10 00		TATROLL GOWN, ICT	686.00
185880	FLOWER PETALS FARM	100-5007-552.38-01		SEPTEMBER SNAP TOKENS	47.00
100000	FLOWER PETALS FARM	100-5007-552.38-02		SEPTEMBER MMM COUPONS	65.00
195990 -	Summary	100-3007-332.30-02		GEL LEWIDELY WINNING COOL ONG	112.00
		400 5007 550 20 04		CEDTEMBED CAMP TOKENS	
185881	HERTHER, DAVID	100-5007-552.38-01		SEPTEMBER SNAP TOKENS SEPTEMBER MMM COUPONS	235.00 165.00
405004	HERTHER, DAVID	100-5007-552.38-02		SEFTEMBER MIMINI COOPONS	
	Summary				400.00
185882	HOEKSTRA'S MARKET & GREENHOUSE	100-5007-552.38-01 100-5007-552.38-02		SEPTEMBER SNAP TOKENS	184.00
100000	HOEKSTRA'S MARKET & GREENHOUSE	100-5007-552.38-02		SEPTEMBER MMM COUPONS	205.00
	Summary				389.00
185883	HONEY GROVE APIARIES	100-5007-552.38-01		SEPTEMBER SNAP TOKENS	76.00
	Summary				76.00
185884	JERRY'S PRODUCE LLC	100-5007-552.38-01		SEPTEMBER SNAP TOKENS	171.00
	JERRY'S PRODUCE LLC	100-5007-552.38-02		SEPTEMBER MMM COUPONS	121.00
185884 -	Summary				292.00
185885	JOHNSON'S VEGETABLES	100-5007-552.38-01		SEPTEMBER SNAP TOKENS	115.00
	JOHNSON'S VEGETABLES	100-5007-552.38-02		SEPTEMBER MMM COUPONS	114.00
185885 -	Summary				229.00
		100-0000-141.01-00		PO NUM 144801	656.44

Check#	Vendor	GL Account F	Proj No	Description	Amount
	Summary				656.44
185887	KEY CODE MEDIA	260-8201-517.70-03		SOUND SYS,COMPONENTS,&ACC	21,444.00
405007	KEY CODE MEDIA	260-8201-517.70-03		COMM&MEDIA RELATED SERV	9,475.00
	Summary	100 1101 500 00 01		DI DAMIT INIOTALI ATIONIS DEDA	30,919.00
	KOTZE CONSTRUCTION CO. INC.	100-4101-533.30-04		BLD MNT,INSTALLATION&REPA	8,410.00
	Summary	400 0000 000 00 00		DAVDOLL CUMMADV	8,410.00
	LOCAL 342	100-0000-202.08-00		PAYROLL SUMMARY	7,552.09
	Summary	540 0000 500 75 04 B	204401	DO# 444700	7,552.09
	MUSSON BROTHERS INC	510-3803-536.75-01 P	2140N	PO# 144768	115,696.70
	Summary	100 0000 111 01 00		DO NUM 444040	115,696.70
	NAPA AUTO PARTS- WEST ALLIS	100-0000-141.01-00		PO NUM 144816	189.15
	Summary	400 5005 550 00 04			189.15
	NORTH SHORE BOULANGEIE	100-5007-552.38-01		SEPTEMBER SNAP TOKENS	91.00
	Summary				91.00
185893	POLZIN FARMS	100-5007-552.38-01		SEPTEMBER SNAP TOKENS	156.00
105000	POLZIN FARMS	100-5007-552.38-02		SEPTEMBER MMM COUPONS	3.00
	Summary	100 0000 111 01 00		DO NUM 444000	159.00
	POMP'S TIRE SERVICE INC	100-0000-141.01-00		PO NUM 144806	190.00
	Summary	400 5005 550 00 04			190.00
185895	RIVER VALLEY RANGULLED	100-5007-552.38-01		SEPTEMBER SNAP TOKENS	104.00
405005	RIVER VALLEY RANCH LTD	100-5007-552.38-02		SEPTEMBER MMM COUPONS	120.00
	Summary	400 0000 444 04 00		DO NUM 445040	224.00
	RNOW INC	100-0000-141.01-00		PO NUM 145016	109.64
	Summary			1	109.64
185897	SALAMONE SUPPLIES	100-0000-141.01-00		PO NUM 144808	986.74
	Summary				986.74
185898	SILVER MOON SPRINGS LLC III	100-5007-552.38-01		SEPTEMBER SNAP TOKENS	507.00
	Summary				507.00
185899	SPELLMAN TRAILERS INC	100-0000-141.01-00		PO NUM 144811	144.33
185899 -	Summary				144.33
185900	TAPCO	100-0000-141.01-00		PO NUM 144814	484.52
185900 -	Summary				484.52
185901	TRUCK COUNTRY	100-0000-141.01-00		PO NUM 144815	397.77
185901 -	Summary				397.77
185902	VISU-SEWER INC	510-3803-536.75-01 P	2139N	CONSTRUCTION SERV, HEAVY	40,513.15
185902 -	Summary				40,513.15
185903	WAPPA-PAC	100-0000-202.15-00		PAYROLL SUMMARY	26.00
185903 -	Summary				26.00
185904	WEST ALLIS PROFESSIONAL POLICE	100-0000-202.08-00		PAYROLL SUMMARY	2,795.04
185904 -	Summary				2,795.04
185905	WESTON AND WESTON	100-5007-552.38-01		SEPTEMBER SNAP TOKENS	17.00
	WESTON AND WESTON	100-5007-552.38-02		SEPTEMBER MMM COUPONS	121.00
185905 -	Summary				138.00
185906	YANG, CHUE GE	100-5007-552.38-01		SEPTEMBER SNAP TOKENS	87.00
	YANG, CHUE GE	100-5007-552.38-02		SEPTEMBER MMM COUPONS	27.00
185906 -	Summary				114.00
185907	YANG, PANG	100-5007-552.38-01		SEPTEMBER SNAP TOKENS	71.00
	YANG, PANG	100-5007-552.38-02		SEPTEMBER MMM COUPONS	89.00
	Summary				160.00
185908	A.C.H. COAKLEY & CO, INC	100-8813-517.30-04		microfiche conversion	2,239.12
185908 -	Summary				2,239.12
185909	Adam Raupp	100-0000-229.04-00		1425 S 56 ST	100.00
185909 -	Summary				100.00
185910	AIR ONE EQUIPMENT INC	100-2201-522.44-03		AC MODULE/#4414	734.01
185910 -	Summary				734.01
185911	AIRGAS USA LLC	100-2201-522.53-41		CYLINDER RENTAL/HAZMAT	346.23
	AIRGAS USA LLC	100-2201-522.53-41		STANDARD INVOICE/OXYGEN	609.24

Check#	Vendor	GL Account	Proj No	Description	Amount
185911	AIRGAS USA LLC	100-4101-533.53-02	1 10) 140	Aug rental-B/S	38.84
100911	AIRGAS USA LLC	100-4501-533.44-08		Shop Supplies	276.10
	AIRGAS USA LLC	100-4501-533.44-08		Aug rental-bal to fleet	1,165.18
	AIRGAS USA LLC	501-2601-537.53-22		Aug rental-water	38.84
195011 -	Summary	001 2001 007.00 22		/ rag remai water	2,474.43
		400 4404 547 00 04		A ANA/- who DA - in to war a	
	ASSETWORKS LLC	100-1101-517.32-01		AssetWorks Maintenance Fe	27,000.00
185912 -	Summary				27,000.00
185913	AT& T MOBILITY	255-8101-521.30-04	122549	FirstNet	331.73
185913 -	Summary				331.73
185914	AT&T	100-1101-517.41-06		AT&T - August	70.56
	AT&T	255-8101-521.30-04	122549	Phone bill	3,859.82
185914 -	Summary				3,930.38
185915	AT&T	255-8101-521.30-04	122549	Phone bill	556.60
	Summary	200 0101 021.00 01	122010	THORE SIII	556.60
		400 4004 505 00 04			
185916	AYRES ASSOCIATES	100-4201-535.30-04		monitor landfill	938.88
	AYRES ASSOCIATES	100-8811-517.30-02		Env Serv 84th & National	2,458.36
185916 -	Summary				3,397.24
185917	B & H INDUSTRIES, INC	100-4218-531.44-08		Repair Parts	0.00
185917 -	Summary				0.00
185918	Badger Underground Inc	100-0000-229.04-00		8633 W Lapham St	1,147.08
185918 -	Summary				1,147.08
185919	Bedrock Sewer	100-0000-229.04-00		1942 S 55 St	2,090.00
	Summary	100-0000-229.04-00		1942 3 33 31	
	*			1,,,,,,,,,,,,,,,,,,,,,,,,,,,,,,,,,,,,,,	2,090.00
185920	Bedrock Sewer	100-0000-229.04-00		1938 S 55 St	2,090.00
185920 -	Summary				2,090.00
185921	BADGER METER INC	501-2709-537.71-05		107-8753, Qty 12	1,766.72
	BADGER METER INC	501-2709-537.71-05		107-8744, Qty 12	1,767.56
185921 -	Summary				3,534.28
185922	BAXTER & WOODMAN	501-2901-537.75-01	P2234H	Baxter Hydraulic model	387.50
185922 -	Summary			,	387.50
185923	BILL'S POWER CENTER INC	100-4301-533.44-08		Starter assembly	388.07
100323	BILL'S POWER CENTER INC	100-4301-533.44-08		Repair Parts	84.99
405000		100-4301-333.44-00		rtepail i alto	
	Summary				473.06
185924	BOUND TREE MEDICAL LLC	100-2201-522.53-41		MEDICAL SUPPLIES/ST 62	626.89
	BOUND TREE MEDICAL LLC	100-2201-522.53-41		MEDICAL SUPPLIES/ST 61	481.89
185924 -	Summary				1,108.78
185925	BRATAGER, BERNT	255-8101-521.56-03	121548	Milwaukee trainng from MN	1,437.60
185925 -	Summary				1,437.60
185926	BUILDERS HARDWARE & HOLLOW METAL IN	100-2101-521.51-09		keyed lock	276.00
185926 -	Summary				276.00
185927	CABLECOM LLC	220-7522-563.31-02	C20405	Fiber to Farmers Market	22,914.91
		220-1322-303.51-02	020403	Tibel to Famicis Warket	
	Summary				22,914.91
185928	CARE-PLUS DENTAL PLANS INC	100-5211-517.21-70		CarePlus Oct premium	19,009.96
185928 -	Summary				19,009.96
185929	CDW-G	255-8101-521.30-04	122549	Telepres	434.00
	CDW-G	255-8101-521.30-04	122549	WebEx	3,722.40
185929 -	Summary				4,156.40
185930	CENGAGE LEARNING INC	100-3502-555.52-27		INVOICE #79027503	55.98
.00000	CENGAGE LEARNING INC	100-3502-555.52-27		INVOICE #78987435	57.58
	CENGAGE LEARNING INC	100-3502-555.52-27		INVOICE #78943992	55.98
185930	Summary	22 2302 230.02 27			169.54
	· · · · · · · · · · · · · · · · · · ·	100 2502 555 52 07		INVOICE #1054576	
185931	CENTER POINT LARGE PRINT	100-3502-555.52-27		INVOICE #1954576	46.74
	Summary				46.74
185932	CINTAS CORPORATION NO. 2	100-2101-521.51-07		Shop towels and mop 9/1	102.20
	CINTAS CORPORATION NO. 2	100-2101-521.51-07		Mops and mats 8/25	70.19
	CINTAS CORPORATION NO. 2	100-2201-522.51-07		Towels and mop 9/1/22	80.38
	CINTAS CORPORATION NO. 2	100-3001-541.51-06		Mops 9/1/22	7.06
	CINTAS CORPORATION NO. 2	100-4101-533.51-09		Mat 9/1/22	22.71
	CINTAS CORPORATION NO. 2	100-4101-533.51-09		Mats 8/26/22	96.00

Check#	Vendor	GL Account	Proj No	Description	Amount
185932	CINTAS CORPORATION NO. 2	100-4101-533.51-09		9/1/22	51.09
.00002	CINTAS CORPORATION NO. 2	100-4101-533.51-09		Mops 9/1/22	10.24
	CINTAS CORPORATION NO. 2	100-4101-533.51-09		8/25/22	41.89
	CINTAS CORPORATION NO. 2	100-4101-533.51-09		CRT and mop 8/26/22	7.40
	CINTAS CORPORATION NO. 2	100-4118-531.51-09		Mop and mat 9/1/22	8.75
	CINTAS CORPORATION NO. 2	100-4201-535.51-09		Uniforms 8/25/22	16.29
	CINTAS CORPORATION NO. 2	100-4201-535.51-09		Uniforms 9/1/22	18.23
	CINTAS CORPORATION NO. 2	100-4501-533.51-09		Uniforms 8/25/22	191.08
	CINTAS CORPORATION NO. 2	100-4501-533.51-09		Uniforms 9/1/22	216.13
	CINTAS CORPORATION NO. 2	501-2601-537.51-07		Uniforms 9/1/22	46.45
	CINTAS CORPORATION NO. 2	501-2601-537.51-07		Uniforms 8/25/22	42.22
185932 -	Summary				1,028.31
185933	CINTAS FIRE PROTECTION	100-4101-533.32-04		fire adm qtrly spklr insp	238.32
100000	CINTAS FIRE PROTECTION	100-4101-533.32-04		fire 2 grtly sprklr inspt	238.32
	CINTAS FIRE PROTECTION	100-4101-533.32-04		dpw grtrly spklr inspect	238.32
	CINTAS FIRE PROTECTION	100-4101-533.32-04		fire 1 grtly spklr inspect	238.32
405022		100-4101-333.32-04		ine i qitiy apkii inapet	953.28
	Summary			[ - 4 · - 4	
185934	CITY OF NEW BERLIN	352-1502-514.70-03		DS450 Ballot Machine	39,000.00
185934 -	Summary				39,000.00
185935	CITY OF WEST ALLIS	305-6606-563.41-02		TIF 5 - 2555-2450	38.51
	CITY OF WEST ALLIS	305-6606-563.41-02		TIF 5 -2553-528234	60.22
185935 -	Summary				98.73
185936	CITY OF WEST ALLIS	305-6606-563.41-02		2551-2448 TIF 5	48.88
	CITY OF WEST ALLIS	314-6601-563.31-60	T14010	15433-15068 - TIF 14	887.34
185036 -	Summary			1 1 1 1 1 1 1 1 1 1 1 1 1 1 1 1 1 1 1 1	936.22
		400 0040 547 00 04		2024 avdit asmissa	
185937	CLIFTONLARSONALLEN LLP	100-8812-517.30-01		2021 audit services	15,750.00
185937 -	Summary				15,750.00
185938	CORE AND MAIN	501-2707-537.44-56		CLAMP L/WASHER, WASHER	232.32
	CORE AND MAIN	501-2707-537.44-56		CLAYXCIPVCCPLG STRONGBACK	148.50
	CORE AND MAIN	501-2707-537.44-56		CLAYXCIPVC STRONGBACK	445.50
185938 -	Summary				826.32
185939	CREATIVE BUSINESS INTERIORS INC	255-8101-521.30-04	120548	Furniture storage	1,248.00
185939 -	Summary				1,248.00
185940	CRESCENT ELECTRIC SUPPLY COMPANY	354-6051-517.31-02	M2220M	2INHDPE	3,339.14
	CRESCENT ELECTRIC SUPPLY COMPANY	501-2706-537.44-54		Water Res. Dehumidifier	29.62
185940 -	Summary				3,368.76
185941	Daniel Lightner	100-0000-451.02-00		trip refund - stolen car	55.00
		100-0000-431.02-00		trip returiu - stoleri cai	
	Summary				55.00
185942	DASH MEDICAL GLOVES INC	100-2201-522.53-41		MEDICAL SUPPLIES/GLOVES	509.40
185942 -	Summary				509.40
185943	DIAMOND BLADE WAREHOUSE	100-4218-531.53-02		diamond blades	911.00
185943 -	Summary				911.00
185944	DIVERSIFIED BENEFIT SERVICES, INC	100-5219-517.21-15		HRA admin fee Sept	100.00
		100 0210 011.21 10		The Callin Too Copt	100.00
	Summary	054 0050 500 04 00	DE0007		
185945	DONOHUE & ASSOCIATES INC	354-6053-523.31-02	BF0027	Engineering Services	647.50
185945 -	Summary				647.50
185946	EAGLE AUTOMOTIVE -MILWAUKEE	100-2110-521.44-03		fleet parts	3,538.93
	EAGLE AUTOMOTIVE -MILWAUKEE	214-0801-521.64-05		siu car parts	306.08
185946 -	Summary				3,845.01
185947	EDWARD H. WOLF & SONS, INC.	100-4501-533.53-01		Unleaded and Diesel Fuel	27,047.89
	Summary			·	27,047.89
	· ·	400 4404 547 00 40		a malalface living	
185948	EGOLDFAX EGOLDFAX	100-1101-517.30-13		egoldfax - July egoldfax - August	137.00 140.96
405040		100-1101-517.30-13		egolulax - August	
	Summary				277.96
	EHLERS & ASSOCIATES INC	401-4801-571.80-04		2022A Muni Advisor Fee	20,720.00
185949					20,720.00
	Summary				
	Summary  ELLIOTT'S ACE HARDWARE	100-2101-521.51-09		misc hardware/supplies/	77.50
185949 -	· · · · · · · · · · · · · · · · · · ·	100-2101-521.51-09 100-2101-521.51-09		misc hardware/supplies/ misc hardware/garage	77.50 50.95
185949 -	ELLIOTT'S ACE HARDWARE				

Check#	Vendor	GL Account	Proj No	Description	Amount
185950	ELLIOTT'S ACE HARDWARE	100-2201-522.53-27		(4) FREEZ PAKS/ST 61	21.56
185950 -	Summary				257.97
185951	ENTERS, JAMES	255-8101-521.56-03	121548	Green Bay Travel	361.76
	Summary			, e	361.76
	FABICK	100-4218-531.44-08		Repair Parts	763.27
	Summary	100 1210 001.11 00		Tropuli Turo	763.27
185953	FACTORY MOTOR PARTS CO	100-2110-521.44-03		squad 68 parts	92.71
100900	FACTORY MOTOR PARTS CO	100-4118-531.44-08		Core Credit	(8.00)
	FACTORY MOTOR PARTS CO	501-2901-537.44-03		Core Credit	(8.00)
185953 -	Summary				76.71
185954	FACTUAL DATA	100-3101-565.30-02		Klimaszewski Credit Rpt	36.80
100001	FACTUAL DATA	100-3101-565.30-02		Reyes Credit Report	36.80
185954 -	Summary				73.60
185955	Gene Wagner Plumbing	100-0000-229.04-00		2020-2040 S 54 St	378.00
	Summary	100 0000 220.04 00		2020 2040 0 04 00	378.00
185956	GOODYEAR COMMERCIAL TIRE & SERVICE	100-4218-531.44-08		Repair Parts	665.72
100900	GOODYEAR COMMERCIAL TIRE & SERVICE	100-4218-531.44-08		Tire Swap	1,731.94
195056 -	Summary	100 42 10 00 1.44 00		The Swap	2,397.66
	GRAYBAR	254 6054 547 24 02	MACCOM	BLICE FLICTHOLDED	
185957		354-6051-517.31-02	IVIZZZUIVI	BUSS FUSEHOLDER	627.20
	Summary	000 7500 500 04 04	004407		627.20
185958	GRG PLAYSCAPES LLC	220-7522-563.31-01	C21407	Burnham PIP surface mod	4,900.00
	Summary				4,900.00
185959	HILLER FORD INC	100-2110-521.44-03		sqd27 parts	302.88
	HILLER FORD INC	100-2110-521.44-03		sqd2 parts	667.02
	Summary				969.90
185960	HOLZ MOTORS INC	100-2401-524.44-03		A/C condenser	117.51
	HOLZ MOTORS INC	100-2401-524.44-03		Repair Parts	1,156.02
105000	HOLZ MOTORS INC	510-3801-536.44-08		Repair Parts	676.38
	Summary				1,949.91
185961	HOMESTYLE CUSTOM UPHOLSTERY	100-4501-533.44-08		Repair Parts	415.00
	Summary				415.00
185962	HONEYWELL ANALYTICS INC	100-2201-522.44-02		POSICHECK CALIBRATION	950.00
185962 -	Summary				950.00
185963	HYDRAULIC COMPONENT SERVICES	100-4201-535.44-08		Cylinder Repair	395.00
	HYDRAULIC COMPONENT SERVICES	100-4301-533.44-08		steering motor 2286	825.00
	Summary				1,220.00
185964	Ihn Plumbing Co	100-0000-229.04-00		2431 S 69 ST	736.00
185964 -	Summary				736.00
185965	INTERSTATE POWER SYSTEM INC	100-2201-522.44-03		TRANSMISSION FILTER/#4209	72.27
	INTERSTATE POWER SYSTEM INC	100-4301-533.44-08		Repair Parts	323.68
185965 -	Summary				395.95
185966	IRON MOUNTAIN	255-8101-521.30-04	122534	Shredding	175.50
185966 -	Summary				175.50
185967	J & J Contractors LLC	100-0000-229.04-00		7425 W Arthur Ave	100.00
185967 -	Summary				100.00
185968	Jerrell Gray	100-0000-442.02-01		refund of records payment	15.25
185968 -	Summary				15.25
185969	JCH WATER METER TESTING & REPAIR	501-2709-537.59-02		6CSM MTRS, REPAIR & TEST	1,200.00
185969 -	Summary				1,200.00
185970	JOHN PAUL'S BUICK GMC INC	100-2110-521.44-03		fleet parts	343.51
	Summary			`	343.51
185971	JOHNS DISPOSAL SERVICE	550-4233-535.41-09		August recycling	10,718.96
	Summary	200 1200 000.41-00		,g.st roojomig	10,718.96
185972	KALLCENTS	255-8101-521.30-04	122539	Q-card service	15.03
	Summary	200-0101-021.00-04	122000	Q GUI'U SEI VICE	15.03
		255 9404 504 20 04	124540	Canina training	
185973	KENOSHA COUNTY	255-8101-521.30-04	1∠1548	Canine training	3,150.00
	Summary	254 0054 547 24 22	M000011	I/I beneation Comit	3,150.00
185974	KL ENGINEERING	354-6051-517.31-02	M2220M	KL Inspection Services	39,891.45

Check#	Vendor	GL Account	Proj No	Description	Amount
185974 -	Summary		1		39,891.45
185975	KOSZALKA, MICHAEL	100-3506-555.51-09		INVOICE #0919202201	32.93
	Summary			, , , , , , , , , , , , , , , , , , , ,	32.93
185976	KRIETE TRUCK CENTER - MILWAUKEE	100-4218-531.44-08		Repair Parts	505.35
	Summary	100 1210 001111 00		, topail taite	505.35
185977	LALONDE CONTRACTORS INC	350-6008-531.31-01	P2223S	S 66 St-Streets	177,327.38
100011	LALONDE CONTRACTORS INC	350-6008-531.31-01		S 57 St-Streets	3,060.09
	LALONDE CONTRACTORS INC	350-6008-531.31-01		W Madison St-Streets	3,060.09
	LALONDE CONTRACTORS INC	501-2901-537.75-01	P2221H	S 77 St-Water	85,614.00
	LALONDE CONTRACTORS INC	501-2901-537.75-01	P2224H	S 57 St-Water	85,205.50
	LALONDE CONTRACTORS INC	501-2901-537.75-01		W Madison St-Water	79,721.15
	LALONDE CONTRACTORS INC	510-3803-536.75-01		S 77 St-Sanitary	93,480.00
	LALONDE CONTRACTORS INC	510-3803-536.75-01		S 66 St-Sanitary	3,804.75
	LALONDE CONTRACTORS INC	510-3803-536.75-01		S 57 St-Sanitary	45,323.55
	LALONDE CONTRACTORS INC LALONDE CONTRACTORS INC	510-3803-536.75-01 540-1807-538.75-01		W Madison St-Sanitary S 66 St-Green Infrastruct	31,623.60 46,286.69
	LALONDE CONTRACTORS INC	540-1807-538.75-01		S 66 St-Storm	8,915.27
	LALONDE CONTRACTORS INC	540-1807-538.75-01		S 57 St-Storm	186,780.45
	LALONDE CONTRACTORS INC	540-1807-538.75-01		W Madison St-Storm	10,687.50
185977 -	Summary				860,890.02
185978	LEGACY RECYCLING	550-4233-535.41-09		August ecycle	2,140.00
	Summary			,	2,140.00
185979	LEXISNEXIS RISK SOLUTIONS	100-2101-521.30-04		record checks	1,061.49
	Summary	100 2101 021.00 04		Toolid Shooks	1,061.49
185980	LIFE-ASSIST, INC	100-2201-522.53-41		MEDICAL SUPPLIES/ST 62	453.00
100900	LIFE-ASSIST, INC	100-2201-522.53-41		MEDICAL SUPPLIES/ST 62	516.00
195090	Summary	100-2201-322.33-41		WEDICAE GOTT EIEG/GT GT	969.00
185981	LUTHERAN SOCIAL SERVICES OF WI	222 7604 562 20 04		Monthly Cummany Invoice	1,310.69
		222-7604-563.30-04		Monthly Summary Invoice	
	Summary				1,310.69
185982	MACQUEEN EQUIPMENT	100-4201-535.44-08		Repair Parts	30.23
405000	MACQUEEN EQUIPMENT	540-1801-538.44-08		Repair Parts	4,145.97
	Summary	055 0404 504 00 04	100540	0 10	4,176.20
185983	MANNEDGE CONSULTING, LLC MANNEDGE CONSULTING, LLC	255-8101-521.30-04 255-8101-521.30-04		Consulting Consulting	2,872.17 1,127.83
105000		255-6101-521.50-04	122334	Consulting	4,000.00
	Summary MAXIMULEAUTHOADE OTAFFINO INC.	040 7007 540 00 00	EE0405	COVID VA COINATORO	
185984	MAXIM HEALTHCARE STAFFING, INC	240-7937-542.30-03	EF2105	COVID VACCINATORS	490.00
	Summary				490.00
185985	MEREDITH, BRUCE	255-8101-521.30-04	122549	Nextiva fax subs.	72.54
	Summary				72.54
185986	MIDLAND PAPER	260-8202-517.51-02		Paper	1,418.98
185986 -	Summary				1,418.98
185987	MIDWEST TAPE	100-3502-555.52-22		INVOICE #502552493	184.96
	MIDWEST TAPE	100-3502-555.52-22		INVOICE #502618467	414.89
185987 -	Summary				599.85
185988	MILWAUKEE CNTY REG OF DEEDS	100-2301-523.30-04		Palls/Days Inn - CSM	75.00
185988 -	Summary				75.00
185989	MILWAUKEE CNTY REG OF DEEDS	220-7533-563.31-02	C22301	Recording Financial Docs	30.00
185989 -	Summary				30.00
185990	MILWAUKEE CNTY REG OF DEEDS	220-7534-563.31-01	C21313	Recording Financial Docs	30.00
185 <u>990 -</u>	Summary				30.00
185991	MILWAUKEE CNTY REG OF DEEDS	397-0000-129.00-00		Recording Financial Docs	30.00
	Summary				30.00
185992	MILWAUKEE COUNTY CLERK OF COURTS	100-0000-229.11-10		bail	1,800.00
	MILWAUKEE COUNTY CLERK OF COURTS	100-0000-229.11-10		BAIL 9-15-22	1,800.00
	MILWAUKEE COUNTY CLERK OF COURTS	100-0000-229.11-10		BAIL 9-9-22	2,000.00
185 <u>992 -</u>	Summary				5,600.00
185993	MILWAUKEE MAGAZINE	201-5101-517.54-03		advertising	1,850.00
	Summary				1,850.00
185994	MILWAUKEE PUBLIC LIBRARY	100-3502-555.52-02		INVOICE #0916202201	11.59
. 55555		100 0002 000.02-02		0101 // 00 10202201	11.39

		Осртспівсі	_		
Check#	Vendor	GL Account	Proj No	Description	Amount
	Summary				11.59
185995	MILWAUKEE PUMP COMPANY INC	510-3801-536.44-08		honing water pump 1499	115.00
	Summary				115.00
185996	NAPA AUTO PARTS- WEST ALLIS	100-2110-521.44-03		fleet parts	116.82
	NAPA AUTO PARTS- WEST ALLIS	100-2110-521.44-03		core deposit credit	(121.00)
	NAPA AUTO PARTS- WEST ALLIS	100-2110-521.44-03		squad 68 parts	9.97
	NAPA AUTO PARTS- WEST ALLIS	100-2110-521.44-03		shop supplies	99.98
	NAPA AUTO PARTS- WEST ALLIS	100-2110-521.44-03		credit on core deposit	(133.34)
	NAPA AUTO PARTS- WEST ALLIS	100-2201-522.44-03		REAR BRAKE PADS/ROTOR	206.48
	NAPA AUTO PARTS- WEST ALLIS	100-2201-522.44-03		FAN SWITCH/#4207	38.78
	NAPA AUTO PARTS- WEST ALLIS	100-2201-522.44-03		REAR ROTORS	176.32
	NAPA AUTO PARTS- WEST ALLIS	100-2201-522.44-03		LIGHT BULB/#4209	5.75
	NAPA AUTO PARTS- WEST ALLIS	100-2201-522.51-08		(1) PR GLOVES	12.99
	NAPA AUTO PARTS- WEST ALLIS	100-2201-522.53-01		OIL/OIL FILTER/#4142	52.54
	NAPA AUTO PARTS- WEST ALLIS	100-2201-522.53-01		OIL FILTER	6.49
	NAPA AUTO PARTS- WEST ALLIS	100-2201-522.53-01		(2) OIL FILTERS	19.36
	NAPA AUTO PARTS- WEST ALLIS	100-2401-524.44-03		Repair Parts	5.04
	NAPA AUTO PARTS- WEST ALLIS	100-4118-531.44-08		Repair Parts	110.42
	NAPA AUTO PARTS- WEST ALLIS	100-4218-531.44-08		Repair Parts	489.86
	NAPA AUTO PARTS- WEST ALLIS	100-4501-533.44-08		Shop Supplies	19.99
	NAPA AUTO PARTS- WEST ALLIS	214-0801-521.64-05		siu 53 car parts	547.39
	NAPA AUTO PARTS- WEST ALLIS	214-0801-521.64-05		siu 52 parts	291.16
	NAPA AUTO PARTS- WEST ALLIS	214-0801-521.64-05		siu 53 parts	19.38
185996 -	Summary				1,974.38
185997	NETSENTIAL.COM INC	255-8101-521.30-04	122549	Web hosting	1,700.00
185997 -	Summary				1,700.00
185998	NETWORK HEALTH ADMIN SERVICES, LLC	603-9130-517.21-83		FSP active EE admin fee	425.00
100000	NETWORK HEALTH ADMIN SERVICES, LLC	603-9130-517.21-83		FSP Retiree admin fee	175.00
405000		000-9130-017.21-03		To Retiree admirities	
	Summary			1	600.00
185999	NEW BERLIN REDI-MIX	100-4218-531.53-02		7 bag #1 stone with air	182.60
	NEW BERLIN REDI-MIX	100-4218-531.53-02		9 bag #1 stone with air	290.60
	NEW BERLIN REDI-MIX	501-2707-537.53-08		7 bag #1 stone with air	4,189.90
	NEW BERLIN REDI-MIX	501-2707-537.53-08		9 bag #1 stone with air	2,117.90
	NEW BERLIN REDI-MIX	501-2707-537.53-08		7 Bag #1 stone with air	6,475.00
	NEW BERLIN REDI-MIX	540-1801-538.53-02		7 Bag #1 stone with air	1,973.00
	NEW BERLIN REDI-MIX	540-1801-538.53-02		9 bag #1 stone with air	294.00
	NEW BERLIN REDI-MIX	540-1801-538.53-02		7 bag #1 stone with air	1,882.50
185999 -	Summary				17,405.50
186000	NEXLEVEL ROOFING, LLC	501-2602-537.71-01		CIP-Water Resv Roof	15,524.40
	NEXLEVEL ROOFING, LLC	501-2602-537.71-01		CIP-Water Resv Gutters	3,800.00
	NEXLEVEL ROOFING, LLC	540-1801-538.70-03		CIP-Grant St pump-roof	16,200.76
	NEXLEVEL ROOFING, LLC	540-1801-538.70-03		CIP-Grant St. pump-gutter	3,050.00
186000 -	Summary				38,575.16
186001	PARKITECTURE & PLANNING, LLC	220-7521-563.30-02	C22101	Construction Docs	6,068.00
.0000.	PARKITECTURE & PLANNING, LLC	220-7521-563.30-02		Topographic Survey	4,400.00
	PARKITECTURE & PLANNING, LLC	220-7521-563.30-02		Conceptual & Playscape	1,316.00
186001 -	Summary	, === , , == , , , , , , , , , , , , ,			11,784.00
	•	400 0004 500 44 00		TI CO DATTEDY DOMEDED FAM	
	PAUL CONWAY SHIELDS	100-2201-522.44-03		TL62 BATTERY POWERED FAN	603.67
186002 -	Summary				603.67
186003	PIASEW	100-2404-524.57-01		PIASEW Membership-Mike W	40.00
186003 -	Summary				40.00
186004	POMP'S TIRE SERVICE INC	100-2110-521.53-03		squad tires	496.00
	POMP'S TIRE SERVICE INC	100-2110-521.53-03		sqd tires	533.56
	POMP'S TIRE SERVICE INC	501-2901-537.44-03		Repair Parts	2,554.38
186004 -	Summary				3,583.94
186005	PORT-A-JOHN INC	100-4101-533.32-04		Rogers Park PAJ Sept	103.00
100000	PORT-A-JOHN INC	100-4101-533.32-04		LH porta john September	151.00
	PORT A JOHN INC	100-4101-533.32-04		Vets Park PAJ Sept	151.00
	PORT A JOHN INC	100-4101-533.32-04		McKinley Porta John Sept	151.00
	PORT-A-JOHN INC	550-4233-535.32-03		Morgan Dump POJ	96.00
	Summary				652.00
186006	PRO ELECTRIC INC	354-6051-517.31-01	M2220M	Street Lighting M-1 N-4	234,538.08

Check#	Vendor	GL Account	Proj No	Description	Amount
186006 -	Summary		-	·	234,538.08
186007	PROPHOENIX CORP	100-1101-517.57-02		ProPhoenix - Scott & Tim	1,390.00
	PROPHOENIX CORP	100-2107-521.57-02		Reg Comm Sup Ludwig	695.00
186007 -	Summary				2,085.00
186008	RAY'S TOWING	540-1801-538.44-08		Towing Charge 1498	472.50
	Summary	,		,	472.50
186009	REDI	100-3101-565.30-04		3RD QTY - REAL ESTATE FEE	420.00
	Summary	100 0101 000.00 01			420.00
186010	REINDERS INC	100-4301-533.44-08		Repair Parts	66.60
	Summary	100 4001 000.44 00		Tropaii i arts	66.60
186011	RENNERT'S FIRE EQUIPMENT SERVICE	100-2201-522.32-04		2022 PUMP TESTING	2,241.29
	Summary	100-2201-322.32-04		2022 I GIVII TEGTING	2,241.29
		255 9404 524 20 04	122540	Caniar maintanana	
186012	RICOH USA INC RICOH USA INC	255-8101-521.30-04 255-8101-521.30-04		Copier maintenance Copier charges	2,415.67 490.09
196012 -	Summary	255-0101-521.50-04	122043	Copier charges	2,905.76
186013	RINGERSMA, CATELIN	255-8101-521.56-03	121540	Green Bay travel	538.50
	Summary	255-6101-521.50-05	12 1340	Green bay traver	538.50
	*	400 0004 500 44 00		AID LINE FITTING #4000	
186014	RITTER TECHNOLOGY LLC RITTER TECHNOLOGY LLC	100-2201-522.44-03 100-4301-533.44-08		AIR LINE FITTING/#4209 Repair Parts	10.74 99.78
196014		100-4301-333.44-06		Repail Faits	110.52
	Summary	E40 2004 E2C 44 00		Devicin Devite	
	RNOW INC	510-3801-536.44-08		Repair Parts	1,852.43
	Summary	0.45 0000 500 00 00	T45040		1,852.43
186016	S.B. FRIEDMAN AND CO	315-6606-563.30-02	115010	Makers Row modeling/revie	4,652.72
	Summary			1	4,652.72
186017	Steve Schmitt	100-0000-229.04-00		1217 S 122 ST	100.00
	Summary	1	·		100.00
186018	SANOFI PASTEUR INC	100-3003-541.53-41		FLU VACCINE	3,455.59
186018 -	Summary				3,455.59
186019	SCHOTT, JOHN	255-8101-521.56-03	121548	Green Bay travel	528.50
186019 -	Summary				528.50
186020	SEAGRAVE FIRE APPARATUS LLC	100-2201-522.44-03		SEAT BELT REPAIR/FREIGHT	335.68
186020 -	Summary				335.68
186021	SECURIAN FINANCIAL GROUP INC	100-5209-517.21-04		October Life premiums	15,798.80
186021 -	Summary				15,798.80
186022	SEH DESIGN/BUILD INC	501-0000-229.17-01		T-Mobile 84th & National	815.82
	SEH DESIGN/BUILD INC	501-0000-449.09-00		T-Mobile 84th & National	(815.82)
	SEH DESIGN/BUILD INC	501-2706-537.30-02		T-Mobile 84th & National	815.82
186022 -	Summary				815.82
186023	SIDELLO PROPERTY SERVICES INC	100-2406-524.30-04	A11111	2340 S 78 St - PMNA-22-1	1,041.08
	SIDELLO PROPERTY SERVICES INC	100-2406-524.30-04		2172 S 76 St A15793	2,663.00
	SIDELLO PROPERTY SERVICES INC	100-2406-524.30-04	A15981	8410 W Cleveland Ave	306.75
100000	SIDELLO PROPERTY SERVICES INC	100-2406-524.30-31		Grass cutting	3,055.00
	Summary				7,065.83
186024	SITEONE LANDSCAPE SUPPLY	100-4301-533.51-09		eab gun cleaner	28.00
100001	SITEONE LANDSCAPE SUPPLY	100-4301-533.51-09		cleaner	28.00
	Summary	400.0442.52444			56.00
186025	SOUTHTOWN TIRE & AUTO	100-2110-521.44-03		alignment on sq 11	84.49
	Summary				84.49
186026	SSSPEEDY INC	100-3101-565.54-01		ED MARKETING - SURVEY	150.00
	Summary				150.00
186027	STANDARD PRECAST CONCRETE PRODUCTS	540-1801-538.53-02		Adjusting Rings	2,220.00
186027 -	Summary				2,220.00
186028	STREICHER'S INC	100-2201-522.60-01		(48) S/S T-SHIRTS/LARGE	1,420.80
	STREICHER'S INC	100-2201-522.60-01		PANTS/WRIGHT	120.00
	STREICHER'S INC	100-2201-522.60-01		(48) S/S T-SHIRTS	1,420.80
	STREICHER'S INC	100-2201-522.60-01		PANTS/JAROSCH/STARK	127.50
	STREICHER'S INC	100-2201-522.60-01		PANTS/DOMBROWSKI	80.00
	STREICHER'S INC	100-2201-522.60-01		PANTS/LISKA	80.00

		Осртенност			
Check#	Vendor	GL Account	Proj No	Description	Amount
	Summary	400 5040 547 04 40		Cont vision was with	3,249.10
186029	SUPERIOR VISION INSURANCE INC Summary	100-5218-517.21-12		Sept vision premium	1,206.90 1,206.90
186030	T-MOBILE USA, INC.	255-8101-521.30-04	122520	GPS 3389	100.00
100030	T-MOBILE USA, INC.	255-8101-521.30-04		PEN 6366	315.00
186030 -	Summary	200 0101 021.00 01	122000	1 211 0000	415.00
186031	TAPCO	100-4118-531.44-07		84 & LINCOLN TKD	3,480.00
	Summary	100 1110 001.11 01		or a Enterest The	3,480.00
	TELEFLEX FUNDING LLC	100-2201-522.53-41		MEDICAL SUPPLIES/ST 61	1,165.50
	Summary	100-2201-322:33-41		WEDICAL GOLT EIEG/GT GT	1,165.50
	THOMSON REUTERS - WEST	100-0303-516.52-01		Acct#1000616368	515.15
	Summary	100 0000 010.02 01		7.0007.0000	515.15
186034	TIME WARNER CABLE	100-1101-517.41-06		Spectrum - August	884.02
	Summary	100-1101-317.41-00		Spectrum - August	884.02
	TRANS UNION LLC	100 2101 521 20 04		regard abouts	234.81
		100-2101-521.30-04		record checks	
	Summary	100 1001 500 50 00			234.81
186036	TREES ON THE MOVE TREES ON THE MOVE	100-4301-533.53-02 540-1807-538.75-01		tree transplant tree tree transplant tree	745.00 700.00
400000		340-1007-336.75-01	PZZZSK	tree transplant tree	
	Summary	F04 0004 F07 F7 00		The state of LAD TAINING STATE	1,445.00
186037	TRI-COUNTY WATERWORKS ASSOCIATION	501-2901-537.57-02		register KR, TA, NC & BT	80.00
	Summary				80.00
186038	TRUCK COUNTRY	100-4218-531.44-08		Repair Parts	229.45
	TRUCK COUNTRY TRUCK COUNTRY	540-1801-538.44-08 540-1801-538.44-08		Wrong Part from Vendor Restocking Charge Credit	(24.48)
	TRUCK COUNTRY	540-1801-538.44-08		Return Credit	(4.32)
196029	Summary	340-1001-330.44-00		Intertain Credit	197.93
186039	VAUGHAN, KATELYN	255-8101-521.56-03	122524	MN travel	787.02
	·	255-0101-521.50-05	122334	IVIIV LIAVEI	787.02
	Summary	255 0404 524 20 04	100540	Call whom a samiles	
186040	VERIZON WIRELESS VERIZON WIRELESS	255-8101-521.30-04 255-8101-521.30-04		Cell phone service Cell services	3,119.92 1,323.75
196040		255-0101-521.50-04	122343	Cell services	4,443.67
	Summary VERIZON WIRELESS-VSAT	255-8101-521.30-04	100500	DEN 2222	
186041	VERIZON WIRELESS-VSAT	255-8101-521.30-04		PEN 3332 PEN 9828	165.00 171.00
	VERIZON WIRELESS-VSAT	255-8101-521.30-04		PLU 9828	285.00
	VERIZON WIRELESS-VSAT	255-8101-521.30-04		PLU 1540	355.00
186041 -	Summary				976.00
	WAUWATOSA POLICE DEPARTMENT	250-8011-521.31-02	G22404	DOT Speed Grant Aug Reimb	1,598.88
	Summary	200 0011 021101 02	022.0.	20. Open oranio lag i termin	1,598.88
186043	WDATCP-DFS	100-0000-445.02-00		West Allis Fees	10,750.50
100040	WDATCP-DFS	100-0000-445.02-00		Greendale Fee	2,025.50
186043 -	Summary	100 0000 110.02 00			12,776.00
186044	WEST ALLIS POLICE DEPT PETTY CASH	100-2101-521.51-09		PARKING/MADISON	6.00
100044	WEST ALLIS POLICE DEPT PETTY CASH	100-2101-521.51-09		ICE STATE FAIR POST	59.75
	WEST ALLIS POLICE DEPT PETTY CASH	100-2101-521.51-09		SFST TRNG SUPPLIES	126.69
	WEST ALLIS POLICE DEPT PETTY CASH	100-2101-521.51-09		REMOTE BATTERIES SIU CAR	10.54
	WEST ALLIS POLICE DEPT PETTY CASH	100-2101-521.51-09		TOLL REIMBRSE/TRNG	4.95
	WEST ALLIS POLICE DEPT PETTY CASH	100-2107-521.60-01		DISP TAC VESTS	36.59
	WEST ALLIS POLICE DEPT PETTY CASH	100-2110-521.53-01		NO GAS CARD, TRNG GB	30.00
186044 -	Summary				274.52
186045	WISCONSIN DEPT OF TRANSPORTATION	350-6008-531.31-01		DOT invoice Zoo IC	(0.04)
	WISCONSIN DEPT OF TRANSPORTATION	350-6008-531.31-01		National 62-65 design	1,653.42
	WISCONSIN DEPT OF TRANSPORTATION	350-6008-531.31-01		Beloit 60-Lincoln design	1,843.29
	WISCONSIN DEPT OF TRANSPORTATION	350-6008-531.31-01		DOT invoice 92/Linc dsgn	0.73 1,489.07
	WISCONSIN DEPT OF TRANSPORTATION WISCONSIN DEPT OF TRANSPORTATION	350-6008-531.31-01 350-6008-531.31-01		DOT inv 76/Becher design DOT inv 60/Grnfld design	(20,417.25)
	WISCONSIN DEPT OF TRANSPORTATION	350-6008-531.31-01		DOT inv 00/Giffild design	7,048.16
	WISCONSIN DEPT OF TRANSPORTATION	350-6008-531.31-01		National 76-82 Street	178.85
	WISCONSIN DEPT OF TRANSPORTATION	350-6008-531.31-01		National 76-82 Strtscping	177.33
	WISCONSIN DEPT OF TRANSPORTATION	350-6008-531.31-01	P2131T	DOT inv Linc 93-96 design	2,099.18
	WISCONSIN DEPT OF TRANSPORTATION	350-6008-531.31-01	P2131T	Lincoln 93-95 Traffic sig	4,094.45

Check#	Vendor	GL Account	Proj No	Description	Amount
186045	WISCONSIN DEPT OF TRANSPORTATION	350-6008-531.31-01	P2238T	76 Becher Traffic signals	1,681.33
	WISCONSIN DEPT OF TRANSPORTATION	350-6008-531.31-01	P2240T	Lincoln 93-95 Sig Street	11,405.97
	WISCONSIN DEPT OF TRANSPORTATION	501-2901-537.75-01	P2035H	National 76-82 Water	160.39
	WISCONSIN DEPT OF TRANSPORTATION	501-2901-537.75-01	P2238H	76 Becher Traffic signals	15.35
	WISCONSIN DEPT OF TRANSPORTATION	501-2901-537.75-01	P2240H	Lincoln 93-95 Sig Water	554.29
	WISCONSIN DEPT OF TRANSPORTATION	510-3803-536.75-01	P2035N	National 76-82 Sanitary	135.13
	WISCONSIN DEPT OF TRANSPORTATION	510-3803-536.75-01	P2238N	76 Becher Traffic signals	596.36
	WISCONSIN DEPT OF TRANSPORTATION	510-3803-536.75-01	P2240N	Lincoln 93-95 Sig Sanitar	361.71
	WISCONSIN DEPT OF TRANSPORTATION	540-1807-538.75-01	P2035R	DOT inv Natl const storm	1,547.15
	WISCONSIN DEPT OF TRANSPORTATION	540-1807-538.75-01	P2035R	National 76-82 Storm	8.42
	WISCONSIN DEPT OF TRANSPORTATION	540-1807-538.75-01	P2238R	76 Becher Traffic signals	79.22
	WISCONSIN DEPT OF TRANSPORTATION	540-1807-538.75-01	P2240R	Lincoln 93-95 Sig Storm	2,108.21
186045 -	Summary				16,820.72
186046	WOLF PAVING COMPANY, INC	350-6008-531.31-01	P2225S	W Vigo Terr-Streets	16,876.37
	WOLF PAVING COMPANY, INC	350-6008-531.31-01	P2226S	S 91 St-Streets	46,500.51
	WOLF PAVING COMPANY, INC	350-6008-531.31-01	P2228S	W Becher St-Streets	70,243.41
	WOLF PAVING COMPANY, INC	350-6008-531.31-01	P2230S	W Orchard St-Streets	25,716.16
	WOLF PAVING COMPANY, INC	350-6008-531.31-01	P2231S	W Hayes St-Streets	31,708.34
	WOLF PAVING COMPANY, INC	501-2901-537.75-01	P2225H	W Vigo Terr-Water	142.50
	WOLF PAVING COMPANY, INC	501-2901-537.75-01	P2228H	W Becher St-Water	1,900.00
	WOLF PAVING COMPANY, INC	501-2901-537.75-01	P2230H	W Orchard St-Water	712.50
	WOLF PAVING COMPANY, INC	501-2901-537.75-01	P2231H	W Hayes St-Water	142.50
	WOLF PAVING COMPANY, INC	510-3803-536.75-01	P2225N	W Vigo Terr-Sanitary	3,629.00
	WOLF PAVING COMPANY, INC	510-3803-536.75-01	P2226N	S 91 St-Sanitary	6,564.50
	WOLF PAVING COMPANY, INC	510-3803-536.75-01	P2230N	W Orchard St-Sanitary	1,814.50
	WOLF PAVING COMPANY, INC	510-3803-536.75-01	P2231N	W Hayes St-Sanitary	5,443.50
	WOLF PAVING COMPANY, INC	540-1807-538.75-01	P2226R	S 91 St-Storm	6,374.50
	WOLF PAVING COMPANY, INC	540-1807-538.75-01	P2228R	W Becher St-Storm	15,770.00
	WOLF PAVING COMPANY, INC	540-1807-538.75-01	P2230R	W Orchard St-Storm	14,516.00
	WOLF PAVING COMPANY, INC	540-1807-538.75-01	P2231R	W Hayes St-Storm	5,443.50
186046 -	Summary				253,497.79
186047	ZEP SALES AND SERVICE	100-2101-521.51-07		squad clean supplies	623.64
186047 -	Summary				623.64
186048	ZIGNEGO READY MIX INC	501-2707-537.44-56		base course 1.25	640.37
	ZIGNEGO READY MIX INC	501-2707-537.53-08		1.25 base course	130.20
	ZIGNEGO READY MIX INC	501-2708-537.44-57		base course 1.25	640.36
186048 -	Summary				1,410.93
186049	1-800-RADIATOR	100-2401-524.44-03		Repair Parts	750.00
	Summary				750.00
					2,383,249.09
09/21/202	22 - Summary				2,

#### Payment Date: 09/30/2022

Check#	Vendor	GL Account	Proj No	Description	Amount
	1 -11-21		FIOJ NO	· ·	
30975	LINCOLN HOSPITALITY GROUP, LLC	317-6606-563.31-66		2021/22 MRO LINCOLN HOSP	202,828.00
30975 - S	Gummary				202,828.00
30976	SIX POINTS WEST APARTMENTS	315-0000-461.00-00		INTEREST DUE FROM MANDEL	(25,000.00)
	SIX POINTS WEST APARTMENTS	315-6606-563.31-66		2021/22 MRO TID 15 MANDEL	908,255.00
30976 - S	Summary				883,255.00
186050	MALKIEWICZ, THOMAS	100-0302-516.30-05		FROEMMING V WEST ALLIS	9.90
186050 -	Summary				9.90
186051	STAKE, JENNIFER L	100-0302-516.30-05		FROEMMING V WEST ALLIS	10.80
186051 -	Summary				10.80
09/30/202	22 - Summary				1,086,103.70
Overall -	Summary				5,108,050.70

### SERVICE AND PROCESSING OF CLAIMS

Plaintiff or Claimant: Dept of Workforce	Development
Portra A. Wright 8	ERD Case No: CR202001716
Date: <u>8 5 2020</u> ☐ In-person	AUG 0 5 2020
Process Server	CITY OF WEST ALLIS
☐ Claimant	CITY CLERK
Other	
⊠ By mail	
☐ By email	
☐ By fax	
Received by: <u>Slamansly</u>	
► Hand deliver to: Ann Marie □ or Janel □	
Forwarded to Attorney's Office by Ann Mari	e or Janel 🕒
Response from Attorney's Office	
Common Council Agenda: Yes No 🗆	

Department of Workforce Development RECEIVED

**Equal Rights Division** 819 N. 6th Street Rm 723 Milwaukee, WI 53203

Telephone: (414) 227-4384

Fax: (414) 227-4084

AUG 0 5 2020

CITY OF WEST ALLIS CITY CLERK



Department of Workforce Development

Tony Evers, Governor Caleb Frostman, Secretary

August 03, 2020

NOTICE OF COMPLAINT OPEN HOUSING LAW RETURN RECEIPT REQUESTED CERTIFIED MAIL

CITY OF WEST ALLIS COMMUNITY DEVELOPMENT 7525 W GREENFIELD AV WEST ALLIS WI 53214

**OGDEN REALTY** 8112 W BLUEMOUND RD WAUWATOSA WI 53213

LUKE RADOMSKI c/o CITY OF WEST ALLIS COMMUNTY DEVELOPMENT 7525 W GREENFIELD AV MILWAUKEE WI 53219

**EMMA WARNER** c/o OGDEN REALTY 8112 W BLUEMOUND RD MILWAUKEE WI 53213

MARIE ANDERSON c/o OGDEN REALTY 8112 W BLUEMOUND RD MILWAUKEE WI 53213

Re: PORTIA A WRIGHT vs. City of West Allis, Ogden Realty, Luke Radomski, Emma Warner

& Marie Anderson

ERD Case No.: CR202001716

Enclosed is a copy of a complaint filed with this Department alleging that you have violated the Wisconsin Open Housing Law, sec. 106.50, Wis. Stats.

The Department of Workforce Development is authorized by statute to investigate this complaint. To begin the investigation, we request that you provide a written response within 20 days of the date of this letter. This is your opportunity to present the facts that you believe should be considered, as well as to raise any objections with respect to jurisdiction or timeliness of the complaint. Include all information that documents your position. Failure to provide your position statement within 20 days of the date of this letter may be taken to indicate that you do not dispute the allegations in the complaint. Please send a copy of all correspondence to the Complainant and to the Complainant's attorney, if known.

Mediation services are available to you while the complaint is being processed. You are encouraged to take advantage of these services to reach an early, satisfactory resolution of this complaint. An early resolution will result in substantial savings of the time and expense involved in the usual litigation process. If you are interested in mediation, please contact me. If you choose mediation you are not required to file a written response to the Complainant at this time.

Wis. Stat. § 106.50(2)(j), provides that it is unlawful to retaliate against any person because they have made a complaint, testified, assisted, or participated in an investigation, conciliation, or administrative hearing under the Open Housing Law.

The Department of Workforce Development does not discriminate on the basis of disability in the provision of services or in employment. If you need this printed material interpreted or in a different form, or if you need assistance in using this service, please contact us.

Please direct all correspondence or inquiries to:

Meghan C Jenness-Byrnes, Equal Rights Officer 819 N 6th St ROOM 723 MILWAUKEE WI 53203-1687 608-733-3840 meghan.jennessbyrnes@dwd.wisconsin.gov

Enclosure(s)

CC:

CITY CLERK CITY OF WEST ALLIS 7525 W GREENFIELD AV WEST ALLIS WI 53214

CITY OF WEST ALLIS COMMNITY DEVELOPMENT 7525 W GREENFIELD AV WEST ALLIS WI 53214

OGDEN REALTY 8112 W BLUEMOUND RD WAUWATOSA WI 53213

LUKE RADOMSKI c/o CITY OF WEST ALLIS COMMUNTY DEVELOPMENT 7525 W GREENFIELD AV MILWAUKEE WI 53219

EMMA WARNER 8112 W BLUEMOUND RD MILWAUKEE WI 53213

MARIE ANDERSON 8112 W BLUEMOUND RD MILWAUKEE WI 53213

METROPOLITAN MILWAUKEE FAIR HOUSING COUNCIL

State of Wisconsin
Dept of Workforce Development
Equal Rights Division

1. Complainant Information

# Discrimination Complaint Fair Housing

ERD Case # CR

2. Respondent Information

RECEIVED

For Office Use

JUL 29 2020

DWD/Equal Rights Division Milwaukee, WI

Important!! Please Read All Of The Instructions On Page 3 Before Starting
Type Or Print In Black Ink

Personal information you provide may be used for secondary purposes. [Privacy Law, s. 15.04 (1)(m) Wisconsin Statutes].

Last Name	Name of the housing provider you believe discriminated against you. If more than one respondent, list each
First Name PORTIA	separately on extra sheet.
Initial 1	July Radompti 7523 W. Greenfield Avance
Street Address	made Regulated will a may broken
7319 W. Dreyer Place, #3  City / / Oll: State Zip Code,	Street Address WI 53213 manie Andrew M
West Alus W1 53219	(see abuse)
Home Telephone Number (AI4) 526-8894	West Polis (414) 342-8460 State Zip Code
Work Telephone Number ( )	(800) 276-7260 Ogdan
3. Your complaint may be filed with another	agency unless you check "no" below
Yes See #3, in the instructions page, for	more details
4. County in which the discrimination occur	red?
Name of County Milwarkee County	
0.1. 1.1. 1.1	. (For example: "sex-female," "race-African American,"
"disability-visual impairment," "sexual orientation-	perhated my anxiological account my air cleares & halking as
Disability-Neck, back; euto-inmune Landbod (	West this) is over a mile from the property & has
Consistently blamed, accused of Yhren	lened me bused on neighbor complaints. The
management company is onsite but	not offer 5 pm) forly during the week in one of
many buildings. 22 months ago,	a now neighbor moved beneath me from a
Rough arow & She & her 42 year old	dandator began bonging on my dors of Shouting
insults of threats. The doubler (upadien)	not liveline byen cilling paice. Fellow towards  4 hove been a venter for years.) To date they  5, pounding on my door don 4 vight & ques
do not offequire call police on me	& hove been a venter for years.) To date they
have citled the police prev 30x	5, pourding on my door day & right & well
usil help me or devend me. Who	building Neither monathmost worklow Alle
Notices to me although shoust al	L palice reports have Stated no noise? 239
V	

(They refused to rent to me or I was evicted or they charged higher rent, etc.) Then, say why you believe you were treated differently because of the basis you listed above. 7. DATES: (month/day/year) When did the above action(s) first happen On what date did it last happen June 2009 Friday JUW 24, 2020 8. By my signature below, I acknowledge that I have read the complaint; that to the best of my knowledge, information and belief, the complaint is true and correct, and that the complaint is not being used for any improper purpose, such as to harass the party against whom the complaint is filed. I understand that this complaint is an open record and may be provided to the employer or others under the provisions of Wiscopsin's Open Records Law. Signature of Complainant or Authorized Representative Date Signed 7/26

6. STATEMENT: What did the respondent do? List each action you believe was discriminatory.



City Attorney's Office attorney@westalliswi.gov Office: 414.302.8450 Fax: 414.302.8444

Kail Decker
City Attorney
Sheryl L. Kuhary
Deputy City Attorney
Nicholas S. Cerwin
Rebecca Monti
Principal Assistant City Attorneys

October 13, 2022

West Allis Common Council 7525 West Greenfield Avenue West Allis, WI 53214

RE: Monthly Claims Report - October 18, 2022

Dear Common Council:

Pursuant to §2.15(3)(b) of the West Allis Revised Municipal Code, I am submitting the following report of claims paid and claims recommended for disallowance for the month identified above.

#### Claims Recommended to be Placed on File

Name of Claimant	Date of Claim (Incident)	Amount Paid	Legistar No.	CVMIC Incident No.
Portia Wright v. West Allis Housing, et al. ERD Case No. CR201400840 & CR202001716		\$500.00	2020-0557	20-1331

Claims Recommended to Deny (Disallowance)

Name of Claimant	Date of Claim (Incident)	Claim Amount	Legistar No.	CVMIC Incident No.
Robert Arneson	7/01/22	\$163.53	2022-0802	22-1218
Wisconsin Bell, Inc., dba AT&T	6/2/22	1,376.78	2022-0883	22-1405
Kristie Ford	8/6/22	261.55	2022-0981	22-1757
Raistlin Jacobs	7/22/22	3,034.71	2022-0906	22-1574

Any claims in excess of \$10,000 are reported out separately for the committee and council's consideration. I ask that this report be accepted and placed on file.

For additional information on any of the above-reference claims, please do not hesitate to contact my office.

Sincerely,

Rebecca Monti

Principal Assistant City Attorney

cc: City Clerk

City of West Allis • 7525 West Greenfield Avenue • West Allis, WI 53214 • www.westalliswi.gov



### CLAIMANT CONTACT INFORMATION

Name: Robert Arneson Phone: 414-315-7256  Address: 1321 N. 12135 St. Email: rameson 250 gmail.com  Waywatosa 53226
INSTRUCTIONS  Complete this form, print and sign it, and serve a hard copy upon the West Allis City Clerk. If you have questions about how to fill out this form, please contact a private attorney who can assist you.  NOTICE OF CLAIM
Date of incident: 7/1/22 Time of day: 5:45 PM  Location: 7300 block of Greenfield Are.
Describe the circumstances of your claim here. You may attach additional sheets or exhibits. Some helpful information may be the police report, pictures of the incident or damage, a diagram of the location, a list of injuries, a list of property damage, names and contact information for witnesses to the incident, and any other information relevant to the circumstances.
- See attached e-mail cossespondence.
- I spoke with Sgt. Orlowski today (7.16/22) and
he agreed with me that the No Parking signage
was inadequate for the event and I should be reimbursed for the cost of towing.
Check one:  I am seeking darnages at this time (complete Claim Amount section below)  I am submitting this notice without a claim for damages. This claim is not complete and will not be processed until I submit a claim for damages on a later date.
Signed: Date:
CLAIM AMOUNT  To complete this claim, attach an itemized statement of damages sought. If any damages are for repair to property, include at least 2 estimates for repairs.
The total amount sought is: \$

CITY OF WEST ALEAVE 6 JUL '22 PM1:22

PRINT



#### Robert Arneson < rarneson 25@gmail.com>

#### Notice of claim form for the tow fees

1 message

Ricky Orlowski < ROrlowski@westalliswi.gov>

To: "rarneson25@gmail.com" <rameson25@gmail.com>

Wed, Jul 6, 2022 at 11:14 AM

Ricky Orlowski has shared a OneDrive for Business file with you. To view it, click the link below.



Notice of Claim Form 1.pdf

Bob,

Attached to this email is the claim form I spoke to you about. Please fill that out and drop off at the City of West Allis City Hall-Clerk's office. I have voided out your parking citation and you should mention this in the explanation section as well as attaching your original email sent to the PD.

Should you run into any problems, either email me or leave me a message and I'll get back to you ASAP.

Thanks,

#### Ricky Orlowski

Sergeant | Police Department City of West Allis

11301 W. Lincoln Ave. | West Allis, WI 53227 Office: 414-302-8130 | Dept: 414-302-8000

thatswhywestallis.com

City offices are open to the public with limited hours. City Hall public hours are 11:30 a.m. - 4:30 p.m., Monday - Friday. Access to the building will only be available through the south entrance. Visitors to the building will be greeted at our new customer service center and, if needed, escorted to their destination within the building. Many City services can be accessed online at www.westalliswi.gov/mycityhall or by appointment with specific departments.

The City of West Allis is subject to Wisconsin Statutes related to public records. Unless otherwise exempted from the public records law, senders and receivers of City of West Allis e-mail should presume that e-mail is subject to release upon request, and is subject to state records retention requirements. See City of West Allis full e-mail disclaimer at http://www.westalliswi.gov/emaildisclaimer



#### Robert Arneson <arneson25@gmail.com>

### Online Form Submittal: Email Police Department

1 message

noreply@civicplus.com <noreply@civicplus.com> Reply-To: rarneson25@gmail.com To: rarneson25@gmail.com

Mon, Jul 4, 2022 at 11:52 AM

### **Email Police Department**

Use this form to send an email message to the City of West Allis Police Department. Emails are generally answered during normal business hours, Monday - Friday, 8:00 am - 5:00 pm.

If you are experiencing a life threatening emergency, call 9-1-1 to receive immediate attention.

If you have an urgent or time sensitive matter that is not a life threatening emergency, please call the Non-Emergency number, (414) 302-8000, to receive attention by the West Allis Police Department Communication Center.

From:

rarneson25@gmail.com

First name:

Robert

Last name:

Arneson

Phone number:

414-315-7256

Message:

On Friday July1st, my family (wife, 2 boys), joined family friends of ours (Cohen family of West Allis) for dinner at Camino Restaurant at approximately 5:15; we like to patronize local restaurants. We were driving East on Greenfield Ave. looking for parking and found a spot in the 7300 block. There were a number of chairs set up along Greenfield Ave. with no one sitting in them. I assumed people were reserving spots for a 4th of July Parade. We went into the restaurant and joined the Cohen's for dinner. They are West Allis residents (we live in Wauwatosa) and told us that apparently, there was a parade that night starting at 7:00. They have lived in West Allis for a number of years and did not know about it. At 6:00, I thought I should go move our car off Greenfield Ave. with the parade starting in 1 hour. I exited the restaurant, looked west and found that our Honda Pilot had been towed. I went back into Camino, told my wife and the Cohen's what happened and they were as shocked as I was. Shane & I went outside to locate a Police Officer to find out where the tow lot is. We did find an Officer; he informed us of the location of the tow lot. He also mentioned

that prior to towing, they go into the bars and restaurants along Greenfield and tell the Manager of the establishments to make an announcement about the Parade needing cars off of Greenfield. I confirmed with the Manager of Camino that no Officer came into the restaurant to do this. I also checked the NO PARKING sign, 5:30-9:00 (I have a picture but there is no way to attach to this correspondence) and there was 1 temporary sign per city block on Greenfield, approximately 5 feet high which is not nearly enough signage for the distance that needed to be covered. I was parked on the East end of the 7300 block; the sign was located in the middle of the block partially blocked by a large SUV when we initially parked. In addition to the \$163 towing bill, I received a \$30 parking ticket which was written @ 5:45. The tow company arrived @ 5:50. I went out to move the vehicle @ 6:00; so 10 minutes cost me almost \$200, along with a \$90 family restaurant bill. In addition, traffic was allowed to continue on Greenfield Ave. until at least 6:40 from our observing, but towing cars who are patronizing businesses begins @ 5:45? In summary, I respectfully request a refund of the \$163 tow bill and the \$30 parking ticket be dismissed due to the lack of adequate signage and that traffic was allowed to continue on the street until at least 6:40pm.




TOWING

OWNER/ RÉPRESENTATIVE

N & S TOWING, INC. 1719 So. 83rd Street • West Allis, WI 53214 476-8697 • Fax 476-7828

- 24 HOUR ROAD SERVICE-



TOWED FOR Propert Joseph American	DATE	7/1/2	2	CASH	><
ADDRESS 1321 N. 1213 St. Locurco 532				CHARGE	
PLATBED TOW SERVICE CALL	7.  RO#	PD#		DRIVER	OFF
STATE JL WA 2016	7360 blk	of G.F	1	125	00
VIN # MILEAGE				30	00
NAME				The second of th	
ADDRESS PHONE (					
	ADVANCE CHARG	iES			
	STORAGE /	FO# DRIVER OFF			
agree to not hold NRS Towing responsible for damages done to my vehicle due to services provided by them unless negligence can be proven and also I agree to pay total amount of invoice according to card issuers agreement	AUTHORIZATION	033000	) TAX	8	53
and/or N&S Towing's billing policy if credit voucher.			TOTAL	11.3	53
x X					5287

DRIVER



City Attorney's Office attorney@westalliswi.gov Office: 414.302.8450 Fax: 414.302.8444

Kail Decker
City Attorney
Sheryl L. Kuhary
Deputy City Attorney
Nicholas S. Cerwin
Rebecca Monti
Principal Assistant City Attorneys

October 13, 2022

West Allis Common Council 7525 West Greenfield Avenue West Allis, WI 53214

RE: Monthly Claims Report - October 18, 2022

Dear Common Council:

Pursuant to §2.15(3)(b) of the West Allis Revised Municipal Code, I am submitting the following report of claims paid and claims recommended for disallowance for the month identified above.

#### Claims Recommended to be Placed on File

Name of Claimant	Date of Claim (Incident)	Amount Paid	Legistar No.	CVMIC Incident No.
Portia Wright v. West Allis Housing, et al. ERD Case No. CR201400840 & CR202001716		\$500.00	2020-0557	20-1331

Claims Recommended to Deny (Disallowance)

Name of Claimant	Date of Claim (Incident)	Claim Amount	Legistar No.	CVMIC Incident No.
Robert Arneson	7/01/22	\$163.53	2022-0802	22-1218
Wisconsin Bell, Inc., dba AT&T	6/2/22	1,376.78	2022-0883	22-1405
Kristie Ford	8/6/22	261.55	2022-0981	22-1757
Raistlin Jacobs	7/22/22	3,034.71	2022-0906	22-1574

Any claims in excess of \$10,000 are reported out separately for the committee and council's consideration. I ask that this report be accepted and placed on file.

For additional information on any of the above-reference claims, please do not hesitate to contact my office.

Sincerely,

Rebecca Monti

Principal Assistant City Attorney

cc: City Clerk

City of West Allis • 7525 West Greenfield Avenue • West Allis, WI 53214 • www.westalliswi.gov

Page: 1 of 3



#### 07/29/2022

WISCONSIN BELL, INC., DBA AT&T WISCONSIN RISK MANAGEMENT SERVICES 1010 PINE 6W-P-02 ST LOUIS, MO 63101

CITY OF WEST ALLIS WATER DEPT 6300 MCGEOCH AVE WEST ALLIS, WI 53214

Re: Demand and Claim for Damages

Claim Number: AMER-25-202206-50-0087-RA1

WISCONSIN BELL, INC., DBA AT&T WISCONSIN ("AT&T") hereby asserts this Demand and Claim for Damages (the "Demand") in the amount of \$1,376.78 as payment for damages that CITY OF WEST ALLIS WATER DEPT caused to AT&T's property or assets located at 6600 w mitchell, WEST ALLIS CITY, WI on or about 06/02/2022 (the "Incident"). Specifically, CITY OF WEST ALLIS WATER DEPT, West allis water works was digging at intersection of 66 th and mitchell when they damaged our 4 pack under road, see photos. Called in west allis public works.

Below are the components of the payment for damages demanded by AT&T that resulted from the Incident. The Labor Cost includes but is not limited to, personnel, equipment, vehicles, and an allocation of general and administrative overhead.

LABOR COST \$577,94
MATERIALS/UNIT COST ITEMS \$14.87

CONTRACTOR COST \$783.97

TOTAL DAMAGES \$1,376.78 Breakdown of Demand and Claim for Damages Attached

CITY OF WEST ALLIS WATER DEPT and AT&T agree that CITY OF WEST ALLIS WATER DEPT's full and complete payment of this Demand (the "Payment") within 30 days of the date indicated above, and AT&T's receipt and acceptance of the Payment, constitutes a full and final settlement and mutual release with regard to any and all liability related to this Demand and the Incident (the "Release"). Nothing herein shall require AT&T to accept any payment that is less than the Demand, and AT&T's receipt and retention of any such partial payment, the Release notwithstanding, shall not preclude AT&T from seeking recovery of the remaining balance of the Demand. AT&T reserves the right to seek additional damages, attorneys' fees, and costs where and as permitted by law. This Release is governed by the Terms and Conditions on the reverse side of this page, which are incorporated in their entirety herein by reference.

If you or your insurance carrier wish to discuss this Demand, or if you wish to request more detailed information about it, including the components and calculation of AT&T's damages, you may contact AT&T by phone at 844-859-3269, email at RMSCEN@att.com, or fax at 800-363-3234.

AT&T is willing to discuss resolving this matter for a lesser amount if and only if you contact AT&T and secure payment within 30 days of receiving this demand letter.

#### TERMS AND CONDITIONS

These Terms and Conditions in their entirety are incorporated into, and are an essential part of, the Demand and Claim for Damages on the reverse side of this page. The terms "Incident," "Payment," and "Demand" as used herein are defined on the reverse side of this page, and such definitions are incorporated by reference into these Terms and Conditions.

Upon CITY OF WEST ALLIS WATER DEPT's Payment to WISCONSIN BELL, INC., DBA AT&T WISCONSIN ("AT&T") and AT&T's receipt and acceptance thereof, CITY OF WEST ALLIS WATER DEPT and AT&T agree to FULLY and FINALLY RELEASE each other as follows:

AT&T, for and on behalf of itself and its parent company, affiliates, related entities, predecessor and successor entities, subsidiaries, and all of their respective officers, directors, employees, insurers, and assigns, on one hand, and CITY OF WEST ALLIS WATER DEPT, for itself, himself, or herself and, as applicable, its, his, or her parent company, affiliates, related entities, predecessor and successor entities, subsidiaries, officers, directors, employees, insurers, heirs, predecessors, successors, assigns, partners, contractors, and subcontractors (hereinafter collectively, "Damager"), on the other hand, do hereby FULLY and FINALLY RELEASE one another and covenant not to sue one another or make any further claim, whether known or unknown, in tort, contract, or pursuant to statute or regulation, or take any other form of legal action against the other, for any matter relating to, arising from, or in any way connected to the above-referenced Incident or Demand, as defined on the reverse side of this page. The above and foregoing notwithstanding, AT&T's retention of any partial payment less than the full and complete amount of the Demand shall not preclude AT&T from seeking recovery of the remaining balance of the Demand, including, as permitted by law, its attorneys' fees, costs, and expenses, including amounts incurred because this demand was not timely paid.

Damager represents and warrants that it, he, or she has had a full opportunity to investigate AT&T's Demand, as well as the underlying Incident, and makes the Payment and agrees to and accepts these Terms and Conditions, including, but not limited to, the FULL and FINAL RELEASE above, at arms' length, relying solely on its own assessment of anything stated or not stated by AT&T related, directly or indirectly, to the Incident, the Payment, and/or the Demand, including, but not limited to, the categories of damages enumerated therein, the amount demanded for each category, the manner in which AT&T calculated the amount, or the elements included in those calculations. Damager understands that by entering into this RELEASE it waives the right to claim that the damages demanded by AT&T were improper, excessive, incorrectly calculated, or otherwise unlawful.

Damager represents and warrants that it, he, or she has had the opportunity to discuss these Terms and Conditions and the Demand on the reverse side of this page with an attorney or other competent advisor. Damager covenants and agrees that Damager's Payment, or any partial payment retained by AT&T, with no further action required or contemplated by Damager or AT&T, constitutes Damager's compromise, settlement, and FULL and FINAL RELEASE of any and all claims of liability related to the Incident, the Payment, and the Demand.

Page: 3 of 3 Date: 07/29/2022



### **Breakdown of Demand and Claim for Damages**

Claim Number: AMER-25-202206-50-0087-RA1

LABOR COST

 EMPLOYEE
 DATE OF REPAIR
 REG HRS
 REG RATE
 OVT HRS
 OVT RATE
 DBL HRS
 DBL RATE
 AMOUNT

 KK
 06/03/2022
 5.00
 115.5881308
 \$577.94

Labor Cost Sub-Total \$577.94

MATERIALS/UNIT COST ITEMS

 DESCRIPTION
 QUANTITY
 UNIT COST
 AMOUNT

 NDC TROUBLE TICKET
 1
 8,3900000
 \$8,39

 NCSC TROUBLE TICKET
 1
 6,4800000
 \$6,48

 Materials/Unit Cost Items Sub-Total
 \$14.87

CONTRACTOR COST

CONTRACTOR NAME

KEN BECKER AND SONS, INC.

\$783.97

Contractor Cost Sub-Total \$783.97

Total Demand and Claim for Damages \$1,376.78



### TOTAL AMOUNT OF DEMAND AND CLAIM FOR DAMAGES: \$1,376.78

Return this page with Paymo	ent.
Payment enclosed: \$	(Please write Claim # on check or money order.)
For Payment by credit card,	please call 844-859-3269 to make payment by phone
We do not accept cash.	
Claim # AMER-25-202206-50-	-0087-RA1
Remit Payment for Demand	and Claim for Damages to:

AT&T PO BOX 5070 CAROL STREAM IL 60197-5070

վերկիկը, արժվակերի իրարակին իրի արինանը



AT&T Risk Management 1010 Pine, 6W-P-02 St. Louis, MO 63101 RETURN SERVICE REQUESTED

CONTRACT NO: 2		CITY	OF WEST A			GINEERING UND REPORT			REPORT N	o. 32
PLAN FILE NO.:	N-14	17					DAY/DATE TH. 6/2			
ACCOUNT NO.: PZ	2223			WEATHER & TEMP 1ST 1/2 SINNY, 510 2ND 1/2 760						
N: 66th St. FROM: National			TO: Mitchell		-	CONT	TRACTOR: La	Londe	_	
LABOR	?			QUIPMENT STRUCTURES						
		Lunc				LOCATION			Lucari	
DESCRIPTION	NO.	HRS.	DESCRIPTION	NO.	HRS.	LOCATION	SIZE/TYPE	CONNS.	WORK COMP	VERT. FT.
FM- JAY	1	8	Backhoe	2	8					
OP-	2	8	Loader	1	8					
LAB-	2	8	Skidloader	(	8					
			Trucks	1	8					
SKETCH OF WORK			Milmas Milmas Milmas Milmas	04122 EF! 80	SIVAL	73. * D N	STOLT	- NEW I	V.M.	N.T.S.
	AR	CC	ZAWAST BAY (1991 AV YY (2002		G	SrA 1+22-2	TTA DIST	-		

SIZE & DES	SCRIPTION		LOCATION		712					
12" GA	S XING	STA OH	244			UNDAM	ACED. WA	TOU DOG O	N SITE	
BES XIN	G	STA O+	295					7 10 9	· inc	
16' SECTION	OF ATIT PX	G. NIS	MITCHELL	INT	3					
						-	TIRES 1	LOCK INT	ACT	
						7	ATET MIT	INFIED TOD	AY.	
STA'	TION TO	LINEAL FT.	SIZE OF UTILITY	KIND OF UTILITY	TYPE OF SECTION	KIND OF PIPE	JOINT TYPE	100,000,000	RACTOR	
								FROM	7AM	
								ТО	3 PM	
								TOTAL	8 HR	
	12" GA. BES XIV	BES XING 16' SCETTON OF ATT PH	M2" GAS XINC STA OH BES XING STA OH IG SECTION OF ATHT PXG. N/S	12" GAS XINC STA 0+241 BES XING STA 0+295 IC SECTION OF ATHT PXS. N/S MITCHELL  STATION LINEAL SIZE OF	12" GAS XINC STA 0+241  BES XING STA 0+295  IC SECTION OF ATHT PXS. N/S MITCHELL INT.  STATION LINEAL SIZE OF KIND OF	F.L. SEWER  12" GAS XINC STA 0+244  BES XING STA 0+295  IG SECTION OF ATT PXE, N/S MITCHELL INT.	F.L. SEWER  12" GAS XINC STA 0+244 UNDAM  BES XING STA 0+255 UNDAM  IC SECTION OF ATHT PXC. N/S MITCHELL INT. VCP P  STATION LINEAL SIZE OF KIND OF TYPE OF KIND	F.L. SEWER  12" GAS XINC STA 0+244 UNPAMAGED. HAT  BES XING STA 0+295 UINDAMAGED  IC SECTION OF ATT PKS, N/S MITCHELL INT. VCP PKG SAGGI  WIRES A  ATLT MIT	F.L. SEWER  12" GAS XINC STA 0+244 UNPAMAGED. WATCH DIG OF BES XING STA 0+295 UNPAMAGED  16' SCITION OF ATHT PXS., N/S MITCHELL INT. VCP PKG SAEGNG, CLAY & WIRES LOOK INT. ATLT MITIFIED TOP  STATION LINEAL SIZE OF KIND OF TYPE OF KIND JOINT CONTERPORT OF PROMISE TYPE TO FROM TO FT. UTILITY UTILITY SECTION OF PIPE TYPE TO FROM TO	

INSPECTOR GRANK LOUNG

WORKING DAY CHARGE CW CNW RAIN WET NO

Page: 1 of 3



#### 07/29/2022

WISCONSIN BELL, INC., DBA AT&T WISCONSIN RISK MANAGEMENT SERVICES 1010 PINE 6W-P-02 ST LOUIS, MO 63101

CITY OF WEST ALLIS WATER DEPT 6300 MCGEOCH AVE WEST ALLIS, WI 53214

Re: Demand and Claim for Damages

Claim Number: AMER-25-202206-50-0087-RA1

WISCONSIN BELL, INC., DBA AT&T WISCONSIN ("AT&T") hereby asserts this Demand and Claim for Damages (the "Demand") in the amount of \$1,376.78 as payment for damages that CITY OF WEST ALLIS WATER DEPT caused to AT&T's property or assets located at 6600 w mitchell, WEST ALLIS CITY, WI on or about 06/02/2022 (the "Incident"). Specifically, CITY OF WEST ALLIS WATER DEPT, West allis water works was digging at intersection of 66 th and mitchell when they damaged our 4 pack under road, see photos. Called in west allis public works.

Below are the components of the payment for damages demanded by AT&T that resulted from the Incident. The Labor Cost includes but is not limited to, personnel, equipment, vehicles, and an allocation of general and administrative overhead.

LABOR COST \$577.94

MATERIALS/UNIT COST ITEMS \$14.87

CONTRACTOR COST \$783.97

TOTAL DAMAGES \$1,376.78 Breakdown of Demand and Claim for Damages Attached

CITY OF WEST ALLIS WATER DEPT and AT&T agree that CITY OF WEST ALLIS WATER DEPT's full and complete payment of this Demand (the "Payment") within 30 days of the date indicated above, and AT&T's receipt and acceptance of the Payment, constitutes a full and final settlement and mutual release with regard to any and all liability related to this Demand and the Incident (the "Release"). Nothing herein shall require AT&T to accept any payment that is less than the Demand, and AT&T's receipt and retention of any such partial payment, the Release notwithstanding, shall not preclude AT&T from seeking recovery of the remaining balance of the Demand. AT&T reserves the right to seek additional damages, attorneys' fees, and costs where and as permitted by law. This Release is governed by the Terms and Conditions on the reverse side of this page, which are incorporated in their entirety herein by reference.

If you or your insurance carrier wish to discuss this Demand, or if you wish to request more detailed information about it, including the components and calculation of AT&T's damages, you may contact AT&T by phone at 844-859-3269, email at RMSCEN@att.com, or fax at 800-363-3234.

AT&T is willing to discuss resolving this matter for a lesser amount if and only if you contact AT&T and secure payment within 30 days of receiving this demand letter.

#### TERMS AND CONDITIONS

These Terms and Conditions in their entirety are incorporated into, and are an essential part of, the Demand and Claim for Damages on the reverse side of this page. The terms "Incident," "Payment," and "Demand" as used herein are defined on the reverse side of this page, and such definitions are incorporated by reference into these Terms and Conditions.

Upon CITY OF WEST ALLIS WATER DEPT's Payment to WISCONSIN BELL, INC., DBA AT&T WISCONSIN ("AT&T") and AT&T's receipt and acceptance thereof, CITY OF WEST ALLIS WATER DEPT and AT&T agree to FULLY and FINALLY RELEASE each other as follows:

AT&T, for and on behalf of itself and its parent company, affiliates, related entities, predecessor and successor entities, subsidiaries, and all of their respective officers, directors, employees, insurers, and assigns, on one hand, and CITY OF WEST ALLIS WATER DEPT, for itself, himself, or herself and, as applicable, its, his, or her parent company, affiliates, related entities, predecessor and successor entities, subsidiaries, officers, directors, employees, insurers, heirs, predecessors, successors, assigns, partners, contractors, and subcontractors (hereinafter collectively, "Damager"), on the other hand, do hereby FULLY and FINALLY RELEASE one another and covenant not to sue one another or make any further claim, whether known or unknown, in tort, contract, or pursuant to statute or regulation, or take any other form of legal action against the other, for any matter relating to, arising from, or in any way connected to the above-referenced Incident or Demand, as defined on the reverse side of this page. The above and foregoing notwithstanding, AT&T's retention of any partial payment less than the full and complete amount of the Demand shall not preclude AT&T from seeking recovery of the remaining balance of the Demand, including, as permitted by law, its attorneys' fees, costs, and expenses, including amounts incurred because this demand was not timely paid.

Damager represents and warrants that it, he, or she has had a full opportunity to investigate AT&T's Demand, as well as the underlying Incident, and makes the Payment and agrees to and accepts these Terms and Conditions, including, but not limited to, the FULL and FINAL RELEASE above, at arms' length, relying solely on its own assessment of anything stated or not stated by AT&T related, directly or indirectly, to the Incident, the Payment, and/or the Demand, including, but not limited to, the categories of damages enumerated therein, the amount demanded for each category, the manner in which AT&T calculated the amount, or the elements included in those calculations. Damager understands that by entering into this RELEASE it waives the right to claim that the damages demanded by AT&T were improper, excessive, incorrectly calculated, or otherwise unlawful.

Damager represents and warrants that it, he, or she has had the opportunity to discuss these Terms and Conditions and the Demand on the reverse side of this page with an attorney or other competent advisor. Damager covenants and agrees that Damager's Payment, or any partial payment retained by AT&T, with no further action required or contemplated by Damager or AT&T, constitutes Damager's compromise, settlement, and FULL and FINAL RELEASE of any and all claims of liability related to the Incident, the Payment, and the Demand.

Page: 3 of 3 Date: 07/29/2022



### Breakdown of Demand and Claim for Damages

Claim Number: AMER-25-202206-50-0087-RA1

LABOR COST

 EMPLOYEE
 DATE OF REPAIR
 REG HRS
 REG RATE
 OVT HRS
 OVT RATE
 DBL HRS
 DBL RATE
 AMOUNT

 KK
 06/03/2022
 5.00
 115.5881308
 \$577.94

Labor Cost Sub-Total \$577.94

MATERIALS/UNIT COST ITEMS

 DESCRIPTION
 QUANTITY
 UNIT COST
 AMOUNT

 NDC TROUBLE TICKET
 1
 8.3900000
 \$8.39

 NCSC TROUBLE TICKET
 1
 6.4800000
 \$6.48

Materials/Unit Cost Items Sub-Total \$14.87

CONTRACTOR COST

CONTRACTOR NAME
KEN BECKER AND SONS, INC.

Contractor Cost Sub-Total \$783.97

Total Demand and Claim for Damages \$1,376.78

**AMOUNT** 

\$783.97



### TOTAL AMOUNT OF DEMAND AND CLAIM FOR DAMAGES: \$1,376.78

Return this page with Paym	nent.
Payment enclosed: \$	(Please write Claim # on check or money order.)
For Payment by credit card,	please call 844-859-3269 to make payment by phone
We do not accept cash.	
Claim # AMER-25-202206-50	0-0087-RA1
Remit Payment for Demand	l and Claim for Damages to:

AT&T PO BOX 5070 CAROL STREAM IL 60197-5070

Դրվրենվիկընկակներվկրայիկիր/կիկով/կին



AT&T Risk Management 1010 Pine, 6W-P-02 St. Louis, MO 63101 RETURN SERVICE REQUESTED



City Attorney's Office attorney@westalliswi.gov Office: 414.302.8450 Fax: 414.302.8444

Kail Decker
City Attorney
Sheryl L. Kuhary
Deputy City Attorney
Nicholas S. Cerwin
Rebecca Monti
Principal Assistant City Attorneys

October 13, 2022

West Allis Common Council 7525 West Greenfield Avenue West Allis, WI 53214

RE: Monthly Claims Report - October 18, 2022

Dear Common Council:

Pursuant to §2.15(3)(b) of the West Allis Revised Municipal Code, I am submitting the following report of claims paid and claims recommended for disallowance for the month identified above.

#### Claims Recommended to be Placed on File

Name of Claimant	Date of Claim (Incident)	Amount Paid	Legistar No.	CVMIC Incident No.
Portia Wright v. West Allis Housing, et al. ERD Case No. CR201400840 & CR202001716		\$500.00	2020-0557	20-1331

Claims Recommended to Deny (Disallowance)

Name of Claimant	Date of Claim (Incident)	Claim Amount	Legistar No.	CVMIC Incident No.
Robert Arneson	7/01/22	\$163.53	2022-0802	22-1218
Wisconsin Bell, Inc., dba AT&T	6/2/22	1,376.78	2022-0883	22-1405
Kristie Ford	8/6/22	261.55	2022-0981	22-1757
Raistlin Jacobs	7/22/22	3,034.71	2022-0906	22-1574

Any claims in excess of \$10,000 are reported out separately for the committee and council's consideration. I ask that this report be accepted and placed on file.

For additional information on any of the above-reference claims, please do not hesitate to contact my office.

Sincerely,

Rebecca Monti

Principal Assistant City Attorney

cc: City Clerk

City of West Allis • 7525 West Greenfield Avenue • West Allis, WI 53214 • www.westalliswi.gov



### **CLAIMANT CONTACT INFORMATION**

Name: Kristre Ford	Phone: <u>(773)</u> 690-3591
Address: WIBON8170 Destiny Dr. Menomonee Falls, WI 63051	Email: Kristie 3 Ford @Gmail.com
THE PARTY WI 5505	
INSTRUC	CTIONS
Complete this form, print and sign it, and serve you have questions about how to fill out this fo assist you.	a hard copy upon the West Allis City Clerk. If rm, please contact a private attorney who can
NOTICE O	OF CLAIM
~ / /	T OLI HIV
Date of incident: 8/6/22	Time of day:(1 : 30 A
Location: 1464 S 79m St.	
Describe the circumstances of your claim here. Some helpful information may be the police rediagram of the location, a list of injuries, a linformation for witnesses to the incident, a circumstances.  Thank You for reading.	eport, pictures of the incident or damage, a
I paid for parking at the above address	(as seen in the purpose it was \$10)
for date 8/1/22. Payment was recreved	by the owner imported her that I
for date 8/18/22. Payment was recreved work for the Fair upon parking ! snowed in	ny pass. When 190+ off of work
I was unable to find my car in the dark &	needed to return the next day
lassuming I would have to pay an additioned	\$ \$10 For Palking another doubles
the property is he told me she would be hen	e court the direction of the Cour There
was no sign that said I would be toued (	refer to pictures) andranam or
signs of a time limit. These pictures were	taken the next day after I tound ?
pard for my rai to be at of the towing in would not have blocked any new venicles	mpand. No where it was originally
the knowledge most I work for the grounds i	there were several dans with one her
I (MAING THE BUSINESS & there being no cianage of	asked I believe the manager our track
were excessive foddironally because my car	was not in the spot that Manages it
were excessive predditronally because my car I had expected it to be in approximately funding	my the answer Martin It took a significant
tardy for work & be removed from 2 days totaling \$750 = \$500 of missed income +	of the state fair schedule each
	201.33 10W + 90 Mc1at
Check one:	
I am seeking damages at this time (complete	e Claim Amount section below)
	or damages. This claim is not asset at
will not be processed until I submit a claim for	or damages on a later date.
	The state of the s
Signed: dristic 1 Ford	Date: 9/22/22
0,0	
To complete this claim, attach an itemized at the	DUNT
To complete this claim, attach an itemized statemen for repair to property, include at least 2 estimates for	r repairs.
The total amount sought is: \$ 261.55 (tow	+ ticket) + 500 (work absence) Kr
(20015	5) vo
SAVE PRINT	
EST ALLIS	

F WEST ALLIS 22 SEP '22 PM3:54











3		Juliu uu	<i>,,,</i> ,,,,,,,,,,,,,,,,,,,,,,,,,,,,,,,,,	OLII, 2022	3					Alyssia Dor	minguez
			VISTA - 3P	M	5	BAND LIN	IEUP	3:3	30pm-6:30pm	Joe Wray MW + Band	
4			Atrium - 41		-6.				7 pm-10pm		1 
	Staff		Birch - 3:30		7 8	FLOATING SHIFT 1	G BAR	9:30AM-5:	OODM	MGR LICENSE	
			VISTA - 11P	M	9	Outdoor M	lega 1	9:30AW-5: Tony Stu		LICENSE	9:15 Ad
5			ium - Mid		10			Sammie S			0.15 Au
	E		rch - Midn		11	-		Tuan Lid	ldell		3:45 Gr
			Atrium - L		12			Michael Dyte		-	
6			/ISTA - Anr		13			Diana Hodk			
1	Breanna Eisner				14 15		. 1	Caroline Jeff Hu			3 barten 3 custar
2	Cameron Ahles		X - Atrium		16		1	Josh Eric			3 custa
3	Breanna Kneip				17			Adam Fries			
					18	Custard C	rew 1	Emma D	Davis		
4	Brittaney Check				19			Ray Rior	rdan		
5	Cameron Cichowic				20			Carter Ull			
6	Carter Ullberg		X - Birch		21	Odotal O	rew 3	Annie Me	ears	<u> </u>	
7	Dennis Canzoneri		X - Birch		23		G BAR			MGR	
8	Emily Linzmeyer				24			4:30PM-10		LICENSE	
9	Grace Masanz				25 26	i	10-04	Dennis Car			25-4
20	Jonathan Morales		X - Birch		27			Randy Ah Lyle Friesi			3 barter 3 custar
					28		regu z	Mary Ann			1 barba
21	Kristie Ford		x - Atriun		29	Indoor Bar	1	Sierra Sc			
22	Krystle Phillips		x - VISTA		30	Indoor Bar	2	Lauren W			
23	Kyle Buehner				31	1114551 54		Taylor Tea			1
24	Lauren Blair		x - VISTA		32			Lauren E	The same of the sa		
25	Liz Johnson		Х		34			Cassady R Kristic F			
26	Lucy Wirtz		x - Atrium	1	35	macer Bar	0	Tuan Lid			
27	Lyle Friesenhahn				36	-	rew 1	Lori LaP			
					37	Custard C	rew 2	Michael Dytc	hkowskji		
28	Maque Mathison				38			Liam Da			
29	Matt Elich				.39	Custard C	rew 4	Cora Bil	l <del>itz-</del>		
	4	120	S	ωъ	1	→ (O	0	m	A	0 5	
	Total	ate	No	0.8	Tat \	.50	Te C	EARNINGS	OLL	hea	
		® Fa	Ce	5 @	T \	® T	=	Z	E :	S =	
		State Fair - Bar 26.29 @ \$5.00	Service Fee	Atrium Hourly 30.85 @ \$5.00	State Fair Credit Tips	State Fair - Training 1.50 @ \$7.25	Credit Tips	GS	Amount Deposited	הואבניו הבהספוו Checking Account	
		.00 Ba	(D	url)	Cre	7 Tr	S		Po	iso on	
					dit	<u>a</u> .			S.	2 -	
					=======================================	eni			e d	7	
					SC						
	3										
	¢1 188 05	\$131.45	\$461.41	5	\$3	69	\$	2	€	*	
	ã	1.3	61.	\$154.25	\$358.96	10	172	RR	3	*	
	ת	45	41	25	96	\$10.88	\$372.00	CURRENT	18	0	
		\ /					)		\$1,186.58	1	
									8	4	
	0		(A)								
	<i>A</i>	\$1	\$3,4	\$	5	60	6				
	C 7 7 7 7 7 7 7 7 7 7 7 7 7 7 7 7 7 7 7	\$131	\$3,406	\$833	\$358	\$10	\$922				
	¢5.662.70	\$131.45	\$3,406.74	\$833.65	\$358.96	\$10.88	\$922.02	YTD			

Restrated and rome sonable of the source of

School of State of School of the School of t



City Attorney's Office attorney@westalliswi.gov Office: 414.302.8450 Fax: 414.302.8444

Kail Decker
City Attorney
Sheryl L. Kuhary
Deputy City Attorney
Nicholas S. Cerwin
Rebecca Monti
Principal Assistant City Attorneys

October 13, 2022

West Allis Common Council 7525 West Greenfield Avenue West Allis, WI 53214

RE: Monthly Claims Report - October 18, 2022

Dear Common Council:

Pursuant to §2.15(3)(b) of the West Allis Revised Municipal Code, I am submitting the following report of claims paid and claims recommended for disallowance for the month identified above.

#### Claims Recommended to be Placed on File

Name of Claimant	Date of Claim (Incident)	Amount Paid	Legistar No.	CVMIC Incident No.
Portia Wright v. West Allis Housing, et al. ERD Case No. CR201400840 & CR202001716		\$500.00	2020-0557	20-1331

Claims Recommended to Deny (Disallowance)

Name of Claimant	Date of Claim (Incident)	Claim Amount	Legistar No.	CVMIC Incident No.
Robert Arneson	7/01/22	\$163.53	2022-0802	22-1218
Wisconsin Bell, Inc., dba AT&T	6/2/22	1,376.78	2022-0883	22-1405
Kristie Ford	8/6/22	261.55	2022-0981	22-1757
Raistlin Jacobs	7/22/22	3,034.71	2022-0906	22-1574

Any claims in excess of \$10,000 are reported out separately for the committee and council's consideration. I ask that this report be accepted and placed on file.

For additional information on any of the above-reference claims, please do not hesitate to contact my office.

Sincerely,

Rebecca Monti

Principal Assistant City Attorney

cc: City Clerk

City of West Allis • 7525 West Greenfield Avenue • West Allis, WI 53214 • www.westalliswi.gov

2512 - OSOLe

## CLAIMANT CONTACT INFORMATION



Name:	Rais	till Ja	(06)	Phon	e: 414-5	10-7464	
Address:			St	Emai			ho + mai 1.00
	w c s +	Allis, wi			1		
Complete	thin for		INST	RUCTIONS			
you have	question	m, print and s	sign it, and se to fill out this	erve a hard of	copy upon t	he West Allis	City Clerk. I
assist you	1.	is about now	to im out this	s ioiiii, pieas	se contact a	private atto	rney who car
		7/27/	NOTIC	E OF CLAIM	1		
Date of inc	_	7/22/2	7		Time of da	y: Mornin	
Location:_	1623	S 6248	5+			J	9
diagram o	of the lo	cation, a list	your claim he be the polic of injuries, the incident	e report, ρισ a list of pr	ctures of the	e incident o	r damage, a
on gul	y 22no	I was;	formed b	y my mot	her Hote	ait to	1 1
had for	Han Or	AN CAR	parked in	Cart of a	na have	a city ira	branch
1 1.	1010	all I il	parted in	C.I	0, 40026	We rer	noved the
branch	and c	appear the	police to	tile a cr	eport. W	est Allis	police
report	#22	1080701					1
Than	lani	dal aca	au of an	temin 1	list of	damage	and
T non c	Lad	I f	py of an epails fro	3	1 1	1 1 1	CO (g)
25/11mg	ia cer (	cast of 14	charis too	m a 100	al auto	body she	P.
-							
heck one:							
l am	seeking	damages at the	nis time (comp	olete Claim A	Amount secti	ion below)	
will no	ot be pro	cessed until I	without a clair submit a clair	n for damage	es. This clai	im is not com	plete and
	1		- a oran	in for damag			
igned: _ 1	1000	4			Date:	8/53/5	٤
N. July			CLAIM A	MOUNT			
complete	this clair	n, attach an it	emized stater	nent of dam	ages sought	t. If any dam	ages are
горан то р	noperty,	include at lea	st 2 estimates	for repairs.			
ne total amo	ount sou	ght is: \$3,	034.71				

SAVE

PRINT

#### WESTWAY AUTO BODY, INC. 1412 SO 62ND ST. WEST ALLIS, WI 53214 PH. 414 259 1119 FX. 414 259 8081 FED. TAX I.D. 39-1255918

#### \*\*\* PRELIMINARY ESTIMATE \*\*\*

08/26/2022 01:06 PM

Owner

Owner: Raistlin Jacobs Address: 1653 s 62nd street City State Zip: West Allis, WI 53214

Email: decepticon2001@hotmail.com

Work/Day: (414)510-7464

FAX:

Inspection

Inspection Date: 08/26/2022 01:11 PM

Inspection Type:

Appraiser Name: michael maloney

Appraiser License #:

Repairer

Repairer: WESTWAYAUTOBODYINC Address: 1412 SOUTH 62ND ST. City State Zip: WEST ALLIS, WI 53214

Email: westwayautobody@sbcglobal.net

Contact: MICHAEL MALONEY

Work/Day: (414)259-1119 FAX: (414)259-8081

Target Complete Date/Time:

Days To Repair: 6

#### Vehicle

2010 Toyota Prius II 4 DR Hatchback 4cyl Hybrid 1.8 Continuously Variable Tr

Lic.Plate: APA-4334

Lic Expire:

**Prod Date:** Veh Insp#: Condition: Good Ext. Color: SILVER

Ext. Refinish: Two-Stage

Lic State: WI

VIN: JTDKN3DU0A5076363

Mileage: 133,000 Mileage Type: Actual

Code: Y1923A

Int. Color:

Int. Refinish: Two-Stage

#### **Options**

AM/FM CD Player Aluminum/Alloy Wheels Center Console Digital Instrument Panel Halogen Headlights Illuminated Visor Mirror Lighted Entry System Power Brakes Power Windows Side Airbags

Strg Wheel Radio Control

Air Conditioning Anti-Lock Brakes Climate Control For A/C Driver Knee Airbag Head Airbags Intermittent Wipers MP3 Decoder Power Door Locks Rear Window Defroster Split Folding Rear Seat Theft Deterrent System

Alarm System **Bucket Seats** Cruise Control Dual Airbags Heated Power Mirrors Keyless Entry System Overhead Console

Power Steering Rear Window Wiper/Washer Stability Cntrl Suspensn Tilt & Telescopic Steer

08/26/2022 01:15 PM

Tinted Glass Traction Control System Tire Pressure Monitor Trip Computer Tonneau/Cargo Cover Velour/Cloth Seats

Dama	.900					The second second				
Line	Op	Guide	МС	Description	on	MFR.Part No.	Price	ADJ% B%	Hours	R
Front B	Bump	er								
1		6	01	Cover, From		5211947917	\$292.26		2.9	SM
2	L	6	13	Cover,From	nt Bumper	Refinish 3.3 Surface 0.6 Two-stage setup 0.7 Two-stage			4.6	RF
3	E	45		Spoiler, Lo	wer Front	7685147030	\$181.39		INC	SM
	BR	92		Cover, Tow	Hook Access LT	Blend Refinish 0.1 Blend			0.1	RF
5	RI	419		Brkt,Front	Lic Plate	R & I Assembly			0.2	SM
		anel And	d Lan							
	RI	41		Lens, Head		R & I Assembly			0.2	SM
7	RI	42		Lens,Head	llamp RT	R & I Assembly			0.2	SM
		And Win	dshi							
8	E	83		Panel, Hoo Aluminui		5330147050	\$340.05		1.1	SM
9	L	83		Panel,Hoo	d	Refinish 2.7 Surface 1.1 Edge 0.7 Two-stage			4.5	RF
10	BR	103		Fender,Fro	ont LT	Blend Refinish 0.8 Blend 0.4 Two-stage			1.2	RF
11	BR	104		Fender,Fro	ont RT	Blend Refinish 0.8 Blend 0.4 Two-stage			1.2	RF
Manual	Entr	ies								
12	L			COLOR, S	AND & BUFF	Refinish			1.0*	RF
13	N			HAZARD.	WSTE. REM.	Additional Labor	\$5.00*			SM
14	N				AR EXTERIOR	Additional Labor	\$4.80*		0.2*	SM
15	N			FLEX ADD		Additional Labor	\$12.00*			RF
				TAPE JAN	IS	Additional Labor			0.5*	RF
	EC 17	tems		PLASTIC F	FILM FENDERS	Replace Economy	\$125.00*		2.0*	SM*
				МС	Message					
				01	CALL DEALER	R FOR EXACT PART # / PF	RICE			
				13		HOURS FIRST PANEL TO		WANCE		
Estim	ate T	otal & E	ntries	3						
DEM Pa	arts						\$813.70			
Other P	arts						\$146.80			
aint &	Mate	rials			13.1 Ho	ours @ \$46.00	\$602.60			
		rial Tota				@ 5.500%	12 2001 23	\$1,563.10 \$85.97		
		- S Mate						\$65.97		
abor				R	ate R	epair Hrs Total Hrs				

		Replace Hrs					
Sheet Metal (SM)	\$66.00	6.6	0.2	6.8	\$448.80		
Mech/Elec (ME)	\$120.00						
Frame (FR)	\$95.00						
Refinish (RF)	\$66.00	12.6	0.5	13.1	\$864.60		
Labor Total				19.9 H	ours	\$1,313.40	
Tax on Labor		@ 5	.500%		\$72.24		
Gross Total						\$3,034.71	
Net Total						\$3,034.71	

Alternate Parts Y/03/00/00/03/03 Cumulative 03/00/00/03/03 Zip Code: 53214 Default Rate Name Default

Audatex Estimating 8.1.425 Update 5a ES 08/26/2022 01:15 PM REL 8.1.425 Update 5a DT 07/01/2022

State Disclosure: Not Selected © 2022 Audatex North America, Inc.

2.8 HRS WERE ADDED TO THIS ESTIMATE BASED ON AUDATEX'S TWO-STAGE REFINISH FORMULA.

#### Op Codes

= User-Entered Value \* = Labor Matches System Assigned Rates E = Replace OEM NG = Replace NAGS EC = Replace Economy OE = Replace PXN OE Srpls UE = Replace OE Surplus ET = Partial Replace Labor EP = Replace PXN EU = Replace Recycled TE = Partial Replace Price PM = Replace PXN Reman/Rebit L = Refinish UM = Replace Reman/Rebuilt PC = Replace PXN Reconditioned UC = Replace Reconditioned TT = Two-Tone SB = Sublet Repair N = Additional Labor BR = Blend Refinish I = Repair IT = Partial Repair CG = Chipguard RI = R & I Assembly P = Check AA = Appearance Allowance RP = Related Prior Damage



This report contains proprietary information of Audatex and may not be disclosed to any third party (other than the insured, claimant and others on a need to know basis in order to effectuate the claims process) without Audatex's prior written consent.

© 2022 Audatex North America, Inc. AUDATEX is a trademark owned by Audatex North America, Inc. All rights reserved.

08/26/2022 01:15 PM Page 3 of 3



City Attorney's Office attorney@westalliswi.gov Office: 414.302.8450 Fax: 414.302.8444

Kail Decker
City Attorney
Sheryl L. Kuhary
Deputy City Attorney
Nicholas S. Cerwin
Rebecca Monti
Principal Assistant City Attorneys

October 13, 2022

West Allis Common Council 7525 West Greenfield Avenue West Allis, WI 53214

RE: Monthly Claims Report - October 18, 2022

Dear Common Council:

Pursuant to §2.15(3)(b) of the West Allis Revised Municipal Code, I am submitting the following report of claims paid and claims recommended for disallowance for the month identified above.

#### Claims Recommended to be Placed on File

Name of Claimant	Date of Claim (Incident)	Amount Paid	Legistar No.	CVMIC Incident No.
Portia Wright v. West Allis Housing, et al. ERD Case No. CR201400840 & CR202001716		\$500.00	2020-0557	20-1331

Claims Recommended to Deny (Disallowance)

Name of Claimant	Date of Claim (Incident)	Claim Amount	Legistar No.	CVMIC Incident No.
Robert Arneson	7/01/22	\$163.53	2022-0802	22-1218
Wisconsin Bell, Inc., dba AT&T	6/2/22	1,376.78	2022-0883	22-1405
Kristie Ford	8/6/22	261.55	2022-0981	22-1757
Raistlin Jacobs	7/22/22	3,034.71	2022-0906	22-1574

Any claims in excess of \$10,000 are reported out separately for the committee and council's consideration. I ask that this report be accepted and placed on file.

For additional information on any of the above-reference claims, please do not hesitate to contact my office.

Sincerely,

Rebecca Monti

Principal Assistant City Attorney

cc: City Clerk

City of West Allis • 7525 West Greenfield Avenue • West Allis, WI 53214 • www.westalliswi.gov

#### CITY OF WEST ALLIS RESOLUTION R-2022-0737

## RESOLUTION TO APPROVE THE YEAR 2023 OPERATING PLAN FOR THE DOWNTOWN WEST ALLIS BUSINESS IMPROVEMENT DISTRICT AND TO ADOPT THE SPECIAL ASSESSMENT METHOD AS STATED THEREIN (FINAL)

**WHEREAS**, the Board of the Downtown West Allis Business Improvement District ("BID") has submitted to the Common Council for approval the Year 2023 Operating Plan ("Plan") for the BID and a schedule of special assessments proposed to be levied under the plan ("Schedule"), said Plan and Schedule being on file in the office of the City Clerk under Preliminary Resolution R-2022-0705; and,

**WHEREAS**, the Common Council, pursuant to Preliminary Resolution R-2022-0705, reviewed and held the resolution until the public hearing for the Plan for the BID, and to exercise its police powers under Sections 66.0703 and 66.1109 of the Wisconsin Statutes, to levy special assessments under the Plan; and,

**WHEREAS**, the City Clerk gave due notice that the Plan and Schedule for the BID were open for public inspection at the Clerk's office and that all persons interested could appear before the Common Council and be heard concerning the matters contained in the Preliminary Resolution, Plan and Schedule; and,

**WHEREAS**, the Common Council met, pursuant to the aforesaid notice, at the time and place therein specified, and having considered all statements and communications concerning the BID.

**NOW THEREFORE,** BE IT RESOLVED by the Common Council of the City of West Allis:

- 1. That the Plan for the BID, and the Schedule proposed to be levied under the Plan, be and the same are hereby approved.
- 2. The properties against which the special assessments are proposed are benefited. The assessments shown on the Schedule are true and correct, have been determined on a reasonable basis and are hereby confirmed.
- 3. The special assessments to be levied under the Plan shall be placed upon the tax roll and collected against the property as provided by law.
- 4. All special assessments received under the Plan for the BID shall be placed in a segregated account in the City Treasury and disbursed in accordance with the provisions of Section 66.1109(4) of the Wisconsin Statutes.

Page 1 274

**SECTION 1:** <u>ADOPTION</u> "R-2022-0737" of the City Of West Allis Municipal Resolutions is hereby *added* as follows:

#### ADOPTION

R-2022-0737(Added)

#### PASSED AND ADOPTED BY THE CITY OF WEST ALLIS COUNCIL

	AYE	NAY	ABSENT	ABSTAIN
Ald. Angelito Tenorio				
Ald. Vince Vitale			<u></u>	
Ald. Tracy Stefanski				
Ald. Marty Weigel				
Ald. Suzzette Grisham				
Ald. Danna Kuehn				
Ald. Thomas Lajsic				
Ald. Dan Roadt				
Ald. Rosalie Reinke				
Ald. Kevin Haass				
Attest		Presidi	ng Officer	
Rebecca Grill, City Clerk, City Of West Allis		Dan De Allis	vine, Mayor, Cit	y Of West

Page 2 275

Click here to view the Mayor's 2023 Recommended Budget.

#### CITY OF WEST ALLIS RESOLUTION R-2022-0738

## RESOLUTION CONSTITUTING A RELOCATION ORDER, PURSUANT TO SECS. 62.22 AND 32.05(1) OF THE WISCONSIN STATUTES, FOR THE LAYING OUT, RELOCATION AND IMPROVEMENT OF W. LINCOLN AVENUE FROM S. 93RD STREET TO S. 96TH STREET

**WHEREAS**, it is necessary and in the public interest that W. Lincoln Avenue from S. 93rd Street to S. 96th Street, be laid out, relocated and improved (the "Project"); and,

**WHEREAS**, this Resolution constitutes a Relocation Order in accordance with Sec. 32.05(1) of the Wisconsin Statutes for the purpose of the Project and is also a determination of necessity for that Project, in accordance with Secs. 62.22 and 32.07(2) of the Wisconsin Statutes.

**NOW THEREFORE,** BE IT RESOLVED by the Common Council of the City of West Allis as follows:

- 1. That the Relocation Order for the Project, a copy of which Relocation Order is attached hereto as Exhibit "A" and made a part hereof, be and the same is hereby approved.
- 2. That the Mayor and City Clerk are hereby authorized and directed to execute and deliver the aforesaid Relocation Order on behalf of the City.
- 3. That a certified copy of this Resolution be filed with the Milwaukee County Clerk within twenty (20) days of its adoption and final approval.

**SECTION 1:** <u>ADOPTION</u> "R-2022-0738" of the City Of West Allis Municipal Resolutions is hereby *added* as follows:

ADOPTION

R-2022-0738(Added)

Page 1 277

#### PASSED AND ADOPTED BY THE CITY OF WEST ALLIS COUNCIL

AYE	NAY	ABSENT	ABSTAIN
		<u></u>	
		<u></u>	
	Presidi	ing Officer	
_		vine, Mayor, City	y Of West
	AYE	Presid	Presiding Officer  Dan Devine, Mayor, City

Page 2 278

#### RELOCATION ORDER

RE1708 10/2018

Project	Road name	Highway	County
2110-03-01	C West Allis W Lincoln Avenue	Local Street	Milwaukee
Right of way plat date 06/24/2022 Plat sheet number(s) 4.01 - 4.07		Previously approved Re	location Order date

Description of termini of project: Beginning 25.70' north of and 1012.64' east of the southwest corner of the southeast 1/4 of Section 5, Township 6 North, Range 21 East in the City of West Allis, Milwaukee County, Wisconsin; thence easterly along the reference line of W Lincoln Avenue within the right-of-way shown on the plat, to a point 20.16' south of and 252.56' west of the southeast corner of the southeast 1/4 of Section 5, Township 6 North, Range 21 East, and there terminating.

To properly establish, lay out, widen, enlarge, extend, construct, reconstruct, improve, or maintain a portion of the highway designated above, it is necessary to relocate or change and acquire certain lands or interests in lands as shown on the right of way plat for the above project.

To effect this change, pursuant to authority granted under Sections 83.07 and 83.08, Wisconsin Statutes, the Village of West Milwaukee orders that:

- 1. The said road is laid out and established to the lines and widths as shown on the plat.
- 2. The required lands or interests in lands as shown on the plat shall be acquired by the City of West Allis in the name of the pursuant to the provisions of Section 84.09(1) or (2), Wisconsin Statutes.
- 3. This order supersedes and amends any previous order issued by the Agency.

Authorized Signature	Date
Print Name	<u> </u>

#### CONVENTIONAL SYMBOLS

<del>-</del>	00111211110	117.6 0111111111111111111111111111111111111	
SECTION LINE QUARTER LINE SIXTEENTH LINE NEW REFERENCE LINE NEW R/W LINE EXISTING R/W OR HE LINE PROPERTY LINE	P.L.	SECTION CORNER SYMBOL SECTION CORNER MONUMENT GEODETIC SURVEY M SIXTEENTH CORNER	MONUMENT
LOT, TIE & OTHER MINOR LINES		SIGN SIGN	OFF-PREMISE 1-2 SIGN SIGN
SLOPE INTERCEPT	-		COMPENSABLE NON-COMPENSABLE
CORPORATE LIMITS	////////	ELECTRIC POLE TELEPHONE POLE	<u> </u>
UNDERGROUND FACILITY (COMMUNICATIONS, ELECTRIC, ETC.)	w	PEDESTAL (LABEL TY  (TV, TEL, ELEC, ETC	·
NEW R/W (FEE OR HE) (HATCHING VARIES BY OWNER)		ACCESS RESTRICTED	<u>′</u>
TEMPORARY LIMITED EASEMENT AREA	<u> </u>		TUTORY AUTHORITY)
EASEMENT AREA (PERMANENT LIMITED OR	<i>\\\\\</i>	ACCESS RESTRICTED PROJECT OR CONT	
RESTRICTED DEVELOPMENT)		NO ACCESS (NEW HIG	SHWAY)
TRANSMISSION STRUCTURES	<u> </u>	PARCEL NUMBER (25	UTILITY NUMBER (40)
BUILDING TO BE RE	MOVED		
BRIDGE		PARALLEL OFFSETS	<u> </u>

## STATE OF WISCONSIN DEPARTMENT OF TRANSPORTATION

PLAN OF PROPOSED IMPROVEMENT

### WEST ALLIS W LINCOLN AVENUE

S 93RD STREET TO S 96TH STREET

LOCAL STREET MILWAUKEE COUNTY

> R/W PROJECT NUMBER 2110-03-01

R-21-E

#### CONVENTIONAL ABBREVIATIONS

ACCESS RIGHTS	AR	POINT OF BEGINNING	POB
ACRES	AC	POINT OF CURVATURE	PC
AHEAD	AH	POINT OF COMPOUND CURVE	PCC
ALUMINUM	ALUM	POINT OF INTERSECTION	PI
AND OTHERS	ET AL	POINT OF TANGENCY	PT
BACK	BK	PROPERTY LINE	PL
BLOCK	BLK	RECORDED AS	(100')
CENTERLINE	C	REEL / IMAGE	R/I
CERTIFIED SURVEY MAP	CSM	REFERENCE LINE	R
CONCRETE	CONC	REMAINING	REM
COUNTY	CO	RESTRICTIVE DEVELOPMENT	RDE
COUNTY TRUNK HIGHWAY	CTH	EASEMENT	
DISTANCE	DIST	RIGHT	RT
CORNER	COR	RIGHT OF WAY	R/W
DOCUMENT NUMBER	DOC	SECTION	SÉC
EASEMENT	EASE	SEPTIC VENT	SEPV
EXISTING	EX	SQUARE FEET	SF
GAS VALVE	GV	STATE TRUNK HIGHWAY	STH
GRID NORTH	GN	STATION	STA
HIGHWAY EASEMENT	HE	TELEPHONE PEDESTAL	TP
IDENTIFICATION	ID		
LAND CONTRACT	ĹC	TEMPORARY LIMITED	TLE
LEFT	ĹŤ	EASEMENT	TO 0
MONUMENT	MON	TRANSPORTATION PROJECT	TPP
NATIONAL GEODETIC SURVEY	NGS	PLAT	
NUMBER	NO NO	UNITED STATES HIGHWAY	USH
		VOLUME	V
OUTLOT	OL	GRID COORDINATES	Y,X
PAGE	P	GROUND COORDINATES	N,E
PERMANENT LIMITED	PLE		

**END RELOCATION** ORDER STA. 112+46.87 20.16' SOUTH OF AND 252.56' WEST OF THE SE. CORNER OF THE SE. 1/4, SECTION 5, T.6N., R.21E. N=371,695.26 E=2,527,675,88

**BEGIN RELOCATION** ORDER STA. 98+67.84 25.70' NORTH OF AND 1,012,64' EAST OF THE SW. CORNER OF THE SW. 1/4, SECTION 5, T.6N., R.21E, N=371,645.31 E=2,526,297.75

## Wauwatosa T - 7 - N Milwaukee FWY. West Milwaukee West 43°00' K innickinnic

#### NOTES:

EASEMENT

COORDINATES SHOWN ON THIS PLAT ARE ORIENTED TO THE WISCONSIN STATE PLANE COORDINATE SYSTEM, SOUTH ZONE, NAD27. ALL PLAT DISTANCES ARE GROUND LENGTH AND MAY BE CONVERTED TO GRID LENGTH BY MULTIPLYING THE DISTANCE BY THE GRID FACTOR PROVIDED ON THE DETAIL SHEETS.

RIGHT OF WAY BOUNDARIES ARE DEFINED WITH COURSES OF THE PERIMETER OF THE HIGHWAY LANDS REFERENCED TO THE U.S. PUBLIC LAND SURVEY OR OTHER SURVEYS OF PUBLIC RECORD.

A TEMPORARY LIMITED EASEMENT (TLE) IS A RIGHT FOR CONSTRUCTION PURPOSES, AS DEFINED HEREIN, INCLUDING THE RIGHT TO OPERATE THE NECESSARY EQUIPMENT THEREON AND THE RIGHT OF INGRESS AND EGRESS, AS LONG AS REQUIRED FOR SUCH PUBLIC PURPOSE, INCLUDING THE RIGHT TO PRESERVE PROTECT, REMOVE, OR PLANT THEREON ANY VEGETATION THAT HIGHWAY AUTHORITIES DEEM NECESSARY OR DESIRABLE. ALL TLE'S EXPIRE AT THE COMPLETION OF THE CONSTRUCTION PROJECT FOR WHICH THIS INSTRUMENT IS GIVEN.

PROPERTY LINES SHOWN ON THIS PLAT ARE DRAWN FOR DATA DERIVED FROM MAPS AND DOCUMENTS OF PUBLIC RECORD AND/OR EXISTING OCCUPATIONAL LINES. THIS PLAT MAY NOT BE A TRUE REPRESENTATION OF EXISTING PROPERTY LINES, EXCLUDING RIGHT-OF-WAY LINES, AND SHOULD NOT BE USED AS A SUBSTITUTE FOR AN ACCURATE FIELD SURVEY.



PLOT BY: \$\$...plotuser...\$\$ PLOT NAME:

R-22-E

CITY OF WEST ALLIS

06/24/2022

APPROVED FOR THE CITY

06/24/2022 Traci Tengler

SHEET TOTAL

MILWAUKEE CO.

4.01

R/W PROJECT NUMBER

W LINCOLN AVENUE

FEDERAL PROJECT NUMBER

2110-03-01

CONSTRUCTION PROJECT NUMBER

LONG CHORD

RADIUS

WATER GAS TELEPHONE

OVERHEAD

ELECTRIC

FIBER OPTIC

STORM SEWER

TRANSMISSION LINES

CABLE TELEVISION

SANITARY SEWER

LONG CHORD BEARING

DEGREE OF CURVE CENTRAL ANGLE

LENGTH OF CURVE TANGENT DIRECTION AHEAD

DIRECTION BACK

2110-03-71

PLAT OF RIGHT OF WAY REQUIRED FOR C WEST ALLIS W LINCOLN AVENUE S 93RD STREET TO S 96TH STREET

THIS PLAT IS FOR ILLUSTRATIVE PURPOSES ONLY.
DEEDS MUST BE CHECKED TO DETERMINE PROPERTY BOUNDARIES.

CURVE DATA

CONVENTIONAL UTILITY

SYMBOLS

I CH

LCB

DΑ

DB

<u> — с —</u>

— Е —

—- F0----

-----SAN-----

ORIGINAL PLAT PREPARED BY

GREEF

∆/DELTA

TOTAL NET LENGTH OF CENTERLINE = 0.261 MI.

PLOT DATE: 6/24/2022

PLOT SCALE: \$\$.....plotscale.....\$\$ wisdot/cadds sheet 50 280

4

	SHEET				R/W RE	QUIRED (ACRES	OR S.F.)			
ARCEL NUMBER	NUMBER	OWNER(S)	INTEREST REQUIRED	TOTAL ACRES	NEW ACRES	EXISTING ACRES	TOTAL ACRES	REMAINING ACRES	P.L.E. ACRES	T.L.E. ACRES
1	4.04	ROGER D. EINEICHNER AND DIANNE M. EINEICHNER, AS HUSBAND AND WIFE	TLE	0.247	0.000	0.000	0.000	0.247	0.000	0.0092
2	4.04	THEODORE E. RADER AND BONNIE K. RADER, FORMERLY KNOWN AS BONNIE K. MOSCICKI	TLE	0.124	0.000	0.000	0.000	0.124	0.000	0.0092
3	4.04	KARI ELIZABETH BETHKE	TLE	0.124	0.000	0.000	0.000	0.124	0.000	0.0092
4	4.04	PAUL C. MORRIS AND JESSICA F. MORRIS, AS HUSBAND AND WIFE	TLE	0.124	0.000	0.000	0.000	0.124	0.000	0.0092
5	4.04	ANDREW J. MEDVED AND VALARIE D. JAEGER-MEDVED, HUSBAND AND WIFE	TLE	0.185	0.000	0.000	0.000	0.185	0.000	0.0138
6	4.04	MICHAEL L. IBARRA AND RICHARD RAUL IBARRA, AS JOINT TENANTS WITH RIGHTS OF SURVIVORSHIP	TLE	0.185	0.000	0.000	0.000	0.185	0.000	0.0137
7	4.04	RONALD MELLANTINE	TLE	0.556	0.000	0.000	0.000	0.556	0.000	0.0126
8	4.04	THE JAMES S. MORATECK AND KAREN M. MORATECK REVOCABLE TRUST DATED APRIL 28, 2020	TLE	0.348	0.000	0.000	0.000	0.348	0.000	0.0129
9	4.04	PAUL A. GRANT	TLE	0.090	0.000	0.000	0.000	0.090	0.000	0.0064
10	4.04	NATIONAL PETRO OF WISCONSIN, LLC, A WISCONSIN LIMITED LIABILITY COMPANY	TLE	0.238	0.000	0.000	0.000	0.238	0.000	0.0434
11	4.05	96TH ST APARTMENTS, LLC, A WISCONSIN LIMITED LIABILITY COMPANY	FEE & TLE	0.207	0.001	0.000	0.001	0.206	0.000	0.0256
12	4.05	EMIL J. BELICH AND STEVEN E. BELICH	TLE	0.169	0.000	0.000	0.000	0.169	0.000	0.0125
13	4.05	EMIL J. BELICH AND STEVEN E. BELICH, AS TENANTS IN COMMON	TLE	0.138	0.000	0.000	0.000	0.138	0.000	0.0023
14	4.05	LANDMARK CREDIT UNION	FEE & TLE	1.047	0.002	0.000	0.002	1.045	0.000	0.0414
15	4.06	SOURCE ONE ENTERPRISE LLC, A WISCONSIN LIMITED LIABILITY COMPANY	TLE	0.323	0.000	0.000	0.000	0.323	0.000	0.000
16	4.06	KONSTANTINE S. GEORGE, SAM P. NESEMANN, THOMAS C. PAGEDAS AND PHILIP SHOVERS, D/B/A ORTHOPEDIC MEDICAL BUILDING COMPANY, A CO-PARTNERSHIP	FEE & TLE	0.728	0.004	0.000	0,004	0.724	0.000	0.070
17	4.06	EBRAHIM A. JABER	TLE	0.256	0.000	0.000	0.000	0.256	0.000	0.015
18	4.06	DIANE L. SACK, IN HER OWN RIGHT	TLE	0.110	0.000	0.000	0.000	0.110	0.000	0.013
19	4.06	LORI A. KLEBAR, A SINGLE PERSON	TLE	0.214	0.000	0.000	0.000	0.214	0.000	0.009
20	4.06	JENNIFER R. WACHHOLTZ AND THOMAS W. WACHHOLTZ, WIFE AND HUSBAND	TLE	0.219	0.000	0.000	0.000	0.219	0.000	0.018
21	4.06	SCHOOL DISTRICT OF WEST ALLIS, WEST MILWAUKEE, ETAL, A UNIFIED SCHOOL DSITRICT ORGANIZED AND EXISTING UNDER CHAPTER 120, SUBCHAPTER III, WISCONSIN STATUTES	TLE	0.224	0.000	0.000	0.000	0.224	0.000	0.010
22	4.07	9330 W LINCOLN S2 LLC, A WISCONSIN LIMITED LIABILITY COMPANY	TLE	0.238	0.000	0.000	0.000	0.238	0.000	0.017
23	4.07	DOUGLAS O. BLANK AND SUSAN M. THAYER, AS TENANTS IN COMMON, AN UNDIVIDED ONE-HALF INTEREST TO EACH	TLE	0.279	0.000	0.000	0.000	0.279	0.000	0.024
24	4.07	SUSAN K. PALOMO, FORMERLY KNOWN AS SUSAN K. HINTZ	TLE	0.192	0.000	0.000	0.000	0.192	0.000	0.024
25	4.07	EDWARD REPINSKI, MARRIED	TLE	0.139	0.000	0.000	0.000	0.139	0.000	0.010
26	4.07	LEOLA A. BAKER-see updated title 1128602 Update from KB	TLE	0.106	0.000	0.000	0.000	0.106	0.000	0.010
27	4.07	SCHOOL DISTRICT OF WEST ALLIS, WEST MILWAUKEE, ET AL., A UNIFIED SCHOOL DSITRICT ORGANIZED AND EXISTING UNDER CHAPTER 120, SUBCHAPTER III, WISCONSIN STATUTES	TLE	1.998	0.000	0.000	0.000	1.998	0.000	0.043
28	4.07	ANGEL L. VILLARREAL AND ANNA L. VILLARREAL, AS HUSBAND AND WIFE	TLE	0.312	0.000	0.000	0.000	0.312	0.000	0.012
29	4.07	CARL A. HUTCHINSON AND CYNTHIA HUTCHINSON	TLE	0.238	0.000	0.000	0.000	0.238	0.000	0.009
100	4.04, 4.05 & 4.06	WE ENERGIES - ELECTRIC	RELEASE OF RIGHTS	0.000	0.000	0.000	0.000	0.000	0.000	0.000
101	4.04, 4.05 & 4.06	AT&T WISCONSIN	RELEASE OF RIGHTS	0.000	0.000	0.000	0,000	0.000	0.000	0.000

FILE NAME: X:\ML\2021\20210132\Design\Transportation\SheetsPlan\040102\_rs.dgn

REVISION DATE

PLOT DATE: 6/24/2022

HWY: W. LINCOLN AVENUE

COUNTY: MILWAUKEE

SCALE, FEET

DATE 06/24/2022

PLOT BY: \$\$...plotuser...\$\$ PLOT NAME:

R/W PROJECT NUMBER

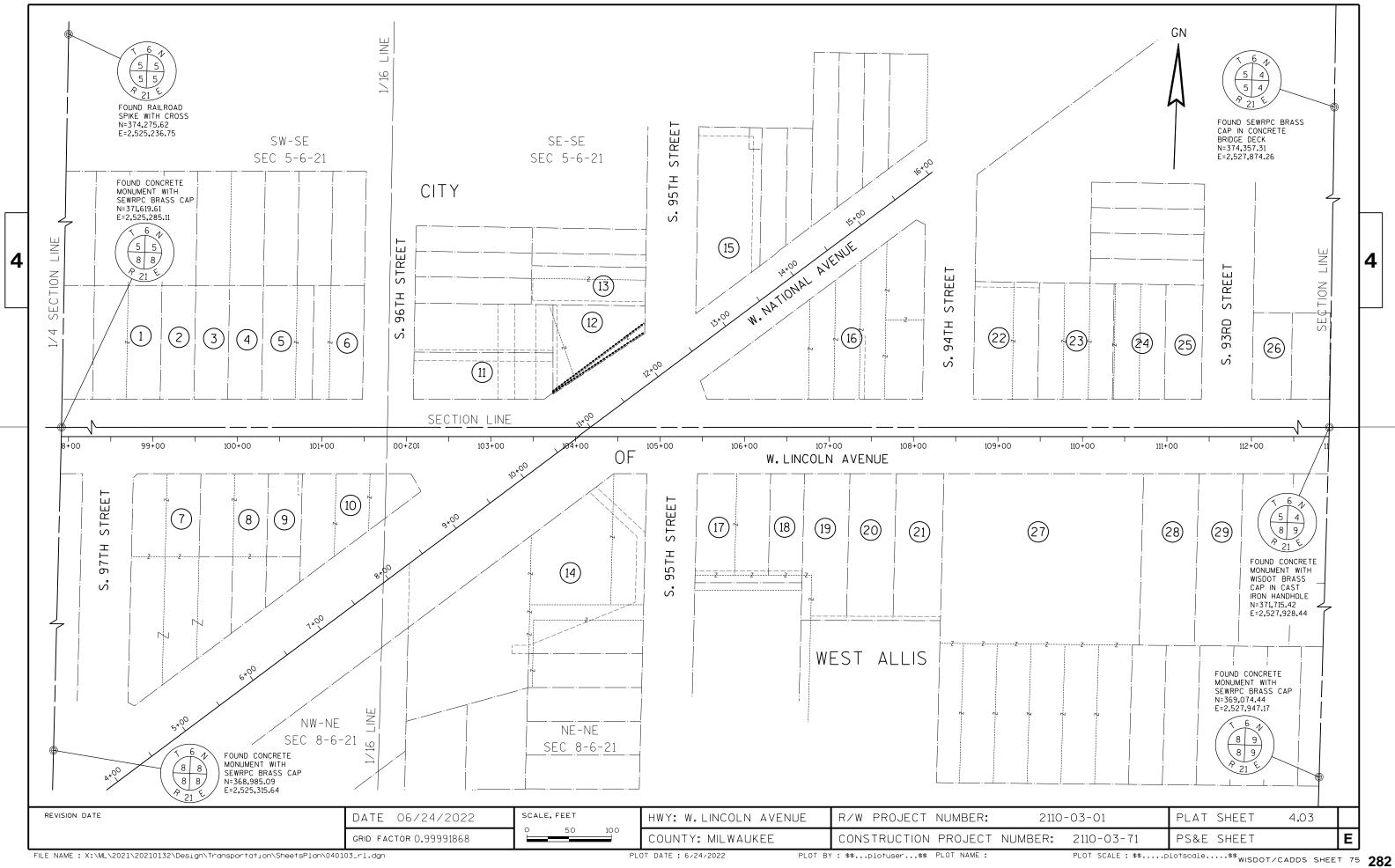
CONSTRUCTION PROJECT NUMBER 2110-03-71

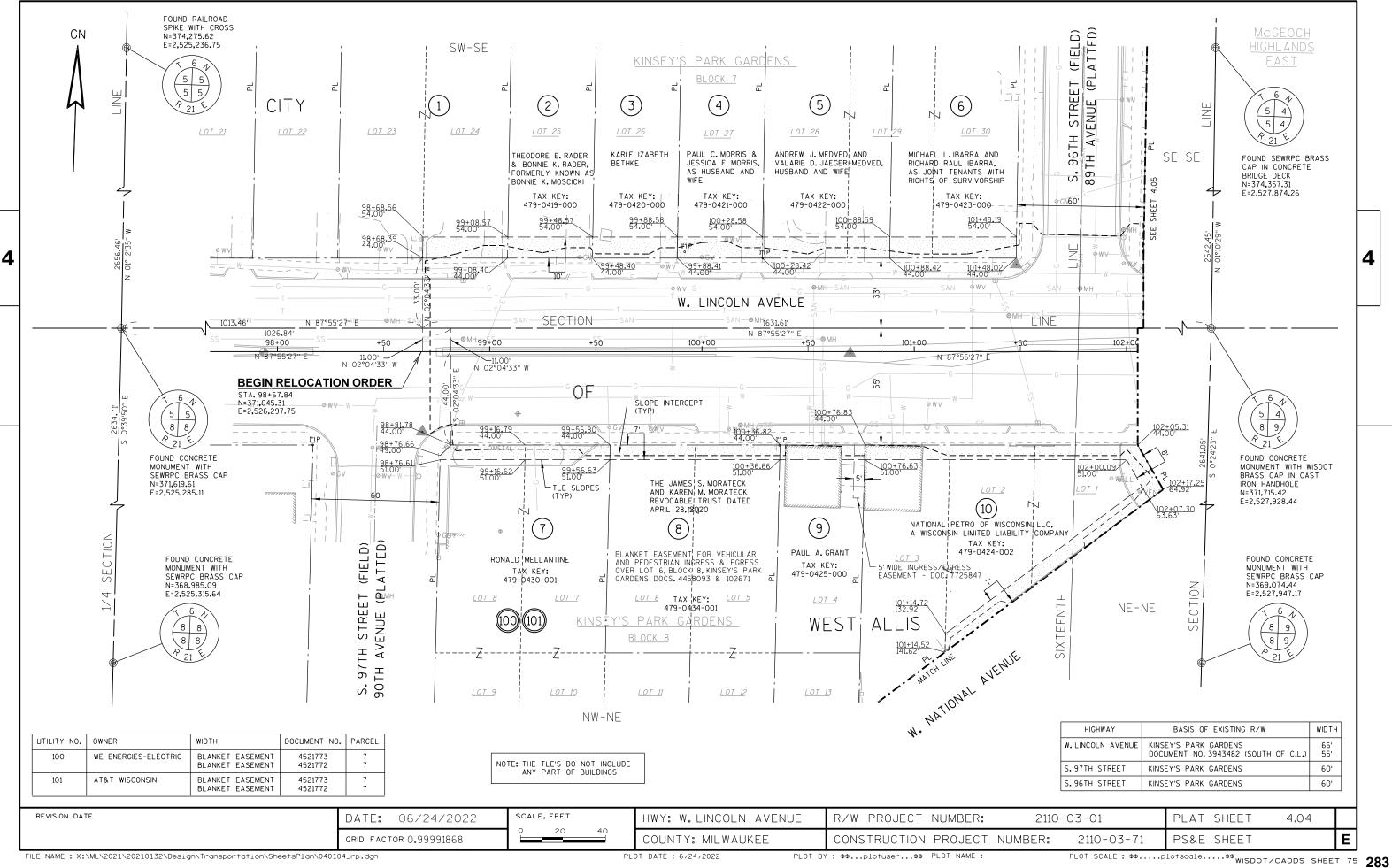
PLAT SHEET

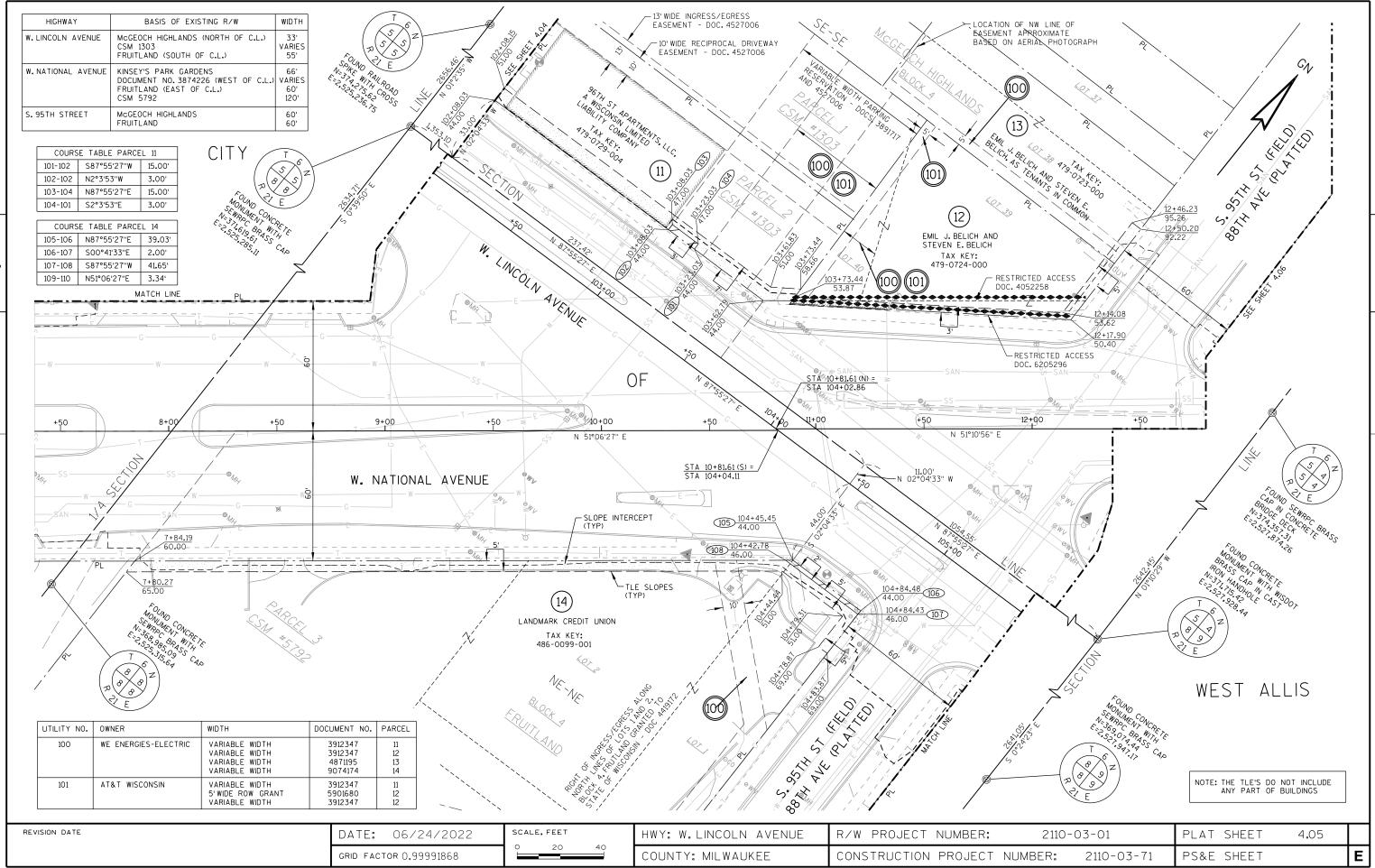
PS&E SHEET

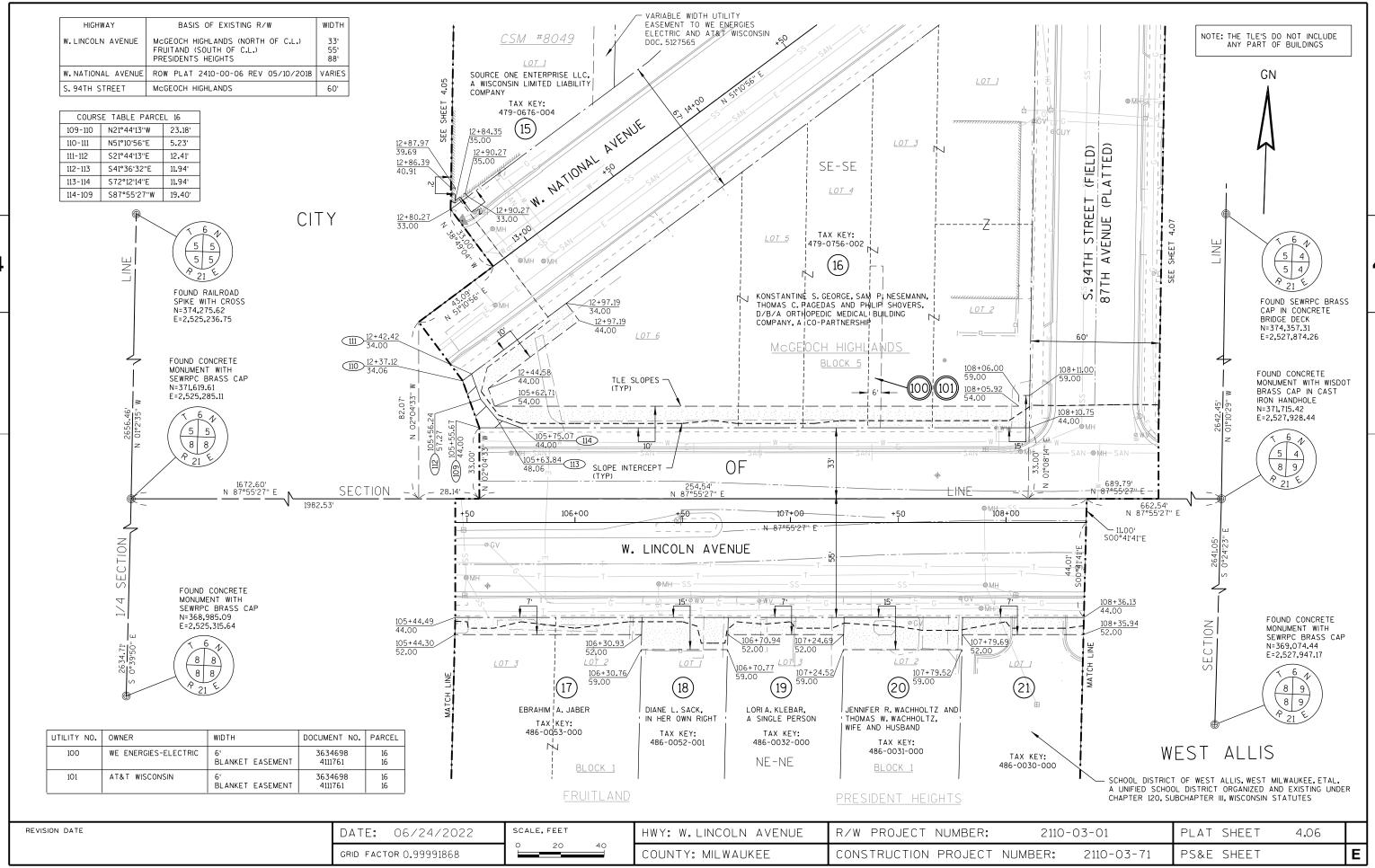
2110-03-01

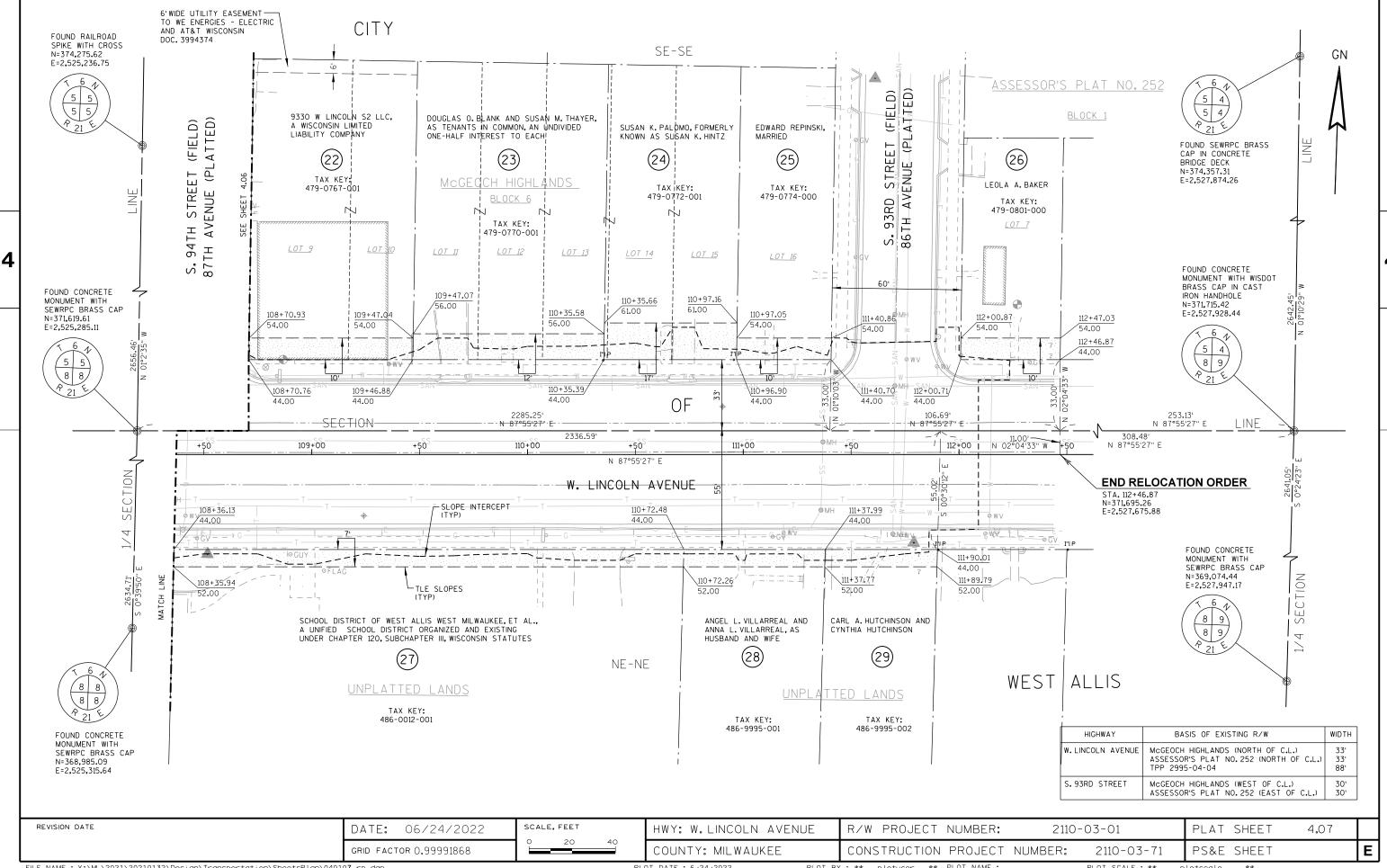
4.02











#### CITY OF WEST ALLIS RESOLUTION R-2022-0739

# RESOLUTION AUTHORIZING THE CITY ENGINEER TO AMEND AN EXISTING CONTRACT WITH SINGLE SOURCE, INC. FOR REAL ESTATE CONSULTING SERVICES RELATED TO THE WISDOT RECONSTRUCTION PROJECT ON LINCOLN AVENUE FOR AN AMOUNT NOT TO EXCEED \$65,000

**WHEREAS**, the City has an existing Contract with Single Source, Inc. for real estate appraisal and acquisition/negotiation consulting services; and,

**WHEREAS**, the City will need further assistance from Single Source, Inc. for real estate appraisal and acquisition/negotiation consulting services related to the WisDOT reconstruction project located on W. Lincoln Avenue from South 93rd Street to South 96th Street; and,

**NOW THEREFORE,** BE IT RESOLVED, by the Mayor and Common Council of the City of West Allis that the proposal dated August 9, 2022 submitted by Single Source, Inc. for furnishing real estate consulting services related to the WisDOT reconstruction project for an amount not to exceed \$65,000.00 be and is hereby accepted. Funding for this project has been budgeted and is available in the Capital Projects Fund with the Real Estate Consulting Services being charged to the Lincoln Avenue projects at Account Number 350-6008-531.31-01.

BE IT FURTHER RESOLVED that the City Engineer be and is hereby authorized to enter into an amended Contract for Real Estate Consulting Services with Single Source, Inc.; and,

BE IT FURTHER RESOLVED, that the City Engineer be and is hereby authorized to make such non-substantive changes, modifications, additions and deletions to and from the various provisions of the Contract, including any and all attachments, exhibits, addendums and amendments, as may be necessary and proper to correct inconsistencies, eliminate ambiguity and otherwise clarify and supplement said provisions to preserve and maintain the general intent thereof, and to prepare and deliver such other and further documents as may be reasonably necessary to complete the transactions contemplated therein.

**SECTION 1:** <u>ADOPTION</u> "R-2022-0739" of the City Of West Allis Municipal Resolutions is hereby *added* as follows:

ADOPTION

R-2022-0739(Added)

Page 1 287

#### PASSED AND ADOPTED BY THE CITY OF WEST ALLIS COUNCIL

AYE	NAY	ABSENT	ABSTAIN
		<u></u>	
		<u></u>	
	Presidi	ing Officer	
_		vine, Mayor, City	y Of West
	AYE	Presid	Presiding Officer  Dan Devine, Mayor, City

Page 2 288

#### CITY OF WEST ALLIS

## LOCAL PUBLIC AGENCY (LPA) REAL ESTATE APPRAISAL, ACQUISITION/NEGOTIATION CONSULTING SERVICES

#### PROPOSAL

W. Lincoln Ave (S. 93<sup>rd</sup> Street – S. 97<sup>th</sup> Street) 2110-03-01/71

We hereby propose to furnish the following services, in accordance with City of West Allis specifications, at the following prices:

Α	One (1) Project Data Book		\$ 7,000.00
B.	One (1) Project Cost Estimate (form #	\$ 3,000,00	
C.	One Acquisition Capability Statement	\$ 0.00	
D.	Cost of <b>Acquisition Services</b> for parcels (No. of TLE only parcels)	with TLE's only Cost per parcel	Total
	<b>≠¥</b> 28	\$1,050	\$ 79,400.00
E.	Cost of <b>Appraisal</b> for parcels as needed (Estimated # of Parcels)	and authorized Cost per parcel	Total
	*10	\$1,900	\$ 19,000.00
F.	Cost of <b>Acquisition Services</b> for parcels (No. of TLE with PLE Parcels)	with TLE and fee Cost per parcel	Total
	*10	NA	\$
G.	Cost of <b>Partial Release of Mortgages</b> (No. of TLE with Fee Parcels)	Cost per parcel	Total
	N/A 3	#100	\$ 300.00
Н.	Cost of Release of Rights services (No. of Release of Rights Parcels)	Cost per parcel	Total
	2	\$900	\$ 1,80.00
I.	Recording fees (pass through cost) (No. of parcels)	Cost per parcel	Total
	28	\$30	\$\$840
	TOTAL FOR A, B, C, D, E, F, G, H & I		\$ 61,340
	* If needed/authorized only ap	praisals prepared	will be invoiced,
<i>v</i>	10 reports. If over il will be prepared	10 reports are	required, an
01/10	in will be prepared	1 at same unit	- cost,
<b>*</b>	will attempt to a	acquire via Namin	ral wainer,

#### CITY OF WEST ALLIS

## LOCAL PUBLIC AGENCY (LPA) REAL ESTATE APPRAISAL, ACQUISITION/NEGOTIATION CONSULTING SERVICES

#### PROPOSAL

W. Lincoln Avenue (S. 93<sup>rd</sup> Street – S. 97<sup>th</sup> Street) 2110-03-01/71

Date: 8/9/22	COMPANY NAME Single Source, Inc.  AUTHORIZED SIGNATURE
	Stephen D. Boll Type or Print Name
	TITLE Principal
	ADDRESS250 Bishops Way, Suite 102
	Brookfield, WI 53005
	TELEPHONE (262) 789-8300 Ext. 3
	E-MAIL steve@single-source-inc.com

#### CITY OF WEST ALLIS ORDINANCE O-2022-0142

#### ORDINANCE UPDATING ZONING CODE

#### **AMENDING CH. 19**

**NOW THEREFORE**, the common council of the City of West Allis do ordain as follows:

**SECTION 1:** <u>AMENDMENT</u> "19.14 Conditional Use Review" of the City Of West Allis Municipal Code is hereby *amended* as follows:

#### **AMENDMENT**

#### 19.14 Conditional Use Review

1. Conditional Uses Necessary. Within each Zoning District, there are various permitted uses. There are also various other uses which are required for the public convenience but are potentially incompatible with permitted uses and which can have a deleterious impact on the surrounding area. This impact cannot be predetermined or controlled by general regulations. In addition, these conditional uses cannot always be confined to specific Zoning Districts. Therefore, to ensure compatibility with the neighborhoods in which they may be located, it is necessary that these conditional uses not be permitted as a matter of right, but only after appropriate review and approval as provided by this Section. Conditional uses shall be granted by the Common Council, as provided under the provisions of the Section and Wis. Stat. 62.23(7)(de).

#### 2. Standards for Approval

- a. The establishment, maintenance or operation of the conditional use will not be detrimental or endanger the public health, safety, morals, comfort or general welfare and will not otherwise conflict with the purpose and intent of this Chapter.
- b. The use, value and enjoyment of other property in the surrounding area for permitted uses will not be substantially impaired or diminished by the establishment, maintenance or operation of the <a href="mailto:special-conditional-use">special-conditional-use</a>.
- c. The establishment of the conditional use will not impede the normal and orderly development and improvement of surrounding property for permitted uses in the Zoning District.
- d. Adequate utilities, access roads, drainage and other necessary site improvements have been or are being provided.
- e. Adequate measures have been or will be taken to provide ingress and egress to minimize traffic congestion in the public streets.
- f. Adequate measures have been or will be taken to encourage walking, biking,

Page 1 291

- and transit trips in a manner that considers the context of the surrounding community as well as the broader urban design needs of the city.
- g. The conditional use will comply with all additional regulations imposed on it by the particular provision of this Chapter authorizing such use.

#### 3. Authority

- a. In granting any conditional use, the Common Council shall have the authority to change the minimum or maximum requirements specified for such uses in the respective Zoning Districts and shall establish such regulations and impose such conditions and restrictions on the use as are reasonably necessary to secure compliance with the standards set forth in this section and chapter.
- b. The regulations that are established and any conditions and restrictions that are imposed shall be expressly set forth in the resolution granting the conditional use and shall govern the development, use and occupancy of the property, subject to such other required permits and approvals, including, but not limited to site and architectural approvals required under this Chapter and a building permit under Chapter 13 of this Code.
- c. The Common Council may limit the conditional use permit's duration, its transferability, and its renewal after expiration.

#### 4. Procedure

- a. Application. The applicant must submit an application with the Planning & Zoning Office. The application shall include the following:
  - i. Completed application and fee listed in the Fee Schedule.
  - ii. Project description.
  - iii. Site plan.
- b. Addition to Common Council Agenda. Upon receipt of an application, the City Clerk will place the application on the agenda of the Common Council. The Common Council will refer the matter to the City Plan Commission and Safety and Development Committee for review and a recommendation.
- c. Plan Commission Review. The City Plan Commission will review the Site plans associated with the Conditional Use application
- d. Safety and Development Committee Review. The Safety and Development Committee of the Common Council will meet to review the recommendations of the Plan Commission. Members of the public will be allowed to address the Committee with the approval of the Chair. The Safety and Development Committee will make its own decision on the application which may agree or disagree with that of the Plan Commission. The decision of the Committee will be forwarded to the Common Council along with the recommendation of the Plan Commission.
- e. Common Council Public Hearing. Any public hearing required by <u>Wis. Stat.</u> 62.23(7)(de)3. shall be held by the Common Council. Notice of the time and place of the hearing shall be made in the official City newspaper as a Class II notice, as provided by law. The City Clerk will mail the notice of the hearing to the applicant, his agent or attorney, at least 10 days before the date of the public hearing. In addition, the City Clerk shall mail notice of the hearing to property owners within 200 feet of the effected property at least 10 days prior

Page 2 292

- to any such hearing, but failure to give such notice shall not invalidate any amendments.
- f. Common Council Decision. Following the public hearing and receipt of the recommendations of the Plan Commission and the Safety and Development Committee, the Common Council will render a final decision on the application. This decision will be to approve, disapprove or refer the application back to the Safety and Development Committee for further study.
  - i. The Common Council will render its written decision within 60 days of the close of the public hearing. The written decision will include all the reasons for granting or denying the permit, including specific reference to the standards found in Subsection (1) and a record of the vote of the Common Council. The City Clerk will mail the written decision to the applicant.
  - ii. A majority vote of the Common Council is necessary to permit or deny a special use.
- 5. Effect of Approval. Building permits and certificates of occupancy shall be consistent with plans approved by the Common Council. Construction, location and use of all buildings and structures shall also be consistent with the approved plans.
  - a. Sites, buildings, and structures will be completed and maintained in accordance with the final plans approved pursuant to this section.
  - b. Approved plans will run with the land and will remain in effect regardless of changes in ownership of the subject property.
- 6. Approval Expiration. Approval will expire 1 year from the date of approval unless construction is underway, or the applicant has been granted a valid building permit. If construction is underway or a building permit has been granted after 1 year from the date of approval, the approval will expire if construction is not completed within 2 years of the Plan Commission decision. An extension of time of the time limitations may be granted by the Plan Commission with the following criteria:
  - a. The applicant requesting the extension shall complete a planning application available from the Department of Development and shall submit an extension fee. The fee may be waived at the discretion of the Planning & Zoning Manager.
  - b. A written explanation for the extension of time shall accompany the planning application along with a timeline/schedule for obtaining necessary permits, zoning, state and municipal approvals and a target date for construction start.
  - c. The request for extension shall be submitted within 60 days of the expiration of the Plan Commission approval, and the Plan Commission shall decide on the length of the requested extension of time.
- 7. Revocation. The Plan Commission shall have the authority to revoke its approval of a site and/or architectural plan if the provisions of that plan are not fully implemented.
- 8. Conditional Occupancy. In the event the completion of all required site improvements is delayed due to work stoppages, extraordinary or seasonal weather conditions or damage caused by fire, or other casualty, a conditional occupancy for the project, or any part thereof, may be approved by the Building Inspector.
  - a. This approval shall be subject to whatever terms and conditions are deemed

Page 3 293

- necessary by the Building Inspector to protect the public interest and promote and secure compliance with the purposes and intent of this section. No conditional occupancy will be allowed unless the improvements to be occupied are approved for occupancy by the Building Inspector.
- b. All required site improvements will be completed within a period set by the Building Inspector from the date of approval of the conditional occupancy.
- c. The approval of a conditional occupancy will not be interpreted as a waiver of any of the applicant's obligations under this section, except to extend the time for completion of the site improvements as provided in b.
- 9. Re-Application. No application which has been wholly, or in part, rejected may be resubmitted until at least 1 year from the date of the final action of the Plan Commission, except in the case of newly discovered evidence or proof of changed conditions.
- 10. Amendments. No modification or alteration of any plan approved pursuant to this section will be permitted unless approved by the Common Council.
  - a. Any application for an alteration, extension or other modification will be filed and processed as an original application under this section.
  - b. Alterations and modifications shall be subject to the same standards and criteria as original applications and shall be in conformance with all the provisions of this section.
  - c. Maintenance, repair or renovation of existing buildings, structures or improvements and alterations, extensions or other modifications of such buildings and structures which do not increase, intensify, expand, or substantially change the character of the conditional use do not require approval by the Common Council

**SECTION 2:** <u>AMENDMENT</u> "19.16 Definitions" of the City Of West Allis Municipal Code is hereby *amended* as follows:

#### **AMENDMENT**

#### 19.16 Definitions

The terms below shall have the following meanings within this chapter:

Term	Definition
Accessory Building	Any building other than the principal building
Accessory Dwelling Unit	A dwelling unit other than the principal dwelling unit
Accessory Structure	Any structure other than a principal building
Accessory Use	A subordinate use which is clearly and customarily

Page 4 294

	incidental to the principal use on the lot
Adult Day Care Center	The use of a lot in the manner described in Wis. Stat. 49.45(47)(a)
Adult-Oriented Entertainment	The use of a lot in the manner described in WAMC 9.59
Advanced Manufacturing	The act of converting raw materials into finished products by using manual or mechanized transformational techniques in a manner that does not produce any vibration, odor, emission, or noise outside of a building.
Alcohol Beverage Sales	The retail sale of alcohol beverages in the manner described in Wis. Stat. 125.25 and 125.51(2)
Ambulance Services	The use of a lot in the manner described under <u>Wis. Stat.</u> <u>256.01(2)</u>
Animal Boarding	The boarding, breeding, or training of animals for compensation
Automobile Part Sales	The retail sale of automobile components or accessories
Bed and Breakfast	The use of a lot in the manner described in Wis. Stat. 97.01(1g)
Bicycle Parking Space (indoor)	An area inside a building designated for the parking of 1 bicycle
Bicycle Parking Space (outdoor)	An area outside a building designated for the parking of 1 bicycle
Bicycle Rack	A structure used to provide bicycle parking space
Building	A structure that shields persons or property from the elements
Building Height	The vertical distance measured from the average established grade at the front lot line to the highest point of a building, including all appurtenances
Building Area	The total area of a building bounded by its exterior walls
Building Coverage	The sum of all building areas on a lot
Car Wash Service	The washing and cleaning of motor vehicles for compensation
Child Care Center	The use of a lot in the manner described in Wis. Stat. 49.136(1)(ad)
Class 1 Collocation of Mobile Service Facility	The use of a lot in the manner described in Wis. Stat. 66.0404(1)(d)
Class 2 Collocation of Mobile	The use of a lot in the manner described in Wis. Stat.

Page 5 295

Service Facility	66.0404(1)(e)
Civic Institution	Unless more specifically defined, the use of a lot by a governmental entity
Commercial Light Industrial Flex	The light industrial use of a lot to distribute goods that are also sold in an on-site retail space
Community Living Arrangement	The use of a lot in the manner described in Wis. Stat. 46.03(22), 48.743(1), 48.02(6), or 50.01(1)
Conditional Use	A use that is allowed upon meeting all conditions specified in the code and those imposed by the common council
Crematory	The use of a lot in the manner described in Wis. Stat. 440.70(8)
Donation Center	The receiving of donated goods from the public for redistribution to the public at no cost
Drive-Through Service	The delivery of products or services to customers while the customer is inside a vehicle
Dry Cleaning	The use of a lot in the manner described in Wis. Stat. 77.996(2)
Dwelling Unit	A structure or that part of a structure which is used or intended to be used as a home, residence or sleeping place by one or more persons maintaining a common household, to the exclusion of all others
Employment Agency	The use of a lot in the manner described in <u>Wis. Stat.</u> <u>111.32(7)</u>
Event Space	The use of a lot for the gathering of individuals at a specific time for direct or indirect compensation
Family Child Care Home	The use of a lot in the manner described in Wis. Stat. 66.1017(1)(a)
Floor Area Ratio	The numerical value obtained through dividing the gross floor area by the total area of the lot (diagram)
Food Production (limited)	The use of a lot in the manner described in Wis. Stat. 97.29(1)(g) where processed food is available to be sold or distributed directly to a consumer
Fuel Sales	The retail sale of vehicle fuel
Funeral Establishment	The use of a lot in the manner described in Wis. Stat. 445.01(6)
	Unless more specifically defined, the retail sale of goods

Page 6 296

General Retail	within a building that has a gross floor area of 8,000 square feet or greater
General Service	Unless more specifically defined, the sale of services within a building that has a gross floor area of 8,000 square feet or greater
Gross Floor Area	The sum of all areas within a building designed to carry a vertical load, excluding any area used exclusively for off-street parking or equipment that provides utilities or climate control to the building
Heavy Motor Vehicle Sales	The use of a lot in the manner described in Wis. Stat. 218.0101(23) and offering any vehicles having a gross vehicle weight rating of 10,001 pounds or greater
Heavy Motor Vehicle Service	The maintenance, repair, or enhancement of motor vehicles having a gross vehicle weight rating of 10,001 pounds or greater for compensation
Home-Based Business	The use of a lot in the manner described in Wis. Adm. Code SPS 361.04(3m), except a home office
Home Office	The accessory use of a dwelling unit to carry on that occupation to carry on an occupation for which clients do not meet at the dwelling unit and no packages are sent from the dwelling unit
Hospital	The use of a lot in the manner described in Wis. Stat. 50.33(2)
Hotel	The use of a lot in the manner described in Wis. Stat. 97.01(7)
Industrial	Unless more specifically defined, the use of a lot for creating products by combining or connecting other materials
Instruction/Training	The use of a lot for teaching one particular skill or conducting a class on one subject
Large Retail Development	The use of a lot or combination of lots for retail sales with a display area of 50,000 square feet or more
Laundry (self-service)	The use of a display area laundry services performed by the customer through the use of self-service machines
Light Industrial	The use of a lot for creating products by combining or connecting other materials, but only if 1) no noise, vibration, or odor is reasonably detectible from off the lot, 2) no hazardous materials are stored or processed on the lot,

Page 7 297

	3) no industrial activities take place outside a building, and 4) no material is disbursed in the air from the lot
Light Motor Vehicle Sales	The use of a lot in the manner described in Wis. Stat. 218.0101(23) and offering only vehicles having a gross vehicle weight rating of 10,000 pounds or less
Light Motor Vehicle Sales (indoor)	The use of a lot in the manner described in Wis. Stat. 218.0101(23) and offering only vehicles having a gross vehicle weight rating of 10,000 pounds or less entirely within a building
Light Motor Vehicle Service	The maintenance, repair, or enhancement of motor vehicles having a gross vehicle weight rating of 10,000 pounds or less for compensation
Limited Use	A use that is allowed upon meeting all conditions specified in the code
Lodging House	Conducting the activities described in Wis. Stat. 779.43(1) (b)
Lot	A distinct parcel, tract, or area of land established by plat, subdivision, or other instrument recorded in the office of the register of deeds
Lot Coverage	The percentage of the lot which is occupied by buildings (diagram)
Lot Line, Front	If one street borders a lot, the portion of a lot that borders that street. If multiple streets border a lot, the portion of a lot that borders the street deemed primary by the manager of planning and zoning
Lot Line, Rear	The portion of a lot that borders an alley. If no alley exists, the portion of a lot opposite a front lot line.
Lot Line, Side	The portion of a lot that is not a front or rear lot line
Lot Width	The shortest distance between side lot lines at a point midway between the front and rear lot lines
Massage Therapy	The use of a lot in a manner described in <u>Wis. Stat.</u> 460.01(4) for compensation
Medical Clinic	The use of a lot for the provision of outpatient nursing, medical, podiatric, dental, chiropractic, or optometric care and treatment outside of a residence or a hospital
Mobile Service Support	The use of a lot in a manner described in Wis. Stat.

Page 8 298

Narcotic Treatment Service	The use of a lot in a manner described in <u>Wis. Stat.</u> <u>51.4224(1)(a)</u> outside of a hospital
Medical Services	The use of a lot for blood or blood plasma donation, kidney dialysis, birth center services, or treatment of sexually transmitted diseases outside of a residence or a hospital
Neighborhood Retail	Unless more specifically defined, the retail sale of goods within a building that has a gross floor area of less than 8,000 square feet
Neighborhood Service	Unless more specifically defined, the sale of services within a building that has a gross floor area of less than 8,000 square feet
Nicotine Sales	The use of 20% or more of a gross floor area for the retail sale of cigarettes, tobacco products, nicotine products, or any device used to ingest cigarettes, tobacco products, or nicotine products
Nominal Price Retail	The retail sale of primarily inexpensive general merchandise at a price of \$10.00 per item or less
Outdoor Dining	The use of a lot for consumption of food outside of a building on the premises of a restaurant
Outdoor Display	The presentation outside of a building of goods offered for retail sale or examples of goods offered for retail sale
Outdoor Storage	Except for outdoor displays, the placement of any items outside a building for the purpose of storing the items for more than 24 consecutive hours
Parking Lot	A structure that is not a building which is built at grade and used to facilitate the ingress, egress, and parking of motor vehicles
Parking Structure	A building used to facilitate the ingress, egress, and parking of motor vehicles
Pawnbroker	The purchasing and selling of articles or jewelry in a manner described in Wis. Stat. 134.71(1)(e)
Payday Lender	The use of a lot in a manner described in Wis. Stat. 62.23(7) (hi)1.b.
Permitted Use	A use that is allowed without any specified conditions
Principal Building	The building on a lot in which a principal use is primarily conducted
Principal Dwelling Unit	The dwelling unit or units located within the principal

Page 9 299

	building
Principal Use	A primary or predominant use of a premises
Production/Repair	The accessory use of a lot to produce or service items similar to those sold on-site at retail as a principal use
Public Park	A lot that is primarily used for recreational activity and open to the public at no cost
Public Utility Service Structure	A structure that is exclusively used to provide public utilities
Recreation	The use of a lot for conducting live sports, activities, or games of skill for the entertainment of participants
Recreation (indoor)	The use of a lot for conducting live sports, activities, or games of skill for the entertainment of participants entirely within a building
Religious Institution	The use of a lot for the assembly of persons for religious purposes and related use for religious ceremonies, purposes, and events
Research Laboratory	The use of a lot for testing, investigation, development, or verification of scientific processes to advance technology
Residential Care Service	The use of a lot as a nursing home as described in <u>Wis. Stat.</u> 50.01(3), a hospice as described in <u>Wis. Stat.</u> 50.90(1), or a residential care apartment complex as described in <u>Wis. Stat.</u> 50.034
Restaurant	The use of a lot in the manner described in Wis. Stat. 97.01(14g)
Restricted Manufacturing	The preparation, processing, assembling, or packing of a product that may be lawfully advertised as blind-made under Wis. Stat. 47.03(3)(a)
School	The use of a lot for teaching more than one skill or conducting classes on more than one subject
Secondhand Article or Jewelry Sales	The purchasing and selling of articles or jewelry in the manner described in Wis. Stat. 134.71(1)(g) or (h)
Self-Service Storage	A type of light industrial use of a lot in a manner described in Wis. Stat. 704.90(1)(g)
Setback	The distance between a lot line and a building or structure
Short-Term Rental	The use of a lot in a manner described in Wis. Stat. 66.1014(1)(c)
	A document or set of documents that show the physical

Page 10 300

Site Plan	layout of a lot, landscaping arrangement and description, and architectural drawings of any structures located on the lot
Sport Shooting Range	The use of a lot in the manner described in Wis. Stat. 66.0409(1)(c)
State Fair Use	The use of a lot in a manner authorized under <u>Wis. Stat.</u> 42.01
Structure	Any object that is affixed to the ground and not created by nature
Substation	A structure used for the transmission or distribution of electrical power, light, heat, water, gas, sewer, telegraph or telecommunication services
Tavern	The retail sale of alcohol beverages in the manner described in Wis. Stat. 125.26 and 125.51(3)
Theater	The use of a lot for the exhibition of a motion picture or performing arts to the public
Thrift Retail	The receiving of donated goods from the public for on-site sale of those goods to the public
Use	A constant, occasional, or isolated act taking place with or without the knowledge of any person occupying a lot
Utility Pole	A structure described in Wis. Stat. 66.0414(1)(x) or any structure designed solely for the collocation of small wireless facilities
Veterinary Services	The use of a lot for the practice of veterinary medicine under Wis. Stat. 89.02(6)
Warehousing, Private	A type of light industrial use of a lot for the storage of property owned by the operator and intended for wholesale or retail distribution
Warehousing, Public	A type of light industrial use of a lot in the manner described in Wis. Stat. 99.01(3)
Waste Services	The use of a lot as a solid waste facility under <u>Wis. Stat.</u> 289.01(35), pyrolysis facility under <u>Wis. Stat.</u> 289.01(27m), or gasification facility under <u>Wis. Stat.</u> 289.01(9m)
Wireless Support Structure	A structure described in Wis. Stat. 66.0414(1)(zp) that actually used to support small wireless facilities
Yard	Any part of a lot that is not within a building

Page 11 301

Yard, Front	The part of a lot from the front lot line to the principal building and any adjacent land (see image)
Yard, Rear	The part of a lot from the rear lot line to the principal building and any adjacent land (see image)
Yard, Side	The part of a lot that is not a rear or front yard

**SECTION 3:** <u>AMENDMENT</u> "19.21 Zoning Districts" of the City Of West Allis Municipal Code is hereby *amended* as follows:

### AMENDMENT

## 19.21 Zoning Districts

To regulate and restrict the location of various types of activities and land use, the following zoning districts are created and classified:

Page 12 302

Reside	ential Districts
RA-1	Intended for neighborhoods with primarily detached 1-unit dwellings on large lots
RA-2	Intended for neighborhoods with primarily <del>1-unit</del> <u>detached</u> dwellings on moderate sized lots
RA-3	Intended for neighborhoods with primarily <del>1-unit</del> <u>detached</u> dwellings on small lots
RB	Intended for traditional neighborhoods with a diverse array of housing types on small lots
RC	Intended for dense, multi-unit housing development in areas throughout the city
Comn	nercial Districts
C-1	Intended for the city's historic pedestrian-oriented downtown shopping district
C-2	Intended for a mix of uses in close proximity to residential areas that are compatible with the neighborhood scale
C-3	Intended for commercial development serving the broader community's daily needs
C-4	Intended for large-scale, automobile-oriented commercial development serving the needs of the regional population
Manu	facturing Industrial Districts
<u>M</u> I-1	Intended for lower-intensity industrial uses in closer proximity to residential and commercial uses
<u>₩</u> <u>I</u> -2	Intended for higher-intensity industrial uses that should be separated from residential and commercial uses
Unclas	ssified Districts
P	Intended to provide areas for open space, recreation, and preservation of natural resources
SF	Intended for State Fair grounds

**SECTION 4:** <u>AMENDMENT</u> "19.32 Principal Uses" of the City Of West Allis Municipal Code is hereby *amended* as follows:

### AMENDMENT

19.32 Principal Uses

Page 13 303

The following table identifies the principal uses allowed in each zoning district. Each use is given one of the following designations: P (Permitted Use), L (Limited Use), or C (Conditional Use). Uses without a designation are not permitted.

Desidential O Ledeine	RA	RA	RA	RB	R	C-	C-	C-	C-	MI-	MI-	P	SF
Residential & Lodging	-1	-2	-3	KD	C	1	2	3	4	1	2	r	Sr
1-Unit Dwelling	P	P	P	P	P	L	L	L	L				
2-Unit Dwelling	L	L	P	P	P	L	L	L	L				
3- to 4-Unit Dwelling				P	P	<u> </u>	<u>P</u> C	<u>P</u> C	<u>P</u> C				
Dwelling with 5+ Units				С	P	С	С	С	С				
Bed and Breakfast	С	С	С	С	С								
Community Living Arrangement (8 or fewer persons)	P	P	P	P	P		P	P	P				
Community Living Arrangement (9 or more persons)				С	С		С	С	С				
Hotel						С	<u>C</u>	С	С	С	С		
Lodging House					С								
Residential Care Service	С	С	С	С	С		С	С	С	С	С		
Short-Term Rental	P	P	P	L	L	L	L	L	L	L			
Retail	RA -1	RA -2	RA -3	RB	R C	C- 1	C- 2	C- 3	C- 4	<b>MI</b> -	<b>MI</b> -2	P	SF
Neighborhood Retail						P	P	P	P	P	P		
General Retail								P	P	P	P		
Large Retail Development								С	С	С	С		
Alcohol Beverage Sales							P	P	P	P	P		
Nicotine Sales								L	L	L	L		
Nominal Price Retail									L				
Pawnbroker Sales									С				
G 11 1 4 4 1									С				
Secondhand Article or Jewelry Sales													

Page 14

Service	RA -1	RA -2	RA -3	RB	R C	C- 1	C- 2	C- 3	C- 4	<b>M</b> I-	<b>MI</b> -2	P	SF
Neighborhood Service						P	P	P	P	P	P		_
General Service								P	P	P	P		
Tavern						P	P	P	P	P	P		
Restaurant (limited)						L	L	L	L	L	L		
Restaurant						С	С	С	С	С	С		
Animal Boarding										С	P		
Dry Cleaning								С	С	С	С		
Employment Agency						L	L	L	L	P	P		
Food Production (limited)						С	С	С	С	P	P		
Laundry (self-service)						С	P	P	P	P	P		
Massage Therapy						С	С	С	С	С	С		
Payday Lender									С	С	С		
Civic & Institutional	RA -1	RA -2	RA -3	RB	R C	C- 1	C- 2	C- 3	C- 4	<b>M</b> I-	<b>MI</b> - 2	P	SF
Adult Day Care Center	<u>C</u>	<u>C</u>	<u>C</u>	<u>C</u>	<u>C</u>		<u>P</u>	<u>P</u>	<u>P</u>	<u>P</u>	<u>P</u>	<u>C</u>	
Child Care Center	С	С	С	С	С		С	С	С	С	С	С	
Civic Institution					С	С	С	С	С	С	С		
Event Space or Theater (less than 5,000 sq. ft.)					С	P	P	P	P	P	P		
Event Space or Theater (5,000 or more sq. ft.)						С	С	С	С	P	P		
Funeral Establishment							С	С	С	С	С		
Religious Institution	С	С	С	С	С		С	С	С	P	P	С	
School	С	С	С	С	С		С	С	С	С	С	С	
	RA	RA	RA		R	C-	C-	C-	C-	MI-	<u>MI</u> -	P	SF
Parks & Recreation	-1	-2	-3	RB	C	1	2	3	4	1	2	1	
Parks & Recreation  Public Park				C	<b>C</b>	1 C	2 C	3 C	<b>4</b> C	1 C	2 C	P	

fewer persons at one time)						P	P	P	P	P	P		
Instruction/Training (16 or more persons at one time)						С	С	С	С	С	С		
Recreation (indoor)						С	С	С	С	P	P	P	
Recreation										С	P	P	
Sport Shooting Range									P	P	P		
<b>Manufacturing</b> Industrial	RA -1	RA -2	RA -3	RB	R C	C- 1	C- 2	C- 3	C- 4	M <u>I</u> -	<b>MI</b> - 2	P	SF
Advanced Manufacturing								<u>C</u>	<u>C</u>	<u>P</u>	<u>P</u>		
Commercial Light Industrial Flex								С	С	С	P		
Light Industrial										L	L		
Heavy Industrial											С		
Restricted Manufacturing								С	С	С	С		
Medical	RA -1	RA -2	RA -3	RB	R C	C- 1	C- 2	C- 3	C- 4	M <u>I</u> -	<b>MI</b> - 2	P	SF
Medical  Ambulance Services				RB								P	SF
				RB						1	2	P	SF
Ambulance Services				RB	C			3	4	1 C	2 P	P	SF
Ambulance Services Hospital				RB	C	1	2	3 C	4 C	1 C C	2 P C	P	SF
Ambulance Services Hospital Medical Clinic				RB	C	1	2 P	3 C P	4 C P	C C P	P C P	P	SF
Ambulance Services Hospital Medical Clinic Medical Service				RB	C	1	2 P	3 C P	4 C P P	1 C C P	2 P C P	P	SF
Ambulance Services Hospital Medical Clinic Medical Service Narcotic Treatment Service				RB	C	1 P	P P	З С Р	С Р Р L	C C P P L	P C P P L	P	SF
Ambulance Services Hospital Medical Clinic Medical Service Narcotic Treatment Service	-1	-2			C	1 P	P P C	3 C P P	C P P L C	C C P P L P	P C P P L	P	SF
Ambulance Services  Hospital  Medical Clinic  Medical Service  Narcotic Treatment Service  Veterinary Services	-1	-2       RA	-3		C C	1 P C C-	P P C	3 C P P	4 C P P L C C-	C C P P L P	2     P     C     P     P     L     P		
Ambulance Services Hospital Medical Clinic Medical Service Narcotic Treatment Service Veterinary Services  Automotive	-1	-2       RA	-3		C C	1 P C C-	P P C	3 C P P C	4 C P P L C C 4	1 C C P P L P	2     P     C     P     P     L     P		
Ambulance Services Hospital Medical Clinic Medical Service Narcotic Treatment Service Veterinary Services  Automotive Automobile Parts Sales	-1	-2       RA	-3		C C	1 P C C-	P P C	C P P C C 3	4 C P P C C 4 P	1 C C P P L P	2 P C P P L P P P P		
Ambulance Services Hospital Medical Clinic Medical Service Narcotic Treatment Service Veterinary Services  Automotive Automobile Parts Sales Car Wash Service	-1	-2       RA	-3		C C	1 P C C-	P P C C-2	C P P C C 3 P C	C P P C C 4	1 C C P P L P	2 P C P P L P L P L L L L		

Page 16 306

Service													
Light Motor Vehicle Sales (indoor)								С	С	С	P		
Light Motor Vehicle Sales									С	С	P		
Light Motor Vehicle Service							С	С	С	С	С		
Infrastructure	RA -1	RA -2	RA -3	RB	R C	C- 1	C- 2	C- 3	C- 4	<b>M</b> I-	<b>MI</b> -2	P	SF
Class 1 Collocation of Mobile Service Facility	<u>C</u>	<u>C</u>	<u>C</u>	<u>C</u>									
Class 2 Collocation of Mobile Service Facility	<u>P</u>	<u>P</u>	<u>P</u>	<u>P</u>									
Mobile Service Support Structure	<u>C</u>	<u>C</u>	<u>C</u>	<u>C</u>									
Parking Lot										L	L		
Parking Structure										L	L		
Public Utility Service Structure (less than 25 sq. ft. and less than 6 feet above grade)	P	P	Р	Р	P	P	P	P	P	P	P	С	
Public Utility Service Structure (at least 25 sq. ft. or at least 6 feet above grade)	С	С	С	С	С	С	С	С	С	С	С	С	
Substation										С	P	С	
Utility Pole										С	С		
		•			•	•				•	•		•
Other	RA -1	RA -2	RA -3	RB	R C	C- 1	C- 2	C- 3	C- 4	<b>MI</b> -	<b>MI</b> -2	P	SF
Adult-Oriented Entertainment								С	С	С	С		
Donation Center								С	С	С	С		
Research Laboratory								С	С	С	P		
State Fair Use													P

**SECTION 5:** <u>AMENDMENT</u> "19.33 Limited Use Criteria" of the City Of West Allis Municipal Code is hereby *amended* as follows:

### AMENDMENT

19.33 Limited Use Criteria

The following limited uses shall be permitted as principal uses upon satisfying the criteria below.

1. Residential & Lodging

Page 18 308

<b>Principal Use</b>	District(s)	Criteria
1-Unit Dwelling	C-1	Permitted if located above the grade-level floor
1-Unit Dwelling	C-2, C-3, C-4	Permitted if located on a lot platted or recorded prior to the adoption of this ordinance which meets the lot size requirements of RB district
1-Unit Dwelling	C-2, C-3, C-4	Permitted if located on a lot that has another principal use
2-Unit Dwelling	RA-1, RA-2	Permitted on lots with a side or rear lot line adjacent to or separated by an alley from a lot in a commercial or manufacturing industrial district.  Common Council may grant exceptions for lots that share a side lot line with a lot adjacent to a commercial or industrial manufacturing district
2-Unit Dwelling	C-1	Permitted if located above the grade-level floor
2-Unit Dwelling	C-2, C-3, C-4	Permitted if located on a lot platted or recorded prior to the adoption of this ordinance which meets the lot size requirements of RB district
2-Unit Dwelling	C-2, C-3, C-4	Permitted if located on a lot that has another principal use
Short-Term Rental	RB, RC, C-1, C-2, C-3, C-4	Permitted if structure is a 1-Unit, 2-Unit, or 3-4 Unit Dwelling

# 2. Retail

<b>Principal Use</b>	District(s)	Criteria
Nicotine Sales	C-3, C-4, MI- 1, MI-2	Permitted if the lot is located at least 1,000 feet from any lot where the following are located: lots zoned P, Schools, Libraries, or any lot for which a cigarette and tobacco products retailer license has been issued
Nominal Price Retail	C-4	Permitted if the lot is located more than 1,000 feet from any lot where another Nominal Price Retail use is located

# 3. Service

Page 19 309

<b>Principal Use</b>	District(s)	Criteria
Employment Agency	C-1, C-2, C-3, C-4	Permitted if not providing transportation for temporary employees to work sites
Restaurant (limited)	C-1, C-2, C-3, C-4, <u>IM</u> -1, <u>IM</u> -2	Permitted if: - gross floor area is less than 2,000 square feet, - premises are closed between 12 a.m. and 6 a.m. at all times, and - premises are closed after 10 p.m. Sunday through Thursday

# 4. Civic & Institutional

Principal Use	District(s)	Criteria

# 5. Parks & Recreation

Principal Use	District(s)	Criteria

# 6. Industrial Manufacturing

Principal Use	District(s)	Criteria
Light Industrial	<b>M</b> <u>I</u> -1, <u>I</u> <b>M</b> -2	Self-storage is permitted only if lot is at least 2 acres and at least 20% of the lot is landscaped
Light Industrial	Light Industrial MI-1, IM-2	Public warehousing is permitted only if at least 20% of the lot is landscaped
Light Industrial	<b>M</b> <u>I</u> -1, <u>I</u> <b>M</b> -2	Private warehousing is permitted only if at least 20% of the lot is landscaped

# 7. Medical

Page 20 310

<b>Principal Use</b>	District(s)	Criteria
Narcotic Treatment Service	C-4, <u>IM</u> -1, <u>IM</u> -2	Permitted if the lot is located at least 250 feet from any lot where the following are located: lots in a Residential District or developed for residential use, lots zoned P, Schools, or another Narcotic Treatment Service use

### 8. Automotive

<b>Principal Use</b>	District(s)	Criteria
Car Wash Service	<u>₩</u> <u>I</u> -2	Permitted if not located on a lot which shares a lot line with a lot zoned residential

### 9. Infrastructure

Principal Use	District(s)	Criteria
Parking Lot	<b>M</b> <u>I</u> -1, <u>I</u> <b>M</b> -2	Permitted only if at least 20% of the lot is landscaped (See Subch. V)
Parking Structure	<b>M</b> <u>I</u> -1, <u>I</u> <b>M</b> -2	Permitted only if at least 20% of the lot is landscaped (See Subch. V)

### 10. Other

<b>Principal Use</b>	District(s)	Criteria

**SECTION 6:** <u>AMENDMENT</u> "19.34 Conditional Use Criteria" of the City Of West Allis Municipal Code is hereby *amended* as follows:

### AMENDMENT

### 19.34 Conditional Use Criteria

No conditional use permit may be issued unless the principal use satisfies the criteria below.

Page 21 311

# 1. Residential & Lodging

Principal Use	District(s)	Criteria

## 2. Retail

<b>Principal Use</b>	District(s)	Criteria					
Pawnbroker Sales	C-4	No conditional use permit may be issued if the lot is located within 3,500 feet from any other lotany lot used for pawnbroker sales or secondhand article or jewelry sales					
Secondhand Article or Jewelry Sales	C-4	No conditional use permit may be issued if the lot is located within 3,500 feet from any other lot used for pawnbroker sales or secondhand article or jewelry sales					

## 3. Service

Principal Use	District(s)	Criteria
Payday Lender	C-4, <u>I</u> M-1, <u>I</u> M-2	No conditional use permit may be issued if the lot is located within 3,500 feet from any other lot used for payday lender

# 4. Civic & Institutional

Principal Use	District(s)	Criteria

# 5. Parks & Recreation

<b>Principal Use</b>	District(s)	Criteria

# 6. <u>Industrial</u> Manufacturing

Page 22 312

Principal Use	District(s)	Criteria
Advanced Manufacturing	<u>C-3</u>	No conditional use permit may be issued to allow outdoor storage of materials
Commercial Light Industrial Flex	C-3	No conditional use permit may be issued unless at least 30% of the gross floor area is accessible to the public
Commercial Light Industrial Flex	C-4	No conditional use permit may be issued unless at least 20% of the gross floor area is accessible to the public
Heavy Industrial	<b>M</b> <u>I</u> -2	No conditional use permit may be issued for asphalt, cement, or stone processing, mixing, or crushing unless at least 20% of the lot is landscaped and no lot used for nonindustrial purposes is located within 500 feet of the lot
Heavy Industrial	<b>M</b> <u>I</u> -2	No conditional use permit may be issued for waster services unless at least 20% of the lot is landscaped and no lot used or zoned for residential purposes is located within 500 feet of the lot

# 7. Medical

Principal Use	District(s)	Criteria

# 8. Automotive

### aere

Principal Use	District(s)	Criteria
Car Wash Service	C-3, C-4, <u>I</u> M-	No conditional use permit may be issued unless no lot zoned for residential purposes is located adjacent to the lot
Light Motor Vehicle Sales	C-4, <u>I</u> M-1	No conditional use permit may be issued unless at least 20% of the lot is landscaped and the lot is at least 1 acre
Light Motor Vehicle Service	C-2, C-3, C-4, <u>IM</u> -1, <u>IM</u> -2	No conditional use permit may be issued unless no lot zoned for residential purposes is located adjacent to the lot
Heavy Motor Vehicle Sales	<u>₩</u> <u>I</u> -1	No conditional use permit may be issued unless at least 20% of the lot is landscaped and the lot is at least 1 acre

Page 23 313

## 9. Infrastructure

Principal Use	District(s)	ri ei ia
Class 1 Collocation of Mobile Service Facility	<u>All</u>	Si
Mobile Service Support Structure	<u>All</u>	Si
		No condition all under the principles of the pri

Page 24 314

		iss
		ue
		d
		if
		th
		e
		str
		uc
		tur
		e
		is
		lo
Public Utility Service Structure	All	ca
		te
		d
		wi
		thi
		n
		a
		fr
		on
		t
		ya
		rd
		of
		an
		у
		lot
		or
		a
		si
		de
		ya
		rd
		of
		a
		co
		rn
		er lot
		101

10. Other

Principal Use	District(s)	Criteria

**SECTION 7:** <u>AMENDMENT</u> "19.35 Accessory Uses" of the City Of West Allis Municipal Code is hereby *amended* as follows:

#### AMENDMENT

19.35 Accessory Uses

The following table identifies the accessory uses allowed in each zoning district. Each use is given one of the following designations: P (Permitted Use), L (Limited Use), or C (Conditional Use). Uses without a designation are not permitted.

Page 26 316

Accessory Use		RA -2	RA -3	RB	R C	C- 1	C- 2	C- 3	C- 4	<b>MI</b> -	<b>M</b> I -2	P	SF
Accessory Dwelling Unit	L	L	L	L	L		L	L	L				
Animal Boarding						С	С	L	L	L	L		
Class 1 Collocation of Mobile Service Facility	<u>C</u>	<u>C</u>	<u>C</u>	<u>C</u>									
Class 2 Collocation of Mobile Service Facility	<u>P</u>	<u>P</u>	<u>P</u>	<u>P</u>									
Drive-Through Service						С	С	С	С	С	С		
Home-Based Business	L	L	L	L	L	L	L	L	L	L			
Home Office	P	P	P	P	P	P	P	P	P	P			
Instruction/Training (15 or fewer persons at one time)						P	P	P	P	P	P		
Instruction/Training (16 or more persons at one time)						С	С	С	С	С	С		
Outdoor Dining						L	L	L	L	L	L		
Outdoor Sales/Displays						С	С	С	С	С	С		
Outdoor Storage (including vehicles)								С	С	L	L		
Mobile Service Support Structure	<u>C</u>	<u>C</u>	<u>C</u>	<u>C</u>									
Parking Lot/Structure					P	P	P	P	P	P	P	P	P
Production/Repair (less than 5,000 sq. ft.)						P	P	P	P	P	P		
Solar Energy System	P	P	P	P	P	P	P	P	P	P	P	P	P
Wind Energy System	С	С	С	С	С	С	С	С	С	С	С	С	С
Wireless Support Structure	L	L	L	L	С	С	С	С	P	P	P	С	P

**SECTION 8:** <u>AMENDMENT</u> "19.36 Accessory Use Criteria" of the City Of West Allis Municipal Code is hereby *amended* as follows:

AMENDMENT

# 19.36 Accessory Use Criteria

1. Limited Uses. The following limited uses shall be permitted as accessory uses upon satisfying the criteria below.

Access ory Use	District (s)	Criteria
Access ory Dwelli ng Unit	All	Permitted up to 1 accessory dwelling unit per lot
Animal Boardi ng	C-3, C- 4, MI-1, MI-2	Permitted if accessory to principal use of veterinary services
Home- Based Busine ss	RA-1, RA-2, RA-3, RB, RC	Permitted only in a 1- or 2-unit dwelling in compliance with WAMC 19.37(2)
Home- Based Busine ss	C-1, C- 2, C-4, C-4, MI-1	Permitted only in a 1- or 2-unit dwelling
Outdoo r Dining	All	Permitted upon approval of site plan
Outdoo r Storage	M <u>I</u> -1, M <u>I</u> -2	Permitted if stored materials are screened from the view of adjacent lots, located in a side or rear yard, and at least 5 feet from any lot line or setback specified by zoning district regulation, whichever is greater
Wireles s Suppor t Structu re	RA-1, RA-2, RA-3, RB	Permitted if no more than 6' above a principal building to which it is attached, 35' above the ground if on a freestanding pole, and 15' above the ground if the facility is a satellite dish

2. Conditional Uses. No conditional use permit may be issued unless the accessory use satisfies the criteria below.

Page 28 318

Accessory Use	District(s)	Criteria
Class 1 Collocation of Mobile Service Facility	<u>All</u>	See Wis. Stat. 66.0404(4)
Mobile Service Support Structure	<u>All</u>	See Wis. Stat. 66.0404(4)

**SECTION 9:** <u>AMENDMENT</u> "19.37 Other Use Regulations" of the City Of West Allis Municipal Code is hereby *amended* as follows:

#### AMENDMENT

### 19.37 Other Use Regulations

- 1. Residential Parking. Any person allowing parking of vehicles outside of a building on a lot that contains a 1- or 2-unit dwelling shall comply with all the following:
  - a. Motor vehicles shall be parked on a paved surface, except on the dates on which the Wisconsin State Fair is taking place.
  - b. No motor vehicle may have more than 2 axles.
  - c. No motor vehicle may have more than 4 wheels.
  - d. No trailer may exceed 12 feet in length.
- 2. Home-Based Business Regulations. Any person operating a home-based business in a residential district shall comply with all the following:
  - a. The operator shall obtain a home-based business permit.
  - b. Services or sales on premises shall be conducted by appointment only.
  - c. No more than 1 client may be on the premises at any time and no more than 4 clients may enter the premises per day.
  - d. No appointments shall occur between 8 pm and 8 am.
  - e. The business shall be conducted solely within either the principal building or an accessory building.
  - f. The business may not utilize a shipping service from the dwelling unit.
  - g. The business may not employ any person who does not reside on the premises.
  - h. The home-based business may not be any activity licensed by the State of Wisconsin under Wis. Stat. Chs. 441-480.
  - i. No vehicle shall be used in connection with the business unless owned by the permittee and legally parked on the premises.
- 3. C-1 and C-2 Warehousing. For any building located in a C-1 or C-2 district and used

Page 29 319

- for the storage of goods intended for retail sale, the maximum interior area of the building used for the storage of goods intended for retail sale shall not exceed 25% of the gross floor area.
- 4. C-1 and C-2 Public Floor Area. For any building located in a C-1 or C-2 district and used for commercial purposes, other than a home office or home-based business, the minimum interior area of the building that must be accessible to the public shall be at least 10% of the gross floor area.
- 5. Mobile Tower Siting
  - a. Application Process.
    - i. Any person seeking to site and construct a new mobile service support structure or engage in the substantial modification of an existing support structure or mobile service facility shall submit an application to the planning and zoning manager that conforms to Wis. Stat. 66.0404(2)(b) and pay a fee of \$3,000. Any person seeking to engage in a class 2 collocation shall submit an application to the planning and zoning manager that conforms to Wis. Stat. 66.0404(3) (b).
    - ii. The planning and zoning manager shall notify the applicant in writing if the application is not complete and specify in detail the required information that was incomplete within:
      - (1) 10 days of receiving an application under Wis. Stat. 66.0404(2)
      - (2) 5 days of receiving an application under Wis. Stat. 66.0404(3)
    - iii. The City shall complete the actions required by Wis. Stat. 66.0404(2) (d) and Wis. Stat. 66.0404(3)(c) within the time limit imposed by those paragraphs.

### b. Regulations

- i. Setback. No mobile service support structure may be constructed or undergo substantial modification of facilities and support structures within a distance equal to the height of the proposed mobile service support structure away from a lot line if that structure is located on or adjacent to a parcel of land that is zoned to permit single-family residential use. This provision does not apply if the City receives an engineering certification showing that a mobile service support structure, or an existing structure, is designed to collapse within a smaller area than the setback or fall zone area and there is not substantial evidence that the engineering certification is flawed.
- ii. Height. No mobile service support structure may exceed 200 feet in height.

Page 30 320

**SECTION 10:** <u>AMENDMENT</u> "19.41 Structure Size And Location" of the City Of West Allis Municipal Code is hereby *amended* as follows:

### AMENDMENT

## 19.41 Structure Building Size And Location

No <u>structure</u> <u>building</u>, except a residential accessory <u>structure</u> <u>building</u>, may exceed the minimum and maximum standards set forth in the table below. If any cell is blank, no limit is imposed.

Buildable Space (click link for diagram)	<u>RA</u> <u>-1</u>	<u>RA</u> <u>-2</u>	<u>RA</u> <u>-3</u>	<u>RB</u>	<u>R</u> <u>C</u>	<u>C-</u> <u>1</u>	<u>C-</u> <u>2</u>	<u>C-</u> <u>3</u>	<u>C-</u> <u>4</u>	M <u>I-</u> 1	<u>MI</u> <u>-2</u>	P	S F
Height (maximum)	35'	35'	35'	40'	85'	65'	85'	85'	10 5'				
Front Setback (maximum)			40'	30'	20'	0'	10'	20'					
Front Setback (minimum)	30'	25'	20'	10'					10'	20'	30'		
Rear Setback (minimum)	25'	25'	10'	10'					Se e (1)	10'	20'		
Side Setback (minimum)	8'	5'	3'	3'					Se e (1)	See (1)	10'		
Density	RA -1	RA -2	RA -3	RB	R C	C- 1	C- 2	C- 3	C- 4	<b>M</b> <u>I</u> − 1	<b>M</b> <u>I</u> -2	P	S F
Floor Area Ratio (maximum)										1.5	1.5		
Lot Coverage (maximum)	40 %	40 %	50 %	60 %									
Lot Size	RA -1	RA -2	RA -3	RB	R C	C- 1	C- 2	C- 3	C- 4	MI- 1	<b>M</b> <u>I</u> -2	P	S F
Lot Width (maximum)		150	100	80'									
Lot Width (minimum)	75'	50'	40'	30'									

- 1. If the lot is adjacent to a 1- or 2-unit dwelling that conforms to the underlying zoning district, the minimum setback is 10 feet.
- 2. (Reserved)

**SECTION 11:** <u>AMENDMENT</u> "19.42 Residential Accessory Structures" of the City Of West Allis Municipal Code is hereby *amended* as follows:

### AMENDMENT

### 19.42 Residential Accessory Structures Buildings

No residential accessory structure <u>building</u> may exceed the minimum and maximum standards set forth in the table below. If any cell is blank, no limit is imposed.

	Accessory Dwelling Unit	<b>Detached Garage</b>	Other Accessory Building
Exterior Wall Height (maximum)	20'	10'	10'
Height (maximum)	Height of principal building, not to exceed 20'	Height of principal building, not to exceed 18'	15'
Building Coverage (maximum)	50% of principal building, not to exceed 700 sq. ft.	1,000 sq. ft.	150 sq. ft.
Setback from Principal Building (minimum)	10'	10'	10'
Front Setback (minimum)	60'	60'	60'
Rear Setback - abutting alley (minimum)	5'	5'	5'
Rear Setback - not abutting alley (minimum)	3'	3'	3'
Side Setback (minimum)	3'	3'	3'

**SECTION 12:** <u>AMENDMENT</u> "19.43 Structures In Yards" of the City Of West Allis Municipal Code is hereby *amended* as follows:

#### **AMENDMENT**

Page 32 322

### 19.43 Structures In Yards

No structure may be located in a front, side, or rear yard except as permitted (P) in the table below. If any cell is blank, the structure is prohibited.

Structure	Front Yard	Side Yard	Rear Yard
Accessory Building	P	Р	P
Air Conditioning Equipment		See (1)	See (1)
Animal Enclosure			See (2)
Apiary		Р	P
Basketball Hoop	P	P	P
Canopy	P	P	P
Cistern	P	P	P
Compost		P	P
Fence	See (5)	P	P
Landscaping	P	P	P
Parking Lot/Structure	P	P	P
Patio	P	P	P
Planter Box	P	P	P
Play Equipment		P	P
Porch	See (3)	See (3)	See (3)
Refuse Container Enclosure		P	P
Retaining Wall	P	P	P
Sign	P	P	P
Sporting Equipment (except Basketball Hoop)		Р	P
Swimming Pool		See (4)	See (4)
Wireless Communication Structure		Р	P
Decorations	P	P	P

- 1. Air conditioning equipment is permitted up to 1' away from a lot line.
- 2. Kennels are permitted up to 5' away from a lot line.
- 3. Porches are permitted up to 10' away from a front lot line and 3' away from a side lot

Page 33 323

- line, and only if the porch area does not exceed 15% of the total yard area.
- 4. Swimming pools are permitted up to 3' away from a lot line.
- 5. Fences are allowed in front yards of commercial and industrial districts in accordance with an approved site plan.

**SECTION 13:** <u>AMENDMENT</u> "19.44 Vehicle Parking" of the City Of West Allis Municipal Code is hereby *amended* as follows:

#### AMENDMENT

### 19.44 Vehicle Parking

- 1. Permit Required. No person may provide motor vehicle access between a vehicle parking area and a public way without first obtaining a driveway permit from the Board of Public Works.
- 2. Motor Vehicle Parking Limits. No lot may contain more motor vehicle parking spaces than the amount allowed within the table below without special permission from the common council.

Type of Use	Maximum Parking Spaces
Dwelling (3 or more units)	2 per dwelling unit
Hotel/Bed and Breakfast	1.5 per guest room
Residential Care	1 per bed
All Retail Uses	3 per 1,000 sq. ft. of gross floor area open to the public
Restaurant	40% of building capacity
All Service Uses (except Restaurant)	3 per 1,000 sq. ft. of gross floor area open to the public
Commercial Light Industrial Flex	4 per 1,000 sq. ft. of gross floor area open to the public
Automobile Parts Sales	3 per 1,000 sq. ft. of gross floor area open to the public
Any conditional use	As stated on the conditional use permit

Page 34 324

3. Bicycle Parking Requirements. No lot may contain fewer bicycle parking spaces than the amount required within the table below without special permission from the common council.

	B ic y cl e	
	P a	
	r	
	ki	
	n	
	g	
	S	
	p	
	a	
Principal Use	ce	Bicycle Parking Spaces (indoor)
	S	(minimum)
	(0	
	ut	
	d	
	0	
	r)	
	(	
	m	
	in	
	i	
	m	
	u	
	m	
	)	
	1	
	p	
	er	
	3	
	0	
	d	
	W	

Page 35 325

Dwelling (5 or more units)	el	1 per 5 dwelling units
2 wenning (o or more units)	li	T per e a wenning anna
	n	
	g	
	u	
	ni	
	ts	
	1	
	p	
	er	
	3,	
	0	
	0	
	0	
	sq	
	ft.	
	gr	
	os	
	S	
	$ \mathbf{f} $	
	0	
All Retail Uses	or	
All Ketall Uses	ar	
	ea	
	n	
	<u>n</u> ot	
	<u>to</u>	
	<u>e</u>	
	<u>x</u>	
	ce	
	<u>e</u> <u>d</u>	
	$\frac{1}{1}$	
	$\begin{vmatrix} \underline{1} \\ \underline{0} \end{vmatrix}$	
	<u>sp</u>	
	ac	
	es	
	1	
	p er	
	CI	

Page 36 326

3, 0 0 0 0 sq ft. gr os s s ffl o o or ar ea s in ooi to c c x x cc c c d d 1 0 0 sp ac c cs s p ac c cs s r o o o m s r o o o m s r o o o m s r o o o m s r o o o o m s r o o o o m s r o o o o m s r o o o o m s r o o o o m s r o o o o m s r o o o o m s r o o o o m s r o o o o o m s r o o o o o o o o o o o o o o o o o o	1	
O   O   O   O   O   O   O   Sq     ft.   gr   O   S   S   ff   O   O   O   O   O   O   O   O		3,
O   O   Sq		
O   Sq		
Sq   . ft.   gr   os   s   ff    o   os   s   ff    os   os		
All Service Uses   ft.     gr   os   s   ft     o   ot   to     ot   to     e   d     d   d     d   d     d   d     sp   ac     es   cr     cl   sr   o     o   m     cr   cr     d   p     er   cr     cr   cr     d   p     er   cr     d   d   d   d     d   d   d   d     d   d		
All Service Uses   ft.     gr   os   s   ft     o   ot   to     ot   to     e   d     d   d     d   d     d   d     sp   ac     es   cr     cl   sr   o     o   m     cr   cr     d   p     er   cr     cr   cr     d   p     er   cr     d   d   d   d     d   d   d   d     d   d		sa
ft. gr   os   s   ft   o   o   or   ar   ea   ea   ea   ea   ea   ea   e		"
All Service Uses  All Service Uses  or ar ea  in ot to ce e d d 1 0 sp ac es  1 p er cl School  as sr o o o m  1 p er cl 1		
All Service Uses  All Service Uses  or ar ea  in ot to ce e d d 1 0 sp ac es  1 p er cl School  as sr o o o m  1 p er cl 1		ft.
All Service Uses  All Service Uses  or ar ea  a  n  ot to to c x cce e d d 1 0 sp ac es  1 p er cl school  as sr o o o m  1 p er cl 1		
All Service Uses  ar ea  ar  br ar  ce  ce  ce  ce  ce  ce  ce  ce  ce  c		
All Service Uses  ar ea  ar ea  an oot to e x ce e es  1 p er cl as sr o o o m  1 p er cl 1 p er cl 1 p er cl 1		OS
All Service Uses  ar ea  ar ea  an oot to e x ce e es  1 p er cl as sr o o o m  1 p er cl 1 p er cl 1 p er cl 1		S
All Service Uses  or ar ea  in not to ce x ce e d l l l l l p er cl sr o o o m  l p er l l l l l l l l l l l l l l l l l l		f
All Service Uses  or ar ea  n ot to c x ce e d 1 0 sp ac es  or ar ea  1 p er cl school  as sr o o o m  1 p er cl		
ar ea  n ot to e x ce e d 1 0 sp ac es  1 p er cl sar ea  1 p er cl sr o o o m  1 p er cl sr o o o o m		0
ar ea  n n ot to e x ce e e d 1 0 sp ac es  1 p er cl sas sr o o o m  1 p er cl sl sp ac er cl sl sp er cl sp e	All Service Uses	or
ea		
n ot to e x ce e d d 1 0 sp ac es		
n   ot   to   e   x   ce   e   d   1   0   sp   ac   es   sr   o   o   m     1   p   er   1     p   er   1     1     p   er   1     p   er   1		ea
n   ot   to   e   x   ce   e   d   1   0   sp   ac   es   sr   o   o   m     1   p   er   1     p   er   1     1     p   er   1     p   er   1		2
Ot to e		
to   e   x		
C		
C		<u>to</u>
Ce   e   d   1   0		
Ce   e   d   1   0		<del>-</del>
School   S		
School   S		<u>ce</u>
Sp ac es		
Sp ac es		0
ac   es		sp
School   ES		
1		
School  School  School  The property of the pr		<u>es</u>
School  School  School  The property of the pr		<del>                                     </del>
School   er   cl   as   sr   o   o   m		
School   er   cl   as   sr   o   o   m		p
School   Cl   as   sr   o   o   m		
School as sr o o o m		
sr o o m 1 p er 1		
sr o o m 1 p er 1	School	as
0 0 m m 1 p er 1		
0 m 1 p er 1		
m 1 p er 1		
m  1 p er 1		0
1 p er 1		
p er 1		
p er 1		
er 1		
		1
0,		
		\ \( \cdot \),

All Civic & Institutional Uses (except	0 0 0 sq ft. gr os s ffl
school)	or ar ea
	<u>0</u> <u>sp</u> <u>ac</u> <u>es</u>
	1 p er 1 0, 0 0 0 0 sq . ft. gr os s ffl

Page 38 328

All Medical Uses	0
	or
	ar
	ea
	<u>n</u>
	<u></u>
	<u>to</u>
	<u>e</u>
	X
	<u>ce</u>
	e   d   2   0
	$\left \frac{\omega}{2}\right $
	$\left \begin{array}{c} \overline{0} \end{array}\right $
	<u>sp</u>
	ac
	<u>es</u>
	1
	p
	er
	3,
	sq
	ft.
	gr
	os
	s
	fl
	0
Automobile Partks Sales	or
-	ar
	ea
	<u>n</u>
	<u>ot</u>
	<u>to</u>
	<u>e</u>
	X
	<u>ce</u>

Page 39 329

	e d 1 0 sp ac es	
Any conditional use	A s stated on the conditional use permodi ti o n all us e permodi ti	nit

- 4. Parking Lot/Structure Design. Any parking lot or parking structure shall be constructed in the following manner:
  - a. The parking lot or parking structure shall comply with Wis. Stat. 346.503.
  - b. Curbing or other approved method shall be installed so that no part of any vehicle shall extend beyond the lot line. Poured curbing, fencing, landscaping, or other method shall be required where a parking lot and/or loading facility abuts a street, public right-of-way or building, or as deemed appropriate by the Plan Commission.
  - c. Grading and drainage shall provide for the collection of storm water on site with proper discharge to available public storm sewer or retention area and to

- prevent runoff onto adjacent lots and right-of-way. Paved areas and other site areas may be sheet drained to public right-of-way if approved by the City Engineer.
- d. A visual buffer, enclosure, or screening shall surround any parking lot or parking structure to the extent required by the plan commission.
- e. Landscaping shall be included within any parking lot to the extent required by the plan commission.
- f. Lighting used for illumination shall be so arranged to not reflect, direct, or splay lighting beyond the lot that is the source of the light.
- g. Parking surfaces shall be constructed of macadam, concrete, sealcoat, paver blocks, permeable asphalt or concrete (subject to approval of the City Engineer), or similar suitable surface to eliminate dust, dirt, and mud.
- 5. 1- and 2-Unit Dwelling Parking
  - a. <u>Private Roads and Driveways.</u> A <u>private road or driveway or parking area</u> serving a 1- or 2-unit dwelling shall be:
    - i. Graded and drained to prevent run off onto adjacent properties.
    - ii. Constructed of macadam, concrete, sealcoat, paver blocks, permeable asphalt or concrete (subject to approval of the City Engineer), or similar suitable surface to eliminate dust, dirt, and mud.
    - iii. Located outside the front yard, except that part of a front yard between the front lot line and a garage or side yard (diagram).

### b. Garages

- i. No lot may contain more than 1 garage.
- ii. No attached garage may exceed 1,000 square feet.

**SECTION 14:** <u>AMENDMENT</u> "19.52 Procedures" of the City Of West Allis Municipal Code is hereby *amended* as follows:

### AMENDMENT

#### 19.52 Procedures

1. Pre-Application. Prior to the formal submission of an application for a Planned Development, the developer and/or property owner shall confer with the Development Department to obtain information and direction on development plan requirements and

Page 41 331

- procedures. The Development Department may also initiate the request for a Planned Development.
- 2. Application. Applications for a Planned Development shall be made in writing to the Common Council by filing with the City Clerk and shall include the following:
  - a. Name, address, and signatures of the applicant and/or owner, architect, planner, and professional engineer.
  - b. Preliminary development plan including maps, preliminary building plans, and a written statement showing enough of the surrounding area to demonstrate the relationship of the proposed development to adjoining uses, both existing and proposed. The maps shall contain the following information:
    - i. Plat of survey prepared by registered land surveyor.
    - ii. Existing topographic features of the land and proposed grading changes.
    - iii. Existing and proposed land uses.
    - iv. Site plan.
    - v. and perspective drawings of all proposed structures and improvements.
  - c. Written statement which shall contain the following information:
    - i. Statement of present ownership of all lands in the proposed project.
    - ii. Statement of proposed financing.
    - iii. Statement restricting the project to be constructed, as proposed, with written agreement that the City does have the right to hold building permits for any or all of the project if it does not conform to the original proposal, unless changes have been mutually agreed upon.
  - d. Development schedule which shall contain the following information:
    - i. Approximate construction start date.
    - ii. Construction stages and approximate start and completion dates.
    - iii. Agreements, provisions, or covenants which govern the use, maintenance, and continued operation of the planned development and any of its common open areas.
- 3. Review. Upon the formal submission of the application and fee for a Planned Development, the Common Council shall refer the application to the Plan Commission for review and recommendation. As a result of this recommendation, the Common Council shall establish a date for a public hearing. Public hearing shall be held prior to any final action by the Common Council. Notice of public hearing shall be published as a Class II notice under Wis. Stat. Ch. 985.
- 4. Determination. The Common Council may deny the petition, approve the petition as submitted, or approve the petition subject to additional conditions. Such approval shall constitute approval of the zoning change to impose this Overlay District and of the specific project development plan.
  - a. The approval of an application and consequent amending of the Zoning Map by overlay of this Overlay District shall be based on, and include as conditions thereto, the building, site, and operational plans for the development, as approved, as well as all other commitments offered or required as regard to project value, character, or other factors pertinent to an assurance the proposed

Page 42 332

- development will be carried out basically as presented in the official submittal plan. Detailed construction and engineering plans are conditioned upon the subsequent submittal to, and approval by, the Building Inspector.
- b. A subdivision development agreement relative to improvements shall be agreed with by the developer and the Board of Public Works.
- 5. Contract. The developer shall enter an appropriate contract with the City to guarantee the implementation of the development according to the terms of the conditions established as part of the development plan approval.
  - a. If no construction has begun or no permanent use has been established in the Planned Development within one year from the approval of the final development plan, the final development plan and related restrictions and conditions shall lapse and be no further effect. In its discretion and for good cause, the Common Council may extend, for not more than one additional year, the period for the beginning of construction on the establishment of a permanent use. If a final development plan and related restrictions and conditions lapse under the provisions of this Section, the City Clerk shall file a notice of revocation with the Register of Deeds of Milwaukee County.
  - b. After approval of the Planned Development by the Common Council, the developer shall, at the time of application for building permits, pay a fee to the City Treasurer computed on the basis of \$300 per unit (residential, commercial or <a href="manufacturingindustrial">manufacturingindustrial</a>). In the event the development consists of more than one billing or more than one phase, the fee shall be for those units for which a building permit is being requested and any credits due for fees previously tendered shall be on a proportional basis.
- 6. Failure to Begin Planned Development. If no construction has begun or no permanent use has been established in the Planned Development within one year from the approval of the final development plan, the final development plan and related restrictions and conditions shall lapse and be of no further effect. The Common Council may extend the period to begin construction or establish the permanent use up to 1 additional year. If a final development plan and related restrictions and conditions lapse under the provisions of this Section, the City Clerk shall file a notice of revocation with the Register of Deeds of Milwaukee County.
- 7. Changes and Amendments
  - a. No changes shall be made in the approved final development plan and related restrictions and conditions during construction, except upon application under the procedures provided.
  - b. Minor changes in location, setting, and height of structures may be authorized by the Plan Commission if required by circumstances not foreseen at the time of the final development plan.
  - c. All other changes in use, rearrangement of lots, blocks, and building tracts, any changes in the provision of open spaces, and all other changes must be authorized by Common Council under the procedures authorized for approval of a Planned Development. No amendments may be made in the approved final development plan or related restrictions and conditions unless they are shown to be required by changes that have occurred in conditions since the

Page 43 333

- final development plans and related restrictions and conditions were approved or by a change in the development policy of the City.
- 8. Subdivision and Resale. A Planned Development shall not be subdivided or resubdivided for purposes of sale or lease without the approval of the Common Council, as required in this Subchapter. All sections of a subdivided Planned Development shall comply with the final development plan and related restrictions and conditions, as approved by the Common Council, unless changes thereto have been approved in accordance with this Section.?
- 9. Compliance. Upon any question related to compliance of an approved Planned Development, with the conditions and regulations as herein established and made specifically applicable to such development, the appropriate responsible party shall be given at least 15 days' notice to appear before the Plan Commission to answer such charge of noncompliance. If the Plan Commission finds the change substantiated and does not receive adequate assurance that the situation will be corrected within a reasonable time, as determined by the Plan Commission, it shall then recommend to the Common Council appropriate action to secure compliance or to revoke the approval of the development plan. Upon such revocation, no further building permits shall be issued within the project until approval has been reinstated in whole or part. In the case of failure to resolve the problem or to complete the development for any reason, the Common Council may require revision of the development plan to whatever degree is deemed necessary to achieve modified development with consideration of the specific problems of adjustment to the surrounding neighborhood consistent with the spirit and intent of the basic zoning regulations and of the original grant of the planned unit development approval.

**SECTION 15: EFFECTIVE DATE** This Ordinance shall be in full force and effect on and after the required approval and publication according to law.

Page 44 334

### PASSED AND ADOPTED BY THE CITY OF WEST ALLIS COUNCIL

	AYE	NAY	ABSENT	ABSTAIN
Ald. Angelito Tenorio				
Ald. Vince Vitale				
Ald. Tracy Stefanski				
Ald. Marty Weigel				
Ald. Suzzette Grisham				
Ald. Danna Kuehn				
Ald. Thomas Lajsic				
Ald. Dan Roadt				
Ald. Rosalie Reinke				
Ald. Kevin Haass				
Attest		Presidi	ng Officer	
	_			0.000
Rebecca Grill, City Clerk, City Of West Allis		Dan De Allis	vine, Mayor, City	y Of West

Page 45 335



## CITY OF WEST ALLIS NOTICE OF PUBLIC HEARING

Tuesday, October 18, 2022 7:00 p.m.

NOTICE IS HEREBY GIVEN that the Common Council of the City of West Allis will conduct a public hearing on Tuesday October 18, 2022, at 7:00 P.M., or soon thereafter in the Common Council Chambers of West Allis City Hall, 7525 W. Greenfield Avenue, West Allis, Wisconsin on the:

Ordinance to amend section 19.01, the Official West Allis Zoning Map, for certain properties along the W. Beloit Rd. corridor in alignment with the 2040 Comprehensive Plan.

Additional project information, comments or questions or concerns can be addressed by emailing <a href="mailto:planning@westalliswi.gov">planning@westalliswi.gov</a> or calling 414-302-8460.

You may express your opinion in writing to the <u>clerk@westalliswi.gov</u>, prior to the meeting, or in person at the public hearing at the above date, time and location.

Dated at West Allis, Wisconsin, this September 16 City Clerk PUBLISH: September 23, 2022 and September 30, 2022 O-2022-0145

#### NONDISCRIMINATION STATEMENT

The City of West Allis does not discriminate against individuals on the basis of race, color, religion, age, marital or veterans' status, sex, national origin, disability or any other legally protected status in the admission or access to, or treatment or employment in, its services, programs or activities.

#### AMERICANS WITH DISABILITIES ACT NOTICE

Upon reasonable notice, the City will furnish appropriate auxiliary aids and services, when necessary, to afford individuals with disabilities an equal opportunity to participate in and enjoy benefits of a service, program or activity provided by the City.

### LIMITED ENGLISH PROFICIENCY STATEMENT

It is the policy of the City of West Allis to provide language access services to populations of persons with Limited English Proficiency (LEP) who are eligible to be served or likely to be directly affected by our programs. Such services will be focused on providing meaningful access to our programs, services and/or benefits



September 16, 2022

# RE: Ordinance to amend section 19.01, the Official West Allis Zoning Map, for certain properties along the W. Beloit Rd. corridor in alignment with the 2040 Comprehensive Plan

Dear property owner,

This letter is an invitation to attend the public hearing regarding rezoning properties along the Beloit Rd corridor. Your property has been identified as a potential candidate for rezoning by the City of West Allis Common Council.

Most proposed rezonings will change a property's zoning from "split" (ex: C-2 commercial and RB residential) to the most appropriate district of the two. Properties directly along Beloit Rd will typically be adjusted to solely a commercial district while properties that are not directly along Beloit Rd will typically be adjusted to a residential-only district.

The proposed zoning changes are intended to:

- 1. Eliminate split zoning (where a single property is in multiple zoning districts) to avoid confusion
- 2. Align the corridor's zoning with the 2040 Comprehensive Plan and Future Land Use Map
- 3. Encourage more organized and consistent development
- 4. Guide future development towards the City's vision of a vibrant, active, commercial and residential mixed-use corridor

### What this means for you

Zoning districts determine what uses are allowed and how a given property can be built upon. In most cases, rezoned properties will be unaffected. If rezoned, any existing uses will be allowed to continue to operate. Rezoning may impact what a property can be used for in the future and how new structures on the property can be built.

### **Public Meeting Information**

**Location:** City Hall, 7525 W. Greenfield Ave.

**Date:** Tuesday, October 18

**Time:** 7:00 pm

If you have questions, please contact the Planning & Zoning office at <u>planning@westalliswi.gov</u>, or by calling Steve Schaer at (414) 302-8466 or Zac Roder at (414) 302-8465.

Steven J. Schaer, AICP

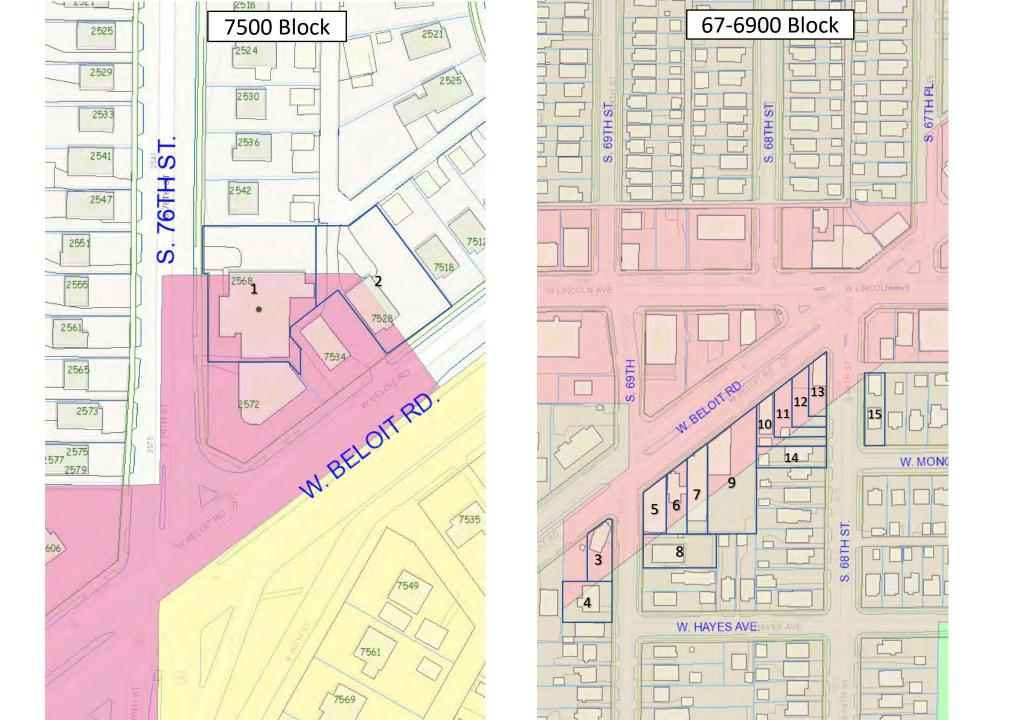
Manager, Planning & Zoning Office

City of West Allis

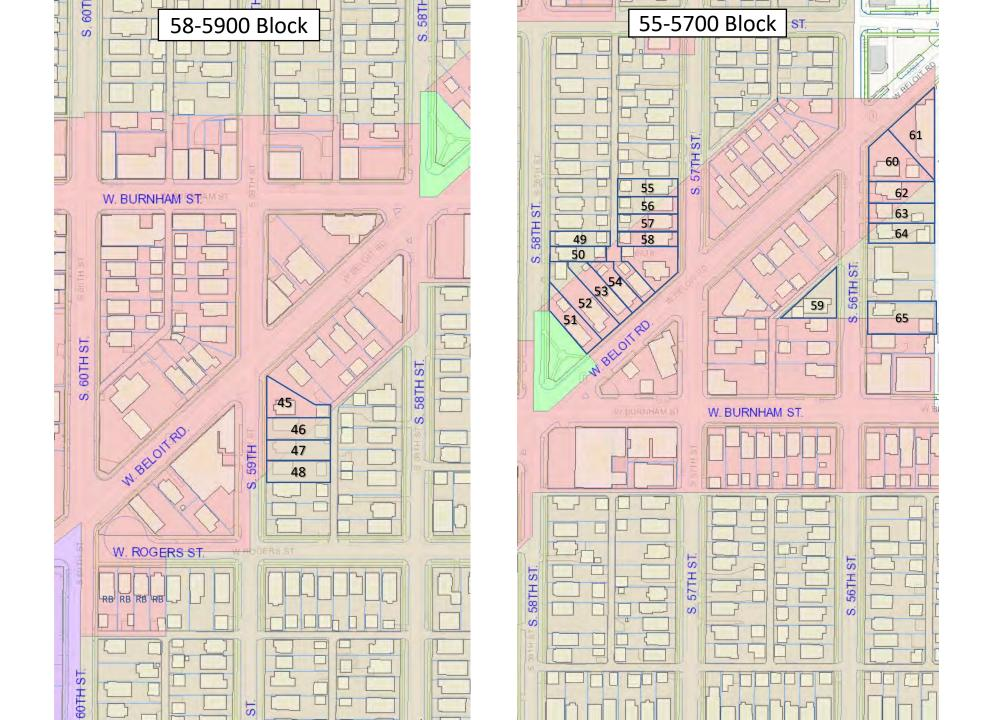
### **Beloit Rd Corridor Rezonings**

	Deloit IV	a Comao	i ixezoning	3
MapID	Address	Taxkey	<b>Existing Zoning</b>	<b>Proposed Zoning</b>
1	2568 S 76 St	488-0512-003	C-3, RB	C-3
2	7528 W Beloit Rd	488-0512-004	C-3, RB	C-3
3	6901 W Beloit Rd	489-0037-000	C-2, RB	C-2
4	2377 S 69 St	489-0040-000	C-2, RB	RB
5	6855-57 W Beloit Rd	489-0073-000	C-2, RB	C-2
6	6851 W Beloit Rd	489-0072-000	C-2, RB	C-2
7	6841-43 W Beloit Rd	489-0071-000	C-2, RB	C-2
8	2364 S 79 St	489-0074-000	C-2, RB	RB
9	6833-35 W Beloit Rd	489-0070-000	C-2, RB	C-2
10	6819 W Beloit Rd	489-0004-000	C-2, RB	C-2
11	68** W Beloit Rd	489-0003-000	C-2, RB	C-2
12	68** W Beloit Rd	489-0002-000	C-2, RB	C-2
13	6801-03 W Beloit Rd	489-0001-000	C-2, RB	C-2
14	2339-41 S 68 St	489-0005-000	C-2, RB	RB
15	6750 W Monona Pl	490-0395-000	C-2, RB	RB
16	2239 S 66 St	475-0536-000	C-2, NB	RB
17	2245 S 66 St	475-0537-000	C-2	RB
18	2249 S 66 St	475-0538-000	C-2, RB	RB
19	2253 S 66 St	475-0539-000	C-2, RB	RB
20	2257-59 S 66 St	475-0540-000	C-2, RB C-2, RB	RB
21	2224 S 66 St	475-0529-000	C-2, NB	RB
22	2230-32 S 66 St	475-0529-000	C-2, RB	RB
23	2234 S 66 St	475-0527-000	C-2, RB C-2, RB	RB
23 24	2240-42 S 66 St	475-0526-000	C-2, RB C-2, RB	RB
	2240-42 S 66 St 2213 S 65 St		C-2, RB C-2, RB	RB
25 26	2219 S 65 St	475-0508-000	•	
26		475-0509-000	C-2, RB	RB
27	2225-27 S 65 St 2200-02 S 65 St	475-0510-000 475-0496-000	C-2, RB	RB
28		475-0495-000	C-2, RB	RB
29 20	2206-08 S 65 St		C-2, RB	RB
30	2169 S 64 St	475-0503-000	C-2, RB	RB
31	2177 S 64 St	475-0504-000	C-2, RB	RB
32	2152 S 64 St	475-0450-000	C-2, RB	RB
33	2158 S 64 St	475-0451-000	C-2, RB	RB
34	2164-66 S 64 St	475-0452-000	C-2, RB	RB
35	2139 S 63 St	475-0425-000	C-2, RB	RB
36	2145 S 63 St	475-0426-000	C-2, RB	RB
37	2151-53 S 63 St	475-0427-000	C-2, RB	RB
38	2122 S 63 St	475-0417-000	C-2, RB	RB
39	2130 S 63 St	475-0416-000	C-2, RB	RB
40	2134 S 63 St	475-0415-000	C-2, RB	RB
41	2105 S 62 St	475-0394-000	C-2, RB	RB
42	2111 S 62 St	475-0395-000	C-2, RB	RB
43	2115 S 62 St	475-0396-000	C-2, RB	RB
44	2121 S 62 St	475-0397-000	C-2, RB	RB
45 40	1948 S 59 St	455-0103-000	C-2, RB	RB
46	1952-54 S 59 St	455-0104-000	C-2, RB	RB
47	1956 S 59 St	455-0105-000	C-2, RB	RB

MapID	Address	Taxkey	<b>Existing Zoning</b>	<b>Proposed Zoning</b>
48	1962 S 59 St	455-0106-000	C-2, RB	RB
49	1752 S 58 St	438-0754-000	C-2, RB	RB
50	1754-56 S 58 St	438-0753-000	C-2, RB	RB
51	5728 W Beloit Rd	455-0043-000	C-2, RB	C-2
52	5722-24 W Beloit Rd	455-0042-001	C-2, RB	C-2
53	5716-18 W Beloit Rd	455-0041-001	C-2, RB	C-2
54	5712 W Beloit Rd	455-0040-000	C-2, RB	C-2
55	1739 S 57 St	438-0748-000	C-2, RB	RB
56	1743-45 S 57 St	438-0749-000	C-2, RB	RB
57	1749-51 S 57 St	438-0750-000	C-2, RB	RB
58	1753-55 S 57 St	438-0751-000	C-2, RB	RB
59	1811-13 S 56 St	455-0036-000	RB	C-2
60	1734 S 56 St	455-0015-002	C-2, RB	RB
61	5525 W Beloit Rd	455-0015-001	C-2, RB	C-2
62	1738-40 S 56 St	455-0016-000	C-2, RB	RB
63	1744 S 56 ST	455-0017-001	C-2, RB	RB
64	1748-50 S 56 St	455-0017-002	C-2, RB	RB
65	1812 S 56 St	455-0020-000	C-2, RB	RB







Droporty Owner Name	Droporty Owner Meiling	Branarty Owner CCV
Property Owner Name	Property Owner Mailing	
June and Robert Busse	2568 S 76 St	West Allis, WI 53219
Scott A Krahn	1143 Mary Hill Cir	Hartland, WI 53029
Czar's LLC	6901 W Beloit Rd	West Allis, WI 53219
Patricia J Roebke	2377 S 69th St	West Allis, WI 53219
Keith Pajot	624 N Broadway	Milwaukee, WI 53202
Rebecca Rose Pajot	2953 S 105 St	West Allis, WI 53227
Jamie and Mark Holbert	2312 S Brookland Rd	New Berlin, WI 53151
Three Bells LLP	6833 W Beloit Rd	West Allis, WI 53214
Lai Jing and Shang Huang		New Berlin, WI 53151
Benjamin Riche	6604 W Revere Pl	West Allis, WI 53219
MLSD Investments Incorpo		West Allis, WI 53219
Mary Galaszewski Rev Tr		West Allis, WI 53219
Kimberly R Pabst	6750 W Monona Pl	West Allis, WI 53219
Lorena Piceno	2239 S 66th St	West Allis, WI 53219
Jackson and Nicole Galler		West Allis, WI 53219
Sarah M Rector	2249 S 66th St	West Allis, WI 53219
Ana Corona-Romero and	. 2253 S 66th St	West Allis, WI 53219
Nicole C Bernal	2257 S 66th St	West Allis, WI 53219
Jennifer L Hoeft	2224 S 66 St	West Allis, WI 53219
Green Valley Homes, LLC	7034 Saint James St	Wauwatosa, WI 53213
Connie L Bauer	2234 S 66 St	West Allis, WI 53219
Michael J Fercho	2240 S 66 St	West Allis, WI 53219
John and Sabrina Bezoeni	2213 S 65 St	West Allis, WI 53219
Kelly and Michael Delo	2219 S 65 St	West Allis, WI 53219
NextJen, LLC	728 S 111th PI	West Allis, WI 53214
Joan A Pretschold	2200 S 65 St	West Allis, WI 53219
Joseph Medina	2206 S 65th St	West Allis, WI 53219
Jose Refujio Juarez	2169 S 64 St	West Allis, WI 53219
Arthur M Blenski	2177 S 64 St	West Allis, WI 53219
Luz Ortiz	2152 S 64th St	West Allis, WI 53219
Jesse and Kelly McCann	2158 S 64th St	West Allis, WI 53219
Timothy Euer	1649 Hunter Rd	Waukesha, WI 53189
David Ortiz	2139 S 63rd St	West Allis, WI 53219
Efrain Gomez	2145 S 63 St	West Allis, WI 53219
Angela Turco	2151 S 63 St	West Allis, WI 53219
Maudood Son, LLC	5165 S Brennan Dr	New Berlin, WI 53146
Chad and Denise Parker	2130 S 63 St	West Allis, WI 53219
Martin John Banaszak	2134 S 63 St	West Allis, WI 53219
Regina and Thomas Kerhi		West Allis, WI 53219
Christopher N Janka	2111 S 62 St	West Allis, WI 53219
Edith Mendoza Martinez a		West Allis, WI 53219
Martha P Flores	2121 S 62 St	West Allis, WI 53219
Dennis G Dombrowski	1948 S 59 St	West Allis, WI 53219
Meredith and Nathaniel Sig		West Allis, WI 53219
Shaan Real Estate, Inc	903 W Riverside Dr	Oak Creek, WI 53154
Duke and Russel Swan	1962 S 59 St	West Allis, WI 53219
Leo Albert Quartullo	1219 S 74 St	West Allis, WI 53214
Adam Schreib	1754 S 58th St	West Allis, WI 53214
, Gain Comois		110007 milo, VVI 002 17

Thomas A Poetzl	5728 W Beloit Rd	West Allis, WI 53214
Jhon Javier Gil Acuna	5724 W Beloit Rd	West Allis, WI 53214
2453 N 17th St, LLC	103 Shepard Ct	Mukwonago, WI 53149
Eliosa De Carrillo and Nan	5712 W Beloit Rd	West Allis, WI 53214
June J Robertson	1739 S 57 St	West Allis, WI 53214
Jane, Judy, and Robert Sc	1743 S 57 St	West Allis, WI 53214
Michelle and Troy Troskey	9080 Rangeline Rd	Milwaukee, WI 53217
James Maurer	1755 S 57 St	West Allis, WI 53214
Joan and Wayne Meyer	1813 S 56 St	West Allis, WI 53214
Joleen Klapper	1734 S 56 St	West Allis, WI 53214
Gregory G Schaal	5311 S 9 St	Milwaukee, WI 53221
Maria Ramirez and Xochol	1738 S 56 St	West Allis, WI 53214
Ricky Schultz	1744 S 56 St	West Allis, WI 53214
Jaret and Wendy Sahr	1748 S 56 St	West Allis, WI 53214
Gustavo Flores and Maria	1812 S 56 St	West Allis, WI 53214

Note 1 Note 2

Regarding the property located at: 7528 W Beloit Rd

Regarding the property located at: 6855-57 W Beloit Rd Regarding the property located at: 6855-57 W Beloit Rd Regarding the property located at: 6851 W Beloit Rd

Regarding the property located at: 6841-43 W Beloit Rd, 6833-35 W Beloit Rd

Regarding the property located at: 2364 S 79 St

Regarding the property located at: 6819 W Beloit Rd, 68\*\* W Beloit Rd Regarding the property located at: 6801-03 W Beloit Rd, 68\*\* W Beloit Rd

Regarding the property located at: 2230-32 S 66 St

Regarding the property located at: 2225-27 S 65 St

Regarding the property located at: 2164-66 S 64 St

Regarding the property located at: 2122 S 63 St

Regarding the property located at: 1956 S 59 St

Regarding the property located at: 1752 S 58 St

Regarding the property located at: 5716-18 W Beloit Rd

Regarding the property located at: 1749-51 S 57 St

Regarding the property located at: 5525 W Beloit Rd



## CITY OF WEST ALLIS NOTICE OF PUBLIC HEARING

Tuesday, October 18, 2022 7:00 p.m.

Sch Dist of Wa Wm Et Al 1205 S 70 St West Allis, WI 53214

NOTICE IS HEREBY GIVEN that the Common Council of the City of West Allis will conduct a public hearing on Tuesday October 18, 2022, at 7:00 P.M., or soon thereafter in the Common Council Chambers of West Allis City Hall, 7525 W. Greenfield Avenue, West Allis, Wisconsin on the:

Ordinance to amend section 19.01, the Official West Allis Zoning Map, for certain properties along the W. Lincoln Ave. corridor in alignment with the 2040 Comprehensive Plan.

Additional project information, comments or questions or concerns can be addressed by emailing planning@westalliswi.gov or calling 414-302-8460.

You may express your opinion in writing to the <u>clerk@westalliswi.gov</u>, prior to the meeting, or in person at the public hearing at the above date, time and location.

Dated at West Allis, Wisconsin, this September 16 City Clerk PUBLISH: September 23, 2022 and September 30, 2022 O-2022-0145

#### NONDISCRIMINATION STATEMENT

The City of West Allis does not discriminate against individuals on the basis of race, color, religion, age, marital or veterans' status, sex, national origin, disability or any other legally protected status in the admission or access to, or treatment or employment in, its services, programs or activities.

#### AMERICANS WITH DISABILITIES ACT NOTICE

Upon reasonable notice, the City will furnish appropriate auxiliary aids and services, when necessary, to afford individuals with disabilities an equal opportunity to participate in and enjoy benefits of a service, program or activity provided by the City.

### LIMITED ENGLISH PROFICIENCY STATEMENT

It is the policy of the City of West Allis to provide language access services to populations of persons with Limited English Proficiency (LEP) who are eligible to be served or likely to be directly affected by our programs. Such services will be focused on providing meaningful access to our programs, services and/or benefits



September 16, 2022

RE: Ordinance to amend section 19.01, the Official West Allis Zoning Map, for certain properties along the W. Lincoln Ave. corridor in alignment with the 2040 Comprehensive Plan

Dear property owner,

This letter is an invitation to attend the public hearing regarding rezoning properties along the Lincoln Ave corridor. Your property has been identified as a potential candidate for rezoning by the City of West Allis Common Council.

Most proposed rezonings will change a property's zoning from "split" (ex: C-2 commercial and RB residential) to the most appropriate district of the two. Properties directly along Lincoln Ave will typically be adjusted to solely a commercial district while properties that are not directly along Lincoln Ave will typically be adjusted to a residential-only district.

The proposed zoning changes are intended to:

- 1. Eliminate split zoning (where a single property is in multiple zoning districts) to avoid confusion
- 2. Align the corridor's zoning with the 2040 Comprehensive Plan and Future Land Use Map
- 3. Encourage more organized and consistent development
- 4. Guide future development towards the City's vision of a vibrant, active, commercial and residential mixed-use corridor

### What this means for you

Zoning districts determine what uses are allowed and how a given property can be built upon. In most cases, rezoned properties will be unaffected. If rezoned, any existing uses will be allowed to continue to operate. Rezoning may impact what a property can be used for in the future and how new structures on the property can be built.

### **Public Meeting Information**

**Location:** City Hall, 7525 W. Greenfield Ave.

**Date:** Tuesday, October 18

**Time:** 7:00 pm

If you have questions, please contact the Planning & Zoning office at <u>planning@westalliswi.gov</u>, or by calling Steve Schaer at (414) 302-8466 or Zac Roder at (414) 302-8465.

Steven J. Schaer, AICP

Manager, Planning & Zoning Office

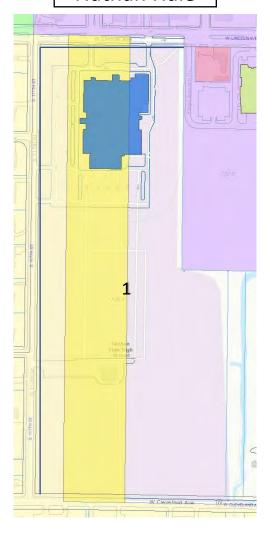
City of West Allis

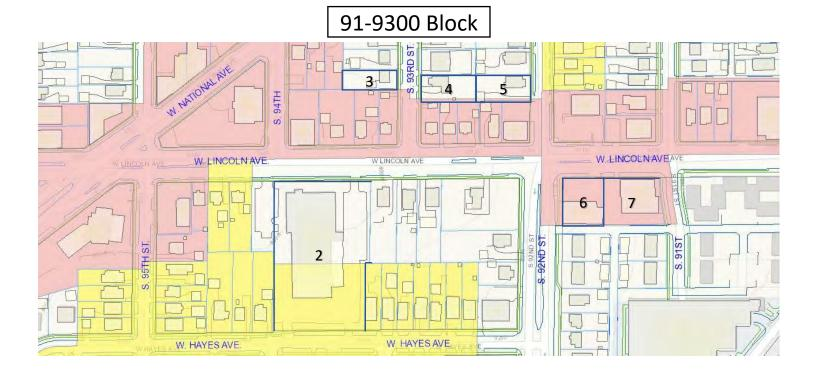
### **Lincoln Ave Corridor Rezonings**

	Lilicolli A	C Communic	ixczoiiiig.	•
Map ID	Address	Taxkey	<b>Existing Zoning</b>	Proposed Zoning
1	11601 W Lincoln Ave - 2606-10 S 117 St	483-9999-002	RA-1, RA-3, RC	RC
2	9333 W Lincoln Ave	486-0012-001	RA-3, RC	C-2
3	2213 S 93 St	479-0775-000	C-2, RB	RB
4	2214 S 93 St	479-0802-000	C-2, RB	RB
5	2215 S 92 St	479-0796-000	C-2, RB	RB
6	9121-27 W Lincoln Ave	487-0091-000	C-2, RB	C-2
7	9105 W Lincoln Ave	487-0088-001	C-2, RB	C-2
8	8733 W Lincoln Ave	487-0011-000	C-2, RB	C-2
9	8727 W Lincoln Ave	487-0012-000	C-2, RB	C-2
10	8723 W Lincoln Ave	487-0013-000	C-2, RB	C-2
11	8717 W Lincoln Ave	487-0014-000	C-2, RB	C-2
12	87** W Lincoln Ave	487-0017-001	C-2, RB	C-2
13	2319 S 86 St	487-0023-003	C-2, RB	RB
14	2317 S 85 St	487-0028-001	C-2, RB	RB
15	8516 W Lincoln Ave	478-0493-001	C-2, RB	RC
16	2316 S 85 St	487-0003-003	C-2, RB	RB
17	8416-18 W Lincoln Ave	478-0490-000	C-2, RB	C-2
18	2237-39 S 84 St	478-0492-000	C-2, RB	C-2
19	2315 S 84 St	487-0004-001	C-2, RB	RB
20	2316 S 84 St	488-0373-001	C-2, RB	RB
21	2319-21 S 83 St	488-0352-000	C-2, RB	RB
22	2312 S 83 St	488-0345-000	C-2, RB	RB
23	2322-24 S 83 St	488-0344-001	C-2, RB	RB
24	2321 S 82 St	488-0327-000	C-2, RB	RB
25	2318-20 S 82 St	488-0242-001	C-2, RB	RB
26	2317 S 81 St	488-0261-000	C-2, RB	RB
27	2234 S 81 St	477-0614-000	C-2, RB	RB
28	2316 S 81 St	488-0218-000	C-2, RB	RB
29	2237 S 80 St	477-0610-000	C-2, RB	RB
30	2323 S 80 St	477-0836-000	C-2, RB	RB
31	2240 S 80 St	477-0595-000	C-2, RB	RB
32	2233 S 79 St	477-0591-000	C-2, RB	RB
33	2240 S 79 St	477-0579-001	C-2, RB	RB
34	2241 S 78 St	477-0576-000	C-2, RB	RB
35	2236 S 78 St	477-0557-000	C-2, RB	RB
36	2240 S 78 ST	477-0556-000	C-2, RB	RB
37	7726 W Lincoln Ave	477-0554-000	C-2, RB	RB
38	7718 W Lincoln Ave	477-0553-000	C-2, RB	RB
39	2233-35 S 77 St	477-0550-001	C-2, RB	RB
40	2317 S 77 St	488-0046-000	C-2, RB	RB
41	2232 S 77 St	477-0540-000	C-2, RB	RB
42	2316 S 77 St	488-0025-000	C-2, RB	RB
43	2255-57 S 76 St	477-0820-000	C-2, RB	RB
44	2315 S 76 St	488-0002-003	C-2, RB	C-2
45	2256 S 76 St	476-0660-000	C-2, RB	RB
46	7530 W Lincoln Ave	476-0659-000	C-2, RB	C-2

Map ID	Address	Taxkey	<b>Existing Zoning</b>	Proposed Zoning
47	2316 S 76 St	489-0361-001	C-2, RB	RB
48	2257 S 75 St	476-0655-000	C-2, RB	RB
49	2321 S 75 St	489-0335-000	C-2, RB	RB
50	2318 S 75 St	489-0330-000	C-2, RB	RB
51	2319 S 74 St	489-0307-000	C-2, RB	RB
52	2318 S 74 St	489-0299-000	C-2, RB	RB
53	2323 S 73 St	489-0278-000	C-2, RB	RB
54	2318 S 73 St	489-0270-002	C-2, RB	RB
55	2319 S 72 St	489-0246-000	C-2, RB	RB
EG	2307-2353 S 60 St & 6021-	490-0001-001		RC
56	6023 W Lincoln Ave	490-0001-001	C-2, RB	RC
57	5923 W Lincoln Ave	491-0148-000	C-2, RB	C-2
58	5909 W Lincoln Ave	491-0147-000	C-2, RB	C-2
59	5330 W Lincoln Ave	474-0012-000	C-2	M-1
60	5318 W Lincoln Ave	474-0011-001	M-1, C-2	M-1
61	5300 W Lincoln Ave	474-0010-002	M-1, C-2	M-1
62	52** W Lincoln Ave	474-0010-005	C-2	M-1
63	5132-5202 W Lincoln Ave	474-0008-003	M-1, C-2	M-1
64	5000-16 W Lincoln Ave	474-0007-003	M-1, C-2	M-1

### Nathan Hale

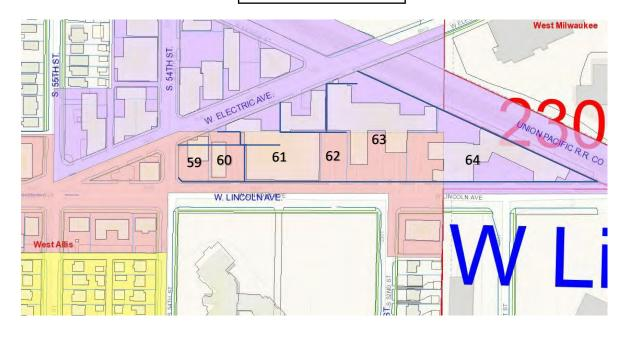






# 

### 51-5300 Block





## CITY OF WEST ALLIS NOTICE OF PUBLIC HEARING

Tuesday, October 18, 2022 7:00 p.m.

Theresa A Imp 2213 S 93 St West Allis, WI 53227

NOTICE IS HEREBY GIVEN that the Common Council of the City of West Allis will conduct a public hearing on Tuesday October 18, 2022, at 7:00 P.M., or soon thereafter in the Common Council Chambers of West Allis City Hall, 7525 W. Greenfield Avenue, West Allis, Wisconsin on the:

Ordinance to amend section 19.01, the Official West Allis Zoning Map, for certain properties along the W. Lincoln Ave. corridor in alignment with the 2040 Comprehensive Plan.

Additional project information, comments or questions or concerns can be addressed by emailing planning@westalliswi.gov or calling 414-302-8460.

You may express your opinion in writing to the <u>clerk@westalliswi.gov</u>, prior to the meeting, or in person at the public hearing at the above date, time and location.

Dated at West Allis, Wisconsin, this September 16 City Clerk PUBLISH: September 23, 2022 and September 30, 2022 O-2022-0145

### NONDISCRIMINATION STATEMENT

The City of West Allis does not discriminate against individuals on the basis of race, color, religion, age, marital or veterans' status, sex, national origin, disability or any other legally protected status in the admission or access to, or treatment or employment in, its services, programs or activities.

#### AMERICANS WITH DISABILITIES ACT NOTICE

Upon reasonable notice, the City will furnish appropriate auxiliary aids and services, when necessary, to afford individuals with disabilities an equal opportunity to participate in and enjoy benefits of a service, program or activity provided by the City.

### LIMITED ENGLISH PROFICIENCY STATEMENT

It is the policy of the City of West Allis to provide language access services to populations of persons with Limited English Proficiency (LEP) who are eligible to be served or likely to be directly affected by our programs. Such services will be focused on providing meaningful access to our programs, services and/or benefits



September 16, 2022

RE: Ordinance to amend section 19.01, the Official West Allis Zoning Map, for certain properties along the W. Lincoln Ave. corridor in alignment with the 2040 Comprehensive Plan

Dear property owner,

This letter is an invitation to attend the public hearing regarding rezoning properties along the Lincoln Ave corridor. Your property has been identified as a potential candidate for rezoning by the City of West Allis Common Council.

Most proposed rezonings will change a property's zoning from "split" (ex: C-2 commercial and RB residential) to the most appropriate district of the two. Properties directly along Lincoln Ave will typically be adjusted to solely a commercial district while properties that are not directly along Lincoln Ave will typically be adjusted to a residential-only district.

The proposed zoning changes are intended to:

- 1. Eliminate split zoning (where a single property is in multiple zoning districts) to avoid confusion
- 2. Align the corridor's zoning with the 2040 Comprehensive Plan and Future Land Use Map
- 3. Encourage more organized and consistent development
- 4. Guide future development towards the City's vision of a vibrant, active, commercial and residential mixed-use corridor

### What this means for you

Zoning districts determine what uses are allowed and how a given property can be built upon. In most cases, rezoned properties will be unaffected. If rezoned, any existing uses will be allowed to continue to operate. Rezoning may impact what a property can be used for in the future and how new structures on the property can be built.

### **Public Meeting Information**

**Location:** City Hall, 7525 W. Greenfield Ave.

**Date:** Tuesday, October 18

**Time:** 7:00 pm

If you have questions, please contact the Planning & Zoning office at <u>planning@westalliswi.gov</u>, or by calling Steve Schaer at (414) 302-8466 or Zac Roder at (414) 302-8465.

Steven J. Schaer, AICP

Manager, Planning & Zoning Office

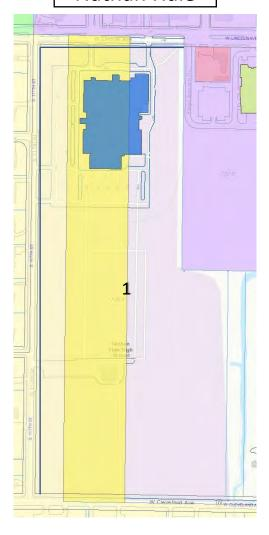
City of West Allis

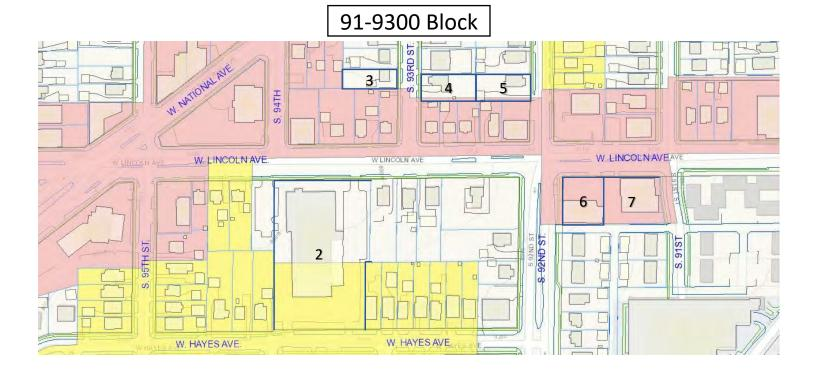
### **Lincoln Ave Corridor Rezonings**

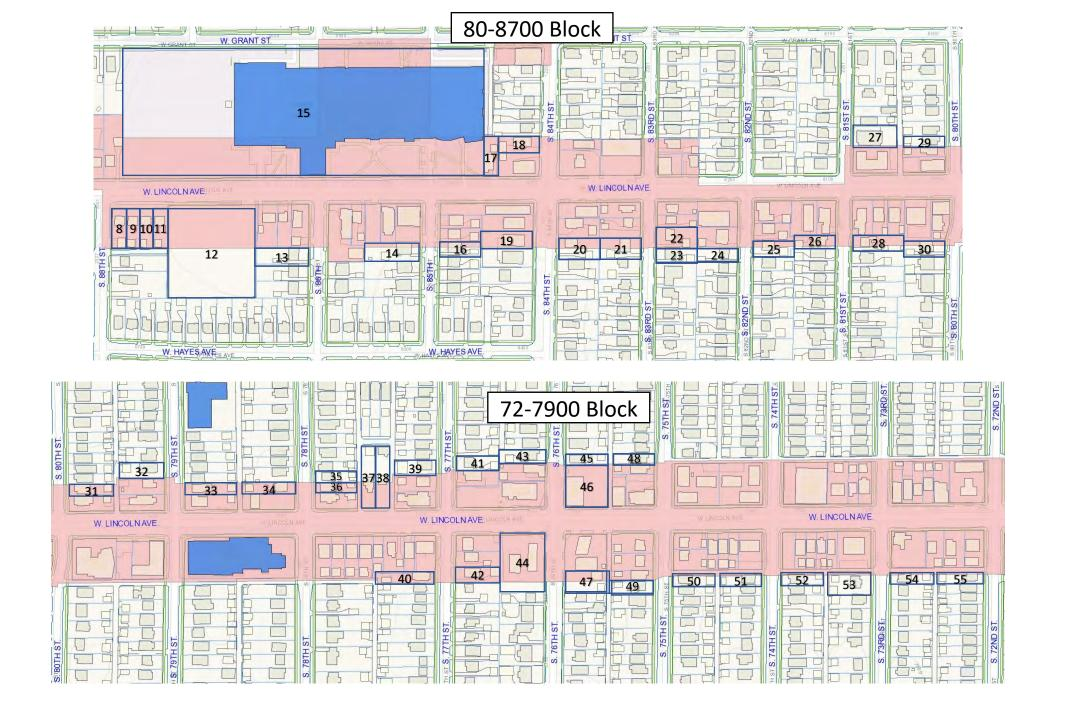
	Lilicolli A	C Communic	ixczoiiiig.	•
Map ID	Address	Taxkey	<b>Existing Zoning</b>	Proposed Zoning
1	11601 W Lincoln Ave - 2606-10 S 117 St	483-9999-002	RA-1, RA-3, RC	RC
2	9333 W Lincoln Ave	486-0012-001	RA-3, RC	C-2
3	2213 S 93 St	479-0775-000	C-2, RB	RB
4	2214 S 93 St	479-0802-000	C-2, RB	RB
5	2215 S 92 St	479-0796-000	C-2, RB	RB
6	9121-27 W Lincoln Ave	487-0091-000	C-2, RB	C-2
7	9105 W Lincoln Ave	487-0088-001	C-2, RB	C-2
8	8733 W Lincoln Ave	487-0011-000	C-2, RB	C-2
9	8727 W Lincoln Ave	487-0012-000	C-2, RB	C-2
10	8723 W Lincoln Ave	487-0013-000	C-2, RB	C-2
11	8717 W Lincoln Ave	487-0014-000	C-2, RB	C-2
12	87** W Lincoln Ave	487-0017-001	C-2, RB	C-2
13	2319 S 86 St	487-0023-003	C-2, RB	RB
14	2317 S 85 St	487-0028-001	C-2, RB	RB
15	8516 W Lincoln Ave	478-0493-001	C-2, RB	RC
16	2316 S 85 St	487-0003-003	C-2, RB	RB
17	8416-18 W Lincoln Ave	478-0490-000	C-2, RB	C-2
18	2237-39 S 84 St	478-0492-000	C-2, RB	C-2
19	2315 S 84 St	487-0004-001	C-2, RB	RB
20	2316 S 84 St	488-0373-001	C-2, RB	RB
21	2319-21 S 83 St	488-0352-000	C-2, RB	RB
22	2312 S 83 St	488-0345-000	C-2, RB	RB
23	2322-24 S 83 St	488-0344-001	C-2, RB	RB
24	2321 S 82 St	488-0327-000	C-2, RB	RB
25	2318-20 S 82 St	488-0242-001	C-2, RB	RB
26	2317 S 81 St	488-0261-000	C-2, RB	RB
27	2234 S 81 St	477-0614-000	C-2, RB	RB
28	2316 S 81 St	488-0218-000	C-2, RB	RB
29	2237 S 80 St	477-0610-000	C-2, RB	RB
30	2323 S 80 St	477-0836-000	C-2, RB	RB
31	2240 S 80 St	477-0595-000	C-2, RB	RB
32	2233 S 79 St	477-0591-000	C-2, RB	RB
33	2240 S 79 St	477-0579-001	C-2, RB	RB
34	2241 S 78 St	477-0576-000	C-2, RB	RB
35	2236 S 78 St	477-0557-000	C-2, RB	RB
36	2240 S 78 ST	477-0556-000	C-2, RB	RB
37	7726 W Lincoln Ave	477-0554-000	C-2, RB	RB
38	7718 W Lincoln Ave	477-0553-000	C-2, RB	RB
39	2233-35 S 77 St	477-0550-001	C-2, RB	RB
40	2317 S 77 St	488-0046-000	C-2, RB	RB
41	2232 S 77 St	477-0540-000	C-2, RB	RB
42	2316 S 77 St	488-0025-000	C-2, RB	RB
43	2255-57 S 76 St	477-0820-000	C-2, RB	RB
44	2315 S 76 St	488-0002-003	C-2, RB	C-2
45	2256 S 76 St	476-0660-000	C-2, RB	RB
46	7530 W Lincoln Ave	476-0659-000	C-2, RB	C-2

Map ID	Address	Taxkey	<b>Existing Zoning</b>	Proposed Zoning
47	2316 S 76 St	489-0361-001	C-2, RB	RB
48	2257 S 75 St	476-0655-000	C-2, RB	RB
49	2321 S 75 St	489-0335-000	C-2, RB	RB
50	2318 S 75 St	489-0330-000	C-2, RB	RB
51	2319 S 74 St	489-0307-000	C-2, RB	RB
52	2318 S 74 St	489-0299-000	C-2, RB	RB
53	2323 S 73 St	489-0278-000	C-2, RB	RB
54	2318 S 73 St	489-0270-002	C-2, RB	RB
55	2319 S 72 St	489-0246-000	C-2, RB	RB
EG	2307-2353 S 60 St & 6021-	490-0001-001		RC
56	6023 W Lincoln Ave	490-0001-001	C-2, RB	RC
57	5923 W Lincoln Ave	491-0148-000	C-2, RB	C-2
58	5909 W Lincoln Ave	491-0147-000	C-2, RB	C-2
59	5330 W Lincoln Ave	474-0012-000	C-2	M-1
60	5318 W Lincoln Ave	474-0011-001	M-1, C-2	M-1
61	5300 W Lincoln Ave	474-0010-002	M-1, C-2	M-1
62	52** W Lincoln Ave	474-0010-005	C-2	M-1
63	5132-5202 W Lincoln Ave	474-0008-003	M-1, C-2	M-1
64	5000-16 W Lincoln Ave	474-0007-003	M-1, C-2	M-1

### Nathan Hale








# 

### 51-5300 Block





## CITY OF WEST ALLIS NOTICE OF PUBLIC HEARING

Tuesday, October 18, 2022 7:00 p.m.

Jennifer Jungwirth 2214 S 93 St West Allis, WI 53227

NOTICE IS HEREBY GIVEN that the Common Council of the City of West Allis will conduct a public hearing on Tuesday October 18, 2022, at 7:00 P.M., or soon thereafter in the Common Council Chambers of West Allis City Hall, 7525 W. Greenfield Avenue, West Allis, Wisconsin on the:

Ordinance to amend section 19.01, the Official West Allis Zoning Map, for certain properties along the W. Lincoln Ave. corridor in alignment with the 2040 Comprehensive Plan.

Additional project information, comments or questions or concerns can be addressed by emailing planning@westalliswi.gov or calling 414-302-8460.

You may express your opinion in writing to the <u>clerk@westalliswi.gov</u>, prior to the meeting, or in person at the public hearing at the above date, time and location.

Dated at West Allis, Wisconsin, this September 16 City Clerk PUBLISH: September 23, 2022 and September 30, 2022 O-2022-0145

#### NONDISCRIMINATION STATEMENT

The City of West Allis does not discriminate against individuals on the basis of race, color, religion, age, marital or veterans' status, sex, national origin, disability or any other legally protected status in the admission or access to, or treatment or employment in, its services, programs or activities.

#### AMERICANS WITH DISABILITIES ACT NOTICE

Upon reasonable notice, the City will furnish appropriate auxiliary aids and services, when necessary, to afford individuals with disabilities an equal opportunity to participate in and enjoy benefits of a service, program or activity provided by the City.

### LIMITED ENGLISH PROFICIENCY STATEMENT

It is the policy of the City of West Allis to provide language access services to populations of persons with Limited English Proficiency (LEP) who are eligible to be served or likely to be directly affected by our programs. Such services will be focused on providing meaningful access to our programs, services and/or benefits



September 16, 2022

RE: Ordinance to amend section 19.01, the Official West Allis Zoning Map, for certain properties along the W. Lincoln Ave. corridor in alignment with the 2040 Comprehensive Plan

Dear property owner,

This letter is an invitation to attend the public hearing regarding rezoning properties along the Lincoln Ave corridor. Your property has been identified as a potential candidate for rezoning by the City of West Allis Common Council.

Most proposed rezonings will change a property's zoning from "split" (ex: C-2 commercial and RB residential) to the most appropriate district of the two. Properties directly along Lincoln Ave will typically be adjusted to solely a commercial district while properties that are not directly along Lincoln Ave will typically be adjusted to a residential-only district.

The proposed zoning changes are intended to:

- 1. Eliminate split zoning (where a single property is in multiple zoning districts) to avoid confusion
- 2. Align the corridor's zoning with the 2040 Comprehensive Plan and Future Land Use Map
- 3. Encourage more organized and consistent development
- 4. Guide future development towards the City's vision of a vibrant, active, commercial and residential mixed-use corridor

### What this means for you

Zoning districts determine what uses are allowed and how a given property can be built upon. In most cases, rezoned properties will be unaffected. If rezoned, any existing uses will be allowed to continue to operate. Rezoning may impact what a property can be used for in the future and how new structures on the property can be built.

### **Public Meeting Information**

**Location:** City Hall, 7525 W. Greenfield Ave.

**Date:** Tuesday, October 18

**Time:** 7:00 pm

If you have questions, please contact the Planning & Zoning office at <u>planning@westalliswi.gov</u>, or by calling Steve Schaer at (414) 302-8466 or Zac Roder at (414) 302-8465.

Steven J. Schaer, AICP

Manager, Planning & Zoning Office

City of West Allis

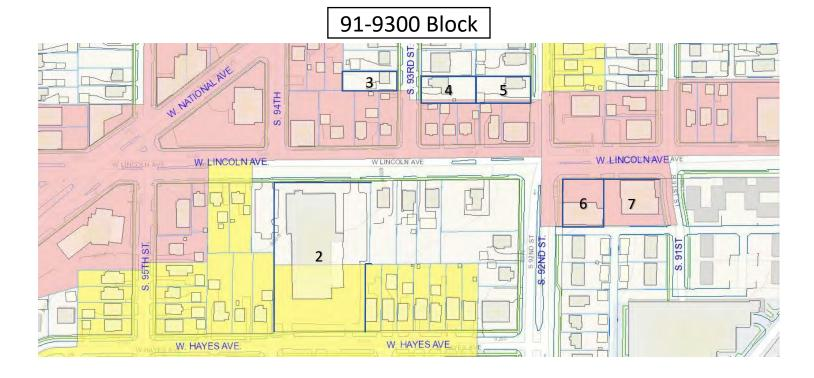
### **Lincoln Ave Corridor Rezonings**


	Lilicolli A	o Cominadi	ixczoiiiig.	•
Map ID	Address	Taxkey	<b>Existing Zoning</b>	Proposed Zoning
1	11601 W Lincoln Ave - 2606-10 S 117 St	483-9999-002	RA-1, RA-3, RC	RC
2	9333 W Lincoln Ave	486-0012-001	RA-3, RC	C-2
3	2213 S 93 St	479-0775-000	C-2, RB	RB
4	2214 S 93 St	479-0802-000	C-2, RB	RB
5	2215 S 92 St	479-0796-000	C-2, RB	RB
6	9121-27 W Lincoln Ave	487-0091-000	C-2, RB	C-2
7	9105 W Lincoln Ave	487-0088-001	C-2, RB	C-2
8	8733 W Lincoln Ave	487-0011-000	C-2, RB	C-2
9	8727 W Lincoln Ave	487-0012-000	C-2, RB	C-2
10	8723 W Lincoln Ave	487-0013-000	C-2, RB	C-2
11	8717 W Lincoln Ave	487-0014-000	C-2, RB	C-2
12	87** W Lincoln Ave	487-0017-001	C-2, RB	C-2
13	2319 S 86 St	487-0023-003	C-2, RB	RB
14	2317 S 85 St	487-0028-001	C-2, RB	RB
15	8516 W Lincoln Ave	478-0493-001	C-2, RB	RC
16	2316 S 85 St	487-0003-003	C-2, RB	RB
17	8416-18 W Lincoln Ave	478-0490-000	C-2, RB	C-2
18	2237-39 S 84 St	478-0492-000	C-2, RB	C-2
19	2315 S 84 St	487-0004-001	C-2, RB	RB
20	2316 S 84 St	488-0373-001	C-2, RB	RB
21	2319-21 S 83 St	488-0352-000	C-2, RB	RB
22	2312 S 83 St	488-0345-000	C-2, RB	RB
23	2322-24 S 83 St	488-0344-001	C-2, RB	RB
24	2321 S 82 St	488-0327-000	C-2, RB	RB
25	2318-20 S 82 St	488-0242-001	C-2, RB	RB
26	2317 S 81 St	488-0261-000	C-2, RB	RB
27	2234 S 81 St	477-0614-000	C-2, RB	RB
28	2316 S 81 St	488-0218-000	C-2, RB	RB
29	2237 S 80 St	477-0610-000	C-2, RB	RB
30	2323 S 80 St	477-0836-000	C-2, RB	RB
31	2240 S 80 St	477-0595-000	C-2, RB	RB
32	2233 S 79 St	477-0591-000	C-2, RB	RB
33	2240 S 79 St	477-0579-001	C-2, RB	RB
34	2241 S 78 St	477-0576-000	C-2, RB	RB
35	2236 S 78 St	477-0557-000	C-2, RB	RB
36	2240 S 78 ST	477-0556-000	C-2, RB	RB
37	7726 W Lincoln Ave	477-0554-000	C-2, RB	RB
38	7718 W Lincoln Ave	477-0553-000	C-2, RB	RB
39	2233-35 S 77 St	477-0550-001	C-2, RB	RB
40	2317 S 77 St	488-0046-000	C-2, RB	RB
41	2232 S 77 St	477-0540-000	C-2, RB	RB
42	2316 S 77 St	488-0025-000	C-2, RB	RB
43	2255-57 S 76 St	477-0820-000	C-2, RB	RB
44	2315 S 76 St	488-0002-003	C-2, RB	C-2
45	2256 S 76 St	476-0660-000	C-2, RB	RB
46	7530 W Lincoln Ave	476-0659-000	C-2, RB	C-2

Map ID	Address	Taxkey	<b>Existing Zoning</b>	<b>Proposed Zoning</b>
47	2316 S 76 St	489-0361-001	C-2, RB	RB
48	2257 S 75 St	476-0655-000	C-2, RB	RB
49	2321 S 75 St	489-0335-000	C-2, RB	RB
50	2318 S 75 St	489-0330-000	C-2, RB	RB
51	2319 S 74 St	489-0307-000	C-2, RB	RB
52	2318 S 74 St	489-0299-000	C-2, RB	RB
53	2323 S 73 St	489-0278-000	C-2, RB	RB
54	2318 S 73 St	489-0270-002	C-2, RB	RB
55	2319 S 72 St	489-0246-000	C-2, RB	RB
EC	2307-2353 S 60 St & 6021-	400 0004 004	C 2 DD	DC
56	6023 W Lincoln Ave	490-0001-001	C-2, RB	RC
57	5923 W Lincoln Ave	491-0148-000	C-2, RB	C-2
58	5909 W Lincoln Ave	491-0147-000	C-2, RB	C-2
59	5330 W Lincoln Ave	474-0012-000	C-2	M-1
60	5318 W Lincoln Ave	474-0011-001	M-1, C-2	M-1
61	5300 W Lincoln Ave	474-0010-002	M-1, C-2	M-1
62	52** W Lincoln Ave	474-0010-005	C-2	M-1
63	5132-5202 W Lincoln Ave	474-0008-003	M-1, C-2	M-1
64	5000-16 W Lincoln Ave	474-0007-003	M-1, C-2	M-1

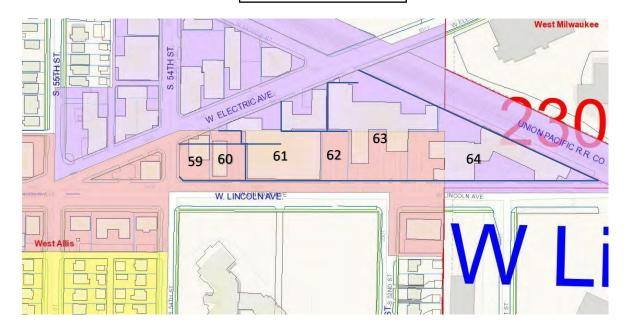
### Nathan Hale







# 





# CITY OF WEST ALLIS NOTICE OF PUBLIC HEARING

Tuesday, October 18, 2022 7:00 p.m.

Devin and Kelsey Hawthorne 1101 W Layton Ave Milwaukee, WI 53221

NOTICE IS HEREBY GIVEN that the Common Council of the City of West Allis will conduct a public hearing on Tuesday October 18, 2022, at 7:00 P.M., or soon thereafter in the Common Council Chambers of West Allis City Hall, 7525 W. Greenfield Avenue, West Allis, Wisconsin on the:

Ordinance to amend section 19.01, the Official West Allis Zoning Map, for certain properties along the W. Lincoln Ave. corridor in alignment with the 2040 Comprehensive Plan.

Additional project information, comments or questions or concerns can be addressed by emailing planning@westalliswi.gov or calling 414-302-8460.

You may express your opinion in writing to the <u>clerk@westalliswi.gov</u>, prior to the meeting, or in person at the public hearing at the above date, time and location.

Dated at West Allis, Wisconsin, this September 16 City Clerk PUBLISH: September 23, 2022 and September 30, 2022 O-2022-0145

#### NONDISCRIMINATION STATEMENT

The City of West Allis does not discriminate against individuals on the basis of race, color, religion, age, marital or veterans' status, sex, national origin, disability or any other legally protected status in the admission or access to, or treatment or employment in, its services, programs or activities.

#### AMERICANS WITH DISABILITIES ACT NOTICE

Upon reasonable notice, the City will furnish appropriate auxiliary aids and services, when necessary, to afford individuals with disabilities an equal opportunity to participate in and enjoy benefits of a service, program or activity provided by the City.

## LIMITED ENGLISH PROFICIENCY STATEMENT

It is the policy of the City of West Allis to provide language access services to populations of persons with Limited English Proficiency (LEP) who are eligible to be served or likely to be directly affected by our programs. Such services will be focused on providing meaningful access to our programs, services and/or benefits



September 16, 2022

RE: Ordinance to amend section 19.01, the Official West Allis Zoning Map, for certain properties along the W. Lincoln Ave. corridor in alignment with the 2040 Comprehensive Plan

Dear property owner,

This letter is an invitation to attend the public hearing regarding rezoning properties along the Lincoln Ave corridor. Your property has been identified as a potential candidate for rezoning by the City of West Allis Common Council.

Most proposed rezonings will change a property's zoning from "split" (ex: C-2 commercial and RB residential) to the most appropriate district of the two. Properties directly along Lincoln Ave will typically be adjusted to solely a commercial district while properties that are not directly along Lincoln Ave will typically be adjusted to a residential-only district.

The proposed zoning changes are intended to:

- 1. Eliminate split zoning (where a single property is in multiple zoning districts) to avoid confusion
- 2. Align the corridor's zoning with the 2040 Comprehensive Plan and Future Land Use Map
- 3. Encourage more organized and consistent development
- 4. Guide future development towards the City's vision of a vibrant, active, commercial and residential mixed-use corridor

## What this means for you

Zoning districts determine what uses are allowed and how a given property can be built upon. In most cases, rezoned properties will be unaffected. If rezoned, any existing uses will be allowed to continue to operate. Rezoning may impact what a property can be used for in the future and how new structures on the property can be built.

#### **Public Meeting Information**

**Location:** City Hall, 7525 W. Greenfield Ave.

**Date:** Tuesday, October 18

**Time:** 7:00 pm

If you have questions, please contact the Planning & Zoning office at <u>planning@westalliswi.gov</u>, or by calling Steve Schaer at (414) 302-8466 or Zac Roder at (414) 302-8465.

Steven J. Schaer, AICP

Manager, Planning & Zoning Office

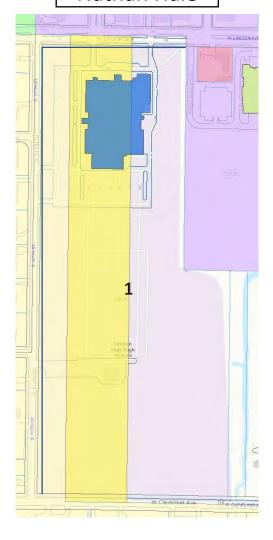
City of West Allis

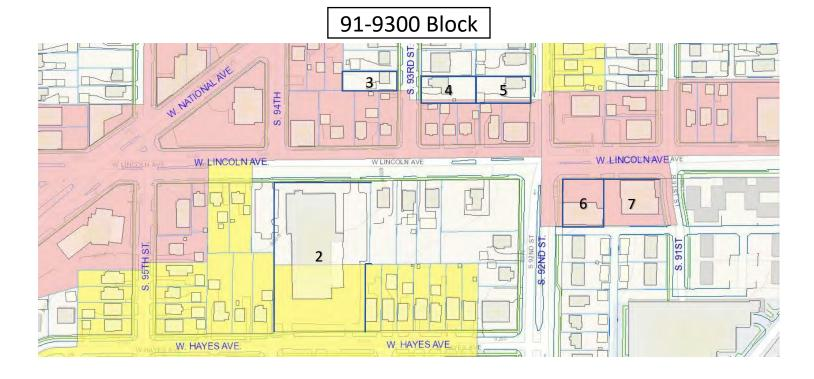
# **Lincoln Ave Corridor Rezonings**


11601 W Lincoln Ave - 2606-10 S 117 St	Map ID	Address	Taxkey	Existing Zoning	
2005-105 T17 ST 2 9333 W Lincoln Ave 486-0012-001 RA-3, RC C-2 3 2213 S 93 St 479-0775-000 C-2, RB RB 4 2214 S 93 St 479-0802-000 C-2, RB RB 5 2215 S 92 St 479-096-000 C-2, RB RB 6 9121-27 W Lincoln Ave 487-0091-000 C-2, RB C-2 7 9105 W Lincoln Ave 487-0091-000 C-2, RB C-2 8 8733 W Lincoln Ave 487-0011-000 C-2, RB C-2 9 8727 W Lincoln Ave 487-0012-000 C-2, RB C-2 10 8723 W Lincoln Ave 487-0013-000 C-2, RB C-2 11 8717 W Lincoln Ave 487-0013-000 C-2, RB C-2 12 87** W Lincoln Ave 487-0017-001 C-2, RB C-2 13 2319 S 86 St 487-0023-003 C-2, RB RB 14 2317 S 85 St 487-0023-003 C-2, RB RB 15 8516 W Lincoln Ave 478-0493-001 C-2, RB RB 16 2316 S 85 St 487-003-003 C-2, RB RB 17 8416-18 W Lincoln Ave 478-0490-000 C-2, RB RB 18 2237-39 S 84 St 478-0492-000 C-2, RB RB 20 2316 S 84 St 487-0024-000 C-2, RB RB 21 2319-21 S 83 St 488-0352-000 C-2, RB RB 22 2312 S 83 St 488-0352-000 C-2, RB RB 23 2322-24 S 83 St 488-0352-000 C-2, RB RB 24 2321 S 82 St 488-0327-000 C-2, RB RB 25 2318-20 S 82 St 488-0345-000 C-2, RB RB 26 2317 S 81 St 488-0344-001 C-2, RB RB 27 2234 S 81 St 488-034-000 C-2, RB RB 28 2316 S 81 St 488-034-000 C-2, RB RB 29 2237 S 80 St 488-034-000 C-2, RB RB 20 2316 S 84 St 488-034-000 C-2, RB RB 21 2319-21 S 83 St 488-034-000 C-2, RB RB 24 2321 S 82 St 488-0327-000 C-2, RB RB 25 2318-20 S 82 St 488-0327-000 C-2, RB RB 26 2317 S 81 St 488-034-000 C-2, RB RB 27 2234 S 81 St 488-034-000 C-2, RB RB 28 236 S 81 St 488-034-000 C-2, RB RB 29 2237 S 80 St 477-0614-000 C-2, RB RB 30 2232 S 80 St 477-0636-000 C-2, RB RB 31 2240 S 80 St 477-0595-000 C-2, RB RB 32 2233 S 79 St 477-0556-000 C-2, RB RB 33 2240 S 78 St 477-0556-000 C-2, RB RB 34 2241 S 78 St 477-0556-000 C-2, RB RB 35 2236 S 76 St 477-0550-001 C-2, RB RB 36 2240 S 78 ST 477-0550-001 C-2, RB RB 37 7726 W Lincoln Ave 477-0550-000 C-2, RB RB 38 7718 W Lincoln Ave 477-0550-000 C-2, RB RB 39 2233-35 S 77 St 477-0550-000 C-2, RB RB 31 2240 S 78 St 477-0550-000 C-2, RB RB 31 2240 S 76 St 477-0550-000 C-2, RB RB 31 2255-57 S 76 St 477-0560-000 C-2, RB RB 34 2255-57 S 76 St	1	11601 W Lincoln Ave -	183 0000 003		PC
3	ı	2606-10 S 117 St	403-9999-002	NA-1, NA-3, NO	NO
4         2214 S 93 St         479-0802-000         C-2, RB         RB           5         2215 S 92 St         479-0796-000         C-2, RB         C-2           6         9121-27 W Lincoln Ave         487-0091-000         C-2, RB         C-2           7         9105 W Lincoln Ave         487-0011-000         C-2, RB         C-2           8         8733 W Lincoln Ave         487-0012-000         C-2, RB         C-2           9         8727 W Lincoln Ave         487-0013-000         C-2, RB         C-2           10         8723 W Lincoln Ave         487-0013-000         C-2, RB         C-2           11         8717 W Lincoln Ave         487-0014-000         C-2, RB         C-2           12         87** W Lincoln Ave         487-0023-003         C-2, RB         C-2           13         2319 S 86 St         487-0028-001         C-2, RB         RB           14         2317 S 85 St         487-0028-001         C-2, RB         RB           15         8516 W Lincoln Ave         478-0493-001         C-2, RB         RB           17         8416-18 W Lincoln Ave         478-0492-000         C-2, RB         RB           17         8416-18 W Lincoln Ave         478-0492-000		9333 W Lincoln Ave	486-0012-001	RA-3, RC	C-2
5         2215 S 92 St         479-0796-000         C-2, RB         RB           6         9121-27 W Lincoln Ave         487-0091-000         C-2, RB         C-2           7         9105 W Lincoln Ave         487-0010-000         C-2, RB         C-2           8         8733 W Lincoln Ave         487-0011-000         C-2, RB         C-2           9         8727 W Lincoln Ave         487-0013-000         C-2, RB         C-2           10         8723 W Lincoln Ave         487-0014-000         C-2, RB         C-2           11         8717 W Lincoln Ave         487-0014-000         C-2, RB         C-2           12         87** W Lincoln Ave         487-0023-003         C-2, RB         C-2           13         2319 S 86 St         487-0028-001         C-2, RB         RB           14         2317 S 85 St         487-0028-001         C-2, RB         RB           15         8516 W Lincoln Ave         478-0493-001         C-2, RB         RC           16         2316 S 85 St         487-0003-003         C-2, RB         RB           17         8416-18 W Lincoln Ave         478-0490-000         C-2, RB         C-2           18         22315 S 84 St         487-0001-000         C-2, RB	3	2213 S 93 St	479-0775-000	C-2, RB	RB
6 9121-27 W Lincoln Ave 487-0091-000 C-2, RB C-2 7 9105 W Lincoln Ave 487-0088-001 C-2, RB C-2 8 8733 W Lincoln Ave 487-0011-000 C-2, RB C-2 9 8727 W Lincoln Ave 487-0012-000 C-2, RB C-2 10 8723 W Lincoln Ave 487-0013-000 C-2, RB C-2 11 8717 W Lincoln Ave 487-0013-000 C-2, RB C-2 12 87** W Lincoln Ave 487-0017-001 C-2, RB C-2 13 2319 S 86 St 487-0023-003 C-2, RB RB 14 2317 S 85 St 487-0023-003 C-2, RB RB 15 8516 W Lincoln Ave 478-0493-001 C-2, RB RB 16 2316 S 85 St 487-003-003 C-2, RB RB 17 8416-18 W Lincoln Ave 478-0493-001 C-2, RB RB 17 8416-18 W Lincoln Ave 478-0490-000 C-2, RB RB 18 2237-39 S 84 St 478-0492-000 C-2, RB RB 20 2316 S 84 St 488-0373-001 C-2, RB RB 21 2319-21 S 83 St 488-0345-000 C-2, RB RB 22 2312 S 83 St 488-0345-000 C-2, RB RB 23 2322-24 S 83 St 488-0345-000 C-2, RB RB 24 2321 S 82 St 488-0344-001 C-2, RB RB 25 2318-20 S 82 St 488-0344-001 C-2, RB RB 26 2317 S 81 St 488-0241-000 C-2, RB RB 27 2234 S 81 St 488-0261-000 C-2, RB RB 28 2316 S 81 St 488-0261-000 C-2, RB RB 29 2237 S 80 St 477-0614-000 C-2, RB RB 29 2237 S 80 St 477-0636-000 C-2, RB RB 30 2323 S 80 St 477-0836-000 C-2, RB RB 31 2240 S 80 St 477-0836-000 C-2, RB RB 32 2233 S 79 St 477-0595-000 C-2, RB RB 33 2240 S 79 St 477-0595-000 C-2, RB RB 34 2241 S 78 St 477-0595-000 C-2, RB RB 35 2236 S 78 St 477-0595-000 C-2, RB RB 36 2240 S 79 St 477-0595-000 C-2, RB RB 37 7726 W Lincoln Ave 477-0554-000 C-2, RB RB 38 7718 W Lincoln Ave 477-0554-000 C-2, RB RB 39 2233 S S 77 St 477-0554-000 C-2, RB RB 40 2315 S 75 St 477-0540-000 C-2, RB RB 41 2232 S 77 St 477-0540-000 C-2, RB RB 42 2316 S 77 St 488-0025-000 C-2, RB RB 43 2255-57 S 76 St 477-0600-000 C-2, RB RB 44 2315 S 76 St 477-0600-000 C-2, RB RB 45 2256 S 76 St 477-0600-000 C-2, RB RB 46 2315 S 76 St 477-0600-000 C-2, RB RB 47 2236 S 77 St 477-0600-000 C-2, RB RB 48 2255-57 S 76 St 477-0600-000 C-2, RB RB 48 2255-57 S 76 St 477-0600-000 C-2, RB RB		2214 S 93 St	479-0802-000	C-2, RB	RB
7 9105 W Lincoln Ave 487-0088-001 C-2, RB C-2 8 8733 W Lincoln Ave 487-0011-000 C-2, RB C-2 9 8727 W Lincoln Ave 487-0013-000 C-2, RB C-2 10 8723 W Lincoln Ave 487-0013-000 C-2, RB C-2 11 8717 W Lincoln Ave 487-0013-000 C-2, RB C-2 12 87** W Lincoln Ave 487-0014-000 C-2, RB C-2 13 2319 S 86 St 487-0023-003 C-2, RB RB 14 2317 S 85 St 487-0028-001 C-2, RB RB 15 8516 W Lincoln Ave 478-0493-001 C-2, RB RB 16 2316 S 85 St 487-00208-001 C-2, RB RB 17 8416-18 W Lincoln Ave 478-0490-000 C-2, RB RB 18 2237-39 S 84 St 487-0004-001 C-2, RB RB 19 2315 S 84 St 487-0004-001 C-2, RB RB 20 2316 S 84 St 488-0373-001 C-2, RB RB 21 2319-21 S 83 St 488-0352-000 C-2, RB RB 22 2312 S 83 St 488-0352-000 C-2, RB RB 23 2322-24 S 83 St 488-0344-001 C-2, RB RB 24 2321 S 82 St 488-0344-001 C-2, RB RB 25 2318-20 S 82 St 488-0344-001 C-2, RB RB 26 2317 S 81 St 488-0344-001 C-2, RB RB 27 2234 S 81 St 488-0344-001 C-2, RB RB 28 23 2322-24 S 83 St 488-03404-001 C-2, RB RB 29 2312 S 82 St 488-0342-000 C-2, RB RB 20 2316 S 82 St 488-03404-001 C-2, RB RB 21 2319-21 S 83 St 488-0240-001 C-2, RB RB 22 2312 S 83 St 488-0344-001 C-2, RB RB 23 2322-24 S 83 St 488-0344-001 C-2, RB RB 24 2321 S 82 St 488-0344-001 C-2, RB RB 25 2318-20 S 82 St 488-0240-001 C-2, RB RB 26 2317 S 81 St 488-0240-001 C-2, RB RB 27 2234 S 81 St 488-0240-000 C-2, RB RB 28 2316 S 81 St 488-0240-000 C-2, RB RB 30 2323 S 80 St 477-0614-000 C-2, RB RB 31 2240 S 80 St 477-0595-000 C-2, RB RB 32 2233 S 80 St 477-0595-000 C-2, RB RB 33 2240 S 79 St 477-0595-000 C-2, RB RB 34 2241 S 78 St 477-0557-000 C-2, RB RB 35 2236 S 78 St 477-0557-000 C-2, RB RB 36 2240 S 78 ST 477-0556-000 C-2, RB RB 37 7726 W Lincoln Ave 477-0553-000 C-2, RB RB 38 7718 W Lincoln Ave 477-0550-000 C-2, RB RB 39 2233 S 80 St 477-0550-000 C-2, RB RB 40 2315 S 76 St 476-0660-000 C-2, RB RB 41 2232 S 77 St 488-0025-000 C-2, RB RB 42 2316 S 77 St 488-0025-000 C-2, RB RB 43 2255-57 S 76 St 476-0660-000 C-2, RB RB 44 2315 S 76 St 476-0660-000 C-2, RB RB	5	2215 S 92 St	479-0796-000	C-2, RB	RB
8 8733 W Lincoln Ave 487-0011-000 C-2, RB C-2 9 8727 W Lincoln Ave 487-0012-000 C-2, RB C-2 10 8723 W Lincoln Ave 487-0013-000 C-2, RB C-2 11 8717 W Lincoln Ave 487-0014-000 C-2, RB C-2 12 87** W Lincoln Ave 487-0014-001 C-2, RB C-2 13 2319 S 86 St 487-0028-003 C-2, RB RB 14 2317 S 85 St 487-0028-001 C-2, RB RB 15 8516 W Lincoln Ave 478-0493-001 C-2, RB RB 16 2316 S 85 St 487-0028-001 C-2, RB RB 17 8416-18 W Lincoln Ave 478-0493-001 C-2, RB RB 18 2237-39 S 84 St 487-0003-003 C-2, RB RB 19 2315 S 84 St 487-0004-000 C-2, RB C-2 19 2315 S 84 St 488-0492-000 C-2, RB RB 20 2316 S 84 St 488-0345-000 C-2, RB RB 21 2319-21 S 83 St 488-0345-000 C-2, RB RB 22 2312 S 83 St 488-0344-001 C-2, RB RB 23 2322-24 S 83 St 488-0344-001 C-2, RB RB 24 2321 S 82 St 488-0342-000 C-2, RB RB 25 2318-20 S 82 St 488-0342-000 C-2, RB RB 26 2317 S 81 St 488-0261-000 C-2, RB RB 27 2234 S 81 St 488-0261-000 C-2, RB RB 28 23 18 S 81 St 488-0261-000 C-2, RB RB 29 2237 S 80 St 477-0614-000 C-2, RB RB 30 2323 S 80 St 477-0614-000 C-2, RB RB 31 2240 S 80 St 477-0614-000 C-2, RB RB 32 2233 S 80 St 477-0614-000 C-2, RB RB 33 2220 S 82 St 488-0261-000 C-2, RB RB 34 2240 S 79 St 477-0595-000 C-2, RB RB 35 2233 S 79 St 477-0595-000 C-2, RB RB 36 2240 S 78 ST 477-0576-000 C-2, RB RB 37 7726 W Lincoln Ave 477-0556-000 C-2, RB RB 38 7718 W Lincoln Ave 477-0556-000 C-2, RB RB 39 2233-3 S 87 St 477-0556-000 C-2, RB RB 40 2317 S 77 St 488-0025-000 C-2, RB RB 41 2232 S 77 St 477-0550-000 C-2, RB RB 42 2231 S 77 St 488-0025-000 C-2, RB RB 43 2255-57 S 76 St 477-0550-000 C-2, RB RB 44 2315 S 76 St 477-0550-000 C-2, RB RB 45 2256 S 76 St 477-0560-000 C-2, RB RB 46 2255-57 S 76 St 477-0550-000 C-2, RB RB 47 2236 S 77 St 477-0550-000 C-2, RB RB 48 2255-57 S 76 St 477-0560-000 C-2, RB RB 48 2255-57 S 76 St 477-0560-000 C-2, RB RB 48 2255-57 S 76 St 477-0560-000 C-2, RB RB 49 2255-57 S 76 St 477-0560-000 C-2, RB RB 40 2316 S 77 St 488-0025-000 C-2, RB RB 41 2232 S 77 St 477-0560-000 C-2, RB RB 42 2316 S 77 St 488-0025-000 C-2, RB RB 43 2255-57 S 76 St 477-0560-000	6	9121-27 W Lincoln Ave	487-0091-000	C-2, RB	C-2
9 8727 W Lincoln Ave 487-0012-000 C-2, RB C-2 10 8723 W Lincoln Ave 487-0013-000 C-2, RB C-2 11 8717 W Lincoln Ave 487-0014-000 C-2, RB C-2 12 87** W Lincoln Ave 487-0017-001 C-2, RB C-2 13 2319 S 86 St 487-0023-003 C-2, RB RB 14 2317 S 85 St 487-0023-001 C-2, RB RB 15 8516 W Lincoln Ave 478-0493-001 C-2, RB RB 16 2316 S 85 St 487-0003-003 C-2, RB RB 17 8416-18 W Lincoln Ave 478-0493-001 C-2, RB RB 17 8416-18 W Lincoln Ave 478-0490-000 C-2, RB RB 19 2315 S 84 St 487-0004-001 C-2, RB RB 20 2316 S 84 St 488-0373-001 C-2, RB RB 21 2319-21 S 83 St 488-0352-000 C-2, RB RB 22 2312 S 83 St 488-0352-000 C-2, RB RB 23 2322-24 S 83 St 488-0352-000 C-2, RB RB 24 2321 S 82 St 488-0352-000 C-2, RB RB 25 2318-20 S 82 St 488-0327-000 C-2, RB RB 26 2317 S 81 St 488-0327-000 C-2, RB RB 27 2234 S 81 St 488-0327-000 C-2, RB RB 28 2318-20 S 82 St 488-0242-001 C-2, RB RB 29 2237 S 80 St 488-0242-001 C-2, RB RB 20 2316 S 81 St 488-0242-001 C-2, RB RB 21 2319-21 S 83 St 488-0242-001 C-2, RB RB 22 2312 S 83 St 488-0242-001 C-2, RB RB 23 2322-34 S 81 St 488-0240-000 C-2, RB RB 24 2321 S 81 St 488-0240-000 C-2, RB RB 25 2318-20 S 82 St 488-0240-000 C-2, RB RB 26 2317 S 81 St 488-0261-000 C-2, RB RB 27 2234 S 81 St 488-0261-000 C-2, RB RB 28 2316 S 81 St 488-0261-000 C-2, RB RB 29 2237 S 80 St 477-0610-000 C-2, RB RB 30 2323 S 80 St 477-0610-000 C-2, RB RB 31 2240 S 80 St 477-0690-000 C-2, RB RB 32 2223 S 79 St 477-0690-000 C-2, RB RB 33 2240 S 79 St 477-0590-000 C-2, RB RB 34 2241 S 78 St 477-0590-000 C-2, RB RB 35 2236 S 78 St 477-0590-000 C-2, RB RB 36 2240 S 79 St 477-0590-000 C-2, RB RB 37 7726 W Lincoln Ave 477-0550-000 C-2, RB RB 39 2233-S5 S 77 St 477-0550-000 C-2, RB RB 40 2315 S 76 St 478-0600-000 C-2, RB RB 41 2232 S 77 St 477-0560-000 C-2, RB RB 42 2316 S 77 St 477-0560-000 C-2, RB RB 43 2255-57 S 76 St 477-0600-000 C-2, RB RB 44 2315 S 76 St 478-0600-000 C-2, RB RB 44 2315 S 76 St 478-0600-000 C-2, RB RB 45 2256 S 76 St 476-0600-000 C-2, RB RB	7	9105 W Lincoln Ave	487-0088-001	C-2, RB	C-2
10 8723 W Lincoln Ave 487-0013-000 C-2, RB C-2 11 8717 W Lincoln Ave 487-0014-000 C-2, RB C-2 12 87** W Lincoln Ave 487-0017-001 C-2, RB C-2 13 2319 S 86 St 487-0023-003 C-2, RB RB 14 2317 S 85 St 487-0028-001 C-2, RB RB 15 8516 W Lincoln Ave 478-0493-001 C-2, RB RB 16 2316 S 85 St 487-003-003 C-2, RB RB 17 8416-18 W Lincoln Ave 478-0493-001 C-2, RB RB 17 8416-18 W Lincoln Ave 478-0493-000 C-2, RB C-2 18 2237-39 S 84 St 487-0004-000 C-2, RB RB 20 2316 S 84 St 487-0004-001 C-2, RB RB 21 2319-21 S 83 St 488-0352-000 C-2, RB RB 22 2312 S 83 St 488-0352-000 C-2, RB RB 23 2322-24 S 83 St 488-0345-000 C-2, RB RB 24 2321 S 82 St 488-0345-000 C-2, RB RB 25 2318-20 S 82 St 488-0345-000 C-2, RB RB 26 2317 S 81 St 488-0345-000 C-2, RB RB 27 2234 S 81 St 488-034001 C-2, RB RB 28 2316 S 81 St 488-0242-001 C-2, RB RB 29 2237 S 80 St 488-0242-001 C-2, RB RB 20 2316 S 84 St 488-0345-000 C-2, RB RB 21 2339-21 S 83 St 488-0345-000 C-2, RB RB 22 2318-20 S 82 St 488-0242-001 C-2, RB RB 23 2322-24 S 83 St 488-0242-001 C-2, RB RB 24 2321 S 81 St 488-0240-000 C-2, RB RB 25 2318-20 S 82 St 488-0240-000 C-2, RB RB 26 2317 S 81 St 488-0240-000 C-2, RB RB 27 2234 S 81 St 477-0614-000 C-2, RB RB 28 2316 S 81 St 477-0614-000 C-2, RB RB 30 2323 S 80 St 477-0610-000 C-2, RB RB 31 2240 S 80 St 477-0610-000 C-2, RB RB 32 2233 S 79 St 477-0610-000 C-2, RB RB 33 2240 S 79 St 477-06595-000 C-2, RB RB 34 2241 S 78 St 477-0595-000 C-2, RB RB 35 2236 S 78 St 477-0595-000 C-2, RB RB 36 2240 S 79 St 477-0595-000 C-2, RB RB 37 7726 W Lincoln Ave 477-0556-000 C-2, RB RB 38 7718 W Lincoln Ave 477-0556-000 C-2, RB RB 39 2233-35 S 77 St 477-0556-000 C-2, RB RB 40 2317 S 77 St 488-0046-000 C-2, RB RB 41 2232 S 77 St 477-0550-000 C-2, RB RB 42 2316 S 77 St 477-0550-000 C-2, RB RB 43 2255-57 S 76 St 477-06000 C-2, RB RB 44 2315 S 76 St 476-0660-000 C-2, RB RB 44 2315 S 76 St 476-0660-000 C-2, RB RB 44 2315 S 76 St 476-0660-000 C-2, RB RB	8	8733 W Lincoln Ave	487-0011-000	C-2, RB	C-2
11         8717 W Lincoln Ave         487-0014-000         C-2, RB         C-2           12         87** W Lincoln Ave         487-0017-001         C-2, RB         C-2           13         2319 S 86 St         487-0023-003         C-2, RB         RB           14         2317 S 85 St         487-0028-001         C-2, RB         RB           15         8516 W Lincoln Ave         478-0493-001         C-2, RB         RC           16         2316 S 85 St         487-0003-003         C-2, RB         RB           17         8416-18 W Lincoln Ave         478-0492-000         C-2, RB         C-2           18         2237-39 S 84 St         478-0492-000         C-2, RB         C-2           19         2315 S 84 St         487-0004-001         C-2, RB         RB           20         2316 S 84 St         488-0373-001         C-2, RB         RB           21         2319-21 S 83 St         488-0352-000         C-2, RB         RB           22         2312 S 83 St         488-0345-000         C-2, RB         RB           23         2322-24 S 83 St         488-0327-000         C-2, RB         RB           24         2321 S 82 St         488-0241-001         C-2, RB         RB <td>9</td> <td>8727 W Lincoln Ave</td> <td>487-0012-000</td> <td>C-2, RB</td> <td>C-2</td>	9	8727 W Lincoln Ave	487-0012-000	C-2, RB	C-2
12 87** W Lincoln Ave 487-0017-001 C-2, RB RB RB   13 2319 S 86 St 487-0023-003 C-2, RB RB   14 2317 S 85 St 487-0028-001 C-2, RB RB   15 8516 W Lincoln Ave 478-0493-001 C-2, RB RB   16 2316 S 85 St 487-0003-003 C-2, RB RB   17 8416-18 W Lincoln Ave 478-0490-000 C-2, RB C-2   18 2237-39 S 84 St 478-0492-000 C-2, RB C-2   19 2315 S 84 St 487-0004-001 C-2, RB RB   20 2316 S 84 St 487-0004-001 C-2, RB RB   20 2316 S 84 St 488-0373-001 C-2, RB RB   21 2319-21 S 83 St 488-0352-000 C-2, RB RB   22 2312 S 83 St 488-0345-000 C-2, RB RB   23 2322-24 S 83 St 488-0344-001 C-2, RB RB   24 2321 S 82 St 488-0344-001 C-2, RB RB   25 2318-20 S 82 St 488-0242-001 C-2, RB RB   26 2317 S 81 St 488-0242-001 C-2, RB RB   27 2234 S 81 St 488-0261-000 C-2, RB RB   28 2316 S 81 St 488-0261-000 C-2, RB RB   29 2237 S 80 St 477-0614-000 C-2, RB RB   29 2237 S 80 St 477-0614-000 C-2, RB RB   30 2323 S 80 St 477-0595-000 C-2, RB RB   31 2240 S 80 St 477-0595-000 C-2, RB RB   32 2233 S 79 St 477-0596-000 C-2, RB RB   33 2240 S 79 St 477-0576-000 C-2, RB RB   34 2241 S 78 St 477-0576-000 C-2, RB RB   35 2236 S 78 St 477-0579-001 C-2, RB RB   36 2240 S 78 ST 477-0576-000 C-2, RB RB   37 7726 W Lincoln Ave 477-0554-000 C-2, RB RB   38 7718 W Lincoln Ave 477-0553-000 C-2, RB RB   39 2233-35 S 77 St 477-0550-001 C-2, RB RB   40 22315 S 77 St 488-0025-000 C-2, RB RB   41 2232 S 77 St 488-0025-000 C-2, RB RB   42 2316 S 78 St 477-0550-001 C-2, RB RB   43 2255-57 S 76 St 477-0550-000 C-2, RB RB   44 2316 S 77 St 488-0025-000 C-2, RB RB   45 2256 S 76 St 476-0660-000 C-2, RB RB   46 2256 S 76 St 476-0660-000 C-2, RB RB   47 2256 S 76 St 476-0660-000 C-2, RB RB   48 2256 S 76 St 476-0660-000 C-2, RB RB   48 2256 S 76 St 476-0660-000 C-2, RB RB   48 2255-57 S 76 St 477-05000 C-2, RB RB   48 2255-57 S 76 St 477-05000 C-2, RB RB   48 2255-57 S 76 St 477-0560-000 C-2, RB RB   48 2255-57 S 76 St 477-0560-000 C-2, RB RB   48 2255-57 S 76 St 477-0560-000 C-2, RB RB   49 2255-57 S 76 St 477-0500-000 C-2, RB RB   40 2256 S 76 St 476-0660-000 C-2, RB RB   41	10	8723 W Lincoln Ave	487-0013-000	C-2, RB	C-2
13	11	8717 W Lincoln Ave	487-0014-000	C-2, RB	C-2
14       2317 S 85 St       487-0028-001       C-2, RB       RB         15       8516 W Lincoln Ave       478-0493-001       C-2, RB       RC         16       2316 S 85 St       487-0003-003       C-2, RB       RB         17       8416-18 W Lincoln Ave       478-0490-000       C-2, RB       C-2         18       2237-39 S 84 St       478-0492-000       C-2, RB       C-2         19       2315 S 84 St       487-0004-001       C-2, RB       RB         20       2316 S 84 St       488-0352-000       C-2, RB       RB         21       2319-21 S 83 St       488-0345-000       C-2, RB       RB         22       2312 S 83 St       488-0345-000       C-2, RB       RB         23       2322-24 S 83 St       488-0344-001       C-2, RB       RB         24       2321 S 82 St       488-0327-000       C-2, RB       RB         25       2318-20 S 82 St       488-0261-000       C-2, RB       RB         26       2317 S 81 St       488-0218-000       C-2, RB       RB         27       2234 S 81 St       477-0614-000       C-2, RB       RB         28       2316 S 81 St       488-0218-000       C-2, RB       RB     <	12	87** W Lincoln Ave	487-0017-001	C-2, RB	C-2
15         8516 W Lincoln Ave         478-0493-001         C-2, RB         RB           16         2316 S 85 St         487-0003-003         C-2, RB         RB           17         8416-18 W Lincoln Ave         478-0490-000         C-2, RB         C-2           18         2237-39 S 84 St         478-0492-000         C-2, RB         C-2           19         2315 S 84 St         487-0004-001         C-2, RB         RB           20         2316 S 84 St         488-0373-001         C-2, RB         RB           21         2319-21 S 83 St         488-0352-000         C-2, RB         RB           21         2319-21 S 83 St         488-0345-000         C-2, RB         RB           23         2322-24 S 83 St         488-0344-001         C-2, RB         RB           23         2322-24 S 83 St         488-0344-001         C-2, RB         RB           24         2321 S 82 St         488-0341-000         C-2, RB         RB           25         2318-20 S 82 St         488-0241-000         C-2, RB         RB           26         2317 S 81 St         477-0614-000         C-2, RB         RB           27         2234 S 80 St         477-05900         C-2, RB         RB </td <td>13</td> <td>2319 S 86 St</td> <td>487-0023-003</td> <td>C-2, RB</td> <td>RB</td>	13	2319 S 86 St	487-0023-003	C-2, RB	RB
16       2316 S 85 St       487-0003-003       C-2, RB       RB         17       8416-18 W Lincoln Ave       478-0490-000       C-2, RB       C-2         18       2237-39 S 84 St       478-0492-000       C-2, RB       C-2         19       2315 S 84 St       487-0004-001       C-2, RB       RB         20       2316 S 84 St       488-0373-001       C-2, RB       RB         21       2319-21 S 83 St       488-0352-000       C-2, RB       RB         22       2312 S 83 St       488-0345-000       C-2, RB       RB         23       2322-24 S 83 St       488-0344-001       C-2, RB       RB         24       2321 S 82 St       488-0344-001       C-2, RB       RB         25       2318-20 S 82 St       488-0242-001       C-2, RB       RB         26       2317 S 81 St       488-0218-000       C-2, RB       RB         27       2234 S 81 St       488-0218-000       C-2, RB       RB         28       2316 S 81 St       477-0614-000       C-2, RB       RB         30       2323 S 80 St       477-0595-000       C-2, RB       RB         31       2240 S 79 St       477-0599-001       C-2, RB       RB	14	2317 S 85 St	487-0028-001	C-2, RB	RB
17       8416-18 W Lincoln Ave       478-0490-000       C-2, RB       C-2         18       2237-39 S 84 St       478-0492-000       C-2, RB       C-2         19       2315 S 84 St       487-0004-001       C-2, RB       RB         20       2316 S 84 St       488-0373-001       C-2, RB       RB         21       2319-21 S 83 St       488-0352-000       C-2, RB       RB         22       2312 S 83 St       488-0345-000       C-2, RB       RB         23       2322-24 S 83 St       488-0345-000       C-2, RB       RB         24       2321 S 82 St       488-0327-000       C-2, RB       RB         25       2318-20 S 82 St       488-0221-000       C-2, RB       RB         26       2317 S 81 St       488-0221-000       C-2, RB       RB         27       2234 S 81 St       477-0614-000       C-2, RB       RB         28       2316 S 81 St       477-0510-000       C-2, RB       RB         30       2323 S 80 St       477-0595-000       C-2, RB       RB         31       2240 S 80 St       477-0595-000       C-2, RB       RB         32       2233 S 79 St       477-0570-000       C-2, RB       RB	15	8516 W Lincoln Ave	478-0493-001	C-2, RB	RC
18       2237-39 S 84 St       478-0492-000       C-2, RB       C-2         19       2315 S 84 St       487-0004-001       C-2, RB       RB         20       2316 S 84 St       488-0373-001       C-2, RB       RB         21       2319-21 S 83 St       488-0352-000       C-2, RB       RB         22       2312 S 83 St       488-0345-000       C-2, RB       RB         23       2322-24 S 83 St       488-0344-001       C-2, RB       RB         24       2321 S 82 St       488-0327-000       C-2, RB       RB         25       2318-20 S 82 St       488-0242-001       C-2, RB       RB         26       2317 S 81 St       488-0261-000       C-2, RB       RB         27       2234 S 81 St       488-0218-000       C-2, RB       RB         28       2316 S 81 St       488-0218-000       C-2, RB       RB         29       2237 S 80 St       477-0614-000       C-2, RB       RB         30       2323 S 80 St       477-0595-000       C-2, RB       RB         31       2240 S 80 St       477-0595-000       C-2, RB       RB         32       2233 S 79 St       477-0579-001       C-2, RB       RB	16	2316 S 85 St	487-0003-003	C-2, RB	RB
18       2237-39 S 84 St       478-0492-000       C-2, RB       C-2         19       2315 S 84 St       487-0004-001       C-2, RB       RB         20       2316 S 84 St       488-0373-001       C-2, RB       RB         21       2319-21 S 83 St       488-0352-000       C-2, RB       RB         22       2312 S 83 St       488-0345-000       C-2, RB       RB         23       2322-24 S 83 St       488-0347-000       C-2, RB       RB         24       2321 S 82 St       488-0327-000       C-2, RB       RB         25       2318-20 S 82 St       488-0242-001       C-2, RB       RB         26       2317 S 81 St       488-0261-000       C-2, RB       RB         27       2234 S 81 St       488-0218-000       C-2, RB       RB         28       2316 S 81 St       488-0218-000       C-2, RB       RB         29       2237 S 80 St       477-0610-000       C-2, RB       RB         30       2323 S 80 St       477-0595-000       C-2, RB       RB         31       2240 S 80 St       477-0595-000       C-2, RB       RB         32       2233 S 79 St       477-0576-000       C-2, RB       RB	17	8416-18 W Lincoln Ave	478-0490-000	C-2, RB	C-2
20	18	2237-39 S 84 St	478-0492-000		C-2
21	19	2315 S 84 St	487-0004-001	C-2, RB	RB
22       2312 S 83 St       488-0345-000       C-2, RB       RB         23       2322-24 S 83 St       488-0344-001       C-2, RB       RB         24       2321 S 82 St       488-0327-000       C-2, RB       RB         25       2318-20 S 82 St       488-0242-001       C-2, RB       RB         26       2317 S 81 St       488-0242-000       C-2, RB       RB         27       2234 S 81 St       477-0614-000       C-2, RB       RB         28       2316 S 81 St       488-0218-000       C-2, RB       RB         29       2237 S 80 St       477-0610-000       C-2, RB       RB         30       2323 S 80 St       477-0836-000       C-2, RB       RB         31       2240 S 80 St       477-0595-000       C-2, RB       RB         32       2233 S 79 St       477-0591-000       C-2, RB       RB         33       2240 S 79 St       477-0579-001       C-2, RB       RB         34       2241 S 78 St       477-0557-000       C-2, RB       RB         35       2236 S 78 St       477-0556-000       C-2, RB       RB         36       2240 S 78 ST       477-0550-001       C-2, RB       RB <td< td=""><td>20</td><td>2316 S 84 St</td><td>488-0373-001</td><td>C-2, RB</td><td>RB</td></td<>	20	2316 S 84 St	488-0373-001	C-2, RB	RB
23       2322-24 S 83 St       488-0344-001       C-2, RB       RB         24       2321 S 82 St       488-0327-000       C-2, RB       RB         25       2318-20 S 82 St       488-0242-001       C-2, RB       RB         26       2317 S 81 St       488-0261-000       C-2, RB       RB         27       2234 S 81 St       477-0614-000       C-2, RB       RB         28       2316 S 81 St       488-0218-000       C-2, RB       RB         29       2237 S 80 St       477-0610-000       C-2, RB       RB         30       2323 S 80 St       477-0595-000       C-2, RB       RB         31       2240 S 80 St       477-0595-000       C-2, RB       RB         32       2233 S 79 St       477-0591-000       C-2, RB       RB         33       2240 S 79 St       477-0579-001       C-2, RB       RB         34       2241 S 78 St       477-0576-000       C-2, RB       RB         35       2236 S 78 St       477-0556-000       C-2, RB       RB         36       2240 S 77 St       477-0550-001       C-2, RB       RB         37       7726 W Lincoln Ave       477-0550-001       C-2, RB       RB	21	2319-21 S 83 St	488-0352-000	C-2, RB	RB
24       2321 S 82 St       488-0327-000       C-2, RB       RB         25       2318-20 S 82 St       488-0242-001       C-2, RB       RB         26       2317 S 81 St       488-0261-000       C-2, RB       RB         27       2234 S 81 St       477-0614-000       C-2, RB       RB         28       2316 S 81 St       488-0218-000       C-2, RB       RB         29       2237 S 80 St       477-0610-000       C-2, RB       RB         30       2323 S 80 St       477-0595-000       C-2, RB       RB         31       2240 S 80 St       477-0595-000       C-2, RB       RB         32       2233 S 79 St       477-0591-000       C-2, RB       RB         33       2240 S 79 St       477-0576-000       C-2, RB       RB         34       2241 S 78 St       477-0576-000       C-2, RB       RB         35       2236 S 78 St       477-0556-000       C-2, RB       RB         36       2240 S 78 ST       477-0554-000       C-2, RB       RB         37       7726 W Lincoln Ave       477-0550-001       C-2, RB       RB         39       2233-35 S 77 St       477-0550-001       C-2, RB       RB	22	2312 S 83 St	488-0345-000	C-2, RB	RB
25       2318-20 S 82 St       488-0242-001       C-2, RB       RB         26       2317 S 81 St       488-0261-000       C-2, RB       RB         27       2234 S 81 St       477-0614-000       C-2, RB       RB         28       2316 S 81 St       488-0218-000       C-2, RB       RB         29       2237 S 80 St       477-0610-000       C-2, RB       RB         30       2323 S 80 St       477-0836-000       C-2, RB       RB         31       2240 S 80 St       477-0595-000       C-2, RB       RB         32       2233 S 79 St       477-0591-000       C-2, RB       RB         33       2240 S 79 St       477-0579-001       C-2, RB       RB         34       2241 S 78 St       477-0576-000       C-2, RB       RB         35       2236 S 78 St       477-0557-000       C-2, RB       RB         36       2240 S 78 ST       477-0554-000       C-2, RB       RB         37       7726 W Lincoln Ave       477-0553-000       C-2, RB       RB         39       2233-35 S 77 St       477-0550-001       C-2, RB       RB         40       2317 S 77 St       488-0046-000       C-2, RB       RB	23	2322-24 S 83 St	488-0344-001	C-2, RB	RB
26       2317 S 81 St       488-0261-000       C-2, RB       RB         27       2234 S 81 St       477-0614-000       C-2, RB       RB         28       2316 S 81 St       488-0218-000       C-2, RB       RB         29       2237 S 80 St       477-0610-000       C-2, RB       RB         30       2323 S 80 St       477-0836-000       C-2, RB       RB         31       2240 S 80 St       477-0595-000       C-2, RB       RB         32       2233 S 79 St       477-0591-000       C-2, RB       RB         33       2240 S 79 St       477-0579-001       C-2, RB       RB         34       2241 S 78 St       477-0576-000       C-2, RB       RB         35       2236 S 78 St       477-0557-000       C-2, RB       RB         36       2240 S 78 ST       477-0556-000       C-2, RB       RB         37       7726 W Lincoln Ave       477-0554-000       C-2, RB       RB         38       7718 W Lincoln Ave       477-0550-001       C-2, RB       RB         40       2317 S 77 St       488-0046-000       C-2, RB       RB         41       2232 S 77 St       477-0540-000       C-2, RB       RB	24	2321 S 82 St	488-0327-000	C-2, RB	RB
27       2234 S 81 St       477-0614-000       C-2, RB       RB         28       2316 S 81 St       488-0218-000       C-2, RB       RB         29       2237 S 80 St       477-0610-000       C-2, RB       RB         30       2323 S 80 St       477-0836-000       C-2, RB       RB         31       2240 S 80 St       477-0595-000       C-2, RB       RB         32       2233 S 79 St       477-0591-000       C-2, RB       RB         33       2240 S 79 St       477-0579-001       C-2, RB       RB         34       2241 S 78 St       477-0576-000       C-2, RB       RB         35       2236 S 78 St       477-0557-000       C-2, RB       RB         36       2240 S 78 ST       477-0556-000       C-2, RB       RB         37       7726 W Lincoln Ave       477-0554-000       C-2, RB       RB         38       7718 W Lincoln Ave       477-0550-001       C-2, RB       RB         40       2317 S 77 St       488-0046-000       C-2, RB       RB         41       2232 S 77 St       477-0540-000       C-2, RB       RB         42       2316 S 77 St       488-0025-000       C-2, RB       RB	25	2318-20 S 82 St	488-0242-001	C-2, RB	RB
28       2316 S 81 St       488-0218-000       C-2, RB       RB         29       2237 S 80 St       477-0610-000       C-2, RB       RB         30       2323 S 80 St       477-0836-000       C-2, RB       RB         31       2240 S 80 St       477-0595-000       C-2, RB       RB         32       2233 S 79 St       477-0591-000       C-2, RB       RB         33       2240 S 79 St       477-0579-001       C-2, RB       RB         34       2241 S 78 St       477-0576-000       C-2, RB       RB         35       2236 S 78 St       477-0557-000       C-2, RB       RB         36       2240 S 78 ST       477-0556-000       C-2, RB       RB         37       7726 W Lincoln Ave       477-0554-000       C-2, RB       RB         38       7718 W Lincoln Ave       477-0553-000       C-2, RB       RB         39       2233-35 S 77 St       477-0550-001       C-2, RB       RB         40       2317 S 77 St       488-0046-000       C-2, RB       RB         41       2232 S 77 St       477-0540-000       C-2, RB       RB         42       2316 S 77 St       488-0025-000       C-2, RB       RB	26	2317 S 81 St	488-0261-000	C-2, RB	RB
29       2237 S 80 St       477-0610-000       C-2, RB       RB         30       2323 S 80 St       477-0836-000       C-2, RB       RB         31       2240 S 80 St       477-0595-000       C-2, RB       RB         32       2233 S 79 St       477-0591-000       C-2, RB       RB         33       2240 S 79 St       477-0579-001       C-2, RB       RB         34       2241 S 78 St       477-0576-000       C-2, RB       RB         35       2236 S 78 St       477-0557-000       C-2, RB       RB         36       2240 S 78 ST       477-0556-000       C-2, RB       RB         37       7726 W Lincoln Ave       477-0554-000       C-2, RB       RB         38       7718 W Lincoln Ave       477-0550-001       C-2, RB       RB         40       2317 S 77 St       488-0046-000       C-2, RB       RB         41       2232 S 77 St       477-0540-000       C-2, RB       RB         42       2316 S 77 St       488-0025-000       C-2, RB       RB         43       2255-57 S 76 St       477-0820-000       C-2, RB       RB         44       2315 S 76 St       476-0660-000       C-2, RB       RB <td>27</td> <td>2234 S 81 St</td> <td>477-0614-000</td> <td>C-2, RB</td> <td>RB</td>	27	2234 S 81 St	477-0614-000	C-2, RB	RB
30	28	2316 S 81 St	488-0218-000	C-2, RB	RB
31       2240 S 80 St       477-0595-000       C-2, RB       RB         32       2233 S 79 St       477-0591-000       C-2, RB       RB         33       2240 S 79 St       477-0579-001       C-2, RB       RB         34       2241 S 78 St       477-0576-000       C-2, RB       RB         35       2236 S 78 St       477-0557-000       C-2, RB       RB         36       2240 S 78 ST       477-0556-000       C-2, RB       RB         37       7726 W Lincoln Ave       477-0554-000       C-2, RB       RB         38       7718 W Lincoln Ave       477-0553-000       C-2, RB       RB         39       2233-35 S 77 St       477-0550-001       C-2, RB       RB         40       2317 S 77 St       488-0046-000       C-2, RB       RB         41       2232 S 77 St       477-0540-000       C-2, RB       RB         42       2316 S 77 St       488-0025-000       C-2, RB       RB         43       2255-57 S 76 St       477-0820-000       C-2, RB       RB         44       2315 S 76 St       488-0002-003       C-2, RB       RB         45       2256 S 76 St       476-0660-000       C-2, RB       RB <td>29</td> <td>2237 S 80 St</td> <td>477-0610-000</td> <td>C-2, RB</td> <td>RB</td>	29	2237 S 80 St	477-0610-000	C-2, RB	RB
32       2233 S 79 St       477-0591-000       C-2, RB       RB         33       2240 S 79 St       477-0579-001       C-2, RB       RB         34       2241 S 78 St       477-0576-000       C-2, RB       RB         35       2236 S 78 St       477-0557-000       C-2, RB       RB         36       2240 S 78 ST       477-0556-000       C-2, RB       RB         37       7726 W Lincoln Ave       477-0554-000       C-2, RB       RB         38       7718 W Lincoln Ave       477-0553-000       C-2, RB       RB         39       2233-35 S 77 St       477-0550-001       C-2, RB       RB         40       2317 S 77 St       488-0046-000       C-2, RB       RB         41       2232 S 77 St       477-0540-000       C-2, RB       RB         42       2316 S 77 St       488-0025-000       C-2, RB       RB         43       2255-57 S 76 St       477-0820-000       C-2, RB       RB         44       2315 S 76 St       488-0002-003       C-2, RB       RB         45       2256 S 76 St       476-0660-000       C-2, RB       RB	30	2323 S 80 St	477-0836-000	C-2, RB	RB
33	31	2240 S 80 St	477-0595-000	C-2, RB	RB
34       2241 S 78 St       477-0576-000       C-2, RB       RB         35       2236 S 78 St       477-0557-000       C-2, RB       RB         36       2240 S 78 ST       477-0556-000       C-2, RB       RB         37       7726 W Lincoln Ave       477-0554-000       C-2, RB       RB         38       7718 W Lincoln Ave       477-0553-000       C-2, RB       RB         39       2233-35 S 77 St       477-0550-001       C-2, RB       RB         40       2317 S 77 St       488-0046-000       C-2, RB       RB         41       2232 S 77 St       477-0540-000       C-2, RB       RB         42       2316 S 77 St       488-0025-000       C-2, RB       RB         43       2255-57 S 76 St       477-0820-000       C-2, RB       RB         44       2315 S 76 St       488-0002-003       C-2, RB       RB         44       2315 S 76 St       476-0660-000       C-2, RB       RB	32	2233 S 79 St	477-0591-000	C-2, RB	RB
35       2236 S 78 St       477-0557-000       C-2, RB       RB         36       2240 S 78 ST       477-0556-000       C-2, RB       RB         37       7726 W Lincoln Ave       477-0554-000       C-2, RB       RB         38       7718 W Lincoln Ave       477-0553-000       C-2, RB       RB         39       2233-35 S 77 St       477-0550-001       C-2, RB       RB         40       2317 S 77 St       488-0046-000       C-2, RB       RB         41       2232 S 77 St       477-0540-000       C-2, RB       RB         42       2316 S 77 St       488-0025-000       C-2, RB       RB         43       2255-57 S 76 St       477-0820-000       C-2, RB       RB         44       2315 S 76 St       488-0002-003       C-2, RB       C-2         45       2256 S 76 St       476-0660-000       C-2, RB       RB	33	2240 S 79 St	477-0579-001	C-2, RB	RB
36       2240 S 78 ST       477-0556-000       C-2, RB       RB         37       7726 W Lincoln Ave       477-0554-000       C-2, RB       RB         38       7718 W Lincoln Ave       477-0553-000       C-2, RB       RB         39       2233-35 S 77 St       477-0550-001       C-2, RB       RB         40       2317 S 77 St       488-0046-000       C-2, RB       RB         41       2232 S 77 St       477-0540-000       C-2, RB       RB         42       2316 S 77 St       488-0025-000       C-2, RB       RB         43       2255-57 S 76 St       477-0820-000       C-2, RB       RB         44       2315 S 76 St       488-0002-003       C-2, RB       C-2         45       2256 S 76 St       476-0660-000       C-2, RB       RB	34	2241 S 78 St	477-0576-000	C-2, RB	RB
37       7726 W Lincoln Ave       477-0554-000       C-2, RB       RB         38       7718 W Lincoln Ave       477-0553-000       C-2, RB       RB         39       2233-35 S 77 St       477-0550-001       C-2, RB       RB         40       2317 S 77 St       488-0046-000       C-2, RB       RB         41       2232 S 77 St       477-0540-000       C-2, RB       RB         42       2316 S 77 St       488-0025-000       C-2, RB       RB         43       2255-57 S 76 St       477-0820-000       C-2, RB       RB         44       2315 S 76 St       488-0002-003       C-2, RB       C-2         45       2256 S 76 St       476-0660-000       C-2, RB       RB	35	2236 S 78 St	477-0557-000	C-2, RB	RB
38       7718 W Lincoln Ave       477-0553-000       C-2, RB       RB         39       2233-35 S 77 St       477-0550-001       C-2, RB       RB         40       2317 S 77 St       488-0046-000       C-2, RB       RB         41       2232 S 77 St       477-0540-000       C-2, RB       RB         42       2316 S 77 St       488-0025-000       C-2, RB       RB         43       2255-57 S 76 St       477-0820-000       C-2, RB       RB         44       2315 S 76 St       488-0002-003       C-2, RB       C-2         45       2256 S 76 St       476-0660-000       C-2, RB       RB	36	2240 S 78 ST	477-0556-000	C-2, RB	RB
39	37	7726 W Lincoln Ave	477-0554-000	C-2, RB	RB
40       2317 S 77 St       488-0046-000       C-2, RB       RB         41       2232 S 77 St       477-0540-000       C-2, RB       RB         42       2316 S 77 St       488-0025-000       C-2, RB       RB         43       2255-57 S 76 St       477-0820-000       C-2, RB       RB         44       2315 S 76 St       488-0002-003       C-2, RB       C-2         45       2256 S 76 St       476-0660-000       C-2, RB       RB	38	7718 W Lincoln Ave	477-0553-000	C-2, RB	RB
41       2232 S 77 St       477-0540-000       C-2, RB       RB         42       2316 S 77 St       488-0025-000       C-2, RB       RB         43       2255-57 S 76 St       477-0820-000       C-2, RB       RB         44       2315 S 76 St       488-0002-003       C-2, RB       C-2         45       2256 S 76 St       476-0660-000       C-2, RB       RB	39	2233-35 S 77 St	477-0550-001	C-2, RB	RB
42       2316 S 77 St       488-0025-000       C-2, RB       RB         43       2255-57 S 76 St       477-0820-000       C-2, RB       RB         44       2315 S 76 St       488-0002-003       C-2, RB       C-2         45       2256 S 76 St       476-0660-000       C-2, RB       RB	40	2317 S 77 St	488-0046-000	C-2, RB	RB
43       2255-57 S 76 St       477-0820-000       C-2, RB       RB         44       2315 S 76 St       488-0002-003       C-2, RB       C-2         45       2256 S 76 St       476-0660-000       C-2, RB       RB	41	2232 S 77 St	477-0540-000	C-2, RB	RB
44 2315 S 76 St 488-0002-003 C-2, RB C-2 45 2256 S 76 St 476-0660-000 C-2, RB RB	42	2316 S 77 St	488-0025-000	C-2, RB	RB
45 2256 S 76 St 476-0660-000 C-2, RB RB	43	2255-57 S 76 St	477-0820-000	C-2, RB	RB
· ·	44	2315 S 76 St	488-0002-003	C-2, RB	C-2
46 7530 W Lincoln Ave 476-0659-000 C-2, RB C-2			476-0660-000		
	46	7530 W Lincoln Ave	476-0659-000	C-2, RB	C-2

Map ID	Address	Taxkey	<b>Existing Zoning</b>	<b>Proposed Zoning</b>
47	2316 S 76 St	489-0361-001	C-2, RB	RB
48	2257 S 75 St	476-0655-000	C-2, RB	RB
49	2321 S 75 St	489-0335-000	C-2, RB	RB
50	2318 S 75 St	489-0330-000	C-2, RB	RB
51	2319 S 74 St	489-0307-000	C-2, RB	RB
52	2318 S 74 St	489-0299-000	C-2, RB	RB
53	2323 S 73 St	489-0278-000	C-2, RB	RB
54	2318 S 73 St	489-0270-002	C-2, RB	RB
55	2319 S 72 St	489-0246-000	C-2, RB	RB
EG	2307-2353 S 60 St & 6021-	400 0004 004	C 2 DD	DC
56	6023 W Lincoln Ave	490-0001-001	C-2, RB	RC
57	5923 W Lincoln Ave	491-0148-000	C-2, RB	C-2
58	5909 W Lincoln Ave	491-0147-000	C-2, RB	C-2
59	5330 W Lincoln Ave	474-0012-000	C-2	M-1
60	5318 W Lincoln Ave	474-0011-001	M-1, C-2	M-1
61	5300 W Lincoln Ave	474-0010-002	M-1, C-2	M-1
62	52** W Lincoln Ave	474-0010-005	C-2	M-1
63	5132-5202 W Lincoln Ave	474-0008-003	M-1, C-2	M-1
64	5000-16 W Lincoln Ave	474-0007-003	M-1, C-2	M-1

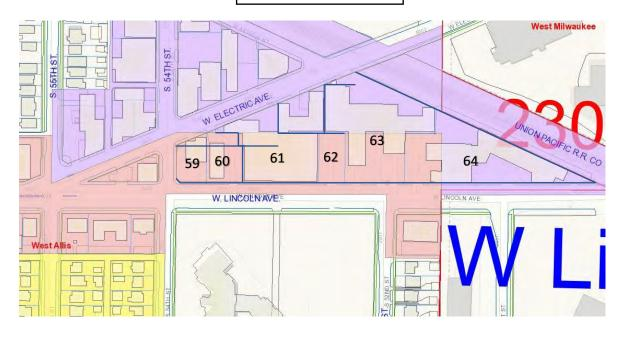
## Nathan Hale







# 





# CITY OF WEST ALLIS NOTICE OF PUBLIC HEARING

Tuesday, October 18, 2022 7:00 p.m.

West Allis Investmt Prop LLC 6000 W Villard Ave Milwaukee, WI 53218

NOTICE IS HEREBY GIVEN that the Common Council of the City of West Allis will conduct a public hearing on Tuesday October 18, 2022, at 7:00 P.M., or soon thereafter in the Common Council Chambers of West Allis City Hall, 7525 W. Greenfield Avenue, West Allis, Wisconsin on the:

Ordinance to amend section 19.01, the Official West Allis Zoning Map, for certain properties along the W. Lincoln Ave. corridor in alignment with the 2040 Comprehensive Plan.

Additional project information, comments or questions or concerns can be addressed by emailing <a href="mailto:planning@westalliswi.gov">planning@westalliswi.gov</a> or calling 414-302-8460.

You may express your opinion in writing to the <u>clerk@westalliswi.gov</u>, prior to the meeting, or in person at the public hearing at the above date, time and location.

Dated at West Allis, Wisconsin, this September 16 City Clerk PUBLISH: September 23, 2022 and September 30, 2022 O-2022-0145

#### NONDISCRIMINATION STATEMENT

The City of West Allis does not discriminate against individuals on the basis of race, color, religion, age, marital or veterans' status, sex, national origin, disability or any other legally protected status in the admission or access to, or treatment or employment in, its services, programs or activities.

#### AMERICANS WITH DISABILITIES ACT NOTICE

Upon reasonable notice, the City will furnish appropriate auxiliary aids and services, when necessary, to afford individuals with disabilities an equal opportunity to participate in and enjoy benefits of a service, program or activity provided by the City.

## LIMITED ENGLISH PROFICIENCY STATEMENT

It is the policy of the City of West Allis to provide language access services to populations of persons with Limited English Proficiency (LEP) who are eligible to be served or likely to be directly affected by our programs. Such services will be focused on providing meaningful access to our programs, services and/or benefits



September 16, 2022

RE: Ordinance to amend section 19.01, the Official West Allis Zoning Map, for certain properties along the W. Lincoln Ave. corridor in alignment with the 2040 Comprehensive Plan

Dear property owner,

This letter is an invitation to attend the public hearing regarding rezoning properties along the Lincoln Ave corridor. Your property has been identified as a potential candidate for rezoning by the City of West Allis Common Council.

Most proposed rezonings will change a property's zoning from "split" (ex: C-2 commercial and RB residential) to the most appropriate district of the two. Properties directly along Lincoln Ave will typically be adjusted to solely a commercial district while properties that are not directly along Lincoln Ave will typically be adjusted to a residential-only district.

The proposed zoning changes are intended to:

- 1. Eliminate split zoning (where a single property is in multiple zoning districts) to avoid confusion
- 2. Align the corridor's zoning with the 2040 Comprehensive Plan and Future Land Use Map
- 3. Encourage more organized and consistent development
- 4. Guide future development towards the City's vision of a vibrant, active, commercial and residential mixed-use corridor

## What this means for you

Zoning districts determine what uses are allowed and how a given property can be built upon. In most cases, rezoned properties will be unaffected. If rezoned, any existing uses will be allowed to continue to operate. Rezoning may impact what a property can be used for in the future and how new structures on the property can be built.

#### **Public Meeting Information**

**Location:** City Hall, 7525 W. Greenfield Ave.

**Date:** Tuesday, October 18

**Time:** 7:00 pm

If you have questions, please contact the Planning & Zoning office at <u>planning@westalliswi.gov</u>, or by calling Steve Schaer at (414) 302-8466 or Zac Roder at (414) 302-8465.

Steven J. Schaer, AICP

Manager, Planning & Zoning Office


City of West Allis


# **Lincoln Ave Corridor Rezonings**


	Lilicolli A	o Cominadi	ixczoiiiig.	•
Map ID	Address	Taxkey	<b>Existing Zoning</b>	Proposed Zoning
1	11601 W Lincoln Ave - 2606-10 S 117 St	483-9999-002	RA-1, RA-3, RC	RC
2	9333 W Lincoln Ave	486-0012-001	RA-3, RC	C-2
3	2213 S 93 St	479-0775-000	C-2, RB	RB
4	2214 S 93 St	479-0802-000	C-2, RB	RB
5	2215 S 92 St	479-0796-000	C-2, RB	RB
6	9121-27 W Lincoln Ave	487-0091-000	C-2, RB	C-2
7	9105 W Lincoln Ave	487-0088-001	C-2, RB	C-2
8	8733 W Lincoln Ave	487-0011-000	C-2, RB	C-2
9	8727 W Lincoln Ave	487-0012-000	C-2, RB	C-2
10	8723 W Lincoln Ave	487-0013-000	C-2, RB	C-2
11	8717 W Lincoln Ave	487-0014-000	C-2, RB	C-2
12	87** W Lincoln Ave	487-0017-001	C-2, RB	C-2
13	2319 S 86 St	487-0023-003	C-2, RB	RB
14	2317 S 85 St	487-0028-001	C-2, RB	RB
15	8516 W Lincoln Ave	478-0493-001	C-2, RB	RC
16	2316 S 85 St	487-0003-003	C-2, RB	RB
17	8416-18 W Lincoln Ave	478-0490-000	C-2, RB	C-2
18	2237-39 S 84 St	478-0492-000	C-2, RB	C-2
19	2315 S 84 St	487-0004-001	C-2, RB	RB
20	2316 S 84 St	488-0373-001	C-2, RB	RB
21	2319-21 S 83 St	488-0352-000	C-2, RB	RB
22	2312 S 83 St	488-0345-000	C-2, RB	RB
23	2322-24 S 83 St	488-0344-001	C-2, RB	RB
24	2321 S 82 St	488-0327-000	C-2, RB	RB
25	2318-20 S 82 St	488-0242-001	C-2, RB	RB
26	2317 S 81 St	488-0261-000	C-2, RB	RB
27	2234 S 81 St	477-0614-000	C-2, RB	RB
28	2316 S 81 St	488-0218-000	C-2, RB	RB
29	2237 S 80 St	477-0610-000	C-2, RB	RB
30	2323 S 80 St	477-0836-000	C-2, RB	RB
31	2240 S 80 St	477-0595-000	C-2, RB	RB
32	2233 S 79 St	477-0591-000	C-2, RB	RB
33	2240 S 79 St	477-0579-001	C-2, RB	RB
34	2241 S 78 St	477-0576-000	C-2, RB	RB
35	2236 S 78 St	477-0557-000	C-2, RB	RB
36	2240 S 78 ST	477-0556-000	C-2, RB	RB
37	7726 W Lincoln Ave	477-0554-000	C-2, RB	RB
38	7718 W Lincoln Ave	477-0553-000	C-2, RB	RB
39	2233-35 S 77 St	477-0550-001	C-2, RB	RB
40	2317 S 77 St	488-0046-000	C-2, RB	RB
41	2232 S 77 St	477-0540-000	C-2, RB	RB
42	2316 S 77 St	488-0025-000	C-2, RB	RB
43	2255-57 S 76 St	477-0820-000	C-2, RB	RB
44	2315 S 76 St	488-0002-003	C-2, RB	C-2
45	2256 S 76 St	476-0660-000	C-2, RB	RB
46	7530 W Lincoln Ave	476-0659-000	C-2, RB	C-2

Map ID	Address	Taxkey	<b>Existing Zoning</b>	Proposed Zoning
47	2316 S 76 St	489-0361-001	C-2, RB	RB
48	2257 S 75 St	476-0655-000	C-2, RB	RB
49	2321 S 75 St	489-0335-000	C-2, RB	RB
50	2318 S 75 St	489-0330-000	C-2, RB	RB
51	2319 S 74 St	489-0307-000	C-2, RB	RB
52	2318 S 74 St	489-0299-000	C-2, RB	RB
53	2323 S 73 St	489-0278-000	C-2, RB	RB
54	2318 S 73 St	489-0270-002	C-2, RB	RB
55	2319 S 72 St	489-0246-000	C-2, RB	RB
EG	2307-2353 S 60 St & 6021-	490-0001-001		RC
56	6023 W Lincoln Ave	490-0001-001	C-2, RB	RC
57	5923 W Lincoln Ave	491-0148-000	C-2, RB	C-2
58	5909 W Lincoln Ave	491-0147-000	C-2, RB	C-2
59	5330 W Lincoln Ave	474-0012-000	C-2	M-1
60	5318 W Lincoln Ave	474-0011-001	M-1, C-2	M-1
61	5300 W Lincoln Ave	474-0010-002	M-1, C-2	M-1
62	52** W Lincoln Ave	474-0010-005	C-2	M-1
63	5132-5202 W Lincoln Ave	474-0008-003	M-1, C-2	M-1
64	5000-16 W Lincoln Ave	474-0007-003	M-1, C-2	M-1


# Nathan Hale







# 





# CITY OF WEST ALLIS NOTICE OF PUBLIC HEARING

Tuesday, October 18, 2022 7:00 p.m.

Slick & Buck Associates, LLC 1210 Auburn Rd West Bend, WI 53090

NOTICE IS HEREBY GIVEN that the Common Council of the City of West Allis will conduct a public hearing on Tuesday October 18, 2022, at 7:00 P.M., or soon thereafter in the Common Council Chambers of West Allis City Hall, 7525 W. Greenfield Avenue, West Allis, Wisconsin on the:

Ordinance to amend section 19.01, the Official West Allis Zoning Map, for certain properties along the W. Lincoln Ave. corridor in alignment with the 2040 Comprehensive Plan.

Additional project information, comments or questions or concerns can be addressed by emailing planning@westalliswi.gov or calling 414-302-8460.

You may express your opinion in writing to the <u>clerk@westalliswi.gov</u>, prior to the meeting, or in person at the public hearing at the above date, time and location.

Dated at West Allis, Wisconsin, this September 16 City Clerk PUBLISH: September 23, 2022 and September 30, 2022 O-2022-0145

#### NONDISCRIMINATION STATEMENT

The City of West Allis does not discriminate against individuals on the basis of race, color, religion, age, marital or veterans' status, sex, national origin, disability or any other legally protected status in the admission or access to, or treatment or employment in, its services, programs or activities.

#### AMERICANS WITH DISABILITIES ACT NOTICE

Upon reasonable notice, the City will furnish appropriate auxiliary aids and services, when necessary, to afford individuals with disabilities an equal opportunity to participate in and enjoy benefits of a service, program or activity provided by the City.

## LIMITED ENGLISH PROFICIENCY STATEMENT

It is the policy of the City of West Allis to provide language access services to populations of persons with Limited English Proficiency (LEP) who are eligible to be served or likely to be directly affected by our programs. Such services will be focused on providing meaningful access to our programs, services and/or benefits



September 16, 2022

RE: Ordinance to amend section 19.01, the Official West Allis Zoning Map, for certain properties along the W. Lincoln Ave. corridor in alignment with the 2040 Comprehensive Plan

Dear property owner,

This letter is an invitation to attend the public hearing regarding rezoning properties along the Lincoln Ave corridor. Your property has been identified as a potential candidate for rezoning by the City of West Allis Common Council.

Most proposed rezonings will change a property's zoning from "split" (ex: C-2 commercial and RB residential) to the most appropriate district of the two. Properties directly along Lincoln Ave will typically be adjusted to solely a commercial district while properties that are not directly along Lincoln Ave will typically be adjusted to a residential-only district.

The proposed zoning changes are intended to:

- 1. Eliminate split zoning (where a single property is in multiple zoning districts) to avoid confusion
- 2. Align the corridor's zoning with the 2040 Comprehensive Plan and Future Land Use Map
- 3. Encourage more organized and consistent development
- 4. Guide future development towards the City's vision of a vibrant, active, commercial and residential mixed-use corridor

## What this means for you

Zoning districts determine what uses are allowed and how a given property can be built upon. In most cases, rezoned properties will be unaffected. If rezoned, any existing uses will be allowed to continue to operate. Rezoning may impact what a property can be used for in the future and how new structures on the property can be built.

#### **Public Meeting Information**

**Location:** City Hall, 7525 W. Greenfield Ave.

**Date:** Tuesday, October 18

**Time:** 7:00 pm

If you have questions, please contact the Planning & Zoning office at <u>planning@westalliswi.gov</u>, or by calling Steve Schaer at (414) 302-8466 or Zac Roder at (414) 302-8465.

Steven J. Schaer, AICP

Manager, Planning & Zoning Office


City of West Allis


# **Lincoln Ave Corridor Rezonings**

11601 W Lincoln Ave - 2606-10 S 117 St	Map ID	Address	Taxkey	Existing Zoning	
2005-105 T17 ST 2 9333 W Lincoln Ave 486-0012-001 RA-3, RC C-2 3 2213 S 93 St 479-0775-000 C-2, RB RB 4 2214 S 93 St 479-0802-000 C-2, RB RB 5 2215 S 92 St 479-096-000 C-2, RB RB 6 9121-27 W Lincoln Ave 487-0091-000 C-2, RB C-2 7 9105 W Lincoln Ave 487-0091-000 C-2, RB C-2 8 8733 W Lincoln Ave 487-0011-000 C-2, RB C-2 9 8727 W Lincoln Ave 487-0012-000 C-2, RB C-2 10 8723 W Lincoln Ave 487-0013-000 C-2, RB C-2 11 8717 W Lincoln Ave 487-0013-000 C-2, RB C-2 12 87** W Lincoln Ave 487-0017-001 C-2, RB C-2 13 2319 S 86 St 487-0023-003 C-2, RB RB 14 2317 S 85 St 487-0023-003 C-2, RB RB 15 8516 W Lincoln Ave 478-0493-001 C-2, RB RB 16 2316 S 85 St 487-003-003 C-2, RB RB 17 8416-18 W Lincoln Ave 478-0490-000 C-2, RB RB 18 2237-39 S 84 St 478-0492-000 C-2, RB RB 20 2316 S 84 St 487-0024-000 C-2, RB RB 21 2319-21 S 83 St 488-0352-000 C-2, RB RB 22 2312 S 83 St 488-0352-000 C-2, RB RB 23 2322-24 S 83 St 488-0352-000 C-2, RB RB 24 2321 S 82 St 488-0327-000 C-2, RB RB 25 2318-20 S 82 St 488-0345-000 C-2, RB RB 26 2317 S 81 St 488-0344-001 C-2, RB RB 27 2234 S 81 St 488-034-000 C-2, RB RB 28 2316 S 81 St 488-034-000 C-2, RB RB 29 2237 S 80 St 488-034-000 C-2, RB RB 20 2316 S 84 St 488-034-000 C-2, RB RB 21 2319-21 S 83 St 488-034-000 C-2, RB RB 24 2321 S 82 St 488-0327-000 C-2, RB RB 25 2318-20 S 82 St 488-0327-000 C-2, RB RB 26 2317 S 81 St 488-034-000 C-2, RB RB 27 2234 S 81 St 488-034-000 C-2, RB RB 28 236 S 81 St 488-034-000 C-2, RB RB 29 2237 S 80 St 477-0614-000 C-2, RB RB 30 2232 S 80 St 477-0636-000 C-2, RB RB 31 2240 S 80 St 477-0595-000 C-2, RB RB 32 2233 S 79 St 477-0556-000 C-2, RB RB 33 2240 S 78 St 477-0556-000 C-2, RB RB 34 2241 S 78 St 477-0556-000 C-2, RB RB 35 2236 S 76 St 477-0550-001 C-2, RB RB 36 2240 S 78 ST 477-0550-001 C-2, RB RB 37 7726 W Lincoln Ave 477-0550-000 C-2, RB RB 38 7718 W Lincoln Ave 477-0550-000 C-2, RB RB 39 2233-35 S 77 St 477-0550-000 C-2, RB RB 31 2240 S 78 St 477-0550-000 C-2, RB RB 31 2240 S 76 St 477-0550-000 C-2, RB RB 31 2255-57 S 76 St 477-0560-000 C-2, RB RB 34 2255-57 S 76 St	1	11601 W Lincoln Ave -	183 0000 003		PC
3	ı	2606-10 S 117 St	403-9999-002	NA-1, NA-3, NO	NO
4         2214 S 93 St         479-0802-000         C-2, RB         RB           5         2215 S 92 St         479-0796-000         C-2, RB         C-2           6         9121-27 W Lincoln Ave         487-0091-000         C-2, RB         C-2           7         9105 W Lincoln Ave         487-0011-000         C-2, RB         C-2           8         8733 W Lincoln Ave         487-0012-000         C-2, RB         C-2           9         8727 W Lincoln Ave         487-0013-000         C-2, RB         C-2           10         8723 W Lincoln Ave         487-0013-000         C-2, RB         C-2           11         8717 W Lincoln Ave         487-0014-000         C-2, RB         C-2           12         87** W Lincoln Ave         487-0023-003         C-2, RB         C-2           13         2319 S 86 St         487-0028-001         C-2, RB         RB           14         2317 S 85 St         487-0028-001         C-2, RB         RB           15         8516 W Lincoln Ave         478-0493-001         C-2, RB         RB           17         8416-18 W Lincoln Ave         478-0492-000         C-2, RB         RB           17         8416-18 W Lincoln Ave         478-0492-000		9333 W Lincoln Ave	486-0012-001	RA-3, RC	C-2
5         2215 S 92 St         479-0796-000         C-2, RB         RB           6         9121-27 W Lincoln Ave         487-0091-000         C-2, RB         C-2           7         9105 W Lincoln Ave         487-0010-000         C-2, RB         C-2           8         8733 W Lincoln Ave         487-0011-000         C-2, RB         C-2           9         8727 W Lincoln Ave         487-0013-000         C-2, RB         C-2           10         8723 W Lincoln Ave         487-0014-000         C-2, RB         C-2           11         8717 W Lincoln Ave         487-0014-000         C-2, RB         C-2           12         87** W Lincoln Ave         487-0023-003         C-2, RB         C-2           13         2319 S 86 St         487-0028-001         C-2, RB         RB           14         2317 S 85 St         487-0028-001         C-2, RB         RB           15         8516 W Lincoln Ave         478-0493-001         C-2, RB         RC           16         2316 S 85 St         487-0003-003         C-2, RB         RB           17         8416-18 W Lincoln Ave         478-0490-000         C-2, RB         C-2           18         22315 S 84 St         487-0001-000         C-2, RB	3	2213 S 93 St	479-0775-000	C-2, RB	RB
6 9121-27 W Lincoln Ave 487-0091-000 C-2, RB C-2 7 9105 W Lincoln Ave 487-0088-001 C-2, RB C-2 8 8733 W Lincoln Ave 487-0011-000 C-2, RB C-2 9 8727 W Lincoln Ave 487-0012-000 C-2, RB C-2 10 8723 W Lincoln Ave 487-0013-000 C-2, RB C-2 11 8717 W Lincoln Ave 487-0013-000 C-2, RB C-2 12 87** W Lincoln Ave 487-0017-001 C-2, RB C-2 13 2319 S 86 St 487-0023-003 C-2, RB RB 14 2317 S 85 St 487-0023-003 C-2, RB RB 15 8516 W Lincoln Ave 478-0493-001 C-2, RB RB 16 2316 S 85 St 487-003-003 C-2, RB RB 17 8416-18 W Lincoln Ave 478-0493-001 C-2, RB RB 17 8416-18 W Lincoln Ave 478-0490-000 C-2, RB RB 18 2237-39 S 84 St 478-0492-000 C-2, RB RB 20 2316 S 84 St 488-0373-001 C-2, RB RB 21 2319-21 S 83 St 488-0345-000 C-2, RB RB 22 2312 S 83 St 488-0345-000 C-2, RB RB 23 2322-24 S 83 St 488-0345-000 C-2, RB RB 24 2321 S 82 St 488-0344-001 C-2, RB RB 25 2318-20 S 82 St 488-0344-001 C-2, RB RB 26 2317 S 81 St 488-0241-000 C-2, RB RB 27 2234 S 81 St 488-0261-000 C-2, RB RB 28 2316 S 81 St 488-0261-000 C-2, RB RB 29 2237 S 80 St 477-0614-000 C-2, RB RB 29 2237 S 80 St 477-0636-000 C-2, RB RB 30 2323 S 80 St 477-0836-000 C-2, RB RB 31 2240 S 80 St 477-0836-000 C-2, RB RB 32 2233 S 79 St 477-0595-000 C-2, RB RB 33 2240 S 79 St 477-0595-000 C-2, RB RB 34 2241 S 78 St 477-0595-000 C-2, RB RB 35 2236 S 78 St 477-0595-000 C-2, RB RB 36 2240 S 79 St 477-0595-000 C-2, RB RB 37 7726 W Lincoln Ave 477-0554-000 C-2, RB RB 38 7718 W Lincoln Ave 477-0554-000 C-2, RB RB 39 2233 S S 77 St 477-0554-000 C-2, RB RB 40 2315 S 75 St 477-0540-000 C-2, RB RB 41 2232 S 77 St 477-0540-000 C-2, RB RB 42 2316 S 77 St 488-0025-000 C-2, RB RB 43 2255-57 S 76 St 477-0600-000 C-2, RB RB 44 2315 S 76 St 477-0600-000 C-2, RB RB 45 2256 S 76 St 477-0600-000 C-2, RB RB 46 2315 S 76 St 477-0600-000 C-2, RB RB 47 2236 S 77 St 477-0600-000 C-2, RB RB 48 2255-57 S 76 St 477-0600-000 C-2, RB RB 48 2255-57 S 76 St 477-0600-000 C-2, RB RB		2214 S 93 St	479-0802-000	C-2, RB	RB
7 9105 W Lincoln Ave 487-0088-001 C-2, RB C-2 8 8733 W Lincoln Ave 487-0011-000 C-2, RB C-2 9 8727 W Lincoln Ave 487-0013-000 C-2, RB C-2 10 8723 W Lincoln Ave 487-0013-000 C-2, RB C-2 11 8717 W Lincoln Ave 487-0013-000 C-2, RB C-2 12 87** W Lincoln Ave 487-0014-000 C-2, RB C-2 13 2319 S 86 St 487-0023-003 C-2, RB RB 14 2317 S 85 St 487-0028-001 C-2, RB RB 15 8516 W Lincoln Ave 478-0493-001 C-2, RB RB 16 2316 S 85 St 487-00208-001 C-2, RB RB 17 8416-18 W Lincoln Ave 478-0490-000 C-2, RB RB 18 2237-39 S 84 St 487-0004-001 C-2, RB RB 19 2315 S 84 St 487-0004-001 C-2, RB RB 20 2316 S 84 St 488-0373-001 C-2, RB RB 21 2319-21 S 83 St 488-0352-000 C-2, RB RB 22 2312 S 83 St 488-0352-000 C-2, RB RB 23 2322-24 S 83 St 488-0344-001 C-2, RB RB 24 2321 S 82 St 488-0344-001 C-2, RB RB 25 2318-20 S 82 St 488-0344-001 C-2, RB RB 26 2317 S 81 St 488-0344-001 C-2, RB RB 27 2234 S 81 St 488-0344-001 C-2, RB RB 28 23 2322-24 S 83 St 488-03404-001 C-2, RB RB 29 2312 S 82 St 488-0342-000 C-2, RB RB 20 2316 S 82 St 488-03404-001 C-2, RB RB 21 2319-21 S 83 St 488-0240-001 C-2, RB RB 22 2312 S 83 St 488-0344-001 C-2, RB RB 23 2322-24 S 83 St 488-0344-001 C-2, RB RB 24 2321 S 82 St 488-0344-001 C-2, RB RB 25 2318-20 S 82 St 488-0240-001 C-2, RB RB 26 2317 S 81 St 488-0240-001 C-2, RB RB 27 2234 S 81 St 488-0240-000 C-2, RB RB 28 2316 S 81 St 488-0240-000 C-2, RB RB 30 2323 S 80 St 477-0614-000 C-2, RB RB 31 2240 S 80 St 477-0595-000 C-2, RB RB 32 2233 S 80 St 477-0595-000 C-2, RB RB 33 2240 S 79 St 477-0595-000 C-2, RB RB 34 2241 S 78 St 477-0557-000 C-2, RB RB 35 2236 S 78 St 477-0557-000 C-2, RB RB 36 2240 S 78 ST 477-0556-000 C-2, RB RB 37 7726 W Lincoln Ave 477-0553-000 C-2, RB RB 38 7718 W Lincoln Ave 477-0550-000 C-2, RB RB 39 2233 S 80 St 477-0550-000 C-2, RB RB 40 2315 S 76 St 476-0660-000 C-2, RB RB 41 2232 S 77 St 488-0025-000 C-2, RB RB 42 2316 S 77 St 488-0025-000 C-2, RB RB 43 2255-57 S 76 St 476-0660-000 C-2, RB RB 44 2315 S 76 St 476-0660-000 C-2, RB RB	5	2215 S 92 St	479-0796-000	C-2, RB	RB
8 8733 W Lincoln Ave 487-0011-000 C-2, RB C-2 9 8727 W Lincoln Ave 487-0012-000 C-2, RB C-2 10 8723 W Lincoln Ave 487-0013-000 C-2, RB C-2 11 8717 W Lincoln Ave 487-0014-000 C-2, RB C-2 12 87** W Lincoln Ave 487-0014-001 C-2, RB C-2 13 2319 S 86 St 487-0028-003 C-2, RB RB 14 2317 S 85 St 487-0028-001 C-2, RB RB 15 8516 W Lincoln Ave 478-0493-001 C-2, RB RB 16 2316 S 85 St 487-0028-001 C-2, RB RB 17 8416-18 W Lincoln Ave 478-0493-001 C-2, RB RB 18 2237-39 S 84 St 487-0003-003 C-2, RB RB 19 2315 S 84 St 487-0004-000 C-2, RB C-2 19 2315 S 84 St 488-0492-000 C-2, RB RB 20 2316 S 84 St 488-0345-000 C-2, RB RB 21 2319-21 S 83 St 488-0345-000 C-2, RB RB 22 2312 S 83 St 488-0344-001 C-2, RB RB 23 2322-24 S 83 St 488-0344-001 C-2, RB RB 24 2321 S 82 St 488-0342-000 C-2, RB RB 25 2318-20 S 82 St 488-0342-000 C-2, RB RB 26 2317 S 81 St 488-0261-000 C-2, RB RB 27 2234 S 81 St 488-0261-000 C-2, RB RB 28 23 18 S 81 St 488-0261-000 C-2, RB RB 29 2237 S 80 St 477-0614-000 C-2, RB RB 30 2323 S 80 St 477-0614-000 C-2, RB RB 31 2240 S 80 St 477-0614-000 C-2, RB RB 32 2233 S 80 St 477-0614-000 C-2, RB RB 33 2220 S 82 St 488-0261-000 C-2, RB RB 34 2240 S 79 St 477-0595-000 C-2, RB RB 35 2233 S 79 St 477-0595-000 C-2, RB RB 36 2240 S 78 ST 477-0576-000 C-2, RB RB 37 7726 W Lincoln Ave 477-0556-000 C-2, RB RB 38 7718 W Lincoln Ave 477-0556-000 C-2, RB RB 39 2233-3 S 87 St 477-0556-000 C-2, RB RB 40 2317 S 77 St 488-0025-000 C-2, RB RB 41 2232 S 77 St 477-0550-000 C-2, RB RB 42 2231 S 77 St 488-0025-000 C-2, RB RB 43 2255-57 S 76 St 477-0550-000 C-2, RB RB 44 2315 S 76 St 477-0550-000 C-2, RB RB 45 2256 S 76 St 477-0560-000 C-2, RB RB 46 2255-57 S 76 St 477-0550-000 C-2, RB RB 47 2236 S 77 St 477-0550-000 C-2, RB RB 48 2255-57 S 76 St 477-0560-000 C-2, RB RB 48 2255-57 S 76 St 477-0560-000 C-2, RB RB 48 2255-57 S 76 St 477-0560-000 C-2, RB RB 49 2255-57 S 76 St 477-0560-000 C-2, RB RB 40 2316 S 77 St 488-0025-000 C-2, RB RB 41 2232 S 77 St 477-0560-000 C-2, RB RB 42 2316 S 77 St 488-0025-000 C-2, RB RB 43 2255-57 S 76 St 477-0560-000	6	9121-27 W Lincoln Ave	487-0091-000	C-2, RB	C-2
9 8727 W Lincoln Ave 487-0012-000 C-2, RB C-2 10 8723 W Lincoln Ave 487-0013-000 C-2, RB C-2 11 8717 W Lincoln Ave 487-0014-000 C-2, RB C-2 12 87** W Lincoln Ave 487-0017-001 C-2, RB C-2 13 2319 S 86 St 487-0023-003 C-2, RB RB 14 2317 S 85 St 487-0023-001 C-2, RB RB 15 8516 W Lincoln Ave 478-0493-001 C-2, RB RB 16 2316 S 85 St 487-0003-003 C-2, RB RB 17 8416-18 W Lincoln Ave 478-0493-001 C-2, RB RB 17 8416-18 W Lincoln Ave 478-0490-000 C-2, RB RB 19 2315 S 84 St 487-0004-001 C-2, RB RB 20 2316 S 84 St 488-0373-001 C-2, RB RB 21 2319-21 S 83 St 488-0352-000 C-2, RB RB 22 2312 S 83 St 488-0352-000 C-2, RB RB 23 2322-24 S 83 St 488-0352-000 C-2, RB RB 24 2321 S 82 St 488-0352-000 C-2, RB RB 25 2318-20 S 82 St 488-0327-000 C-2, RB RB 26 2317 S 81 St 488-0327-000 C-2, RB RB 27 2234 S 81 St 488-0327-000 C-2, RB RB 28 2318-20 S 82 St 488-0242-001 C-2, RB RB 29 2237 S 80 St 488-0242-001 C-2, RB RB 20 2316 S 81 St 488-0242-001 C-2, RB RB 21 2319-21 S 83 St 488-0242-001 C-2, RB RB 22 2312 S 83 St 488-0242-001 C-2, RB RB 23 2322-34 S 81 St 488-0240-000 C-2, RB RB 24 2321 S 81 St 488-0240-000 C-2, RB RB 25 2318-20 S 82 St 488-0240-000 C-2, RB RB 26 2317 S 81 St 488-0261-000 C-2, RB RB 27 2234 S 81 St 488-0261-000 C-2, RB RB 28 2316 S 81 St 488-0261-000 C-2, RB RB 29 2237 S 80 St 477-0610-000 C-2, RB RB 30 2323 S 80 St 477-0610-000 C-2, RB RB 31 2240 S 80 St 477-0690-000 C-2, RB RB 32 2223 S 79 St 477-0690-000 C-2, RB RB 33 2240 S 79 St 477-0590-000 C-2, RB RB 34 2241 S 78 St 477-0590-000 C-2, RB RB 35 2236 S 78 St 477-0590-000 C-2, RB RB 36 2240 S 79 St 477-0590-000 C-2, RB RB 37 7726 W Lincoln Ave 477-0550-000 C-2, RB RB 39 2233-S5 S 77 St 477-0550-000 C-2, RB RB 40 2315 S 76 St 478-0600-000 C-2, RB RB 41 2232 S 77 St 477-0560-000 C-2, RB RB 42 2316 S 77 St 477-0560-000 C-2, RB RB 43 2255-57 S 76 St 477-0600-000 C-2, RB RB 44 2315 S 76 St 478-0600-000 C-2, RB RB 44 2315 S 76 St 478-0600-000 C-2, RB RB 45 2256 S 76 St 476-0600-000 C-2, RB RB	7	9105 W Lincoln Ave	487-0088-001	C-2, RB	C-2
10 8723 W Lincoln Ave 487-0013-000 C-2, RB C-2 11 8717 W Lincoln Ave 487-0014-000 C-2, RB C-2 12 87** W Lincoln Ave 487-0017-001 C-2, RB C-2 13 2319 S 86 St 487-0023-003 C-2, RB RB 14 2317 S 85 St 487-0028-001 C-2, RB RB 15 8516 W Lincoln Ave 478-0493-001 C-2, RB RB 16 2316 S 85 St 487-003-003 C-2, RB RB 17 8416-18 W Lincoln Ave 478-0493-001 C-2, RB RB 17 8416-18 W Lincoln Ave 478-0493-000 C-2, RB C-2 18 2237-39 S 84 St 487-0004-000 C-2, RB RB 20 2316 S 84 St 487-0004-001 C-2, RB RB 21 2319-21 S 83 St 488-0352-000 C-2, RB RB 22 2312 S 83 St 488-0352-000 C-2, RB RB 23 2322-24 S 83 St 488-0345-000 C-2, RB RB 24 2321 S 82 St 488-0345-000 C-2, RB RB 25 2318-20 S 82 St 488-0345-000 C-2, RB RB 26 2317 S 81 St 488-0345-000 C-2, RB RB 27 2234 S 81 St 488-034001 C-2, RB RB 28 2316 S 81 St 488-0242-001 C-2, RB RB 29 2237 S 80 St 488-0242-001 C-2, RB RB 20 2316 S 84 St 488-0345-000 C-2, RB RB 21 2339-21 S 83 St 488-0345-000 C-2, RB RB 22 2318-20 S 82 St 488-0242-001 C-2, RB RB 23 2322-24 S 83 St 488-0242-001 C-2, RB RB 24 2321 S 81 St 488-0240-000 C-2, RB RB 25 2318-20 S 82 St 488-0240-000 C-2, RB RB 26 2317 S 81 St 488-0240-000 C-2, RB RB 27 2234 S 81 St 477-0614-000 C-2, RB RB 28 2316 S 81 St 477-0614-000 C-2, RB RB 30 2323 S 80 St 477-0610-000 C-2, RB RB 31 2240 S 80 St 477-0610-000 C-2, RB RB 32 2233 S 79 St 477-0610-000 C-2, RB RB 33 2240 S 79 St 477-06595-000 C-2, RB RB 34 2241 S 78 St 477-0595-000 C-2, RB RB 35 2236 S 78 St 477-0595-000 C-2, RB RB 36 2240 S 79 St 477-0595-000 C-2, RB RB 37 7726 W Lincoln Ave 477-0556-000 C-2, RB RB 38 7718 W Lincoln Ave 477-0556-000 C-2, RB RB 39 2233-35 S 77 St 477-0556-000 C-2, RB RB 40 2317 S 77 St 488-0046-000 C-2, RB RB 41 2232 S 77 St 477-0550-000 C-2, RB RB 42 2316 S 77 St 477-0550-000 C-2, RB RB 43 2255-57 S 76 St 477-06000 C-2, RB RB 44 2315 S 76 St 476-0660-000 C-2, RB RB 44 2315 S 76 St 476-0660-000 C-2, RB RB 44 2315 S 76 St 476-0660-000 C-2, RB RB	8	8733 W Lincoln Ave	487-0011-000	C-2, RB	C-2
11         8717 W Lincoln Ave         487-0014-000         C-2, RB         C-2           12         87** W Lincoln Ave         487-0017-001         C-2, RB         C-2           13         2319 S 86 St         487-0023-003         C-2, RB         RB           14         2317 S 85 St         487-0028-001         C-2, RB         RB           15         8516 W Lincoln Ave         478-0493-001         C-2, RB         RC           16         2316 S 85 St         487-0003-003         C-2, RB         RB           17         8416-18 W Lincoln Ave         478-0492-000         C-2, RB         C-2           18         2237-39 S 84 St         478-0492-000         C-2, RB         C-2           19         2315 S 84 St         487-0004-001         C-2, RB         RB           20         2316 S 84 St         488-0373-001         C-2, RB         RB           21         2319-21 S 83 St         488-0352-000         C-2, RB         RB           22         2312 S 83 St         488-0345-000         C-2, RB         RB           23         2322-24 S 83 St         488-0327-000         C-2, RB         RB           24         2321 S 82 St         488-0241-001         C-2, RB         RB <td>9</td> <td>8727 W Lincoln Ave</td> <td>487-0012-000</td> <td>C-2, RB</td> <td>C-2</td>	9	8727 W Lincoln Ave	487-0012-000	C-2, RB	C-2
12 87** W Lincoln Ave 487-0017-001 C-2, RB RB RB   13 2319 S 86 St 487-0023-003 C-2, RB RB   14 2317 S 85 St 487-0028-001 C-2, RB RB   15 8516 W Lincoln Ave 478-0493-001 C-2, RB RB   16 2316 S 85 St 487-0003-003 C-2, RB RB   17 8416-18 W Lincoln Ave 478-0490-000 C-2, RB C-2   18 2237-39 S 84 St 478-0492-000 C-2, RB C-2   19 2315 S 84 St 487-0004-001 C-2, RB RB   20 2316 S 84 St 487-0004-001 C-2, RB RB   20 2316 S 84 St 488-0373-001 C-2, RB RB   21 2319-21 S 83 St 488-0352-000 C-2, RB RB   22 2312 S 83 St 488-0345-000 C-2, RB RB   23 2322-24 S 83 St 488-0344-001 C-2, RB RB   24 2321 S 82 St 488-0344-001 C-2, RB RB   25 2318-20 S 82 St 488-0242-001 C-2, RB RB   26 2317 S 81 St 488-0242-001 C-2, RB RB   27 2234 S 81 St 488-0261-000 C-2, RB RB   28 2316 S 81 St 488-0261-000 C-2, RB RB   29 2237 S 80 St 477-0614-000 C-2, RB RB   29 2237 S 80 St 477-0614-000 C-2, RB RB   30 2323 S 80 St 477-0595-000 C-2, RB RB   31 2240 S 80 St 477-0595-000 C-2, RB RB   32 2233 S 79 St 477-0596-000 C-2, RB RB   33 2240 S 79 St 477-0576-000 C-2, RB RB   34 2241 S 78 St 477-0576-000 C-2, RB RB   35 2236 S 78 St 477-0579-001 C-2, RB RB   36 2240 S 78 ST 477-0576-000 C-2, RB RB   37 7726 W Lincoln Ave 477-0554-000 C-2, RB RB   38 7718 W Lincoln Ave 477-0553-000 C-2, RB RB   39 2233-35 S 77 St 477-0550-001 C-2, RB RB   40 22315 S 77 St 488-0025-000 C-2, RB RB   41 2232 S 77 St 488-0025-000 C-2, RB RB   42 2316 S 78 St 477-0550-001 C-2, RB RB   43 2255-57 S 76 St 477-0550-000 C-2, RB RB   44 2316 S 77 St 488-0025-000 C-2, RB RB   45 2256 S 76 St 476-0660-000 C-2, RB RB   46 2256 S 76 St 476-0660-000 C-2, RB RB   47 2256 S 76 St 476-0660-000 C-2, RB RB   48 2256 S 76 St 476-0660-000 C-2, RB RB   48 2256 S 76 St 476-0660-000 C-2, RB RB   48 2255-57 S 76 St 477-05000 C-2, RB RB   48 2255-57 S 76 St 477-05000 C-2, RB RB   48 2255-57 S 76 St 477-0560-000 C-2, RB RB   48 2255-57 S 76 St 477-0560-000 C-2, RB RB   48 2255-57 S 76 St 477-0560-000 C-2, RB RB   49 2255-57 S 76 St 477-0500-000 C-2, RB RB   40 2256 S 76 St 476-0660-000 C-2, RB RB   41	10	8723 W Lincoln Ave	487-0013-000	C-2, RB	C-2
13	11	8717 W Lincoln Ave	487-0014-000	C-2, RB	C-2
14       2317 S 85 St       487-0028-001       C-2, RB       RB         15       8516 W Lincoln Ave       478-0493-001       C-2, RB       RC         16       2316 S 85 St       487-0003-003       C-2, RB       RB         17       8416-18 W Lincoln Ave       478-0490-000       C-2, RB       C-2         18       2237-39 S 84 St       478-0492-000       C-2, RB       C-2         19       2315 S 84 St       487-0004-001       C-2, RB       RB         20       2316 S 84 St       488-0352-000       C-2, RB       RB         21       2319-21 S 83 St       488-0345-000       C-2, RB       RB         22       2312 S 83 St       488-0345-000       C-2, RB       RB         23       2322-24 S 83 St       488-0344-001       C-2, RB       RB         24       2321 S 82 St       488-0327-000       C-2, RB       RB         25       2318-20 S 82 St       488-0261-000       C-2, RB       RB         26       2317 S 81 St       488-0218-000       C-2, RB       RB         27       2234 S 81 St       477-0614-000       C-2, RB       RB         28       2316 S 81 St       488-0218-000       C-2, RB       RB     <	12	87** W Lincoln Ave	487-0017-001	C-2, RB	C-2
15         8516 W Lincoln Ave         478-0493-001         C-2, RB         RB           16         2316 S 85 St         487-0003-003         C-2, RB         RB           17         8416-18 W Lincoln Ave         478-0490-000         C-2, RB         C-2           18         2237-39 S 84 St         478-0492-000         C-2, RB         C-2           19         2315 S 84 St         487-0004-001         C-2, RB         RB           20         2316 S 84 St         488-0373-001         C-2, RB         RB           21         2319-21 S 83 St         488-0352-000         C-2, RB         RB           21         2319-21 S 83 St         488-0345-000         C-2, RB         RB           23         2322-24 S 83 St         488-0344-001         C-2, RB         RB           23         2322-24 S 83 St         488-0344-001         C-2, RB         RB           24         2321 S 82 St         488-0341-000         C-2, RB         RB           25         2318-20 S 82 St         488-0241-000         C-2, RB         RB           26         2317 S 81 St         477-0614-000         C-2, RB         RB           27         2234 S 80 St         477-05900         C-2, RB         RB </td <td>13</td> <td>2319 S 86 St</td> <td>487-0023-003</td> <td>C-2, RB</td> <td>RB</td>	13	2319 S 86 St	487-0023-003	C-2, RB	RB
16       2316 S 85 St       487-0003-003       C-2, RB       RB         17       8416-18 W Lincoln Ave       478-0490-000       C-2, RB       C-2         18       2237-39 S 84 St       478-0492-000       C-2, RB       C-2         19       2315 S 84 St       487-0004-001       C-2, RB       RB         20       2316 S 84 St       488-0373-001       C-2, RB       RB         21       2319-21 S 83 St       488-0352-000       C-2, RB       RB         22       2312 S 83 St       488-0345-000       C-2, RB       RB         23       2322-24 S 83 St       488-0344-001       C-2, RB       RB         24       2321 S 82 St       488-0344-001       C-2, RB       RB         25       2318-20 S 82 St       488-0242-001       C-2, RB       RB         26       2317 S 81 St       488-0218-000       C-2, RB       RB         27       2234 S 81 St       488-0218-000       C-2, RB       RB         28       2316 S 81 St       477-0614-000       C-2, RB       RB         30       2323 S 80 St       477-0595-000       C-2, RB       RB         31       2240 S 79 St       477-0599-001       C-2, RB       RB	14	2317 S 85 St	487-0028-001	C-2, RB	RB
17       8416-18 W Lincoln Ave       478-0490-000       C-2, RB       C-2         18       2237-39 S 84 St       478-0492-000       C-2, RB       C-2         19       2315 S 84 St       487-0004-001       C-2, RB       RB         20       2316 S 84 St       488-0373-001       C-2, RB       RB         21       2319-21 S 83 St       488-0352-000       C-2, RB       RB         22       2312 S 83 St       488-0345-000       C-2, RB       RB         23       2322-24 S 83 St       488-0345-000       C-2, RB       RB         24       2321 S 82 St       488-0327-000       C-2, RB       RB         25       2318-20 S 82 St       488-0221-000       C-2, RB       RB         26       2317 S 81 St       488-0221-000       C-2, RB       RB         27       2234 S 81 St       477-0614-000       C-2, RB       RB         28       2316 S 81 St       477-0510-000       C-2, RB       RB         30       2323 S 80 St       477-0595-000       C-2, RB       RB         31       2240 S 80 St       477-0595-000       C-2, RB       RB         32       2233 S 79 St       477-0570-000       C-2, RB       RB	15	8516 W Lincoln Ave	478-0493-001	C-2, RB	RC
18       2237-39 S 84 St       478-0492-000       C-2, RB       C-2         19       2315 S 84 St       487-0004-001       C-2, RB       RB         20       2316 S 84 St       488-0373-001       C-2, RB       RB         21       2319-21 S 83 St       488-0352-000       C-2, RB       RB         22       2312 S 83 St       488-0345-000       C-2, RB       RB         23       2322-24 S 83 St       488-0344-001       C-2, RB       RB         24       2321 S 82 St       488-0327-000       C-2, RB       RB         25       2318-20 S 82 St       488-0242-001       C-2, RB       RB         26       2317 S 81 St       488-0261-000       C-2, RB       RB         27       2234 S 81 St       488-0218-000       C-2, RB       RB         28       2316 S 81 St       488-0218-000       C-2, RB       RB         29       2237 S 80 St       477-0614-000       C-2, RB       RB         30       2323 S 80 St       477-0595-000       C-2, RB       RB         31       2240 S 80 St       477-0595-000       C-2, RB       RB         32       2233 S 79 St       477-0579-001       C-2, RB       RB	16	2316 S 85 St	487-0003-003	C-2, RB	RB
18       2237-39 S 84 St       478-0492-000       C-2, RB       C-2         19       2315 S 84 St       487-0004-001       C-2, RB       RB         20       2316 S 84 St       488-0373-001       C-2, RB       RB         21       2319-21 S 83 St       488-0352-000       C-2, RB       RB         22       2312 S 83 St       488-0345-000       C-2, RB       RB         23       2322-24 S 83 St       488-0347-000       C-2, RB       RB         24       2321 S 82 St       488-0327-000       C-2, RB       RB         25       2318-20 S 82 St       488-0242-001       C-2, RB       RB         26       2317 S 81 St       488-0261-000       C-2, RB       RB         27       2234 S 81 St       488-0218-000       C-2, RB       RB         28       2316 S 81 St       488-0218-000       C-2, RB       RB         29       2237 S 80 St       477-0610-000       C-2, RB       RB         30       2323 S 80 St       477-0595-000       C-2, RB       RB         31       2240 S 80 St       477-0595-000       C-2, RB       RB         32       2233 S 79 St       477-0576-000       C-2, RB       RB	17	8416-18 W Lincoln Ave	478-0490-000	C-2, RB	C-2
20	18	2237-39 S 84 St	478-0492-000		C-2
21	19	2315 S 84 St	487-0004-001	C-2, RB	RB
22       2312 S 83 St       488-0345-000       C-2, RB       RB         23       2322-24 S 83 St       488-0344-001       C-2, RB       RB         24       2321 S 82 St       488-0327-000       C-2, RB       RB         25       2318-20 S 82 St       488-0242-001       C-2, RB       RB         26       2317 S 81 St       488-0242-000       C-2, RB       RB         27       2234 S 81 St       477-0614-000       C-2, RB       RB         28       2316 S 81 St       488-0218-000       C-2, RB       RB         29       2237 S 80 St       477-0610-000       C-2, RB       RB         30       2323 S 80 St       477-0836-000       C-2, RB       RB         31       2240 S 80 St       477-0595-000       C-2, RB       RB         32       2233 S 79 St       477-0591-000       C-2, RB       RB         33       2240 S 79 St       477-0579-001       C-2, RB       RB         34       2241 S 78 St       477-0557-000       C-2, RB       RB         35       2236 S 78 St       477-0556-000       C-2, RB       RB         36       2240 S 78 ST       477-0550-001       C-2, RB       RB <td< td=""><td>20</td><td>2316 S 84 St</td><td>488-0373-001</td><td>C-2, RB</td><td>RB</td></td<>	20	2316 S 84 St	488-0373-001	C-2, RB	RB
23       2322-24 S 83 St       488-0344-001       C-2, RB       RB         24       2321 S 82 St       488-0327-000       C-2, RB       RB         25       2318-20 S 82 St       488-0242-001       C-2, RB       RB         26       2317 S 81 St       488-0261-000       C-2, RB       RB         27       2234 S 81 St       477-0614-000       C-2, RB       RB         28       2316 S 81 St       488-0218-000       C-2, RB       RB         29       2237 S 80 St       477-0610-000       C-2, RB       RB         30       2323 S 80 St       477-0595-000       C-2, RB       RB         31       2240 S 80 St       477-0595-000       C-2, RB       RB         32       2233 S 79 St       477-0591-000       C-2, RB       RB         33       2240 S 79 St       477-0579-001       C-2, RB       RB         34       2241 S 78 St       477-0576-000       C-2, RB       RB         35       2236 S 78 St       477-0556-000       C-2, RB       RB         36       2240 S 77 St       477-0550-001       C-2, RB       RB         37       7726 W Lincoln Ave       477-0550-001       C-2, RB       RB	21	2319-21 S 83 St	488-0352-000	C-2, RB	RB
24       2321 S 82 St       488-0327-000       C-2, RB       RB         25       2318-20 S 82 St       488-0242-001       C-2, RB       RB         26       2317 S 81 St       488-0261-000       C-2, RB       RB         27       2234 S 81 St       477-0614-000       C-2, RB       RB         28       2316 S 81 St       488-0218-000       C-2, RB       RB         29       2237 S 80 St       477-0610-000       C-2, RB       RB         30       2323 S 80 St       477-0595-000       C-2, RB       RB         31       2240 S 80 St       477-0595-000       C-2, RB       RB         32       2233 S 79 St       477-0591-000       C-2, RB       RB         33       2240 S 79 St       477-0576-000       C-2, RB       RB         34       2241 S 78 St       477-0576-000       C-2, RB       RB         35       2236 S 78 St       477-0556-000       C-2, RB       RB         36       2240 S 78 ST       477-0554-000       C-2, RB       RB         37       7726 W Lincoln Ave       477-0550-001       C-2, RB       RB         39       2233-35 S 77 St       477-0550-001       C-2, RB       RB	22	2312 S 83 St	488-0345-000	C-2, RB	RB
25       2318-20 S 82 St       488-0242-001       C-2, RB       RB         26       2317 S 81 St       488-0261-000       C-2, RB       RB         27       2234 S 81 St       477-0614-000       C-2, RB       RB         28       2316 S 81 St       488-0218-000       C-2, RB       RB         29       2237 S 80 St       477-0610-000       C-2, RB       RB         30       2323 S 80 St       477-0836-000       C-2, RB       RB         31       2240 S 80 St       477-0595-000       C-2, RB       RB         32       2233 S 79 St       477-0591-000       C-2, RB       RB         33       2240 S 79 St       477-0579-001       C-2, RB       RB         34       2241 S 78 St       477-0576-000       C-2, RB       RB         35       2236 S 78 St       477-0557-000       C-2, RB       RB         36       2240 S 78 ST       477-0554-000       C-2, RB       RB         37       7726 W Lincoln Ave       477-0553-000       C-2, RB       RB         39       2233-35 S 77 St       477-0550-001       C-2, RB       RB         40       2317 S 77 St       488-0046-000       C-2, RB       RB	23	2322-24 S 83 St	488-0344-001	C-2, RB	RB
26       2317 S 81 St       488-0261-000       C-2, RB       RB         27       2234 S 81 St       477-0614-000       C-2, RB       RB         28       2316 S 81 St       488-0218-000       C-2, RB       RB         29       2237 S 80 St       477-0610-000       C-2, RB       RB         30       2323 S 80 St       477-0836-000       C-2, RB       RB         31       2240 S 80 St       477-0595-000       C-2, RB       RB         32       2233 S 79 St       477-0591-000       C-2, RB       RB         33       2240 S 79 St       477-0579-001       C-2, RB       RB         34       2241 S 78 St       477-0576-000       C-2, RB       RB         35       2236 S 78 St       477-0557-000       C-2, RB       RB         36       2240 S 78 ST       477-0556-000       C-2, RB       RB         37       7726 W Lincoln Ave       477-0554-000       C-2, RB       RB         38       7718 W Lincoln Ave       477-0550-001       C-2, RB       RB         40       2317 S 77 St       488-0046-000       C-2, RB       RB         41       2232 S 77 St       477-0540-000       C-2, RB       RB	24	2321 S 82 St	488-0327-000	C-2, RB	RB
27       2234 S 81 St       477-0614-000       C-2, RB       RB         28       2316 S 81 St       488-0218-000       C-2, RB       RB         29       2237 S 80 St       477-0610-000       C-2, RB       RB         30       2323 S 80 St       477-0836-000       C-2, RB       RB         31       2240 S 80 St       477-0595-000       C-2, RB       RB         32       2233 S 79 St       477-0591-000       C-2, RB       RB         33       2240 S 79 St       477-0579-001       C-2, RB       RB         34       2241 S 78 St       477-0576-000       C-2, RB       RB         35       2236 S 78 St       477-0557-000       C-2, RB       RB         36       2240 S 78 ST       477-0556-000       C-2, RB       RB         37       7726 W Lincoln Ave       477-0554-000       C-2, RB       RB         38       7718 W Lincoln Ave       477-0550-001       C-2, RB       RB         40       2317 S 77 St       488-0046-000       C-2, RB       RB         41       2232 S 77 St       477-0540-000       C-2, RB       RB         42       2316 S 77 St       488-0025-000       C-2, RB       RB	25	2318-20 S 82 St	488-0242-001	C-2, RB	RB
28       2316 S 81 St       488-0218-000       C-2, RB       RB         29       2237 S 80 St       477-0610-000       C-2, RB       RB         30       2323 S 80 St       477-0836-000       C-2, RB       RB         31       2240 S 80 St       477-0595-000       C-2, RB       RB         32       2233 S 79 St       477-0591-000       C-2, RB       RB         33       2240 S 79 St       477-0579-001       C-2, RB       RB         34       2241 S 78 St       477-0576-000       C-2, RB       RB         35       2236 S 78 St       477-0557-000       C-2, RB       RB         36       2240 S 78 ST       477-0556-000       C-2, RB       RB         37       7726 W Lincoln Ave       477-0554-000       C-2, RB       RB         38       7718 W Lincoln Ave       477-0553-000       C-2, RB       RB         39       2233-35 S 77 St       477-0550-001       C-2, RB       RB         40       2317 S 77 St       488-0046-000       C-2, RB       RB         41       2232 S 77 St       477-0540-000       C-2, RB       RB         42       2316 S 77 St       488-0025-000       C-2, RB       RB	26	2317 S 81 St	488-0261-000	C-2, RB	RB
29       2237 S 80 St       477-0610-000       C-2, RB       RB         30       2323 S 80 St       477-0836-000       C-2, RB       RB         31       2240 S 80 St       477-0595-000       C-2, RB       RB         32       2233 S 79 St       477-0591-000       C-2, RB       RB         33       2240 S 79 St       477-0579-001       C-2, RB       RB         34       2241 S 78 St       477-0576-000       C-2, RB       RB         35       2236 S 78 St       477-0557-000       C-2, RB       RB         36       2240 S 78 ST       477-0556-000       C-2, RB       RB         37       7726 W Lincoln Ave       477-0554-000       C-2, RB       RB         38       7718 W Lincoln Ave       477-0550-001       C-2, RB       RB         40       2317 S 77 St       488-0046-000       C-2, RB       RB         41       2232 S 77 St       477-0540-000       C-2, RB       RB         42       2316 S 77 St       488-0025-000       C-2, RB       RB         43       2255-57 S 76 St       477-0820-000       C-2, RB       RB         44       2315 S 76 St       476-0660-000       C-2, RB       RB <td>27</td> <td>2234 S 81 St</td> <td>477-0614-000</td> <td>C-2, RB</td> <td>RB</td>	27	2234 S 81 St	477-0614-000	C-2, RB	RB
30	28	2316 S 81 St	488-0218-000	C-2, RB	RB
31       2240 S 80 St       477-0595-000       C-2, RB       RB         32       2233 S 79 St       477-0591-000       C-2, RB       RB         33       2240 S 79 St       477-0579-001       C-2, RB       RB         34       2241 S 78 St       477-0576-000       C-2, RB       RB         35       2236 S 78 St       477-0557-000       C-2, RB       RB         36       2240 S 78 ST       477-0556-000       C-2, RB       RB         37       7726 W Lincoln Ave       477-0554-000       C-2, RB       RB         38       7718 W Lincoln Ave       477-0553-000       C-2, RB       RB         39       2233-35 S 77 St       477-0550-001       C-2, RB       RB         40       2317 S 77 St       488-0046-000       C-2, RB       RB         41       2232 S 77 St       477-0540-000       C-2, RB       RB         42       2316 S 77 St       488-0025-000       C-2, RB       RB         43       2255-57 S 76 St       477-0820-000       C-2, RB       RB         44       2315 S 76 St       488-0002-003       C-2, RB       RB         45       2256 S 76 St       476-0660-000       C-2, RB       RB <td>29</td> <td>2237 S 80 St</td> <td>477-0610-000</td> <td>C-2, RB</td> <td>RB</td>	29	2237 S 80 St	477-0610-000	C-2, RB	RB
32       2233 S 79 St       477-0591-000       C-2, RB       RB         33       2240 S 79 St       477-0579-001       C-2, RB       RB         34       2241 S 78 St       477-0576-000       C-2, RB       RB         35       2236 S 78 St       477-0557-000       C-2, RB       RB         36       2240 S 78 ST       477-0556-000       C-2, RB       RB         37       7726 W Lincoln Ave       477-0554-000       C-2, RB       RB         38       7718 W Lincoln Ave       477-0553-000       C-2, RB       RB         39       2233-35 S 77 St       477-0550-001       C-2, RB       RB         40       2317 S 77 St       488-0046-000       C-2, RB       RB         41       2232 S 77 St       477-0540-000       C-2, RB       RB         42       2316 S 77 St       488-0025-000       C-2, RB       RB         43       2255-57 S 76 St       477-0820-000       C-2, RB       RB         44       2315 S 76 St       488-0002-003       C-2, RB       RB         45       2256 S 76 St       476-0660-000       C-2, RB       RB	30	2323 S 80 St	477-0836-000	C-2, RB	RB
33	31	2240 S 80 St	477-0595-000	C-2, RB	RB
34       2241 S 78 St       477-0576-000       C-2, RB       RB         35       2236 S 78 St       477-0557-000       C-2, RB       RB         36       2240 S 78 ST       477-0556-000       C-2, RB       RB         37       7726 W Lincoln Ave       477-0554-000       C-2, RB       RB         38       7718 W Lincoln Ave       477-0553-000       C-2, RB       RB         39       2233-35 S 77 St       477-0550-001       C-2, RB       RB         40       2317 S 77 St       488-0046-000       C-2, RB       RB         41       2232 S 77 St       477-0540-000       C-2, RB       RB         42       2316 S 77 St       488-0025-000       C-2, RB       RB         43       2255-57 S 76 St       477-0820-000       C-2, RB       RB         44       2315 S 76 St       488-0002-003       C-2, RB       RB         44       2315 S 76 St       476-0660-000       C-2, RB       RB	32	2233 S 79 St	477-0591-000	C-2, RB	RB
35       2236 S 78 St       477-0557-000       C-2, RB       RB         36       2240 S 78 ST       477-0556-000       C-2, RB       RB         37       7726 W Lincoln Ave       477-0554-000       C-2, RB       RB         38       7718 W Lincoln Ave       477-0553-000       C-2, RB       RB         39       2233-35 S 77 St       477-0550-001       C-2, RB       RB         40       2317 S 77 St       488-0046-000       C-2, RB       RB         41       2232 S 77 St       477-0540-000       C-2, RB       RB         42       2316 S 77 St       488-0025-000       C-2, RB       RB         43       2255-57 S 76 St       477-0820-000       C-2, RB       RB         44       2315 S 76 St       488-0002-003       C-2, RB       C-2         45       2256 S 76 St       476-0660-000       C-2, RB       RB	33	2240 S 79 St	477-0579-001	C-2, RB	RB
36       2240 S 78 ST       477-0556-000       C-2, RB       RB         37       7726 W Lincoln Ave       477-0554-000       C-2, RB       RB         38       7718 W Lincoln Ave       477-0553-000       C-2, RB       RB         39       2233-35 S 77 St       477-0550-001       C-2, RB       RB         40       2317 S 77 St       488-0046-000       C-2, RB       RB         41       2232 S 77 St       477-0540-000       C-2, RB       RB         42       2316 S 77 St       488-0025-000       C-2, RB       RB         43       2255-57 S 76 St       477-0820-000       C-2, RB       RB         44       2315 S 76 St       488-0002-003       C-2, RB       C-2         45       2256 S 76 St       476-0660-000       C-2, RB       RB	34	2241 S 78 St	477-0576-000	C-2, RB	RB
37       7726 W Lincoln Ave       477-0554-000       C-2, RB       RB         38       7718 W Lincoln Ave       477-0553-000       C-2, RB       RB         39       2233-35 S 77 St       477-0550-001       C-2, RB       RB         40       2317 S 77 St       488-0046-000       C-2, RB       RB         41       2232 S 77 St       477-0540-000       C-2, RB       RB         42       2316 S 77 St       488-0025-000       C-2, RB       RB         43       2255-57 S 76 St       477-0820-000       C-2, RB       RB         44       2315 S 76 St       488-0002-003       C-2, RB       C-2         45       2256 S 76 St       476-0660-000       C-2, RB       RB	35	2236 S 78 St	477-0557-000	C-2, RB	RB
38       7718 W Lincoln Ave       477-0553-000       C-2, RB       RB         39       2233-35 S 77 St       477-0550-001       C-2, RB       RB         40       2317 S 77 St       488-0046-000       C-2, RB       RB         41       2232 S 77 St       477-0540-000       C-2, RB       RB         42       2316 S 77 St       488-0025-000       C-2, RB       RB         43       2255-57 S 76 St       477-0820-000       C-2, RB       RB         44       2315 S 76 St       488-0002-003       C-2, RB       C-2         45       2256 S 76 St       476-0660-000       C-2, RB       RB	36	2240 S 78 ST	477-0556-000	C-2, RB	RB
39	37	7726 W Lincoln Ave	477-0554-000	C-2, RB	RB
40       2317 S 77 St       488-0046-000       C-2, RB       RB         41       2232 S 77 St       477-0540-000       C-2, RB       RB         42       2316 S 77 St       488-0025-000       C-2, RB       RB         43       2255-57 S 76 St       477-0820-000       C-2, RB       RB         44       2315 S 76 St       488-0002-003       C-2, RB       C-2         45       2256 S 76 St       476-0660-000       C-2, RB       RB	38	7718 W Lincoln Ave	477-0553-000	C-2, RB	RB
41       2232 S 77 St       477-0540-000       C-2, RB       RB         42       2316 S 77 St       488-0025-000       C-2, RB       RB         43       2255-57 S 76 St       477-0820-000       C-2, RB       RB         44       2315 S 76 St       488-0002-003       C-2, RB       C-2         45       2256 S 76 St       476-0660-000       C-2, RB       RB	39	2233-35 S 77 St	477-0550-001	C-2, RB	RB
42       2316 S 77 St       488-0025-000       C-2, RB       RB         43       2255-57 S 76 St       477-0820-000       C-2, RB       RB         44       2315 S 76 St       488-0002-003       C-2, RB       C-2         45       2256 S 76 St       476-0660-000       C-2, RB       RB	40	2317 S 77 St	488-0046-000	C-2, RB	RB
43       2255-57 S 76 St       477-0820-000       C-2, RB       RB         44       2315 S 76 St       488-0002-003       C-2, RB       C-2         45       2256 S 76 St       476-0660-000       C-2, RB       RB	41	2232 S 77 St	477-0540-000	C-2, RB	RB
44 2315 S 76 St 488-0002-003 C-2, RB C-2 45 2256 S 76 St 476-0660-000 C-2, RB RB	42	2316 S 77 St	488-0025-000	C-2, RB	RB
45 2256 S 76 St 476-0660-000 C-2, RB RB	43	2255-57 S 76 St	477-0820-000	C-2, RB	RB
· ·	44	2315 S 76 St	488-0002-003	C-2, RB	C-2
46 7530 W Lincoln Ave 476-0659-000 C-2, RB C-2			476-0660-000		
	46	7530 W Lincoln Ave	476-0659-000	C-2, RB	C-2

Map ID	Address	Taxkey	<b>Existing Zoning</b>	Proposed Zoning
47	2316 S 76 St	489-0361-001	C-2, RB	RB
48	2257 S 75 St	476-0655-000	C-2, RB	RB
49	2321 S 75 St	489-0335-000	C-2, RB	RB
50	2318 S 75 St	489-0330-000	C-2, RB	RB
51	2319 S 74 St	489-0307-000	C-2, RB	RB
52	2318 S 74 St	489-0299-000	C-2, RB	RB
53	2323 S 73 St	489-0278-000	C-2, RB	RB
54	2318 S 73 St	489-0270-002	C-2, RB	RB
55	2319 S 72 St	489-0246-000	C-2, RB	RB
EG	2307-2353 S 60 St & 6021-	490-0001-001		RC
56	6023 W Lincoln Ave	490-0001-001	C-2, RB	RC
57	5923 W Lincoln Ave	491-0148-000	C-2, RB	C-2
58	5909 W Lincoln Ave	491-0147-000	C-2, RB	C-2
59	5330 W Lincoln Ave	474-0012-000	C-2	M-1
60	5318 W Lincoln Ave	474-0011-001	M-1, C-2	M-1
61	5300 W Lincoln Ave	474-0010-002	M-1, C-2	M-1
62	52** W Lincoln Ave	474-0010-005	C-2	M-1
63	5132-5202 W Lincoln Ave	474-0008-003	M-1, C-2	M-1
64	5000-16 W Lincoln Ave	474-0007-003	M-1, C-2	M-1


## Nathan Hale







# 





# CITY OF WEST ALLIS NOTICE OF PUBLIC HEARING

Tuesday, October 18, 2022 7:00 p.m.

Angela and Anthony Hart 8733 W Lincoln Ave West Allis, WI 53227

NOTICE IS HEREBY GIVEN that the Common Council of the City of West Allis will conduct a public hearing on Tuesday October 18, 2022, at 7:00 P.M., or soon thereafter in the Common Council Chambers of West Allis City Hall, 7525 W. Greenfield Avenue, West Allis, Wisconsin on the:

Ordinance to amend section 19.01, the Official West Allis Zoning Map, for certain properties along the W. Lincoln Ave. corridor in alignment with the 2040 Comprehensive Plan.

Additional project information, comments or questions or concerns can be addressed by emailing <a href="mailto:planning@westalliswi.gov">planning@westalliswi.gov</a> or calling 414-302-8460.

You may express your opinion in writing to the <u>clerk@westalliswi.gov</u>, prior to the meeting, or in person at the public hearing at the above date, time and location.

Dated at West Allis, Wisconsin, this September 16 City Clerk PUBLISH: September 23, 2022 and September 30, 2022 O-2022-0145

#### NONDISCRIMINATION STATEMENT

The City of West Allis does not discriminate against individuals on the basis of race, color, religion, age, marital or veterans' status, sex, national origin, disability or any other legally protected status in the admission or access to, or treatment or employment in, its services, programs or activities.

#### AMERICANS WITH DISABILITIES ACT NOTICE

Upon reasonable notice, the City will furnish appropriate auxiliary aids and services, when necessary, to afford individuals with disabilities an equal opportunity to participate in and enjoy benefits of a service, program or activity provided by the City.

## LIMITED ENGLISH PROFICIENCY STATEMENT

It is the policy of the City of West Allis to provide language access services to populations of persons with Limited English Proficiency (LEP) who are eligible to be served or likely to be directly affected by our programs. Such services will be focused on providing meaningful access to our programs, services and/or benefits



September 16, 2022

RE: Ordinance to amend section 19.01, the Official West Allis Zoning Map, for certain properties along the W. Lincoln Ave. corridor in alignment with the 2040 Comprehensive Plan

Dear property owner,

This letter is an invitation to attend the public hearing regarding rezoning properties along the Lincoln Ave corridor. Your property has been identified as a potential candidate for rezoning by the City of West Allis Common Council.

Most proposed rezonings will change a property's zoning from "split" (ex: C-2 commercial and RB residential) to the most appropriate district of the two. Properties directly along Lincoln Ave will typically be adjusted to solely a commercial district while properties that are not directly along Lincoln Ave will typically be adjusted to a residential-only district.

The proposed zoning changes are intended to:

- 1. Eliminate split zoning (where a single property is in multiple zoning districts) to avoid confusion
- 2. Align the corridor's zoning with the 2040 Comprehensive Plan and Future Land Use Map
- 3. Encourage more organized and consistent development
- 4. Guide future development towards the City's vision of a vibrant, active, commercial and residential mixed-use corridor

## What this means for you

Zoning districts determine what uses are allowed and how a given property can be built upon. In most cases, rezoned properties will be unaffected. If rezoned, any existing uses will be allowed to continue to operate. Rezoning may impact what a property can be used for in the future and how new structures on the property can be built.

#### **Public Meeting Information**

**Location:** City Hall, 7525 W. Greenfield Ave.

Date: Tuesday, October 18

**Time:** 7:00 pm

If you have questions, please contact the Planning & Zoning office at <u>planning@westalliswi.gov</u>, or by calling Steve Schaer at (414) 302-8466 or Zac Roder at (414) 302-8465.

Steven J. Schaer, AICP

Manager, Planning & Zoning Office

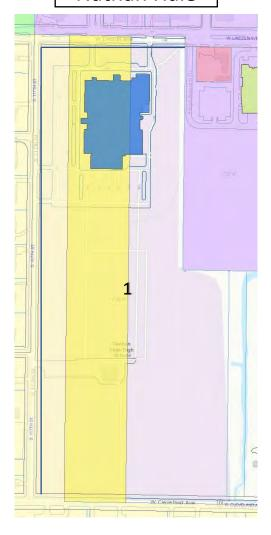
City of West Allis


# **Lincoln Ave Corridor Rezonings**


	Lilicolli A	o Cominadi	ixczoiiiig.	•
Map ID	Address	Taxkey	<b>Existing Zoning</b>	Proposed Zoning
1	11601 W Lincoln Ave - 2606-10 S 117 St	483-9999-002	RA-1, RA-3, RC	RC
2	9333 W Lincoln Ave	486-0012-001	RA-3, RC	C-2
3	2213 S 93 St	479-0775-000	C-2, RB	RB
4	2214 S 93 St	479-0802-000	C-2, RB	RB
5	2215 S 92 St	479-0796-000	C-2, RB	RB
6	9121-27 W Lincoln Ave	487-0091-000	C-2, RB	C-2
7	9105 W Lincoln Ave	487-0088-001	C-2, RB	C-2
8	8733 W Lincoln Ave	487-0011-000	C-2, RB	C-2
9	8727 W Lincoln Ave	487-0012-000	C-2, RB	C-2
10	8723 W Lincoln Ave	487-0013-000	C-2, RB	C-2
11	8717 W Lincoln Ave	487-0014-000	C-2, RB	C-2
12	87** W Lincoln Ave	487-0017-001	C-2, RB	C-2
13	2319 S 86 St	487-0023-003	C-2, RB	RB
14	2317 S 85 St	487-0028-001	C-2, RB	RB
15	8516 W Lincoln Ave	478-0493-001	C-2, RB	RC
16	2316 S 85 St	487-0003-003	C-2, RB	RB
17	8416-18 W Lincoln Ave	478-0490-000	C-2, RB	C-2
18	2237-39 S 84 St	478-0492-000	C-2, RB	C-2
19	2315 S 84 St	487-0004-001	C-2, RB	RB
20	2316 S 84 St	488-0373-001	C-2, RB	RB
21	2319-21 S 83 St	488-0352-000	C-2, RB	RB
22	2312 S 83 St	488-0345-000	C-2, RB	RB
23	2322-24 S 83 St	488-0344-001	C-2, RB	RB
24	2321 S 82 St	488-0327-000	C-2, RB	RB
25	2318-20 S 82 St	488-0242-001	C-2, RB	RB
26	2317 S 81 St	488-0261-000	C-2, RB	RB
27	2234 S 81 St	477-0614-000	C-2, RB	RB
28	2316 S 81 St	488-0218-000	C-2, RB	RB
29	2237 S 80 St	477-0610-000	C-2, RB	RB
30	2323 S 80 St	477-0836-000	C-2, RB	RB
31	2240 S 80 St	477-0595-000	C-2, RB	RB
32	2233 S 79 St	477-0591-000	C-2, RB	RB
33	2240 S 79 St	477-0579-001	C-2, RB	RB
34	2241 S 78 St	477-0576-000	C-2, RB	RB
35	2236 S 78 St	477-0557-000	C-2, RB	RB
36	2240 S 78 ST	477-0556-000	C-2, RB	RB
37	7726 W Lincoln Ave	477-0554-000	C-2, RB	RB
38	7718 W Lincoln Ave	477-0553-000	C-2, RB	RB
39	2233-35 S 77 St	477-0550-001	C-2, RB	RB
40	2317 S 77 St	488-0046-000	C-2, RB	RB
41	2232 S 77 St	477-0540-000	C-2, RB	RB
42	2316 S 77 St	488-0025-000	C-2, RB	RB
43	2255-57 S 76 St	477-0820-000	C-2, RB	RB
44	2315 S 76 St	488-0002-003	C-2, RB	C-2
45	2256 S 76 St	476-0660-000	C-2, RB	RB
46	7530 W Lincoln Ave	476-0659-000	C-2, RB	C-2

Map ID	Address	Taxkey	<b>Existing Zoning</b>	<b>Proposed Zoning</b>
47	2316 S 76 St	489-0361-001	C-2, RB	RB
48	2257 S 75 St	476-0655-000	C-2, RB	RB
49	2321 S 75 St	489-0335-000	C-2, RB	RB
50	2318 S 75 St	489-0330-000	C-2, RB	RB
51	2319 S 74 St	489-0307-000	C-2, RB	RB
52	2318 S 74 St	489-0299-000	C-2, RB	RB
53	2323 S 73 St	489-0278-000	C-2, RB	RB
54	2318 S 73 St	489-0270-002	C-2, RB	RB
55	2319 S 72 St	489-0246-000	C-2, RB	RB
EG	2307-2353 S 60 St & 6021-	400 0004 004	C 2 DD	DC
56	6023 W Lincoln Ave	490-0001-001	C-2, RB	RC
57	5923 W Lincoln Ave	491-0148-000	C-2, RB	C-2
58	5909 W Lincoln Ave	491-0147-000	C-2, RB	C-2
59	5330 W Lincoln Ave	474-0012-000	C-2	M-1
60	5318 W Lincoln Ave	474-0011-001	M-1, C-2	M-1
61	5300 W Lincoln Ave	474-0010-002	M-1, C-2	M-1
62	52** W Lincoln Ave	474-0010-005	C-2	M-1
63	5132-5202 W Lincoln Ave	474-0008-003	M-1, C-2	M-1
64	5000-16 W Lincoln Ave	474-0007-003	M-1, C-2	M-1

# Nathan Hale

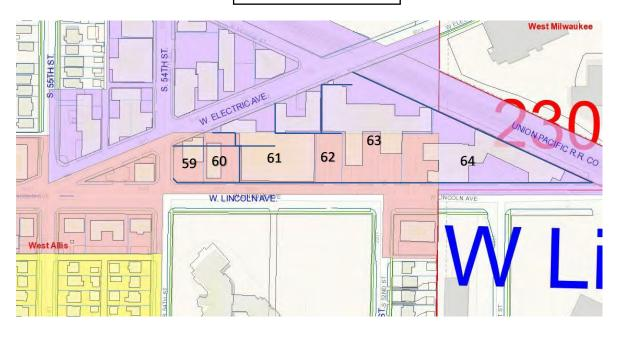






# 59-6000 Block







# CITY OF WEST ALLIS NOTICE OF PUBLIC HEARING

Tuesday, October 18, 2022 7:00 p.m.

Dale and Mary Kochanik 8727 W Lincoln Ave West Allis, WI 53227

NOTICE IS HEREBY GIVEN that the Common Council of the City of West Allis will conduct a public hearing on Tuesday October 18, 2022, at 7:00 P.M., or soon thereafter in the Common Council Chambers of West Allis City Hall, 7525 W. Greenfield Avenue, West Allis, Wisconsin on the:

Ordinance to amend section 19.01, the Official West Allis Zoning Map, for certain properties along the W. Lincoln Ave. corridor in alignment with the 2040 Comprehensive Plan.

Additional project information, comments or questions or concerns can be addressed by emailing <a href="mailto:planning@westalliswi.gov">planning@westalliswi.gov</a> or calling 414-302-8460.

You may express your opinion in writing to the <u>clerk@westalliswi.gov</u>, prior to the meeting, or in person at the public hearing at the above date, time and location.

Dated at West Allis, Wisconsin, this September 16 City Clerk PUBLISH: September 23, 2022 and September 30, 2022 O-2022-0145

#### NONDISCRIMINATION STATEMENT

The City of West Allis does not discriminate against individuals on the basis of race, color, religion, age, marital or veterans' status, sex, national origin, disability or any other legally protected status in the admission or access to, or treatment or employment in, its services, programs or activities.

#### AMERICANS WITH DISABILITIES ACT NOTICE

Upon reasonable notice, the City will furnish appropriate auxiliary aids and services, when necessary, to afford individuals with disabilities an equal opportunity to participate in and enjoy benefits of a service, program or activity provided by the City.

## LIMITED ENGLISH PROFICIENCY STATEMENT

It is the policy of the City of West Allis to provide language access services to populations of persons with Limited English Proficiency (LEP) who are eligible to be served or likely to be directly affected by our programs. Such services will be focused on providing meaningful access to our programs, services and/or benefits



September 16, 2022

RE: Ordinance to amend section 19.01, the Official West Allis Zoning Map, for certain properties along the W. Lincoln Ave. corridor in alignment with the 2040 Comprehensive Plan

Dear property owner,

This letter is an invitation to attend the public hearing regarding rezoning properties along the Lincoln Ave corridor. Your property has been identified as a potential candidate for rezoning by the City of West Allis Common Council.

Most proposed rezonings will change a property's zoning from "split" (ex: C-2 commercial and RB residential) to the most appropriate district of the two. Properties directly along Lincoln Ave will typically be adjusted to solely a commercial district while properties that are not directly along Lincoln Ave will typically be adjusted to a residential-only district.

The proposed zoning changes are intended to:

- 1. Eliminate split zoning (where a single property is in multiple zoning districts) to avoid confusion
- 2. Align the corridor's zoning with the 2040 Comprehensive Plan and Future Land Use Map
- 3. Encourage more organized and consistent development
- 4. Guide future development towards the City's vision of a vibrant, active, commercial and residential mixed-use corridor

## What this means for you

Zoning districts determine what uses are allowed and how a given property can be built upon. In most cases, rezoned properties will be unaffected. If rezoned, any existing uses will be allowed to continue to operate. Rezoning may impact what a property can be used for in the future and how new structures on the property can be built.

#### **Public Meeting Information**

**Location:** City Hall, 7525 W. Greenfield Ave.

**Date:** Tuesday, October 18

**Time:** 7:00 pm

If you have questions, please contact the Planning & Zoning office at <u>planning@westalliswi.gov</u>, or by calling Steve Schaer at (414) 302-8466 or Zac Roder at (414) 302-8465.

Steven J. Schaer, AICP

Manager, Planning & Zoning Office


City of West Allis

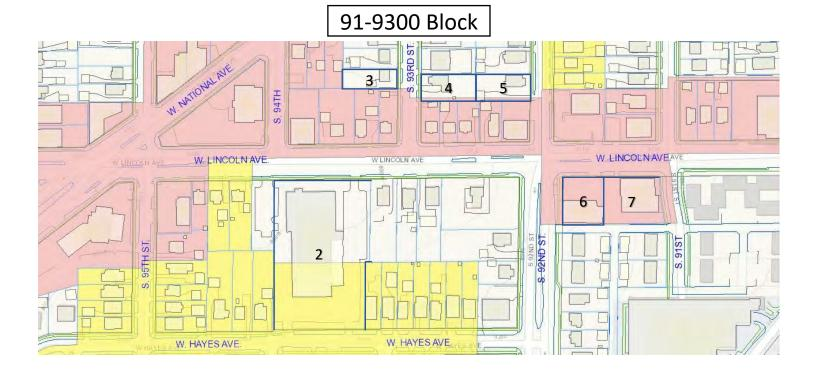
# **Lincoln Ave Corridor Rezonings**

	Lilicolli A	o Cominadi	ixczoiiiig.	•
Map ID	Address	Taxkey	<b>Existing Zoning</b>	Proposed Zoning
1	11601 W Lincoln Ave - 2606-10 S 117 St	483-9999-002	RA-1, RA-3, RC	RC
2	9333 W Lincoln Ave	486-0012-001	RA-3, RC	C-2
3	2213 S 93 St	479-0775-000	C-2, RB	RB
4	2214 S 93 St	479-0802-000	C-2, RB	RB
5	2215 S 92 St	479-0796-000	C-2, RB	RB
6	9121-27 W Lincoln Ave	487-0091-000	C-2, RB	C-2
7	9105 W Lincoln Ave	487-0088-001	C-2, RB	C-2
8	8733 W Lincoln Ave	487-0011-000	C-2, RB	C-2
9	8727 W Lincoln Ave	487-0012-000	C-2, RB	C-2
10	8723 W Lincoln Ave	487-0013-000	C-2, RB	C-2
11	8717 W Lincoln Ave	487-0014-000	C-2, RB	C-2
12	87** W Lincoln Ave	487-0017-001	C-2, RB	C-2
13	2319 S 86 St	487-0023-003	C-2, RB	RB
14	2317 S 85 St	487-0028-001	C-2, RB	RB
15	8516 W Lincoln Ave	478-0493-001	C-2, RB	RC
16	2316 S 85 St	487-0003-003	C-2, RB	RB
17	8416-18 W Lincoln Ave	478-0490-000	C-2, RB	C-2
18	2237-39 S 84 St	478-0492-000	C-2, RB	C-2
19	2315 S 84 St	487-0004-001	C-2, RB	RB
20	2316 S 84 St	488-0373-001	C-2, RB	RB
21	2319-21 S 83 St	488-0352-000	C-2, RB	RB
22	2312 S 83 St	488-0345-000	C-2, RB	RB
23	2322-24 S 83 St	488-0344-001	C-2, RB	RB
24	2321 S 82 St	488-0327-000	C-2, RB	RB
25	2318-20 S 82 St	488-0242-001	C-2, RB	RB
26	2317 S 81 St	488-0261-000	C-2, RB	RB
27	2234 S 81 St	477-0614-000	C-2, RB	RB
28	2316 S 81 St	488-0218-000	C-2, RB	RB
29	2237 S 80 St	477-0610-000	C-2, RB	RB
30	2323 S 80 St	477-0836-000	C-2, RB	RB
31	2240 S 80 St	477-0595-000	C-2, RB	RB
32	2233 S 79 St	477-0591-000	C-2, RB	RB
33	2240 S 79 St	477-0579-001	C-2, RB	RB
34	2241 S 78 St	477-0576-000	C-2, RB	RB
35	2236 S 78 St	477-0557-000	C-2, RB	RB
36	2240 S 78 ST	477-0556-000	C-2, RB	RB
37	7726 W Lincoln Ave	477-0554-000	C-2, RB	RB
38	7718 W Lincoln Ave	477-0553-000	C-2, RB	RB
39	2233-35 S 77 St	477-0550-001	C-2, RB	RB
40	2317 S 77 St	488-0046-000	C-2, RB	RB
41	2232 S 77 St	477-0540-000	C-2, RB	RB
42	2316 S 77 St	488-0025-000	C-2, RB	RB
43	2255-57 S 76 St	477-0820-000	C-2, RB	RB
44	2315 S 76 St	488-0002-003	C-2, RB	C-2
45	2256 S 76 St	476-0660-000	C-2, RB	RB
46	7530 W Lincoln Ave	476-0659-000	C-2, RB	C-2

Map ID	Address	Taxkey	<b>Existing Zoning</b>	<b>Proposed Zoning</b>
47	2316 S 76 St	489-0361-001	C-2, RB	RB
48	2257 S 75 St	476-0655-000	C-2, RB	RB
49	2321 S 75 St	489-0335-000	C-2, RB	RB
50	2318 S 75 St	489-0330-000	C-2, RB	RB
51	2319 S 74 St	489-0307-000	C-2, RB	RB
52	2318 S 74 St	489-0299-000	C-2, RB	RB
53	2323 S 73 St	489-0278-000	C-2, RB	RB
54	2318 S 73 St	489-0270-002	C-2, RB	RB
55	2319 S 72 St	489-0246-000	C-2, RB	RB
EG	2307-2353 S 60 St & 6021-	400 0004 004	C 2 DD	DC
56	6023 W Lincoln Ave	490-0001-001	C-2, RB	RC
57	5923 W Lincoln Ave	491-0148-000	C-2, RB	C-2
58	5909 W Lincoln Ave	491-0147-000	C-2, RB	C-2
59	5330 W Lincoln Ave	474-0012-000	C-2	M-1
60	5318 W Lincoln Ave	474-0011-001	M-1, C-2	M-1
61	5300 W Lincoln Ave	474-0010-002	M-1, C-2	M-1
62	52** W Lincoln Ave	474-0010-005	C-2	M-1
63	5132-5202 W Lincoln Ave	474-0008-003	M-1, C-2	M-1
64	5000-16 W Lincoln Ave	474-0007-003	M-1, C-2	M-1

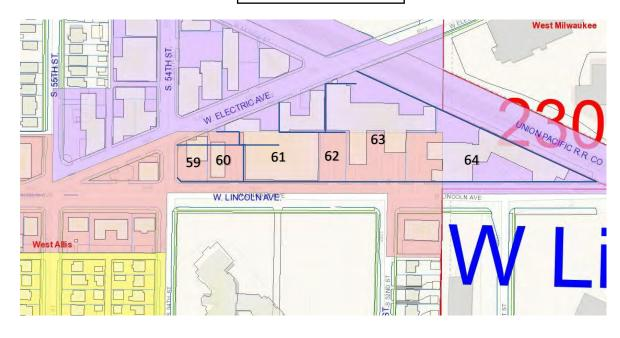
# Nathan Hale







# 59-6000 Block W. LINCOLNAVE. 57 58 18 00/29 8





Tuesday, October 18, 2022 7:00 p.m.

Bobby and David Reiswitz 8723 W Lincoln Ave West Allis, WI 53227

NOTICE IS HEREBY GIVEN that the Common Council of the City of West Allis will conduct a public hearing on Tuesday October 18, 2022, at 7:00 P.M., or soon thereafter in the Common Council Chambers of West Allis City Hall, 7525 W. Greenfield Avenue, West Allis, Wisconsin on the:

Ordinance to amend section 19.01, the Official West Allis Zoning Map, for certain properties along the W. Lincoln Ave. corridor in alignment with the 2040 Comprehensive Plan.

Additional project information, comments or questions or concerns can be addressed by emailing planning@westalliswi.gov or calling 414-302-8460.

You may express your opinion in writing to the <u>clerk@westalliswi.gov</u>, prior to the meeting, or in person at the public hearing at the above date, time and location.

Dated at West Allis, Wisconsin, this September 16 City Clerk PUBLISH: September 23, 2022 and September 30, 2022 O-2022-0145

### NONDISCRIMINATION STATEMENT

The City of West Allis does not discriminate against individuals on the basis of race, color, religion, age, marital or veterans' status, sex, national origin, disability or any other legally protected status in the admission or access to, or treatment or employment in, its services, programs or activities.

### AMERICANS WITH DISABILITIES ACT NOTICE

Upon reasonable notice, the City will furnish appropriate auxiliary aids and services, when necessary, to afford individuals with disabilities an equal opportunity to participate in and enjoy benefits of a service, program or activity provided by the City.

# LIMITED ENGLISH PROFICIENCY STATEMENT



September 16, 2022

RE: Ordinance to amend section 19.01, the Official West Allis Zoning Map, for certain properties along the W. Lincoln Ave. corridor in alignment with the 2040 Comprehensive Plan

Dear property owner,

This letter is an invitation to attend the public hearing regarding rezoning properties along the Lincoln Ave corridor. Your property has been identified as a potential candidate for rezoning by the City of West Allis Common Council.

Most proposed rezonings will change a property's zoning from "split" (ex: C-2 commercial and RB residential) to the most appropriate district of the two. Properties directly along Lincoln Ave will typically be adjusted to solely a commercial district while properties that are not directly along Lincoln Ave will typically be adjusted to a residential-only district.

The proposed zoning changes are intended to:

- 1. Eliminate split zoning (where a single property is in multiple zoning districts) to avoid confusion
- 2. Align the corridor's zoning with the 2040 Comprehensive Plan and Future Land Use Map
- 3. Encourage more organized and consistent development
- 4. Guide future development towards the City's vision of a vibrant, active, commercial and residential mixed-use corridor

# What this means for you

Zoning districts determine what uses are allowed and how a given property can be built upon. In most cases, rezoned properties will be unaffected. If rezoned, any existing uses will be allowed to continue to operate. Rezoning may impact what a property can be used for in the future and how new structures on the property can be built.

### **Public Meeting Information**

Location: City Hall, 7525 W. Greenfield Ave.

**Date:** Tuesday, October 18

**Time:** 7:00 pm

If you have questions, please contact the Planning & Zoning office at <u>planning@westalliswi.gov</u>, or by calling Steve Schaer at (414) 302-8466 or Zac Roder at (414) 302-8465.

Steven J. Schaer, AICP

Manager, Planning & Zoning Office

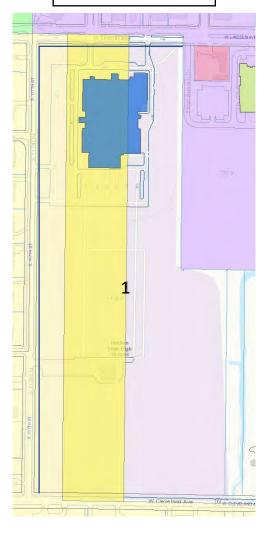
City of West Allis


# **Lincoln Ave Corridor Rezonings**

11601 W Lincoln Ave - 2606-10 S 117 St	Map ID	Address	Taxkey	Existing Zoning	
2005-105 T17 ST 2 9333 W Lincoln Ave 486-0012-001 RA-3, RC C-2 3 2213 S 93 St 479-0775-000 C-2, RB RB 4 2214 S 93 St 479-0802-000 C-2, RB RB 5 2215 S 92 St 479-096-000 C-2, RB RB 6 9121-27 W Lincoln Ave 487-0091-000 C-2, RB C-2 7 9105 W Lincoln Ave 487-0091-000 C-2, RB C-2 8 8733 W Lincoln Ave 487-0011-000 C-2, RB C-2 9 8727 W Lincoln Ave 487-0012-000 C-2, RB C-2 10 8723 W Lincoln Ave 487-0013-000 C-2, RB C-2 11 8717 W Lincoln Ave 487-0013-000 C-2, RB C-2 12 87** W Lincoln Ave 487-0017-001 C-2, RB C-2 13 2319 S 86 St 487-0023-003 C-2, RB RB 14 2317 S 85 St 487-0023-003 C-2, RB RB 15 8516 W Lincoln Ave 478-0493-001 C-2, RB RB 16 2316 S 85 St 487-003-003 C-2, RB RB 17 8416-18 W Lincoln Ave 478-0490-000 C-2, RB RB 18 2237-39 S 84 St 478-0492-000 C-2, RB RB 20 2316 S 84 St 487-0024-000 C-2, RB RB 21 2319-21 S 83 St 488-0352-000 C-2, RB RB 22 2312 S 83 St 488-0352-000 C-2, RB RB 23 2322-24 S 83 St 488-0352-000 C-2, RB RB 24 2321 S 82 St 488-0327-000 C-2, RB RB 25 2318-20 S 82 St 488-0345-000 C-2, RB RB 26 2317 S 81 St 488-0344-001 C-2, RB RB 27 2234 S 81 St 488-034-000 C-2, RB RB 28 2316 S 81 St 488-034-000 C-2, RB RB 29 2237 S 80 St 488-034-000 C-2, RB RB 20 2316 S 84 St 488-034-000 C-2, RB RB 21 2319-21 S 83 St 488-034-000 C-2, RB RB 24 2321 S 82 St 488-0327-000 C-2, RB RB 25 2318-20 S 82 St 488-0327-000 C-2, RB RB 26 2317 S 81 St 488-034-000 C-2, RB RB 27 2234 S 81 St 488-034-000 C-2, RB RB 28 236 S 81 St 488-034-000 C-2, RB RB 29 2237 S 80 St 477-0614-000 C-2, RB RB 30 2232 S 80 St 477-0636-000 C-2, RB RB 31 2240 S 80 St 477-0595-000 C-2, RB RB 32 2233 S 79 St 477-0556-000 C-2, RB RB 33 2240 S 78 St 477-0556-000 C-2, RB RB 34 2241 S 78 St 477-0556-000 C-2, RB RB 35 2236 S 76 St 477-0550-001 C-2, RB RB 36 2240 S 78 ST 477-0550-001 C-2, RB RB 37 7726 W Lincoln Ave 477-0550-000 C-2, RB RB 38 7718 W Lincoln Ave 477-0550-000 C-2, RB RB 39 2233-35 S 77 St 477-0550-000 C-2, RB RB 31 2240 S 78 St 477-0550-000 C-2, RB RB 31 2240 S 76 St 477-0550-000 C-2, RB RB 31 2255-57 S 76 St 477-0560-000 C-2, RB RB 34 2255-57 S 76 St	1	11601 W Lincoln Ave -	183 0000 003		PC
3	ı	2606-10 S 117 St	403-9999-002	NA-1, NA-3, NO	NO
4         2214 S 93 St         479-0802-000         C-2, RB         RB           5         2215 S 92 St         479-0796-000         C-2, RB         C-2           6         9121-27 W Lincoln Ave         487-0091-000         C-2, RB         C-2           7         9105 W Lincoln Ave         487-0011-000         C-2, RB         C-2           8         8733 W Lincoln Ave         487-0012-000         C-2, RB         C-2           9         8727 W Lincoln Ave         487-0013-000         C-2, RB         C-2           10         8723 W Lincoln Ave         487-0013-000         C-2, RB         C-2           11         8717 W Lincoln Ave         487-0014-000         C-2, RB         C-2           12         87** W Lincoln Ave         487-0023-003         C-2, RB         C-2           13         2319 S 86 St         487-0028-001         C-2, RB         RB           14         2317 S 85 St         487-0028-001         C-2, RB         RB           15         8516 W Lincoln Ave         478-0493-001         C-2, RB         RB           17         8416-18 W Lincoln Ave         478-0492-000         C-2, RB         RB           17         8416-18 W Lincoln Ave         478-0492-000		9333 W Lincoln Ave	486-0012-001	RA-3, RC	C-2
5         2215 S 92 St         479-0796-000         C-2, RB         RB           6         9121-27 W Lincoln Ave         487-0091-000         C-2, RB         C-2           7         9105 W Lincoln Ave         487-0010-000         C-2, RB         C-2           8         8733 W Lincoln Ave         487-0011-000         C-2, RB         C-2           9         8727 W Lincoln Ave         487-0013-000         C-2, RB         C-2           10         8723 W Lincoln Ave         487-0014-000         C-2, RB         C-2           11         8717 W Lincoln Ave         487-0014-000         C-2, RB         C-2           12         87** W Lincoln Ave         487-0023-003         C-2, RB         C-2           13         2319 S 86 St         487-0028-001         C-2, RB         RB           14         2317 S 85 St         487-0028-001         C-2, RB         RB           15         8516 W Lincoln Ave         478-0493-001         C-2, RB         RC           16         2316 S 85 St         487-0003-003         C-2, RB         RB           17         8416-18 W Lincoln Ave         478-0490-000         C-2, RB         C-2           18         22315 S 84 St         487-0001-000         C-2, RB	3	2213 S 93 St	479-0775-000	C-2, RB	RB
6 9121-27 W Lincoln Ave 487-0091-000 C-2, RB C-2 7 9105 W Lincoln Ave 487-0088-001 C-2, RB C-2 8 8733 W Lincoln Ave 487-0011-000 C-2, RB C-2 9 8727 W Lincoln Ave 487-0012-000 C-2, RB C-2 10 8723 W Lincoln Ave 487-0013-000 C-2, RB C-2 11 8717 W Lincoln Ave 487-0013-000 C-2, RB C-2 12 87** W Lincoln Ave 487-0017-001 C-2, RB C-2 13 2319 S 86 St 487-0023-003 C-2, RB RB 14 2317 S 85 St 487-0023-003 C-2, RB RB 15 8516 W Lincoln Ave 478-0493-001 C-2, RB RB 16 2316 S 85 St 487-003-003 C-2, RB RB 17 8416-18 W Lincoln Ave 478-0493-001 C-2, RB RB 17 8416-18 W Lincoln Ave 478-0490-000 C-2, RB RB 18 2237-39 S 84 St 478-0492-000 C-2, RB RB 20 2316 S 84 St 488-0373-001 C-2, RB RB 21 2319-21 S 83 St 488-0345-000 C-2, RB RB 22 2312 S 83 St 488-0345-000 C-2, RB RB 23 2322-24 S 83 St 488-0345-000 C-2, RB RB 24 2321 S 82 St 488-0344-001 C-2, RB RB 25 2318-20 S 82 St 488-0344-001 C-2, RB RB 26 2317 S 81 St 488-0241-000 C-2, RB RB 27 2234 S 81 St 488-0261-000 C-2, RB RB 28 2316 S 81 St 488-0261-000 C-2, RB RB 29 2237 S 80 St 477-0614-000 C-2, RB RB 29 2237 S 80 St 477-0636-000 C-2, RB RB 30 2323 S 80 St 477-0836-000 C-2, RB RB 31 2240 S 80 St 477-0836-000 C-2, RB RB 32 2233 S 79 St 477-0595-000 C-2, RB RB 33 2240 S 79 St 477-0595-000 C-2, RB RB 34 2241 S 78 St 477-0595-000 C-2, RB RB 35 2236 S 78 St 477-0595-000 C-2, RB RB 36 2240 S 79 St 477-0595-000 C-2, RB RB 37 7726 W Lincoln Ave 477-0554-000 C-2, RB RB 38 7718 W Lincoln Ave 477-0554-000 C-2, RB RB 39 2233 S S 77 St 477-0554-000 C-2, RB RB 40 2315 S 75 St 477-0540-000 C-2, RB RB 41 2232 S 77 St 477-0540-000 C-2, RB RB 42 2316 S 77 St 488-0025-000 C-2, RB RB 43 2255-57 S 76 St 477-0600-000 C-2, RB RB 44 2315 S 76 St 477-0600-000 C-2, RB RB 45 2256 S 76 St 477-0600-000 C-2, RB RB 46 2315 S 76 St 477-0600-000 C-2, RB RB 47 2236 S 77 St 477-0600-000 C-2, RB RB 48 2255-57 S 76 St 477-0600-000 C-2, RB RB 48 2255-57 S 76 St 477-0600-000 C-2, RB RB		2214 S 93 St	479-0802-000	C-2, RB	RB
7 9105 W Lincoln Ave 487-0088-001 C-2, RB C-2 8 8733 W Lincoln Ave 487-0011-000 C-2, RB C-2 9 8727 W Lincoln Ave 487-0013-000 C-2, RB C-2 10 8723 W Lincoln Ave 487-0013-000 C-2, RB C-2 11 8717 W Lincoln Ave 487-0013-000 C-2, RB C-2 12 87** W Lincoln Ave 487-0014-000 C-2, RB C-2 13 2319 S 86 St 487-0023-003 C-2, RB RB 14 2317 S 85 St 487-0028-001 C-2, RB RB 15 8516 W Lincoln Ave 478-0493-001 C-2, RB RB 16 2316 S 85 St 487-00208-001 C-2, RB RB 17 8416-18 W Lincoln Ave 478-0490-000 C-2, RB RB 18 2237-39 S 84 St 487-0004-001 C-2, RB RB 19 2315 S 84 St 487-0004-001 C-2, RB RB 20 2316 S 84 St 488-0373-001 C-2, RB RB 21 2319-21 S 83 St 488-0352-000 C-2, RB RB 22 2312 S 83 St 488-0352-000 C-2, RB RB 23 2322-24 S 83 St 488-0344-001 C-2, RB RB 24 2321 S 82 St 488-0344-001 C-2, RB RB 25 2318-20 S 82 St 488-0344-001 C-2, RB RB 26 2317 S 81 St 488-0344-001 C-2, RB RB 27 2234 S 81 St 488-0344-001 C-2, RB RB 28 23 2322-24 S 83 St 488-03404-001 C-2, RB RB 29 2312 S 82 St 488-0342-000 C-2, RB RB 20 2316 S 82 St 488-03404-001 C-2, RB RB 21 2319-21 S 83 St 488-0240-001 C-2, RB RB 22 2312 S 83 St 488-0344-001 C-2, RB RB 23 2322-24 S 83 St 488-0344-001 C-2, RB RB 24 2321 S 82 St 488-0344-001 C-2, RB RB 25 2318-20 S 82 St 488-0240-001 C-2, RB RB 26 2317 S 81 St 488-0240-001 C-2, RB RB 27 2234 S 81 St 488-0240-000 C-2, RB RB 28 2316 S 81 St 488-0240-000 C-2, RB RB 30 2323 S 80 St 477-0614-000 C-2, RB RB 31 2240 S 80 St 477-0595-000 C-2, RB RB 32 2233 S 80 St 477-0595-000 C-2, RB RB 33 2240 S 79 St 477-0595-000 C-2, RB RB 34 2241 S 78 St 477-0557-000 C-2, RB RB 35 2236 S 78 St 477-0557-000 C-2, RB RB 36 2240 S 78 ST 477-0556-000 C-2, RB RB 37 7726 W Lincoln Ave 477-0553-000 C-2, RB RB 38 7718 W Lincoln Ave 477-0550-000 C-2, RB RB 39 2233 S 80 St 477-0550-000 C-2, RB RB 40 2315 S 76 St 476-0660-000 C-2, RB RB 41 2232 S 77 St 488-0025-000 C-2, RB RB 42 2316 S 77 St 488-0025-000 C-2, RB RB 43 2255-57 S 76 St 476-0660-000 C-2, RB RB 44 2315 S 76 St 476-0660-000 C-2, RB RB	5	2215 S 92 St	479-0796-000	C-2, RB	RB
8 8733 W Lincoln Ave 487-0011-000 C-2, RB C-2 9 8727 W Lincoln Ave 487-0012-000 C-2, RB C-2 10 8723 W Lincoln Ave 487-0013-000 C-2, RB C-2 11 8717 W Lincoln Ave 487-0014-000 C-2, RB C-2 12 87** W Lincoln Ave 487-0014-001 C-2, RB C-2 13 2319 S 86 St 487-0028-003 C-2, RB RB 14 2317 S 85 St 487-0028-001 C-2, RB RB 15 8516 W Lincoln Ave 478-0493-001 C-2, RB RB 16 2316 S 85 St 487-0028-001 C-2, RB RB 17 8416-18 W Lincoln Ave 478-0493-001 C-2, RB RB 18 2237-39 S 84 St 487-0003-003 C-2, RB RB 19 2315 S 84 St 487-0004-000 C-2, RB C-2 19 2315 S 84 St 488-0492-000 C-2, RB RB 20 2316 S 84 St 488-0345-000 C-2, RB RB 21 2319-21 S 83 St 488-0345-000 C-2, RB RB 22 2312 S 83 St 488-0344-001 C-2, RB RB 23 2322-24 S 83 St 488-0344-001 C-2, RB RB 24 2321 S 82 St 488-0342-000 C-2, RB RB 25 2318-20 S 82 St 488-0342-000 C-2, RB RB 26 2317 S 81 St 488-0261-000 C-2, RB RB 27 2234 S 81 St 488-0261-000 C-2, RB RB 28 23 18 S 81 St 488-0261-000 C-2, RB RB 29 2237 S 80 St 477-0614-000 C-2, RB RB 30 2323 S 80 St 477-0614-000 C-2, RB RB 31 2240 S 80 St 477-0614-000 C-2, RB RB 32 2233 S 80 St 477-0614-000 C-2, RB RB 33 2220 S 82 St 488-0261-000 C-2, RB RB 34 2240 S 79 St 477-0595-000 C-2, RB RB 35 2233 S 79 St 477-0595-000 C-2, RB RB 36 2240 S 78 ST 477-0576-000 C-2, RB RB 37 7726 W Lincoln Ave 477-0556-000 C-2, RB RB 38 7718 W Lincoln Ave 477-0556-000 C-2, RB RB 39 2233-3 S 87 St 477-0556-000 C-2, RB RB 40 2317 S 77 St 488-0025-000 C-2, RB RB 41 2232 S 77 St 477-0550-000 C-2, RB RB 42 2231 S 77 St 488-0025-000 C-2, RB RB 43 2255-57 S 76 St 477-0550-000 C-2, RB RB 44 2315 S 76 St 477-0550-000 C-2, RB RB 45 2256 S 76 St 477-0560-000 C-2, RB RB 46 2255-57 S 76 St 477-0550-000 C-2, RB RB 47 2236 S 77 St 477-0550-000 C-2, RB RB 48 2255-57 S 76 St 477-0560-000 C-2, RB RB 48 2255-57 S 76 St 477-0560-000 C-2, RB RB 48 2255-57 S 76 St 477-0560-000 C-2, RB RB 49 2255-57 S 76 St 477-0560-000 C-2, RB RB 40 2316 S 77 St 488-0025-000 C-2, RB RB 41 2232 S 77 St 477-0560-000 C-2, RB RB 42 2316 S 77 St 488-0025-000 C-2, RB RB 43 2255-57 S 76 St 477-0560-000	6	9121-27 W Lincoln Ave	487-0091-000	C-2, RB	C-2
9 8727 W Lincoln Ave 487-0012-000 C-2, RB C-2 10 8723 W Lincoln Ave 487-0013-000 C-2, RB C-2 11 8717 W Lincoln Ave 487-0014-000 C-2, RB C-2 12 87** W Lincoln Ave 487-0017-001 C-2, RB C-2 13 2319 S 86 St 487-0023-003 C-2, RB RB 14 2317 S 85 St 487-0023-001 C-2, RB RB 15 8516 W Lincoln Ave 478-0493-001 C-2, RB RB 16 2316 S 85 St 487-0003-003 C-2, RB RB 17 8416-18 W Lincoln Ave 478-0493-001 C-2, RB RB 17 8416-18 W Lincoln Ave 478-0490-000 C-2, RB RB 19 2315 S 84 St 487-0004-001 C-2, RB RB 20 2316 S 84 St 488-0373-001 C-2, RB RB 21 2319-21 S 83 St 488-0352-000 C-2, RB RB 22 2312 S 83 St 488-0352-000 C-2, RB RB 23 2322-24 S 83 St 488-0352-000 C-2, RB RB 24 2321 S 82 St 488-0352-000 C-2, RB RB 25 2318-20 S 82 St 488-0327-000 C-2, RB RB 26 2317 S 81 St 488-0327-000 C-2, RB RB 27 2234 S 81 St 488-0327-000 C-2, RB RB 28 2318-20 S 82 St 488-0242-001 C-2, RB RB 29 2237 S 80 St 488-0242-001 C-2, RB RB 20 2316 S 81 St 488-0242-001 C-2, RB RB 21 2319-21 S 83 St 488-0242-001 C-2, RB RB 22 2312 S 83 St 488-0242-001 C-2, RB RB 23 2322-34 S 81 St 488-0240-000 C-2, RB RB 24 2321 S 81 St 488-0240-000 C-2, RB RB 25 2318-20 S 82 St 488-0240-000 C-2, RB RB 26 2317 S 81 St 488-0261-000 C-2, RB RB 27 2234 S 81 St 488-0261-000 C-2, RB RB 28 2316 S 81 St 488-0261-000 C-2, RB RB 29 2237 S 80 St 477-0610-000 C-2, RB RB 30 2323 S 80 St 477-0610-000 C-2, RB RB 31 2240 S 80 St 477-0690-000 C-2, RB RB 32 2223 S 79 St 477-0690-000 C-2, RB RB 33 2240 S 79 St 477-0590-000 C-2, RB RB 34 2241 S 78 St 477-0590-000 C-2, RB RB 35 2236 S 78 St 477-0590-000 C-2, RB RB 36 2240 S 79 St 477-0590-000 C-2, RB RB 37 7726 W Lincoln Ave 477-0550-000 C-2, RB RB 39 2233-S5 S 77 St 477-0550-000 C-2, RB RB 40 2315 S 76 St 478-0600-000 C-2, RB RB 41 2232 S 77 St 477-0560-000 C-2, RB RB 42 2316 S 77 St 477-0560-000 C-2, RB RB 43 2255-57 S 76 St 477-0600-000 C-2, RB RB 44 2315 S 76 St 478-0600-000 C-2, RB RB 44 2315 S 76 St 478-0600-000 C-2, RB RB 45 2256 S 76 St 476-0600-000 C-2, RB RB	7	9105 W Lincoln Ave	487-0088-001	C-2, RB	C-2
10 8723 W Lincoln Ave 487-0013-000 C-2, RB C-2 11 8717 W Lincoln Ave 487-0014-000 C-2, RB C-2 12 87** W Lincoln Ave 487-0017-001 C-2, RB C-2 13 2319 S 86 St 487-0023-003 C-2, RB RB 14 2317 S 85 St 487-0028-001 C-2, RB RB 15 8516 W Lincoln Ave 478-0493-001 C-2, RB RB 16 2316 S 85 St 487-003-003 C-2, RB RB 17 8416-18 W Lincoln Ave 478-0493-001 C-2, RB RB 17 8416-18 W Lincoln Ave 478-0493-000 C-2, RB C-2 18 2237-39 S 84 St 487-0004-000 C-2, RB RB 20 2316 S 84 St 487-0004-001 C-2, RB RB 21 2319-21 S 83 St 488-0352-000 C-2, RB RB 22 2312 S 83 St 488-0352-000 C-2, RB RB 23 2322-24 S 83 St 488-0345-000 C-2, RB RB 24 2321 S 82 St 488-0345-000 C-2, RB RB 25 2318-20 S 82 St 488-0345-000 C-2, RB RB 26 2317 S 81 St 488-0345-000 C-2, RB RB 27 2234 S 81 St 488-034001 C-2, RB RB 28 2316 S 81 St 488-0242-001 C-2, RB RB 29 2237 S 80 St 488-0242-001 C-2, RB RB 20 2316 S 84 St 488-0345-000 C-2, RB RB 21 2339-21 S 83 St 488-0345-000 C-2, RB RB 22 2318-20 S 82 St 488-0242-001 C-2, RB RB 23 2322-24 S 83 St 488-0242-001 C-2, RB RB 24 2321 S 81 St 488-0240-000 C-2, RB RB 25 2318-20 S 82 St 488-0240-000 C-2, RB RB 26 2317 S 81 St 488-0240-000 C-2, RB RB 27 2234 S 81 St 477-0614-000 C-2, RB RB 28 2316 S 81 St 477-0614-000 C-2, RB RB 30 2323 S 80 St 477-0610-000 C-2, RB RB 31 2240 S 80 St 477-0610-000 C-2, RB RB 32 2233 S 79 St 477-0610-000 C-2, RB RB 33 2240 S 79 St 477-06595-000 C-2, RB RB 34 2241 S 78 St 477-0595-000 C-2, RB RB 35 2236 S 78 St 477-0595-000 C-2, RB RB 36 2240 S 79 St 477-0595-000 C-2, RB RB 37 7726 W Lincoln Ave 477-0556-000 C-2, RB RB 38 7718 W Lincoln Ave 477-0556-000 C-2, RB RB 39 2233-35 S 77 St 477-0556-000 C-2, RB RB 40 2317 S 77 St 488-0046-000 C-2, RB RB 41 2232 S 77 St 477-0550-000 C-2, RB RB 42 2316 S 77 St 477-0550-000 C-2, RB RB 43 2255-57 S 76 St 477-06000 C-2, RB RB 44 2315 S 76 St 476-0660-000 C-2, RB RB 44 2315 S 76 St 476-0660-000 C-2, RB RB 44 2315 S 76 St 476-0660-000 C-2, RB RB	8	8733 W Lincoln Ave	487-0011-000	C-2, RB	C-2
11         8717 W Lincoln Ave         487-0014-000         C-2, RB         C-2           12         87** W Lincoln Ave         487-0017-001         C-2, RB         C-2           13         2319 S 86 St         487-0023-003         C-2, RB         RB           14         2317 S 85 St         487-0028-001         C-2, RB         RB           15         8516 W Lincoln Ave         478-0493-001         C-2, RB         RC           16         2316 S 85 St         487-0003-003         C-2, RB         RB           17         8416-18 W Lincoln Ave         478-0492-000         C-2, RB         C-2           18         2237-39 S 84 St         478-0492-000         C-2, RB         C-2           19         2315 S 84 St         487-0004-001         C-2, RB         RB           20         2316 S 84 St         488-0373-001         C-2, RB         RB           21         2319-21 S 83 St         488-0352-000         C-2, RB         RB           22         2312 S 83 St         488-0345-000         C-2, RB         RB           23         2322-24 S 83 St         488-0327-000         C-2, RB         RB           24         2321 S 82 St         488-0241-001         C-2, RB         RB <td>9</td> <td>8727 W Lincoln Ave</td> <td>487-0012-000</td> <td>C-2, RB</td> <td>C-2</td>	9	8727 W Lincoln Ave	487-0012-000	C-2, RB	C-2
12 87** W Lincoln Ave 487-0017-001 C-2, RB RB RB   13 2319 S 86 St 487-0023-003 C-2, RB RB   14 2317 S 85 St 487-0028-001 C-2, RB RB   15 8516 W Lincoln Ave 478-0493-001 C-2, RB RB   16 2316 S 85 St 487-0003-003 C-2, RB RB   17 8416-18 W Lincoln Ave 478-0490-000 C-2, RB C-2   18 2237-39 S 84 St 478-0492-000 C-2, RB C-2   19 2315 S 84 St 487-0004-001 C-2, RB RB   20 2316 S 84 St 487-0004-001 C-2, RB RB   20 2316 S 84 St 488-0373-001 C-2, RB RB   21 2319-21 S 83 St 488-0352-000 C-2, RB RB   22 2312 S 83 St 488-0345-000 C-2, RB RB   23 2322-24 S 83 St 488-0344-001 C-2, RB RB   24 2321 S 82 St 488-0344-001 C-2, RB RB   25 2318-20 S 82 St 488-0242-001 C-2, RB RB   26 2317 S 81 St 488-0242-001 C-2, RB RB   27 2234 S 81 St 488-0261-000 C-2, RB RB   28 2316 S 81 St 488-0261-000 C-2, RB RB   29 2237 S 80 St 477-0614-000 C-2, RB RB   29 2237 S 80 St 477-0614-000 C-2, RB RB   30 2323 S 80 St 477-0595-000 C-2, RB RB   31 2240 S 80 St 477-0595-000 C-2, RB RB   32 2233 S 79 St 477-0596-000 C-2, RB RB   33 2240 S 79 St 477-0576-000 C-2, RB RB   34 2241 S 78 St 477-0576-000 C-2, RB RB   35 2236 S 78 St 477-0579-001 C-2, RB RB   36 2240 S 78 ST 477-0576-000 C-2, RB RB   37 7726 W Lincoln Ave 477-0554-000 C-2, RB RB   38 7718 W Lincoln Ave 477-0553-000 C-2, RB RB   39 2233-35 S 77 St 477-0550-001 C-2, RB RB   40 22315 S 77 St 488-0025-000 C-2, RB RB   41 2232 S 77 St 488-0025-000 C-2, RB RB   42 2316 S 78 St 477-0550-001 C-2, RB RB   43 2255-57 S 76 St 477-0550-000 C-2, RB RB   44 2316 S 77 St 488-0025-000 C-2, RB RB   45 2256 S 76 St 476-0660-000 C-2, RB RB   46 2256 S 76 St 476-0660-000 C-2, RB RB   47 2256 S 76 St 476-0660-000 C-2, RB RB   48 2256 S 76 St 476-0660-000 C-2, RB RB   48 2256 S 76 St 476-0660-000 C-2, RB RB   48 2255-57 S 76 St 477-05000 C-2, RB RB   48 2255-57 S 76 St 477-05000 C-2, RB RB   48 2255-57 S 76 St 477-0560-000 C-2, RB RB   48 2255-57 S 76 St 477-0560-000 C-2, RB RB   48 2255-57 S 76 St 477-0560-000 C-2, RB RB   49 2255-57 S 76 St 477-0500-000 C-2, RB RB   40 2256 S 76 St 476-0660-000 C-2, RB RB   41	10	8723 W Lincoln Ave	487-0013-000	C-2, RB	C-2
13	11	8717 W Lincoln Ave	487-0014-000	C-2, RB	C-2
14       2317 S 85 St       487-0028-001       C-2, RB       RB         15       8516 W Lincoln Ave       478-0493-001       C-2, RB       RC         16       2316 S 85 St       487-0003-003       C-2, RB       RB         17       8416-18 W Lincoln Ave       478-0490-000       C-2, RB       C-2         18       2237-39 S 84 St       478-0492-000       C-2, RB       C-2         19       2315 S 84 St       487-0004-001       C-2, RB       RB         20       2316 S 84 St       488-0352-000       C-2, RB       RB         21       2319-21 S 83 St       488-0345-000       C-2, RB       RB         22       2312 S 83 St       488-0345-000       C-2, RB       RB         23       2322-24 S 83 St       488-0344-001       C-2, RB       RB         24       2321 S 82 St       488-0327-000       C-2, RB       RB         25       2318-20 S 82 St       488-0261-000       C-2, RB       RB         26       2317 S 81 St       488-0218-000       C-2, RB       RB         27       2234 S 81 St       477-0614-000       C-2, RB       RB         28       2316 S 81 St       488-0218-000       C-2, RB       RB     <	12	87** W Lincoln Ave	487-0017-001	C-2, RB	C-2
15         8516 W Lincoln Ave         478-0493-001         C-2, RB         RB           16         2316 S 85 St         487-0003-003         C-2, RB         RB           17         8416-18 W Lincoln Ave         478-0490-000         C-2, RB         C-2           18         2237-39 S 84 St         478-0492-000         C-2, RB         C-2           19         2315 S 84 St         487-0004-001         C-2, RB         RB           20         2316 S 84 St         488-0373-001         C-2, RB         RB           21         2319-21 S 83 St         488-0352-000         C-2, RB         RB           21         2319-21 S 83 St         488-0345-000         C-2, RB         RB           23         2322-24 S 83 St         488-0344-001         C-2, RB         RB           23         2322-24 S 83 St         488-0344-001         C-2, RB         RB           24         2321 S 82 St         488-0341-000         C-2, RB         RB           25         2318-20 S 82 St         488-0241-000         C-2, RB         RB           26         2317 S 81 St         477-0614-000         C-2, RB         RB           27         2234 S 80 St         477-05900         C-2, RB         RB </td <td>13</td> <td>2319 S 86 St</td> <td>487-0023-003</td> <td>C-2, RB</td> <td>RB</td>	13	2319 S 86 St	487-0023-003	C-2, RB	RB
16       2316 S 85 St       487-0003-003       C-2, RB       RB         17       8416-18 W Lincoln Ave       478-0490-000       C-2, RB       C-2         18       2237-39 S 84 St       478-0492-000       C-2, RB       C-2         19       2315 S 84 St       487-0004-001       C-2, RB       RB         20       2316 S 84 St       488-0373-001       C-2, RB       RB         21       2319-21 S 83 St       488-0352-000       C-2, RB       RB         22       2312 S 83 St       488-0345-000       C-2, RB       RB         23       2322-24 S 83 St       488-0344-001       C-2, RB       RB         24       2321 S 82 St       488-0344-001       C-2, RB       RB         25       2318-20 S 82 St       488-0242-001       C-2, RB       RB         26       2317 S 81 St       488-0218-000       C-2, RB       RB         27       2234 S 81 St       488-0218-000       C-2, RB       RB         28       2316 S 81 St       477-0614-000       C-2, RB       RB         30       2323 S 80 St       477-0595-000       C-2, RB       RB         31       2240 S 79 St       477-0599-001       C-2, RB       RB	14	2317 S 85 St	487-0028-001	C-2, RB	RB
17       8416-18 W Lincoln Ave       478-0490-000       C-2, RB       C-2         18       2237-39 S 84 St       478-0492-000       C-2, RB       C-2         19       2315 S 84 St       487-0004-001       C-2, RB       RB         20       2316 S 84 St       488-0373-001       C-2, RB       RB         21       2319-21 S 83 St       488-0352-000       C-2, RB       RB         22       2312 S 83 St       488-0345-000       C-2, RB       RB         23       2322-24 S 83 St       488-0345-000       C-2, RB       RB         24       2321 S 82 St       488-0327-000       C-2, RB       RB         25       2318-20 S 82 St       488-0221-000       C-2, RB       RB         26       2317 S 81 St       488-0221-000       C-2, RB       RB         27       2234 S 81 St       477-0614-000       C-2, RB       RB         28       2316 S 81 St       477-0510-000       C-2, RB       RB         30       2323 S 80 St       477-0595-000       C-2, RB       RB         31       2240 S 80 St       477-0595-000       C-2, RB       RB         32       2233 S 79 St       477-0570-000       C-2, RB       RB	15	8516 W Lincoln Ave	478-0493-001	C-2, RB	RC
18       2237-39 S 84 St       478-0492-000       C-2, RB       C-2         19       2315 S 84 St       487-0004-001       C-2, RB       RB         20       2316 S 84 St       488-0373-001       C-2, RB       RB         21       2319-21 S 83 St       488-0352-000       C-2, RB       RB         22       2312 S 83 St       488-0345-000       C-2, RB       RB         23       2322-24 S 83 St       488-0344-001       C-2, RB       RB         24       2321 S 82 St       488-0327-000       C-2, RB       RB         25       2318-20 S 82 St       488-0242-001       C-2, RB       RB         26       2317 S 81 St       488-0261-000       C-2, RB       RB         27       2234 S 81 St       488-0218-000       C-2, RB       RB         28       2316 S 81 St       488-0218-000       C-2, RB       RB         29       2237 S 80 St       477-0614-000       C-2, RB       RB         30       2323 S 80 St       477-0595-000       C-2, RB       RB         31       2240 S 80 St       477-0595-000       C-2, RB       RB         32       2233 S 79 St       477-0579-001       C-2, RB       RB	16	2316 S 85 St	487-0003-003	C-2, RB	RB
18       2237-39 S 84 St       478-0492-000       C-2, RB       C-2         19       2315 S 84 St       487-0004-001       C-2, RB       RB         20       2316 S 84 St       488-0373-001       C-2, RB       RB         21       2319-21 S 83 St       488-0352-000       C-2, RB       RB         22       2312 S 83 St       488-0345-000       C-2, RB       RB         23       2322-24 S 83 St       488-0347-000       C-2, RB       RB         24       2321 S 82 St       488-0327-000       C-2, RB       RB         25       2318-20 S 82 St       488-0242-001       C-2, RB       RB         26       2317 S 81 St       488-0261-000       C-2, RB       RB         27       2234 S 81 St       488-0218-000       C-2, RB       RB         28       2316 S 81 St       488-0218-000       C-2, RB       RB         29       2237 S 80 St       477-0610-000       C-2, RB       RB         30       2323 S 80 St       477-0595-000       C-2, RB       RB         31       2240 S 80 St       477-0595-000       C-2, RB       RB         32       2233 S 79 St       477-0576-000       C-2, RB       RB	17	8416-18 W Lincoln Ave	478-0490-000	C-2, RB	C-2
20	18	2237-39 S 84 St	478-0492-000		C-2
21	19	2315 S 84 St	487-0004-001	C-2, RB	RB
22       2312 S 83 St       488-0345-000       C-2, RB       RB         23       2322-24 S 83 St       488-0344-001       C-2, RB       RB         24       2321 S 82 St       488-0327-000       C-2, RB       RB         25       2318-20 S 82 St       488-0242-001       C-2, RB       RB         26       2317 S 81 St       488-0242-000       C-2, RB       RB         27       2234 S 81 St       477-0614-000       C-2, RB       RB         28       2316 S 81 St       488-0218-000       C-2, RB       RB         29       2237 S 80 St       477-0610-000       C-2, RB       RB         30       2323 S 80 St       477-0836-000       C-2, RB       RB         31       2240 S 80 St       477-0595-000       C-2, RB       RB         32       2233 S 79 St       477-0591-000       C-2, RB       RB         33       2240 S 79 St       477-0579-001       C-2, RB       RB         34       2241 S 78 St       477-0557-000       C-2, RB       RB         35       2236 S 78 St       477-0556-000       C-2, RB       RB         36       2240 S 78 ST       477-0550-001       C-2, RB       RB <td< td=""><td>20</td><td>2316 S 84 St</td><td>488-0373-001</td><td>C-2, RB</td><td>RB</td></td<>	20	2316 S 84 St	488-0373-001	C-2, RB	RB
23       2322-24 S 83 St       488-0344-001       C-2, RB       RB         24       2321 S 82 St       488-0327-000       C-2, RB       RB         25       2318-20 S 82 St       488-0242-001       C-2, RB       RB         26       2317 S 81 St       488-0261-000       C-2, RB       RB         27       2234 S 81 St       477-0614-000       C-2, RB       RB         28       2316 S 81 St       488-0218-000       C-2, RB       RB         29       2237 S 80 St       477-0610-000       C-2, RB       RB         30       2323 S 80 St       477-0595-000       C-2, RB       RB         31       2240 S 80 St       477-0595-000       C-2, RB       RB         32       2233 S 79 St       477-0591-000       C-2, RB       RB         33       2240 S 79 St       477-0579-001       C-2, RB       RB         34       2241 S 78 St       477-0576-000       C-2, RB       RB         35       2236 S 78 St       477-0556-000       C-2, RB       RB         36       2240 S 77 St       477-0550-001       C-2, RB       RB         37       7726 W Lincoln Ave       477-0550-001       C-2, RB       RB	21	2319-21 S 83 St	488-0352-000	C-2, RB	RB
24       2321 S 82 St       488-0327-000       C-2, RB       RB         25       2318-20 S 82 St       488-0242-001       C-2, RB       RB         26       2317 S 81 St       488-0261-000       C-2, RB       RB         27       2234 S 81 St       477-0614-000       C-2, RB       RB         28       2316 S 81 St       488-0218-000       C-2, RB       RB         29       2237 S 80 St       477-0610-000       C-2, RB       RB         30       2323 S 80 St       477-0595-000       C-2, RB       RB         31       2240 S 80 St       477-0595-000       C-2, RB       RB         32       2233 S 79 St       477-0591-000       C-2, RB       RB         33       2240 S 79 St       477-0576-000       C-2, RB       RB         34       2241 S 78 St       477-0576-000       C-2, RB       RB         35       2236 S 78 St       477-0556-000       C-2, RB       RB         36       2240 S 78 ST       477-0554-000       C-2, RB       RB         37       7726 W Lincoln Ave       477-0550-001       C-2, RB       RB         39       2233-35 S 77 St       477-0550-001       C-2, RB       RB	22	2312 S 83 St	488-0345-000	C-2, RB	RB
25       2318-20 S 82 St       488-0242-001       C-2, RB       RB         26       2317 S 81 St       488-0261-000       C-2, RB       RB         27       2234 S 81 St       477-0614-000       C-2, RB       RB         28       2316 S 81 St       488-0218-000       C-2, RB       RB         29       2237 S 80 St       477-0610-000       C-2, RB       RB         30       2323 S 80 St       477-0836-000       C-2, RB       RB         31       2240 S 80 St       477-0595-000       C-2, RB       RB         32       2233 S 79 St       477-0591-000       C-2, RB       RB         33       2240 S 79 St       477-0579-001       C-2, RB       RB         34       2241 S 78 St       477-0576-000       C-2, RB       RB         35       2236 S 78 St       477-0557-000       C-2, RB       RB         36       2240 S 78 ST       477-0554-000       C-2, RB       RB         37       7726 W Lincoln Ave       477-0553-000       C-2, RB       RB         39       2233-35 S 77 St       477-0550-001       C-2, RB       RB         40       2317 S 77 St       488-0046-000       C-2, RB       RB	23	2322-24 S 83 St	488-0344-001	C-2, RB	RB
26       2317 S 81 St       488-0261-000       C-2, RB       RB         27       2234 S 81 St       477-0614-000       C-2, RB       RB         28       2316 S 81 St       488-0218-000       C-2, RB       RB         29       2237 S 80 St       477-0610-000       C-2, RB       RB         30       2323 S 80 St       477-0836-000       C-2, RB       RB         31       2240 S 80 St       477-0595-000       C-2, RB       RB         32       2233 S 79 St       477-0591-000       C-2, RB       RB         33       2240 S 79 St       477-0579-001       C-2, RB       RB         34       2241 S 78 St       477-0576-000       C-2, RB       RB         35       2236 S 78 St       477-0557-000       C-2, RB       RB         36       2240 S 78 ST       477-0556-000       C-2, RB       RB         37       7726 W Lincoln Ave       477-0554-000       C-2, RB       RB         38       7718 W Lincoln Ave       477-0550-001       C-2, RB       RB         40       2317 S 77 St       488-0046-000       C-2, RB       RB         41       2232 S 77 St       477-0540-000       C-2, RB       RB	24	2321 S 82 St	488-0327-000	C-2, RB	RB
27       2234 S 81 St       477-0614-000       C-2, RB       RB         28       2316 S 81 St       488-0218-000       C-2, RB       RB         29       2237 S 80 St       477-0610-000       C-2, RB       RB         30       2323 S 80 St       477-0836-000       C-2, RB       RB         31       2240 S 80 St       477-0595-000       C-2, RB       RB         32       2233 S 79 St       477-0591-000       C-2, RB       RB         33       2240 S 79 St       477-0579-001       C-2, RB       RB         34       2241 S 78 St       477-0576-000       C-2, RB       RB         35       2236 S 78 St       477-0557-000       C-2, RB       RB         36       2240 S 78 ST       477-0556-000       C-2, RB       RB         37       7726 W Lincoln Ave       477-0554-000       C-2, RB       RB         38       7718 W Lincoln Ave       477-0550-001       C-2, RB       RB         40       2317 S 77 St       488-0046-000       C-2, RB       RB         41       2232 S 77 St       477-0540-000       C-2, RB       RB         42       2316 S 77 St       488-0025-000       C-2, RB       RB	25	2318-20 S 82 St	488-0242-001	C-2, RB	RB
28       2316 S 81 St       488-0218-000       C-2, RB       RB         29       2237 S 80 St       477-0610-000       C-2, RB       RB         30       2323 S 80 St       477-0836-000       C-2, RB       RB         31       2240 S 80 St       477-0595-000       C-2, RB       RB         32       2233 S 79 St       477-0591-000       C-2, RB       RB         33       2240 S 79 St       477-0579-001       C-2, RB       RB         34       2241 S 78 St       477-0576-000       C-2, RB       RB         35       2236 S 78 St       477-0557-000       C-2, RB       RB         36       2240 S 78 ST       477-0556-000       C-2, RB       RB         37       7726 W Lincoln Ave       477-0554-000       C-2, RB       RB         38       7718 W Lincoln Ave       477-0553-000       C-2, RB       RB         39       2233-35 S 77 St       477-0550-001       C-2, RB       RB         40       2317 S 77 St       488-0046-000       C-2, RB       RB         41       2232 S 77 St       477-0540-000       C-2, RB       RB         42       2316 S 77 St       488-0025-000       C-2, RB       RB	26	2317 S 81 St	488-0261-000	C-2, RB	RB
29       2237 S 80 St       477-0610-000       C-2, RB       RB         30       2323 S 80 St       477-0836-000       C-2, RB       RB         31       2240 S 80 St       477-0595-000       C-2, RB       RB         32       2233 S 79 St       477-0591-000       C-2, RB       RB         33       2240 S 79 St       477-0579-001       C-2, RB       RB         34       2241 S 78 St       477-0576-000       C-2, RB       RB         35       2236 S 78 St       477-0557-000       C-2, RB       RB         36       2240 S 78 ST       477-0556-000       C-2, RB       RB         37       7726 W Lincoln Ave       477-0554-000       C-2, RB       RB         38       7718 W Lincoln Ave       477-0550-001       C-2, RB       RB         40       2317 S 77 St       488-0046-000       C-2, RB       RB         41       2232 S 77 St       477-0540-000       C-2, RB       RB         42       2316 S 77 St       488-0025-000       C-2, RB       RB         43       2255-57 S 76 St       477-0820-000       C-2, RB       RB         44       2315 S 76 St       476-0660-000       C-2, RB       RB <td>27</td> <td>2234 S 81 St</td> <td>477-0614-000</td> <td>C-2, RB</td> <td>RB</td>	27	2234 S 81 St	477-0614-000	C-2, RB	RB
30	28	2316 S 81 St	488-0218-000	C-2, RB	RB
31       2240 S 80 St       477-0595-000       C-2, RB       RB         32       2233 S 79 St       477-0591-000       C-2, RB       RB         33       2240 S 79 St       477-0579-001       C-2, RB       RB         34       2241 S 78 St       477-0576-000       C-2, RB       RB         35       2236 S 78 St       477-0557-000       C-2, RB       RB         36       2240 S 78 ST       477-0556-000       C-2, RB       RB         37       7726 W Lincoln Ave       477-0554-000       C-2, RB       RB         38       7718 W Lincoln Ave       477-0553-000       C-2, RB       RB         39       2233-35 S 77 St       477-0550-001       C-2, RB       RB         40       2317 S 77 St       488-0046-000       C-2, RB       RB         41       2232 S 77 St       477-0540-000       C-2, RB       RB         42       2316 S 77 St       488-0025-000       C-2, RB       RB         43       2255-57 S 76 St       477-0820-000       C-2, RB       RB         44       2315 S 76 St       488-0002-003       C-2, RB       RB         45       2256 S 76 St       476-0660-000       C-2, RB       RB <td>29</td> <td>2237 S 80 St</td> <td>477-0610-000</td> <td>C-2, RB</td> <td>RB</td>	29	2237 S 80 St	477-0610-000	C-2, RB	RB
32       2233 S 79 St       477-0591-000       C-2, RB       RB         33       2240 S 79 St       477-0579-001       C-2, RB       RB         34       2241 S 78 St       477-0576-000       C-2, RB       RB         35       2236 S 78 St       477-0557-000       C-2, RB       RB         36       2240 S 78 ST       477-0556-000       C-2, RB       RB         37       7726 W Lincoln Ave       477-0554-000       C-2, RB       RB         38       7718 W Lincoln Ave       477-0553-000       C-2, RB       RB         39       2233-35 S 77 St       477-0550-001       C-2, RB       RB         40       2317 S 77 St       488-0046-000       C-2, RB       RB         41       2232 S 77 St       477-0540-000       C-2, RB       RB         42       2316 S 77 St       488-0025-000       C-2, RB       RB         43       2255-57 S 76 St       477-0820-000       C-2, RB       RB         44       2315 S 76 St       488-0002-003       C-2, RB       RB         45       2256 S 76 St       476-0660-000       C-2, RB       RB	30	2323 S 80 St	477-0836-000	C-2, RB	RB
33	31	2240 S 80 St	477-0595-000	C-2, RB	RB
34       2241 S 78 St       477-0576-000       C-2, RB       RB         35       2236 S 78 St       477-0557-000       C-2, RB       RB         36       2240 S 78 ST       477-0556-000       C-2, RB       RB         37       7726 W Lincoln Ave       477-0554-000       C-2, RB       RB         38       7718 W Lincoln Ave       477-0553-000       C-2, RB       RB         39       2233-35 S 77 St       477-0550-001       C-2, RB       RB         40       2317 S 77 St       488-0046-000       C-2, RB       RB         41       2232 S 77 St       477-0540-000       C-2, RB       RB         42       2316 S 77 St       488-0025-000       C-2, RB       RB         43       2255-57 S 76 St       477-0820-000       C-2, RB       RB         44       2315 S 76 St       488-0002-003       C-2, RB       RB         44       2315 S 76 St       476-0660-000       C-2, RB       RB	32	2233 S 79 St	477-0591-000	C-2, RB	RB
35       2236 S 78 St       477-0557-000       C-2, RB       RB         36       2240 S 78 ST       477-0556-000       C-2, RB       RB         37       7726 W Lincoln Ave       477-0554-000       C-2, RB       RB         38       7718 W Lincoln Ave       477-0553-000       C-2, RB       RB         39       2233-35 S 77 St       477-0550-001       C-2, RB       RB         40       2317 S 77 St       488-0046-000       C-2, RB       RB         41       2232 S 77 St       477-0540-000       C-2, RB       RB         42       2316 S 77 St       488-0025-000       C-2, RB       RB         43       2255-57 S 76 St       477-0820-000       C-2, RB       RB         44       2315 S 76 St       488-0002-003       C-2, RB       C-2         45       2256 S 76 St       476-0660-000       C-2, RB       RB	33	2240 S 79 St	477-0579-001	C-2, RB	RB
36       2240 S 78 ST       477-0556-000       C-2, RB       RB         37       7726 W Lincoln Ave       477-0554-000       C-2, RB       RB         38       7718 W Lincoln Ave       477-0553-000       C-2, RB       RB         39       2233-35 S 77 St       477-0550-001       C-2, RB       RB         40       2317 S 77 St       488-0046-000       C-2, RB       RB         41       2232 S 77 St       477-0540-000       C-2, RB       RB         42       2316 S 77 St       488-0025-000       C-2, RB       RB         43       2255-57 S 76 St       477-0820-000       C-2, RB       RB         44       2315 S 76 St       488-0002-003       C-2, RB       C-2         45       2256 S 76 St       476-0660-000       C-2, RB       RB	34	2241 S 78 St	477-0576-000	C-2, RB	RB
37       7726 W Lincoln Ave       477-0554-000       C-2, RB       RB         38       7718 W Lincoln Ave       477-0553-000       C-2, RB       RB         39       2233-35 S 77 St       477-0550-001       C-2, RB       RB         40       2317 S 77 St       488-0046-000       C-2, RB       RB         41       2232 S 77 St       477-0540-000       C-2, RB       RB         42       2316 S 77 St       488-0025-000       C-2, RB       RB         43       2255-57 S 76 St       477-0820-000       C-2, RB       RB         44       2315 S 76 St       488-0002-003       C-2, RB       C-2         45       2256 S 76 St       476-0660-000       C-2, RB       RB	35	2236 S 78 St	477-0557-000	C-2, RB	RB
38       7718 W Lincoln Ave       477-0553-000       C-2, RB       RB         39       2233-35 S 77 St       477-0550-001       C-2, RB       RB         40       2317 S 77 St       488-0046-000       C-2, RB       RB         41       2232 S 77 St       477-0540-000       C-2, RB       RB         42       2316 S 77 St       488-0025-000       C-2, RB       RB         43       2255-57 S 76 St       477-0820-000       C-2, RB       RB         44       2315 S 76 St       488-0002-003       C-2, RB       C-2         45       2256 S 76 St       476-0660-000       C-2, RB       RB	36	2240 S 78 ST	477-0556-000	C-2, RB	RB
39	37	7726 W Lincoln Ave	477-0554-000	C-2, RB	RB
40       2317 S 77 St       488-0046-000       C-2, RB       RB         41       2232 S 77 St       477-0540-000       C-2, RB       RB         42       2316 S 77 St       488-0025-000       C-2, RB       RB         43       2255-57 S 76 St       477-0820-000       C-2, RB       RB         44       2315 S 76 St       488-0002-003       C-2, RB       C-2         45       2256 S 76 St       476-0660-000       C-2, RB       RB	38	7718 W Lincoln Ave	477-0553-000	C-2, RB	RB
41       2232 S 77 St       477-0540-000       C-2, RB       RB         42       2316 S 77 St       488-0025-000       C-2, RB       RB         43       2255-57 S 76 St       477-0820-000       C-2, RB       RB         44       2315 S 76 St       488-0002-003       C-2, RB       C-2         45       2256 S 76 St       476-0660-000       C-2, RB       RB	39	2233-35 S 77 St	477-0550-001	C-2, RB	RB
42       2316 S 77 St       488-0025-000       C-2, RB       RB         43       2255-57 S 76 St       477-0820-000       C-2, RB       RB         44       2315 S 76 St       488-0002-003       C-2, RB       C-2         45       2256 S 76 St       476-0660-000       C-2, RB       RB	40	2317 S 77 St	488-0046-000	C-2, RB	RB
43       2255-57 S 76 St       477-0820-000       C-2, RB       RB         44       2315 S 76 St       488-0002-003       C-2, RB       C-2         45       2256 S 76 St       476-0660-000       C-2, RB       RB	41	2232 S 77 St	477-0540-000	C-2, RB	RB
44 2315 S 76 St 488-0002-003 C-2, RB C-2 45 2256 S 76 St 476-0660-000 C-2, RB RB	42	2316 S 77 St	488-0025-000	C-2, RB	RB
45 2256 S 76 St 476-0660-000 C-2, RB RB	43	2255-57 S 76 St	477-0820-000	C-2, RB	RB
· ·	44	2315 S 76 St	488-0002-003	C-2, RB	C-2
46 7530 W Lincoln Ave 476-0659-000 C-2, RB C-2			476-0660-000		
	46	7530 W Lincoln Ave	476-0659-000	C-2, RB	C-2

Map ID	Address	Taxkey	<b>Existing Zoning</b>	Proposed Zoning
47	2316 S 76 St	489-0361-001	C-2, RB	RB
48	2257 S 75 St	476-0655-000	C-2, RB	RB
49	2321 S 75 St	489-0335-000	C-2, RB	RB
50	2318 S 75 St	489-0330-000	C-2, RB	RB
51	2319 S 74 St	489-0307-000	C-2, RB	RB
52	2318 S 74 St	489-0299-000	C-2, RB	RB
53	2323 S 73 St	489-0278-000	C-2, RB	RB
54	2318 S 73 St	489-0270-002	C-2, RB	RB
55	2319 S 72 St	489-0246-000	C-2, RB	RB
EG	2307-2353 S 60 St & 6021-	400 0004 004		DC
56	6023 W Lincoln Ave	490-0001-001	C-2, RB	RC
57	5923 W Lincoln Ave	491-0148-000	C-2, RB	C-2
58	5909 W Lincoln Ave	491-0147-000	C-2, RB	C-2
59	5330 W Lincoln Ave	474-0012-000	C-2	M-1
60	5318 W Lincoln Ave	474-0011-001	M-1, C-2	M-1
61	5300 W Lincoln Ave	474-0010-002	M-1, C-2	M-1
62	52** W Lincoln Ave	474-0010-005	C-2	M-1
63	5132-5202 W Lincoln Ave	474-0008-003	M-1, C-2	M-1
64	5000-16 W Lincoln Ave	474-0007-003	M-1, C-2	M-1

# Nathan Hale








# 

# 51-5300 Block





Tuesday, October 18, 2022 7:00 p.m.

Richard D Tolson 8717 W Lincoln Ave West Allis, WI 53227

NOTICE IS HEREBY GIVEN that the Common Council of the City of West Allis will conduct a public hearing on Tuesday October 18, 2022, at 7:00 P.M., or soon thereafter in the Common Council Chambers of West Allis City Hall, 7525 W. Greenfield Avenue, West Allis, Wisconsin on the:

Ordinance to amend section 19.01, the Official West Allis Zoning Map, for certain properties along the W. Lincoln Ave. corridor in alignment with the 2040 Comprehensive Plan.

Additional project information, comments or questions or concerns can be addressed by emailing <a href="mailto:planning@westalliswi.gov">planning@westalliswi.gov</a> or calling 414-302-8460.

You may express your opinion in writing to the <u>clerk@westalliswi.gov</u>, prior to the meeting, or in person at the public hearing at the above date, time and location.

Dated at West Allis, Wisconsin, this September 16 City Clerk PUBLISH: September 23, 2022 and September 30, 2022 O-2022-0145

### NONDISCRIMINATION STATEMENT

The City of West Allis does not discriminate against individuals on the basis of race, color, religion, age, marital or veterans' status, sex, national origin, disability or any other legally protected status in the admission or access to, or treatment or employment in, its services, programs or activities.

### AMERICANS WITH DISABILITIES ACT NOTICE

Upon reasonable notice, the City will furnish appropriate auxiliary aids and services, when necessary, to afford individuals with disabilities an equal opportunity to participate in and enjoy benefits of a service, program or activity provided by the City.

# LIMITED ENGLISH PROFICIENCY STATEMENT



September 16, 2022

RE: Ordinance to amend section 19.01, the Official West Allis Zoning Map, for certain properties along the W. Lincoln Ave. corridor in alignment with the 2040 Comprehensive Plan

Dear property owner,

This letter is an invitation to attend the public hearing regarding rezoning properties along the Lincoln Ave corridor. Your property has been identified as a potential candidate for rezoning by the City of West Allis Common Council.

Most proposed rezonings will change a property's zoning from "split" (ex: C-2 commercial and RB residential) to the most appropriate district of the two. Properties directly along Lincoln Ave will typically be adjusted to solely a commercial district while properties that are not directly along Lincoln Ave will typically be adjusted to a residential-only district.

The proposed zoning changes are intended to:

- 1. Eliminate split zoning (where a single property is in multiple zoning districts) to avoid confusion
- 2. Align the corridor's zoning with the 2040 Comprehensive Plan and Future Land Use Map
- 3. Encourage more organized and consistent development
- 4. Guide future development towards the City's vision of a vibrant, active, commercial and residential mixed-use corridor

# What this means for you

Zoning districts determine what uses are allowed and how a given property can be built upon. In most cases, rezoned properties will be unaffected. If rezoned, any existing uses will be allowed to continue to operate. Rezoning may impact what a property can be used for in the future and how new structures on the property can be built.

### **Public Meeting Information**

**Location:** City Hall, 7525 W. Greenfield Ave.

**Date:** Tuesday, October 18

**Time:** 7:00 pm

If you have questions, please contact the Planning & Zoning office at <u>planning@westalliswi.gov</u>, or by calling Steve Schaer at (414) 302-8466 or Zac Roder at (414) 302-8465.

Steven J. Schaer, AICP

Manager, Planning & Zoning Office

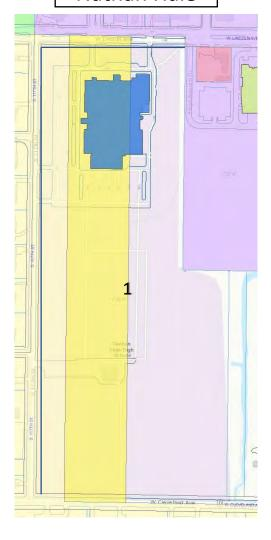
City of West Allis


# **Lincoln Ave Corridor Rezonings**

Map ID	Address	Taxkey	Existing Zoning	
1	11601 W Lincoln Ave -	483-9999-002	RA-1, RA-3, RC	RC
	2606-10 S 117 St			
2	9333 W Lincoln Ave	486-0012-001	RA-3, RC	C-2
3	2213 S 93 St	479-0775-000	C-2, RB	RB
4	2214 S 93 St	479-0802-000	C-2, RB	RB
5	2215 S 92 St	479-0796-000	C-2, RB	RB
6	9121-27 W Lincoln Ave	487-0091-000	C-2, RB	C-2
7	9105 W Lincoln Ave	487-0088-001	C-2, RB	C-2
8	8733 W Lincoln Ave	487-0011-000	C-2, RB	C-2
9	8727 W Lincoln Ave	487-0012-000	C-2, RB	C-2
10	8723 W Lincoln Ave	487-0013-000	C-2, RB	C-2
11	8717 W Lincoln Ave	487-0014-000	C-2, RB	C-2
12	87** W Lincoln Ave	487-0017-001	C-2, RB	C-2
13	2319 S 86 St	487-0023-003	C-2, RB	RB
14	2317 S 85 St	487-0028-001	C-2, RB	RB
15	8516 W Lincoln Ave	478-0493-001	C-2, RB	RC
16	2316 S 85 St	487-0003-003	C-2, RB	RB
17	8416-18 W Lincoln Ave	478-0490-000	C-2, RB	C-2
18	2237-39 S 84 St	478-0492-000	C-2, RB	C-2
19	2315 S 84 St	487-0004-001	C-2, RB	RB
20	2316 S 84 St	488-0373-001	C-2, RB	RB
21	2319-21 S 83 St	488-0352-000	C-2, RB	RB
22	2312 S 83 St	488-0345-000	C-2, RB	RB
23	2322-24 S 83 St	488-0344-001	C-2, RB	RB
24	2321 S 82 St	488-0327-000	C-2, RB	RB
25	2318-20 S 82 St	488-0242-001	C-2, RB	RB
26	2317 S 81 St	488-0261-000	C-2, RB	RB
27	2234 S 81 St	477-0614-000	C-2, RB	RB
28	2316 S 81 St	488-0218-000	C-2, RB	RB
29	2237 S 80 St	477-0610-000	C-2, RB	RB
30	2323 S 80 St	477-0836-000	C-2, RB	RB
31	2240 S 80 St	477-0595-000	C-2, RB	RB
32	2233 S 79 St	477-0591-000	C-2, RB	RB
33	2240 S 79 St	477-0579-001	C-2, RB	RB
34	2241 S 78 St	477-0576-000	C-2, RB	RB
35	2236 S 78 St	477-0557-000	C-2, RB	RB
36	2240 S 78 ST	477-0556-000	C-2, RB	RB
37	7726 W Lincoln Ave	477-0554-000	C-2, RB	RB
38	7718 W Lincoln Ave	477-0553-000	C-2, RB	RB
39	2233-35 S 77 St	477-0550-001	C-2, RB	RB
40	2317 S 77 St	488-0046-000	C-2, RB	RB
41	2232 S 77 St	477-0540-000	C-2, RB	RB
42	2316 S 77 St	488-0025-000	C-2, RB	RB
43	2255-57 S 76 St	477-0820-000	C-2, RB	RB
44	2315 S 76 St	488-0002-003	C-2, RB	C-2
45	2256 S 76 St	476-0660-000	C-2, RB	RB
46	7530 W Lincoln Ave	476-0659-000	C-2, RB	C-2

Map ID	Address	Taxkey	<b>Existing Zoning</b>	Proposed Zoning
47	2316 S 76 St	489-0361-001	C-2, RB	RB
48	2257 S 75 St	476-0655-000	C-2, RB	RB
49	2321 S 75 St	489-0335-000	C-2, RB	RB
50	2318 S 75 St	489-0330-000	C-2, RB	RB
51	2319 S 74 St	489-0307-000	C-2, RB	RB
52	2318 S 74 St	489-0299-000	C-2, RB	RB
53	2323 S 73 St	489-0278-000	C-2, RB	RB
54	2318 S 73 St	489-0270-002	C-2, RB	RB
55	2319 S 72 St	489-0246-000	C-2, RB	RB
EG	2307-2353 S 60 St & 6021-	490-0001-001		RC
56	6023 W Lincoln Ave	490-0001-001	C-2, RB	RC
57	5923 W Lincoln Ave	491-0148-000	C-2, RB	C-2
58	5909 W Lincoln Ave	491-0147-000	C-2, RB	C-2
59	5330 W Lincoln Ave	474-0012-000	C-2	M-1
60	5318 W Lincoln Ave	474-0011-001	M-1, C-2	M-1
61	5300 W Lincoln Ave	474-0010-002	M-1, C-2	M-1
62	52** W Lincoln Ave	474-0010-005	C-2	M-1
63	5132-5202 W Lincoln Ave	474-0008-003	M-1, C-2	M-1
64	5000-16 W Lincoln Ave	474-0007-003	M-1, C-2	M-1

# Nathan Hale

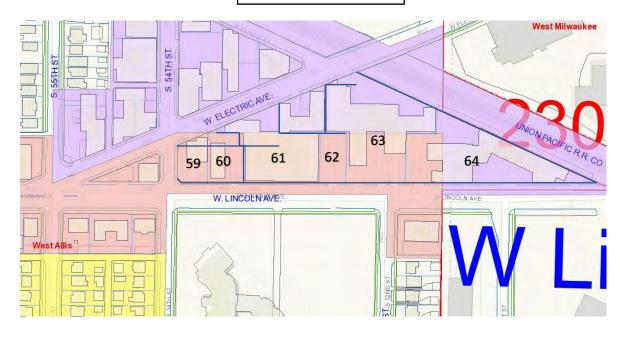






# 

# 51-5300 Block





Tuesday, October 18, 2022 7:00 p.m.

Jeffrey T Anderson and Kevin M Wangard 125 N 70th St Milwaukee, WI 53213

NOTICE IS HEREBY GIVEN that the Common Council of the City of West Allis will conduct a public hearing on Tuesday October 18, 2022, at 7:00 P.M., or soon thereafter in the Common Council Chambers of West Allis City Hall, 7525 W. Greenfield Avenue, West Allis, Wisconsin on the:

Ordinance to amend section 19.01, the Official West Allis Zoning Map, for certain properties along the W. Lincoln Ave. corridor in alignment with the 2040 Comprehensive Plan.

Additional project information, comments or questions or concerns can be addressed by emailing <a href="mailto:planning@westalliswi.gov">planning@westalliswi.gov</a> or calling 414-302-8460.

You may express your opinion in writing to the <u>clerk@westalliswi.gov</u>, prior to the meeting, or in person at the public hearing at the above date, time and location.

Dated at West Allis, Wisconsin, this September 16 City Clerk PUBLISH: September 23, 2022 and September 30, 2022 O-2022-0145

### NONDISCRIMINATION STATEMENT

The City of West Allis does not discriminate against individuals on the basis of race, color, religion, age, marital or veterans' status, sex, national origin, disability or any other legally protected status in the admission or access to, or treatment or employment in, its services, programs or activities.

### AMERICANS WITH DISABILITIES ACT NOTICE

Upon reasonable notice, the City will furnish appropriate auxiliary aids and services, when necessary, to afford individuals with disabilities an equal opportunity to participate in and enjoy benefits of a service, program or activity provided by the City.

# LIMITED ENGLISH PROFICIENCY STATEMENT



September 16, 2022

RE: Ordinance to amend section 19.01, the Official West Allis Zoning Map, for certain properties along the W. Lincoln Ave. corridor in alignment with the 2040 Comprehensive Plan

Dear property owner,

This letter is an invitation to attend the public hearing regarding rezoning properties along the Lincoln Ave corridor. Your property has been identified as a potential candidate for rezoning by the City of West Allis Common Council.

Most proposed rezonings will change a property's zoning from "split" (ex: C-2 commercial and RB residential) to the most appropriate district of the two. Properties directly along Lincoln Ave will typically be adjusted to solely a commercial district while properties that are not directly along Lincoln Ave will typically be adjusted to a residential-only district.

The proposed zoning changes are intended to:

- 1. Eliminate split zoning (where a single property is in multiple zoning districts) to avoid confusion
- 2. Align the corridor's zoning with the 2040 Comprehensive Plan and Future Land Use Map
- 3. Encourage more organized and consistent development
- 4. Guide future development towards the City's vision of a vibrant, active, commercial and residential mixed-use corridor

# What this means for you

Zoning districts determine what uses are allowed and how a given property can be built upon. In most cases, rezoned properties will be unaffected. If rezoned, any existing uses will be allowed to continue to operate. Rezoning may impact what a property can be used for in the future and how new structures on the property can be built.

### **Public Meeting Information**

**Location:** City Hall, 7525 W. Greenfield Ave.

**Date:** Tuesday, October 18

**Time:** 7:00 pm

If you have questions, please contact the Planning & Zoning office at <u>planning@westalliswi.gov</u>, or by calling Steve Schaer at (414) 302-8466 or Zac Roder at (414) 302-8465.

Steven J. Schaer, AICP

Manager, Planning & Zoning Office

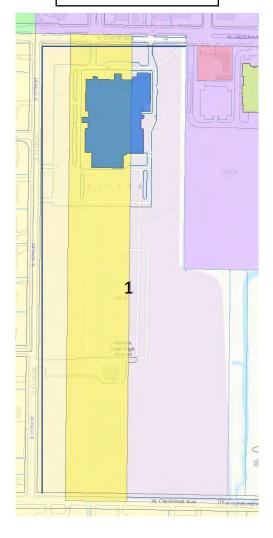
City of West Allis


# **Lincoln Ave Corridor Rezonings**

	Lilicolli A	o Cominadi	ixczoiiiig.	•
Map ID	Address	Taxkey	<b>Existing Zoning</b>	Proposed Zoning
1	11601 W Lincoln Ave - 2606-10 S 117 St	483-9999-002	RA-1, RA-3, RC	RC
2	9333 W Lincoln Ave	486-0012-001	RA-3, RC	C-2
3	2213 S 93 St	479-0775-000	C-2, RB	RB
4	2214 S 93 St	479-0802-000	C-2, RB	RB
5	2215 S 92 St	479-0796-000	C-2, RB	RB
6	9121-27 W Lincoln Ave	487-0091-000	C-2, RB	C-2
7	9105 W Lincoln Ave	487-0088-001	C-2, RB	C-2
8	8733 W Lincoln Ave	487-0011-000	C-2, RB	C-2
9	8727 W Lincoln Ave	487-0012-000	C-2, RB	C-2
10	8723 W Lincoln Ave	487-0013-000	C-2, RB	C-2
11	8717 W Lincoln Ave	487-0014-000	C-2, RB	C-2
12	87** W Lincoln Ave	487-0017-001	C-2, RB	C-2
13	2319 S 86 St	487-0023-003	C-2, RB	RB
14	2317 S 85 St	487-0028-001	C-2, RB	RB
15	8516 W Lincoln Ave	478-0493-001	C-2, RB	RC
16	2316 S 85 St	487-0003-003	C-2, RB	RB
17	8416-18 W Lincoln Ave	478-0490-000	C-2, RB	C-2
18	2237-39 S 84 St	478-0492-000	C-2, RB	C-2
19	2315 S 84 St	487-0004-001	C-2, RB	RB
20	2316 S 84 St	488-0373-001	C-2, RB	RB
21	2319-21 S 83 St	488-0352-000	C-2, RB	RB
22	2312 S 83 St	488-0345-000	C-2, RB	RB
23	2322-24 S 83 St	488-0344-001	C-2, RB	RB
24	2321 S 82 St	488-0327-000	C-2, RB	RB
25	2318-20 S 82 St	488-0242-001	C-2, RB	RB
26	2317 S 81 St	488-0261-000	C-2, RB	RB
27	2234 S 81 St	477-0614-000	C-2, RB	RB
28	2316 S 81 St	488-0218-000	C-2, RB	RB
29	2237 S 80 St	477-0610-000	C-2, RB	RB
30	2323 S 80 St	477-0836-000	C-2, RB	RB
31	2240 S 80 St	477-0595-000	C-2, RB	RB
32	2233 S 79 St	477-0591-000	C-2, RB	RB
33	2240 S 79 St	477-0579-001	C-2, RB	RB
34	2241 S 78 St	477-0576-000	C-2, RB	RB
35	2236 S 78 St	477-0557-000	C-2, RB	RB
36	2240 S 78 ST	477-0556-000	C-2, RB	RB
37	7726 W Lincoln Ave	477-0554-000	C-2, RB	RB
38	7718 W Lincoln Ave	477-0553-000	C-2, RB	RB
39	2233-35 S 77 St	477-0550-001	C-2, RB	RB
40	2317 S 77 St	488-0046-000	C-2, RB	RB
41	2232 S 77 St	477-0540-000	C-2, RB	RB
42	2316 S 77 St	488-0025-000	C-2, RB	RB
43	2255-57 S 76 St	477-0820-000	C-2, RB	RB
44	2315 S 76 St	488-0002-003	C-2, RB	C-2
45	2256 S 76 St	476-0660-000	C-2, RB	RB
46	7530 W Lincoln Ave	476-0659-000	C-2, RB	C-2

Map ID	Address	Taxkey	<b>Existing Zoning</b>	<b>Proposed Zoning</b>
47	2316 S 76 St	489-0361-001	C-2, RB	RB
48	2257 S 75 St	476-0655-000	C-2, RB	RB
49	2321 S 75 St	489-0335-000	C-2, RB	RB
50	2318 S 75 St	489-0330-000	C-2, RB	RB
51	2319 S 74 St	489-0307-000	C-2, RB	RB
52	2318 S 74 St	489-0299-000	C-2, RB	RB
53	2323 S 73 St	489-0278-000	C-2, RB	RB
54	2318 S 73 St	489-0270-002	C-2, RB	RB
55	2319 S 72 St	489-0246-000	C-2, RB	RB
EG	2307-2353 S 60 St & 6021-	400 0004 004	C 2 DD	DC
56	6023 W Lincoln Ave	490-0001-001	C-2, RB	RC
57	5923 W Lincoln Ave	491-0148-000	C-2, RB	C-2
58	5909 W Lincoln Ave	491-0147-000	C-2, RB	C-2
59	5330 W Lincoln Ave	474-0012-000	C-2	M-1
60	5318 W Lincoln Ave	474-0011-001	M-1, C-2	M-1
61	5300 W Lincoln Ave	474-0010-002	M-1, C-2	M-1
62	52** W Lincoln Ave	474-0010-005	C-2	M-1
63	5132-5202 W Lincoln Ave	474-0008-003	M-1, C-2	M-1
64	5000-16 W Lincoln Ave	474-0007-003	M-1, C-2	M-1

# Nathan Hale








# 59-6000 Block W. LINCOLNAVE. 57 58 18 Hog 8 18 Hog 8 18 Hog 8 18 Hog 8

# 51-5300 Block





Tuesday, October 18, 2022 7:00 p.m.

Genevieve Weston 2317 S 85th St West Allis, WI 53227

NOTICE IS HEREBY GIVEN that the Common Council of the City of West Allis will conduct a public hearing on Tuesday October 18, 2022, at 7:00 P.M., or soon thereafter in the Common Council Chambers of West Allis City Hall, 7525 W. Greenfield Avenue, West Allis, Wisconsin on the:

Ordinance to amend section 19.01, the Official West Allis Zoning Map, for certain properties along the W. Lincoln Ave. corridor in alignment with the 2040 Comprehensive Plan.

Additional project information, comments or questions or concerns can be addressed by emailing planning@westalliswi.gov or calling 414-302-8460.

You may express your opinion in writing to the <u>clerk@westalliswi.gov</u>, prior to the meeting, or in person at the public hearing at the above date, time and location.

Dated at West Allis, Wisconsin, this September 16 City Clerk PUBLISH: September 23, 2022 and September 30, 2022 O-2022-0145

### NONDISCRIMINATION STATEMENT

The City of West Allis does not discriminate against individuals on the basis of race, color, religion, age, marital or veterans' status, sex, national origin, disability or any other legally protected status in the admission or access to, or treatment or employment in, its services, programs or activities.

### AMERICANS WITH DISABILITIES ACT NOTICE

Upon reasonable notice, the City will furnish appropriate auxiliary aids and services, when necessary, to afford individuals with disabilities an equal opportunity to participate in and enjoy benefits of a service, program or activity provided by the City.

# LIMITED ENGLISH PROFICIENCY STATEMENT



September 16, 2022

RE: Ordinance to amend section 19.01, the Official West Allis Zoning Map, for certain properties along the W. Lincoln Ave. corridor in alignment with the 2040 Comprehensive Plan

Dear property owner,

This letter is an invitation to attend the public hearing regarding rezoning properties along the Lincoln Ave corridor. Your property has been identified as a potential candidate for rezoning by the City of West Allis Common Council.

Most proposed rezonings will change a property's zoning from "split" (ex: C-2 commercial and RB residential) to the most appropriate district of the two. Properties directly along Lincoln Ave will typically be adjusted to solely a commercial district while properties that are not directly along Lincoln Ave will typically be adjusted to a residential-only district.

The proposed zoning changes are intended to:

- 1. Eliminate split zoning (where a single property is in multiple zoning districts) to avoid confusion
- 2. Align the corridor's zoning with the 2040 Comprehensive Plan and Future Land Use Map
- 3. Encourage more organized and consistent development
- 4. Guide future development towards the City's vision of a vibrant, active, commercial and residential mixed-use corridor

# What this means for you

Zoning districts determine what uses are allowed and how a given property can be built upon. In most cases, rezoned properties will be unaffected. If rezoned, any existing uses will be allowed to continue to operate. Rezoning may impact what a property can be used for in the future and how new structures on the property can be built.

### **Public Meeting Information**

**Location:** City Hall, 7525 W. Greenfield Ave.

**Date:** Tuesday, October 18

**Time:** 7:00 pm

If you have questions, please contact the Planning & Zoning office at <u>planning@westalliswi.gov</u>, or by calling Steve Schaer at (414) 302-8466 or Zac Roder at (414) 302-8465.

Steven J. Schaer, AICP

Manager, Planning & Zoning Office

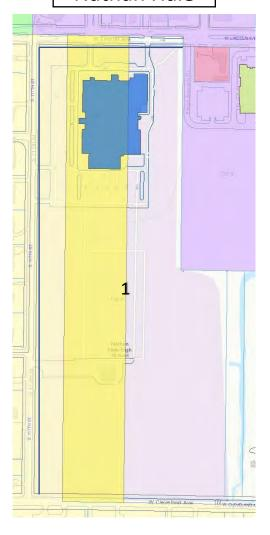
City of West Allis


# **Lincoln Ave Corridor Rezonings**

11601 W Lincoln Ave - 2606-10 S 117 St	Map ID	Address	Taxkey	Existing Zoning	
2005-105 T17 ST 2 9333 W Lincoln Ave 486-0012-001 RA-3, RC C-2 3 2213 S 93 St 479-0775-000 C-2, RB RB 4 2214 S 93 St 479-0802-000 C-2, RB RB 5 2215 S 92 St 479-096-000 C-2, RB RB 6 9121-27 W Lincoln Ave 487-0091-000 C-2, RB C-2 7 9105 W Lincoln Ave 487-0091-000 C-2, RB C-2 8 8733 W Lincoln Ave 487-0011-000 C-2, RB C-2 9 8727 W Lincoln Ave 487-0012-000 C-2, RB C-2 10 8723 W Lincoln Ave 487-0013-000 C-2, RB C-2 11 8717 W Lincoln Ave 487-0013-000 C-2, RB C-2 12 87** W Lincoln Ave 487-0017-001 C-2, RB C-2 13 2319 S 86 St 487-0023-003 C-2, RB RB 14 2317 S 85 St 487-0023-003 C-2, RB RB 15 8516 W Lincoln Ave 478-0493-001 C-2, RB RB 16 2316 S 85 St 487-003-003 C-2, RB RB 17 8416-18 W Lincoln Ave 478-0490-000 C-2, RB RB 18 2237-39 S 84 St 478-0492-000 C-2, RB RB 20 2316 S 84 St 487-0024-000 C-2, RB RB 21 2319-21 S 83 St 488-0352-000 C-2, RB RB 22 2312 S 83 St 488-0352-000 C-2, RB RB 23 2322-24 S 83 St 488-0352-000 C-2, RB RB 24 2321 S 82 St 488-0327-000 C-2, RB RB 25 2318-20 S 82 St 488-0345-000 C-2, RB RB 26 2317 S 81 St 488-0344-001 C-2, RB RB 27 2234 S 81 St 488-034-000 C-2, RB RB 28 2316 S 81 St 488-034-000 C-2, RB RB 29 2237 S 80 St 488-034-000 C-2, RB RB 20 2316 S 84 St 488-034-000 C-2, RB RB 21 2319-21 S 83 St 488-034-000 C-2, RB RB 24 2321 S 82 St 488-0327-000 C-2, RB RB 25 2318-20 S 82 St 488-0327-000 C-2, RB RB 26 2317 S 81 St 488-034-000 C-2, RB RB 27 2234 S 81 St 488-034-000 C-2, RB RB 28 236 S 81 St 488-034-000 C-2, RB RB 29 2237 S 80 St 477-0614-000 C-2, RB RB 30 2232 S 80 St 477-0636-000 C-2, RB RB 31 2240 S 80 St 477-0595-000 C-2, RB RB 32 2233 S 79 St 477-0556-000 C-2, RB RB 33 2240 S 78 St 477-0556-000 C-2, RB RB 34 2241 S 78 St 477-0556-000 C-2, RB RB 35 2236 S 76 St 477-0550-001 C-2, RB RB 36 2240 S 78 ST 477-0550-001 C-2, RB RB 37 7726 W Lincoln Ave 477-0550-000 C-2, RB RB 38 7718 W Lincoln Ave 477-0550-000 C-2, RB RB 39 2233-35 S 77 St 477-0550-000 C-2, RB RB 31 2240 S 78 St 477-0550-000 C-2, RB RB 31 2240 S 76 St 477-0550-000 C-2, RB RB 31 2255-57 S 76 St 477-0560-000 C-2, RB RB 34 2255-57 S 76 St	1	11601 W Lincoln Ave -	183 0000 003		PC
3	ı	2606-10 S 117 St	403-9999-002	NA-1, NA-3, NO	NO
4         2214 S 93 St         479-0802-000         C-2, RB         RB           5         2215 S 92 St         479-0796-000         C-2, RB         C-2           6         9121-27 W Lincoln Ave         487-0091-000         C-2, RB         C-2           7         9105 W Lincoln Ave         487-0011-000         C-2, RB         C-2           8         8733 W Lincoln Ave         487-0012-000         C-2, RB         C-2           9         8727 W Lincoln Ave         487-0013-000         C-2, RB         C-2           10         8723 W Lincoln Ave         487-0013-000         C-2, RB         C-2           11         8717 W Lincoln Ave         487-0014-000         C-2, RB         C-2           12         87** W Lincoln Ave         487-0023-003         C-2, RB         C-2           13         2319 S 86 St         487-0028-001         C-2, RB         RB           14         2317 S 85 St         487-0028-001         C-2, RB         RB           15         8516 W Lincoln Ave         478-0493-001         C-2, RB         RB           17         8416-18 W Lincoln Ave         478-0492-000         C-2, RB         RB           17         8416-18 W Lincoln Ave         478-0492-000		9333 W Lincoln Ave	486-0012-001	RA-3, RC	C-2
5         2215 S 92 St         479-0796-000         C-2, RB         RB           6         9121-27 W Lincoln Ave         487-0091-000         C-2, RB         C-2           7         9105 W Lincoln Ave         487-0010-000         C-2, RB         C-2           8         8733 W Lincoln Ave         487-0011-000         C-2, RB         C-2           9         8727 W Lincoln Ave         487-0013-000         C-2, RB         C-2           10         8723 W Lincoln Ave         487-0014-000         C-2, RB         C-2           11         8717 W Lincoln Ave         487-0014-000         C-2, RB         C-2           12         87** W Lincoln Ave         487-0023-003         C-2, RB         C-2           13         2319 S 86 St         487-0028-001         C-2, RB         RB           14         2317 S 85 St         487-0028-001         C-2, RB         RB           15         8516 W Lincoln Ave         478-0493-001         C-2, RB         RC           16         2316 S 85 St         487-0003-003         C-2, RB         RB           17         8416-18 W Lincoln Ave         478-0490-000         C-2, RB         C-2           18         22315 S 84 St         487-0001-000         C-2, RB	3	2213 S 93 St	479-0775-000	C-2, RB	RB
6 9121-27 W Lincoln Ave 487-0091-000 C-2, RB C-2 7 9105 W Lincoln Ave 487-0088-001 C-2, RB C-2 8 8733 W Lincoln Ave 487-0011-000 C-2, RB C-2 9 8727 W Lincoln Ave 487-0012-000 C-2, RB C-2 10 8723 W Lincoln Ave 487-0013-000 C-2, RB C-2 11 8717 W Lincoln Ave 487-0013-000 C-2, RB C-2 12 87** W Lincoln Ave 487-0017-001 C-2, RB C-2 13 2319 S 86 St 487-0023-003 C-2, RB RB 14 2317 S 85 St 487-0023-003 C-2, RB RB 15 8516 W Lincoln Ave 478-0493-001 C-2, RB RB 16 2316 S 85 St 487-003-003 C-2, RB RB 17 8416-18 W Lincoln Ave 478-0493-001 C-2, RB RB 17 8416-18 W Lincoln Ave 478-0490-000 C-2, RB RB 18 2237-39 S 84 St 478-0492-000 C-2, RB RB 20 2316 S 84 St 488-0373-001 C-2, RB RB 21 2319-21 S 83 St 488-0345-000 C-2, RB RB 22 2312 S 83 St 488-0345-000 C-2, RB RB 23 2322-24 S 83 St 488-0345-000 C-2, RB RB 24 2321 S 82 St 488-0344-001 C-2, RB RB 25 2318-20 S 82 St 488-0344-001 C-2, RB RB 26 2317 S 81 St 488-0241-000 C-2, RB RB 27 2234 S 81 St 488-0261-000 C-2, RB RB 28 2316 S 81 St 488-0261-000 C-2, RB RB 29 2237 S 80 St 477-0614-000 C-2, RB RB 29 2237 S 80 St 477-0636-000 C-2, RB RB 30 2323 S 80 St 477-0836-000 C-2, RB RB 31 2240 S 80 St 477-0836-000 C-2, RB RB 32 2233 S 79 St 477-0595-000 C-2, RB RB 33 2240 S 79 St 477-0595-000 C-2, RB RB 34 2241 S 78 St 477-0595-000 C-2, RB RB 35 2236 S 78 St 477-0595-000 C-2, RB RB 36 2240 S 79 St 477-0595-000 C-2, RB RB 37 7726 W Lincoln Ave 477-0554-000 C-2, RB RB 38 7718 W Lincoln Ave 477-0554-000 C-2, RB RB 39 2233 S S 77 St 477-0554-000 C-2, RB RB 40 2315 S 75 St 477-0540-000 C-2, RB RB 41 2232 S 77 St 477-0540-000 C-2, RB RB 42 2316 S 77 St 488-0025-000 C-2, RB RB 43 2255-57 S 76 St 477-0600-000 C-2, RB RB 44 2315 S 76 St 477-0600-000 C-2, RB RB 45 2256 S 76 St 477-0600-000 C-2, RB RB 46 2315 S 76 St 477-0600-000 C-2, RB RB 47 2236 S 77 St 477-0600-000 C-2, RB RB 48 2255-57 S 76 St 477-0600-000 C-2, RB RB 48 2255-57 S 76 St 477-0600-000 C-2, RB RB		2214 S 93 St	479-0802-000	C-2, RB	RB
7 9105 W Lincoln Ave 487-0088-001 C-2, RB C-2 8 8733 W Lincoln Ave 487-0011-000 C-2, RB C-2 9 8727 W Lincoln Ave 487-0013-000 C-2, RB C-2 10 8723 W Lincoln Ave 487-0013-000 C-2, RB C-2 11 8717 W Lincoln Ave 487-0013-000 C-2, RB C-2 12 87** W Lincoln Ave 487-0014-000 C-2, RB C-2 13 2319 S 86 St 487-0023-003 C-2, RB RB 14 2317 S 85 St 487-0028-001 C-2, RB RB 15 8516 W Lincoln Ave 478-0493-001 C-2, RB RB 16 2316 S 85 St 487-00208-001 C-2, RB RB 17 8416-18 W Lincoln Ave 478-0490-000 C-2, RB RB 18 2237-39 S 84 St 487-0004-001 C-2, RB RB 19 2315 S 84 St 487-0004-001 C-2, RB RB 20 2316 S 84 St 488-0373-001 C-2, RB RB 21 2319-21 S 83 St 488-0352-000 C-2, RB RB 22 2312 S 83 St 488-0352-000 C-2, RB RB 23 2322-24 S 83 St 488-0344-001 C-2, RB RB 24 2321 S 82 St 488-0344-001 C-2, RB RB 25 2318-20 S 82 St 488-0344-001 C-2, RB RB 26 2317 S 81 St 488-0344-001 C-2, RB RB 27 2234 S 81 St 488-0344-001 C-2, RB RB 28 23 2322-24 S 83 St 488-03404-001 C-2, RB RB 29 2312 S 82 St 488-0342-000 C-2, RB RB 20 2316 S 82 St 488-03404-001 C-2, RB RB 21 2319-21 S 83 St 488-0240-001 C-2, RB RB 22 2312 S 83 St 488-0344-001 C-2, RB RB 23 2322-24 S 83 St 488-0344-001 C-2, RB RB 24 2321 S 82 St 488-0344-001 C-2, RB RB 25 2318-20 S 82 St 488-0240-001 C-2, RB RB 26 2317 S 81 St 488-0240-001 C-2, RB RB 27 2234 S 81 St 488-0240-000 C-2, RB RB 28 2316 S 81 St 488-0240-000 C-2, RB RB 30 2323 S 80 St 477-0614-000 C-2, RB RB 31 2240 S 80 St 477-0595-000 C-2, RB RB 32 2233 S 80 St 477-0595-000 C-2, RB RB 33 2240 S 79 St 477-0595-000 C-2, RB RB 34 2241 S 78 St 477-0557-000 C-2, RB RB 35 2236 S 78 St 477-0557-000 C-2, RB RB 36 2240 S 78 ST 477-0556-000 C-2, RB RB 37 7726 W Lincoln Ave 477-0553-000 C-2, RB RB 38 7718 W Lincoln Ave 477-0550-000 C-2, RB RB 39 2233 S 80 St 477-0550-000 C-2, RB RB 40 2315 S 76 St 476-0660-000 C-2, RB RB 41 2232 S 77 St 488-0025-000 C-2, RB RB 42 2316 S 77 St 488-0025-000 C-2, RB RB 43 2255-57 S 76 St 476-0660-000 C-2, RB RB 44 2315 S 76 St 476-0660-000 C-2, RB RB	5	2215 S 92 St	479-0796-000	C-2, RB	RB
8 8733 W Lincoln Ave 487-0011-000 C-2, RB C-2 9 8727 W Lincoln Ave 487-0012-000 C-2, RB C-2 10 8723 W Lincoln Ave 487-0013-000 C-2, RB C-2 11 8717 W Lincoln Ave 487-0014-000 C-2, RB C-2 12 87** W Lincoln Ave 487-0014-001 C-2, RB C-2 13 2319 S 86 St 487-0028-003 C-2, RB RB 14 2317 S 85 St 487-0028-001 C-2, RB RB 15 8516 W Lincoln Ave 478-0493-001 C-2, RB RB 16 2316 S 85 St 487-0028-001 C-2, RB RB 17 8416-18 W Lincoln Ave 478-0493-001 C-2, RB RB 18 2237-39 S 84 St 487-0003-003 C-2, RB RB 19 2315 S 84 St 487-0004-000 C-2, RB C-2 19 2315 S 84 St 488-0492-000 C-2, RB RB 20 2316 S 84 St 488-0345-000 C-2, RB RB 21 2319-21 S 83 St 488-0345-000 C-2, RB RB 22 2312 S 83 St 488-0344-001 C-2, RB RB 23 2322-24 S 83 St 488-0344-001 C-2, RB RB 24 2321 S 82 St 488-0342-000 C-2, RB RB 25 2318-20 S 82 St 488-0342-000 C-2, RB RB 26 2317 S 81 St 488-0261-000 C-2, RB RB 27 2234 S 81 St 488-0261-000 C-2, RB RB 28 23 18 S 81 St 488-0261-000 C-2, RB RB 29 2237 S 80 St 477-0614-000 C-2, RB RB 30 2323 S 80 St 477-0614-000 C-2, RB RB 31 2240 S 80 St 477-0614-000 C-2, RB RB 32 2233 S 80 St 477-0614-000 C-2, RB RB 33 2220 S 82 St 488-0261-000 C-2, RB RB 34 2240 S 79 St 477-0595-000 C-2, RB RB 35 2233 S 79 St 477-0595-000 C-2, RB RB 36 2240 S 78 ST 477-0576-000 C-2, RB RB 37 7726 W Lincoln Ave 477-0556-000 C-2, RB RB 38 7718 W Lincoln Ave 477-0556-000 C-2, RB RB 39 2233-3 S 87 St 477-0556-000 C-2, RB RB 40 2317 S 77 St 488-0025-000 C-2, RB RB 41 2232 S 77 St 477-0550-000 C-2, RB RB 42 2231 S 77 St 488-0025-000 C-2, RB RB 43 2255-57 S 76 St 477-0550-000 C-2, RB RB 44 2315 S 76 St 477-0550-000 C-2, RB RB 45 2256 S 76 St 477-0560-000 C-2, RB RB 46 2255-57 S 76 St 477-0550-000 C-2, RB RB 47 2236 S 77 St 477-0550-000 C-2, RB RB 48 2255-57 S 76 St 477-0560-000 C-2, RB RB 48 2255-57 S 76 St 477-0560-000 C-2, RB RB 48 2255-57 S 76 St 477-0560-000 C-2, RB RB 49 2255-57 S 76 St 477-0560-000 C-2, RB RB 40 2316 S 77 St 488-0025-000 C-2, RB RB 41 2232 S 77 St 477-0560-000 C-2, RB RB 42 2316 S 77 St 488-0025-000 C-2, RB RB 43 2255-57 S 76 St 477-0560-000	6	9121-27 W Lincoln Ave	487-0091-000	C-2, RB	C-2
9 8727 W Lincoln Ave 487-0012-000 C-2, RB C-2 10 8723 W Lincoln Ave 487-0013-000 C-2, RB C-2 11 8717 W Lincoln Ave 487-0014-000 C-2, RB C-2 12 87** W Lincoln Ave 487-0017-001 C-2, RB C-2 13 2319 S 86 St 487-0023-003 C-2, RB RB 14 2317 S 85 St 487-0023-001 C-2, RB RB 15 8516 W Lincoln Ave 478-0493-001 C-2, RB RB 16 2316 S 85 St 487-0003-003 C-2, RB RB 17 8416-18 W Lincoln Ave 478-0493-001 C-2, RB RB 17 8416-18 W Lincoln Ave 478-0490-000 C-2, RB RB 19 2315 S 84 St 487-0004-001 C-2, RB RB 20 2316 S 84 St 488-0373-001 C-2, RB RB 21 2319-21 S 83 St 488-0352-000 C-2, RB RB 22 2312 S 83 St 488-0352-000 C-2, RB RB 23 2322-24 S 83 St 488-0352-000 C-2, RB RB 24 2321 S 82 St 488-0352-000 C-2, RB RB 25 2318-20 S 82 St 488-0327-000 C-2, RB RB 26 2317 S 81 St 488-0327-000 C-2, RB RB 27 2234 S 81 St 488-0327-000 C-2, RB RB 28 2318-20 S 82 St 488-0242-001 C-2, RB RB 29 2237 S 80 St 488-0242-001 C-2, RB RB 20 2316 S 81 St 488-0242-001 C-2, RB RB 21 2319-21 S 83 St 488-0242-001 C-2, RB RB 22 2312 S 83 St 488-0242-001 C-2, RB RB 23 2322-34 S 81 St 488-0240-000 C-2, RB RB 24 2321 S 81 St 488-0240-000 C-2, RB RB 25 2318-20 S 82 St 488-0240-000 C-2, RB RB 26 2317 S 81 St 488-0261-000 C-2, RB RB 27 2234 S 81 St 488-0261-000 C-2, RB RB 28 2316 S 81 St 488-0261-000 C-2, RB RB 29 2237 S 80 St 477-0610-000 C-2, RB RB 30 2323 S 80 St 477-0610-000 C-2, RB RB 31 2240 S 80 St 477-0690-000 C-2, RB RB 32 2223 S 79 St 477-0690-000 C-2, RB RB 33 2240 S 79 St 477-0590-000 C-2, RB RB 34 2241 S 78 St 477-0590-000 C-2, RB RB 35 2236 S 78 St 477-0590-000 C-2, RB RB 36 2240 S 79 St 477-0590-000 C-2, RB RB 37 7726 W Lincoln Ave 477-0550-000 C-2, RB RB 39 2233-S5 S 77 St 477-0550-000 C-2, RB RB 40 2315 S 76 St 478-0600-000 C-2, RB RB 41 2232 S 77 St 477-0560-000 C-2, RB RB 42 2316 S 77 St 477-0560-000 C-2, RB RB 43 2255-57 S 76 St 477-0600-000 C-2, RB RB 44 2315 S 76 St 478-0600-000 C-2, RB RB 44 2315 S 76 St 478-0600-000 C-2, RB RB 45 2256 S 76 St 476-0600-000 C-2, RB RB	7	9105 W Lincoln Ave	487-0088-001	C-2, RB	C-2
10 8723 W Lincoln Ave 487-0013-000 C-2, RB C-2 11 8717 W Lincoln Ave 487-0014-000 C-2, RB C-2 12 87** W Lincoln Ave 487-0017-001 C-2, RB C-2 13 2319 S 86 St 487-0023-003 C-2, RB RB 14 2317 S 85 St 487-0028-001 C-2, RB RB 15 8516 W Lincoln Ave 478-0493-001 C-2, RB RB 16 2316 S 85 St 487-003-003 C-2, RB RB 17 8416-18 W Lincoln Ave 478-0493-001 C-2, RB RB 17 8416-18 W Lincoln Ave 478-0493-000 C-2, RB C-2 18 2237-39 S 84 St 487-0004-000 C-2, RB RB 20 2316 S 84 St 487-0004-001 C-2, RB RB 21 2319-21 S 83 St 488-0352-000 C-2, RB RB 22 2312 S 83 St 488-0352-000 C-2, RB RB 23 2322-24 S 83 St 488-0345-000 C-2, RB RB 24 2321 S 82 St 488-0345-000 C-2, RB RB 25 2318-20 S 82 St 488-0345-000 C-2, RB RB 26 2317 S 81 St 488-0345-000 C-2, RB RB 27 2234 S 81 St 488-034001 C-2, RB RB 28 2316 S 81 St 488-0242-001 C-2, RB RB 29 2237 S 80 St 488-0242-001 C-2, RB RB 20 2316 S 84 St 488-0345-000 C-2, RB RB 21 2339-21 S 83 St 488-0345-000 C-2, RB RB 22 2318-20 S 82 St 488-0242-001 C-2, RB RB 23 2322-24 S 83 St 488-0242-001 C-2, RB RB 24 2321 S 81 St 488-0240-000 C-2, RB RB 25 2318-20 S 82 St 488-0240-000 C-2, RB RB 26 2317 S 81 St 488-0240-000 C-2, RB RB 27 2234 S 81 St 477-0614-000 C-2, RB RB 28 2316 S 81 St 477-0614-000 C-2, RB RB 30 2323 S 80 St 477-0610-000 C-2, RB RB 31 2240 S 80 St 477-0610-000 C-2, RB RB 32 2233 S 79 St 477-0610-000 C-2, RB RB 33 2240 S 79 St 477-06595-000 C-2, RB RB 34 2241 S 78 St 477-0595-000 C-2, RB RB 35 2236 S 78 St 477-0595-000 C-2, RB RB 36 2240 S 79 St 477-0595-000 C-2, RB RB 37 7726 W Lincoln Ave 477-0556-000 C-2, RB RB 38 7718 W Lincoln Ave 477-0556-000 C-2, RB RB 39 2233-35 S 77 St 477-0556-000 C-2, RB RB 40 2317 S 77 St 488-0046-000 C-2, RB RB 41 2232 S 77 St 477-0550-000 C-2, RB RB 42 2316 S 77 St 477-0550-000 C-2, RB RB 43 2255-57 S 76 St 477-06000 C-2, RB RB 44 2315 S 76 St 476-0660-000 C-2, RB RB 44 2315 S 76 St 476-0660-000 C-2, RB RB 44 2315 S 76 St 476-0660-000 C-2, RB RB	8	8733 W Lincoln Ave	487-0011-000	C-2, RB	C-2
11         8717 W Lincoln Ave         487-0014-000         C-2, RB         C-2           12         87** W Lincoln Ave         487-0017-001         C-2, RB         C-2           13         2319 S 86 St         487-0023-003         C-2, RB         RB           14         2317 S 85 St         487-0028-001         C-2, RB         RB           15         8516 W Lincoln Ave         478-0493-001         C-2, RB         RC           16         2316 S 85 St         487-0003-003         C-2, RB         RB           17         8416-18 W Lincoln Ave         478-0492-000         C-2, RB         C-2           18         2237-39 S 84 St         478-0492-000         C-2, RB         C-2           19         2315 S 84 St         487-0004-001         C-2, RB         RB           20         2316 S 84 St         488-0373-001         C-2, RB         RB           21         2319-21 S 83 St         488-0352-000         C-2, RB         RB           22         2312 S 83 St         488-0345-000         C-2, RB         RB           23         2322-24 S 83 St         488-0327-000         C-2, RB         RB           24         2321 S 82 St         488-0241-001         C-2, RB         RB <td>9</td> <td>8727 W Lincoln Ave</td> <td>487-0012-000</td> <td>C-2, RB</td> <td>C-2</td>	9	8727 W Lincoln Ave	487-0012-000	C-2, RB	C-2
12 87** W Lincoln Ave 487-0017-001 C-2, RB RB RB   13 2319 S 86 St 487-0023-003 C-2, RB RB   14 2317 S 85 St 487-0028-001 C-2, RB RB   15 8516 W Lincoln Ave 478-0493-001 C-2, RB RB   16 2316 S 85 St 487-0003-003 C-2, RB RB   17 8416-18 W Lincoln Ave 478-0490-000 C-2, RB C-2   18 2237-39 S 84 St 478-0492-000 C-2, RB C-2   19 2315 S 84 St 487-0004-001 C-2, RB RB   20 2316 S 84 St 487-0004-001 C-2, RB RB   20 2316 S 84 St 488-0373-001 C-2, RB RB   21 2319-21 S 83 St 488-0352-000 C-2, RB RB   22 2312 S 83 St 488-0345-000 C-2, RB RB   23 2322-24 S 83 St 488-0344-001 C-2, RB RB   24 2321 S 82 St 488-0344-001 C-2, RB RB   25 2318-20 S 82 St 488-0242-001 C-2, RB RB   26 2317 S 81 St 488-0242-001 C-2, RB RB   27 2234 S 81 St 488-0261-000 C-2, RB RB   28 2316 S 81 St 488-0261-000 C-2, RB RB   29 2237 S 80 St 477-0614-000 C-2, RB RB   29 2237 S 80 St 477-0614-000 C-2, RB RB   30 2323 S 80 St 477-0595-000 C-2, RB RB   31 2240 S 80 St 477-0595-000 C-2, RB RB   32 2233 S 79 St 477-0596-000 C-2, RB RB   33 2240 S 79 St 477-0576-000 C-2, RB RB   34 2241 S 78 St 477-0576-000 C-2, RB RB   35 2236 S 78 St 477-0579-001 C-2, RB RB   36 2240 S 78 ST 477-0576-000 C-2, RB RB   37 7726 W Lincoln Ave 477-0554-000 C-2, RB RB   38 7718 W Lincoln Ave 477-0553-000 C-2, RB RB   39 2233-35 S 77 St 477-0550-001 C-2, RB RB   40 22315 S 77 St 488-0025-000 C-2, RB RB   41 2232 S 77 St 488-0025-000 C-2, RB RB   42 2316 S 78 St 477-0550-001 C-2, RB RB   43 2255-57 S 76 St 477-0550-000 C-2, RB RB   44 2316 S 77 St 488-0025-000 C-2, RB RB   45 2256 S 76 St 476-0660-000 C-2, RB RB   46 2256 S 76 St 476-0660-000 C-2, RB RB   47 2256 S 76 St 476-0660-000 C-2, RB RB   48 2256 S 76 St 476-0660-000 C-2, RB RB   48 2256 S 76 St 476-0660-000 C-2, RB RB   48 2255-57 S 76 St 477-05000 C-2, RB RB   48 2255-57 S 76 St 477-05000 C-2, RB RB   48 2255-57 S 76 St 477-0560-000 C-2, RB RB   48 2255-57 S 76 St 477-0560-000 C-2, RB RB   48 2255-57 S 76 St 477-0560-000 C-2, RB RB   49 2255-57 S 76 St 477-0500-000 C-2, RB RB   40 2256 S 76 St 476-0660-000 C-2, RB RB   41	10	8723 W Lincoln Ave	487-0013-000	C-2, RB	C-2
13	11	8717 W Lincoln Ave	487-0014-000	C-2, RB	C-2
14       2317 S 85 St       487-0028-001       C-2, RB       RB         15       8516 W Lincoln Ave       478-0493-001       C-2, RB       RC         16       2316 S 85 St       487-0003-003       C-2, RB       RB         17       8416-18 W Lincoln Ave       478-0490-000       C-2, RB       C-2         18       2237-39 S 84 St       478-0492-000       C-2, RB       C-2         19       2315 S 84 St       487-0004-001       C-2, RB       RB         20       2316 S 84 St       488-0352-000       C-2, RB       RB         21       2319-21 S 83 St       488-0345-000       C-2, RB       RB         22       2312 S 83 St       488-0345-000       C-2, RB       RB         23       2322-24 S 83 St       488-0344-001       C-2, RB       RB         24       2321 S 82 St       488-0327-000       C-2, RB       RB         25       2318-20 S 82 St       488-0261-000       C-2, RB       RB         26       2317 S 81 St       488-0218-000       C-2, RB       RB         27       2234 S 81 St       477-0614-000       C-2, RB       RB         28       2316 S 81 St       488-0218-000       C-2, RB       RB     <	12	87** W Lincoln Ave	487-0017-001	C-2, RB	C-2
15         8516 W Lincoln Ave         478-0493-001         C-2, RB         RB           16         2316 S 85 St         487-0003-003         C-2, RB         RB           17         8416-18 W Lincoln Ave         478-0490-000         C-2, RB         C-2           18         2237-39 S 84 St         478-0492-000         C-2, RB         C-2           19         2315 S 84 St         487-0004-001         C-2, RB         RB           20         2316 S 84 St         488-0373-001         C-2, RB         RB           21         2319-21 S 83 St         488-0352-000         C-2, RB         RB           21         2319-21 S 83 St         488-0345-000         C-2, RB         RB           23         2322-24 S 83 St         488-0344-001         C-2, RB         RB           23         2322-24 S 83 St         488-0344-001         C-2, RB         RB           24         2321 S 82 St         488-0341-000         C-2, RB         RB           25         2318-20 S 82 St         488-0241-000         C-2, RB         RB           26         2317 S 81 St         477-0614-000         C-2, RB         RB           27         2234 S 80 St         477-05900         C-2, RB         RB </td <td>13</td> <td>2319 S 86 St</td> <td>487-0023-003</td> <td>C-2, RB</td> <td>RB</td>	13	2319 S 86 St	487-0023-003	C-2, RB	RB
16       2316 S 85 St       487-0003-003       C-2, RB       RB         17       8416-18 W Lincoln Ave       478-0490-000       C-2, RB       C-2         18       2237-39 S 84 St       478-0492-000       C-2, RB       C-2         19       2315 S 84 St       487-0004-001       C-2, RB       RB         20       2316 S 84 St       488-0373-001       C-2, RB       RB         21       2319-21 S 83 St       488-0352-000       C-2, RB       RB         22       2312 S 83 St       488-0345-000       C-2, RB       RB         23       2322-24 S 83 St       488-0344-001       C-2, RB       RB         24       2321 S 82 St       488-0344-001       C-2, RB       RB         25       2318-20 S 82 St       488-0242-001       C-2, RB       RB         26       2317 S 81 St       488-0218-000       C-2, RB       RB         27       2234 S 81 St       488-0218-000       C-2, RB       RB         28       2316 S 81 St       477-0614-000       C-2, RB       RB         30       2323 S 80 St       477-0595-000       C-2, RB       RB         31       2240 S 79 St       477-0599-001       C-2, RB       RB	14	2317 S 85 St	487-0028-001	C-2, RB	RB
17       8416-18 W Lincoln Ave       478-0490-000       C-2, RB       C-2         18       2237-39 S 84 St       478-0492-000       C-2, RB       C-2         19       2315 S 84 St       487-0004-001       C-2, RB       RB         20       2316 S 84 St       488-0373-001       C-2, RB       RB         21       2319-21 S 83 St       488-0352-000       C-2, RB       RB         22       2312 S 83 St       488-0345-000       C-2, RB       RB         23       2322-24 S 83 St       488-0345-000       C-2, RB       RB         24       2321 S 82 St       488-0327-000       C-2, RB       RB         25       2318-20 S 82 St       488-0221-000       C-2, RB       RB         26       2317 S 81 St       488-0221-000       C-2, RB       RB         27       2234 S 81 St       477-0614-000       C-2, RB       RB         28       2316 S 81 St       477-0510-000       C-2, RB       RB         30       2323 S 80 St       477-0595-000       C-2, RB       RB         31       2240 S 80 St       477-0595-000       C-2, RB       RB         32       2233 S 79 St       477-0570-000       C-2, RB       RB	15	8516 W Lincoln Ave	478-0493-001	C-2, RB	RC
18       2237-39 S 84 St       478-0492-000       C-2, RB       C-2         19       2315 S 84 St       487-0004-001       C-2, RB       RB         20       2316 S 84 St       488-0373-001       C-2, RB       RB         21       2319-21 S 83 St       488-0352-000       C-2, RB       RB         22       2312 S 83 St       488-0345-000       C-2, RB       RB         23       2322-24 S 83 St       488-0344-001       C-2, RB       RB         24       2321 S 82 St       488-0327-000       C-2, RB       RB         25       2318-20 S 82 St       488-0242-001       C-2, RB       RB         26       2317 S 81 St       488-0261-000       C-2, RB       RB         27       2234 S 81 St       488-0218-000       C-2, RB       RB         28       2316 S 81 St       488-0218-000       C-2, RB       RB         29       2237 S 80 St       477-0614-000       C-2, RB       RB         30       2323 S 80 St       477-0595-000       C-2, RB       RB         31       2240 S 80 St       477-0595-000       C-2, RB       RB         32       2233 S 79 St       477-0579-001       C-2, RB       RB	16	2316 S 85 St	487-0003-003	C-2, RB	RB
18       2237-39 S 84 St       478-0492-000       C-2, RB       C-2         19       2315 S 84 St       487-0004-001       C-2, RB       RB         20       2316 S 84 St       488-0373-001       C-2, RB       RB         21       2319-21 S 83 St       488-0352-000       C-2, RB       RB         22       2312 S 83 St       488-0345-000       C-2, RB       RB         23       2322-24 S 83 St       488-0347-000       C-2, RB       RB         24       2321 S 82 St       488-0327-000       C-2, RB       RB         25       2318-20 S 82 St       488-0242-001       C-2, RB       RB         26       2317 S 81 St       488-0261-000       C-2, RB       RB         27       2234 S 81 St       488-0218-000       C-2, RB       RB         28       2316 S 81 St       488-0218-000       C-2, RB       RB         29       2237 S 80 St       477-0610-000       C-2, RB       RB         30       2323 S 80 St       477-0595-000       C-2, RB       RB         31       2240 S 80 St       477-0595-000       C-2, RB       RB         32       2233 S 79 St       477-0576-000       C-2, RB       RB	17	8416-18 W Lincoln Ave	478-0490-000	C-2, RB	C-2
20	18	2237-39 S 84 St	478-0492-000		C-2
21	19	2315 S 84 St	487-0004-001	C-2, RB	RB
22       2312 S 83 St       488-0345-000       C-2, RB       RB         23       2322-24 S 83 St       488-0344-001       C-2, RB       RB         24       2321 S 82 St       488-0327-000       C-2, RB       RB         25       2318-20 S 82 St       488-0242-001       C-2, RB       RB         26       2317 S 81 St       488-0242-000       C-2, RB       RB         27       2234 S 81 St       477-0614-000       C-2, RB       RB         28       2316 S 81 St       488-0218-000       C-2, RB       RB         29       2237 S 80 St       477-0610-000       C-2, RB       RB         30       2323 S 80 St       477-0836-000       C-2, RB       RB         31       2240 S 80 St       477-0595-000       C-2, RB       RB         32       2233 S 79 St       477-0591-000       C-2, RB       RB         33       2240 S 79 St       477-0579-001       C-2, RB       RB         34       2241 S 78 St       477-0557-000       C-2, RB       RB         35       2236 S 78 St       477-0556-000       C-2, RB       RB         36       2240 S 78 ST       477-0550-001       C-2, RB       RB <td< td=""><td>20</td><td>2316 S 84 St</td><td>488-0373-001</td><td>C-2, RB</td><td>RB</td></td<>	20	2316 S 84 St	488-0373-001	C-2, RB	RB
23       2322-24 S 83 St       488-0344-001       C-2, RB       RB         24       2321 S 82 St       488-0327-000       C-2, RB       RB         25       2318-20 S 82 St       488-0242-001       C-2, RB       RB         26       2317 S 81 St       488-0261-000       C-2, RB       RB         27       2234 S 81 St       477-0614-000       C-2, RB       RB         28       2316 S 81 St       488-0218-000       C-2, RB       RB         29       2237 S 80 St       477-0610-000       C-2, RB       RB         30       2323 S 80 St       477-0595-000       C-2, RB       RB         31       2240 S 80 St       477-0595-000       C-2, RB       RB         32       2233 S 79 St       477-0591-000       C-2, RB       RB         33       2240 S 79 St       477-0579-001       C-2, RB       RB         34       2241 S 78 St       477-0576-000       C-2, RB       RB         35       2236 S 78 St       477-0556-000       C-2, RB       RB         36       2240 S 77 St       477-0550-001       C-2, RB       RB         37       7726 W Lincoln Ave       477-0550-001       C-2, RB       RB	21	2319-21 S 83 St	488-0352-000	C-2, RB	RB
24       2321 S 82 St       488-0327-000       C-2, RB       RB         25       2318-20 S 82 St       488-0242-001       C-2, RB       RB         26       2317 S 81 St       488-0261-000       C-2, RB       RB         27       2234 S 81 St       477-0614-000       C-2, RB       RB         28       2316 S 81 St       488-0218-000       C-2, RB       RB         29       2237 S 80 St       477-0610-000       C-2, RB       RB         30       2323 S 80 St       477-0595-000       C-2, RB       RB         31       2240 S 80 St       477-0595-000       C-2, RB       RB         32       2233 S 79 St       477-0591-000       C-2, RB       RB         33       2240 S 79 St       477-0576-000       C-2, RB       RB         34       2241 S 78 St       477-0576-000       C-2, RB       RB         35       2236 S 78 St       477-0556-000       C-2, RB       RB         36       2240 S 78 ST       477-0554-000       C-2, RB       RB         37       7726 W Lincoln Ave       477-0550-001       C-2, RB       RB         39       2233-35 S 77 St       477-0550-001       C-2, RB       RB	22	2312 S 83 St	488-0345-000	C-2, RB	RB
25       2318-20 S 82 St       488-0242-001       C-2, RB       RB         26       2317 S 81 St       488-0261-000       C-2, RB       RB         27       2234 S 81 St       477-0614-000       C-2, RB       RB         28       2316 S 81 St       488-0218-000       C-2, RB       RB         29       2237 S 80 St       477-0610-000       C-2, RB       RB         30       2323 S 80 St       477-0836-000       C-2, RB       RB         31       2240 S 80 St       477-0595-000       C-2, RB       RB         32       2233 S 79 St       477-0591-000       C-2, RB       RB         33       2240 S 79 St       477-0579-001       C-2, RB       RB         34       2241 S 78 St       477-0576-000       C-2, RB       RB         35       2236 S 78 St       477-0557-000       C-2, RB       RB         36       2240 S 78 ST       477-0554-000       C-2, RB       RB         37       7726 W Lincoln Ave       477-0553-000       C-2, RB       RB         39       2233-35 S 77 St       477-0550-001       C-2, RB       RB         40       2317 S 77 St       488-0046-000       C-2, RB       RB	23	2322-24 S 83 St	488-0344-001	C-2, RB	RB
26       2317 S 81 St       488-0261-000       C-2, RB       RB         27       2234 S 81 St       477-0614-000       C-2, RB       RB         28       2316 S 81 St       488-0218-000       C-2, RB       RB         29       2237 S 80 St       477-0610-000       C-2, RB       RB         30       2323 S 80 St       477-0836-000       C-2, RB       RB         31       2240 S 80 St       477-0595-000       C-2, RB       RB         32       2233 S 79 St       477-0591-000       C-2, RB       RB         33       2240 S 79 St       477-0579-001       C-2, RB       RB         34       2241 S 78 St       477-0576-000       C-2, RB       RB         35       2236 S 78 St       477-0557-000       C-2, RB       RB         36       2240 S 78 ST       477-0556-000       C-2, RB       RB         37       7726 W Lincoln Ave       477-0554-000       C-2, RB       RB         38       7718 W Lincoln Ave       477-0550-001       C-2, RB       RB         40       2317 S 77 St       488-0046-000       C-2, RB       RB         41       2232 S 77 St       477-0540-000       C-2, RB       RB	24	2321 S 82 St	488-0327-000	C-2, RB	RB
27       2234 S 81 St       477-0614-000       C-2, RB       RB         28       2316 S 81 St       488-0218-000       C-2, RB       RB         29       2237 S 80 St       477-0610-000       C-2, RB       RB         30       2323 S 80 St       477-0836-000       C-2, RB       RB         31       2240 S 80 St       477-0595-000       C-2, RB       RB         32       2233 S 79 St       477-0591-000       C-2, RB       RB         33       2240 S 79 St       477-0579-001       C-2, RB       RB         34       2241 S 78 St       477-0576-000       C-2, RB       RB         35       2236 S 78 St       477-0557-000       C-2, RB       RB         36       2240 S 78 ST       477-0556-000       C-2, RB       RB         37       7726 W Lincoln Ave       477-0554-000       C-2, RB       RB         38       7718 W Lincoln Ave       477-0550-001       C-2, RB       RB         40       2317 S 77 St       488-0046-000       C-2, RB       RB         41       2232 S 77 St       477-0540-000       C-2, RB       RB         42       2316 S 77 St       488-0025-000       C-2, RB       RB	25	2318-20 S 82 St	488-0242-001	C-2, RB	RB
28       2316 S 81 St       488-0218-000       C-2, RB       RB         29       2237 S 80 St       477-0610-000       C-2, RB       RB         30       2323 S 80 St       477-0836-000       C-2, RB       RB         31       2240 S 80 St       477-0595-000       C-2, RB       RB         32       2233 S 79 St       477-0591-000       C-2, RB       RB         33       2240 S 79 St       477-0579-001       C-2, RB       RB         34       2241 S 78 St       477-0576-000       C-2, RB       RB         35       2236 S 78 St       477-0557-000       C-2, RB       RB         36       2240 S 78 ST       477-0556-000       C-2, RB       RB         37       7726 W Lincoln Ave       477-0554-000       C-2, RB       RB         38       7718 W Lincoln Ave       477-0553-000       C-2, RB       RB         39       2233-35 S 77 St       477-0550-001       C-2, RB       RB         40       2317 S 77 St       488-0046-000       C-2, RB       RB         41       2232 S 77 St       477-0540-000       C-2, RB       RB         42       2316 S 77 St       488-0025-000       C-2, RB       RB	26	2317 S 81 St	488-0261-000	C-2, RB	RB
29       2237 S 80 St       477-0610-000       C-2, RB       RB         30       2323 S 80 St       477-0836-000       C-2, RB       RB         31       2240 S 80 St       477-0595-000       C-2, RB       RB         32       2233 S 79 St       477-0591-000       C-2, RB       RB         33       2240 S 79 St       477-0579-001       C-2, RB       RB         34       2241 S 78 St       477-0576-000       C-2, RB       RB         35       2236 S 78 St       477-0557-000       C-2, RB       RB         36       2240 S 78 ST       477-0556-000       C-2, RB       RB         37       7726 W Lincoln Ave       477-0554-000       C-2, RB       RB         38       7718 W Lincoln Ave       477-0550-001       C-2, RB       RB         40       2317 S 77 St       488-0046-000       C-2, RB       RB         41       2232 S 77 St       477-0540-000       C-2, RB       RB         42       2316 S 77 St       488-0025-000       C-2, RB       RB         43       2255-57 S 76 St       477-0820-000       C-2, RB       RB         44       2315 S 76 St       476-0660-000       C-2, RB       RB <td>27</td> <td>2234 S 81 St</td> <td>477-0614-000</td> <td>C-2, RB</td> <td>RB</td>	27	2234 S 81 St	477-0614-000	C-2, RB	RB
30	28	2316 S 81 St	488-0218-000	C-2, RB	RB
31       2240 S 80 St       477-0595-000       C-2, RB       RB         32       2233 S 79 St       477-0591-000       C-2, RB       RB         33       2240 S 79 St       477-0579-001       C-2, RB       RB         34       2241 S 78 St       477-0576-000       C-2, RB       RB         35       2236 S 78 St       477-0557-000       C-2, RB       RB         36       2240 S 78 ST       477-0556-000       C-2, RB       RB         37       7726 W Lincoln Ave       477-0554-000       C-2, RB       RB         38       7718 W Lincoln Ave       477-0553-000       C-2, RB       RB         39       2233-35 S 77 St       477-0550-001       C-2, RB       RB         40       2317 S 77 St       488-0046-000       C-2, RB       RB         41       2232 S 77 St       477-0540-000       C-2, RB       RB         42       2316 S 77 St       488-0025-000       C-2, RB       RB         43       2255-57 S 76 St       477-0820-000       C-2, RB       RB         44       2315 S 76 St       488-0002-003       C-2, RB       RB         45       2256 S 76 St       476-0660-000       C-2, RB       RB <td>29</td> <td>2237 S 80 St</td> <td>477-0610-000</td> <td>C-2, RB</td> <td>RB</td>	29	2237 S 80 St	477-0610-000	C-2, RB	RB
32       2233 S 79 St       477-0591-000       C-2, RB       RB         33       2240 S 79 St       477-0579-001       C-2, RB       RB         34       2241 S 78 St       477-0576-000       C-2, RB       RB         35       2236 S 78 St       477-0557-000       C-2, RB       RB         36       2240 S 78 ST       477-0556-000       C-2, RB       RB         37       7726 W Lincoln Ave       477-0554-000       C-2, RB       RB         38       7718 W Lincoln Ave       477-0553-000       C-2, RB       RB         39       2233-35 S 77 St       477-0550-001       C-2, RB       RB         40       2317 S 77 St       488-0046-000       C-2, RB       RB         41       2232 S 77 St       477-0540-000       C-2, RB       RB         42       2316 S 77 St       488-0025-000       C-2, RB       RB         43       2255-57 S 76 St       477-0820-000       C-2, RB       RB         44       2315 S 76 St       488-0002-003       C-2, RB       RB         45       2256 S 76 St       476-0660-000       C-2, RB       RB	30	2323 S 80 St	477-0836-000	C-2, RB	RB
33	31	2240 S 80 St	477-0595-000	C-2, RB	RB
34       2241 S 78 St       477-0576-000       C-2, RB       RB         35       2236 S 78 St       477-0557-000       C-2, RB       RB         36       2240 S 78 ST       477-0556-000       C-2, RB       RB         37       7726 W Lincoln Ave       477-0554-000       C-2, RB       RB         38       7718 W Lincoln Ave       477-0553-000       C-2, RB       RB         39       2233-35 S 77 St       477-0550-001       C-2, RB       RB         40       2317 S 77 St       488-0046-000       C-2, RB       RB         41       2232 S 77 St       477-0540-000       C-2, RB       RB         42       2316 S 77 St       488-0025-000       C-2, RB       RB         43       2255-57 S 76 St       477-0820-000       C-2, RB       RB         44       2315 S 76 St       488-0002-003       C-2, RB       RB         44       2315 S 76 St       476-0660-000       C-2, RB       RB	32	2233 S 79 St	477-0591-000	C-2, RB	RB
35       2236 S 78 St       477-0557-000       C-2, RB       RB         36       2240 S 78 ST       477-0556-000       C-2, RB       RB         37       7726 W Lincoln Ave       477-0554-000       C-2, RB       RB         38       7718 W Lincoln Ave       477-0553-000       C-2, RB       RB         39       2233-35 S 77 St       477-0550-001       C-2, RB       RB         40       2317 S 77 St       488-0046-000       C-2, RB       RB         41       2232 S 77 St       477-0540-000       C-2, RB       RB         42       2316 S 77 St       488-0025-000       C-2, RB       RB         43       2255-57 S 76 St       477-0820-000       C-2, RB       RB         44       2315 S 76 St       488-0002-003       C-2, RB       C-2         45       2256 S 76 St       476-0660-000       C-2, RB       RB	33	2240 S 79 St	477-0579-001	C-2, RB	RB
36       2240 S 78 ST       477-0556-000       C-2, RB       RB         37       7726 W Lincoln Ave       477-0554-000       C-2, RB       RB         38       7718 W Lincoln Ave       477-0553-000       C-2, RB       RB         39       2233-35 S 77 St       477-0550-001       C-2, RB       RB         40       2317 S 77 St       488-0046-000       C-2, RB       RB         41       2232 S 77 St       477-0540-000       C-2, RB       RB         42       2316 S 77 St       488-0025-000       C-2, RB       RB         43       2255-57 S 76 St       477-0820-000       C-2, RB       RB         44       2315 S 76 St       488-0002-003       C-2, RB       C-2         45       2256 S 76 St       476-0660-000       C-2, RB       RB	34	2241 S 78 St	477-0576-000	C-2, RB	RB
37       7726 W Lincoln Ave       477-0554-000       C-2, RB       RB         38       7718 W Lincoln Ave       477-0553-000       C-2, RB       RB         39       2233-35 S 77 St       477-0550-001       C-2, RB       RB         40       2317 S 77 St       488-0046-000       C-2, RB       RB         41       2232 S 77 St       477-0540-000       C-2, RB       RB         42       2316 S 77 St       488-0025-000       C-2, RB       RB         43       2255-57 S 76 St       477-0820-000       C-2, RB       RB         44       2315 S 76 St       488-0002-003       C-2, RB       C-2         45       2256 S 76 St       476-0660-000       C-2, RB       RB	35	2236 S 78 St	477-0557-000	C-2, RB	RB
38       7718 W Lincoln Ave       477-0553-000       C-2, RB       RB         39       2233-35 S 77 St       477-0550-001       C-2, RB       RB         40       2317 S 77 St       488-0046-000       C-2, RB       RB         41       2232 S 77 St       477-0540-000       C-2, RB       RB         42       2316 S 77 St       488-0025-000       C-2, RB       RB         43       2255-57 S 76 St       477-0820-000       C-2, RB       RB         44       2315 S 76 St       488-0002-003       C-2, RB       C-2         45       2256 S 76 St       476-0660-000       C-2, RB       RB	36	2240 S 78 ST	477-0556-000	C-2, RB	RB
39	37	7726 W Lincoln Ave	477-0554-000	C-2, RB	RB
40       2317 S 77 St       488-0046-000       C-2, RB       RB         41       2232 S 77 St       477-0540-000       C-2, RB       RB         42       2316 S 77 St       488-0025-000       C-2, RB       RB         43       2255-57 S 76 St       477-0820-000       C-2, RB       RB         44       2315 S 76 St       488-0002-003       C-2, RB       C-2         45       2256 S 76 St       476-0660-000       C-2, RB       RB	38	7718 W Lincoln Ave	477-0553-000	C-2, RB	RB
41       2232 S 77 St       477-0540-000       C-2, RB       RB         42       2316 S 77 St       488-0025-000       C-2, RB       RB         43       2255-57 S 76 St       477-0820-000       C-2, RB       RB         44       2315 S 76 St       488-0002-003       C-2, RB       C-2         45       2256 S 76 St       476-0660-000       C-2, RB       RB	39	2233-35 S 77 St	477-0550-001	C-2, RB	RB
42       2316 S 77 St       488-0025-000       C-2, RB       RB         43       2255-57 S 76 St       477-0820-000       C-2, RB       RB         44       2315 S 76 St       488-0002-003       C-2, RB       C-2         45       2256 S 76 St       476-0660-000       C-2, RB       RB	40	2317 S 77 St	488-0046-000	C-2, RB	RB
43       2255-57 S 76 St       477-0820-000       C-2, RB       RB         44       2315 S 76 St       488-0002-003       C-2, RB       C-2         45       2256 S 76 St       476-0660-000       C-2, RB       RB	41	2232 S 77 St	477-0540-000	C-2, RB	RB
44 2315 S 76 St 488-0002-003 C-2, RB C-2 45 2256 S 76 St 476-0660-000 C-2, RB RB	42	2316 S 77 St	488-0025-000	C-2, RB	RB
45 2256 S 76 St 476-0660-000 C-2, RB RB	43	2255-57 S 76 St	477-0820-000	C-2, RB	RB
· ·	44	2315 S 76 St	488-0002-003	C-2, RB	C-2
46 7530 W Lincoln Ave 476-0659-000 C-2, RB C-2			476-0660-000		
	46	7530 W Lincoln Ave	476-0659-000	C-2, RB	C-2

Map ID	Address	Taxkey	<b>Existing Zoning</b>	<b>Proposed Zoning</b>
47	2316 S 76 St	489-0361-001	C-2, RB	RB
48	2257 S 75 St	476-0655-000	C-2, RB	RB
49	2321 S 75 St	489-0335-000	C-2, RB	RB
50	2318 S 75 St	489-0330-000	C-2, RB	RB
51	2319 S 74 St	489-0307-000	C-2, RB	RB
52	2318 S 74 St	489-0299-000	C-2, RB	RB
53	2323 S 73 St	489-0278-000	C-2, RB	RB
54	2318 S 73 St	489-0270-002	C-2, RB	RB
55	2319 S 72 St	489-0246-000	C-2, RB	RB
EG	2307-2353 S 60 St & 6021-	400 0004 004	C 2 DD	DC
56	6023 W Lincoln Ave	490-0001-001	C-2, RB	RC
57	5923 W Lincoln Ave	491-0148-000	C-2, RB	C-2
58	5909 W Lincoln Ave	491-0147-000	C-2, RB	C-2
59	5330 W Lincoln Ave	474-0012-000	C-2	M-1
60	5318 W Lincoln Ave	474-0011-001	M-1, C-2	M-1
61	5300 W Lincoln Ave	474-0010-002	M-1, C-2	M-1
62	52** W Lincoln Ave	474-0010-005	C-2	M-1
63	5132-5202 W Lincoln Ave	474-0008-003	M-1, C-2	M-1
64	5000-16 W Lincoln Ave	474-0007-003	M-1, C-2	M-1

# Nathan Hale

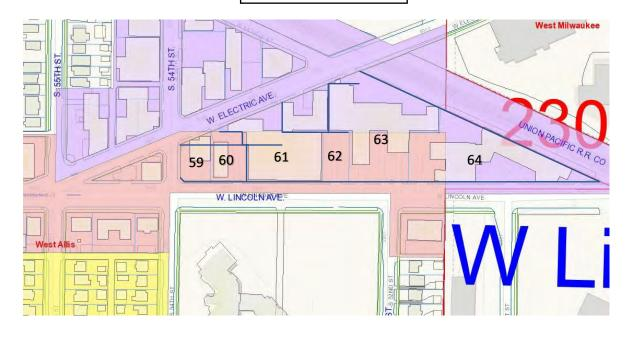






# 59-6000 Block W. LINCOLNAVE WEINCOLNAVE ST 58 S

# 51-5300 Block





Tuesday, October 18, 2022 7:00 p.m.

Bolton Ida Gail Trust 2316 S 85 St West Allis, WI 53227

NOTICE IS HEREBY GIVEN that the Common Council of the City of West Allis will conduct a public hearing on Tuesday October 18, 2022, at 7:00 P.M., or soon thereafter in the Common Council Chambers of West Allis City Hall, 7525 W. Greenfield Avenue, West Allis, Wisconsin on the:

Ordinance to amend section 19.01, the Official West Allis Zoning Map, for certain properties along the W. Lincoln Ave. corridor in alignment with the 2040 Comprehensive Plan.

Additional project information, comments or questions or concerns can be addressed by emailing planning@westalliswi.gov or calling 414-302-8460.

You may express your opinion in writing to the <u>clerk@westalliswi.gov</u>, prior to the meeting, or in person at the public hearing at the above date, time and location.

Dated at West Allis, Wisconsin, this September 16 City Clerk PUBLISH: September 23, 2022 and September 30, 2022 O-2022-0145

## NONDISCRIMINATION STATEMENT

The City of West Allis does not discriminate against individuals on the basis of race, color, religion, age, marital or veterans' status, sex, national origin, disability or any other legally protected status in the admission or access to, or treatment or employment in, its services, programs or activities.

### AMERICANS WITH DISABILITIES ACT NOTICE

Upon reasonable notice, the City will furnish appropriate auxiliary aids and services, when necessary, to afford individuals with disabilities an equal opportunity to participate in and enjoy benefits of a service, program or activity provided by the City.

# LIMITED ENGLISH PROFICIENCY STATEMENT



September 16, 2022

RE: Ordinance to amend section 19.01, the Official West Allis Zoning Map, for certain properties along the W. Lincoln Ave. corridor in alignment with the 2040 Comprehensive Plan

Dear property owner,

This letter is an invitation to attend the public hearing regarding rezoning properties along the Lincoln Ave corridor. Your property has been identified as a potential candidate for rezoning by the City of West Allis Common Council.

Most proposed rezonings will change a property's zoning from "split" (ex: C-2 commercial and RB residential) to the most appropriate district of the two. Properties directly along Lincoln Ave will typically be adjusted to solely a commercial district while properties that are not directly along Lincoln Ave will typically be adjusted to a residential-only district.

The proposed zoning changes are intended to:

- 1. Eliminate split zoning (where a single property is in multiple zoning districts) to avoid confusion
- 2. Align the corridor's zoning with the 2040 Comprehensive Plan and Future Land Use Map
- 3. Encourage more organized and consistent development
- 4. Guide future development towards the City's vision of a vibrant, active, commercial and residential mixed-use corridor

# What this means for you

Zoning districts determine what uses are allowed and how a given property can be built upon. In most cases, rezoned properties will be unaffected. If rezoned, any existing uses will be allowed to continue to operate. Rezoning may impact what a property can be used for in the future and how new structures on the property can be built.

### **Public Meeting Information**

**Location:** City Hall, 7525 W. Greenfield Ave.

**Date:** Tuesday, October 18

**Time:** 7:00 pm

If you have questions, please contact the Planning & Zoning office at <u>planning@westalliswi.gov</u>, or by calling Steve Schaer at (414) 302-8466 or Zac Roder at (414) 302-8465.

Steven J. Schaer, AICP

Manager, Planning & Zoning Office

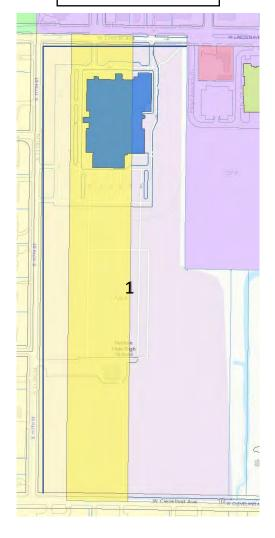
City of West Allis


# **Lincoln Ave Corridor Rezonings**

	Lilicolli A	o Cominadi	ixczoiiiig.	•
Map ID	Address	Taxkey	<b>Existing Zoning</b>	Proposed Zoning
1	11601 W Lincoln Ave - 2606-10 S 117 St	483-9999-002	RA-1, RA-3, RC	RC
2	9333 W Lincoln Ave	486-0012-001	RA-3, RC	C-2
3	2213 S 93 St	479-0775-000	C-2, RB	RB
4	2214 S 93 St	479-0802-000	C-2, RB	RB
5	2215 S 92 St	479-0796-000	C-2, RB	RB
6	9121-27 W Lincoln Ave	487-0091-000	C-2, RB	C-2
7	9105 W Lincoln Ave	487-0088-001	C-2, RB	C-2
8	8733 W Lincoln Ave	487-0011-000	C-2, RB	C-2
9	8727 W Lincoln Ave	487-0012-000	C-2, RB	C-2
10	8723 W Lincoln Ave	487-0013-000	C-2, RB	C-2
11	8717 W Lincoln Ave	487-0014-000	C-2, RB	C-2
12	87** W Lincoln Ave	487-0017-001	C-2, RB	C-2
13	2319 S 86 St	487-0023-003	C-2, RB	RB
14	2317 S 85 St	487-0028-001	C-2, RB	RB
15	8516 W Lincoln Ave	478-0493-001	C-2, RB	RC
16	2316 S 85 St	487-0003-003	C-2, RB	RB
17	8416-18 W Lincoln Ave	478-0490-000	C-2, RB	C-2
18	2237-39 S 84 St	478-0492-000	C-2, RB	C-2
19	2315 S 84 St	487-0004-001	C-2, RB	RB
20	2316 S 84 St	488-0373-001	C-2, RB	RB
21	2319-21 S 83 St	488-0352-000	C-2, RB	RB
22	2312 S 83 St	488-0345-000	C-2, RB	RB
23	2322-24 S 83 St	488-0344-001	C-2, RB	RB
24	2321 S 82 St	488-0327-000	C-2, RB	RB
25	2318-20 S 82 St	488-0242-001	C-2, RB	RB
26	2317 S 81 St	488-0261-000	C-2, RB	RB
27	2234 S 81 St	477-0614-000	C-2, RB	RB
28	2316 S 81 St	488-0218-000	C-2, RB	RB
29	2237 S 80 St	477-0610-000	C-2, RB	RB
30	2323 S 80 St	477-0836-000	C-2, RB	RB
31	2240 S 80 St	477-0595-000	C-2, RB	RB
32	2233 S 79 St	477-0591-000	C-2, RB	RB
33	2240 S 79 St	477-0579-001	C-2, RB	RB
34	2241 S 78 St	477-0576-000	C-2, RB	RB
35	2236 S 78 St	477-0557-000	C-2, RB	RB
36	2240 S 78 ST	477-0556-000	C-2, RB	RB
37	7726 W Lincoln Ave	477-0554-000	C-2, RB	RB
38	7718 W Lincoln Ave	477-0553-000	C-2, RB	RB
39	2233-35 S 77 St	477-0550-001	C-2, RB	RB
40	2317 S 77 St	488-0046-000	C-2, RB	RB
41	2232 S 77 St	477-0540-000	C-2, RB	RB
42	2316 S 77 St	488-0025-000	C-2, RB	RB
43	2255-57 S 76 St	477-0820-000	C-2, RB	RB
44	2315 S 76 St	488-0002-003	C-2, RB	C-2
45	2256 S 76 St	476-0660-000	C-2, RB	RB
46	7530 W Lincoln Ave	476-0659-000	C-2, RB	C-2

Map ID	Address	Taxkey	<b>Existing Zoning</b>	Proposed Zoning
47	2316 S 76 St	489-0361-001	C-2, RB	RB
48	2257 S 75 St	476-0655-000	C-2, RB	RB
49	2321 S 75 St	489-0335-000	C-2, RB	RB
50	2318 S 75 St	489-0330-000	C-2, RB	RB
51	2319 S 74 St	489-0307-000	C-2, RB	RB
52	2318 S 74 St	489-0299-000	C-2, RB	RB
53	2323 S 73 St	489-0278-000	C-2, RB	RB
54	2318 S 73 St	489-0270-002	C-2, RB	RB
55	2319 S 72 St	489-0246-000	C-2, RB	RB
56	2307-2353 S 60 St & 6021- 6023 W Lincoln Ave	490-0001-001	C-2, RB	RC
57	5923 W Lincoln Ave	491-0148-000	C-2, RB	C-2
58	5909 W Lincoln Ave	491-0147-000	C-2, RB	C-2
59	5330 W Lincoln Ave	474-0012-000	C-2	M-1
60	5318 W Lincoln Ave	474-0011-001	M-1, C-2	M-1
61	5300 W Lincoln Ave	474-0010-002	M-1, C-2	M-1
62	52** W Lincoln Ave	474-0010-005	C-2	M-1
63	5132-5202 W Lincoln Ave	474-0008-003	M-1, C-2	M-1
64	5000-16 W Lincoln Ave	474-0007-003	M-1, C-2	M-1

# Nathan Hale

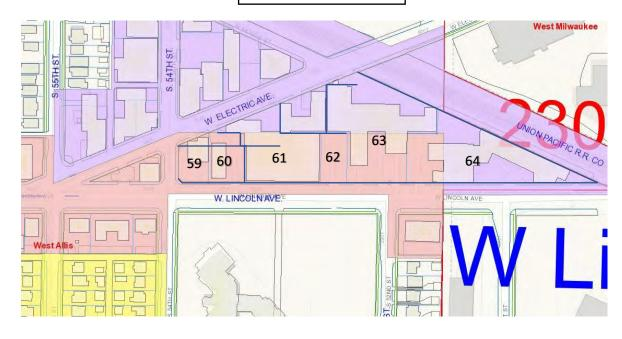






# 59-6000 Block W. LINCOLNAVE. 57 58 18 0028 8

# 51-5300 Block





Tuesday, October 18, 2022 7:00 p.m.

Juan Gabriel Rivera 8416 W Lincoln Ave West Allis, WI 53227

NOTICE IS HEREBY GIVEN that the Common Council of the City of West Allis will conduct a public hearing on Tuesday October 18, 2022, at 7:00 P.M., or soon thereafter in the Common Council Chambers of West Allis City Hall, 7525 W. Greenfield Avenue, West Allis, Wisconsin on the:

Ordinance to amend section 19.01, the Official West Allis Zoning Map, for certain properties along the W. Lincoln Ave. corridor in alignment with the 2040 Comprehensive Plan.

Additional project information, comments or questions or concerns can be addressed by emailing planning@westalliswi.gov or calling 414-302-8460.

You may express your opinion in writing to the <u>clerk@westalliswi.gov</u>, prior to the meeting, or in person at the public hearing at the above date, time and location.

Dated at West Allis, Wisconsin, this September 16 City Clerk PUBLISH: September 23, 2022 and September 30, 2022 O-2022-0145

## NONDISCRIMINATION STATEMENT

The City of West Allis does not discriminate against individuals on the basis of race, color, religion, age, marital or veterans' status, sex, national origin, disability or any other legally protected status in the admission or access to, or treatment or employment in, its services, programs or activities.

### AMERICANS WITH DISABILITIES ACT NOTICE

Upon reasonable notice, the City will furnish appropriate auxiliary aids and services, when necessary, to afford individuals with disabilities an equal opportunity to participate in and enjoy benefits of a service, program or activity provided by the City.

# LIMITED ENGLISH PROFICIENCY STATEMENT



RE: Ordinance to amend section 19.01, the Official West Allis Zoning Map, for certain properties along the W. Lincoln Ave. corridor in alignment with the 2040 Comprehensive Plan

Dear property owner,

This letter is an invitation to attend the public hearing regarding rezoning properties along the Lincoln Ave corridor. Your property has been identified as a potential candidate for rezoning by the City of West Allis Common Council.

Most proposed rezonings will change a property's zoning from "split" (ex: C-2 commercial and RB residential) to the most appropriate district of the two. Properties directly along Lincoln Ave will typically be adjusted to solely a commercial district while properties that are not directly along Lincoln Ave will typically be adjusted to a residential-only district.

The proposed zoning changes are intended to:

- 1. Eliminate split zoning (where a single property is in multiple zoning districts) to avoid confusion
- 2. Align the corridor's zoning with the 2040 Comprehensive Plan and Future Land Use Map
- 3. Encourage more organized and consistent development
- 4. Guide future development towards the City's vision of a vibrant, active, commercial and residential mixed-use corridor

### What this means for you

Zoning districts determine what uses are allowed and how a given property can be built upon. In most cases, rezoned properties will be unaffected. If rezoned, any existing uses will be allowed to continue to operate. Rezoning may impact what a property can be used for in the future and how new structures on the property can be built.

### **Public Meeting Information**

**Location:** City Hall, 7525 W. Greenfield Ave.

**Date:** Tuesday, October 18

**Time:** 7:00 pm

If you have questions, please contact the Planning & Zoning office at <u>planning@westalliswi.gov</u>, or by calling Steve Schaer at (414) 302-8466 or Zac Roder at (414) 302-8465.

Steven J. Schaer, AICP


Manager, Planning & Zoning Office


# **Lincoln Ave Corridor Rezonings**

	LIIICOIII A	C Communication	i itezoiiiig.	3
Map ID	Address	Taxkey	<b>Existing Zoning</b>	Proposed Zoning
1	11601 W Lincoln Ave - 2606-10 S 117 St	483-9999-002	RA-1, RA-3, RC	RC
2	9333 W Lincoln Ave	486-0012-001	RA-3, RC	C-2
3	2213 S 93 St	479-0775-000	C-2, RB	RB
4	2214 S 93 St	479-0802-000	C-2, RB	RB
5	2215 S 92 St	479-0796-000	C-2, RB	RB
6	9121-27 W Lincoln Ave	487-0091-000	C-2, RB	C-2
7	9105 W Lincoln Ave	487-0088-001	C-2, RB	C-2
8	8733 W Lincoln Ave	487-0011-000	C-2, RB	C-2
9	8727 W Lincoln Ave	487-0012-000	C-2, RB	C-2
10	8723 W Lincoln Ave	487-0013-000	C-2, RB	C-2
11	8717 W Lincoln Ave	487-0014-000	C-2, RB	C-2
12	87** W Lincoln Ave	487-0017-001	C-2, RB	C-2
13	2319 S 86 St	487-0023-003	C-2, RB	RB
14	2317 S 85 St	487-0028-001	C-2, RB	RB
15	8516 W Lincoln Ave	478-0493-001	C-2, RB	RC
16	2316 S 85 St	487-0003-003	C-2, RB	RB
17	8416-18 W Lincoln Ave	478-0490-000	C-2, RB	C-2
18	2237-39 S 84 St	478-0492-000	C-2, RB	C-2
19	2315 S 84 St	487-0004-001	C-2, RB	RB
20	2316 S 84 St	488-0373-001	C-2, RB	RB
21	2319-21 S 83 St	488-0352-000	C-2, RB	RB
22	2312 S 83 St	488-0345-000	C-2, RB	RB
23	2322-24 S 83 St	488-0344-001	C-2, RB	RB
24	2321 S 82 St	488-0327-000	C-2, RB	RB
25	2318-20 S 82 St	488-0242-001	C-2, RB	RB
26	2317 S 81 St	488-0261-000	C-2, RB	RB
27	2234 S 81 St	477-0614-000	C-2, RB	RB
28	2316 S 81 St	488-0218-000	C-2, RB	RB
29	2237 S 80 St	477-0610-000	C-2, RB	RB
30	2323 S 80 St	477-0836-000	C-2, RB	RB
31	2240 S 80 St	477-0595-000	C-2, RB	RB
32	2233 S 79 St	477-0591-000	C-2, RB	RB
33	2240 S 79 St	477-0579-001	C-2, RB	RB
34	2241 S 78 St	477-0576-000	C-2, RB	RB
35	2236 S 78 St	477-0557-000	C-2, RB	RB
36	2240 S 78 ST	477-0556-000	C-2, RB	RB
37	7726 W Lincoln Ave	477-0554-000	C-2, RB	RB
38	7718 W Lincoln Ave	477-0553-000	C-2, RB	RB
39	2233-35 S 77 St	477-0550-001	C-2, RB	RB
40	2317 S 77 St	488-0046-000	C-2, RB	RB
41	2232 S 77 St	477-0540-000	C-2, RB	RB
42	2316 S 77 St	488-0025-000	C-2, RB	RB
43	2255-57 S 76 St	477-0820-000	C-2, RB	RB
44	2315 S 76 St	488-0002-003	C-2, RB	C-2
45	2256 S 76 St	476-0660-000	C-2, RB	RB
46	7530 W Lincoln Ave	476-0659-000	C-2, RB	C-2

Map ID	Address	Taxkey	<b>Existing Zoning</b>	Proposed Zoning
47	2316 S 76 St	489-0361-001	C-2, RB	RB
48	2257 S 75 St	476-0655-000	C-2, RB	RB
49	2321 S 75 St	489-0335-000	C-2, RB	RB
50	2318 S 75 St	489-0330-000	C-2, RB	RB
51	2319 S 74 St	489-0307-000	C-2, RB	RB
52	2318 S 74 St	489-0299-000	C-2, RB	RB
53	2323 S 73 St	489-0278-000	C-2, RB	RB
54	2318 S 73 St	489-0270-002	C-2, RB	RB
55	2319 S 72 St	489-0246-000	C-2, RB	RB
EG	2307-2353 S 60 St & 6021-	400 0004 004		DC
56	6023 W Lincoln Ave	490-0001-001	C-2, RB	RC
57	5923 W Lincoln Ave	491-0148-000	C-2, RB	C-2
58	5909 W Lincoln Ave	491-0147-000	C-2, RB	C-2
59	5330 W Lincoln Ave	474-0012-000	C-2	M-1
60	5318 W Lincoln Ave	474-0011-001	M-1, C-2	M-1
61	5300 W Lincoln Ave	474-0010-002	M-1, C-2	M-1
62	52** W Lincoln Ave	474-0010-005	C-2	M-1
63	5132-5202 W Lincoln Ave	474-0008-003	M-1, C-2	M-1
64	5000-16 W Lincoln Ave	474-0007-003	M-1, C-2	M-1

# Nathan Hale








# 59-6000 Block W. LINCOLNAVE ST 58 ST 58

# 51-5300 Block





# CITY OF WEST ALLIS NOTICE OF PUBLIC HEARING

Tuesday, October 18, 2022 7:00 p.m.

Ninoshka Marie Rivera 2484 S 18th St Milwaukee, WI 53215

NOTICE IS HEREBY GIVEN that the Common Council of the City of West Allis will conduct a public hearing on Tuesday October 18, 2022, at 7:00 P.M., or soon thereafter in the Common Council Chambers of West Allis City Hall, 7525 W. Greenfield Avenue, West Allis, Wisconsin on the:

Ordinance to amend section 19.01, the Official West Allis Zoning Map, for certain properties along the W. Lincoln Ave. corridor in alignment with the 2040 Comprehensive Plan.

Additional project information, comments or questions or concerns can be addressed by emailing planning@westalliswi.gov or calling 414-302-8460.

You may express your opinion in writing to the <u>clerk@westalliswi.gov</u>, prior to the meeting, or in person at the public hearing at the above date, time and location.

Dated at West Allis, Wisconsin, this September 16 City Clerk PUBLISH: September 23, 2022 and September 30, 2022 O-2022-0145

### NONDISCRIMINATION STATEMENT

The City of West Allis does not discriminate against individuals on the basis of race, color, religion, age, marital or veterans' status, sex, national origin, disability or any other legally protected status in the admission or access to, or treatment or employment in, its services, programs or activities.

### AMERICANS WITH DISABILITIES ACT NOTICE

Upon reasonable notice, the City will furnish appropriate auxiliary aids and services, when necessary, to afford individuals with disabilities an equal opportunity to participate in and enjoy benefits of a service, program or activity provided by the City.

### LIMITED ENGLISH PROFICIENCY STATEMENT

It is the policy of the City of West Allis to provide language access services to populations of persons with Limited English Proficiency (LEP) who are eligible to be served or likely to be directly affected by our programs. Such services will be focused on providing meaningful access to our programs, services and/or benefits



RE: Ordinance to amend section 19.01, the Official West Allis Zoning Map, for certain properties along the W. Lincoln Ave. corridor in alignment with the 2040 Comprehensive Plan

Dear property owner,

This letter is an invitation to attend the public hearing regarding rezoning properties along the Lincoln Ave corridor. Your property has been identified as a potential candidate for rezoning by the City of West Allis Common Council.

Most proposed rezonings will change a property's zoning from "split" (ex: C-2 commercial and RB residential) to the most appropriate district of the two. Properties directly along Lincoln Ave will typically be adjusted to solely a commercial district while properties that are not directly along Lincoln Ave will typically be adjusted to a residential-only district.

The proposed zoning changes are intended to:

- 1. Eliminate split zoning (where a single property is in multiple zoning districts) to avoid confusion
- 2. Align the corridor's zoning with the 2040 Comprehensive Plan and Future Land Use Map
- 3. Encourage more organized and consistent development
- 4. Guide future development towards the City's vision of a vibrant, active, commercial and residential mixed-use corridor

### What this means for you

Zoning districts determine what uses are allowed and how a given property can be built upon. In most cases, rezoned properties will be unaffected. If rezoned, any existing uses will be allowed to continue to operate. Rezoning may impact what a property can be used for in the future and how new structures on the property can be built.

### **Public Meeting Information**

**Location:** City Hall, 7525 W. Greenfield Ave.

**Date:** Tuesday, October 18

**Time:** 7:00 pm

If you have questions, please contact the Planning & Zoning office at <u>planning@westalliswi.gov</u>, or by calling Steve Schaer at (414) 302-8466 or Zac Roder at (414) 302-8465.

Steven J. Schaer, AICP

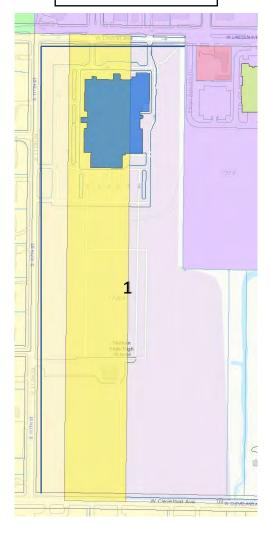
Manager, Planning & Zoning Office


# **Lincoln Ave Corridor Rezonings**

11601 W Lincoln Ave - 2606-10 S 117 St	Map ID	Address	Taxkey	Existing Zoning	
2005-105 T17 ST 2 9333 W Lincoln Ave 486-0012-001 RA-3, RC C-2 3 2213 S 93 St 479-0775-000 C-2, RB RB 4 2214 S 93 St 479-0802-000 C-2, RB RB 5 2215 S 92 St 479-096-000 C-2, RB RB 6 9121-27 W Lincoln Ave 487-0091-000 C-2, RB C-2 7 9105 W Lincoln Ave 487-0091-000 C-2, RB C-2 8 8733 W Lincoln Ave 487-0011-000 C-2, RB C-2 9 8727 W Lincoln Ave 487-0012-000 C-2, RB C-2 10 8723 W Lincoln Ave 487-0013-000 C-2, RB C-2 11 8717 W Lincoln Ave 487-0013-000 C-2, RB C-2 12 87** W Lincoln Ave 487-0017-001 C-2, RB C-2 13 2319 S 86 St 487-0023-003 C-2, RB RB 14 2317 S 85 St 487-0023-003 C-2, RB RB 15 8516 W Lincoln Ave 478-0493-001 C-2, RB RB 16 2316 S 85 St 487-003-003 C-2, RB RB 17 8416-18 W Lincoln Ave 478-0490-000 C-2, RB RB 18 2237-39 S 84 St 478-0492-000 C-2, RB RB 20 2316 S 84 St 487-0024-000 C-2, RB RB 21 2319-21 S 83 St 488-0352-000 C-2, RB RB 22 2312 S 83 St 488-0352-000 C-2, RB RB 23 2322-24 S 83 St 488-0352-000 C-2, RB RB 24 2321 S 82 St 488-0327-000 C-2, RB RB 25 2318-20 S 82 St 488-0345-000 C-2, RB RB 26 2317 S 81 St 488-0344-001 C-2, RB RB 27 2234 S 81 St 488-034-000 C-2, RB RB 28 2316 S 81 St 488-034-000 C-2, RB RB 29 2237 S 80 St 488-034-000 C-2, RB RB 20 2316 S 84 St 488-034-000 C-2, RB RB 21 2319-21 S 83 St 488-034-000 C-2, RB RB 24 2321 S 82 St 488-0327-000 C-2, RB RB 25 2318-20 S 82 St 488-0327-000 C-2, RB RB 26 2317 S 81 St 488-034-000 C-2, RB RB 27 2234 S 81 St 488-034-000 C-2, RB RB 28 236 S 81 St 488-034-000 C-2, RB RB 29 2237 S 80 St 477-0614-000 C-2, RB RB 30 2232 S 80 St 477-0636-000 C-2, RB RB 31 2240 S 80 St 477-0595-000 C-2, RB RB 32 2233 S 79 St 477-0556-000 C-2, RB RB 33 2240 S 78 St 477-0556-000 C-2, RB RB 34 2241 S 78 St 477-0556-000 C-2, RB RB 35 2236 S 76 St 477-0550-001 C-2, RB RB 36 2240 S 78 ST 477-0550-001 C-2, RB RB 37 7726 W Lincoln Ave 477-0550-000 C-2, RB RB 38 7718 W Lincoln Ave 477-0550-000 C-2, RB RB 39 2233-35 S 77 St 477-0550-000 C-2, RB RB 31 2240 S 78 St 477-0550-000 C-2, RB RB 31 2240 S 76 St 477-0550-000 C-2, RB RB 31 2255-57 S 76 St 477-0560-000 C-2, RB RB 34 2255-57 S 76 St	1	11601 W Lincoln Ave -	183 0000 003		PC
3	ı	2606-10 S 117 St	403-9999-002	NA-1, NA-3, NO	NO
4         2214 S 93 St         479-0802-000         C-2, RB         RB           5         2215 S 92 St         479-0796-000         C-2, RB         C-2           6         9121-27 W Lincoln Ave         487-0091-000         C-2, RB         C-2           7         9105 W Lincoln Ave         487-0011-000         C-2, RB         C-2           8         8733 W Lincoln Ave         487-0012-000         C-2, RB         C-2           9         8727 W Lincoln Ave         487-0013-000         C-2, RB         C-2           10         8723 W Lincoln Ave         487-0013-000         C-2, RB         C-2           11         8717 W Lincoln Ave         487-0014-000         C-2, RB         C-2           12         87** W Lincoln Ave         487-0023-003         C-2, RB         C-2           13         2319 S 86 St         487-0028-001         C-2, RB         RB           14         2317 S 85 St         487-0028-001         C-2, RB         RB           15         8516 W Lincoln Ave         478-0493-001         C-2, RB         RB           17         8416-18 W Lincoln Ave         478-0492-000         C-2, RB         RB           17         8416-18 W Lincoln Ave         478-0492-000		9333 W Lincoln Ave	486-0012-001	RA-3, RC	C-2
5         2215 S 92 St         479-0796-000         C-2, RB         RB           6         9121-27 W Lincoln Ave         487-0091-000         C-2, RB         C-2           7         9105 W Lincoln Ave         487-0010-000         C-2, RB         C-2           8         8733 W Lincoln Ave         487-0011-000         C-2, RB         C-2           9         8727 W Lincoln Ave         487-0013-000         C-2, RB         C-2           10         8723 W Lincoln Ave         487-0014-000         C-2, RB         C-2           11         8717 W Lincoln Ave         487-0014-000         C-2, RB         C-2           12         87** W Lincoln Ave         487-0023-003         C-2, RB         C-2           13         2319 S 86 St         487-0028-001         C-2, RB         RB           14         2317 S 85 St         487-0028-001         C-2, RB         RB           15         8516 W Lincoln Ave         478-0493-001         C-2, RB         RC           16         2316 S 85 St         487-0003-003         C-2, RB         RB           17         8416-18 W Lincoln Ave         478-0490-000         C-2, RB         C-2           18         22315 S 84 St         487-0001-000         C-2, RB	3	2213 S 93 St	479-0775-000	C-2, RB	RB
6 9121-27 W Lincoln Ave 487-0091-000 C-2, RB C-2 7 9105 W Lincoln Ave 487-0088-001 C-2, RB C-2 8 8733 W Lincoln Ave 487-0011-000 C-2, RB C-2 9 8727 W Lincoln Ave 487-0012-000 C-2, RB C-2 10 8723 W Lincoln Ave 487-0013-000 C-2, RB C-2 11 8717 W Lincoln Ave 487-0013-000 C-2, RB C-2 12 87** W Lincoln Ave 487-0017-001 C-2, RB C-2 13 2319 S 86 St 487-0023-003 C-2, RB RB 14 2317 S 85 St 487-0023-003 C-2, RB RB 15 8516 W Lincoln Ave 478-0493-001 C-2, RB RB 16 2316 S 85 St 487-003-003 C-2, RB RB 17 8416-18 W Lincoln Ave 478-0493-001 C-2, RB RB 17 8416-18 W Lincoln Ave 478-0490-000 C-2, RB RB 18 2237-39 S 84 St 478-0492-000 C-2, RB RB 20 2316 S 84 St 488-0373-001 C-2, RB RB 21 2319-21 S 83 St 488-0345-000 C-2, RB RB 22 2312 S 83 St 488-0345-000 C-2, RB RB 23 2322-24 S 83 St 488-0345-000 C-2, RB RB 24 2321 S 82 St 488-0344-001 C-2, RB RB 25 2318-20 S 82 St 488-0344-001 C-2, RB RB 26 2317 S 81 St 488-0241-000 C-2, RB RB 27 2234 S 81 St 488-0261-000 C-2, RB RB 28 2316 S 81 St 488-0261-000 C-2, RB RB 29 2237 S 80 St 477-0614-000 C-2, RB RB 29 2237 S 80 St 477-0636-000 C-2, RB RB 30 2323 S 80 St 477-0836-000 C-2, RB RB 31 2240 S 80 St 477-0836-000 C-2, RB RB 32 2233 S 79 St 477-0595-000 C-2, RB RB 33 2240 S 79 St 477-0595-000 C-2, RB RB 34 2241 S 78 St 477-0595-000 C-2, RB RB 35 2236 S 78 St 477-0595-000 C-2, RB RB 36 2240 S 79 St 477-0595-000 C-2, RB RB 37 7726 W Lincoln Ave 477-0554-000 C-2, RB RB 38 7718 W Lincoln Ave 477-0554-000 C-2, RB RB 39 2233 S S 77 St 477-0554-000 C-2, RB RB 40 2315 S 75 St 477-0540-000 C-2, RB RB 41 2232 S 77 St 477-0540-000 C-2, RB RB 42 2316 S 77 St 488-0025-000 C-2, RB RB 43 2255-57 S 76 St 477-0600-000 C-2, RB RB 44 2315 S 76 St 477-0600-000 C-2, RB RB 45 2256 S 76 St 477-0600-000 C-2, RB RB 46 2315 S 76 St 477-0600-000 C-2, RB RB 47 2236 S 77 St 477-0600-000 C-2, RB RB 48 2255-57 S 76 St 477-0600-000 C-2, RB RB 48 2255-57 S 76 St 477-0600-000 C-2, RB RB		2214 S 93 St	479-0802-000	C-2, RB	RB
7 9105 W Lincoln Ave 487-0088-001 C-2, RB C-2 8 8733 W Lincoln Ave 487-0011-000 C-2, RB C-2 9 8727 W Lincoln Ave 487-0013-000 C-2, RB C-2 10 8723 W Lincoln Ave 487-0013-000 C-2, RB C-2 11 8717 W Lincoln Ave 487-0013-000 C-2, RB C-2 12 87** W Lincoln Ave 487-0014-000 C-2, RB C-2 13 2319 S 86 St 487-0023-003 C-2, RB RB 14 2317 S 85 St 487-0028-001 C-2, RB RB 15 8516 W Lincoln Ave 478-0493-001 C-2, RB RB 16 2316 S 85 St 487-00208-001 C-2, RB RB 17 8416-18 W Lincoln Ave 478-0490-000 C-2, RB RB 18 2237-39 S 84 St 487-0004-001 C-2, RB RB 19 2315 S 84 St 487-0004-001 C-2, RB RB 20 2316 S 84 St 488-0373-001 C-2, RB RB 21 2319-21 S 83 St 488-0352-000 C-2, RB RB 22 2312 S 83 St 488-0352-000 C-2, RB RB 23 2322-24 S 83 St 488-0344-001 C-2, RB RB 24 2321 S 82 St 488-0344-001 C-2, RB RB 25 2318-20 S 82 St 488-0344-001 C-2, RB RB 26 2317 S 81 St 488-0344-001 C-2, RB RB 27 2234 S 81 St 488-0344-001 C-2, RB RB 28 23 2322-24 S 83 St 488-03404-001 C-2, RB RB 29 2312 S 82 St 488-0342-000 C-2, RB RB 20 2316 S 82 St 488-03404-001 C-2, RB RB 21 2319-21 S 83 St 488-0240-001 C-2, RB RB 22 2312 S 83 St 488-0344-001 C-2, RB RB 23 2322-24 S 83 St 488-0344-001 C-2, RB RB 24 2321 S 82 St 488-0344-001 C-2, RB RB 25 2318-20 S 82 St 488-0240-001 C-2, RB RB 26 2317 S 81 St 488-0240-001 C-2, RB RB 27 2234 S 81 St 488-0240-000 C-2, RB RB 28 2316 S 81 St 488-0240-000 C-2, RB RB 30 2323 S 80 St 477-0614-000 C-2, RB RB 31 2240 S 80 St 477-0595-000 C-2, RB RB 32 2233 S 80 St 477-0595-000 C-2, RB RB 33 2240 S 79 St 477-0595-000 C-2, RB RB 34 2241 S 78 St 477-0557-000 C-2, RB RB 35 2236 S 78 St 477-0557-000 C-2, RB RB 36 2240 S 78 ST 477-0556-000 C-2, RB RB 37 7726 W Lincoln Ave 477-0553-000 C-2, RB RB 38 7718 W Lincoln Ave 477-0550-000 C-2, RB RB 39 2233 S 80 St 477-0550-000 C-2, RB RB 40 2315 S 76 St 476-0660-000 C-2, RB RB 41 2232 S 77 St 488-0025-000 C-2, RB RB 42 2316 S 77 St 488-0025-000 C-2, RB RB 43 2255-57 S 76 St 476-0660-000 C-2, RB RB 44 2315 S 76 St 476-0660-000 C-2, RB RB	5	2215 S 92 St	479-0796-000	C-2, RB	RB
8 8733 W Lincoln Ave 487-0011-000 C-2, RB C-2 9 8727 W Lincoln Ave 487-0012-000 C-2, RB C-2 10 8723 W Lincoln Ave 487-0013-000 C-2, RB C-2 11 8717 W Lincoln Ave 487-0014-000 C-2, RB C-2 12 87** W Lincoln Ave 487-0014-001 C-2, RB C-2 13 2319 S 86 St 487-0028-003 C-2, RB RB 14 2317 S 85 St 487-0028-001 C-2, RB RB 15 8516 W Lincoln Ave 478-0493-001 C-2, RB RB 16 2316 S 85 St 487-0028-001 C-2, RB RB 17 8416-18 W Lincoln Ave 478-0493-001 C-2, RB RB 18 2237-39 S 84 St 487-0003-003 C-2, RB RB 19 2315 S 84 St 487-0004-000 C-2, RB C-2 19 2315 S 84 St 488-0492-000 C-2, RB RB 20 2316 S 84 St 488-0345-000 C-2, RB RB 21 2319-21 S 83 St 488-0345-000 C-2, RB RB 22 2312 S 83 St 488-0344-001 C-2, RB RB 23 2322-24 S 83 St 488-0344-001 C-2, RB RB 24 2321 S 82 St 488-0342-000 C-2, RB RB 25 2318-20 S 82 St 488-0342-000 C-2, RB RB 26 2317 S 81 St 488-0261-000 C-2, RB RB 27 2234 S 81 St 488-0261-000 C-2, RB RB 28 23 18 S 81 St 488-0261-000 C-2, RB RB 29 2237 S 80 St 477-0614-000 C-2, RB RB 30 2323 S 80 St 477-0614-000 C-2, RB RB 31 2240 S 80 St 477-0614-000 C-2, RB RB 32 2233 S 80 St 477-0614-000 C-2, RB RB 33 2220 S 82 St 488-0261-000 C-2, RB RB 34 2240 S 79 St 477-0595-000 C-2, RB RB 35 2233 S 79 St 477-0595-000 C-2, RB RB 36 2240 S 78 ST 477-0576-000 C-2, RB RB 37 7726 W Lincoln Ave 477-0556-000 C-2, RB RB 38 7718 W Lincoln Ave 477-0556-000 C-2, RB RB 39 2233-3 S 87 St 477-0556-000 C-2, RB RB 40 2317 S 77 St 488-0025-000 C-2, RB RB 41 2232 S 77 St 477-0550-000 C-2, RB RB 42 2231 S 77 St 488-0025-000 C-2, RB RB 43 2255-57 S 76 St 477-0550-000 C-2, RB RB 44 2315 S 76 St 477-0550-000 C-2, RB RB 45 2256 S 76 St 477-0560-000 C-2, RB RB 46 2255-57 S 76 St 477-0550-000 C-2, RB RB 47 2236 S 77 St 477-0550-000 C-2, RB RB 48 2255-57 S 76 St 477-0560-000 C-2, RB RB 48 2255-57 S 76 St 477-0560-000 C-2, RB RB 48 2255-57 S 76 St 477-0560-000 C-2, RB RB 49 2255-57 S 76 St 477-0560-000 C-2, RB RB 40 2316 S 77 St 488-0025-000 C-2, RB RB 41 2232 S 77 St 477-0560-000 C-2, RB RB 42 2316 S 77 St 488-0025-000 C-2, RB RB 43 2255-57 S 76 St 477-0560-000	6	9121-27 W Lincoln Ave	487-0091-000	C-2, RB	C-2
9 8727 W Lincoln Ave 487-0012-000 C-2, RB C-2 10 8723 W Lincoln Ave 487-0013-000 C-2, RB C-2 11 8717 W Lincoln Ave 487-0014-000 C-2, RB C-2 12 87** W Lincoln Ave 487-0017-001 C-2, RB C-2 13 2319 S 86 St 487-0023-003 C-2, RB RB 14 2317 S 85 St 487-0023-001 C-2, RB RB 15 8516 W Lincoln Ave 478-0493-001 C-2, RB RB 16 2316 S 85 St 487-0003-003 C-2, RB RB 17 8416-18 W Lincoln Ave 478-0493-001 C-2, RB RB 17 8416-18 W Lincoln Ave 478-0490-000 C-2, RB RB 19 2315 S 84 St 487-0004-001 C-2, RB RB 20 2316 S 84 St 488-0373-001 C-2, RB RB 21 2319-21 S 83 St 488-0352-000 C-2, RB RB 22 2312 S 83 St 488-0352-000 C-2, RB RB 23 2322-24 S 83 St 488-0352-000 C-2, RB RB 24 2321 S 82 St 488-0352-000 C-2, RB RB 25 2318-20 S 82 St 488-0327-000 C-2, RB RB 26 2317 S 81 St 488-0327-000 C-2, RB RB 27 2234 S 81 St 488-0327-000 C-2, RB RB 28 2318-20 S 82 St 488-0242-001 C-2, RB RB 29 2237 S 80 St 488-0242-001 C-2, RB RB 20 2316 S 81 St 488-0242-001 C-2, RB RB 21 2319-21 S 83 St 488-0242-001 C-2, RB RB 22 2312 S 83 St 488-0242-001 C-2, RB RB 23 2322-34 S 81 St 488-0240-000 C-2, RB RB 24 2321 S 81 St 488-0240-000 C-2, RB RB 25 2318-20 S 82 St 488-0240-000 C-2, RB RB 26 2317 S 81 St 488-0261-000 C-2, RB RB 27 2234 S 81 St 488-0261-000 C-2, RB RB 28 2316 S 81 St 488-0261-000 C-2, RB RB 29 2237 S 80 St 477-0610-000 C-2, RB RB 30 2323 S 80 St 477-0610-000 C-2, RB RB 31 2240 S 80 St 477-0690-000 C-2, RB RB 32 2223 S 79 St 477-0690-000 C-2, RB RB 33 2240 S 79 St 477-0590-000 C-2, RB RB 34 2241 S 78 St 477-0590-000 C-2, RB RB 35 2236 S 78 St 477-0590-000 C-2, RB RB 36 2240 S 79 St 477-0590-000 C-2, RB RB 37 7726 W Lincoln Ave 477-0550-000 C-2, RB RB 39 2233-S5 S 77 St 477-0550-000 C-2, RB RB 40 2315 S 76 St 478-0600-000 C-2, RB RB 41 2232 S 77 St 477-0560-000 C-2, RB RB 42 2316 S 77 St 477-0560-000 C-2, RB RB 43 2255-57 S 76 St 477-0600-000 C-2, RB RB 44 2315 S 76 St 478-0600-000 C-2, RB RB 44 2315 S 76 St 478-0600-000 C-2, RB RB 45 2256 S 76 St 476-0600-000 C-2, RB RB	7	9105 W Lincoln Ave	487-0088-001	C-2, RB	C-2
10 8723 W Lincoln Ave 487-0013-000 C-2, RB C-2 11 8717 W Lincoln Ave 487-0014-000 C-2, RB C-2 12 87** W Lincoln Ave 487-0017-001 C-2, RB C-2 13 2319 S 86 St 487-0023-003 C-2, RB RB 14 2317 S 85 St 487-0028-001 C-2, RB RB 15 8516 W Lincoln Ave 478-0493-001 C-2, RB RB 16 2316 S 85 St 487-003-003 C-2, RB RB 17 8416-18 W Lincoln Ave 478-0493-001 C-2, RB RB 17 8416-18 W Lincoln Ave 478-0493-000 C-2, RB C-2 18 2237-39 S 84 St 487-0004-000 C-2, RB RB 20 2316 S 84 St 487-0004-001 C-2, RB RB 21 2319-21 S 83 St 488-0352-000 C-2, RB RB 22 2312 S 83 St 488-0352-000 C-2, RB RB 23 2322-24 S 83 St 488-0345-000 C-2, RB RB 24 2321 S 82 St 488-0345-000 C-2, RB RB 25 2318-20 S 82 St 488-0345-000 C-2, RB RB 26 2317 S 81 St 488-0345-000 C-2, RB RB 27 2234 S 81 St 488-034001 C-2, RB RB 28 2316 S 81 St 488-0242-001 C-2, RB RB 29 2237 S 80 St 488-0242-001 C-2, RB RB 20 2316 S 84 St 488-0345-000 C-2, RB RB 21 2339-21 S 83 St 488-0345-000 C-2, RB RB 22 2318-20 S 82 St 488-0242-001 C-2, RB RB 23 2322-24 S 83 St 488-0242-001 C-2, RB RB 24 2321 S 81 St 488-0240-000 C-2, RB RB 25 2318-20 S 82 St 488-0240-000 C-2, RB RB 26 2317 S 81 St 488-0240-000 C-2, RB RB 27 2234 S 81 St 477-0614-000 C-2, RB RB 28 2316 S 81 St 477-0614-000 C-2, RB RB 30 2323 S 80 St 477-0610-000 C-2, RB RB 31 2240 S 80 St 477-0610-000 C-2, RB RB 32 2233 S 79 St 477-0610-000 C-2, RB RB 33 2240 S 79 St 477-06595-000 C-2, RB RB 34 2241 S 78 St 477-0595-000 C-2, RB RB 35 2236 S 78 St 477-0595-000 C-2, RB RB 36 2240 S 79 St 477-0595-000 C-2, RB RB 37 7726 W Lincoln Ave 477-0556-000 C-2, RB RB 38 7718 W Lincoln Ave 477-0556-000 C-2, RB RB 39 2233-35 S 77 St 477-0556-000 C-2, RB RB 40 2317 S 77 St 488-0046-000 C-2, RB RB 41 2232 S 77 St 477-0550-000 C-2, RB RB 42 2316 S 77 St 477-0550-000 C-2, RB RB 43 2255-57 S 76 St 477-06000 C-2, RB RB 44 2315 S 76 St 476-0660-000 C-2, RB RB 44 2315 S 76 St 476-0660-000 C-2, RB RB 44 2315 S 76 St 476-0660-000 C-2, RB RB	8	8733 W Lincoln Ave	487-0011-000	C-2, RB	C-2
11         8717 W Lincoln Ave         487-0014-000         C-2, RB         C-2           12         87** W Lincoln Ave         487-0017-001         C-2, RB         C-2           13         2319 S 86 St         487-0023-003         C-2, RB         RB           14         2317 S 85 St         487-0028-001         C-2, RB         RB           15         8516 W Lincoln Ave         478-0493-001         C-2, RB         RC           16         2316 S 85 St         487-0003-003         C-2, RB         RB           17         8416-18 W Lincoln Ave         478-0492-000         C-2, RB         C-2           18         2237-39 S 84 St         478-0492-000         C-2, RB         C-2           19         2315 S 84 St         487-0004-001         C-2, RB         RB           20         2316 S 84 St         488-0373-001         C-2, RB         RB           21         2319-21 S 83 St         488-0352-000         C-2, RB         RB           22         2312 S 83 St         488-0345-000         C-2, RB         RB           23         2322-24 S 83 St         488-0327-000         C-2, RB         RB           24         2321 S 82 St         488-0241-001         C-2, RB         RB <td>9</td> <td>8727 W Lincoln Ave</td> <td>487-0012-000</td> <td>C-2, RB</td> <td>C-2</td>	9	8727 W Lincoln Ave	487-0012-000	C-2, RB	C-2
12 87** W Lincoln Ave 487-0017-001 C-2, RB RB RB   13 2319 S 86 St 487-0023-003 C-2, RB RB   14 2317 S 85 St 487-0028-001 C-2, RB RB   15 8516 W Lincoln Ave 478-0493-001 C-2, RB RB   16 2316 S 85 St 487-0003-003 C-2, RB RB   17 8416-18 W Lincoln Ave 478-0490-000 C-2, RB C-2   18 2237-39 S 84 St 478-0492-000 C-2, RB C-2   19 2315 S 84 St 487-0004-001 C-2, RB RB   20 2316 S 84 St 487-0004-001 C-2, RB RB   20 2316 S 84 St 488-0373-001 C-2, RB RB   21 2319-21 S 83 St 488-0352-000 C-2, RB RB   22 2312 S 83 St 488-0345-000 C-2, RB RB   23 2322-24 S 83 St 488-0344-001 C-2, RB RB   24 2321 S 82 St 488-0344-001 C-2, RB RB   25 2318-20 S 82 St 488-0242-001 C-2, RB RB   26 2317 S 81 St 488-0242-001 C-2, RB RB   27 2234 S 81 St 488-0261-000 C-2, RB RB   28 2316 S 81 St 488-0261-000 C-2, RB RB   29 2237 S 80 St 477-0614-000 C-2, RB RB   29 2237 S 80 St 477-0614-000 C-2, RB RB   30 2323 S 80 St 477-0595-000 C-2, RB RB   31 2240 S 80 St 477-0595-000 C-2, RB RB   32 2233 S 79 St 477-0596-000 C-2, RB RB   33 2240 S 79 St 477-0576-000 C-2, RB RB   34 2241 S 78 St 477-0576-000 C-2, RB RB   35 2236 S 78 St 477-0579-001 C-2, RB RB   36 2240 S 78 ST 477-0576-000 C-2, RB RB   37 7726 W Lincoln Ave 477-0554-000 C-2, RB RB   38 7718 W Lincoln Ave 477-0553-000 C-2, RB RB   39 2233-35 S 77 St 477-0550-001 C-2, RB RB   40 22315 S 77 St 488-0025-000 C-2, RB RB   41 2232 S 77 St 488-0025-000 C-2, RB RB   42 2316 S 78 St 477-0550-001 C-2, RB RB   43 2255-57 S 76 St 477-0550-000 C-2, RB RB   44 2316 S 77 St 488-0025-000 C-2, RB RB   45 2256 S 76 St 476-0660-000 C-2, RB RB   46 2256 S 76 St 476-0660-000 C-2, RB RB   47 2256 S 76 St 476-0660-000 C-2, RB RB   48 2256 S 76 St 476-0660-000 C-2, RB RB   48 2256 S 76 St 476-0660-000 C-2, RB RB   48 2255-57 S 76 St 477-05000 C-2, RB RB   48 2255-57 S 76 St 477-05000 C-2, RB RB   48 2255-57 S 76 St 477-0560-000 C-2, RB RB   48 2255-57 S 76 St 477-0560-000 C-2, RB RB   48 2255-57 S 76 St 477-0560-000 C-2, RB RB   49 2255-57 S 76 St 477-0500-000 C-2, RB RB   40 2256 S 76 St 476-0660-000 C-2, RB RB   41	10	8723 W Lincoln Ave	487-0013-000	C-2, RB	C-2
13	11	8717 W Lincoln Ave	487-0014-000	C-2, RB	C-2
14       2317 S 85 St       487-0028-001       C-2, RB       RB         15       8516 W Lincoln Ave       478-0493-001       C-2, RB       RC         16       2316 S 85 St       487-0003-003       C-2, RB       RB         17       8416-18 W Lincoln Ave       478-0490-000       C-2, RB       C-2         18       2237-39 S 84 St       478-0492-000       C-2, RB       C-2         19       2315 S 84 St       487-0004-001       C-2, RB       RB         20       2316 S 84 St       488-0352-000       C-2, RB       RB         21       2319-21 S 83 St       488-0345-000       C-2, RB       RB         22       2312 S 83 St       488-0345-000       C-2, RB       RB         23       2322-24 S 83 St       488-0344-001       C-2, RB       RB         24       2321 S 82 St       488-0327-000       C-2, RB       RB         25       2318-20 S 82 St       488-0261-000       C-2, RB       RB         26       2317 S 81 St       488-0218-000       C-2, RB       RB         27       2234 S 81 St       477-0614-000       C-2, RB       RB         28       2316 S 81 St       488-0218-000       C-2, RB       RB     <	12	87** W Lincoln Ave	487-0017-001	C-2, RB	C-2
15         8516 W Lincoln Ave         478-0493-001         C-2, RB         RB           16         2316 S 85 St         487-0003-003         C-2, RB         RB           17         8416-18 W Lincoln Ave         478-0490-000         C-2, RB         C-2           18         2237-39 S 84 St         478-0492-000         C-2, RB         C-2           19         2315 S 84 St         487-0004-001         C-2, RB         RB           20         2316 S 84 St         488-0373-001         C-2, RB         RB           21         2319-21 S 83 St         488-0352-000         C-2, RB         RB           21         2319-21 S 83 St         488-0345-000         C-2, RB         RB           23         2322-24 S 83 St         488-0344-001         C-2, RB         RB           23         2322-24 S 83 St         488-0344-001         C-2, RB         RB           24         2321 S 82 St         488-0341-000         C-2, RB         RB           25         2318-20 S 82 St         488-0241-000         C-2, RB         RB           26         2317 S 81 St         477-0614-000         C-2, RB         RB           27         2234 S 80 St         477-05900         C-2, RB         RB </td <td>13</td> <td>2319 S 86 St</td> <td>487-0023-003</td> <td>C-2, RB</td> <td>RB</td>	13	2319 S 86 St	487-0023-003	C-2, RB	RB
16       2316 S 85 St       487-0003-003       C-2, RB       RB         17       8416-18 W Lincoln Ave       478-0490-000       C-2, RB       C-2         18       2237-39 S 84 St       478-0492-000       C-2, RB       C-2         19       2315 S 84 St       487-0004-001       C-2, RB       RB         20       2316 S 84 St       488-0373-001       C-2, RB       RB         21       2319-21 S 83 St       488-0352-000       C-2, RB       RB         22       2312 S 83 St       488-0345-000       C-2, RB       RB         23       2322-24 S 83 St       488-0344-001       C-2, RB       RB         24       2321 S 82 St       488-0344-001       C-2, RB       RB         25       2318-20 S 82 St       488-0242-001       C-2, RB       RB         26       2317 S 81 St       488-0218-000       C-2, RB       RB         27       2234 S 81 St       488-0218-000       C-2, RB       RB         28       2316 S 81 St       477-0614-000       C-2, RB       RB         30       2323 S 80 St       477-0595-000       C-2, RB       RB         31       2240 S 79 St       477-0599-001       C-2, RB       RB	14	2317 S 85 St	487-0028-001	C-2, RB	RB
17       8416-18 W Lincoln Ave       478-0490-000       C-2, RB       C-2         18       2237-39 S 84 St       478-0492-000       C-2, RB       C-2         19       2315 S 84 St       487-0004-001       C-2, RB       RB         20       2316 S 84 St       488-0373-001       C-2, RB       RB         21       2319-21 S 83 St       488-0352-000       C-2, RB       RB         22       2312 S 83 St       488-0345-000       C-2, RB       RB         23       2322-24 S 83 St       488-0345-000       C-2, RB       RB         24       2321 S 82 St       488-0327-000       C-2, RB       RB         25       2318-20 S 82 St       488-0221-000       C-2, RB       RB         26       2317 S 81 St       488-0221-000       C-2, RB       RB         27       2234 S 81 St       477-0614-000       C-2, RB       RB         28       2316 S 81 St       477-0510-000       C-2, RB       RB         30       2323 S 80 St       477-0595-000       C-2, RB       RB         31       2240 S 80 St       477-0595-000       C-2, RB       RB         32       2233 S 79 St       477-0570-000       C-2, RB       RB	15	8516 W Lincoln Ave	478-0493-001	C-2, RB	RC
18       2237-39 S 84 St       478-0492-000       C-2, RB       C-2         19       2315 S 84 St       487-0004-001       C-2, RB       RB         20       2316 S 84 St       488-0373-001       C-2, RB       RB         21       2319-21 S 83 St       488-0352-000       C-2, RB       RB         22       2312 S 83 St       488-0345-000       C-2, RB       RB         23       2322-24 S 83 St       488-0344-001       C-2, RB       RB         24       2321 S 82 St       488-0327-000       C-2, RB       RB         25       2318-20 S 82 St       488-0242-001       C-2, RB       RB         26       2317 S 81 St       488-0261-000       C-2, RB       RB         27       2234 S 81 St       488-0218-000       C-2, RB       RB         28       2316 S 81 St       488-0218-000       C-2, RB       RB         29       2237 S 80 St       477-0614-000       C-2, RB       RB         30       2323 S 80 St       477-0595-000       C-2, RB       RB         31       2240 S 80 St       477-0595-000       C-2, RB       RB         32       2233 S 79 St       477-0579-001       C-2, RB       RB	16	2316 S 85 St	487-0003-003	C-2, RB	RB
18       2237-39 S 84 St       478-0492-000       C-2, RB       C-2         19       2315 S 84 St       487-0004-001       C-2, RB       RB         20       2316 S 84 St       488-0373-001       C-2, RB       RB         21       2319-21 S 83 St       488-0352-000       C-2, RB       RB         22       2312 S 83 St       488-0345-000       C-2, RB       RB         23       2322-24 S 83 St       488-0347-000       C-2, RB       RB         24       2321 S 82 St       488-0327-000       C-2, RB       RB         25       2318-20 S 82 St       488-0242-001       C-2, RB       RB         26       2317 S 81 St       488-0261-000       C-2, RB       RB         27       2234 S 81 St       488-0218-000       C-2, RB       RB         28       2316 S 81 St       488-0218-000       C-2, RB       RB         29       2237 S 80 St       477-0610-000       C-2, RB       RB         30       2323 S 80 St       477-0595-000       C-2, RB       RB         31       2240 S 80 St       477-0595-000       C-2, RB       RB         32       2233 S 79 St       477-0576-000       C-2, RB       RB	17	8416-18 W Lincoln Ave	478-0490-000	C-2, RB	C-2
20	18	2237-39 S 84 St	478-0492-000		C-2
21	19	2315 S 84 St	487-0004-001	C-2, RB	RB
22       2312 S 83 St       488-0345-000       C-2, RB       RB         23       2322-24 S 83 St       488-0344-001       C-2, RB       RB         24       2321 S 82 St       488-0327-000       C-2, RB       RB         25       2318-20 S 82 St       488-0242-001       C-2, RB       RB         26       2317 S 81 St       488-0242-000       C-2, RB       RB         27       2234 S 81 St       477-0614-000       C-2, RB       RB         28       2316 S 81 St       488-0218-000       C-2, RB       RB         29       2237 S 80 St       477-0610-000       C-2, RB       RB         30       2323 S 80 St       477-0836-000       C-2, RB       RB         31       2240 S 80 St       477-0595-000       C-2, RB       RB         32       2233 S 79 St       477-0591-000       C-2, RB       RB         33       2240 S 79 St       477-0579-001       C-2, RB       RB         34       2241 S 78 St       477-0557-000       C-2, RB       RB         35       2236 S 78 St       477-0556-000       C-2, RB       RB         36       2240 S 78 ST       477-0550-001       C-2, RB       RB <td< td=""><td>20</td><td>2316 S 84 St</td><td>488-0373-001</td><td>C-2, RB</td><td>RB</td></td<>	20	2316 S 84 St	488-0373-001	C-2, RB	RB
23       2322-24 S 83 St       488-0344-001       C-2, RB       RB         24       2321 S 82 St       488-0327-000       C-2, RB       RB         25       2318-20 S 82 St       488-0242-001       C-2, RB       RB         26       2317 S 81 St       488-0261-000       C-2, RB       RB         27       2234 S 81 St       477-0614-000       C-2, RB       RB         28       2316 S 81 St       488-0218-000       C-2, RB       RB         29       2237 S 80 St       477-0610-000       C-2, RB       RB         30       2323 S 80 St       477-0595-000       C-2, RB       RB         31       2240 S 80 St       477-0595-000       C-2, RB       RB         32       2233 S 79 St       477-0591-000       C-2, RB       RB         33       2240 S 79 St       477-0579-001       C-2, RB       RB         34       2241 S 78 St       477-0576-000       C-2, RB       RB         35       2236 S 78 St       477-0556-000       C-2, RB       RB         36       2240 S 77 St       477-0550-001       C-2, RB       RB         37       7726 W Lincoln Ave       477-0550-001       C-2, RB       RB	21	2319-21 S 83 St	488-0352-000	C-2, RB	RB
24       2321 S 82 St       488-0327-000       C-2, RB       RB         25       2318-20 S 82 St       488-0242-001       C-2, RB       RB         26       2317 S 81 St       488-0261-000       C-2, RB       RB         27       2234 S 81 St       477-0614-000       C-2, RB       RB         28       2316 S 81 St       488-0218-000       C-2, RB       RB         29       2237 S 80 St       477-0610-000       C-2, RB       RB         30       2323 S 80 St       477-0595-000       C-2, RB       RB         31       2240 S 80 St       477-0595-000       C-2, RB       RB         32       2233 S 79 St       477-0591-000       C-2, RB       RB         33       2240 S 79 St       477-0576-000       C-2, RB       RB         34       2241 S 78 St       477-0576-000       C-2, RB       RB         35       2236 S 78 St       477-0556-000       C-2, RB       RB         36       2240 S 78 ST       477-0554-000       C-2, RB       RB         37       7726 W Lincoln Ave       477-0550-001       C-2, RB       RB         39       2233-35 S 77 St       477-0550-001       C-2, RB       RB	22	2312 S 83 St	488-0345-000	C-2, RB	RB
25       2318-20 S 82 St       488-0242-001       C-2, RB       RB         26       2317 S 81 St       488-0261-000       C-2, RB       RB         27       2234 S 81 St       477-0614-000       C-2, RB       RB         28       2316 S 81 St       488-0218-000       C-2, RB       RB         29       2237 S 80 St       477-0610-000       C-2, RB       RB         30       2323 S 80 St       477-0836-000       C-2, RB       RB         31       2240 S 80 St       477-0595-000       C-2, RB       RB         32       2233 S 79 St       477-0591-000       C-2, RB       RB         33       2240 S 79 St       477-0579-001       C-2, RB       RB         34       2241 S 78 St       477-0576-000       C-2, RB       RB         35       2236 S 78 St       477-0557-000       C-2, RB       RB         36       2240 S 78 ST       477-0554-000       C-2, RB       RB         37       7726 W Lincoln Ave       477-0553-000       C-2, RB       RB         39       2233-35 S 77 St       477-0550-001       C-2, RB       RB         40       2317 S 77 St       488-0046-000       C-2, RB       RB	23	2322-24 S 83 St	488-0344-001	C-2, RB	RB
26       2317 S 81 St       488-0261-000       C-2, RB       RB         27       2234 S 81 St       477-0614-000       C-2, RB       RB         28       2316 S 81 St       488-0218-000       C-2, RB       RB         29       2237 S 80 St       477-0610-000       C-2, RB       RB         30       2323 S 80 St       477-0836-000       C-2, RB       RB         31       2240 S 80 St       477-0595-000       C-2, RB       RB         32       2233 S 79 St       477-0591-000       C-2, RB       RB         33       2240 S 79 St       477-0579-001       C-2, RB       RB         34       2241 S 78 St       477-0576-000       C-2, RB       RB         35       2236 S 78 St       477-0557-000       C-2, RB       RB         36       2240 S 78 ST       477-0556-000       C-2, RB       RB         37       7726 W Lincoln Ave       477-0554-000       C-2, RB       RB         38       7718 W Lincoln Ave       477-0550-001       C-2, RB       RB         40       2317 S 77 St       488-0046-000       C-2, RB       RB         41       2232 S 77 St       477-0540-000       C-2, RB       RB	24	2321 S 82 St	488-0327-000	C-2, RB	RB
27       2234 S 81 St       477-0614-000       C-2, RB       RB         28       2316 S 81 St       488-0218-000       C-2, RB       RB         29       2237 S 80 St       477-0610-000       C-2, RB       RB         30       2323 S 80 St       477-0836-000       C-2, RB       RB         31       2240 S 80 St       477-0595-000       C-2, RB       RB         32       2233 S 79 St       477-0591-000       C-2, RB       RB         33       2240 S 79 St       477-0579-001       C-2, RB       RB         34       2241 S 78 St       477-0576-000       C-2, RB       RB         35       2236 S 78 St       477-0557-000       C-2, RB       RB         36       2240 S 78 ST       477-0556-000       C-2, RB       RB         37       7726 W Lincoln Ave       477-0554-000       C-2, RB       RB         38       7718 W Lincoln Ave       477-0550-001       C-2, RB       RB         40       2317 S 77 St       488-0046-000       C-2, RB       RB         41       2232 S 77 St       477-0540-000       C-2, RB       RB         42       2316 S 77 St       488-0025-000       C-2, RB       RB	25	2318-20 S 82 St	488-0242-001	C-2, RB	RB
28       2316 S 81 St       488-0218-000       C-2, RB       RB         29       2237 S 80 St       477-0610-000       C-2, RB       RB         30       2323 S 80 St       477-0836-000       C-2, RB       RB         31       2240 S 80 St       477-0595-000       C-2, RB       RB         32       2233 S 79 St       477-0591-000       C-2, RB       RB         33       2240 S 79 St       477-0579-001       C-2, RB       RB         34       2241 S 78 St       477-0576-000       C-2, RB       RB         35       2236 S 78 St       477-0557-000       C-2, RB       RB         36       2240 S 78 ST       477-0556-000       C-2, RB       RB         37       7726 W Lincoln Ave       477-0554-000       C-2, RB       RB         38       7718 W Lincoln Ave       477-0553-000       C-2, RB       RB         39       2233-35 S 77 St       477-0550-001       C-2, RB       RB         40       2317 S 77 St       488-0046-000       C-2, RB       RB         41       2232 S 77 St       477-0540-000       C-2, RB       RB         42       2316 S 77 St       488-0025-000       C-2, RB       RB	26	2317 S 81 St	488-0261-000	C-2, RB	RB
29       2237 S 80 St       477-0610-000       C-2, RB       RB         30       2323 S 80 St       477-0836-000       C-2, RB       RB         31       2240 S 80 St       477-0595-000       C-2, RB       RB         32       2233 S 79 St       477-0591-000       C-2, RB       RB         33       2240 S 79 St       477-0579-001       C-2, RB       RB         34       2241 S 78 St       477-0576-000       C-2, RB       RB         35       2236 S 78 St       477-0557-000       C-2, RB       RB         36       2240 S 78 ST       477-0556-000       C-2, RB       RB         37       7726 W Lincoln Ave       477-0554-000       C-2, RB       RB         38       7718 W Lincoln Ave       477-0550-001       C-2, RB       RB         40       2317 S 77 St       488-0046-000       C-2, RB       RB         41       2232 S 77 St       477-0540-000       C-2, RB       RB         42       2316 S 77 St       488-0025-000       C-2, RB       RB         43       2255-57 S 76 St       477-0820-000       C-2, RB       RB         44       2315 S 76 St       476-0660-000       C-2, RB       RB <td>27</td> <td>2234 S 81 St</td> <td>477-0614-000</td> <td>C-2, RB</td> <td>RB</td>	27	2234 S 81 St	477-0614-000	C-2, RB	RB
30	28	2316 S 81 St	488-0218-000	C-2, RB	RB
31       2240 S 80 St       477-0595-000       C-2, RB       RB         32       2233 S 79 St       477-0591-000       C-2, RB       RB         33       2240 S 79 St       477-0579-001       C-2, RB       RB         34       2241 S 78 St       477-0576-000       C-2, RB       RB         35       2236 S 78 St       477-0557-000       C-2, RB       RB         36       2240 S 78 ST       477-0556-000       C-2, RB       RB         37       7726 W Lincoln Ave       477-0554-000       C-2, RB       RB         38       7718 W Lincoln Ave       477-0553-000       C-2, RB       RB         39       2233-35 S 77 St       477-0550-001       C-2, RB       RB         40       2317 S 77 St       488-0046-000       C-2, RB       RB         41       2232 S 77 St       477-0540-000       C-2, RB       RB         42       2316 S 77 St       488-0025-000       C-2, RB       RB         43       2255-57 S 76 St       477-0820-000       C-2, RB       RB         44       2315 S 76 St       488-0002-003       C-2, RB       RB         45       2256 S 76 St       476-0660-000       C-2, RB       RB <td>29</td> <td>2237 S 80 St</td> <td>477-0610-000</td> <td>C-2, RB</td> <td>RB</td>	29	2237 S 80 St	477-0610-000	C-2, RB	RB
32       2233 S 79 St       477-0591-000       C-2, RB       RB         33       2240 S 79 St       477-0579-001       C-2, RB       RB         34       2241 S 78 St       477-0576-000       C-2, RB       RB         35       2236 S 78 St       477-0557-000       C-2, RB       RB         36       2240 S 78 ST       477-0556-000       C-2, RB       RB         37       7726 W Lincoln Ave       477-0554-000       C-2, RB       RB         38       7718 W Lincoln Ave       477-0553-000       C-2, RB       RB         39       2233-35 S 77 St       477-0550-001       C-2, RB       RB         40       2317 S 77 St       488-0046-000       C-2, RB       RB         41       2232 S 77 St       477-0540-000       C-2, RB       RB         42       2316 S 77 St       488-0025-000       C-2, RB       RB         43       2255-57 S 76 St       477-0820-000       C-2, RB       RB         44       2315 S 76 St       488-0002-003       C-2, RB       RB         45       2256 S 76 St       476-0660-000       C-2, RB       RB	30	2323 S 80 St	477-0836-000	C-2, RB	RB
33	31	2240 S 80 St	477-0595-000	C-2, RB	RB
34       2241 S 78 St       477-0576-000       C-2, RB       RB         35       2236 S 78 St       477-0557-000       C-2, RB       RB         36       2240 S 78 ST       477-0556-000       C-2, RB       RB         37       7726 W Lincoln Ave       477-0554-000       C-2, RB       RB         38       7718 W Lincoln Ave       477-0553-000       C-2, RB       RB         39       2233-35 S 77 St       477-0550-001       C-2, RB       RB         40       2317 S 77 St       488-0046-000       C-2, RB       RB         41       2232 S 77 St       477-0540-000       C-2, RB       RB         42       2316 S 77 St       488-0025-000       C-2, RB       RB         43       2255-57 S 76 St       477-0820-000       C-2, RB       RB         44       2315 S 76 St       488-0002-003       C-2, RB       RB         44       2315 S 76 St       476-0660-000       C-2, RB       RB	32	2233 S 79 St	477-0591-000	C-2, RB	RB
35       2236 S 78 St       477-0557-000       C-2, RB       RB         36       2240 S 78 ST       477-0556-000       C-2, RB       RB         37       7726 W Lincoln Ave       477-0554-000       C-2, RB       RB         38       7718 W Lincoln Ave       477-0553-000       C-2, RB       RB         39       2233-35 S 77 St       477-0550-001       C-2, RB       RB         40       2317 S 77 St       488-0046-000       C-2, RB       RB         41       2232 S 77 St       477-0540-000       C-2, RB       RB         42       2316 S 77 St       488-0025-000       C-2, RB       RB         43       2255-57 S 76 St       477-0820-000       C-2, RB       RB         44       2315 S 76 St       488-0002-003       C-2, RB       C-2         45       2256 S 76 St       476-0660-000       C-2, RB       RB	33	2240 S 79 St	477-0579-001	C-2, RB	RB
36       2240 S 78 ST       477-0556-000       C-2, RB       RB         37       7726 W Lincoln Ave       477-0554-000       C-2, RB       RB         38       7718 W Lincoln Ave       477-0553-000       C-2, RB       RB         39       2233-35 S 77 St       477-0550-001       C-2, RB       RB         40       2317 S 77 St       488-0046-000       C-2, RB       RB         41       2232 S 77 St       477-0540-000       C-2, RB       RB         42       2316 S 77 St       488-0025-000       C-2, RB       RB         43       2255-57 S 76 St       477-0820-000       C-2, RB       RB         44       2315 S 76 St       488-0002-003       C-2, RB       C-2         45       2256 S 76 St       476-0660-000       C-2, RB       RB	34	2241 S 78 St	477-0576-000	C-2, RB	RB
37       7726 W Lincoln Ave       477-0554-000       C-2, RB       RB         38       7718 W Lincoln Ave       477-0553-000       C-2, RB       RB         39       2233-35 S 77 St       477-0550-001       C-2, RB       RB         40       2317 S 77 St       488-0046-000       C-2, RB       RB         41       2232 S 77 St       477-0540-000       C-2, RB       RB         42       2316 S 77 St       488-0025-000       C-2, RB       RB         43       2255-57 S 76 St       477-0820-000       C-2, RB       RB         44       2315 S 76 St       488-0002-003       C-2, RB       C-2         45       2256 S 76 St       476-0660-000       C-2, RB       RB	35	2236 S 78 St	477-0557-000	C-2, RB	RB
38       7718 W Lincoln Ave       477-0553-000       C-2, RB       RB         39       2233-35 S 77 St       477-0550-001       C-2, RB       RB         40       2317 S 77 St       488-0046-000       C-2, RB       RB         41       2232 S 77 St       477-0540-000       C-2, RB       RB         42       2316 S 77 St       488-0025-000       C-2, RB       RB         43       2255-57 S 76 St       477-0820-000       C-2, RB       RB         44       2315 S 76 St       488-0002-003       C-2, RB       C-2         45       2256 S 76 St       476-0660-000       C-2, RB       RB	36	2240 S 78 ST	477-0556-000	C-2, RB	RB
39	37	7726 W Lincoln Ave	477-0554-000	C-2, RB	RB
40       2317 S 77 St       488-0046-000       C-2, RB       RB         41       2232 S 77 St       477-0540-000       C-2, RB       RB         42       2316 S 77 St       488-0025-000       C-2, RB       RB         43       2255-57 S 76 St       477-0820-000       C-2, RB       RB         44       2315 S 76 St       488-0002-003       C-2, RB       C-2         45       2256 S 76 St       476-0660-000       C-2, RB       RB	38	7718 W Lincoln Ave	477-0553-000	C-2, RB	RB
41       2232 S 77 St       477-0540-000       C-2, RB       RB         42       2316 S 77 St       488-0025-000       C-2, RB       RB         43       2255-57 S 76 St       477-0820-000       C-2, RB       RB         44       2315 S 76 St       488-0002-003       C-2, RB       C-2         45       2256 S 76 St       476-0660-000       C-2, RB       RB	39	2233-35 S 77 St	477-0550-001	C-2, RB	RB
42       2316 S 77 St       488-0025-000       C-2, RB       RB         43       2255-57 S 76 St       477-0820-000       C-2, RB       RB         44       2315 S 76 St       488-0002-003       C-2, RB       C-2         45       2256 S 76 St       476-0660-000       C-2, RB       RB	40	2317 S 77 St	488-0046-000	C-2, RB	RB
43       2255-57 S 76 St       477-0820-000       C-2, RB       RB         44       2315 S 76 St       488-0002-003       C-2, RB       C-2         45       2256 S 76 St       476-0660-000       C-2, RB       RB	41	2232 S 77 St	477-0540-000	C-2, RB	RB
44 2315 S 76 St 488-0002-003 C-2, RB C-2 45 2256 S 76 St 476-0660-000 C-2, RB RB	42	2316 S 77 St	488-0025-000	C-2, RB	RB
45 2256 S 76 St 476-0660-000 C-2, RB RB	43	2255-57 S 76 St	477-0820-000	C-2, RB	RB
· ·	44	2315 S 76 St	488-0002-003	C-2, RB	C-2
46 7530 W Lincoln Ave 476-0659-000 C-2, RB C-2			476-0660-000		
	46	7530 W Lincoln Ave	476-0659-000	C-2, RB	C-2

Map ID	Address	Taxkey	<b>Existing Zoning</b>	Proposed Zoning
47	2316 S 76 St	489-0361-001	C-2, RB	RB
48	2257 S 75 St	476-0655-000	C-2, RB	RB
49	2321 S 75 St	489-0335-000	C-2, RB	RB
50	2318 S 75 St	489-0330-000	C-2, RB	RB
51	2319 S 74 St	489-0307-000	C-2, RB	RB
52	2318 S 74 St	489-0299-000	C-2, RB	RB
53	2323 S 73 St	489-0278-000	C-2, RB	RB
54	2318 S 73 St	489-0270-002	C-2, RB	RB
55	2319 S 72 St	489-0246-000	C-2, RB	RB
56	2307-2353 S 60 St & 6021- 6023 W Lincoln Ave	490-0001-001	C-2, RB	RC
57	5923 W Lincoln Ave	491-0148-000	C-2, RB	C-2
58	5909 W Lincoln Ave	491-0147-000	C-2, RB	C-2
59	5330 W Lincoln Ave	474-0012-000	C-2	M-1
60	5318 W Lincoln Ave	474-0011-001	M-1, C-2	M-1
61	5300 W Lincoln Ave	474-0010-002	M-1, C-2	M-1
62	52** W Lincoln Ave	474-0010-005	C-2	M-1
63	5132-5202 W Lincoln Ave	474-0008-003	M-1, C-2	M-1
64	5000-16 W Lincoln Ave	474-0007-003	M-1, C-2	M-1

# Nathan Hale

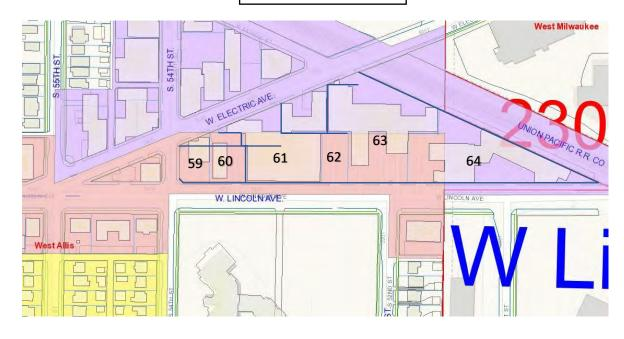






# 

# 51-5300 Block





# CITY OF WEST ALLIS NOTICE OF PUBLIC HEARING

Tuesday, October 18, 2022 7:00 p.m.

Diane and Lee Berge 2239 S 84 St West Allis, WI 53227

NOTICE IS HEREBY GIVEN that the Common Council of the City of West Allis will conduct a public hearing on Tuesday October 18, 2022, at 7:00 P.M., or soon thereafter in the Common Council Chambers of West Allis City Hall, 7525 W. Greenfield Avenue, West Allis, Wisconsin on the:

Ordinance to amend section 19.01, the Official West Allis Zoning Map, for certain properties along the W. Lincoln Ave. corridor in alignment with the 2040 Comprehensive Plan.

Additional project information, comments or questions or concerns can be addressed by emailing planning@westalliswi.gov or calling 414-302-8460.

You may express your opinion in writing to the <u>clerk@westalliswi.gov</u>, prior to the meeting, or in person at the public hearing at the above date, time and location.

Dated at West Allis, Wisconsin, this September 16 City Clerk PUBLISH: September 23, 2022 and September 30, 2022 O-2022-0145

### NONDISCRIMINATION STATEMENT

The City of West Allis does not discriminate against individuals on the basis of race, color, religion, age, marital or veterans' status, sex, national origin, disability or any other legally protected status in the admission or access to, or treatment or employment in, its services, programs or activities.

### AMERICANS WITH DISABILITIES ACT NOTICE

Upon reasonable notice, the City will furnish appropriate auxiliary aids and services, when necessary, to afford individuals with disabilities an equal opportunity to participate in and enjoy benefits of a service, program or activity provided by the City.

### LIMITED ENGLISH PROFICIENCY STATEMENT

It is the policy of the City of West Allis to provide language access services to populations of persons with Limited English Proficiency (LEP) who are eligible to be served or likely to be directly affected by our programs. Such services will be focused on providing meaningful access to our programs, services and/or benefits



RE: Ordinance to amend section 19.01, the Official West Allis Zoning Map, for certain properties along the W. Lincoln Ave. corridor in alignment with the 2040 Comprehensive Plan

Dear property owner,

This letter is an invitation to attend the public hearing regarding rezoning properties along the Lincoln Ave corridor. Your property has been identified as a potential candidate for rezoning by the City of West Allis Common Council.

Most proposed rezonings will change a property's zoning from "split" (ex: C-2 commercial and RB residential) to the most appropriate district of the two. Properties directly along Lincoln Ave will typically be adjusted to solely a commercial district while properties that are not directly along Lincoln Ave will typically be adjusted to a residential-only district.

The proposed zoning changes are intended to:

- 1. Eliminate split zoning (where a single property is in multiple zoning districts) to avoid confusion
- 2. Align the corridor's zoning with the 2040 Comprehensive Plan and Future Land Use Map
- 3. Encourage more organized and consistent development
- 4. Guide future development towards the City's vision of a vibrant, active, commercial and residential mixed-use corridor

### What this means for you

Zoning districts determine what uses are allowed and how a given property can be built upon. In most cases, rezoned properties will be unaffected. If rezoned, any existing uses will be allowed to continue to operate. Rezoning may impact what a property can be used for in the future and how new structures on the property can be built.

### **Public Meeting Information**

**Location:** City Hall, 7525 W. Greenfield Ave.

**Date:** Tuesday, October 18

**Time:** 7:00 pm

If you have questions, please contact the Planning & Zoning office at <u>planning@westalliswi.gov</u>, or by calling Steve Schaer at (414) 302-8466 or Zac Roder at (414) 302-8465.

Steven J. Schaer, AICP


Manager, Planning & Zoning Office


# **Lincoln Ave Corridor Rezonings**

11601 W Lincoln Ave - 2606-10 S 117 St	Map ID	Address	Taxkey	Existing Zoning	
2005-105 T17 ST 2 9333 W Lincoln Ave 486-0012-001 RA-3, RC C-2 3 2213 S 93 St 479-0775-000 C-2, RB RB 4 2214 S 93 St 479-0802-000 C-2, RB RB 5 2215 S 92 St 479-096-000 C-2, RB RB 6 9121-27 W Lincoln Ave 487-0091-000 C-2, RB C-2 7 9105 W Lincoln Ave 487-0091-000 C-2, RB C-2 8 8733 W Lincoln Ave 487-0011-000 C-2, RB C-2 9 8727 W Lincoln Ave 487-0012-000 C-2, RB C-2 10 8723 W Lincoln Ave 487-0013-000 C-2, RB C-2 11 8717 W Lincoln Ave 487-0013-000 C-2, RB C-2 12 87** W Lincoln Ave 487-0017-001 C-2, RB C-2 13 2319 S 86 St 487-0023-003 C-2, RB RB 14 2317 S 85 St 487-0023-003 C-2, RB RB 15 8516 W Lincoln Ave 478-0493-001 C-2, RB RB 16 2316 S 85 St 487-003-003 C-2, RB RB 17 8416-18 W Lincoln Ave 478-0490-000 C-2, RB RB 18 2237-39 S 84 St 478-0492-000 C-2, RB RB 20 2316 S 84 St 487-0024-000 C-2, RB RB 21 2319-21 S 83 St 488-0352-000 C-2, RB RB 22 2312 S 83 St 488-0352-000 C-2, RB RB 23 2322-24 S 83 St 488-0352-000 C-2, RB RB 24 2321 S 82 St 488-0327-000 C-2, RB RB 25 2318-20 S 82 St 488-0345-000 C-2, RB RB 26 2317 S 81 St 488-0344-001 C-2, RB RB 27 2234 S 81 St 488-034-000 C-2, RB RB 28 2316 S 81 St 488-034-000 C-2, RB RB 29 2237 S 80 St 488-034-000 C-2, RB RB 20 2316 S 84 St 488-034-000 C-2, RB RB 21 2319-21 S 83 St 488-034-000 C-2, RB RB 24 2321 S 82 St 488-0327-000 C-2, RB RB 25 2318-20 S 82 St 488-0327-000 C-2, RB RB 26 2317 S 81 St 488-034-000 C-2, RB RB 27 2234 S 81 St 488-034-000 C-2, RB RB 28 236 S 81 St 488-034-000 C-2, RB RB 29 2237 S 80 St 477-0614-000 C-2, RB RB 30 2232 S 80 St 477-0636-000 C-2, RB RB 31 2240 S 80 St 477-0595-000 C-2, RB RB 32 2233 S 79 St 477-0556-000 C-2, RB RB 33 2240 S 78 St 477-0556-000 C-2, RB RB 34 2241 S 78 St 477-0556-000 C-2, RB RB 35 2236 S 76 St 477-0550-001 C-2, RB RB 36 2240 S 78 ST 477-0550-001 C-2, RB RB 37 7726 W Lincoln Ave 477-0550-000 C-2, RB RB 38 7718 W Lincoln Ave 477-0550-000 C-2, RB RB 39 2233-35 S 77 St 477-0550-000 C-2, RB RB 31 2240 S 78 St 477-0550-000 C-2, RB RB 31 2240 S 76 St 477-0550-000 C-2, RB RB 31 2255-57 S 76 St 477-0560-000 C-2, RB RB 34 2255-57 S 76 St	1	11601 W Lincoln Ave -	183 0000 003		PC
3	ı	2606-10 S 117 St	403-9999-002	NA-1, NA-3, NO	NO
4         2214 S 93 St         479-0802-000         C-2, RB         RB           5         2215 S 92 St         479-0796-000         C-2, RB         C-2           6         9121-27 W Lincoln Ave         487-0091-000         C-2, RB         C-2           7         9105 W Lincoln Ave         487-0011-000         C-2, RB         C-2           8         8733 W Lincoln Ave         487-0012-000         C-2, RB         C-2           9         8727 W Lincoln Ave         487-0013-000         C-2, RB         C-2           10         8723 W Lincoln Ave         487-0013-000         C-2, RB         C-2           11         8717 W Lincoln Ave         487-0014-000         C-2, RB         C-2           12         87** W Lincoln Ave         487-0023-003         C-2, RB         C-2           13         2319 S 86 St         487-0028-001         C-2, RB         RB           14         2317 S 85 St         487-0028-001         C-2, RB         RB           15         8516 W Lincoln Ave         478-0493-001         C-2, RB         RB           17         8416-18 W Lincoln Ave         478-0492-000         C-2, RB         RB           17         8416-18 W Lincoln Ave         478-0492-000		9333 W Lincoln Ave	486-0012-001	RA-3, RC	C-2
5         2215 S 92 St         479-0796-000         C-2, RB         RB           6         9121-27 W Lincoln Ave         487-0091-000         C-2, RB         C-2           7         9105 W Lincoln Ave         487-0010-000         C-2, RB         C-2           8         8733 W Lincoln Ave         487-0011-000         C-2, RB         C-2           9         8727 W Lincoln Ave         487-0013-000         C-2, RB         C-2           10         8723 W Lincoln Ave         487-0014-000         C-2, RB         C-2           11         8717 W Lincoln Ave         487-0014-000         C-2, RB         C-2           12         87** W Lincoln Ave         487-0023-003         C-2, RB         C-2           13         2319 S 86 St         487-0028-001         C-2, RB         RB           14         2317 S 85 St         487-0028-001         C-2, RB         RB           15         8516 W Lincoln Ave         478-0493-001         C-2, RB         RC           16         2316 S 85 St         487-0003-003         C-2, RB         RB           17         8416-18 W Lincoln Ave         478-0490-000         C-2, RB         C-2           18         22315 S 84 St         487-0001-000         C-2, RB	3	2213 S 93 St	479-0775-000	C-2, RB	RB
6 9121-27 W Lincoln Ave 487-0091-000 C-2, RB C-2 7 9105 W Lincoln Ave 487-0088-001 C-2, RB C-2 8 8733 W Lincoln Ave 487-0011-000 C-2, RB C-2 9 8727 W Lincoln Ave 487-0012-000 C-2, RB C-2 10 8723 W Lincoln Ave 487-0013-000 C-2, RB C-2 11 8717 W Lincoln Ave 487-0013-000 C-2, RB C-2 12 87** W Lincoln Ave 487-0017-001 C-2, RB C-2 13 2319 S 86 St 487-0023-003 C-2, RB RB 14 2317 S 85 St 487-0023-003 C-2, RB RB 15 8516 W Lincoln Ave 478-0493-001 C-2, RB RB 16 2316 S 85 St 487-003-003 C-2, RB RB 17 8416-18 W Lincoln Ave 478-0493-001 C-2, RB RB 17 8416-18 W Lincoln Ave 478-0490-000 C-2, RB RB 18 2237-39 S 84 St 478-0492-000 C-2, RB RB 20 2316 S 84 St 488-0373-001 C-2, RB RB 21 2319-21 S 83 St 488-0345-000 C-2, RB RB 22 2312 S 83 St 488-0345-000 C-2, RB RB 23 2322-24 S 83 St 488-0345-000 C-2, RB RB 24 2321 S 82 St 488-0344-001 C-2, RB RB 25 2318-20 S 82 St 488-0344-001 C-2, RB RB 26 2317 S 81 St 488-0241-000 C-2, RB RB 27 2234 S 81 St 488-0261-000 C-2, RB RB 28 2316 S 81 St 488-0261-000 C-2, RB RB 29 2237 S 80 St 477-0614-000 C-2, RB RB 29 2237 S 80 St 477-0636-000 C-2, RB RB 30 2323 S 80 St 477-0836-000 C-2, RB RB 31 2240 S 80 St 477-0836-000 C-2, RB RB 32 2233 S 79 St 477-0595-000 C-2, RB RB 33 2240 S 79 St 477-0595-000 C-2, RB RB 34 2241 S 78 St 477-0595-000 C-2, RB RB 35 2236 S 78 St 477-0595-000 C-2, RB RB 36 2240 S 79 St 477-0595-000 C-2, RB RB 37 7726 W Lincoln Ave 477-0554-000 C-2, RB RB 38 7718 W Lincoln Ave 477-0554-000 C-2, RB RB 39 2233 S S 77 St 477-0554-000 C-2, RB RB 40 2315 S 75 St 477-0540-000 C-2, RB RB 41 2232 S 77 St 477-0540-000 C-2, RB RB 42 2316 S 77 St 488-0025-000 C-2, RB RB 43 2255-57 S 76 St 477-0600-000 C-2, RB RB 44 2315 S 76 St 477-0600-000 C-2, RB RB 45 2256 S 76 St 477-0600-000 C-2, RB RB 46 2315 S 76 St 477-0600-000 C-2, RB RB 47 2236 S 77 St 477-0600-000 C-2, RB RB 48 2255-57 S 76 St 477-0600-000 C-2, RB RB 48 2255-57 S 76 St 477-0600-000 C-2, RB RB		2214 S 93 St	479-0802-000	C-2, RB	RB
7 9105 W Lincoln Ave 487-0088-001 C-2, RB C-2 8 8733 W Lincoln Ave 487-0011-000 C-2, RB C-2 9 8727 W Lincoln Ave 487-0013-000 C-2, RB C-2 10 8723 W Lincoln Ave 487-0013-000 C-2, RB C-2 11 8717 W Lincoln Ave 487-0013-000 C-2, RB C-2 12 87** W Lincoln Ave 487-0014-000 C-2, RB C-2 13 2319 S 86 St 487-0023-003 C-2, RB RB 14 2317 S 85 St 487-0028-001 C-2, RB RB 15 8516 W Lincoln Ave 478-0493-001 C-2, RB RB 16 2316 S 85 St 487-00208-001 C-2, RB RB 17 8416-18 W Lincoln Ave 478-0490-000 C-2, RB RB 18 2237-39 S 84 St 487-0004-001 C-2, RB RB 19 2315 S 84 St 487-0004-001 C-2, RB RB 20 2316 S 84 St 488-0373-001 C-2, RB RB 21 2319-21 S 83 St 488-0352-000 C-2, RB RB 22 2312 S 83 St 488-0352-000 C-2, RB RB 23 2322-24 S 83 St 488-0344-001 C-2, RB RB 24 2321 S 82 St 488-0344-001 C-2, RB RB 25 2318-20 S 82 St 488-0344-001 C-2, RB RB 26 2317 S 81 St 488-0344-001 C-2, RB RB 27 2234 S 81 St 488-0344-001 C-2, RB RB 28 23 2322-24 S 83 St 488-03404-001 C-2, RB RB 29 2312 S 82 St 488-0342-000 C-2, RB RB 20 2316 S 82 St 488-03404-001 C-2, RB RB 21 2319-21 S 83 St 488-0240-001 C-2, RB RB 22 2312 S 83 St 488-0344-001 C-2, RB RB 23 2322-24 S 83 St 488-0344-001 C-2, RB RB 24 2321 S 82 St 488-0344-001 C-2, RB RB 25 2318-20 S 82 St 488-0240-001 C-2, RB RB 26 2317 S 81 St 488-0240-001 C-2, RB RB 27 2234 S 81 St 488-0240-000 C-2, RB RB 28 2316 S 81 St 488-0240-000 C-2, RB RB 30 2323 S 80 St 477-0614-000 C-2, RB RB 31 2240 S 80 St 477-0595-000 C-2, RB RB 32 2233 S 80 St 477-0595-000 C-2, RB RB 33 2240 S 79 St 477-0595-000 C-2, RB RB 34 2241 S 78 St 477-0557-000 C-2, RB RB 35 2236 S 78 St 477-0557-000 C-2, RB RB 36 2240 S 78 ST 477-0556-000 C-2, RB RB 37 7726 W Lincoln Ave 477-0553-000 C-2, RB RB 38 7718 W Lincoln Ave 477-0550-000 C-2, RB RB 39 2233 S 80 St 477-0550-000 C-2, RB RB 40 2315 S 76 St 476-0660-000 C-2, RB RB 41 2232 S 77 St 488-0025-000 C-2, RB RB 42 2316 S 77 St 488-0025-000 C-2, RB RB 43 2255-57 S 76 St 476-0660-000 C-2, RB RB 44 2315 S 76 St 476-0660-000 C-2, RB RB	5	2215 S 92 St	479-0796-000	C-2, RB	RB
8 8733 W Lincoln Ave 487-0011-000 C-2, RB C-2 9 8727 W Lincoln Ave 487-0012-000 C-2, RB C-2 10 8723 W Lincoln Ave 487-0013-000 C-2, RB C-2 11 8717 W Lincoln Ave 487-0014-000 C-2, RB C-2 12 87** W Lincoln Ave 487-0014-001 C-2, RB C-2 13 2319 S 86 St 487-0028-003 C-2, RB RB 14 2317 S 85 St 487-0028-001 C-2, RB RB 15 8516 W Lincoln Ave 478-0493-001 C-2, RB RB 16 2316 S 85 St 487-0028-001 C-2, RB RB 17 8416-18 W Lincoln Ave 478-0493-001 C-2, RB RB 18 2237-39 S 84 St 487-0003-003 C-2, RB RB 19 2315 S 84 St 487-0004-000 C-2, RB C-2 19 2315 S 84 St 488-0492-000 C-2, RB RB 20 2316 S 84 St 488-0345-000 C-2, RB RB 21 2319-21 S 83 St 488-0345-000 C-2, RB RB 22 2312 S 83 St 488-0344-001 C-2, RB RB 23 2322-24 S 83 St 488-0344-001 C-2, RB RB 24 2321 S 82 St 488-0342-000 C-2, RB RB 25 2318-20 S 82 St 488-0342-000 C-2, RB RB 26 2317 S 81 St 488-0261-000 C-2, RB RB 27 2234 S 81 St 488-0261-000 C-2, RB RB 28 23 18 S 81 St 488-0261-000 C-2, RB RB 29 2237 S 80 St 477-0614-000 C-2, RB RB 30 2323 S 80 St 477-0614-000 C-2, RB RB 31 2240 S 80 St 477-0614-000 C-2, RB RB 32 2233 S 80 St 477-0614-000 C-2, RB RB 33 2220 S 82 St 488-0261-000 C-2, RB RB 34 2240 S 79 St 477-0595-000 C-2, RB RB 35 2233 S 79 St 477-0595-000 C-2, RB RB 36 2240 S 78 ST 477-0576-000 C-2, RB RB 37 7726 W Lincoln Ave 477-0556-000 C-2, RB RB 38 7718 W Lincoln Ave 477-0556-000 C-2, RB RB 39 2233-3 S 87 St 477-0556-000 C-2, RB RB 40 2317 S 77 St 488-0025-000 C-2, RB RB 41 2232 S 77 St 477-0550-000 C-2, RB RB 42 2231 S 77 St 488-0025-000 C-2, RB RB 43 2255-57 S 76 St 477-0550-000 C-2, RB RB 44 2315 S 76 St 477-0550-000 C-2, RB RB 45 2256 S 76 St 477-0560-000 C-2, RB RB 46 2255-57 S 76 St 477-0550-000 C-2, RB RB 47 2236 S 77 St 477-0550-000 C-2, RB RB 48 2255-57 S 76 St 477-0560-000 C-2, RB RB 48 2255-57 S 76 St 477-0560-000 C-2, RB RB 48 2255-57 S 76 St 477-0560-000 C-2, RB RB 49 2255-57 S 76 St 477-0560-000 C-2, RB RB 40 2316 S 77 St 488-0025-000 C-2, RB RB 41 2232 S 77 St 477-0560-000 C-2, RB RB 42 2316 S 77 St 488-0025-000 C-2, RB RB 43 2255-57 S 76 St 477-0560-000	6	9121-27 W Lincoln Ave	487-0091-000	C-2, RB	C-2
9 8727 W Lincoln Ave 487-0012-000 C-2, RB C-2 10 8723 W Lincoln Ave 487-0013-000 C-2, RB C-2 11 8717 W Lincoln Ave 487-0014-000 C-2, RB C-2 12 87** W Lincoln Ave 487-0017-001 C-2, RB C-2 13 2319 S 86 St 487-0023-003 C-2, RB RB 14 2317 S 85 St 487-0023-001 C-2, RB RB 15 8516 W Lincoln Ave 478-0493-001 C-2, RB RB 16 2316 S 85 St 487-0003-003 C-2, RB RB 17 8416-18 W Lincoln Ave 478-0493-001 C-2, RB RB 17 8416-18 W Lincoln Ave 478-0490-000 C-2, RB RB 19 2315 S 84 St 487-0004-001 C-2, RB RB 20 2316 S 84 St 488-0373-001 C-2, RB RB 21 2319-21 S 83 St 488-0352-000 C-2, RB RB 22 2312 S 83 St 488-0352-000 C-2, RB RB 23 2322-24 S 83 St 488-0352-000 C-2, RB RB 24 2321 S 82 St 488-0352-000 C-2, RB RB 25 2318-20 S 82 St 488-0327-000 C-2, RB RB 26 2317 S 81 St 488-0327-000 C-2, RB RB 27 2234 S 81 St 488-0327-000 C-2, RB RB 28 2318-20 S 82 St 488-0242-001 C-2, RB RB 29 2237 S 80 St 488-0242-001 C-2, RB RB 20 2316 S 81 St 488-0242-001 C-2, RB RB 21 2319-21 S 83 St 488-0242-001 C-2, RB RB 22 2312 S 83 St 488-0242-001 C-2, RB RB 23 2322-34 S 81 St 488-0240-000 C-2, RB RB 24 2321 S 81 St 488-0240-000 C-2, RB RB 25 2318-20 S 82 St 488-0240-000 C-2, RB RB 26 2317 S 81 St 488-0261-000 C-2, RB RB 27 2234 S 81 St 488-0261-000 C-2, RB RB 28 2316 S 81 St 488-0261-000 C-2, RB RB 29 2237 S 80 St 477-0610-000 C-2, RB RB 30 2323 S 80 St 477-0610-000 C-2, RB RB 31 2240 S 80 St 477-0690-000 C-2, RB RB 32 2223 S 79 St 477-0690-000 C-2, RB RB 33 2240 S 79 St 477-0590-000 C-2, RB RB 34 2241 S 78 St 477-0590-000 C-2, RB RB 35 2236 S 78 St 477-0590-000 C-2, RB RB 36 2240 S 79 St 477-0590-000 C-2, RB RB 37 7726 W Lincoln Ave 477-0550-000 C-2, RB RB 39 2233-S5 S 77 St 477-0550-000 C-2, RB RB 40 2315 S 76 St 478-0600-000 C-2, RB RB 41 2232 S 77 St 477-0560-000 C-2, RB RB 42 2316 S 77 St 477-0560-000 C-2, RB RB 43 2255-57 S 76 St 477-0600-000 C-2, RB RB 44 2315 S 76 St 478-0600-000 C-2, RB RB 44 2315 S 76 St 478-0600-000 C-2, RB RB 45 2256 S 76 St 476-0600-000 C-2, RB RB	7	9105 W Lincoln Ave	487-0088-001	C-2, RB	C-2
10 8723 W Lincoln Ave 487-0013-000 C-2, RB C-2 11 8717 W Lincoln Ave 487-0014-000 C-2, RB C-2 12 87** W Lincoln Ave 487-0017-001 C-2, RB C-2 13 2319 S 86 St 487-0023-003 C-2, RB RB 14 2317 S 85 St 487-0028-001 C-2, RB RB 15 8516 W Lincoln Ave 478-0493-001 C-2, RB RB 16 2316 S 85 St 487-003-003 C-2, RB RB 17 8416-18 W Lincoln Ave 478-0493-001 C-2, RB RB 17 8416-18 W Lincoln Ave 478-0493-000 C-2, RB C-2 18 2237-39 S 84 St 487-0004-000 C-2, RB RB 20 2316 S 84 St 487-0004-001 C-2, RB RB 21 2319-21 S 83 St 488-0352-000 C-2, RB RB 22 2312 S 83 St 488-0352-000 C-2, RB RB 23 2322-24 S 83 St 488-0345-000 C-2, RB RB 24 2321 S 82 St 488-0345-000 C-2, RB RB 25 2318-20 S 82 St 488-0345-000 C-2, RB RB 26 2317 S 81 St 488-0345-000 C-2, RB RB 27 2234 S 81 St 488-034001 C-2, RB RB 28 2316 S 81 St 488-0242-001 C-2, RB RB 29 2237 S 80 St 488-0242-001 C-2, RB RB 20 2316 S 84 St 488-0345-000 C-2, RB RB 21 2339-21 S 83 St 488-0345-000 C-2, RB RB 22 2318-20 S 82 St 488-0242-001 C-2, RB RB 23 2322-24 S 83 St 488-0242-001 C-2, RB RB 24 2321 S 81 St 488-0240-000 C-2, RB RB 25 2318-20 S 82 St 488-0240-000 C-2, RB RB 26 2317 S 81 St 488-0240-000 C-2, RB RB 27 2234 S 81 St 477-0614-000 C-2, RB RB 28 2316 S 81 St 477-0614-000 C-2, RB RB 30 2323 S 80 St 477-0610-000 C-2, RB RB 31 2240 S 80 St 477-0610-000 C-2, RB RB 32 2233 S 79 St 477-0610-000 C-2, RB RB 33 2240 S 79 St 477-06595-000 C-2, RB RB 34 2241 S 78 St 477-0595-000 C-2, RB RB 35 2236 S 78 St 477-0595-000 C-2, RB RB 36 2240 S 79 St 477-0595-000 C-2, RB RB 37 7726 W Lincoln Ave 477-0556-000 C-2, RB RB 38 7718 W Lincoln Ave 477-0556-000 C-2, RB RB 39 2233-35 S 77 St 477-0556-000 C-2, RB RB 40 2317 S 77 St 488-0046-000 C-2, RB RB 41 2232 S 77 St 477-0550-000 C-2, RB RB 42 2316 S 77 St 477-0550-000 C-2, RB RB 43 2255-57 S 76 St 477-06000 C-2, RB RB 44 2315 S 76 St 476-0660-000 C-2, RB RB 44 2315 S 76 St 476-0660-000 C-2, RB RB 44 2315 S 76 St 476-0660-000 C-2, RB RB	8	8733 W Lincoln Ave	487-0011-000	C-2, RB	C-2
11         8717 W Lincoln Ave         487-0014-000         C-2, RB         C-2           12         87** W Lincoln Ave         487-0017-001         C-2, RB         C-2           13         2319 S 86 St         487-0023-003         C-2, RB         RB           14         2317 S 85 St         487-0028-001         C-2, RB         RB           15         8516 W Lincoln Ave         478-0493-001         C-2, RB         RC           16         2316 S 85 St         487-0003-003         C-2, RB         RB           17         8416-18 W Lincoln Ave         478-0492-000         C-2, RB         C-2           18         2237-39 S 84 St         478-0492-000         C-2, RB         C-2           19         2315 S 84 St         487-0004-001         C-2, RB         RB           20         2316 S 84 St         488-0373-001         C-2, RB         RB           21         2319-21 S 83 St         488-0352-000         C-2, RB         RB           22         2312 S 83 St         488-0345-000         C-2, RB         RB           23         2322-24 S 83 St         488-0327-000         C-2, RB         RB           24         2321 S 82 St         488-0241-001         C-2, RB         RB <td>9</td> <td>8727 W Lincoln Ave</td> <td>487-0012-000</td> <td>C-2, RB</td> <td>C-2</td>	9	8727 W Lincoln Ave	487-0012-000	C-2, RB	C-2
12 87** W Lincoln Ave 487-0017-001 C-2, RB RB RB   13 2319 S 86 St 487-0023-003 C-2, RB RB   14 2317 S 85 St 487-0028-001 C-2, RB RB   15 8516 W Lincoln Ave 478-0493-001 C-2, RB RB   16 2316 S 85 St 487-0003-003 C-2, RB RB   17 8416-18 W Lincoln Ave 478-0490-000 C-2, RB C-2   18 2237-39 S 84 St 478-0492-000 C-2, RB C-2   19 2315 S 84 St 487-0004-001 C-2, RB RB   20 2316 S 84 St 487-0004-001 C-2, RB RB   20 2316 S 84 St 488-0373-001 C-2, RB RB   21 2319-21 S 83 St 488-0352-000 C-2, RB RB   22 2312 S 83 St 488-0345-000 C-2, RB RB   23 2322-24 S 83 St 488-0344-001 C-2, RB RB   24 2321 S 82 St 488-0344-001 C-2, RB RB   25 2318-20 S 82 St 488-0242-001 C-2, RB RB   26 2317 S 81 St 488-0242-001 C-2, RB RB   27 2234 S 81 St 488-0261-000 C-2, RB RB   28 2316 S 81 St 488-0261-000 C-2, RB RB   29 2237 S 80 St 477-0614-000 C-2, RB RB   29 2237 S 80 St 477-0614-000 C-2, RB RB   30 2323 S 80 St 477-0595-000 C-2, RB RB   31 2240 S 80 St 477-0595-000 C-2, RB RB   32 2233 S 79 St 477-0596-000 C-2, RB RB   33 2240 S 79 St 477-0576-000 C-2, RB RB   34 2241 S 78 St 477-0576-000 C-2, RB RB   35 2236 S 78 St 477-0579-001 C-2, RB RB   36 2240 S 78 ST 477-0576-000 C-2, RB RB   37 7726 W Lincoln Ave 477-0554-000 C-2, RB RB   38 7718 W Lincoln Ave 477-0553-000 C-2, RB RB   39 2233-35 S 77 St 477-0550-001 C-2, RB RB   40 22315 S 77 St 488-0025-000 C-2, RB RB   41 2232 S 77 St 488-0025-000 C-2, RB RB   42 2316 S 78 St 477-0550-001 C-2, RB RB   43 2255-57 S 76 St 477-0550-000 C-2, RB RB   44 2316 S 77 St 488-0025-000 C-2, RB RB   45 2256 S 76 St 476-0660-000 C-2, RB RB   46 2256 S 76 St 476-0660-000 C-2, RB RB   47 2256 S 76 St 476-0660-000 C-2, RB RB   48 2256 S 76 St 476-0660-000 C-2, RB RB   48 2256 S 76 St 476-0660-000 C-2, RB RB   48 2255-57 S 76 St 477-05000 C-2, RB RB   48 2255-57 S 76 St 477-05000 C-2, RB RB   48 2255-57 S 76 St 477-0560-000 C-2, RB RB   48 2255-57 S 76 St 477-0560-000 C-2, RB RB   48 2255-57 S 76 St 477-0560-000 C-2, RB RB   49 2255-57 S 76 St 477-0500-000 C-2, RB RB   40 2256 S 76 St 476-0660-000 C-2, RB RB   41	10	8723 W Lincoln Ave	487-0013-000	C-2, RB	C-2
13	11	8717 W Lincoln Ave	487-0014-000	C-2, RB	C-2
14       2317 S 85 St       487-0028-001       C-2, RB       RB         15       8516 W Lincoln Ave       478-0493-001       C-2, RB       RC         16       2316 S 85 St       487-0003-003       C-2, RB       RB         17       8416-18 W Lincoln Ave       478-0490-000       C-2, RB       C-2         18       2237-39 S 84 St       478-0492-000       C-2, RB       C-2         19       2315 S 84 St       487-0004-001       C-2, RB       RB         20       2316 S 84 St       488-0352-000       C-2, RB       RB         21       2319-21 S 83 St       488-0345-000       C-2, RB       RB         22       2312 S 83 St       488-0345-000       C-2, RB       RB         23       2322-24 S 83 St       488-0344-001       C-2, RB       RB         24       2321 S 82 St       488-0327-000       C-2, RB       RB         25       2318-20 S 82 St       488-0261-000       C-2, RB       RB         26       2317 S 81 St       488-0218-000       C-2, RB       RB         27       2234 S 81 St       477-0614-000       C-2, RB       RB         28       2316 S 81 St       488-0218-000       C-2, RB       RB     <	12	87** W Lincoln Ave	487-0017-001	C-2, RB	C-2
15         8516 W Lincoln Ave         478-0493-001         C-2, RB         RB           16         2316 S 85 St         487-0003-003         C-2, RB         RB           17         8416-18 W Lincoln Ave         478-0490-000         C-2, RB         C-2           18         2237-39 S 84 St         478-0492-000         C-2, RB         C-2           19         2315 S 84 St         487-0004-001         C-2, RB         RB           20         2316 S 84 St         488-0373-001         C-2, RB         RB           21         2319-21 S 83 St         488-0352-000         C-2, RB         RB           21         2319-21 S 83 St         488-0345-000         C-2, RB         RB           23         2322-24 S 83 St         488-0344-001         C-2, RB         RB           23         2322-24 S 83 St         488-0344-001         C-2, RB         RB           24         2321 S 82 St         488-0341-000         C-2, RB         RB           25         2318-20 S 82 St         488-0241-000         C-2, RB         RB           26         2317 S 81 St         477-0614-000         C-2, RB         RB           27         2234 S 80 St         477-05900         C-2, RB         RB </td <td>13</td> <td>2319 S 86 St</td> <td>487-0023-003</td> <td>C-2, RB</td> <td>RB</td>	13	2319 S 86 St	487-0023-003	C-2, RB	RB
16       2316 S 85 St       487-0003-003       C-2, RB       RB         17       8416-18 W Lincoln Ave       478-0490-000       C-2, RB       C-2         18       2237-39 S 84 St       478-0492-000       C-2, RB       C-2         19       2315 S 84 St       487-0004-001       C-2, RB       RB         20       2316 S 84 St       488-0373-001       C-2, RB       RB         21       2319-21 S 83 St       488-0352-000       C-2, RB       RB         22       2312 S 83 St       488-0345-000       C-2, RB       RB         23       2322-24 S 83 St       488-0344-001       C-2, RB       RB         24       2321 S 82 St       488-0344-001       C-2, RB       RB         25       2318-20 S 82 St       488-0242-001       C-2, RB       RB         26       2317 S 81 St       488-0218-000       C-2, RB       RB         27       2234 S 81 St       488-0218-000       C-2, RB       RB         28       2316 S 81 St       477-0614-000       C-2, RB       RB         30       2323 S 80 St       477-0595-000       C-2, RB       RB         31       2240 S 79 St       477-0599-001       C-2, RB       RB	14	2317 S 85 St	487-0028-001	C-2, RB	RB
17       8416-18 W Lincoln Ave       478-0490-000       C-2, RB       C-2         18       2237-39 S 84 St       478-0492-000       C-2, RB       C-2         19       2315 S 84 St       487-0004-001       C-2, RB       RB         20       2316 S 84 St       488-0373-001       C-2, RB       RB         21       2319-21 S 83 St       488-0352-000       C-2, RB       RB         22       2312 S 83 St       488-0345-000       C-2, RB       RB         23       2322-24 S 83 St       488-0345-000       C-2, RB       RB         24       2321 S 82 St       488-0327-000       C-2, RB       RB         25       2318-20 S 82 St       488-0221-000       C-2, RB       RB         26       2317 S 81 St       488-0221-000       C-2, RB       RB         27       2234 S 81 St       477-0614-000       C-2, RB       RB         28       2316 S 81 St       477-0510-000       C-2, RB       RB         30       2323 S 80 St       477-0595-000       C-2, RB       RB         31       2240 S 80 St       477-0595-000       C-2, RB       RB         32       2233 S 79 St       477-0570-000       C-2, RB       RB	15	8516 W Lincoln Ave	478-0493-001	C-2, RB	RC
18       2237-39 S 84 St       478-0492-000       C-2, RB       C-2         19       2315 S 84 St       487-0004-001       C-2, RB       RB         20       2316 S 84 St       488-0373-001       C-2, RB       RB         21       2319-21 S 83 St       488-0352-000       C-2, RB       RB         22       2312 S 83 St       488-0345-000       C-2, RB       RB         23       2322-24 S 83 St       488-0344-001       C-2, RB       RB         24       2321 S 82 St       488-0327-000       C-2, RB       RB         25       2318-20 S 82 St       488-0242-001       C-2, RB       RB         26       2317 S 81 St       488-0261-000       C-2, RB       RB         27       2234 S 81 St       488-0218-000       C-2, RB       RB         28       2316 S 81 St       488-0218-000       C-2, RB       RB         29       2237 S 80 St       477-0614-000       C-2, RB       RB         30       2323 S 80 St       477-0595-000       C-2, RB       RB         31       2240 S 80 St       477-0595-000       C-2, RB       RB         32       2233 S 79 St       477-0579-001       C-2, RB       RB	16	2316 S 85 St	487-0003-003	C-2, RB	RB
18       2237-39 S 84 St       478-0492-000       C-2, RB       C-2         19       2315 S 84 St       487-0004-001       C-2, RB       RB         20       2316 S 84 St       488-0373-001       C-2, RB       RB         21       2319-21 S 83 St       488-0352-000       C-2, RB       RB         22       2312 S 83 St       488-0345-000       C-2, RB       RB         23       2322-24 S 83 St       488-0347-000       C-2, RB       RB         24       2321 S 82 St       488-0327-000       C-2, RB       RB         25       2318-20 S 82 St       488-0242-001       C-2, RB       RB         26       2317 S 81 St       488-0261-000       C-2, RB       RB         27       2234 S 81 St       488-0218-000       C-2, RB       RB         28       2316 S 81 St       488-0218-000       C-2, RB       RB         29       2237 S 80 St       477-0610-000       C-2, RB       RB         30       2323 S 80 St       477-0595-000       C-2, RB       RB         31       2240 S 80 St       477-0595-000       C-2, RB       RB         32       2233 S 79 St       477-0576-000       C-2, RB       RB	17	8416-18 W Lincoln Ave	478-0490-000	C-2, RB	C-2
20	18	2237-39 S 84 St	478-0492-000		C-2
21	19	2315 S 84 St	487-0004-001	C-2, RB	RB
22       2312 S 83 St       488-0345-000       C-2, RB       RB         23       2322-24 S 83 St       488-0344-001       C-2, RB       RB         24       2321 S 82 St       488-0327-000       C-2, RB       RB         25       2318-20 S 82 St       488-0242-001       C-2, RB       RB         26       2317 S 81 St       488-0242-000       C-2, RB       RB         27       2234 S 81 St       477-0614-000       C-2, RB       RB         28       2316 S 81 St       488-0218-000       C-2, RB       RB         29       2237 S 80 St       477-0610-000       C-2, RB       RB         30       2323 S 80 St       477-0836-000       C-2, RB       RB         31       2240 S 80 St       477-0595-000       C-2, RB       RB         32       2233 S 79 St       477-0591-000       C-2, RB       RB         33       2240 S 79 St       477-0579-001       C-2, RB       RB         34       2241 S 78 St       477-0557-000       C-2, RB       RB         35       2236 S 78 St       477-0556-000       C-2, RB       RB         36       2240 S 78 ST       477-0550-001       C-2, RB       RB <td< td=""><td>20</td><td>2316 S 84 St</td><td>488-0373-001</td><td>C-2, RB</td><td>RB</td></td<>	20	2316 S 84 St	488-0373-001	C-2, RB	RB
23       2322-24 S 83 St       488-0344-001       C-2, RB       RB         24       2321 S 82 St       488-0327-000       C-2, RB       RB         25       2318-20 S 82 St       488-0242-001       C-2, RB       RB         26       2317 S 81 St       488-0261-000       C-2, RB       RB         27       2234 S 81 St       477-0614-000       C-2, RB       RB         28       2316 S 81 St       488-0218-000       C-2, RB       RB         29       2237 S 80 St       477-0610-000       C-2, RB       RB         30       2323 S 80 St       477-0595-000       C-2, RB       RB         31       2240 S 80 St       477-0595-000       C-2, RB       RB         32       2233 S 79 St       477-0591-000       C-2, RB       RB         33       2240 S 79 St       477-0579-001       C-2, RB       RB         34       2241 S 78 St       477-0576-000       C-2, RB       RB         35       2236 S 78 St       477-0556-000       C-2, RB       RB         36       2240 S 77 St       477-0550-001       C-2, RB       RB         37       7726 W Lincoln Ave       477-0550-001       C-2, RB       RB	21	2319-21 S 83 St	488-0352-000	C-2, RB	RB
24       2321 S 82 St       488-0327-000       C-2, RB       RB         25       2318-20 S 82 St       488-0242-001       C-2, RB       RB         26       2317 S 81 St       488-0261-000       C-2, RB       RB         27       2234 S 81 St       477-0614-000       C-2, RB       RB         28       2316 S 81 St       488-0218-000       C-2, RB       RB         29       2237 S 80 St       477-0610-000       C-2, RB       RB         30       2323 S 80 St       477-0595-000       C-2, RB       RB         31       2240 S 80 St       477-0595-000       C-2, RB       RB         32       2233 S 79 St       477-0591-000       C-2, RB       RB         33       2240 S 79 St       477-0576-000       C-2, RB       RB         34       2241 S 78 St       477-0576-000       C-2, RB       RB         35       2236 S 78 St       477-0556-000       C-2, RB       RB         36       2240 S 78 ST       477-0554-000       C-2, RB       RB         37       7726 W Lincoln Ave       477-0550-001       C-2, RB       RB         39       2233-35 S 77 St       477-0550-001       C-2, RB       RB	22	2312 S 83 St	488-0345-000	C-2, RB	RB
25       2318-20 S 82 St       488-0242-001       C-2, RB       RB         26       2317 S 81 St       488-0261-000       C-2, RB       RB         27       2234 S 81 St       477-0614-000       C-2, RB       RB         28       2316 S 81 St       488-0218-000       C-2, RB       RB         29       2237 S 80 St       477-0610-000       C-2, RB       RB         30       2323 S 80 St       477-0836-000       C-2, RB       RB         31       2240 S 80 St       477-0595-000       C-2, RB       RB         32       2233 S 79 St       477-0591-000       C-2, RB       RB         33       2240 S 79 St       477-0579-001       C-2, RB       RB         34       2241 S 78 St       477-0576-000       C-2, RB       RB         35       2236 S 78 St       477-0557-000       C-2, RB       RB         36       2240 S 78 ST       477-0554-000       C-2, RB       RB         37       7726 W Lincoln Ave       477-0553-000       C-2, RB       RB         39       2233-35 S 77 St       477-0550-001       C-2, RB       RB         40       2317 S 77 St       488-0046-000       C-2, RB       RB	23	2322-24 S 83 St	488-0344-001	C-2, RB	RB
26       2317 S 81 St       488-0261-000       C-2, RB       RB         27       2234 S 81 St       477-0614-000       C-2, RB       RB         28       2316 S 81 St       488-0218-000       C-2, RB       RB         29       2237 S 80 St       477-0610-000       C-2, RB       RB         30       2323 S 80 St       477-0836-000       C-2, RB       RB         31       2240 S 80 St       477-0595-000       C-2, RB       RB         32       2233 S 79 St       477-0591-000       C-2, RB       RB         33       2240 S 79 St       477-0579-001       C-2, RB       RB         34       2241 S 78 St       477-0576-000       C-2, RB       RB         35       2236 S 78 St       477-0557-000       C-2, RB       RB         36       2240 S 78 ST       477-0556-000       C-2, RB       RB         37       7726 W Lincoln Ave       477-0554-000       C-2, RB       RB         38       7718 W Lincoln Ave       477-0550-001       C-2, RB       RB         40       2317 S 77 St       488-0046-000       C-2, RB       RB         41       2232 S 77 St       477-0540-000       C-2, RB       RB	24	2321 S 82 St	488-0327-000	C-2, RB	RB
27       2234 S 81 St       477-0614-000       C-2, RB       RB         28       2316 S 81 St       488-0218-000       C-2, RB       RB         29       2237 S 80 St       477-0610-000       C-2, RB       RB         30       2323 S 80 St       477-0836-000       C-2, RB       RB         31       2240 S 80 St       477-0595-000       C-2, RB       RB         32       2233 S 79 St       477-0591-000       C-2, RB       RB         33       2240 S 79 St       477-0579-001       C-2, RB       RB         34       2241 S 78 St       477-0576-000       C-2, RB       RB         35       2236 S 78 St       477-0557-000       C-2, RB       RB         36       2240 S 78 ST       477-0556-000       C-2, RB       RB         37       7726 W Lincoln Ave       477-0554-000       C-2, RB       RB         38       7718 W Lincoln Ave       477-0550-001       C-2, RB       RB         40       2317 S 77 St       488-0046-000       C-2, RB       RB         41       2232 S 77 St       477-0540-000       C-2, RB       RB         42       2316 S 77 St       488-0025-000       C-2, RB       RB	25	2318-20 S 82 St	488-0242-001	C-2, RB	RB
28       2316 S 81 St       488-0218-000       C-2, RB       RB         29       2237 S 80 St       477-0610-000       C-2, RB       RB         30       2323 S 80 St       477-0836-000       C-2, RB       RB         31       2240 S 80 St       477-0595-000       C-2, RB       RB         32       2233 S 79 St       477-0591-000       C-2, RB       RB         33       2240 S 79 St       477-0579-001       C-2, RB       RB         34       2241 S 78 St       477-0576-000       C-2, RB       RB         35       2236 S 78 St       477-0557-000       C-2, RB       RB         36       2240 S 78 ST       477-0556-000       C-2, RB       RB         37       7726 W Lincoln Ave       477-0554-000       C-2, RB       RB         38       7718 W Lincoln Ave       477-0553-000       C-2, RB       RB         39       2233-35 S 77 St       477-0550-001       C-2, RB       RB         40       2317 S 77 St       488-0046-000       C-2, RB       RB         41       2232 S 77 St       477-0540-000       C-2, RB       RB         42       2316 S 77 St       488-0025-000       C-2, RB       RB	26	2317 S 81 St	488-0261-000	C-2, RB	RB
29       2237 S 80 St       477-0610-000       C-2, RB       RB         30       2323 S 80 St       477-0836-000       C-2, RB       RB         31       2240 S 80 St       477-0595-000       C-2, RB       RB         32       2233 S 79 St       477-0591-000       C-2, RB       RB         33       2240 S 79 St       477-0579-001       C-2, RB       RB         34       2241 S 78 St       477-0576-000       C-2, RB       RB         35       2236 S 78 St       477-0557-000       C-2, RB       RB         36       2240 S 78 ST       477-0556-000       C-2, RB       RB         37       7726 W Lincoln Ave       477-0554-000       C-2, RB       RB         38       7718 W Lincoln Ave       477-0550-001       C-2, RB       RB         40       2317 S 77 St       488-0046-000       C-2, RB       RB         41       2232 S 77 St       477-0540-000       C-2, RB       RB         42       2316 S 77 St       488-0025-000       C-2, RB       RB         43       2255-57 S 76 St       477-0820-000       C-2, RB       RB         44       2315 S 76 St       476-0660-000       C-2, RB       RB <td>27</td> <td>2234 S 81 St</td> <td>477-0614-000</td> <td>C-2, RB</td> <td>RB</td>	27	2234 S 81 St	477-0614-000	C-2, RB	RB
30	28	2316 S 81 St	488-0218-000	C-2, RB	RB
31       2240 S 80 St       477-0595-000       C-2, RB       RB         32       2233 S 79 St       477-0591-000       C-2, RB       RB         33       2240 S 79 St       477-0579-001       C-2, RB       RB         34       2241 S 78 St       477-0576-000       C-2, RB       RB         35       2236 S 78 St       477-0557-000       C-2, RB       RB         36       2240 S 78 ST       477-0556-000       C-2, RB       RB         37       7726 W Lincoln Ave       477-0554-000       C-2, RB       RB         38       7718 W Lincoln Ave       477-0553-000       C-2, RB       RB         39       2233-35 S 77 St       477-0550-001       C-2, RB       RB         40       2317 S 77 St       488-0046-000       C-2, RB       RB         41       2232 S 77 St       477-0540-000       C-2, RB       RB         42       2316 S 77 St       488-0025-000       C-2, RB       RB         43       2255-57 S 76 St       477-0820-000       C-2, RB       RB         44       2315 S 76 St       488-0002-003       C-2, RB       RB         45       2256 S 76 St       476-0660-000       C-2, RB       RB <td>29</td> <td>2237 S 80 St</td> <td>477-0610-000</td> <td>C-2, RB</td> <td>RB</td>	29	2237 S 80 St	477-0610-000	C-2, RB	RB
32       2233 S 79 St       477-0591-000       C-2, RB       RB         33       2240 S 79 St       477-0579-001       C-2, RB       RB         34       2241 S 78 St       477-0576-000       C-2, RB       RB         35       2236 S 78 St       477-0557-000       C-2, RB       RB         36       2240 S 78 ST       477-0556-000       C-2, RB       RB         37       7726 W Lincoln Ave       477-0554-000       C-2, RB       RB         38       7718 W Lincoln Ave       477-0553-000       C-2, RB       RB         39       2233-35 S 77 St       477-0550-001       C-2, RB       RB         40       2317 S 77 St       488-0046-000       C-2, RB       RB         41       2232 S 77 St       477-0540-000       C-2, RB       RB         42       2316 S 77 St       488-0025-000       C-2, RB       RB         43       2255-57 S 76 St       477-0820-000       C-2, RB       RB         44       2315 S 76 St       488-0002-003       C-2, RB       RB         45       2256 S 76 St       476-0660-000       C-2, RB       RB	30	2323 S 80 St	477-0836-000	C-2, RB	RB
33	31	2240 S 80 St	477-0595-000	C-2, RB	RB
34       2241 S 78 St       477-0576-000       C-2, RB       RB         35       2236 S 78 St       477-0557-000       C-2, RB       RB         36       2240 S 78 ST       477-0556-000       C-2, RB       RB         37       7726 W Lincoln Ave       477-0554-000       C-2, RB       RB         38       7718 W Lincoln Ave       477-0553-000       C-2, RB       RB         39       2233-35 S 77 St       477-0550-001       C-2, RB       RB         40       2317 S 77 St       488-0046-000       C-2, RB       RB         41       2232 S 77 St       477-0540-000       C-2, RB       RB         42       2316 S 77 St       488-0025-000       C-2, RB       RB         43       2255-57 S 76 St       477-0820-000       C-2, RB       RB         44       2315 S 76 St       488-0002-003       C-2, RB       RB         44       2315 S 76 St       476-0660-000       C-2, RB       RB	32	2233 S 79 St	477-0591-000	C-2, RB	RB
35       2236 S 78 St       477-0557-000       C-2, RB       RB         36       2240 S 78 ST       477-0556-000       C-2, RB       RB         37       7726 W Lincoln Ave       477-0554-000       C-2, RB       RB         38       7718 W Lincoln Ave       477-0553-000       C-2, RB       RB         39       2233-35 S 77 St       477-0550-001       C-2, RB       RB         40       2317 S 77 St       488-0046-000       C-2, RB       RB         41       2232 S 77 St       477-0540-000       C-2, RB       RB         42       2316 S 77 St       488-0025-000       C-2, RB       RB         43       2255-57 S 76 St       477-0820-000       C-2, RB       RB         44       2315 S 76 St       488-0002-003       C-2, RB       C-2         45       2256 S 76 St       476-0660-000       C-2, RB       RB	33	2240 S 79 St	477-0579-001	C-2, RB	RB
36       2240 S 78 ST       477-0556-000       C-2, RB       RB         37       7726 W Lincoln Ave       477-0554-000       C-2, RB       RB         38       7718 W Lincoln Ave       477-0553-000       C-2, RB       RB         39       2233-35 S 77 St       477-0550-001       C-2, RB       RB         40       2317 S 77 St       488-0046-000       C-2, RB       RB         41       2232 S 77 St       477-0540-000       C-2, RB       RB         42       2316 S 77 St       488-0025-000       C-2, RB       RB         43       2255-57 S 76 St       477-0820-000       C-2, RB       RB         44       2315 S 76 St       488-0002-003       C-2, RB       C-2         45       2256 S 76 St       476-0660-000       C-2, RB       RB	34	2241 S 78 St	477-0576-000	C-2, RB	RB
37       7726 W Lincoln Ave       477-0554-000       C-2, RB       RB         38       7718 W Lincoln Ave       477-0553-000       C-2, RB       RB         39       2233-35 S 77 St       477-0550-001       C-2, RB       RB         40       2317 S 77 St       488-0046-000       C-2, RB       RB         41       2232 S 77 St       477-0540-000       C-2, RB       RB         42       2316 S 77 St       488-0025-000       C-2, RB       RB         43       2255-57 S 76 St       477-0820-000       C-2, RB       RB         44       2315 S 76 St       488-0002-003       C-2, RB       C-2         45       2256 S 76 St       476-0660-000       C-2, RB       RB	35	2236 S 78 St	477-0557-000	C-2, RB	RB
38       7718 W Lincoln Ave       477-0553-000       C-2, RB       RB         39       2233-35 S 77 St       477-0550-001       C-2, RB       RB         40       2317 S 77 St       488-0046-000       C-2, RB       RB         41       2232 S 77 St       477-0540-000       C-2, RB       RB         42       2316 S 77 St       488-0025-000       C-2, RB       RB         43       2255-57 S 76 St       477-0820-000       C-2, RB       RB         44       2315 S 76 St       488-0002-003       C-2, RB       C-2         45       2256 S 76 St       476-0660-000       C-2, RB       RB	36	2240 S 78 ST	477-0556-000	C-2, RB	RB
39	37	7726 W Lincoln Ave	477-0554-000	C-2, RB	RB
40       2317 S 77 St       488-0046-000       C-2, RB       RB         41       2232 S 77 St       477-0540-000       C-2, RB       RB         42       2316 S 77 St       488-0025-000       C-2, RB       RB         43       2255-57 S 76 St       477-0820-000       C-2, RB       RB         44       2315 S 76 St       488-0002-003       C-2, RB       C-2         45       2256 S 76 St       476-0660-000       C-2, RB       RB	38	7718 W Lincoln Ave	477-0553-000	C-2, RB	RB
41       2232 S 77 St       477-0540-000       C-2, RB       RB         42       2316 S 77 St       488-0025-000       C-2, RB       RB         43       2255-57 S 76 St       477-0820-000       C-2, RB       RB         44       2315 S 76 St       488-0002-003       C-2, RB       C-2         45       2256 S 76 St       476-0660-000       C-2, RB       RB	39	2233-35 S 77 St	477-0550-001	C-2, RB	RB
42       2316 S 77 St       488-0025-000       C-2, RB       RB         43       2255-57 S 76 St       477-0820-000       C-2, RB       RB         44       2315 S 76 St       488-0002-003       C-2, RB       C-2         45       2256 S 76 St       476-0660-000       C-2, RB       RB	40	2317 S 77 St	488-0046-000	C-2, RB	RB
43       2255-57 S 76 St       477-0820-000       C-2, RB       RB         44       2315 S 76 St       488-0002-003       C-2, RB       C-2         45       2256 S 76 St       476-0660-000       C-2, RB       RB	41	2232 S 77 St	477-0540-000	C-2, RB	RB
44 2315 S 76 St 488-0002-003 C-2, RB C-2 45 2256 S 76 St 476-0660-000 C-2, RB RB	42	2316 S 77 St	488-0025-000	C-2, RB	RB
45 2256 S 76 St 476-0660-000 C-2, RB RB	43	2255-57 S 76 St	477-0820-000	C-2, RB	RB
· ·	44	2315 S 76 St	488-0002-003	C-2, RB	C-2
46 7530 W Lincoln Ave 476-0659-000 C-2, RB C-2			476-0660-000		
	46	7530 W Lincoln Ave	476-0659-000	C-2, RB	C-2

Map ID	Address	Taxkey	<b>Existing Zoning</b>	Proposed Zoning
47	2316 S 76 St	489-0361-001	C-2, RB	RB
48	2257 S 75 St	476-0655-000	C-2, RB	RB
49	2321 S 75 St	489-0335-000	C-2, RB	RB
50	2318 S 75 St	489-0330-000	C-2, RB	RB
51	2319 S 74 St	489-0307-000	C-2, RB	RB
52	2318 S 74 St	489-0299-000	C-2, RB	RB
53	2323 S 73 St	489-0278-000	C-2, RB	RB
54	2318 S 73 St	489-0270-002	C-2, RB	RB
55	2319 S 72 St	489-0246-000	C-2, RB	RB
EG	2307-2353 S 60 St & 6021-	400 0004 004		DC
56	6023 W Lincoln Ave	490-0001-001	C-2, RB	RC
57	5923 W Lincoln Ave	491-0148-000	C-2, RB	C-2
58	5909 W Lincoln Ave	491-0147-000	C-2, RB	C-2
59	5330 W Lincoln Ave	474-0012-000	C-2	M-1
60	5318 W Lincoln Ave	474-0011-001	M-1, C-2	M-1
61	5300 W Lincoln Ave	474-0010-002	M-1, C-2	M-1
62	52** W Lincoln Ave	474-0010-005	C-2	M-1
63	5132-5202 W Lincoln Ave	474-0008-003	M-1, C-2	M-1
64	5000-16 W Lincoln Ave	474-0007-003	M-1, C-2	M-1

# Nathan Hale








# 

# 51-5300 Block





# CITY OF WEST ALLIS NOTICE OF PUBLIC HEARING

Tuesday, October 18, 2022 7:00 p.m.

Carol and Robert Doll 965 Weston Hills Dr Brookfield, WI 53045

NOTICE IS HEREBY GIVEN that the Common Council of the City of West Allis will conduct a public hearing on Tuesday October 18, 2022, at 7:00 P.M., or soon thereafter in the Common Council Chambers of West Allis City Hall, 7525 W. Greenfield Avenue, West Allis, Wisconsin on the:

Ordinance to amend section 19.01, the Official West Allis Zoning Map, for certain properties along the W. Lincoln Ave. corridor in alignment with the 2040 Comprehensive Plan.

Additional project information, comments or questions or concerns can be addressed by emailing <a href="mailto:planning@westalliswi.gov">planning@westalliswi.gov</a> or calling 414-302-8460.

You may express your opinion in writing to the <u>clerk@westalliswi.gov</u>, prior to the meeting, or in person at the public hearing at the above date, time and location.

Dated at West Allis, Wisconsin, this September 16 City Clerk PUBLISH: September 23, 2022 and September 30, 2022 O-2022-0145

### NONDISCRIMINATION STATEMENT

The City of West Allis does not discriminate against individuals on the basis of race, color, religion, age, marital or veterans' status, sex, national origin, disability or any other legally protected status in the admission or access to, or treatment or employment in, its services, programs or activities.

### AMERICANS WITH DISABILITIES ACT NOTICE

Upon reasonable notice, the City will furnish appropriate auxiliary aids and services, when necessary, to afford individuals with disabilities an equal opportunity to participate in and enjoy benefits of a service, program or activity provided by the City.

### LIMITED ENGLISH PROFICIENCY STATEMENT

It is the policy of the City of West Allis to provide language access services to populations of persons with Limited English Proficiency (LEP) who are eligible to be served or likely to be directly affected by our programs. Such services will be focused on providing meaningful access to our programs, services and/or benefits



RE: Ordinance to amend section 19.01, the Official West Allis Zoning Map, for certain properties along the W. Lincoln Ave. corridor in alignment with the 2040 Comprehensive Plan

Dear property owner,

This letter is an invitation to attend the public hearing regarding rezoning properties along the Lincoln Ave corridor. Your property has been identified as a potential candidate for rezoning by the City of West Allis Common Council.

Most proposed rezonings will change a property's zoning from "split" (ex: C-2 commercial and RB residential) to the most appropriate district of the two. Properties directly along Lincoln Ave will typically be adjusted to solely a commercial district while properties that are not directly along Lincoln Ave will typically be adjusted to a residential-only district.

The proposed zoning changes are intended to:

- 1. Eliminate split zoning (where a single property is in multiple zoning districts) to avoid confusion
- 2. Align the corridor's zoning with the 2040 Comprehensive Plan and Future Land Use Map
- 3. Encourage more organized and consistent development
- 4. Guide future development towards the City's vision of a vibrant, active, commercial and residential mixed-use corridor

### What this means for you

Zoning districts determine what uses are allowed and how a given property can be built upon. In most cases, rezoned properties will be unaffected. If rezoned, any existing uses will be allowed to continue to operate. Rezoning may impact what a property can be used for in the future and how new structures on the property can be built.

### **Public Meeting Information**

**Location:** City Hall, 7525 W. Greenfield Ave.

**Date:** Tuesday, October 18

**Time:** 7:00 pm

If you have questions, please contact the Planning & Zoning office at <u>planning@westalliswi.gov</u>, or by calling Steve Schaer at (414) 302-8466 or Zac Roder at (414) 302-8465.

Steven J. Schaer, AICP


Manager, Planning & Zoning Office


# **Lincoln Ave Corridor Rezonings**

	LIIICOIII A	C Communic	ixczoiiiig.	•
Map ID	Address	Taxkey	<b>Existing Zoning</b>	Proposed Zoning
1	11601 W Lincoln Ave - 2606-10 S 117 St	483-9999-002	RA-1, RA-3, RC	RC
2	9333 W Lincoln Ave	486-0012-001	RA-3, RC	C-2
3	2213 S 93 St	479-0775-000	C-2, RB	RB
4	2214 S 93 St	479-0802-000	C-2, RB	RB
5	2215 S 92 St	479-0796-000	C-2, RB	RB
6	9121-27 W Lincoln Ave	487-0091-000	C-2, RB	C-2
7	9105 W Lincoln Ave	487-0088-001	C-2, RB	C-2
8	8733 W Lincoln Ave	487-0011-000	C-2, RB	C-2
9	8727 W Lincoln Ave	487-0012-000	C-2, RB	C-2
10	8723 W Lincoln Ave	487-0013-000	C-2, RB	C-2
11	8717 W Lincoln Ave	487-0014-000	C-2, RB	C-2
12	87** W Lincoln Ave	487-0017-001	C-2, RB	C-2
13	2319 S 86 St	487-0023-003	C-2, RB	RB
14	2317 S 85 St	487-0028-001	C-2, RB	RB
15	8516 W Lincoln Ave	478-0493-001	C-2, RB	RC
16	2316 S 85 St	487-0003-003	C-2, RB	RB
17	8416-18 W Lincoln Ave	478-0490-000	C-2, RB	C-2
18	2237-39 S 84 St	478-0492-000	C-2, RB	C-2
19	2315 S 84 St	487-0004-001	C-2, RB	RB
20	2316 S 84 St	488-0373-001	C-2, RB	RB
21	2319-21 S 83 St	488-0352-000	C-2, RB	RB
22	2312 S 83 St	488-0345-000	C-2, RB	RB
23	2322-24 S 83 St	488-0344-001	C-2, RB	RB
24	2321 S 82 St	488-0327-000	C-2, RB	RB
25	2318-20 S 82 St	488-0242-001	C-2, RB	RB
26	2317 S 81 St	488-0261-000	C-2, RB	RB
27	2234 S 81 St	477-0614-000	C-2, RB	RB
28	2316 S 81 St	488-0218-000	C-2, RB	RB
29	2237 S 80 St	477-0610-000	C-2, RB	RB
30	2323 S 80 St	477-0836-000	C-2, RB	RB
31	2240 S 80 St	477-0595-000	C-2, RB	RB
32	2233 S 79 St	477-0591-000	C-2, RB	RB
33	2240 S 79 St	477-0579-001	C-2, RB	RB
34	2241 S 78 St	477-0576-000	C-2, RB	RB
35	2236 S 78 St	477-0557-000	C-2, RB	RB
36	2240 S 78 ST	477-0556-000	C-2, RB	RB
37	7726 W Lincoln Ave	477-0554-000	C-2, RB	RB
38	7718 W Lincoln Ave	477-0553-000	C-2, RB	RB
39	2233-35 S 77 St	477-0550-001	C-2, RB	RB
40	2317 S 77 St	488-0046-000	C-2, RB	RB
41	2232 S 77 St	477-0540-000	C-2, RB	RB
42	2316 S 77 St	488-0025-000	C-2, RB	RB
43	2255-57 S 76 St	477-0820-000	C-2, RB	RB
44	2315 S 76 St	488-0002-003	C-2, RB	C-2
45	2256 S 76 St	476-0660-000	C-2, RB	RB
46	7530 W Lincoln Ave	476-0659-000	C-2, RB	C-2

Map ID	Address	Taxkey	<b>Existing Zoning</b>	Proposed Zoning
47	2316 S 76 St	489-0361-001	C-2, RB	RB
48	2257 S 75 St	476-0655-000	C-2, RB	RB
49	2321 S 75 St	489-0335-000	C-2, RB	RB
50	2318 S 75 St	489-0330-000	C-2, RB	RB
51	2319 S 74 St	489-0307-000	C-2, RB	RB
52	2318 S 74 St	489-0299-000	C-2, RB	RB
53	2323 S 73 St	489-0278-000	C-2, RB	RB
54	2318 S 73 St	489-0270-002	C-2, RB	RB
55	2319 S 72 St	489-0246-000	C-2, RB	RB
EG	2307-2353 S 60 St & 6021-	400 0001 001	C-2, RB	RC
56	6023 W Lincoln Ave	490-0001-001	C-2, ND	NO
57	5923 W Lincoln Ave	491-0148-000	C-2, RB	C-2
58	5909 W Lincoln Ave	491-0147-000	C-2, RB	C-2
59	5330 W Lincoln Ave	474-0012-000	C-2	M-1
60	5318 W Lincoln Ave	474-0011-001	M-1, C-2	M-1
61	5300 W Lincoln Ave	474-0010-002	M-1, C-2	M-1
62	52** W Lincoln Ave	474-0010-005	C-2	M-1
63	5132-5202 W Lincoln Ave	474-0008-003	M-1, C-2	M-1
64	5000-16 W Lincoln Ave	474-0007-003	M-1, C-2	M-1

# Nathan Hale

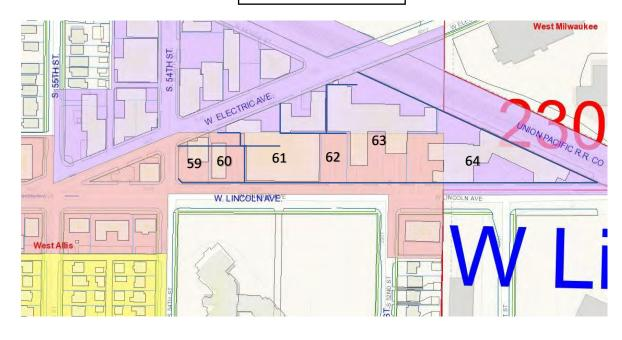






# 

# 51-5300 Block





# CITY OF WEST ALLIS NOTICE OF PUBLIC HEARING

Tuesday, October 18, 2022 7:00 p.m.

2453 N. 17th St. LLC 103 Shepard Ct Mukwonago, WI 53149

NOTICE IS HEREBY GIVEN that the Common Council of the City of West Allis will conduct a public hearing on Tuesday October 18, 2022, at 7:00 P.M., or soon thereafter in the Common Council Chambers of West Allis City Hall, 7525 W. Greenfield Avenue, West Allis, Wisconsin on the:

Ordinance to amend section 19.01, the Official West Allis Zoning Map, for certain properties along the W. Lincoln Ave. corridor in alignment with the 2040 Comprehensive Plan.

Additional project information, comments or questions or concerns can be addressed by emailing <a href="mailto:planning@westalliswi.gov">planning@westalliswi.gov</a> or calling 414-302-8460.

You may express your opinion in writing to the <u>clerk@westalliswi.gov</u>, prior to the meeting, or in person at the public hearing at the above date, time and location.

Dated at West Allis, Wisconsin, this September 16 City Clerk PUBLISH: September 23, 2022 and September 30, 2022 O-2022-0145

### NONDISCRIMINATION STATEMENT

The City of West Allis does not discriminate against individuals on the basis of race, color, religion, age, marital or veterans' status, sex, national origin, disability or any other legally protected status in the admission or access to, or treatment or employment in, its services, programs or activities.

### AMERICANS WITH DISABILITIES ACT NOTICE

Upon reasonable notice, the City will furnish appropriate auxiliary aids and services, when necessary, to afford individuals with disabilities an equal opportunity to participate in and enjoy benefits of a service, program or activity provided by the City.

### LIMITED ENGLISH PROFICIENCY STATEMENT

It is the policy of the City of West Allis to provide language access services to populations of persons with Limited English Proficiency (LEP) who are eligible to be served or likely to be directly affected by our programs. Such services will be focused on providing meaningful access to our programs, services and/or benefits



RE: Ordinance to amend section 19.01, the Official West Allis Zoning Map, for certain properties along the W. Lincoln Ave. corridor in alignment with the 2040 Comprehensive Plan

Dear property owner,

This letter is an invitation to attend the public hearing regarding rezoning properties along the Lincoln Ave corridor. Your property has been identified as a potential candidate for rezoning by the City of West Allis Common Council.

Most proposed rezonings will change a property's zoning from "split" (ex: C-2 commercial and RB residential) to the most appropriate district of the two. Properties directly along Lincoln Ave will typically be adjusted to solely a commercial district while properties that are not directly along Lincoln Ave will typically be adjusted to a residential-only district.

The proposed zoning changes are intended to:

- 1. Eliminate split zoning (where a single property is in multiple zoning districts) to avoid confusion
- 2. Align the corridor's zoning with the 2040 Comprehensive Plan and Future Land Use Map
- 3. Encourage more organized and consistent development
- 4. Guide future development towards the City's vision of a vibrant, active, commercial and residential mixed-use corridor

### What this means for you

Zoning districts determine what uses are allowed and how a given property can be built upon. In most cases, rezoned properties will be unaffected. If rezoned, any existing uses will be allowed to continue to operate. Rezoning may impact what a property can be used for in the future and how new structures on the property can be built.

### **Public Meeting Information**

**Location:** City Hall, 7525 W. Greenfield Ave.

**Date:** Tuesday, October 18

**Time:** 7:00 pm

If you have questions, please contact the Planning & Zoning office at <u>planning@westalliswi.gov</u>, or by calling Steve Schaer at (414) 302-8466 or Zac Roder at (414) 302-8465.

Steven J. Schaer, AICP


Manager, Planning & Zoning Office

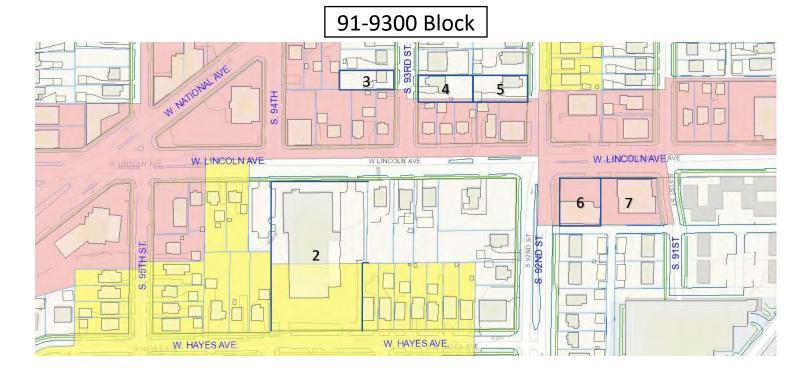
# **Lincoln Ave Corridor Rezonings**

	LIIICOIII A	C Communic	ixczoiiiig.	•
Map ID	Address	Taxkey	<b>Existing Zoning</b>	Proposed Zoning
1	11601 W Lincoln Ave - 2606-10 S 117 St	483-9999-002	RA-1, RA-3, RC	RC
2	9333 W Lincoln Ave	486-0012-001	RA-3, RC	C-2
3	2213 S 93 St	479-0775-000	C-2, RB	RB
4	2214 S 93 St	479-0802-000	C-2, RB	RB
5	2215 S 92 St	479-0796-000	C-2, RB	RB
6	9121-27 W Lincoln Ave	487-0091-000	C-2, RB	C-2
7	9105 W Lincoln Ave	487-0088-001	C-2, RB	C-2
8	8733 W Lincoln Ave	487-0011-000	C-2, RB	C-2
9	8727 W Lincoln Ave	487-0012-000	C-2, RB	C-2
10	8723 W Lincoln Ave	487-0013-000	C-2, RB	C-2
11	8717 W Lincoln Ave	487-0014-000	C-2, RB	C-2
12	87** W Lincoln Ave	487-0017-001	C-2, RB	C-2
13	2319 S 86 St	487-0023-003	C-2, RB	RB
14	2317 S 85 St	487-0028-001	C-2, RB	RB
15	8516 W Lincoln Ave	478-0493-001	C-2, RB	RC
16	2316 S 85 St	487-0003-003	C-2, RB	RB
17	8416-18 W Lincoln Ave	478-0490-000	C-2, RB	C-2
18	2237-39 S 84 St	478-0492-000	C-2, RB	C-2
19	2315 S 84 St	487-0004-001	C-2, RB	RB
20	2316 S 84 St	488-0373-001	C-2, RB	RB
21	2319-21 S 83 St	488-0352-000	C-2, RB	RB
22	2312 S 83 St	488-0345-000	C-2, RB	RB
23	2322-24 S 83 St	488-0344-001	C-2, RB	RB
24	2321 S 82 St	488-0327-000	C-2, RB	RB
25	2318-20 S 82 St	488-0242-001	C-2, RB	RB
26	2317 S 81 St	488-0261-000	C-2, RB	RB
27	2234 S 81 St	477-0614-000	C-2, RB	RB
28	2316 S 81 St	488-0218-000	C-2, RB	RB
29	2237 S 80 St	477-0610-000	C-2, RB	RB
30	2323 S 80 St	477-0836-000	C-2, RB	RB
31	2240 S 80 St	477-0595-000	C-2, RB	RB
32	2233 S 79 St	477-0591-000	C-2, RB	RB
33	2240 S 79 St	477-0579-001	C-2, RB	RB
34	2241 S 78 St	477-0576-000	C-2, RB	RB
35	2236 S 78 St	477-0557-000	C-2, RB	RB
36	2240 S 78 ST	477-0556-000	C-2, RB	RB
37	7726 W Lincoln Ave	477-0554-000	C-2, RB	RB
38	7718 W Lincoln Ave	477-0553-000	C-2, RB	RB
39	2233-35 S 77 St	477-0550-001	C-2, RB	RB
40	2317 S 77 St	488-0046-000	C-2, RB	RB
41	2232 S 77 St	477-0540-000	C-2, RB	RB
42	2316 S 77 St	488-0025-000	C-2, RB	RB
43	2255-57 S 76 St	477-0820-000	C-2, RB	RB
44	2315 S 76 St	488-0002-003	C-2, RB	C-2
45	2256 S 76 St	476-0660-000	C-2, RB	RB
46	7530 W Lincoln Ave	476-0659-000	C-2, RB	C-2

Map ID	Address	Taxkey	<b>Existing Zoning</b>	Proposed Zoning
47	2316 S 76 St	489-0361-001	C-2, RB	RB
48	2257 S 75 St	476-0655-000	C-2, RB	RB
49	2321 S 75 St	489-0335-000	C-2, RB	RB
50	2318 S 75 St	489-0330-000	C-2, RB	RB
51	2319 S 74 St	489-0307-000	C-2, RB	RB
52	2318 S 74 St	489-0299-000	C-2, RB	RB
53	2323 S 73 St	489-0278-000	C-2, RB	RB
54	2318 S 73 St	489-0270-002	C-2, RB	RB
55	2319 S 72 St	489-0246-000	C-2, RB	RB
56	2307-2353 S 60 St & 6021- 6023 W Lincoln Ave	490-0001-001	C-2, RB	RC
57	5923 W Lincoln Ave	491-0148-000	C-2, RB	C-2
58	5909 W Lincoln Ave	491-0147-000	C-2, RB	C-2
59	5330 W Lincoln Ave	474-0012-000	C-2	M-1
60	5318 W Lincoln Ave	474-0011-001	M-1, C-2	M-1
61	5300 W Lincoln Ave	474-0010-002	M-1, C-2	M-1
62	52** W Lincoln Ave	474-0010-005	C-2	M-1
63	5132-5202 W Lincoln Ave	474-0008-003	M-1, C-2	M-1
64	5000-16 W Lincoln Ave	474-0007-003	M-1, C-2	M-1

# Nathan Hale








# 59-6000 Block W. LINCOLNAVE ST. 58 St. 59 - 6000 Block W. LINCOLNAVE ST. 58 ST.

# 51-5300 Block





# CITY OF WEST ALLIS NOTICE OF PUBLIC HEARING

Tuesday, October 18, 2022 7:00 p.m.

Niko Karampelas 3200 S Eldorado Dr New Berlin, WI 53151

NOTICE IS HEREBY GIVEN that the Common Council of the City of West Allis will conduct a public hearing on Tuesday October 18, 2022, at 7:00 P.M., or soon thereafter in the Common Council Chambers of West Allis City Hall, 7525 W. Greenfield Avenue, West Allis, Wisconsin on the:

Ordinance to amend section 19.01, the Official West Allis Zoning Map, for certain properties along the W. Lincoln Ave. corridor in alignment with the 2040 Comprehensive Plan.

Additional project information, comments or questions or concerns can be addressed by emailing planning@westalliswi.gov or calling 414-302-8460.

You may express your opinion in writing to the <u>clerk@westalliswi.gov</u>, prior to the meeting, or in person at the public hearing at the above date, time and location.

Dated at West Allis, Wisconsin, this September 16 City Clerk PUBLISH: September 23, 2022 and September 30, 2022 O-2022-0145

### NONDISCRIMINATION STATEMENT

The City of West Allis does not discriminate against individuals on the basis of race, color, religion, age, marital or veterans' status, sex, national origin, disability or any other legally protected status in the admission or access to, or treatment or employment in, its services, programs or activities.

### AMERICANS WITH DISABILITIES ACT NOTICE

Upon reasonable notice, the City will furnish appropriate auxiliary aids and services, when necessary, to afford individuals with disabilities an equal opportunity to participate in and enjoy benefits of a service, program or activity provided by the City.

### LIMITED ENGLISH PROFICIENCY STATEMENT

It is the policy of the City of West Allis to provide language access services to populations of persons with Limited English Proficiency (LEP) who are eligible to be served or likely to be directly affected by our programs. Such services will be focused on providing meaningful access to our programs, services and/or benefits



RE: Ordinance to amend section 19.01, the Official West Allis Zoning Map, for certain properties along the W. Lincoln Ave. corridor in alignment with the 2040 Comprehensive Plan

Dear property owner,

This letter is an invitation to attend the public hearing regarding rezoning properties along the Lincoln Ave corridor. Your property has been identified as a potential candidate for rezoning by the City of West Allis Common Council.

Most proposed rezonings will change a property's zoning from "split" (ex: C-2 commercial and RB residential) to the most appropriate district of the two. Properties directly along Lincoln Ave will typically be adjusted to solely a commercial district while properties that are not directly along Lincoln Ave will typically be adjusted to a residential-only district.

The proposed zoning changes are intended to:

- 1. Eliminate split zoning (where a single property is in multiple zoning districts) to avoid confusion
- 2. Align the corridor's zoning with the 2040 Comprehensive Plan and Future Land Use Map
- 3. Encourage more organized and consistent development
- 4. Guide future development towards the City's vision of a vibrant, active, commercial and residential mixed-use corridor

### What this means for you

Zoning districts determine what uses are allowed and how a given property can be built upon. In most cases, rezoned properties will be unaffected. If rezoned, any existing uses will be allowed to continue to operate. Rezoning may impact what a property can be used for in the future and how new structures on the property can be built.

### **Public Meeting Information**

**Location:** City Hall, 7525 W. Greenfield Ave.

**Date:** Tuesday, October 18

**Time:** 7:00 pm

If you have questions, please contact the Planning & Zoning office at <u>planning@westalliswi.gov</u>, or by calling Steve Schaer at (414) 302-8466 or Zac Roder at (414) 302-8465.


Steven J. Schaer, AICP


Manager, Planning & Zoning Office


11601 W Lincoln Ave - 2606-10 S 117 St	Map ID	Address	Taxkey	Existing Zoning	
2005-105 T17 ST 2 9333 W Lincoln Ave 486-0012-001 RA-3, RC C-2 3 2213 S 93 St 479-0775-000 C-2, RB RB 4 2214 S 93 St 479-0802-000 C-2, RB RB 5 2215 S 92 St 479-096-000 C-2, RB RB 6 9121-27 W Lincoln Ave 487-0091-000 C-2, RB C-2 7 9105 W Lincoln Ave 487-0091-000 C-2, RB C-2 8 8733 W Lincoln Ave 487-0011-000 C-2, RB C-2 9 8727 W Lincoln Ave 487-0012-000 C-2, RB C-2 10 8723 W Lincoln Ave 487-0013-000 C-2, RB C-2 11 8717 W Lincoln Ave 487-0013-000 C-2, RB C-2 12 87** W Lincoln Ave 487-0017-001 C-2, RB C-2 13 2319 S 86 St 487-0023-003 C-2, RB RB 14 2317 S 85 St 487-0023-003 C-2, RB RB 15 8516 W Lincoln Ave 478-0493-001 C-2, RB RB 16 2316 S 85 St 487-003-003 C-2, RB RB 17 8416-18 W Lincoln Ave 478-0490-000 C-2, RB RB 18 2237-39 S 84 St 478-0492-000 C-2, RB RB 20 2316 S 84 St 487-0024-000 C-2, RB RB 21 2319-21 S 83 St 488-0352-000 C-2, RB RB 22 2312 S 83 St 488-0352-000 C-2, RB RB 23 2322-24 S 83 St 488-0352-000 C-2, RB RB 24 2321 S 82 St 488-0327-000 C-2, RB RB 25 2318-20 S 82 St 488-0345-000 C-2, RB RB 26 2317 S 81 St 488-0344-001 C-2, RB RB 27 2234 S 81 St 488-034-000 C-2, RB RB 28 2316 S 81 St 488-034-000 C-2, RB RB 29 2237 S 80 St 488-034-000 C-2, RB RB 20 2316 S 84 St 488-034-000 C-2, RB RB 21 2319-21 S 83 St 488-034-000 C-2, RB RB 24 2321 S 82 St 488-0327-000 C-2, RB RB 25 2318-20 S 82 St 488-0327-000 C-2, RB RB 26 2317 S 81 St 488-034-000 C-2, RB RB 27 2234 S 81 St 488-034-000 C-2, RB RB 28 236 S 81 St 488-034-000 C-2, RB RB 29 2237 S 80 St 477-0614-000 C-2, RB RB 30 2232 S 80 St 477-0636-000 C-2, RB RB 31 2240 S 80 St 477-0656-000 C-2, RB RB 32 2233 S 79 St 477-0559-000 C-2, RB RB 33 2240 S 78 St 477-0559-000 C-2, RB RB 34 2241 S 78 St 477-0559-000 C-2, RB RB 35 2236 S 78 St 477-0550-001 C-2, RB RB 36 2240 S 78 ST 477-0550-000 C-2, RB RB 37 7726 W Lincoln Ave 477-0550-000 C-2, RB RB 38 7718 W Lincoln Ave 477-0550-000 C-2, RB RB 39 2233-35 S 77 St 477-0550-000 C-2, RB RB 31 2240 S 78 St 477-0550-000 C-2, RB RB 31 2240 S 76 St 477-0550-000 C-2, RB RB 31 2255-57 S 76 St 477-0560-000 C-2, RB RB 34 2255-57 S 76 St	1	11601 W Lincoln Ave -	183 0000 003		PC
3	ı	2606-10 S 117 St	403-9999-002	NA-1, NA-3, NO	NO
4         2214 S 93 St         479-0802-000         C-2, RB         RB           5         2215 S 92 St         479-0796-000         C-2, RB         C-2           6         9121-27 W Lincoln Ave         487-0091-000         C-2, RB         C-2           7         9105 W Lincoln Ave         487-0011-000         C-2, RB         C-2           8         8733 W Lincoln Ave         487-0012-000         C-2, RB         C-2           9         8727 W Lincoln Ave         487-0013-000         C-2, RB         C-2           10         8723 W Lincoln Ave         487-0013-000         C-2, RB         C-2           11         8717 W Lincoln Ave         487-0014-000         C-2, RB         C-2           12         87** W Lincoln Ave         487-0023-003         C-2, RB         C-2           13         2319 S 86 St         487-0028-001         C-2, RB         RB           14         2317 S 85 St         487-0028-001         C-2, RB         RB           15         8516 W Lincoln Ave         478-0493-001         C-2, RB         RB           17         8416-18 W Lincoln Ave         478-0492-000         C-2, RB         RB           17         8416-18 W Lincoln Ave         478-0492-000		9333 W Lincoln Ave	486-0012-001	RA-3, RC	C-2
5         2215 S 92 St         479-0796-000         C-2, RB         RB           6         9121-27 W Lincoln Ave         487-0091-000         C-2, RB         C-2           7         9105 W Lincoln Ave         487-0010-000         C-2, RB         C-2           8         8733 W Lincoln Ave         487-0011-000         C-2, RB         C-2           9         8727 W Lincoln Ave         487-0013-000         C-2, RB         C-2           10         8723 W Lincoln Ave         487-0014-000         C-2, RB         C-2           11         8717 W Lincoln Ave         487-0014-000         C-2, RB         C-2           12         87** W Lincoln Ave         487-0023-003         C-2, RB         C-2           13         2319 S 86 St         487-0028-001         C-2, RB         RB           14         2317 S 85 St         487-0028-001         C-2, RB         RB           15         8516 W Lincoln Ave         478-0493-001         C-2, RB         RC           16         2316 S 85 St         487-0003-003         C-2, RB         RB           17         8416-18 W Lincoln Ave         478-0490-000         C-2, RB         C-2           18         22315 S 84 St         487-0001-000         C-2, RB	3	2213 S 93 St	479-0775-000	C-2, RB	RB
6 9121-27 W Lincoln Ave 487-0091-000 C-2, RB C-2 7 9105 W Lincoln Ave 487-0088-001 C-2, RB C-2 8 8733 W Lincoln Ave 487-0011-000 C-2, RB C-2 9 8727 W Lincoln Ave 487-0012-000 C-2, RB C-2 10 8723 W Lincoln Ave 487-0013-000 C-2, RB C-2 11 8717 W Lincoln Ave 487-0013-000 C-2, RB C-2 12 87** W Lincoln Ave 487-0017-001 C-2, RB C-2 13 2319 S 86 St 487-0023-003 C-2, RB RB 14 2317 S 85 St 487-0023-003 C-2, RB RB 15 8516 W Lincoln Ave 478-0493-001 C-2, RB RB 16 2316 S 85 St 487-003-003 C-2, RB RB 17 8416-18 W Lincoln Ave 478-0493-001 C-2, RB RB 17 8416-18 W Lincoln Ave 478-0490-000 C-2, RB RB 18 2237-39 S 84 St 478-0492-000 C-2, RB RB 20 2316 S 84 St 488-0373-001 C-2, RB RB 21 2319-21 S 83 St 488-0345-000 C-2, RB RB 22 2312 S 83 St 488-0345-000 C-2, RB RB 23 2322-24 S 83 St 488-0345-000 C-2, RB RB 24 2321 S 82 St 488-0344-001 C-2, RB RB 25 2318-20 S 82 St 488-0344-001 C-2, RB RB 26 2317 S 81 St 488-0241-000 C-2, RB RB 27 2234 S 81 St 488-0261-000 C-2, RB RB 28 2316 S 81 St 488-0261-000 C-2, RB RB 29 2237 S 80 St 477-0614-000 C-2, RB RB 29 2237 S 80 St 477-0636-000 C-2, RB RB 30 2323 S 80 St 477-0836-000 C-2, RB RB 31 2240 S 80 St 477-0836-000 C-2, RB RB 32 2233 S 79 St 477-0536-000 C-2, RB RB 33 2240 S 79 St 477-0556-000 C-2, RB RB 34 2241 S 78 St 477-0556-000 C-2, RB RB 35 2236 S 78 St 477-0556-000 C-2, RB RB 36 2240 S 79 St 477-0556-000 C-2, RB RB 37 7726 W Lincoln Ave 477-0554-000 C-2, RB RB 38 7718 W Lincoln Ave 477-0554-000 C-2, RB RB 39 2233-35 S 77 St 477-0550-001 C-2, RB RB 40 2315 S 76 St 477-0560-000 C-2, RB RB 41 2232 S 77 St 477-0560-000 C-2, RB RB 42 2316 S 77 St 488-0025-000 C-2, RB RB 43 2255-57 S 76 St 477-0560-000 C-2, RB RB 44 2315 S 76 St 477-0600-000 C-2, RB RB 45 256 S 76 St 477-0600-000 C-2, RB RB 46 2315 S 76 St 477-0600-000 C-2, RB RB 47 25266 S 76 St 477-0600-000 C-2, RB RB		2214 S 93 St	479-0802-000	C-2, RB	RB
7 9105 W Lincoln Ave 487-0088-001 C-2, RB C-2 8 8733 W Lincoln Ave 487-0011-000 C-2, RB C-2 9 8727 W Lincoln Ave 487-0013-000 C-2, RB C-2 10 8723 W Lincoln Ave 487-0013-000 C-2, RB C-2 11 8717 W Lincoln Ave 487-0013-000 C-2, RB C-2 12 87** W Lincoln Ave 487-0014-000 C-2, RB C-2 13 2319 S 86 St 487-0023-003 C-2, RB RB 14 2317 S 85 St 487-0028-001 C-2, RB RB 15 8516 W Lincoln Ave 478-0493-001 C-2, RB RB 16 2316 S 85 St 487-00208-001 C-2, RB RB 17 8416-18 W Lincoln Ave 478-0490-000 C-2, RB RB 18 2237-39 S 84 St 478-0490-000 C-2, RB RB 19 2315 S 84 St 487-0004-001 C-2, RB RB 20 2316 S 84 St 488-0373-001 C-2, RB RB 21 2319-21 S 83 St 488-0352-000 C-2, RB RB 22 2312 S 83 St 488-0352-000 C-2, RB RB 23 2322-24 S 83 St 488-0344-001 C-2, RB RB 24 2321 S 82 St 488-0344-001 C-2, RB RB 25 2318-20 S 82 St 488-0344-001 C-2, RB RB 26 2317 S 81 St 488-0344-001 C-2, RB RB 27 2234 S 81 St 488-0344-001 C-2, RB RB 28 23 2322-24 S 83 St 488-03404-001 C-2, RB RB 29 2312 S 82 St 488-0342-000 C-2, RB RB 20 2316 S 82 St 488-03404-001 C-2, RB RB 21 2319-21 S 83 St 488-0240-001 C-2, RB RB 22 2312 S 83 St 488-0344-001 C-2, RB RB 23 2322-24 S 83 St 488-0344-001 C-2, RB RB 24 2321 S 82 St 488-0344-001 C-2, RB RB 25 2318-20 S 82 St 488-0240-001 C-2, RB RB 26 2317 S 81 St 488-0240-001 C-2, RB RB 27 2234 S 81 St 488-0240-000 C-2, RB RB 28 2316 S 81 St 488-0240-000 C-2, RB RB 30 2323 S 80 St 477-0614-000 C-2, RB RB 31 2240 S 80 St 477-0595-000 C-2, RB RB 32 2233 S 80 St 477-0595-000 C-2, RB RB 33 2240 S 79 St 477-0595-000 C-2, RB RB 34 2241 S 78 St 477-0557-000 C-2, RB RB 35 2236 S 78 St 477-0557-000 C-2, RB RB 36 2240 S 78 ST 477-0556-000 C-2, RB RB 37 7726 W Lincoln Ave 477-0553-000 C-2, RB RB 38 7718 W Lincoln Ave 477-0550-000 C-2, RB RB 39 2233 S 80 St 477-0550-000 C-2, RB RB 40 2315 S 76 St 476-0660-000 C-2, RB RB 41 2232 S 77 St 488-0025-000 C-2, RB RB 42 2316 S 77 St 488-0025-000 C-2, RB RB 43 2255-57 S 76 St 476-0660-000 C-2, RB RB 44 2315 S 76 St 476-0660-000 C-2, RB RB	5	2215 S 92 St	479-0796-000	C-2, RB	RB
8 8733 W Lincoln Ave 487-0011-000 C-2, RB C-2 9 8727 W Lincoln Ave 487-0012-000 C-2, RB C-2 10 8723 W Lincoln Ave 487-0013-000 C-2, RB C-2 11 8717 W Lincoln Ave 487-0014-000 C-2, RB C-2 12 87** W Lincoln Ave 487-0014-001 C-2, RB C-2 13 2319 S 86 St 487-0028-003 C-2, RB RB 14 2317 S 85 St 487-0028-001 C-2, RB RB 15 8516 W Lincoln Ave 478-0493-001 C-2, RB RB 16 2316 S 85 St 487-0028-001 C-2, RB RB 17 8416-18 W Lincoln Ave 478-0493-001 C-2, RB RB 18 C-2 19 2315 S 84 St 487-0003-003 C-2, RB RB 19 2315 S 84 St 487-0004-000 C-2, RB C-2 19 2315 S 84 St 488-0492-000 C-2, RB RB 20 2316 S 84 St 488-0345-000 C-2, RB RB 21 2319-21 S 83 St 488-0345-000 C-2, RB RB 22 2312 S 83 St 488-0344-001 C-2, RB RB 23 2322-24 S 83 St 488-0344-001 C-2, RB RB 24 2321 S 82 St 488-0345-000 C-2, RB RB 25 2318-20 S 82 St 488-0342-000 C-2, RB RB 26 2317 S 81 St 488-0261-000 C-2, RB RB 27 2234 S 81 St 488-0261-000 C-2, RB RB 28 23 18 S 81 St 488-0261-000 C-2, RB RB 29 2237 S 80 St 477-0614-000 C-2, RB RB 30 2323 S 80 St 477-0614-000 C-2, RB RB 31 2240 S 80 St 477-0614-000 C-2, RB RB 32 2233 S 80 St 477-0614-000 C-2, RB RB 33 22240 S 79 St 477-0595-000 C-2, RB RB 34 2241 S 78 St 477-0595-000 C-2, RB RB 35 2236 S 78 St 477-0596-000 C-2, RB RB 36 2240 S 78 ST 477-0559-000 C-2, RB RB 37 7726 W Lincoln Ave 477-0556-000 C-2, RB RB 38 7718 W Lincoln Ave 477-0556-000 C-2, RB RB 39 2233-3 S 87 St 477-0556-000 C-2, RB RB 30 2233 S 77 St 477-0556-000 C-2, RB RB 31 2240 S 78 ST 477-0556-000 C-2, RB RB 32 2231 S 77 St 488-0025-000 C-2, RB RB 34 2241 S 78 St 477-0556-000 C-2, RB RB 35 2236 S 77 St 477-0550-000 C-2, RB RB 36 2236 S 77 St 477-0550-000 C-2, RB RB 37 7726 W Lincoln Ave 477-0550-000 C-2, RB RB 38 7718 W Lincoln Ave 477-0550-000 C-2, RB RB 44 2315 S 76 St 477-0640-000 C-2, RB RB 45 2255-57 S 76 St 477-0660-000 C-2, RB RB 46 2255-57 S 76 St 477-0660-000 C-2, RB RB 47 2255-57 S 76 St 477-0560-000 C-2, RB RB 48 2255-57 S 76 St 478-0020-000 C-2, RB RB 48 2255-57 S 76 St 476-0660-000 C-2, RB RB	6	9121-27 W Lincoln Ave	487-0091-000	C-2, RB	C-2
9 8727 W Lincoln Ave 487-0012-000 C-2, RB C-2 10 8723 W Lincoln Ave 487-0013-000 C-2, RB C-2 11 8717 W Lincoln Ave 487-0014-000 C-2, RB C-2 12 87** W Lincoln Ave 487-0017-001 C-2, RB C-2 13 2319 S 86 St 487-0023-003 C-2, RB RB 14 2317 S 85 St 487-0023-001 C-2, RB RB 15 8516 W Lincoln Ave 478-0493-001 C-2, RB RB 16 2316 S 85 St 487-0003-003 C-2, RB RB 17 8416-18 W Lincoln Ave 478-0493-001 C-2, RB RB 17 8416-18 W Lincoln Ave 478-0490-000 C-2, RB RB 19 2315 S 84 St 487-0004-001 C-2, RB RB 20 2316 S 84 St 488-0373-001 C-2, RB RB 21 2319-21 S 83 St 488-0352-000 C-2, RB RB 22 2312 S 83 St 488-0352-000 C-2, RB RB 23 2322-24 S 83 St 488-0352-000 C-2, RB RB 24 2321 S 82 St 488-0352-000 C-2, RB RB 25 2318-20 S 82 St 488-0327-000 C-2, RB RB 26 2317 S 81 St 488-0327-000 C-2, RB RB 27 2234 S 81 St 488-0327-000 C-2, RB RB 28 2318-20 S 82 St 488-0242-001 C-2, RB RB 29 2237 S 80 St 488-0242-001 C-2, RB RB 20 2316 S 81 St 488-0242-001 C-2, RB RB 21 2319-21 S 83 St 488-0242-001 C-2, RB RB 22 2312 S 83 St 488-0242-001 C-2, RB RB 23 2322-34 S 81 St 488-0240-000 C-2, RB RB 24 2321 S 81 St 488-0240-000 C-2, RB RB 25 2318-20 S 82 St 488-0240-000 C-2, RB RB 26 2317 S 81 St 488-0261-000 C-2, RB RB 27 2234 S 81 St 488-0261-000 C-2, RB RB 28 2316 S 81 St 488-0261-000 C-2, RB RB 29 2237 S 80 St 477-0610-000 C-2, RB RB 30 2323 S 80 St 477-0610-000 C-2, RB RB 31 2240 S 80 St 477-0690-000 C-2, RB RB 32 2223 S 79 St 477-0690-000 C-2, RB RB 33 2240 S 79 St 477-0590-000 C-2, RB RB 34 2241 S 78 St 477-0590-000 C-2, RB RB 35 2236 S 78 St 477-0590-000 C-2, RB RB 36 2240 S 79 St 477-0590-000 C-2, RB RB 37 7726 W Lincoln Ave 477-0550-000 C-2, RB RB 39 2233-S5 S 77 St 477-0550-000 C-2, RB RB 40 2315 S 76 St 478-0600-000 C-2, RB RB 41 2232 S 77 St 477-0560-000 C-2, RB RB 42 2316 S 77 St 477-0560-000 C-2, RB RB 43 2255-57 S 76 St 477-0600-000 C-2, RB RB 44 2315 S 76 St 478-0600-000 C-2, RB RB 44 2315 S 76 St 478-0600-000 C-2, RB RB 45 2256 S 76 St 476-0600-000 C-2, RB RB	7	9105 W Lincoln Ave	487-0088-001	C-2, RB	C-2
10 8723 W Lincoln Ave 487-0013-000 C-2, RB C-2 11 8717 W Lincoln Ave 487-0014-000 C-2, RB C-2 12 87** W Lincoln Ave 487-0017-001 C-2, RB C-2 13 2319 S 86 St 487-0023-003 C-2, RB RB 14 2317 S 85 St 487-0028-001 C-2, RB RB 15 8516 W Lincoln Ave 478-0493-001 C-2, RB RB 16 2316 S 85 St 487-003-003 C-2, RB RB 17 8416-18 W Lincoln Ave 478-0493-001 C-2, RB RB 17 8416-18 W Lincoln Ave 478-0493-000 C-2, RB C-2 18 2237-39 S 84 St 487-0004-000 C-2, RB RB 20 2316 S 84 St 487-0004-001 C-2, RB RB 21 2319-21 S 83 St 488-0352-000 C-2, RB RB 22 2312 S 83 St 488-0352-000 C-2, RB RB 23 2322-24 S 83 St 488-0345-000 C-2, RB RB 24 2321 S 82 St 488-0345-000 C-2, RB RB 25 2318-20 S 82 St 488-0345-000 C-2, RB RB 26 2317 S 81 St 488-0345-000 C-2, RB RB 27 2234 S 81 St 488-034001 C-2, RB RB 28 2316 S 81 St 488-0242-001 C-2, RB RB 29 2237 S 80 St 488-0242-001 C-2, RB RB 20 2316 S 84 St 488-0345-000 C-2, RB RB 21 2339-21 S 83 St 488-0345-000 C-2, RB RB 22 2318-20 S 82 St 488-0242-001 C-2, RB RB 23 2322-24 S 83 St 488-0242-001 C-2, RB RB 24 2321 S 83 St 488-0240-000 C-2, RB RB 25 2318-20 S 82 St 488-0240-000 C-2, RB RB 26 2317 S 81 St 488-0240-000 C-2, RB RB 27 2234 S 81 St 477-0614-000 C-2, RB RB 28 2316 S 81 St 488-0261-000 C-2, RB RB 30 2323 S 80 St 477-0610-000 C-2, RB RB 31 2240 S 80 St 477-0610-000 C-2, RB RB 32 2233 S 79 St 477-0610-000 C-2, RB RB 33 2240 S 79 St 477-06595-000 C-2, RB RB 34 2241 S 78 St 477-0595-000 C-2, RB RB 35 2236 S 78 St 477-0595-000 C-2, RB RB 36 2240 S 79 St 477-0595-000 C-2, RB RB 37 7726 W Lincoln Ave 477-0556-000 C-2, RB RB 39 2233-35 S 77 St 477-0556-000 C-2, RB RB 30 2233-35 S 77 St 477-0556-000 C-2, RB RB 31 7718 W Lincoln Ave 477-0556-000 C-2, RB RB 34 2241 S 78 St 477-0556-000 C-2, RB RB 35 2236 S 76 St 477-0550-000 C-2, RB RB 36 2240 S 78 ST 477-0556-000 C-2, RB RB 37 7726 W Lincoln Ave 477-0556-000 C-2, RB RB 38 7718 W Lincoln Ave 477-0556-000 C-2, RB RB 39 2233-35 S 77 St 477-0560-000 C-2, RB RB 40 2317 S 77 St 488-0002-000 C-2, RB RB 41 2232 S 77 St 478-0000 C-2, RB RB 42 2236 S 76 St 478-00000 C-2	8	8733 W Lincoln Ave	487-0011-000	C-2, RB	C-2
11         8717 W Lincoln Ave         487-0014-000         C-2, RB         C-2           12         87** W Lincoln Ave         487-0017-001         C-2, RB         C-2           13         2319 S 86 St         487-0023-003         C-2, RB         RB           14         2317 S 85 St         487-0028-001         C-2, RB         RB           15         8516 W Lincoln Ave         478-0493-001         C-2, RB         RC           16         2316 S 85 St         487-0003-003         C-2, RB         RB           17         8416-18 W Lincoln Ave         478-0492-000         C-2, RB         C-2           18         2237-39 S 84 St         478-0492-000         C-2, RB         C-2           19         2315 S 84 St         487-0004-001         C-2, RB         RB           20         2316 S 84 St         488-0373-001         C-2, RB         RB           21         2319-21 S 83 St         488-0352-000         C-2, RB         RB           22         2312 S 83 St         488-0345-000         C-2, RB         RB           23         2322-24 S 83 St         488-0327-000         C-2, RB         RB           24         2321 S 82 St         488-0241-001         C-2, RB         RB <td>9</td> <td>8727 W Lincoln Ave</td> <td>487-0012-000</td> <td>C-2, RB</td> <td>C-2</td>	9	8727 W Lincoln Ave	487-0012-000	C-2, RB	C-2
12 87** W Lincoln Ave 487-0017-001 C-2, RB RB RB   13 2319 S 86 St 487-0023-003 C-2, RB RB   14 2317 S 85 St 487-0028-001 C-2, RB RB   15 8516 W Lincoln Ave 478-0493-001 C-2, RB RB   16 2316 S 85 St 487-0003-003 C-2, RB RB   17 8416-18 W Lincoln Ave 478-0490-000 C-2, RB C-2   18 2237-39 S 84 St 478-0492-000 C-2, RB C-2   19 2315 S 84 St 487-0004-001 C-2, RB RB   20 2316 S 84 St 487-0004-001 C-2, RB RB   20 2316 S 84 St 488-0373-001 C-2, RB RB   21 2319-21 S 83 St 488-0352-000 C-2, RB RB   22 2312 S 83 St 488-0345-000 C-2, RB RB   23 2322-24 S 83 St 488-0344-001 C-2, RB RB   24 2321 S 82 St 488-0344-001 C-2, RB RB   25 2318-20 S 82 St 488-0242-001 C-2, RB RB   26 2317 S 81 St 488-0242-001 C-2, RB RB   27 2234 S 81 St 488-0261-000 C-2, RB RB   28 2316 S 81 St 488-0261-000 C-2, RB RB   29 2237 S 80 St 477-0614-000 C-2, RB RB   29 2237 S 80 St 477-0614-000 C-2, RB RB   30 2323 S 80 St 477-0595-000 C-2, RB RB   31 2240 S 80 St 477-0595-000 C-2, RB RB   32 2233 S 79 St 477-0596-000 C-2, RB RB   33 2240 S 79 St 477-0576-000 C-2, RB RB   34 2241 S 78 St 477-0576-000 C-2, RB RB   35 2236 S 78 St 477-0579-001 C-2, RB RB   36 2240 S 78 ST 477-0576-000 C-2, RB RB   37 7726 W Lincoln Ave 477-0554-000 C-2, RB RB   38 7718 W Lincoln Ave 477-0553-000 C-2, RB RB   39 2233-35 S 77 St 477-0550-000 C-2, RB RB   40 22315 S 77 St 488-0025-000 C-2, RB RB   41 2232 S 77 St 488-0025-000 C-2, RB RB   42 2316 S 78 St 477-0550-001 C-2, RB RB   43 2255-57 S 76 St 477-0550-000 C-2, RB RB   44 2316 S 77 St 488-0025-000 C-2, RB RB   45 2256 S 76 St 476-0660-000 C-2, RB RB   46 2256 S 76 St 476-0660-000 C-2, RB RB   47 2256 S 76 St 476-0660-000 C-2, RB RB   48 2256 S 76 St 476-0660-000 C-2, RB RB   48 2256 S 76 St 476-0660-000 C-2, RB RB   48 2255-57 S 76 St 477-05000 C-2, RB RB   48 2255-57 S 76 St 477-05000 C-2, RB RB   48 2255-57 S 76 St 477-05000 C-2, RB RB   48 2255-57 S 76 St 477-05000 C-2, RB RB   48 2255-57 S 76 St 477-05000 C-2, RB RB   48 2255-57 S 76 St 477-05000 C-2, RB RB   48 2255-57 S 76 St 477-05000 C-2, RB RB   48 2255-57 S 76	10	8723 W Lincoln Ave	487-0013-000	C-2, RB	C-2
13	11	8717 W Lincoln Ave	487-0014-000	C-2, RB	C-2
14       2317 S 85 St       487-0028-001       C-2, RB       RB         15       8516 W Lincoln Ave       478-0493-001       C-2, RB       RC         16       2316 S 85 St       487-0003-003       C-2, RB       RB         17       8416-18 W Lincoln Ave       478-0490-000       C-2, RB       C-2         18       2237-39 S 84 St       478-0492-000       C-2, RB       C-2         19       2315 S 84 St       487-0004-001       C-2, RB       RB         20       2316 S 84 St       488-0352-000       C-2, RB       RB         21       2319-21 S 83 St       488-0345-000       C-2, RB       RB         22       2312 S 83 St       488-0345-000       C-2, RB       RB         23       2322-24 S 83 St       488-0344-001       C-2, RB       RB         24       2321 S 82 St       488-0327-000       C-2, RB       RB         25       2318-20 S 82 St       488-0261-000       C-2, RB       RB         26       2317 S 81 St       488-0218-000       C-2, RB       RB         27       2234 S 81 St       477-0614-000       C-2, RB       RB         28       2316 S 81 St       477-05900       C-2, RB       RB <td>12</td> <td>87** W Lincoln Ave</td> <td>487-0017-001</td> <td>C-2, RB</td> <td>C-2</td>	12	87** W Lincoln Ave	487-0017-001	C-2, RB	C-2
15         8516 W Lincoln Ave         478-0493-001         C-2, RB         RB           16         2316 S 85 St         487-0003-003         C-2, RB         RB           17         8416-18 W Lincoln Ave         478-0490-000         C-2, RB         C-2           18         2237-39 S 84 St         478-0492-000         C-2, RB         C-2           19         2315 S 84 St         487-0004-001         C-2, RB         RB           20         2316 S 84 St         488-0373-001         C-2, RB         RB           21         2319-21 S 83 St         488-0352-000         C-2, RB         RB           21         2319-21 S 83 St         488-0345-000         C-2, RB         RB           23         2322-24 S 83 St         488-0344-001         C-2, RB         RB           23         2322-24 S 83 St         488-0344-001         C-2, RB         RB           24         2321 S 82 St         488-0341-000         C-2, RB         RB           25         2318-20 S 82 St         488-0241-000         C-2, RB         RB           26         2317 S 81 St         477-0614-000         C-2, RB         RB           27         2234 S 80 St         477-05900         C-2, RB         RB </td <td>13</td> <td>2319 S 86 St</td> <td>487-0023-003</td> <td>C-2, RB</td> <td>RB</td>	13	2319 S 86 St	487-0023-003	C-2, RB	RB
16       2316 S 85 St       487-0003-003       C-2, RB       RB         17       8416-18 W Lincoln Ave       478-0490-000       C-2, RB       C-2         18       2237-39 S 84 St       478-0492-000       C-2, RB       C-2         19       2315 S 84 St       487-0004-001       C-2, RB       RB         20       2316 S 84 St       488-0373-001       C-2, RB       RB         21       2319-21 S 83 St       488-0352-000       C-2, RB       RB         22       2312 S 83 St       488-0345-000       C-2, RB       RB         23       2322-24 S 83 St       488-0344-001       C-2, RB       RB         24       2321 S 82 St       488-0344-001       C-2, RB       RB         25       2318-20 S 82 St       488-0242-001       C-2, RB       RB         26       2317 S 81 St       488-0218-000       C-2, RB       RB         27       2234 S 81 St       488-0218-000       C-2, RB       RB         28       2316 S 81 St       477-0614-000       C-2, RB       RB         30       2323 S 80 St       477-0595-000       C-2, RB       RB         31       2240 S 79 St       477-0599-001       C-2, RB       RB	14	2317 S 85 St	487-0028-001	C-2, RB	RB
17       8416-18 W Lincoln Ave       478-0490-000       C-2, RB       C-2         18       2237-39 S 84 St       478-0492-000       C-2, RB       C-2         19       2315 S 84 St       487-0004-001       C-2, RB       RB         20       2316 S 84 St       488-0373-001       C-2, RB       RB         21       2319-21 S 83 St       488-0352-000       C-2, RB       RB         22       2312 S 83 St       488-0345-000       C-2, RB       RB         23       2322-24 S 83 St       488-0345-000       C-2, RB       RB         24       2321 S 82 St       488-0327-000       C-2, RB       RB         25       2318-20 S 82 St       488-0221-000       C-2, RB       RB         26       2317 S 81 St       488-0221-000       C-2, RB       RB         27       2234 S 81 St       477-0614-000       C-2, RB       RB         28       2316 S 81 St       477-0510-000       C-2, RB       RB         30       2323 S 80 St       477-0595-000       C-2, RB       RB         31       2240 S 80 St       477-0595-000       C-2, RB       RB         32       2233 S 79 St       477-0570-000       C-2, RB       RB	15	8516 W Lincoln Ave	478-0493-001	C-2, RB	RC
18       2237-39 S 84 St       478-0492-000       C-2, RB       C-2         19       2315 S 84 St       487-0004-001       C-2, RB       RB         20       2316 S 84 St       488-0373-001       C-2, RB       RB         21       2319-21 S 83 St       488-0352-000       C-2, RB       RB         22       2312 S 83 St       488-0345-000       C-2, RB       RB         23       2322-24 S 83 St       488-0344-001       C-2, RB       RB         24       2321 S 82 St       488-0327-000       C-2, RB       RB         25       2318-20 S 82 St       488-0327-000       C-2, RB       RB         26       2317 S 81 St       488-0242-001       C-2, RB       RB         27       2234 S 81 St       488-0261-000       C-2, RB       RB         28       2316 S 81 St       488-0218-000       C-2, RB       RB         29       2237 S 80 St       477-0614-000       C-2, RB       RB         30       2323 S 80 St       477-0595-000       C-2, RB       RB         31       2240 S 80 St       477-0595-000       C-2, RB       RB         32       2233 S 79 St       477-0579-001       C-2, RB       RB	16	2316 S 85 St	487-0003-003	C-2, RB	RB
18       2237-39 S 84 St       478-0492-000       C-2, RB       C-2         19       2315 S 84 St       487-0004-001       C-2, RB       RB         20       2316 S 84 St       488-0373-001       C-2, RB       RB         21       2319-21 S 83 St       488-0352-000       C-2, RB       RB         22       2312 S 83 St       488-0345-000       C-2, RB       RB         23       2322-24 S 83 St       488-0347-000       C-2, RB       RB         24       2321 S 82 St       488-0327-000       C-2, RB       RB         25       2318-20 S 82 St       488-0242-001       C-2, RB       RB         26       2317 S 81 St       488-0261-000       C-2, RB       RB         27       2234 S 81 St       488-0218-000       C-2, RB       RB         28       2316 S 81 St       488-0218-000       C-2, RB       RB         29       2237 S 80 St       477-0610-000       C-2, RB       RB         30       2323 S 80 St       477-0595-000       C-2, RB       RB         31       2240 S 80 St       477-0595-000       C-2, RB       RB         32       2233 S 79 St       477-0576-000       C-2, RB       RB	17	8416-18 W Lincoln Ave	478-0490-000	C-2, RB	C-2
20	18	2237-39 S 84 St	478-0492-000		C-2
21	19	2315 S 84 St	487-0004-001	C-2, RB	RB
22       2312 S 83 St       488-0345-000       C-2, RB       RB         23       2322-24 S 83 St       488-0344-001       C-2, RB       RB         24       2321 S 82 St       488-0327-000       C-2, RB       RB         25       2318-20 S 82 St       488-0242-001       C-2, RB       RB         26       2317 S 81 St       488-0242-000       C-2, RB       RB         27       2234 S 81 St       477-0614-000       C-2, RB       RB         28       2316 S 81 St       488-0218-000       C-2, RB       RB         29       2237 S 80 St       477-0610-000       C-2, RB       RB         30       2323 S 80 St       477-0836-000       C-2, RB       RB         31       2240 S 80 St       477-0595-000       C-2, RB       RB         32       2233 S 79 St       477-0591-000       C-2, RB       RB         33       2240 S 79 St       477-0579-001       C-2, RB       RB         34       2241 S 78 St       477-0557-000       C-2, RB       RB         35       2236 S 78 St       477-0556-000       C-2, RB       RB         36       2240 S 78 ST       477-0550-001       C-2, RB       RB <td< td=""><td>20</td><td>2316 S 84 St</td><td>488-0373-001</td><td>C-2, RB</td><td>RB</td></td<>	20	2316 S 84 St	488-0373-001	C-2, RB	RB
23       2322-24 S 83 St       488-0344-001       C-2, RB       RB         24       2321 S 82 St       488-0327-000       C-2, RB       RB         25       2318-20 S 82 St       488-0242-001       C-2, RB       RB         26       2317 S 81 St       488-0261-000       C-2, RB       RB         27       2234 S 81 St       477-0614-000       C-2, RB       RB         28       2316 S 81 St       488-0218-000       C-2, RB       RB         29       2237 S 80 St       477-0610-000       C-2, RB       RB         30       2323 S 80 St       477-0595-000       C-2, RB       RB         31       2240 S 80 St       477-0595-000       C-2, RB       RB         32       2233 S 79 St       477-0591-000       C-2, RB       RB         33       2240 S 79 St       477-0579-001       C-2, RB       RB         34       2241 S 78 St       477-0576-000       C-2, RB       RB         35       2236 S 78 St       477-0556-000       C-2, RB       RB         36       2240 S 77 St       477-0550-001       C-2, RB       RB         37       7726 W Lincoln Ave       477-0550-001       C-2, RB       RB	21	2319-21 S 83 St	488-0352-000	C-2, RB	RB
24       2321 S 82 St       488-0327-000       C-2, RB       RB         25       2318-20 S 82 St       488-0242-001       C-2, RB       RB         26       2317 S 81 St       488-0261-000       C-2, RB       RB         27       2234 S 81 St       477-0614-000       C-2, RB       RB         28       2316 S 81 St       488-0218-000       C-2, RB       RB         29       2237 S 80 St       477-0610-000       C-2, RB       RB         30       2323 S 80 St       477-0595-000       C-2, RB       RB         31       2240 S 80 St       477-0595-000       C-2, RB       RB         32       2233 S 79 St       477-0591-000       C-2, RB       RB         33       2240 S 79 St       477-0576-000       C-2, RB       RB         34       2241 S 78 St       477-0576-000       C-2, RB       RB         35       2236 S 78 St       477-0556-000       C-2, RB       RB         36       2240 S 78 ST       477-0554-000       C-2, RB       RB         37       7726 W Lincoln Ave       477-0550-001       C-2, RB       RB         39       2233-35 S 77 St       477-0550-001       C-2, RB       RB	22	2312 S 83 St	488-0345-000	C-2, RB	RB
25       2318-20 S 82 St       488-0242-001       C-2, RB       RB         26       2317 S 81 St       488-0261-000       C-2, RB       RB         27       2234 S 81 St       477-0614-000       C-2, RB       RB         28       2316 S 81 St       488-0218-000       C-2, RB       RB         29       2237 S 80 St       477-0610-000       C-2, RB       RB         30       2323 S 80 St       477-0836-000       C-2, RB       RB         31       2240 S 80 St       477-0595-000       C-2, RB       RB         32       2233 S 79 St       477-0591-000       C-2, RB       RB         33       2240 S 79 St       477-0579-001       C-2, RB       RB         34       2241 S 78 St       477-0576-000       C-2, RB       RB         35       2236 S 78 St       477-0557-000       C-2, RB       RB         36       2240 S 78 ST       477-0554-000       C-2, RB       RB         37       7726 W Lincoln Ave       477-0553-000       C-2, RB       RB         39       2233-35 S 77 St       477-0550-001       C-2, RB       RB         40       2317 S 77 St       488-0046-000       C-2, RB       RB	23	2322-24 S 83 St	488-0344-001	C-2, RB	RB
26       2317 S 81 St       488-0261-000       C-2, RB       RB         27       2234 S 81 St       477-0614-000       C-2, RB       RB         28       2316 S 81 St       488-0218-000       C-2, RB       RB         29       2237 S 80 St       477-0610-000       C-2, RB       RB         30       2323 S 80 St       477-0836-000       C-2, RB       RB         31       2240 S 80 St       477-0595-000       C-2, RB       RB         32       2233 S 79 St       477-0591-000       C-2, RB       RB         33       2240 S 79 St       477-0579-001       C-2, RB       RB         34       2241 S 78 St       477-0576-000       C-2, RB       RB         35       2236 S 78 St       477-0557-000       C-2, RB       RB         36       2240 S 78 ST       477-0556-000       C-2, RB       RB         37       7726 W Lincoln Ave       477-0554-000       C-2, RB       RB         38       7718 W Lincoln Ave       477-0550-001       C-2, RB       RB         40       2317 S 77 St       488-0046-000       C-2, RB       RB         41       2232 S 77 St       477-0540-000       C-2, RB       RB	24	2321 S 82 St	488-0327-000	C-2, RB	RB
27       2234 S 81 St       477-0614-000       C-2, RB       RB         28       2316 S 81 St       488-0218-000       C-2, RB       RB         29       2237 S 80 St       477-0610-000       C-2, RB       RB         30       2323 S 80 St       477-0836-000       C-2, RB       RB         31       2240 S 80 St       477-0595-000       C-2, RB       RB         32       2233 S 79 St       477-0591-000       C-2, RB       RB         33       2240 S 79 St       477-0579-001       C-2, RB       RB         34       2241 S 78 St       477-0576-000       C-2, RB       RB         35       2236 S 78 St       477-0557-000       C-2, RB       RB         36       2240 S 78 ST       477-0556-000       C-2, RB       RB         37       7726 W Lincoln Ave       477-0554-000       C-2, RB       RB         38       7718 W Lincoln Ave       477-0550-001       C-2, RB       RB         40       2317 S 77 St       488-0046-000       C-2, RB       RB         41       2232 S 77 St       477-0540-000       C-2, RB       RB         42       2316 S 77 St       488-0025-000       C-2, RB       RB	25	2318-20 S 82 St	488-0242-001	C-2, RB	RB
28       2316 S 81 St       488-0218-000       C-2, RB       RB         29       2237 S 80 St       477-0610-000       C-2, RB       RB         30       2323 S 80 St       477-0836-000       C-2, RB       RB         31       2240 S 80 St       477-0595-000       C-2, RB       RB         32       2233 S 79 St       477-0591-000       C-2, RB       RB         33       2240 S 79 St       477-0579-001       C-2, RB       RB         34       2241 S 78 St       477-0576-000       C-2, RB       RB         35       2236 S 78 St       477-0557-000       C-2, RB       RB         36       2240 S 78 ST       477-0556-000       C-2, RB       RB         37       7726 W Lincoln Ave       477-0554-000       C-2, RB       RB         38       7718 W Lincoln Ave       477-0553-000       C-2, RB       RB         39       2233-35 S 77 St       477-0550-001       C-2, RB       RB         40       2317 S 77 St       488-0046-000       C-2, RB       RB         41       2232 S 77 St       477-0540-000       C-2, RB       RB         42       2316 S 77 St       488-0025-000       C-2, RB       RB	26	2317 S 81 St	488-0261-000	C-2, RB	RB
29       2237 S 80 St       477-0610-000       C-2, RB       RB         30       2323 S 80 St       477-0836-000       C-2, RB       RB         31       2240 S 80 St       477-0595-000       C-2, RB       RB         32       2233 S 79 St       477-0591-000       C-2, RB       RB         33       2240 S 79 St       477-0579-001       C-2, RB       RB         34       2241 S 78 St       477-0576-000       C-2, RB       RB         35       2236 S 78 St       477-0557-000       C-2, RB       RB         36       2240 S 78 ST       477-0556-000       C-2, RB       RB         37       7726 W Lincoln Ave       477-0554-000       C-2, RB       RB         38       7718 W Lincoln Ave       477-0550-001       C-2, RB       RB         40       2317 S 77 St       488-0046-000       C-2, RB       RB         41       2232 S 77 St       477-0540-000       C-2, RB       RB         42       2316 S 77 St       488-0025-000       C-2, RB       RB         43       2255-57 S 76 St       477-0820-000       C-2, RB       RB         44       2315 S 76 St       476-0660-000       C-2, RB       RB <td>27</td> <td>2234 S 81 St</td> <td>477-0614-000</td> <td>C-2, RB</td> <td>RB</td>	27	2234 S 81 St	477-0614-000	C-2, RB	RB
30	28	2316 S 81 St	488-0218-000	C-2, RB	RB
31       2240 S 80 St       477-0595-000       C-2, RB       RB         32       2233 S 79 St       477-0591-000       C-2, RB       RB         33       2240 S 79 St       477-0579-001       C-2, RB       RB         34       2241 S 78 St       477-0576-000       C-2, RB       RB         35       2236 S 78 St       477-0557-000       C-2, RB       RB         36       2240 S 78 ST       477-0556-000       C-2, RB       RB         37       7726 W Lincoln Ave       477-0554-000       C-2, RB       RB         38       7718 W Lincoln Ave       477-0553-000       C-2, RB       RB         39       2233-35 S 77 St       477-0550-001       C-2, RB       RB         40       2317 S 77 St       488-0046-000       C-2, RB       RB         41       2232 S 77 St       477-0540-000       C-2, RB       RB         42       2316 S 77 St       488-0025-000       C-2, RB       RB         43       2255-57 S 76 St       477-0820-000       C-2, RB       RB         44       2315 S 76 St       488-0002-003       C-2, RB       RB         45       2256 S 76 St       476-0660-000       C-2, RB       RB <td>29</td> <td>2237 S 80 St</td> <td>477-0610-000</td> <td>C-2, RB</td> <td>RB</td>	29	2237 S 80 St	477-0610-000	C-2, RB	RB
32       2233 S 79 St       477-0591-000       C-2, RB       RB         33       2240 S 79 St       477-0579-001       C-2, RB       RB         34       2241 S 78 St       477-0576-000       C-2, RB       RB         35       2236 S 78 St       477-0557-000       C-2, RB       RB         36       2240 S 78 ST       477-0556-000       C-2, RB       RB         37       7726 W Lincoln Ave       477-0554-000       C-2, RB       RB         38       7718 W Lincoln Ave       477-0553-000       C-2, RB       RB         39       2233-35 S 77 St       477-0550-001       C-2, RB       RB         40       2317 S 77 St       488-0046-000       C-2, RB       RB         41       2232 S 77 St       477-0540-000       C-2, RB       RB         42       2316 S 77 St       488-0025-000       C-2, RB       RB         43       2255-57 S 76 St       477-0820-000       C-2, RB       RB         44       2315 S 76 St       488-0002-003       C-2, RB       RB         45       2256 S 76 St       476-0660-000       C-2, RB       RB	30	2323 S 80 St	477-0836-000	C-2, RB	RB
33	31	2240 S 80 St	477-0595-000	C-2, RB	RB
34       2241 S 78 St       477-0576-000       C-2, RB       RB         35       2236 S 78 St       477-0557-000       C-2, RB       RB         36       2240 S 78 ST       477-0556-000       C-2, RB       RB         37       7726 W Lincoln Ave       477-0554-000       C-2, RB       RB         38       7718 W Lincoln Ave       477-0553-000       C-2, RB       RB         39       2233-35 S 77 St       477-0550-001       C-2, RB       RB         40       2317 S 77 St       488-0046-000       C-2, RB       RB         41       2232 S 77 St       477-0540-000       C-2, RB       RB         42       2316 S 77 St       488-0025-000       C-2, RB       RB         43       2255-57 S 76 St       477-0820-000       C-2, RB       RB         44       2315 S 76 St       488-0002-003       C-2, RB       RB         44       2315 S 76 St       476-0660-000       C-2, RB       RB	32	2233 S 79 St	477-0591-000	C-2, RB	RB
35       2236 S 78 St       477-0557-000       C-2, RB       RB         36       2240 S 78 ST       477-0556-000       C-2, RB       RB         37       7726 W Lincoln Ave       477-0554-000       C-2, RB       RB         38       7718 W Lincoln Ave       477-0553-000       C-2, RB       RB         39       2233-35 S 77 St       477-0550-001       C-2, RB       RB         40       2317 S 77 St       488-0046-000       C-2, RB       RB         41       2232 S 77 St       477-0540-000       C-2, RB       RB         42       2316 S 77 St       488-0025-000       C-2, RB       RB         43       2255-57 S 76 St       477-0820-000       C-2, RB       RB         44       2315 S 76 St       488-0002-003       C-2, RB       C-2         45       2256 S 76 St       476-0660-000       C-2, RB       RB	33	2240 S 79 St	477-0579-001	C-2, RB	RB
36       2240 S 78 ST       477-0556-000       C-2, RB       RB         37       7726 W Lincoln Ave       477-0554-000       C-2, RB       RB         38       7718 W Lincoln Ave       477-0553-000       C-2, RB       RB         39       2233-35 S 77 St       477-0550-001       C-2, RB       RB         40       2317 S 77 St       488-0046-000       C-2, RB       RB         41       2232 S 77 St       477-0540-000       C-2, RB       RB         42       2316 S 77 St       488-0025-000       C-2, RB       RB         43       2255-57 S 76 St       477-0820-000       C-2, RB       RB         44       2315 S 76 St       488-0002-003       C-2, RB       C-2         45       2256 S 76 St       476-0660-000       C-2, RB       RB	34	2241 S 78 St	477-0576-000	C-2, RB	RB
37       7726 W Lincoln Ave       477-0554-000       C-2, RB       RB         38       7718 W Lincoln Ave       477-0553-000       C-2, RB       RB         39       2233-35 S 77 St       477-0550-001       C-2, RB       RB         40       2317 S 77 St       488-0046-000       C-2, RB       RB         41       2232 S 77 St       477-0540-000       C-2, RB       RB         42       2316 S 77 St       488-0025-000       C-2, RB       RB         43       2255-57 S 76 St       477-0820-000       C-2, RB       RB         44       2315 S 76 St       488-0002-003       C-2, RB       C-2         45       2256 S 76 St       476-0660-000       C-2, RB       RB	35	2236 S 78 St	477-0557-000	C-2, RB	RB
38       7718 W Lincoln Ave       477-0553-000       C-2, RB       RB         39       2233-35 S 77 St       477-0550-001       C-2, RB       RB         40       2317 S 77 St       488-0046-000       C-2, RB       RB         41       2232 S 77 St       477-0540-000       C-2, RB       RB         42       2316 S 77 St       488-0025-000       C-2, RB       RB         43       2255-57 S 76 St       477-0820-000       C-2, RB       RB         44       2315 S 76 St       488-0002-003       C-2, RB       C-2         45       2256 S 76 St       476-0660-000       C-2, RB       RB	36	2240 S 78 ST	477-0556-000	C-2, RB	RB
39	37	7726 W Lincoln Ave	477-0554-000	C-2, RB	RB
40       2317 S 77 St       488-0046-000       C-2, RB       RB         41       2232 S 77 St       477-0540-000       C-2, RB       RB         42       2316 S 77 St       488-0025-000       C-2, RB       RB         43       2255-57 S 76 St       477-0820-000       C-2, RB       RB         44       2315 S 76 St       488-0002-003       C-2, RB       C-2         45       2256 S 76 St       476-0660-000       C-2, RB       RB	38	7718 W Lincoln Ave	477-0553-000	C-2, RB	RB
41       2232 S 77 St       477-0540-000       C-2, RB       RB         42       2316 S 77 St       488-0025-000       C-2, RB       RB         43       2255-57 S 76 St       477-0820-000       C-2, RB       RB         44       2315 S 76 St       488-0002-003       C-2, RB       C-2         45       2256 S 76 St       476-0660-000       C-2, RB       RB	39	2233-35 S 77 St	477-0550-001	C-2, RB	RB
42       2316 S 77 St       488-0025-000       C-2, RB       RB         43       2255-57 S 76 St       477-0820-000       C-2, RB       RB         44       2315 S 76 St       488-0002-003       C-2, RB       C-2         45       2256 S 76 St       476-0660-000       C-2, RB       RB	40	2317 S 77 St	488-0046-000	C-2, RB	RB
43       2255-57 S 76 St       477-0820-000       C-2, RB       RB         44       2315 S 76 St       488-0002-003       C-2, RB       C-2         45       2256 S 76 St       476-0660-000       C-2, RB       RB	41	2232 S 77 St	477-0540-000	C-2, RB	RB
44 2315 S 76 St 488-0002-003 C-2, RB C-2 45 2256 S 76 St 476-0660-000 C-2, RB RB	42	2316 S 77 St	488-0025-000	C-2, RB	RB
45 2256 S 76 St 476-0660-000 C-2, RB RB	43	2255-57 S 76 St	477-0820-000	C-2, RB	RB
· ·	44	2315 S 76 St	488-0002-003	C-2, RB	C-2
46 7530 W Lincoln Ave 476-0659-000 C-2, RB C-2			476-0660-000		
	46	7530 W Lincoln Ave	476-0659-000	C-2, RB	C-2

Map ID	Address	Taxkey	<b>Existing Zoning</b>	<b>Proposed Zoning</b>
47	2316 S 76 St	489-0361-001	C-2, RB	RB
48	2257 S 75 St	476-0655-000	C-2, RB	RB
49	2321 S 75 St	489-0335-000	C-2, RB	RB
50	2318 S 75 St	489-0330-000	C-2, RB	RB
51	2319 S 74 St	489-0307-000	C-2, RB	RB
52	2318 S 74 St	489-0299-000	C-2, RB	RB
53	2323 S 73 St	489-0278-000	C-2, RB	RB
54	2318 S 73 St	489-0270-002	C-2, RB	RB
55	2319 S 72 St	489-0246-000	C-2, RB	RB
EG	2307-2353 S 60 St & 6021-	400 0004 004	C 2 DD	DC
56	6023 W Lincoln Ave	490-0001-001	C-2, RB	RC
57	5923 W Lincoln Ave	491-0148-000	C-2, RB	C-2
58	5909 W Lincoln Ave	491-0147-000	C-2, RB	C-2
59	5330 W Lincoln Ave	474-0012-000	C-2	M-1
60	5318 W Lincoln Ave	474-0011-001	M-1, C-2	M-1
61	5300 W Lincoln Ave	474-0010-002	M-1, C-2	M-1
62	52** W Lincoln Ave	474-0010-005	C-2	M-1
63	5132-5202 W Lincoln Ave	474-0008-003	M-1, C-2	M-1
64	5000-16 W Lincoln Ave	474-0007-003	M-1, C-2	M-1

## Nathan Hale








# 59-6000 Block W. LINCOLNAVE. 57 58 18 0028 8

## 51-5300 Block





# CITY OF WEST ALLIS NOTICE OF PUBLIC HEARING

Tuesday, October 18, 2022 7:00 p.m.

Jane and Peter Breitlow 2312 S 83 St West Allis, WI 53219

NOTICE IS HEREBY GIVEN that the Common Council of the City of West Allis will conduct a public hearing on Tuesday October 18, 2022, at 7:00 P.M., or soon thereafter in the Common Council Chambers of West Allis City Hall, 7525 W. Greenfield Avenue, West Allis, Wisconsin on the:

Ordinance to amend section 19.01, the Official West Allis Zoning Map, for certain properties along the W. Lincoln Ave. corridor in alignment with the 2040 Comprehensive Plan.

Additional project information, comments or questions or concerns can be addressed by emailing <a href="mailto:planning@westalliswi.gov">planning@westalliswi.gov</a> or calling 414-302-8460.

You may express your opinion in writing to the <u>clerk@westalliswi.gov</u>, prior to the meeting, or in person at the public hearing at the above date, time and location.

Dated at West Allis, Wisconsin, this September 16 City Clerk PUBLISH: September 23, 2022 and September 30, 2022 O-2022-0145

#### NONDISCRIMINATION STATEMENT

The City of West Allis does not discriminate against individuals on the basis of race, color, religion, age, marital or veterans' status, sex, national origin, disability or any other legally protected status in the admission or access to, or treatment or employment in, its services, programs or activities.

#### AMERICANS WITH DISABILITIES ACT NOTICE

Upon reasonable notice, the City will furnish appropriate auxiliary aids and services, when necessary, to afford individuals with disabilities an equal opportunity to participate in and enjoy benefits of a service, program or activity provided by the City.

#### LIMITED ENGLISH PROFICIENCY STATEMENT

It is the policy of the City of West Allis to provide language access services to populations of persons with Limited English Proficiency (LEP) who are eligible to be served or likely to be directly affected by our programs. Such services will be focused on providing meaningful access to our programs, services and/or benefits



September 16, 2022

RE: Ordinance to amend section 19.01, the Official West Allis Zoning Map, for certain properties along the W. Lincoln Ave. corridor in alignment with the 2040 Comprehensive Plan

Dear property owner,

This letter is an invitation to attend the public hearing regarding rezoning properties along the Lincoln Ave corridor. Your property has been identified as a potential candidate for rezoning by the City of West Allis Common Council.

Most proposed rezonings will change a property's zoning from "split" (ex: C-2 commercial and RB residential) to the most appropriate district of the two. Properties directly along Lincoln Ave will typically be adjusted to solely a commercial district while properties that are not directly along Lincoln Ave will typically be adjusted to a residential-only district.

The proposed zoning changes are intended to:

- 1. Eliminate split zoning (where a single property is in multiple zoning districts) to avoid confusion
- 2. Align the corridor's zoning with the 2040 Comprehensive Plan and Future Land Use Map
- 3. Encourage more organized and consistent development
- 4. Guide future development towards the City's vision of a vibrant, active, commercial and residential mixed-use corridor

#### What this means for you

Zoning districts determine what uses are allowed and how a given property can be built upon. In most cases, rezoned properties will be unaffected. If rezoned, any existing uses will be allowed to continue to operate. Rezoning may impact what a property can be used for in the future and how new structures on the property can be built.

#### **Public Meeting Information**

**Location:** City Hall, 7525 W. Greenfield Ave.

**Date:** Tuesday, October 18

**Time:** 7:00 pm

If you have questions, please contact the Planning & Zoning office at <u>planning@westalliswi.gov</u>, or by calling Steve Schaer at (414) 302-8466 or Zac Roder at (414) 302-8465.

Steven J. Schaer, AICP


Manager, Planning & Zoning Office


City of West Allis


11601 W Lincoln Ave - 2606-10 S 117 St	Map ID	Address	Taxkey	Existing Zoning	
2005-105 T17 ST 2 9333 W Lincoln Ave 486-0012-001 RA-3, RC C-2 3 2213 S 93 St 479-0775-000 C-2, RB RB 4 2214 S 93 St 479-0802-000 C-2, RB RB 5 2215 S 92 St 479-096-000 C-2, RB RB 6 9121-27 W Lincoln Ave 487-0091-000 C-2, RB C-2 7 9105 W Lincoln Ave 487-0091-000 C-2, RB C-2 8 8733 W Lincoln Ave 487-0011-000 C-2, RB C-2 9 8727 W Lincoln Ave 487-0012-000 C-2, RB C-2 10 8723 W Lincoln Ave 487-0013-000 C-2, RB C-2 11 8717 W Lincoln Ave 487-0013-000 C-2, RB C-2 12 87** W Lincoln Ave 487-0017-001 C-2, RB C-2 13 2319 S 86 St 487-0023-003 C-2, RB RB 14 2317 S 85 St 487-0023-003 C-2, RB RB 15 8516 W Lincoln Ave 478-0493-001 C-2, RB RB 16 2316 S 85 St 487-003-003 C-2, RB RB 17 8416-18 W Lincoln Ave 478-0490-000 C-2, RB RB 18 2237-39 S 84 St 478-0492-000 C-2, RB RB 20 2316 S 84 St 487-0024-000 C-2, RB RB 21 2319-21 S 83 St 488-0352-000 C-2, RB RB 22 2312 S 83 St 488-0352-000 C-2, RB RB 23 2322-24 S 83 St 488-0352-000 C-2, RB RB 24 2321 S 82 St 488-0327-000 C-2, RB RB 25 2318-20 S 82 St 488-0345-000 C-2, RB RB 26 2317 S 81 St 488-0344-001 C-2, RB RB 27 2234 S 81 St 488-034-000 C-2, RB RB 28 2316 S 81 St 488-034-000 C-2, RB RB 29 2237 S 80 St 488-034-000 C-2, RB RB 20 2316 S 84 St 488-034-000 C-2, RB RB 21 2319-21 S 83 St 488-034-000 C-2, RB RB 24 2321 S 82 St 488-0327-000 C-2, RB RB 25 2318-20 S 82 St 488-0327-000 C-2, RB RB 26 2317 S 81 St 488-034-000 C-2, RB RB 27 2234 S 81 St 488-034-000 C-2, RB RB 28 236 S 81 St 488-034-000 C-2, RB RB 29 2237 S 80 St 477-0614-000 C-2, RB RB 30 2232 S 80 St 477-0636-000 C-2, RB RB 31 2240 S 80 St 477-0656-000 C-2, RB RB 32 2233 S 79 St 477-0559-000 C-2, RB RB 33 2240 S 78 St 477-0559-000 C-2, RB RB 34 2241 S 78 St 477-0559-000 C-2, RB RB 35 2236 S 78 St 477-0550-001 C-2, RB RB 36 2240 S 78 ST 477-0550-000 C-2, RB RB 37 7726 W Lincoln Ave 477-0550-000 C-2, RB RB 38 7718 W Lincoln Ave 477-0550-000 C-2, RB RB 39 2233-35 S 77 St 477-0550-000 C-2, RB RB 31 2240 S 78 St 477-0550-000 C-2, RB RB 31 2240 S 76 St 477-0550-000 C-2, RB RB 31 2255-57 S 76 St 477-0560-000 C-2, RB RB 34 2255-57 S 76 St	1	11601 W Lincoln Ave -	183 0000 003		PC
3	ı	2606-10 S 117 St	403-9999-002	NA-1, NA-3, NO	NO
4         2214 S 93 St         479-0802-000         C-2, RB         RB           5         2215 S 92 St         479-0796-000         C-2, RB         C-2           6         9121-27 W Lincoln Ave         487-0091-000         C-2, RB         C-2           7         9105 W Lincoln Ave         487-0011-000         C-2, RB         C-2           8         8733 W Lincoln Ave         487-0012-000         C-2, RB         C-2           9         8727 W Lincoln Ave         487-0013-000         C-2, RB         C-2           10         8723 W Lincoln Ave         487-0013-000         C-2, RB         C-2           11         8717 W Lincoln Ave         487-0014-000         C-2, RB         C-2           12         87** W Lincoln Ave         487-0023-003         C-2, RB         C-2           13         2319 S 86 St         487-0028-001         C-2, RB         RB           14         2317 S 85 St         487-0028-001         C-2, RB         RB           15         8516 W Lincoln Ave         478-0493-001         C-2, RB         RB           17         8416-18 W Lincoln Ave         478-0492-000         C-2, RB         RB           17         8416-18 W Lincoln Ave         478-0492-000		9333 W Lincoln Ave	486-0012-001	RA-3, RC	C-2
5         2215 S 92 St         479-0796-000         C-2, RB         RB           6         9121-27 W Lincoln Ave         487-0091-000         C-2, RB         C-2           7         9105 W Lincoln Ave         487-0010-000         C-2, RB         C-2           8         8733 W Lincoln Ave         487-0011-000         C-2, RB         C-2           9         8727 W Lincoln Ave         487-0013-000         C-2, RB         C-2           10         8723 W Lincoln Ave         487-0014-000         C-2, RB         C-2           11         8717 W Lincoln Ave         487-0014-000         C-2, RB         C-2           12         87** W Lincoln Ave         487-0023-003         C-2, RB         C-2           13         2319 S 86 St         487-0028-001         C-2, RB         RB           14         2317 S 85 St         487-0028-001         C-2, RB         RB           15         8516 W Lincoln Ave         478-0493-001         C-2, RB         RC           16         2316 S 85 St         487-0003-003         C-2, RB         RB           17         8416-18 W Lincoln Ave         478-0490-000         C-2, RB         C-2           18         22315 S 84 St         487-0001-000         C-2, RB	3	2213 S 93 St	479-0775-000	C-2, RB	RB
6 9121-27 W Lincoln Ave 487-0091-000 C-2, RB C-2 7 9105 W Lincoln Ave 487-0088-001 C-2, RB C-2 8 8733 W Lincoln Ave 487-0011-000 C-2, RB C-2 9 8727 W Lincoln Ave 487-0012-000 C-2, RB C-2 10 8723 W Lincoln Ave 487-0013-000 C-2, RB C-2 11 8717 W Lincoln Ave 487-0013-000 C-2, RB C-2 12 87** W Lincoln Ave 487-0017-001 C-2, RB C-2 13 2319 S 86 St 487-0023-003 C-2, RB RB 14 2317 S 85 St 487-0023-003 C-2, RB RB 15 8516 W Lincoln Ave 478-0493-001 C-2, RB RB 16 2316 S 85 St 487-003-003 C-2, RB RB 17 8416-18 W Lincoln Ave 478-0493-001 C-2, RB RB 17 8416-18 W Lincoln Ave 478-0490-000 C-2, RB RB 18 2237-39 S 84 St 478-0492-000 C-2, RB RB 20 2316 S 84 St 488-0373-001 C-2, RB RB 21 2319-21 S 83 St 488-0345-000 C-2, RB RB 22 2312 S 83 St 488-0345-000 C-2, RB RB 23 2322-24 S 83 St 488-0345-000 C-2, RB RB 24 2321 S 82 St 488-0344-001 C-2, RB RB 25 2318-20 S 82 St 488-0344-001 C-2, RB RB 26 2317 S 81 St 488-0241-000 C-2, RB RB 27 2234 S 81 St 488-0261-000 C-2, RB RB 28 2316 S 81 St 488-0261-000 C-2, RB RB 29 2237 S 80 St 477-0614-000 C-2, RB RB 29 2237 S 80 St 477-0636-000 C-2, RB RB 30 2323 S 80 St 477-0836-000 C-2, RB RB 31 2240 S 80 St 477-0836-000 C-2, RB RB 32 2233 S 79 St 477-0536-000 C-2, RB RB 33 2240 S 79 St 477-0556-000 C-2, RB RB 34 2241 S 78 St 477-0556-000 C-2, RB RB 35 2236 S 78 St 477-0556-000 C-2, RB RB 36 2240 S 79 St 477-0556-000 C-2, RB RB 37 7726 W Lincoln Ave 477-0554-000 C-2, RB RB 38 7718 W Lincoln Ave 477-0554-000 C-2, RB RB 39 2233-35 S 77 St 477-0550-001 C-2, RB RB 40 2315 S 76 St 477-0560-000 C-2, RB RB 41 2232 S 77 St 477-0560-000 C-2, RB RB 42 2316 S 77 St 488-0025-000 C-2, RB RB 43 2255-57 S 76 St 477-0560-000 C-2, RB RB 44 2315 S 76 St 477-0600-000 C-2, RB RB 45 256 S 76 St 477-0600-000 C-2, RB RB 46 2315 S 76 St 477-0600-000 C-2, RB RB 47 25266 S 76 St 477-0600-000 C-2, RB RB		2214 S 93 St	479-0802-000	C-2, RB	RB
7 9105 W Lincoln Ave 487-0088-001 C-2, RB C-2 8 8733 W Lincoln Ave 487-0011-000 C-2, RB C-2 9 8727 W Lincoln Ave 487-0013-000 C-2, RB C-2 10 8723 W Lincoln Ave 487-0013-000 C-2, RB C-2 11 8717 W Lincoln Ave 487-0013-000 C-2, RB C-2 12 87** W Lincoln Ave 487-0014-000 C-2, RB C-2 13 2319 S 86 St 487-0023-003 C-2, RB RB 14 2317 S 85 St 487-0028-001 C-2, RB RB 15 8516 W Lincoln Ave 478-0493-001 C-2, RB RB 16 2316 S 85 St 487-00208-001 C-2, RB RB 17 8416-18 W Lincoln Ave 478-0490-000 C-2, RB RB 18 2237-39 S 84 St 478-0490-000 C-2, RB RB 19 2315 S 84 St 487-0004-001 C-2, RB RB 20 2316 S 84 St 488-0373-001 C-2, RB RB 21 2319-21 S 83 St 488-0352-000 C-2, RB RB 22 2312 S 83 St 488-0352-000 C-2, RB RB 23 2322-24 S 83 St 488-0344-001 C-2, RB RB 24 2321 S 82 St 488-0344-001 C-2, RB RB 25 2318-20 S 82 St 488-0344-001 C-2, RB RB 26 2317 S 81 St 488-0344-001 C-2, RB RB 27 2234 S 81 St 488-0344-001 C-2, RB RB 28 23 2322-24 S 83 St 488-03404-001 C-2, RB RB 29 2312 S 82 St 488-0342-000 C-2, RB RB 20 2316 S 82 St 488-03404-001 C-2, RB RB 21 2319-21 S 83 St 488-0240-001 C-2, RB RB 22 2312 S 83 St 488-0344-001 C-2, RB RB 23 2322-24 S 83 St 488-0344-001 C-2, RB RB 24 2321 S 82 St 488-0344-001 C-2, RB RB 25 2318-20 S 82 St 488-0240-001 C-2, RB RB 26 2317 S 81 St 488-0240-001 C-2, RB RB 27 2234 S 81 St 488-0240-000 C-2, RB RB 28 2316 S 81 St 488-0240-000 C-2, RB RB 30 2323 S 80 St 477-0614-000 C-2, RB RB 31 2240 S 80 St 477-0595-000 C-2, RB RB 32 2233 S 80 St 477-0595-000 C-2, RB RB 33 2240 S 79 St 477-0595-000 C-2, RB RB 34 2241 S 78 St 477-0557-000 C-2, RB RB 35 2236 S 78 St 477-0557-000 C-2, RB RB 36 2240 S 78 ST 477-0556-000 C-2, RB RB 37 7726 W Lincoln Ave 477-0553-000 C-2, RB RB 38 7718 W Lincoln Ave 477-0550-000 C-2, RB RB 39 2233 S 80 St 477-0550-000 C-2, RB RB 40 2315 S 76 St 476-0660-000 C-2, RB RB 41 2232 S 77 St 488-0025-000 C-2, RB RB 42 2316 S 77 St 488-0025-000 C-2, RB RB 43 2255-57 S 76 St 476-0660-000 C-2, RB RB 44 2315 S 76 St 476-0660-000 C-2, RB RB	5	2215 S 92 St	479-0796-000	C-2, RB	RB
8 8733 W Lincoln Ave 487-0011-000 C-2, RB C-2 9 8727 W Lincoln Ave 487-0012-000 C-2, RB C-2 10 8723 W Lincoln Ave 487-0013-000 C-2, RB C-2 11 8717 W Lincoln Ave 487-0014-000 C-2, RB C-2 12 87** W Lincoln Ave 487-0014-001 C-2, RB C-2 13 2319 S 86 St 487-0028-003 C-2, RB RB 14 2317 S 85 St 487-0028-001 C-2, RB RB 15 8516 W Lincoln Ave 478-0493-001 C-2, RB RB 16 2316 S 85 St 487-0028-001 C-2, RB RB 17 8416-18 W Lincoln Ave 478-0493-001 C-2, RB RB 18 C-2 19 2315 S 84 St 487-0003-003 C-2, RB RB 19 2315 S 84 St 487-0004-000 C-2, RB C-2 19 2315 S 84 St 488-0492-000 C-2, RB RB 20 2316 S 84 St 488-0345-000 C-2, RB RB 21 2319-21 S 83 St 488-0345-000 C-2, RB RB 22 2312 S 83 St 488-0344-001 C-2, RB RB 23 2322-24 S 83 St 488-0344-001 C-2, RB RB 24 2321 S 82 St 488-0345-000 C-2, RB RB 25 2318-20 S 82 St 488-0342-000 C-2, RB RB 26 2317 S 81 St 488-0261-000 C-2, RB RB 27 2234 S 81 St 488-0261-000 C-2, RB RB 28 23 18 S 81 St 488-0261-000 C-2, RB RB 29 2237 S 80 St 477-0614-000 C-2, RB RB 30 2323 S 80 St 477-0614-000 C-2, RB RB 31 2240 S 80 St 477-0614-000 C-2, RB RB 32 2233 S 80 St 477-0614-000 C-2, RB RB 33 22240 S 79 St 477-0595-000 C-2, RB RB 34 2241 S 78 St 477-0595-000 C-2, RB RB 35 2236 S 78 St 477-0596-000 C-2, RB RB 36 2240 S 78 ST 477-0559-000 C-2, RB RB 37 7726 W Lincoln Ave 477-0556-000 C-2, RB RB 38 7718 W Lincoln Ave 477-0556-000 C-2, RB RB 39 2233-3 S 87 St 477-0556-000 C-2, RB RB 30 2233 S 77 St 477-0556-000 C-2, RB RB 31 2240 S 78 ST 477-0556-000 C-2, RB RB 32 2231 S 77 St 488-0025-000 C-2, RB RB 34 2241 S 78 St 477-0556-000 C-2, RB RB 35 2236 S 77 St 477-0550-000 C-2, RB RB 36 2236 S 77 St 477-0550-000 C-2, RB RB 37 7726 W Lincoln Ave 477-0550-000 C-2, RB RB 38 7718 W Lincoln Ave 477-0550-000 C-2, RB RB 44 2315 S 76 St 477-0640-000 C-2, RB RB 45 2255-57 S 76 St 477-0660-000 C-2, RB RB 46 2255-57 S 76 St 477-0660-000 C-2, RB RB 47 2255-57 S 76 St 477-0560-000 C-2, RB RB 48 2255-57 S 76 St 478-0020-000 C-2, RB RB 48 2255-57 S 76 St 476-0660-000 C-2, RB RB	6	9121-27 W Lincoln Ave	487-0091-000	C-2, RB	C-2
9 8727 W Lincoln Ave 487-0012-000 C-2, RB C-2 10 8723 W Lincoln Ave 487-0013-000 C-2, RB C-2 11 8717 W Lincoln Ave 487-0014-000 C-2, RB C-2 12 87** W Lincoln Ave 487-0017-001 C-2, RB C-2 13 2319 S 86 St 487-0023-003 C-2, RB RB 14 2317 S 85 St 487-0023-001 C-2, RB RB 15 8516 W Lincoln Ave 478-0493-001 C-2, RB RB 16 2316 S 85 St 487-0003-003 C-2, RB RB 17 8416-18 W Lincoln Ave 478-0493-001 C-2, RB RB 17 8416-18 W Lincoln Ave 478-0490-000 C-2, RB RB 19 2315 S 84 St 487-0004-001 C-2, RB RB 20 2316 S 84 St 488-0373-001 C-2, RB RB 21 2319-21 S 83 St 488-0352-000 C-2, RB RB 22 2312 S 83 St 488-0352-000 C-2, RB RB 23 2322-24 S 83 St 488-0352-000 C-2, RB RB 24 2321 S 82 St 488-0352-000 C-2, RB RB 25 2318-20 S 82 St 488-0327-000 C-2, RB RB 26 2317 S 81 St 488-0327-000 C-2, RB RB 27 2234 S 81 St 488-0327-000 C-2, RB RB 28 2318-20 S 82 St 488-0242-001 C-2, RB RB 29 2237 S 80 St 488-0242-001 C-2, RB RB 20 2316 S 81 St 488-0242-001 C-2, RB RB 21 2319-21 S 83 St 488-0242-001 C-2, RB RB 22 2312 S 83 St 488-0242-001 C-2, RB RB 23 2322-34 S 81 St 488-0240-000 C-2, RB RB 24 2321 S 81 St 488-0240-000 C-2, RB RB 25 2318-20 S 82 St 488-0240-000 C-2, RB RB 26 2317 S 81 St 488-0261-000 C-2, RB RB 27 2234 S 81 St 488-0261-000 C-2, RB RB 28 2316 S 81 St 488-0261-000 C-2, RB RB 29 2237 S 80 St 477-0610-000 C-2, RB RB 30 2323 S 80 St 477-0610-000 C-2, RB RB 31 2240 S 80 St 477-0690-000 C-2, RB RB 32 2223 S 79 St 477-0690-000 C-2, RB RB 33 2240 S 79 St 477-0590-000 C-2, RB RB 34 2241 S 78 St 477-0590-000 C-2, RB RB 35 2236 S 78 St 477-0590-000 C-2, RB RB 36 2240 S 79 St 477-0590-000 C-2, RB RB 37 7726 W Lincoln Ave 477-0550-000 C-2, RB RB 39 2233-S5 S 77 St 477-0550-000 C-2, RB RB 40 2315 S 76 St 478-0600-000 C-2, RB RB 41 2232 S 77 St 477-0560-000 C-2, RB RB 42 2316 S 77 St 477-0560-000 C-2, RB RB 43 2255-57 S 76 St 477-0600-000 C-2, RB RB 44 2315 S 76 St 478-0600-000 C-2, RB RB 44 2315 S 76 St 478-0600-000 C-2, RB RB 45 2256 S 76 St 476-0600-000 C-2, RB RB	7	9105 W Lincoln Ave	487-0088-001	C-2, RB	C-2
10 8723 W Lincoln Ave 487-0013-000 C-2, RB C-2 11 8717 W Lincoln Ave 487-0014-000 C-2, RB C-2 12 87** W Lincoln Ave 487-0017-001 C-2, RB C-2 13 2319 S 86 St 487-0023-003 C-2, RB RB 14 2317 S 85 St 487-0028-001 C-2, RB RB 15 8516 W Lincoln Ave 478-0493-001 C-2, RB RB 16 2316 S 85 St 487-003-003 C-2, RB RB 17 8416-18 W Lincoln Ave 478-0493-001 C-2, RB RB 17 8416-18 W Lincoln Ave 478-0493-000 C-2, RB C-2 18 2237-39 S 84 St 487-0004-000 C-2, RB RB 20 2316 S 84 St 487-0004-001 C-2, RB RB 21 2319-21 S 83 St 488-0352-000 C-2, RB RB 22 2312 S 83 St 488-0352-000 C-2, RB RB 23 2322-24 S 83 St 488-0345-000 C-2, RB RB 24 2321 S 82 St 488-0345-000 C-2, RB RB 25 2318-20 S 82 St 488-0345-000 C-2, RB RB 26 2317 S 81 St 488-0345-000 C-2, RB RB 27 2234 S 81 St 488-034001 C-2, RB RB 28 2316 S 81 St 488-0242-001 C-2, RB RB 29 2237 S 80 St 488-0242-001 C-2, RB RB 20 2316 S 84 St 488-0345-000 C-2, RB RB 21 2339-21 S 83 St 488-0345-000 C-2, RB RB 22 2318-20 S 82 St 488-0242-001 C-2, RB RB 23 2322-24 S 83 St 488-0242-001 C-2, RB RB 24 2321 S 83 St 488-0240-000 C-2, RB RB 25 2318-20 S 82 St 488-0240-000 C-2, RB RB 26 2317 S 81 St 488-0240-000 C-2, RB RB 27 2234 S 81 St 477-0614-000 C-2, RB RB 28 2316 S 81 St 488-0261-000 C-2, RB RB 30 2323 S 80 St 477-0610-000 C-2, RB RB 31 2240 S 80 St 477-0610-000 C-2, RB RB 32 2233 S 79 St 477-0610-000 C-2, RB RB 33 2240 S 79 St 477-06595-000 C-2, RB RB 34 2241 S 78 St 477-0595-000 C-2, RB RB 35 2236 S 78 St 477-0595-000 C-2, RB RB 36 2240 S 79 St 477-0595-000 C-2, RB RB 37 7726 W Lincoln Ave 477-0556-000 C-2, RB RB 39 2233-35 S 77 St 477-0556-000 C-2, RB RB 30 2233-35 S 77 St 477-0556-000 C-2, RB RB 31 7718 W Lincoln Ave 477-0556-000 C-2, RB RB 34 2241 S 78 St 477-0556-000 C-2, RB RB 35 2236 S 76 St 477-0550-000 C-2, RB RB 36 2240 S 78 ST 477-0556-000 C-2, RB RB 37 7726 W Lincoln Ave 477-0556-000 C-2, RB RB 38 7718 W Lincoln Ave 477-0556-000 C-2, RB RB 39 2233-35 S 77 St 477-0560-000 C-2, RB RB 40 2317 S 77 St 488-0002-000 C-2, RB RB 41 2232 S 77 St 478-0000 C-2, RB RB 42 2236 S 76 St 478-00000 C-2	8	8733 W Lincoln Ave	487-0011-000	C-2, RB	C-2
11         8717 W Lincoln Ave         487-0014-000         C-2, RB         C-2           12         87** W Lincoln Ave         487-0017-001         C-2, RB         C-2           13         2319 S 86 St         487-0023-003         C-2, RB         RB           14         2317 S 85 St         487-0028-001         C-2, RB         RB           15         8516 W Lincoln Ave         478-0493-001         C-2, RB         RC           16         2316 S 85 St         487-0003-003         C-2, RB         RB           17         8416-18 W Lincoln Ave         478-0492-000         C-2, RB         C-2           18         2237-39 S 84 St         478-0492-000         C-2, RB         C-2           19         2315 S 84 St         487-0004-001         C-2, RB         RB           20         2316 S 84 St         488-0373-001         C-2, RB         RB           21         2319-21 S 83 St         488-0352-000         C-2, RB         RB           22         2312 S 83 St         488-0345-000         C-2, RB         RB           23         2322-24 S 83 St         488-0327-000         C-2, RB         RB           24         2321 S 82 St         488-0241-001         C-2, RB         RB <td>9</td> <td>8727 W Lincoln Ave</td> <td>487-0012-000</td> <td>C-2, RB</td> <td>C-2</td>	9	8727 W Lincoln Ave	487-0012-000	C-2, RB	C-2
12 87** W Lincoln Ave 487-0017-001 C-2, RB RB RB   13 2319 S 86 St 487-0023-003 C-2, RB RB   14 2317 S 85 St 487-0028-001 C-2, RB RB   15 8516 W Lincoln Ave 478-0493-001 C-2, RB RB   16 2316 S 85 St 487-0003-003 C-2, RB RB   17 8416-18 W Lincoln Ave 478-0490-000 C-2, RB C-2   18 2237-39 S 84 St 478-0492-000 C-2, RB C-2   19 2315 S 84 St 487-0004-001 C-2, RB RB   20 2316 S 84 St 487-0004-001 C-2, RB RB   20 2316 S 84 St 488-0373-001 C-2, RB RB   21 2319-21 S 83 St 488-0352-000 C-2, RB RB   22 2312 S 83 St 488-0345-000 C-2, RB RB   23 2322-24 S 83 St 488-0344-001 C-2, RB RB   24 2321 S 82 St 488-0344-001 C-2, RB RB   25 2318-20 S 82 St 488-0242-001 C-2, RB RB   26 2317 S 81 St 488-0242-001 C-2, RB RB   27 2234 S 81 St 488-0261-000 C-2, RB RB   28 2316 S 81 St 488-0261-000 C-2, RB RB   29 2237 S 80 St 477-0614-000 C-2, RB RB   29 2237 S 80 St 477-0614-000 C-2, RB RB   30 2323 S 80 St 477-0595-000 C-2, RB RB   31 2240 S 80 St 477-0595-000 C-2, RB RB   32 2233 S 79 St 477-0596-000 C-2, RB RB   33 2240 S 79 St 477-0576-000 C-2, RB RB   34 2241 S 78 St 477-0576-000 C-2, RB RB   35 2236 S 78 St 477-0579-001 C-2, RB RB   36 2240 S 78 ST 477-0576-000 C-2, RB RB   37 7726 W Lincoln Ave 477-0554-000 C-2, RB RB   38 7718 W Lincoln Ave 477-0553-000 C-2, RB RB   39 2233-35 S 77 St 477-0550-000 C-2, RB RB   40 22315 S 77 St 488-0025-000 C-2, RB RB   41 2232 S 77 St 488-0025-000 C-2, RB RB   42 2316 S 78 St 477-0550-001 C-2, RB RB   43 2255-57 S 76 St 477-0550-000 C-2, RB RB   44 2316 S 77 St 488-0025-000 C-2, RB RB   45 2256 S 76 St 476-0660-000 C-2, RB RB   46 2256 S 76 St 476-0660-000 C-2, RB RB   47 2256 S 76 St 476-0660-000 C-2, RB RB   48 2256 S 76 St 476-0660-000 C-2, RB RB   48 2256 S 76 St 476-0660-000 C-2, RB RB   48 2255-57 S 76 St 477-05000 C-2, RB RB   48 2255-57 S 76 St 477-05000 C-2, RB RB   48 2255-57 S 76 St 477-05000 C-2, RB RB   48 2255-57 S 76 St 477-05000 C-2, RB RB   48 2255-57 S 76 St 477-05000 C-2, RB RB   48 2255-57 S 76 St 477-05000 C-2, RB RB   48 2255-57 S 76 St 477-05000 C-2, RB RB   48 2255-57 S 76	10	8723 W Lincoln Ave	487-0013-000	C-2, RB	C-2
13	11	8717 W Lincoln Ave	487-0014-000	C-2, RB	C-2
14       2317 S 85 St       487-0028-001       C-2, RB       RB         15       8516 W Lincoln Ave       478-0493-001       C-2, RB       RC         16       2316 S 85 St       487-0003-003       C-2, RB       RB         17       8416-18 W Lincoln Ave       478-0490-000       C-2, RB       C-2         18       2237-39 S 84 St       478-0492-000       C-2, RB       C-2         19       2315 S 84 St       487-0004-001       C-2, RB       RB         20       2316 S 84 St       488-0352-000       C-2, RB       RB         21       2319-21 S 83 St       488-0345-000       C-2, RB       RB         22       2312 S 83 St       488-0345-000       C-2, RB       RB         23       2322-24 S 83 St       488-0344-001       C-2, RB       RB         24       2321 S 82 St       488-0327-000       C-2, RB       RB         25       2318-20 S 82 St       488-0261-000       C-2, RB       RB         26       2317 S 81 St       488-0218-000       C-2, RB       RB         27       2234 S 81 St       477-0614-000       C-2, RB       RB         28       2316 S 81 St       477-05900       C-2, RB       RB <td>12</td> <td>87** W Lincoln Ave</td> <td>487-0017-001</td> <td>C-2, RB</td> <td>C-2</td>	12	87** W Lincoln Ave	487-0017-001	C-2, RB	C-2
15         8516 W Lincoln Ave         478-0493-001         C-2, RB         RB           16         2316 S 85 St         487-0003-003         C-2, RB         RB           17         8416-18 W Lincoln Ave         478-0490-000         C-2, RB         C-2           18         2237-39 S 84 St         478-0492-000         C-2, RB         C-2           19         2315 S 84 St         487-0004-001         C-2, RB         RB           20         2316 S 84 St         488-0373-001         C-2, RB         RB           21         2319-21 S 83 St         488-0352-000         C-2, RB         RB           21         2319-21 S 83 St         488-0345-000         C-2, RB         RB           23         2322-24 S 83 St         488-0344-001         C-2, RB         RB           23         2322-24 S 83 St         488-0344-001         C-2, RB         RB           24         2321 S 82 St         488-0341-000         C-2, RB         RB           25         2318-20 S 82 St         488-0241-000         C-2, RB         RB           26         2317 S 81 St         477-0614-000         C-2, RB         RB           27         2234 S 80 St         477-05900         C-2, RB         RB </td <td>13</td> <td>2319 S 86 St</td> <td>487-0023-003</td> <td>C-2, RB</td> <td>RB</td>	13	2319 S 86 St	487-0023-003	C-2, RB	RB
16       2316 S 85 St       487-0003-003       C-2, RB       RB         17       8416-18 W Lincoln Ave       478-0490-000       C-2, RB       C-2         18       2237-39 S 84 St       478-0492-000       C-2, RB       C-2         19       2315 S 84 St       487-0004-001       C-2, RB       RB         20       2316 S 84 St       488-0373-001       C-2, RB       RB         21       2319-21 S 83 St       488-0352-000       C-2, RB       RB         22       2312 S 83 St       488-0345-000       C-2, RB       RB         23       2322-24 S 83 St       488-0344-001       C-2, RB       RB         24       2321 S 82 St       488-0344-001       C-2, RB       RB         25       2318-20 S 82 St       488-0242-001       C-2, RB       RB         26       2317 S 81 St       488-0218-000       C-2, RB       RB         27       2234 S 81 St       488-0218-000       C-2, RB       RB         28       2316 S 81 St       477-0614-000       C-2, RB       RB         30       2323 S 80 St       477-0595-000       C-2, RB       RB         31       2240 S 79 St       477-0599-001       C-2, RB       RB	14	2317 S 85 St	487-0028-001	C-2, RB	RB
17       8416-18 W Lincoln Ave       478-0490-000       C-2, RB       C-2         18       2237-39 S 84 St       478-0492-000       C-2, RB       C-2         19       2315 S 84 St       487-0004-001       C-2, RB       RB         20       2316 S 84 St       488-0373-001       C-2, RB       RB         21       2319-21 S 83 St       488-0352-000       C-2, RB       RB         22       2312 S 83 St       488-0345-000       C-2, RB       RB         23       2322-24 S 83 St       488-0345-000       C-2, RB       RB         24       2321 S 82 St       488-0327-000       C-2, RB       RB         25       2318-20 S 82 St       488-0221-000       C-2, RB       RB         26       2317 S 81 St       488-0221-000       C-2, RB       RB         27       2234 S 81 St       477-0614-000       C-2, RB       RB         28       2316 S 81 St       477-0510-000       C-2, RB       RB         30       2323 S 80 St       477-0595-000       C-2, RB       RB         31       2240 S 80 St       477-0595-000       C-2, RB       RB         32       2233 S 79 St       477-0570-000       C-2, RB       RB	15	8516 W Lincoln Ave	478-0493-001	C-2, RB	RC
18       2237-39 S 84 St       478-0492-000       C-2, RB       C-2         19       2315 S 84 St       487-0004-001       C-2, RB       RB         20       2316 S 84 St       488-0373-001       C-2, RB       RB         21       2319-21 S 83 St       488-0352-000       C-2, RB       RB         22       2312 S 83 St       488-0345-000       C-2, RB       RB         23       2322-24 S 83 St       488-0344-001       C-2, RB       RB         24       2321 S 82 St       488-0327-000       C-2, RB       RB         25       2318-20 S 82 St       488-0327-000       C-2, RB       RB         26       2317 S 81 St       488-0242-001       C-2, RB       RB         27       2234 S 81 St       488-0261-000       C-2, RB       RB         28       2316 S 81 St       488-0218-000       C-2, RB       RB         29       2237 S 80 St       477-0614-000       C-2, RB       RB         30       2323 S 80 St       477-0595-000       C-2, RB       RB         31       2240 S 80 St       477-0595-000       C-2, RB       RB         32       2233 S 79 St       477-0579-001       C-2, RB       RB	16	2316 S 85 St	487-0003-003	C-2, RB	RB
18       2237-39 S 84 St       478-0492-000       C-2, RB       C-2         19       2315 S 84 St       487-0004-001       C-2, RB       RB         20       2316 S 84 St       488-0373-001       C-2, RB       RB         21       2319-21 S 83 St       488-0352-000       C-2, RB       RB         22       2312 S 83 St       488-0345-000       C-2, RB       RB         23       2322-24 S 83 St       488-0347-000       C-2, RB       RB         24       2321 S 82 St       488-0327-000       C-2, RB       RB         25       2318-20 S 82 St       488-0242-001       C-2, RB       RB         26       2317 S 81 St       488-0261-000       C-2, RB       RB         27       2234 S 81 St       488-0218-000       C-2, RB       RB         28       2316 S 81 St       488-0218-000       C-2, RB       RB         29       2237 S 80 St       477-0610-000       C-2, RB       RB         30       2323 S 80 St       477-0595-000       C-2, RB       RB         31       2240 S 80 St       477-0595-000       C-2, RB       RB         32       2233 S 79 St       477-0576-000       C-2, RB       RB	17	8416-18 W Lincoln Ave	478-0490-000	C-2, RB	C-2
20	18	2237-39 S 84 St	478-0492-000		C-2
21	19	2315 S 84 St	487-0004-001	C-2, RB	RB
22       2312 S 83 St       488-0345-000       C-2, RB       RB         23       2322-24 S 83 St       488-0344-001       C-2, RB       RB         24       2321 S 82 St       488-0327-000       C-2, RB       RB         25       2318-20 S 82 St       488-0242-001       C-2, RB       RB         26       2317 S 81 St       488-0242-000       C-2, RB       RB         27       2234 S 81 St       477-0614-000       C-2, RB       RB         28       2316 S 81 St       488-0218-000       C-2, RB       RB         29       2237 S 80 St       477-0610-000       C-2, RB       RB         30       2323 S 80 St       477-0836-000       C-2, RB       RB         31       2240 S 80 St       477-0595-000       C-2, RB       RB         32       2233 S 79 St       477-0591-000       C-2, RB       RB         33       2240 S 79 St       477-0579-001       C-2, RB       RB         34       2241 S 78 St       477-0557-000       C-2, RB       RB         35       2236 S 78 St       477-0556-000       C-2, RB       RB         36       2240 S 78 ST       477-0550-001       C-2, RB       RB <td< td=""><td>20</td><td>2316 S 84 St</td><td>488-0373-001</td><td>C-2, RB</td><td>RB</td></td<>	20	2316 S 84 St	488-0373-001	C-2, RB	RB
23       2322-24 S 83 St       488-0344-001       C-2, RB       RB         24       2321 S 82 St       488-0327-000       C-2, RB       RB         25       2318-20 S 82 St       488-0242-001       C-2, RB       RB         26       2317 S 81 St       488-0261-000       C-2, RB       RB         27       2234 S 81 St       477-0614-000       C-2, RB       RB         28       2316 S 81 St       488-0218-000       C-2, RB       RB         29       2237 S 80 St       477-0610-000       C-2, RB       RB         30       2323 S 80 St       477-0595-000       C-2, RB       RB         31       2240 S 80 St       477-0595-000       C-2, RB       RB         32       2233 S 79 St       477-0591-000       C-2, RB       RB         33       2240 S 79 St       477-0579-001       C-2, RB       RB         34       2241 S 78 St       477-0576-000       C-2, RB       RB         35       2236 S 78 St       477-0556-000       C-2, RB       RB         36       2240 S 77 St       477-0550-001       C-2, RB       RB         37       7726 W Lincoln Ave       477-0550-001       C-2, RB       RB	21	2319-21 S 83 St	488-0352-000	C-2, RB	RB
24       2321 S 82 St       488-0327-000       C-2, RB       RB         25       2318-20 S 82 St       488-0242-001       C-2, RB       RB         26       2317 S 81 St       488-0261-000       C-2, RB       RB         27       2234 S 81 St       477-0614-000       C-2, RB       RB         28       2316 S 81 St       488-0218-000       C-2, RB       RB         29       2237 S 80 St       477-0610-000       C-2, RB       RB         30       2323 S 80 St       477-0595-000       C-2, RB       RB         31       2240 S 80 St       477-0595-000       C-2, RB       RB         32       2233 S 79 St       477-0591-000       C-2, RB       RB         33       2240 S 79 St       477-0576-000       C-2, RB       RB         34       2241 S 78 St       477-0576-000       C-2, RB       RB         35       2236 S 78 St       477-0556-000       C-2, RB       RB         36       2240 S 78 ST       477-0554-000       C-2, RB       RB         37       7726 W Lincoln Ave       477-0550-001       C-2, RB       RB         39       2233-35 S 77 St       477-0550-001       C-2, RB       RB	22	2312 S 83 St	488-0345-000	C-2, RB	RB
25       2318-20 S 82 St       488-0242-001       C-2, RB       RB         26       2317 S 81 St       488-0261-000       C-2, RB       RB         27       2234 S 81 St       477-0614-000       C-2, RB       RB         28       2316 S 81 St       488-0218-000       C-2, RB       RB         29       2237 S 80 St       477-0610-000       C-2, RB       RB         30       2323 S 80 St       477-0836-000       C-2, RB       RB         31       2240 S 80 St       477-0595-000       C-2, RB       RB         32       2233 S 79 St       477-0591-000       C-2, RB       RB         33       2240 S 79 St       477-0579-001       C-2, RB       RB         34       2241 S 78 St       477-0576-000       C-2, RB       RB         35       2236 S 78 St       477-0557-000       C-2, RB       RB         36       2240 S 78 ST       477-0554-000       C-2, RB       RB         37       7726 W Lincoln Ave       477-0553-000       C-2, RB       RB         39       2233-35 S 77 St       477-0550-001       C-2, RB       RB         40       2317 S 77 St       488-0046-000       C-2, RB       RB	23	2322-24 S 83 St	488-0344-001	C-2, RB	RB
26       2317 S 81 St       488-0261-000       C-2, RB       RB         27       2234 S 81 St       477-0614-000       C-2, RB       RB         28       2316 S 81 St       488-0218-000       C-2, RB       RB         29       2237 S 80 St       477-0610-000       C-2, RB       RB         30       2323 S 80 St       477-0836-000       C-2, RB       RB         31       2240 S 80 St       477-0595-000       C-2, RB       RB         32       2233 S 79 St       477-0591-000       C-2, RB       RB         33       2240 S 79 St       477-0579-001       C-2, RB       RB         34       2241 S 78 St       477-0576-000       C-2, RB       RB         35       2236 S 78 St       477-0557-000       C-2, RB       RB         36       2240 S 78 ST       477-0556-000       C-2, RB       RB         37       7726 W Lincoln Ave       477-0554-000       C-2, RB       RB         38       7718 W Lincoln Ave       477-0550-001       C-2, RB       RB         40       2317 S 77 St       488-0046-000       C-2, RB       RB         41       2232 S 77 St       477-0540-000       C-2, RB       RB	24	2321 S 82 St	488-0327-000	C-2, RB	RB
27       2234 S 81 St       477-0614-000       C-2, RB       RB         28       2316 S 81 St       488-0218-000       C-2, RB       RB         29       2237 S 80 St       477-0610-000       C-2, RB       RB         30       2323 S 80 St       477-0836-000       C-2, RB       RB         31       2240 S 80 St       477-0595-000       C-2, RB       RB         32       2233 S 79 St       477-0591-000       C-2, RB       RB         33       2240 S 79 St       477-0579-001       C-2, RB       RB         34       2241 S 78 St       477-0576-000       C-2, RB       RB         35       2236 S 78 St       477-0557-000       C-2, RB       RB         36       2240 S 78 ST       477-0556-000       C-2, RB       RB         37       7726 W Lincoln Ave       477-0554-000       C-2, RB       RB         38       7718 W Lincoln Ave       477-0550-001       C-2, RB       RB         40       2317 S 77 St       488-0046-000       C-2, RB       RB         41       2232 S 77 St       477-0540-000       C-2, RB       RB         42       2316 S 77 St       488-0025-000       C-2, RB       RB	25	2318-20 S 82 St	488-0242-001	C-2, RB	RB
28       2316 S 81 St       488-0218-000       C-2, RB       RB         29       2237 S 80 St       477-0610-000       C-2, RB       RB         30       2323 S 80 St       477-0836-000       C-2, RB       RB         31       2240 S 80 St       477-0595-000       C-2, RB       RB         32       2233 S 79 St       477-0591-000       C-2, RB       RB         33       2240 S 79 St       477-0579-001       C-2, RB       RB         34       2241 S 78 St       477-0576-000       C-2, RB       RB         35       2236 S 78 St       477-0557-000       C-2, RB       RB         36       2240 S 78 ST       477-0556-000       C-2, RB       RB         37       7726 W Lincoln Ave       477-0554-000       C-2, RB       RB         38       7718 W Lincoln Ave       477-0553-000       C-2, RB       RB         39       2233-35 S 77 St       477-0550-001       C-2, RB       RB         40       2317 S 77 St       488-0046-000       C-2, RB       RB         41       2232 S 77 St       477-0540-000       C-2, RB       RB         42       2316 S 77 St       488-0025-000       C-2, RB       RB	26	2317 S 81 St	488-0261-000	C-2, RB	RB
29       2237 S 80 St       477-0610-000       C-2, RB       RB         30       2323 S 80 St       477-0836-000       C-2, RB       RB         31       2240 S 80 St       477-0595-000       C-2, RB       RB         32       2233 S 79 St       477-0591-000       C-2, RB       RB         33       2240 S 79 St       477-0579-001       C-2, RB       RB         34       2241 S 78 St       477-0576-000       C-2, RB       RB         35       2236 S 78 St       477-0557-000       C-2, RB       RB         36       2240 S 78 ST       477-0556-000       C-2, RB       RB         37       7726 W Lincoln Ave       477-0554-000       C-2, RB       RB         38       7718 W Lincoln Ave       477-0550-001       C-2, RB       RB         40       2317 S 77 St       488-0046-000       C-2, RB       RB         41       2232 S 77 St       477-0540-000       C-2, RB       RB         42       2316 S 77 St       488-0025-000       C-2, RB       RB         43       2255-57 S 76 St       477-0820-000       C-2, RB       RB         44       2315 S 76 St       476-0660-000       C-2, RB       RB <td>27</td> <td>2234 S 81 St</td> <td>477-0614-000</td> <td>C-2, RB</td> <td>RB</td>	27	2234 S 81 St	477-0614-000	C-2, RB	RB
30	28	2316 S 81 St	488-0218-000	C-2, RB	RB
31       2240 S 80 St       477-0595-000       C-2, RB       RB         32       2233 S 79 St       477-0591-000       C-2, RB       RB         33       2240 S 79 St       477-0579-001       C-2, RB       RB         34       2241 S 78 St       477-0576-000       C-2, RB       RB         35       2236 S 78 St       477-0557-000       C-2, RB       RB         36       2240 S 78 ST       477-0556-000       C-2, RB       RB         37       7726 W Lincoln Ave       477-0554-000       C-2, RB       RB         38       7718 W Lincoln Ave       477-0553-000       C-2, RB       RB         39       2233-35 S 77 St       477-0550-001       C-2, RB       RB         40       2317 S 77 St       488-0046-000       C-2, RB       RB         41       2232 S 77 St       477-0540-000       C-2, RB       RB         42       2316 S 77 St       488-0025-000       C-2, RB       RB         43       2255-57 S 76 St       477-0820-000       C-2, RB       RB         44       2315 S 76 St       488-0002-003       C-2, RB       RB         45       2256 S 76 St       476-0660-000       C-2, RB       RB <td>29</td> <td>2237 S 80 St</td> <td>477-0610-000</td> <td>C-2, RB</td> <td>RB</td>	29	2237 S 80 St	477-0610-000	C-2, RB	RB
32       2233 S 79 St       477-0591-000       C-2, RB       RB         33       2240 S 79 St       477-0579-001       C-2, RB       RB         34       2241 S 78 St       477-0576-000       C-2, RB       RB         35       2236 S 78 St       477-0557-000       C-2, RB       RB         36       2240 S 78 ST       477-0556-000       C-2, RB       RB         37       7726 W Lincoln Ave       477-0554-000       C-2, RB       RB         38       7718 W Lincoln Ave       477-0553-000       C-2, RB       RB         39       2233-35 S 77 St       477-0550-001       C-2, RB       RB         40       2317 S 77 St       488-0046-000       C-2, RB       RB         41       2232 S 77 St       477-0540-000       C-2, RB       RB         42       2316 S 77 St       488-0025-000       C-2, RB       RB         43       2255-57 S 76 St       477-0820-000       C-2, RB       RB         44       2315 S 76 St       488-0002-003       C-2, RB       RB         45       2256 S 76 St       476-0660-000       C-2, RB       RB	30	2323 S 80 St	477-0836-000	C-2, RB	RB
33	31	2240 S 80 St	477-0595-000	C-2, RB	RB
34       2241 S 78 St       477-0576-000       C-2, RB       RB         35       2236 S 78 St       477-0557-000       C-2, RB       RB         36       2240 S 78 ST       477-0556-000       C-2, RB       RB         37       7726 W Lincoln Ave       477-0554-000       C-2, RB       RB         38       7718 W Lincoln Ave       477-0553-000       C-2, RB       RB         39       2233-35 S 77 St       477-0550-001       C-2, RB       RB         40       2317 S 77 St       488-0046-000       C-2, RB       RB         41       2232 S 77 St       477-0540-000       C-2, RB       RB         42       2316 S 77 St       488-0025-000       C-2, RB       RB         43       2255-57 S 76 St       477-0820-000       C-2, RB       RB         44       2315 S 76 St       488-0002-003       C-2, RB       RB         44       2315 S 76 St       476-0660-000       C-2, RB       RB	32	2233 S 79 St	477-0591-000	C-2, RB	RB
35       2236 S 78 St       477-0557-000       C-2, RB       RB         36       2240 S 78 ST       477-0556-000       C-2, RB       RB         37       7726 W Lincoln Ave       477-0554-000       C-2, RB       RB         38       7718 W Lincoln Ave       477-0553-000       C-2, RB       RB         39       2233-35 S 77 St       477-0550-001       C-2, RB       RB         40       2317 S 77 St       488-0046-000       C-2, RB       RB         41       2232 S 77 St       477-0540-000       C-2, RB       RB         42       2316 S 77 St       488-0025-000       C-2, RB       RB         43       2255-57 S 76 St       477-0820-000       C-2, RB       RB         44       2315 S 76 St       488-0002-003       C-2, RB       C-2         45       2256 S 76 St       476-0660-000       C-2, RB       RB	33	2240 S 79 St	477-0579-001	C-2, RB	RB
36       2240 S 78 ST       477-0556-000       C-2, RB       RB         37       7726 W Lincoln Ave       477-0554-000       C-2, RB       RB         38       7718 W Lincoln Ave       477-0553-000       C-2, RB       RB         39       2233-35 S 77 St       477-0550-001       C-2, RB       RB         40       2317 S 77 St       488-0046-000       C-2, RB       RB         41       2232 S 77 St       477-0540-000       C-2, RB       RB         42       2316 S 77 St       488-0025-000       C-2, RB       RB         43       2255-57 S 76 St       477-0820-000       C-2, RB       RB         44       2315 S 76 St       488-0002-003       C-2, RB       C-2         45       2256 S 76 St       476-0660-000       C-2, RB       RB	34	2241 S 78 St	477-0576-000	C-2, RB	RB
37       7726 W Lincoln Ave       477-0554-000       C-2, RB       RB         38       7718 W Lincoln Ave       477-0553-000       C-2, RB       RB         39       2233-35 S 77 St       477-0550-001       C-2, RB       RB         40       2317 S 77 St       488-0046-000       C-2, RB       RB         41       2232 S 77 St       477-0540-000       C-2, RB       RB         42       2316 S 77 St       488-0025-000       C-2, RB       RB         43       2255-57 S 76 St       477-0820-000       C-2, RB       RB         44       2315 S 76 St       488-0002-003       C-2, RB       C-2         45       2256 S 76 St       476-0660-000       C-2, RB       RB	35	2236 S 78 St	477-0557-000	C-2, RB	RB
38       7718 W Lincoln Ave       477-0553-000       C-2, RB       RB         39       2233-35 S 77 St       477-0550-001       C-2, RB       RB         40       2317 S 77 St       488-0046-000       C-2, RB       RB         41       2232 S 77 St       477-0540-000       C-2, RB       RB         42       2316 S 77 St       488-0025-000       C-2, RB       RB         43       2255-57 S 76 St       477-0820-000       C-2, RB       RB         44       2315 S 76 St       488-0002-003       C-2, RB       C-2         45       2256 S 76 St       476-0660-000       C-2, RB       RB	36	2240 S 78 ST	477-0556-000	C-2, RB	RB
39	37	7726 W Lincoln Ave	477-0554-000	C-2, RB	RB
40       2317 S 77 St       488-0046-000       C-2, RB       RB         41       2232 S 77 St       477-0540-000       C-2, RB       RB         42       2316 S 77 St       488-0025-000       C-2, RB       RB         43       2255-57 S 76 St       477-0820-000       C-2, RB       RB         44       2315 S 76 St       488-0002-003       C-2, RB       C-2         45       2256 S 76 St       476-0660-000       C-2, RB       RB	38	7718 W Lincoln Ave	477-0553-000	C-2, RB	RB
41       2232 S 77 St       477-0540-000       C-2, RB       RB         42       2316 S 77 St       488-0025-000       C-2, RB       RB         43       2255-57 S 76 St       477-0820-000       C-2, RB       RB         44       2315 S 76 St       488-0002-003       C-2, RB       C-2         45       2256 S 76 St       476-0660-000       C-2, RB       RB	39	2233-35 S 77 St	477-0550-001	C-2, RB	RB
42       2316 S 77 St       488-0025-000       C-2, RB       RB         43       2255-57 S 76 St       477-0820-000       C-2, RB       RB         44       2315 S 76 St       488-0002-003       C-2, RB       C-2         45       2256 S 76 St       476-0660-000       C-2, RB       RB	40	2317 S 77 St	488-0046-000	C-2, RB	RB
43       2255-57 S 76 St       477-0820-000       C-2, RB       RB         44       2315 S 76 St       488-0002-003       C-2, RB       C-2         45       2256 S 76 St       476-0660-000       C-2, RB       RB	41	2232 S 77 St	477-0540-000	C-2, RB	RB
44 2315 S 76 St 488-0002-003 C-2, RB C-2 45 2256 S 76 St 476-0660-000 C-2, RB RB	42	2316 S 77 St	488-0025-000	C-2, RB	RB
45 2256 S 76 St 476-0660-000 C-2, RB RB	43	2255-57 S 76 St	477-0820-000	C-2, RB	RB
· ·	44	2315 S 76 St	488-0002-003	C-2, RB	C-2
46 7530 W Lincoln Ave 476-0659-000 C-2, RB C-2			476-0660-000		
	46	7530 W Lincoln Ave	476-0659-000	C-2, RB	C-2

Map ID	Address	Taxkey	<b>Existing Zoning</b>	<b>Proposed Zoning</b>
47	2316 S 76 St	489-0361-001	C-2, RB	RB
48	2257 S 75 St	476-0655-000	C-2, RB	RB
49	2321 S 75 St	489-0335-000	C-2, RB	RB
50	2318 S 75 St	489-0330-000	C-2, RB	RB
51	2319 S 74 St	489-0307-000	C-2, RB	RB
52	2318 S 74 St	489-0299-000	C-2, RB	RB
53	2323 S 73 St	489-0278-000	C-2, RB	RB
54	2318 S 73 St	489-0270-002	C-2, RB	RB
55	2319 S 72 St	489-0246-000	C-2, RB	RB
EG	2307-2353 S 60 St & 6021-	400 0004 004	C 2 DD	DC
56	6023 W Lincoln Ave	490-0001-001	C-2, RB	RC
57	5923 W Lincoln Ave	491-0148-000	C-2, RB	C-2
58	5909 W Lincoln Ave	491-0147-000	C-2, RB	C-2
59	5330 W Lincoln Ave	474-0012-000	C-2	M-1
60	5318 W Lincoln Ave	474-0011-001	M-1, C-2	M-1
61	5300 W Lincoln Ave	474-0010-002	M-1, C-2	M-1
62	52** W Lincoln Ave	474-0010-005	C-2	M-1
63	5132-5202 W Lincoln Ave	474-0008-003	M-1, C-2	M-1
64	5000-16 W Lincoln Ave	474-0007-003	M-1, C-2	M-1

## Nathan Hale








# 59-6000 Block W. LINCOLNAVE WE LINCOLNAVE ST 58 ST 58

## 51-5300 Block





# CITY OF WEST ALLIS NOTICE OF PUBLIC HEARING

Tuesday, October 18, 2022 7:00 p.m.

Keith and Suzanne Bierle 14101 W Gatewood Dr New Berlin, WI 53151

NOTICE IS HEREBY GIVEN that the Common Council of the City of West Allis will conduct a public hearing on Tuesday October 18, 2022, at 7:00 P.M., or soon thereafter in the Common Council Chambers of West Allis City Hall, 7525 W. Greenfield Avenue, West Allis, Wisconsin on the:

Ordinance to amend section 19.01, the Official West Allis Zoning Map, for certain properties along the W. Lincoln Ave. corridor in alignment with the 2040 Comprehensive Plan.

Additional project information, comments or questions or concerns can be addressed by emailing planning@westalliswi.gov or calling 414-302-8460.

You may express your opinion in writing to the <u>clerk@westalliswi.gov</u>, prior to the meeting, or in person at the public hearing at the above date, time and location.

Dated at West Allis, Wisconsin, this September 16 City Clerk PUBLISH: September 23, 2022 and September 30, 2022 O-2022-0145

#### NONDISCRIMINATION STATEMENT

The City of West Allis does not discriminate against individuals on the basis of race, color, religion, age, marital or veterans' status, sex, national origin, disability or any other legally protected status in the admission or access to, or treatment or employment in, its services, programs or activities.

#### AMERICANS WITH DISABILITIES ACT NOTICE

Upon reasonable notice, the City will furnish appropriate auxiliary aids and services, when necessary, to afford individuals with disabilities an equal opportunity to participate in and enjoy benefits of a service, program or activity provided by the City.

#### LIMITED ENGLISH PROFICIENCY STATEMENT

It is the policy of the City of West Allis to provide language access services to populations of persons with Limited English Proficiency (LEP) who are eligible to be served or likely to be directly affected by our programs. Such services will be focused on providing meaningful access to our programs, services and/or benefits



September 16, 2022

RE: Ordinance to amend section 19.01, the Official West Allis Zoning Map, for certain properties along the W. Lincoln Ave. corridor in alignment with the 2040 Comprehensive Plan

Dear property owner,

This letter is an invitation to attend the public hearing regarding rezoning properties along the Lincoln Ave corridor. Your property has been identified as a potential candidate for rezoning by the City of West Allis Common Council.

Most proposed rezonings will change a property's zoning from "split" (ex: C-2 commercial and RB residential) to the most appropriate district of the two. Properties directly along Lincoln Ave will typically be adjusted to solely a commercial district while properties that are not directly along Lincoln Ave will typically be adjusted to a residential-only district.

The proposed zoning changes are intended to:

- 1. Eliminate split zoning (where a single property is in multiple zoning districts) to avoid confusion
- 2. Align the corridor's zoning with the 2040 Comprehensive Plan and Future Land Use Map
- 3. Encourage more organized and consistent development
- 4. Guide future development towards the City's vision of a vibrant, active, commercial and residential mixed-use corridor

#### What this means for you

Zoning districts determine what uses are allowed and how a given property can be built upon. In most cases, rezoned properties will be unaffected. If rezoned, any existing uses will be allowed to continue to operate. Rezoning may impact what a property can be used for in the future and how new structures on the property can be built.

#### **Public Meeting Information**

**Location:** City Hall, 7525 W. Greenfield Ave.

**Date:** Tuesday, October 18

**Time:** 7:00 pm

If you have questions, please contact the Planning & Zoning office at <u>planning@westalliswi.gov</u>, or by calling Steve Schaer at (414) 302-8466 or Zac Roder at (414) 302-8465.

Steven J. Schaer, AICP


Manager, Planning & Zoning Office


City of West Allis

	LIIICOIII A	C Communication	i itezoiiiig.	3
Map ID	Address	Taxkey	<b>Existing Zoning</b>	Proposed Zoning
1	11601 W Lincoln Ave - 2606-10 S 117 St	483-9999-002	RA-1, RA-3, RC	RC
2	9333 W Lincoln Ave	486-0012-001	RA-3, RC	C-2
3	2213 S 93 St	479-0775-000	C-2, RB	RB
4	2214 S 93 St	479-0802-000	C-2, RB	RB
5	2215 S 92 St	479-0796-000	C-2, RB	RB
6	9121-27 W Lincoln Ave	487-0091-000	C-2, RB	C-2
7	9105 W Lincoln Ave	487-0088-001	C-2, RB	C-2
8	8733 W Lincoln Ave	487-0011-000	C-2, RB	C-2
9	8727 W Lincoln Ave	487-0012-000	C-2, RB	C-2
10	8723 W Lincoln Ave	487-0013-000	C-2, RB	C-2
11	8717 W Lincoln Ave	487-0014-000	C-2, RB	C-2
12	87** W Lincoln Ave	487-0017-001	C-2, RB	C-2
13	2319 S 86 St	487-0023-003	C-2, RB	RB
14	2317 S 85 St	487-0028-001	C-2, RB	RB
15	8516 W Lincoln Ave	478-0493-001	C-2, RB	RC
16	2316 S 85 St	487-0003-003	C-2, RB	RB
17	8416-18 W Lincoln Ave	478-0490-000	C-2, RB	C-2
18	2237-39 S 84 St	478-0492-000	C-2, RB	C-2
19	2315 S 84 St	487-0004-001	C-2, RB	RB
20	2316 S 84 St	488-0373-001	C-2, RB	RB
21	2319-21 S 83 St	488-0352-000	C-2, RB	RB
22	2312 S 83 St	488-0345-000	C-2, RB	RB
23	2322-24 S 83 St	488-0344-001	C-2, RB	RB
24	2321 S 82 St	488-0327-000	C-2, RB	RB
25	2318-20 S 82 St	488-0242-001	C-2, RB	RB
26	2317 S 81 St	488-0261-000	C-2, RB	RB
27	2234 S 81 St	477-0614-000	C-2, RB	RB
28	2316 S 81 St	488-0218-000	C-2, RB	RB
29	2237 S 80 St	477-0610-000	C-2, RB	RB
30	2323 S 80 St	477-0836-000	C-2, RB	RB
31	2240 S 80 St	477-0595-000	C-2, RB	RB
32	2233 S 79 St	477-0591-000	C-2, RB	RB
33	2240 S 79 St	477-0579-001	C-2, RB	RB
34	2241 S 78 St	477-0576-000	C-2, RB	RB
35	2236 S 78 St	477-0557-000	C-2, RB	RB
36	2240 S 78 ST	477-0556-000	C-2, RB	RB
37	7726 W Lincoln Ave	477-0554-000	C-2, RB	RB
38	7718 W Lincoln Ave	477-0553-000	C-2, RB	RB
39	2233-35 S 77 St	477-0550-001	C-2, RB	RB
40	2317 S 77 St	488-0046-000	C-2, RB	RB
41	2232 S 77 St	477-0540-000	C-2, RB	RB
42	2316 S 77 St	488-0025-000	C-2, RB	RB
43	2255-57 S 76 St	477-0820-000	C-2, RB	RB
44	2315 S 76 St	488-0002-003	C-2, RB	C-2
45	2256 S 76 St	476-0660-000	C-2, RB	RB
46	7530 W Lincoln Ave	476-0659-000	C-2, RB	C-2

Map ID	Address	Taxkey	<b>Existing Zoning</b>	Proposed Zoning
47	2316 S 76 St	489-0361-001	C-2, RB	RB
48	2257 S 75 St	476-0655-000	C-2, RB	RB
49	2321 S 75 St	489-0335-000	C-2, RB	RB
50	2318 S 75 St	489-0330-000	C-2, RB	RB
51	2319 S 74 St	489-0307-000	C-2, RB	RB
52	2318 S 74 St	489-0299-000	C-2, RB	RB
53	2323 S 73 St	489-0278-000	C-2, RB	RB
54	2318 S 73 St	489-0270-002	C-2, RB	RB
55	2319 S 72 St	489-0246-000	C-2, RB	RB
EG	2307-2353 S 60 St & 6021-	490-0001-001		RC
56	6023 W Lincoln Ave	490-0001-001	C-2, RB	RC
57	5923 W Lincoln Ave	491-0148-000	C-2, RB	C-2
58	5909 W Lincoln Ave	491-0147-000	C-2, RB	C-2
59	5330 W Lincoln Ave	474-0012-000	C-2	M-1
60	5318 W Lincoln Ave	474-0011-001	M-1, C-2	M-1
61	5300 W Lincoln Ave	474-0010-002	M-1, C-2	M-1
62	52** W Lincoln Ave	474-0010-005	C-2	M-1
63	5132-5202 W Lincoln Ave	474-0008-003	M-1, C-2	M-1
64	5000-16 W Lincoln Ave	474-0007-003	M-1, C-2	M-1

## Nathan Hale








# 

## 51-5300 Block





# CITY OF WEST ALLIS NOTICE OF PUBLIC HEARING

Tuesday, October 18, 2022 7:00 p.m.

Legacy Real Estate Investments LLC 1614 Oakes Rd Racine, WI 53406

NOTICE IS HEREBY GIVEN that the Common Council of the City of West Allis will conduct a public hearing on Tuesday October 18, 2022, at 7:00 P.M., or soon thereafter in the Common Council Chambers of West Allis City Hall, 7525 W. Greenfield Avenue, West Allis, Wisconsin on the:

Ordinance to amend section 19.01, the Official West Allis Zoning Map, for certain properties along the W. Lincoln Ave. corridor in alignment with the 2040 Comprehensive Plan.

Additional project information, comments or questions or concerns can be addressed by emailing <a href="mailto:planning@westalliswi.gov">planning@westalliswi.gov</a> or calling 414-302-8460.

You may express your opinion in writing to the <u>clerk@westalliswi.gov</u>, prior to the meeting, or in person at the public hearing at the above date, time and location.

Dated at West Allis, Wisconsin, this September 16 City Clerk PUBLISH: September 23, 2022 and September 30, 2022 O-2022-0145

#### NONDISCRIMINATION STATEMENT

The City of West Allis does not discriminate against individuals on the basis of race, color, religion, age, marital or veterans' status, sex, national origin, disability or any other legally protected status in the admission or access to, or treatment or employment in, its services, programs or activities.

#### AMERICANS WITH DISABILITIES ACT NOTICE

Upon reasonable notice, the City will furnish appropriate auxiliary aids and services, when necessary, to afford individuals with disabilities an equal opportunity to participate in and enjoy benefits of a service, program or activity provided by the City.

#### LIMITED ENGLISH PROFICIENCY STATEMENT

It is the policy of the City of West Allis to provide language access services to populations of persons with Limited English Proficiency (LEP) who are eligible to be served or likely to be directly affected by our programs. Such services will be focused on providing meaningful access to our programs, services and/or benefits



September 16, 2022

RE: Ordinance to amend section 19.01, the Official West Allis Zoning Map, for certain properties along the W. Lincoln Ave. corridor in alignment with the 2040 Comprehensive Plan

Dear property owner,

This letter is an invitation to attend the public hearing regarding rezoning properties along the Lincoln Ave corridor. Your property has been identified as a potential candidate for rezoning by the City of West Allis Common Council.

Most proposed rezonings will change a property's zoning from "split" (ex: C-2 commercial and RB residential) to the most appropriate district of the two. Properties directly along Lincoln Ave will typically be adjusted to solely a commercial district while properties that are not directly along Lincoln Ave will typically be adjusted to a residential-only district.

The proposed zoning changes are intended to:

- 1. Eliminate split zoning (where a single property is in multiple zoning districts) to avoid confusion
- 2. Align the corridor's zoning with the 2040 Comprehensive Plan and Future Land Use Map
- 3. Encourage more organized and consistent development
- 4. Guide future development towards the City's vision of a vibrant, active, commercial and residential mixed-use corridor

#### What this means for you

Zoning districts determine what uses are allowed and how a given property can be built upon. In most cases, rezoned properties will be unaffected. If rezoned, any existing uses will be allowed to continue to operate. Rezoning may impact what a property can be used for in the future and how new structures on the property can be built.

#### **Public Meeting Information**

**Location:** City Hall, 7525 W. Greenfield Ave.

**Date:** Tuesday, October 18

**Time:** 7:00 pm

If you have questions, please contact the Planning & Zoning office at <u>planning@westalliswi.gov</u>, or by calling Steve Schaer at (414) 302-8466 or Zac Roder at (414) 302-8465.

Steven J. Schaer, AICP


Manager, Planning & Zoning Office


City of West Allis

	LIIICOIII A	o Cominadi	ixczoiiiig.	•
Map ID	Address	Taxkey	<b>Existing Zoning</b>	Proposed Zoning
1	11601 W Lincoln Ave - 2606-10 S 117 St	483-9999-002	RA-1, RA-3, RC	RC
2	9333 W Lincoln Ave	486-0012-001	RA-3, RC	C-2
3	2213 S 93 St	479-0775-000	C-2, RB	RB
4	2214 S 93 St	479-0802-000	C-2, RB	RB
5	2215 S 92 St	479-0796-000	C-2, RB	RB
6	9121-27 W Lincoln Ave	487-0091-000	C-2, RB	C-2
7	9105 W Lincoln Ave	487-0088-001	C-2, RB	C-2
8	8733 W Lincoln Ave	487-0011-000	C-2, RB	C-2
9	8727 W Lincoln Ave	487-0012-000	C-2, RB	C-2
10	8723 W Lincoln Ave	487-0013-000	C-2, RB	C-2
11	8717 W Lincoln Ave	487-0014-000	C-2, RB	C-2
12	87** W Lincoln Ave	487-0017-001	C-2, RB	C-2
13	2319 S 86 St	487-0023-003	C-2, RB	RB
14	2317 S 85 St	487-0028-001	C-2, RB	RB
15	8516 W Lincoln Ave	478-0493-001	C-2, RB	RC
16	2316 S 85 St	487-0003-003	C-2, RB	RB
17	8416-18 W Lincoln Ave	478-0490-000	C-2, RB	C-2
18	2237-39 S 84 St	478-0492-000	C-2, RB	C-2
19	2315 S 84 St	487-0004-001	C-2, RB	RB
20	2316 S 84 St	488-0373-001	C-2, RB	RB
21	2319-21 S 83 St	488-0352-000	C-2, RB	RB
22	2312 S 83 St	488-0345-000	C-2, RB	RB
23	2322-24 S 83 St	488-0344-001	C-2, RB	RB
24	2321 S 82 St	488-0327-000	C-2, RB	RB
25	2318-20 S 82 St	488-0242-001	C-2, RB	RB
26	2317 S 81 St	488-0261-000	C-2, RB	RB
27	2234 S 81 St	477-0614-000	C-2, RB	RB
28	2316 S 81 St	488-0218-000	C-2, RB	RB
29	2237 S 80 St	477-0610-000	C-2, RB	RB
30	2323 S 80 St	477-0836-000	C-2, RB	RB
31	2240 S 80 St	477-0595-000	C-2, RB	RB
32	2233 S 79 St	477-0591-000	C-2, RB	RB
33	2240 S 79 St	477-0579-001	C-2, RB	RB
34	2241 S 78 St	477-0576-000	C-2, RB	RB
35	2236 S 78 St	477-0557-000	C-2, RB	RB
36	2240 S 78 ST	477-0556-000	C-2, RB	RB
37	7726 W Lincoln Ave	477-0554-000	C-2, RB	RB
38	7718 W Lincoln Ave	477-0553-000	C-2, RB	RB
39	2233-35 S 77 St	477-0550-001	C-2, RB	RB
40	2317 S 77 St	488-0046-000	C-2, RB	RB
41	2232 S 77 St	477-0540-000	C-2, RB	RB
42	2316 S 77 St	488-0025-000	C-2, RB	RB
43	2255-57 S 76 St	477-0820-000	C-2, RB	RB
44	2315 S 76 St	488-0002-003	C-2, RB	C-2
45	2256 S 76 St	476-0660-000	C-2, RB	RB
46	7530 W Lincoln Ave	476-0659-000	C-2, RB	C-2

Map ID	Address	Taxkey	<b>Existing Zoning</b>	<b>Proposed Zoning</b>
47	2316 S 76 St	489-0361-001	C-2, RB	RB
48	2257 S 75 St	476-0655-000	C-2, RB	RB
49	2321 S 75 St	489-0335-000	C-2, RB	RB
50	2318 S 75 St	489-0330-000	C-2, RB	RB
51	2319 S 74 St	489-0307-000	C-2, RB	RB
52	2318 S 74 St	489-0299-000	C-2, RB	RB
53	2323 S 73 St	489-0278-000	C-2, RB	RB
54	2318 S 73 St	489-0270-002	C-2, RB	RB
55	2319 S 72 St	489-0246-000	C-2, RB	RB
EG	2307-2353 S 60 St & 6021-	400 0004 004	C 2 DD	DC
56	6023 W Lincoln Ave	490-0001-001	C-2, RB	RC
57	5923 W Lincoln Ave	491-0148-000	C-2, RB	C-2
58	5909 W Lincoln Ave	491-0147-000	C-2, RB	C-2
59	5330 W Lincoln Ave	474-0012-000	C-2	M-1
60	5318 W Lincoln Ave	474-0011-001	M-1, C-2	M-1
61	5300 W Lincoln Ave	474-0010-002	M-1, C-2	M-1
62	52** W Lincoln Ave	474-0010-005	C-2	M-1
63	5132-5202 W Lincoln Ave	474-0008-003	M-1, C-2	M-1
64	5000-16 W Lincoln Ave	474-0007-003	M-1, C-2	M-1

## Nathan Hale



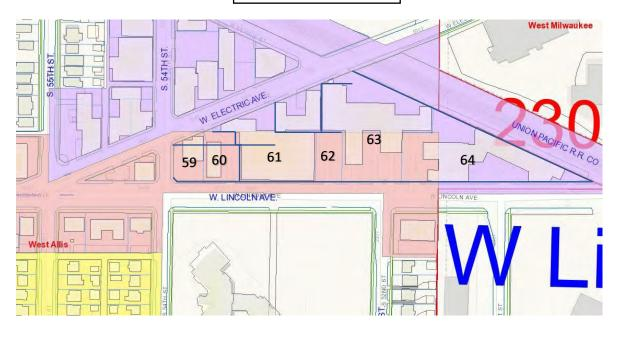




# 59-6000 Block



## 51-5300 Block





# CITY OF WEST ALLIS NOTICE OF PUBLIC HEARING

Tuesday, October 18, 2022 7:00 p.m.

Julie A Lorscheter 6531 W Verona Ct Milwaukee, WI 53219

NOTICE IS HEREBY GIVEN that the Common Council of the City of West Allis will conduct a public hearing on Tuesday October 18, 2022, at 7:00 P.M., or soon thereafter in the Common Council Chambers of West Allis City Hall, 7525 W. Greenfield Avenue, West Allis, Wisconsin on the:

Ordinance to amend section 19.01, the Official West Allis Zoning Map, for certain properties along the W. Lincoln Ave. corridor in alignment with the 2040 Comprehensive Plan.

Additional project information, comments or questions or concerns can be addressed by emailing planning@westalliswi.gov or calling 414-302-8460.

You may express your opinion in writing to the <u>clerk@westalliswi.gov</u>, prior to the meeting, or in person at the public hearing at the above date, time and location.

Dated at West Allis, Wisconsin, this September 16 City Clerk PUBLISH: September 23, 2022 and September 30, 2022 O-2022-0145

#### NONDISCRIMINATION STATEMENT

The City of West Allis does not discriminate against individuals on the basis of race, color, religion, age, marital or veterans' status, sex, national origin, disability or any other legally protected status in the admission or access to, or treatment or employment in, its services, programs or activities.

#### AMERICANS WITH DISABILITIES ACT NOTICE

Upon reasonable notice, the City will furnish appropriate auxiliary aids and services, when necessary, to afford individuals with disabilities an equal opportunity to participate in and enjoy benefits of a service, program or activity provided by the City.

#### LIMITED ENGLISH PROFICIENCY STATEMENT

It is the policy of the City of West Allis to provide language access services to populations of persons with Limited English Proficiency (LEP) who are eligible to be served or likely to be directly affected by our programs. Such services will be focused on providing meaningful access to our programs, services and/or benefits



September 16, 2022

RE: Ordinance to amend section 19.01, the Official West Allis Zoning Map, for certain properties along the W. Lincoln Ave. corridor in alignment with the 2040 Comprehensive Plan

Dear property owner,

This letter is an invitation to attend the public hearing regarding rezoning properties along the Lincoln Ave corridor. Your property has been identified as a potential candidate for rezoning by the City of West Allis Common Council.

Most proposed rezonings will change a property's zoning from "split" (ex: C-2 commercial and RB residential) to the most appropriate district of the two. Properties directly along Lincoln Ave will typically be adjusted to solely a commercial district while properties that are not directly along Lincoln Ave will typically be adjusted to a residential-only district.

The proposed zoning changes are intended to:

- 1. Eliminate split zoning (where a single property is in multiple zoning districts) to avoid confusion
- 2. Align the corridor's zoning with the 2040 Comprehensive Plan and Future Land Use Map
- 3. Encourage more organized and consistent development
- 4. Guide future development towards the City's vision of a vibrant, active, commercial and residential mixed-use corridor

#### What this means for you

Zoning districts determine what uses are allowed and how a given property can be built upon. In most cases, rezoned properties will be unaffected. If rezoned, any existing uses will be allowed to continue to operate. Rezoning may impact what a property can be used for in the future and how new structures on the property can be built.

#### **Public Meeting Information**

**Location:** City Hall, 7525 W. Greenfield Ave.

**Date:** Tuesday, October 18

**Time:** 7:00 pm

If you have questions, please contact the Planning & Zoning office at <u>planning@westalliswi.gov</u>, or by calling Steve Schaer at (414) 302-8466 or Zac Roder at (414) 302-8465.

Steven J. Schaer, AICP


Manager, Planning & Zoning Office


City of West Allis

	LIIICOIII A	o Cominadi	ixczoiiiig.	•
Map ID	Address	Taxkey	<b>Existing Zoning</b>	Proposed Zoning
1	11601 W Lincoln Ave - 2606-10 S 117 St	483-9999-002	RA-1, RA-3, RC	RC
2	9333 W Lincoln Ave	486-0012-001	RA-3, RC	C-2
3	2213 S 93 St	479-0775-000	C-2, RB	RB
4	2214 S 93 St	479-0802-000	C-2, RB	RB
5	2215 S 92 St	479-0796-000	C-2, RB	RB
6	9121-27 W Lincoln Ave	487-0091-000	C-2, RB	C-2
7	9105 W Lincoln Ave	487-0088-001	C-2, RB	C-2
8	8733 W Lincoln Ave	487-0011-000	C-2, RB	C-2
9	8727 W Lincoln Ave	487-0012-000	C-2, RB	C-2
10	8723 W Lincoln Ave	487-0013-000	C-2, RB	C-2
11	8717 W Lincoln Ave	487-0014-000	C-2, RB	C-2
12	87** W Lincoln Ave	487-0017-001	C-2, RB	C-2
13	2319 S 86 St	487-0023-003	C-2, RB	RB
14	2317 S 85 St	487-0028-001	C-2, RB	RB
15	8516 W Lincoln Ave	478-0493-001	C-2, RB	RC
16	2316 S 85 St	487-0003-003	C-2, RB	RB
17	8416-18 W Lincoln Ave	478-0490-000	C-2, RB	C-2
18	2237-39 S 84 St	478-0492-000	C-2, RB	C-2
19	2315 S 84 St	487-0004-001	C-2, RB	RB
20	2316 S 84 St	488-0373-001	C-2, RB	RB
21	2319-21 S 83 St	488-0352-000	C-2, RB	RB
22	2312 S 83 St	488-0345-000	C-2, RB	RB
23	2322-24 S 83 St	488-0344-001	C-2, RB	RB
24	2321 S 82 St	488-0327-000	C-2, RB	RB
25	2318-20 S 82 St	488-0242-001	C-2, RB	RB
26	2317 S 81 St	488-0261-000	C-2, RB	RB
27	2234 S 81 St	477-0614-000	C-2, RB	RB
28	2316 S 81 St	488-0218-000	C-2, RB	RB
29	2237 S 80 St	477-0610-000	C-2, RB	RB
30	2323 S 80 St	477-0836-000	C-2, RB	RB
31	2240 S 80 St	477-0595-000	C-2, RB	RB
32	2233 S 79 St	477-0591-000	C-2, RB	RB
33	2240 S 79 St	477-0579-001	C-2, RB	RB
34	2241 S 78 St	477-0576-000	C-2, RB	RB
35	2236 S 78 St	477-0557-000	C-2, RB	RB
36	2240 S 78 ST	477-0556-000	C-2, RB	RB
37	7726 W Lincoln Ave	477-0554-000	C-2, RB	RB
38	7718 W Lincoln Ave	477-0553-000	C-2, RB	RB
39	2233-35 S 77 St	477-0550-001	C-2, RB	RB
40	2317 S 77 St	488-0046-000	C-2, RB	RB
41	2232 S 77 St	477-0540-000	C-2, RB	RB
42	2316 S 77 St	488-0025-000	C-2, RB	RB
43	2255-57 S 76 St	477-0820-000	C-2, RB	RB
44	2315 S 76 St	488-0002-003	C-2, RB	C-2
45	2256 S 76 St	476-0660-000	C-2, RB	RB
46	7530 W Lincoln Ave	476-0659-000	C-2, RB	C-2

Map ID	Address	Taxkey	<b>Existing Zoning</b>	Proposed Zoning
47	2316 S 76 St	489-0361-001	C-2, RB	RB
48	2257 S 75 St	476-0655-000	C-2, RB	RB
49	2321 S 75 St	489-0335-000	C-2, RB	RB
50	2318 S 75 St	489-0330-000	C-2, RB	RB
51	2319 S 74 St	489-0307-000	C-2, RB	RB
52	2318 S 74 St	489-0299-000	C-2, RB	RB
53	2323 S 73 St	489-0278-000	C-2, RB	RB
54	2318 S 73 St	489-0270-002	C-2, RB	RB
55	2319 S 72 St	489-0246-000	C-2, RB	RB
EG	2307-2353 S 60 St & 6021-	400 0004 004		DC
56	6023 W Lincoln Ave	490-0001-001	C-2, RB	RC
57	5923 W Lincoln Ave	491-0148-000	C-2, RB	C-2
58	5909 W Lincoln Ave	491-0147-000	C-2, RB	C-2
59	5330 W Lincoln Ave	474-0012-000	C-2	M-1
60	5318 W Lincoln Ave	474-0011-001	M-1, C-2	M-1
61	5300 W Lincoln Ave	474-0010-002	M-1, C-2	M-1
62	52** W Lincoln Ave	474-0010-005	C-2	M-1
63	5132-5202 W Lincoln Ave	474-0008-003	M-1, C-2	M-1
64	5000-16 W Lincoln Ave	474-0007-003	M-1, C-2	M-1

## Nathan Hale



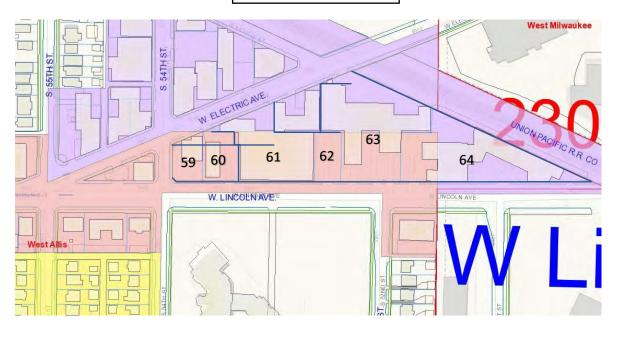




# 59-6000 Block



## 51-5300 Block





# CITY OF WEST ALLIS NOTICE OF PUBLIC HEARING

Tuesday, October 18, 2022 7:00 p.m.

Michael E Macaluso 2317 S 81 St West Allis, WI 53219

NOTICE IS HEREBY GIVEN that the Common Council of the City of West Allis will conduct a public hearing on Tuesday October 18, 2022, at 7:00 P.M., or soon thereafter in the Common Council Chambers of West Allis City Hall, 7525 W. Greenfield Avenue, West Allis, Wisconsin on the:

Ordinance to amend section 19.01, the Official West Allis Zoning Map, for certain properties along the W. Lincoln Ave. corridor in alignment with the 2040 Comprehensive Plan.

Additional project information, comments or questions or concerns can be addressed by emailing planning@westalliswi.gov or calling 414-302-8460.

You may express your opinion in writing to the <u>clerk@westalliswi.gov</u>, prior to the meeting, or in person at the public hearing at the above date, time and location.

Dated at West Allis, Wisconsin, this September 16 City Clerk PUBLISH: September 23, 2022 and September 30, 2022 O-2022-0145

#### NONDISCRIMINATION STATEMENT

The City of West Allis does not discriminate against individuals on the basis of race, color, religion, age, marital or veterans' status, sex, national origin, disability or any other legally protected status in the admission or access to, or treatment or employment in, its services, programs or activities.

#### AMERICANS WITH DISABILITIES ACT NOTICE

Upon reasonable notice, the City will furnish appropriate auxiliary aids and services, when necessary, to afford individuals with disabilities an equal opportunity to participate in and enjoy benefits of a service, program or activity provided by the City.

#### LIMITED ENGLISH PROFICIENCY STATEMENT

It is the policy of the City of West Allis to provide language access services to populations of persons with Limited English Proficiency (LEP) who are eligible to be served or likely to be directly affected by our programs. Such services will be focused on providing meaningful access to our programs, services and/or benefits



September 16, 2022

RE: Ordinance to amend section 19.01, the Official West Allis Zoning Map, for certain properties along the W. Lincoln Ave. corridor in alignment with the 2040 Comprehensive Plan

Dear property owner,

This letter is an invitation to attend the public hearing regarding rezoning properties along the Lincoln Ave corridor. Your property has been identified as a potential candidate for rezoning by the City of West Allis Common Council.

Most proposed rezonings will change a property's zoning from "split" (ex: C-2 commercial and RB residential) to the most appropriate district of the two. Properties directly along Lincoln Ave will typically be adjusted to solely a commercial district while properties that are not directly along Lincoln Ave will typically be adjusted to a residential-only district.

The proposed zoning changes are intended to:

- 1. Eliminate split zoning (where a single property is in multiple zoning districts) to avoid confusion
- 2. Align the corridor's zoning with the 2040 Comprehensive Plan and Future Land Use Map
- 3. Encourage more organized and consistent development
- 4. Guide future development towards the City's vision of a vibrant, active, commercial and residential mixed-use corridor

#### What this means for you

Zoning districts determine what uses are allowed and how a given property can be built upon. In most cases, rezoned properties will be unaffected. If rezoned, any existing uses will be allowed to continue to operate. Rezoning may impact what a property can be used for in the future and how new structures on the property can be built.

#### **Public Meeting Information**

**Location:** City Hall, 7525 W. Greenfield Ave.

Date: Tuesday, October 18

**Time:** 7:00 pm

If you have questions, please contact the Planning & Zoning office at <u>planning@westalliswi.gov</u>, or by calling Steve Schaer at (414) 302-8466 or Zac Roder at (414) 302-8465.


Steven J. Schaer, AICP


Manager, Planning & Zoning Office

City of West Allis

11601 W Lincoln Ave - 2606-10 S 117 St	Map ID	Address	Taxkey	Existing Zoning	
2005-105 T17 ST 2 9333 W Lincoln Ave 486-0012-001 RA-3, RC C-2 3 2213 S 93 St 479-0775-000 C-2, RB RB 4 2214 S 93 St 479-0802-000 C-2, RB RB 5 2215 S 92 St 479-096-000 C-2, RB RB 6 9121-27 W Lincoln Ave 487-0091-000 C-2, RB C-2 7 9105 W Lincoln Ave 487-0091-000 C-2, RB C-2 8 8733 W Lincoln Ave 487-0011-000 C-2, RB C-2 9 8727 W Lincoln Ave 487-0012-000 C-2, RB C-2 10 8723 W Lincoln Ave 487-0013-000 C-2, RB C-2 11 8717 W Lincoln Ave 487-0013-000 C-2, RB C-2 12 87** W Lincoln Ave 487-0017-001 C-2, RB C-2 13 2319 S 86 St 487-0023-003 C-2, RB RB 14 2317 S 85 St 487-0023-003 C-2, RB RB 15 8516 W Lincoln Ave 478-0493-001 C-2, RB RB 16 2316 S 85 St 487-003-003 C-2, RB RB 17 8416-18 W Lincoln Ave 478-0490-000 C-2, RB RB 18 2237-39 S 84 St 478-0492-000 C-2, RB RB 20 2316 S 84 St 487-0024-000 C-2, RB RB 21 2319-21 S 83 St 488-0352-000 C-2, RB RB 22 2312 S 83 St 488-0352-000 C-2, RB RB 23 2322-24 S 83 St 488-0352-000 C-2, RB RB 24 2321 S 82 St 488-0327-000 C-2, RB RB 25 2318-20 S 82 St 488-0345-000 C-2, RB RB 26 2317 S 81 St 488-0344-001 C-2, RB RB 27 2234 S 81 St 488-034-000 C-2, RB RB 28 2316 S 81 St 488-034-000 C-2, RB RB 29 2237 S 80 St 488-034-000 C-2, RB RB 20 2316 S 84 St 488-034-000 C-2, RB RB 21 2319-21 S 83 St 488-034-000 C-2, RB RB 24 2321 S 82 St 488-0327-000 C-2, RB RB 25 2318-20 S 82 St 488-0327-000 C-2, RB RB 26 2317 S 81 St 488-034-000 C-2, RB RB 27 2234 S 81 St 488-034-000 C-2, RB RB 28 236 S 81 St 488-034-000 C-2, RB RB 29 2237 S 80 St 477-0614-000 C-2, RB RB 30 2232 S 80 St 477-0636-000 C-2, RB RB 31 2240 S 80 St 477-0656-000 C-2, RB RB 32 2233 S 79 St 477-0559-000 C-2, RB RB 33 2240 S 78 St 477-0559-000 C-2, RB RB 34 2241 S 78 St 477-0559-000 C-2, RB RB 35 2236 S 78 St 477-0550-001 C-2, RB RB 36 2240 S 78 ST 477-0550-000 C-2, RB RB 37 7726 W Lincoln Ave 477-0550-000 C-2, RB RB 38 7718 W Lincoln Ave 477-0550-000 C-2, RB RB 39 2233-35 S 77 St 477-0550-000 C-2, RB RB 31 2240 S 78 St 477-0550-000 C-2, RB RB 31 2240 S 76 St 477-0550-000 C-2, RB RB 31 2255-57 S 76 St 477-0560-000 C-2, RB RB 34 2255-57 S 76 St	1	11601 W Lincoln Ave -	183 0000 003		PC
3	ı	2606-10 S 117 St	403-9999-002	NA-1, NA-3, NO	NO
4         2214 S 93 St         479-0802-000         C-2, RB         RB           5         2215 S 92 St         479-0796-000         C-2, RB         C-2           6         9121-27 W Lincoln Ave         487-0091-000         C-2, RB         C-2           7         9105 W Lincoln Ave         487-0011-000         C-2, RB         C-2           8         8733 W Lincoln Ave         487-0012-000         C-2, RB         C-2           9         8727 W Lincoln Ave         487-0013-000         C-2, RB         C-2           10         8723 W Lincoln Ave         487-0013-000         C-2, RB         C-2           11         8717 W Lincoln Ave         487-0014-000         C-2, RB         C-2           12         87** W Lincoln Ave         487-0023-003         C-2, RB         C-2           13         2319 S 86 St         487-0028-001         C-2, RB         RB           14         2317 S 85 St         487-0028-001         C-2, RB         RB           15         8516 W Lincoln Ave         478-0493-001         C-2, RB         RB           17         8416-18 W Lincoln Ave         478-0492-000         C-2, RB         RB           17         8416-18 W Lincoln Ave         478-0492-000		9333 W Lincoln Ave	486-0012-001	RA-3, RC	C-2
5         2215 S 92 St         479-0796-000         C-2, RB         RB           6         9121-27 W Lincoln Ave         487-0091-000         C-2, RB         C-2           7         9105 W Lincoln Ave         487-0010-000         C-2, RB         C-2           8         8733 W Lincoln Ave         487-0011-000         C-2, RB         C-2           9         8727 W Lincoln Ave         487-0013-000         C-2, RB         C-2           10         8723 W Lincoln Ave         487-0014-000         C-2, RB         C-2           11         8717 W Lincoln Ave         487-0014-000         C-2, RB         C-2           12         87** W Lincoln Ave         487-0023-003         C-2, RB         C-2           13         2319 S 86 St         487-0028-001         C-2, RB         RB           14         2317 S 85 St         487-0028-001         C-2, RB         RB           15         8516 W Lincoln Ave         478-0493-001         C-2, RB         RC           16         2316 S 85 St         487-0003-003         C-2, RB         RB           17         8416-18 W Lincoln Ave         478-0490-000         C-2, RB         C-2           18         22315 S 84 St         487-0001-000         C-2, RB	3	2213 S 93 St	479-0775-000	C-2, RB	RB
6 9121-27 W Lincoln Ave 487-0091-000 C-2, RB C-2 7 9105 W Lincoln Ave 487-0088-001 C-2, RB C-2 8 8733 W Lincoln Ave 487-0011-000 C-2, RB C-2 9 8727 W Lincoln Ave 487-0012-000 C-2, RB C-2 10 8723 W Lincoln Ave 487-0013-000 C-2, RB C-2 11 8717 W Lincoln Ave 487-0013-000 C-2, RB C-2 12 87** W Lincoln Ave 487-0017-001 C-2, RB C-2 13 2319 S 86 St 487-0023-003 C-2, RB RB 14 2317 S 85 St 487-0023-003 C-2, RB RB 15 8516 W Lincoln Ave 478-0493-001 C-2, RB RB 16 2316 S 85 St 487-003-003 C-2, RB RB 17 8416-18 W Lincoln Ave 478-0493-001 C-2, RB RB 17 8416-18 W Lincoln Ave 478-0490-000 C-2, RB RB 18 2237-39 S 84 St 478-0492-000 C-2, RB RB 20 2316 S 84 St 488-0373-001 C-2, RB RB 21 2319-21 S 83 St 488-0345-000 C-2, RB RB 22 2312 S 83 St 488-0345-000 C-2, RB RB 23 2322-24 S 83 St 488-0345-000 C-2, RB RB 24 2321 S 82 St 488-0344-001 C-2, RB RB 25 2318-20 S 82 St 488-0344-001 C-2, RB RB 26 2317 S 81 St 488-0241-000 C-2, RB RB 27 2234 S 81 St 488-0261-000 C-2, RB RB 28 2316 S 81 St 488-0261-000 C-2, RB RB 29 2237 S 80 St 477-0614-000 C-2, RB RB 29 2237 S 80 St 477-0636-000 C-2, RB RB 30 2323 S 80 St 477-0836-000 C-2, RB RB 31 2240 S 80 St 477-0836-000 C-2, RB RB 32 2233 S 79 St 477-0536-000 C-2, RB RB 33 2240 S 79 St 477-0556-000 C-2, RB RB 34 2241 S 78 St 477-0556-000 C-2, RB RB 35 2236 S 78 St 477-0556-000 C-2, RB RB 36 2240 S 79 St 477-0556-000 C-2, RB RB 37 7726 W Lincoln Ave 477-0554-000 C-2, RB RB 38 7718 W Lincoln Ave 477-0554-000 C-2, RB RB 39 2233-35 S 77 St 477-0550-001 C-2, RB RB 40 2315 S 76 St 477-0560-000 C-2, RB RB 41 2232 S 77 St 477-0560-000 C-2, RB RB 42 2316 S 77 St 488-0025-000 C-2, RB RB 43 2255-57 S 76 St 477-0560-000 C-2, RB RB 44 2315 S 76 St 477-0600-000 C-2, RB RB 45 256 S 76 St 477-0600-000 C-2, RB RB 46 2315 S 76 St 477-0600-000 C-2, RB RB 47 25266 S 76 St 477-0600-000 C-2, RB RB		2214 S 93 St	479-0802-000	C-2, RB	RB
7 9105 W Lincoln Ave 487-0088-001 C-2, RB C-2 8 8733 W Lincoln Ave 487-0011-000 C-2, RB C-2 9 8727 W Lincoln Ave 487-0013-000 C-2, RB C-2 10 8723 W Lincoln Ave 487-0013-000 C-2, RB C-2 11 8717 W Lincoln Ave 487-0013-000 C-2, RB C-2 12 87** W Lincoln Ave 487-0014-000 C-2, RB C-2 13 2319 S 86 St 487-0023-003 C-2, RB RB 14 2317 S 85 St 487-0028-001 C-2, RB RB 15 8516 W Lincoln Ave 478-0493-001 C-2, RB RB 16 2316 S 85 St 487-00208-001 C-2, RB RB 17 8416-18 W Lincoln Ave 478-0490-000 C-2, RB RB 18 2237-39 S 84 St 478-0490-000 C-2, RB RB 19 2315 S 84 St 487-0004-001 C-2, RB RB 20 2316 S 84 St 488-0373-001 C-2, RB RB 21 2319-21 S 83 St 488-0352-000 C-2, RB RB 22 2312 S 83 St 488-0352-000 C-2, RB RB 23 2322-24 S 83 St 488-0344-001 C-2, RB RB 24 2321 S 82 St 488-0344-001 C-2, RB RB 25 2318-20 S 82 St 488-0344-001 C-2, RB RB 26 2317 S 81 St 488-0344-001 C-2, RB RB 27 2234 S 81 St 488-0344-001 C-2, RB RB 28 23 2322-24 S 83 St 488-03404-001 C-2, RB RB 29 2312 S 82 St 488-0342-000 C-2, RB RB 20 2316 S 82 St 488-03404-001 C-2, RB RB 21 2319-21 S 83 St 488-0240-001 C-2, RB RB 22 2312 S 83 St 488-0344-001 C-2, RB RB 23 2322-24 S 83 St 488-0344-001 C-2, RB RB 24 2321 S 82 St 488-0344-001 C-2, RB RB 25 2318-20 S 82 St 488-0240-001 C-2, RB RB 26 2317 S 81 St 488-0240-001 C-2, RB RB 27 2234 S 81 St 488-0240-000 C-2, RB RB 28 2316 S 81 St 488-0240-000 C-2, RB RB 30 2323 S 80 St 477-0614-000 C-2, RB RB 31 2240 S 80 St 477-0595-000 C-2, RB RB 32 2233 S 80 St 477-0595-000 C-2, RB RB 33 2240 S 79 St 477-0595-000 C-2, RB RB 34 2241 S 78 St 477-0557-000 C-2, RB RB 35 2236 S 78 St 477-0557-000 C-2, RB RB 36 2240 S 78 ST 477-0556-000 C-2, RB RB 37 7726 W Lincoln Ave 477-0553-000 C-2, RB RB 38 7718 W Lincoln Ave 477-0550-000 C-2, RB RB 39 2233 S 80 St 477-0550-000 C-2, RB RB 40 2315 S 76 St 476-0660-000 C-2, RB RB 41 2232 S 77 St 488-0025-000 C-2, RB RB 42 2316 S 77 St 488-0025-000 C-2, RB RB 43 2255-57 S 76 St 476-0660-000 C-2, RB RB 44 2315 S 76 St 476-0660-000 C-2, RB RB	5	2215 S 92 St	479-0796-000	C-2, RB	RB
8 8733 W Lincoln Ave 487-0011-000 C-2, RB C-2 9 8727 W Lincoln Ave 487-0012-000 C-2, RB C-2 10 8723 W Lincoln Ave 487-0013-000 C-2, RB C-2 11 8717 W Lincoln Ave 487-0014-000 C-2, RB C-2 12 87** W Lincoln Ave 487-0014-001 C-2, RB C-2 13 2319 S 86 St 487-0028-003 C-2, RB RB 14 2317 S 85 St 487-0028-001 C-2, RB RB 15 8516 W Lincoln Ave 478-0493-001 C-2, RB RB 16 2316 S 85 St 487-0028-001 C-2, RB RB 17 8416-18 W Lincoln Ave 478-0493-001 C-2, RB RB 18 C-2 19 2315 S 84 St 487-0003-003 C-2, RB RB 19 2315 S 84 St 487-0004-000 C-2, RB C-2 19 2315 S 84 St 488-0492-000 C-2, RB RB 20 2316 S 84 St 488-0345-000 C-2, RB RB 21 2319-21 S 83 St 488-0345-000 C-2, RB RB 22 2312 S 83 St 488-0344-001 C-2, RB RB 23 2322-24 S 83 St 488-0344-001 C-2, RB RB 24 2321 S 82 St 488-0345-000 C-2, RB RB 25 2318-20 S 82 St 488-0342-000 C-2, RB RB 26 2317 S 81 St 488-0261-000 C-2, RB RB 27 2234 S 81 St 488-0261-000 C-2, RB RB 28 23 18 S 81 St 488-0261-000 C-2, RB RB 29 2237 S 80 St 477-0614-000 C-2, RB RB 30 2323 S 80 St 477-0614-000 C-2, RB RB 31 2240 S 80 St 477-0614-000 C-2, RB RB 32 2233 S 80 St 477-0614-000 C-2, RB RB 33 22240 S 79 St 477-0595-000 C-2, RB RB 34 2241 S 78 St 477-0595-000 C-2, RB RB 35 2236 S 78 St 477-0596-000 C-2, RB RB 36 2240 S 78 ST 477-0559-000 C-2, RB RB 37 7726 W Lincoln Ave 477-0556-000 C-2, RB RB 38 7718 W Lincoln Ave 477-0556-000 C-2, RB RB 39 2233-3 S 87 St 477-0556-000 C-2, RB RB 30 2233 S 77 St 477-0556-000 C-2, RB RB 31 2240 S 78 ST 477-0556-000 C-2, RB RB 32 2231 S 77 St 488-0025-000 C-2, RB RB 34 2241 S 78 St 477-0556-000 C-2, RB RB 35 2236 S 77 St 477-0550-000 C-2, RB RB 36 2236 S 77 St 477-0550-000 C-2, RB RB 37 7726 W Lincoln Ave 477-0550-000 C-2, RB RB 38 7718 W Lincoln Ave 477-0550-000 C-2, RB RB 44 2315 S 76 St 477-0640-000 C-2, RB RB 45 2255-57 S 76 St 477-0660-000 C-2, RB RB 46 2255-57 S 76 St 477-0660-000 C-2, RB RB 47 2255-57 S 76 St 477-0560-000 C-2, RB RB 48 2255-57 S 76 St 478-0020-000 C-2, RB RB 48 2255-57 S 76 St 476-0660-000 C-2, RB RB	6	9121-27 W Lincoln Ave	487-0091-000	C-2, RB	C-2
9 8727 W Lincoln Ave 487-0012-000 C-2, RB C-2 10 8723 W Lincoln Ave 487-0013-000 C-2, RB C-2 11 8717 W Lincoln Ave 487-0014-000 C-2, RB C-2 12 87** W Lincoln Ave 487-0017-001 C-2, RB C-2 13 2319 S 86 St 487-0023-003 C-2, RB RB 14 2317 S 85 St 487-0023-001 C-2, RB RB 15 8516 W Lincoln Ave 478-0493-001 C-2, RB RB 16 2316 S 85 St 487-0003-003 C-2, RB RB 17 8416-18 W Lincoln Ave 478-0493-001 C-2, RB RB 17 8416-18 W Lincoln Ave 478-0490-000 C-2, RB RB 19 2315 S 84 St 487-0004-001 C-2, RB RB 20 2316 S 84 St 488-0373-001 C-2, RB RB 21 2319-21 S 83 St 488-0352-000 C-2, RB RB 22 2312 S 83 St 488-0352-000 C-2, RB RB 23 2322-24 S 83 St 488-0352-000 C-2, RB RB 24 2321 S 82 St 488-0352-000 C-2, RB RB 25 2318-20 S 82 St 488-0327-000 C-2, RB RB 26 2317 S 81 St 488-0327-000 C-2, RB RB 27 2234 S 81 St 488-0327-000 C-2, RB RB 28 2318-20 S 82 St 488-0242-001 C-2, RB RB 29 2237 S 80 St 488-0242-001 C-2, RB RB 20 2316 S 81 St 488-0242-001 C-2, RB RB 21 2319-21 S 83 St 488-0242-001 C-2, RB RB 22 2312 S 83 St 488-0242-001 C-2, RB RB 23 2322-34 S 81 St 488-0240-000 C-2, RB RB 24 2321 S 81 St 488-0240-000 C-2, RB RB 25 2318-20 S 82 St 488-0240-000 C-2, RB RB 26 2317 S 81 St 488-0261-000 C-2, RB RB 27 2234 S 81 St 488-0261-000 C-2, RB RB 28 2316 S 81 St 488-0261-000 C-2, RB RB 29 2237 S 80 St 477-0610-000 C-2, RB RB 30 2323 S 80 St 477-0610-000 C-2, RB RB 31 2240 S 80 St 477-0690-000 C-2, RB RB 32 2223 S 79 St 477-0690-000 C-2, RB RB 33 2240 S 79 St 477-0590-000 C-2, RB RB 34 2241 S 78 St 477-0590-000 C-2, RB RB 35 2236 S 78 St 477-0590-000 C-2, RB RB 36 2240 S 79 St 477-0590-000 C-2, RB RB 37 7726 W Lincoln Ave 477-0550-000 C-2, RB RB 39 2233-S5 S 77 St 477-0550-000 C-2, RB RB 40 2315 S 76 St 478-0600-000 C-2, RB RB 41 2232 S 77 St 477-0560-000 C-2, RB RB 42 2316 S 77 St 477-0560-000 C-2, RB RB 43 2255-57 S 76 St 477-0600-000 C-2, RB RB 44 2315 S 76 St 478-0600-000 C-2, RB RB 44 2315 S 76 St 478-0600-000 C-2, RB RB 45 2256 S 76 St 476-0600-000 C-2, RB RB	7	9105 W Lincoln Ave	487-0088-001	C-2, RB	C-2
10 8723 W Lincoln Ave 487-0013-000 C-2, RB C-2 11 8717 W Lincoln Ave 487-0014-000 C-2, RB C-2 12 87** W Lincoln Ave 487-0017-001 C-2, RB C-2 13 2319 S 86 St 487-0023-003 C-2, RB RB 14 2317 S 85 St 487-0028-001 C-2, RB RB 15 8516 W Lincoln Ave 478-0493-001 C-2, RB RB 16 2316 S 85 St 487-003-003 C-2, RB RB 17 8416-18 W Lincoln Ave 478-0493-001 C-2, RB RB 17 8416-18 W Lincoln Ave 478-0493-000 C-2, RB C-2 18 2237-39 S 84 St 487-0004-000 C-2, RB RB 20 2316 S 84 St 487-0004-001 C-2, RB RB 21 2319-21 S 83 St 488-0352-000 C-2, RB RB 22 2312 S 83 St 488-0352-000 C-2, RB RB 23 2322-24 S 83 St 488-0345-000 C-2, RB RB 24 2321 S 82 St 488-0345-000 C-2, RB RB 25 2318-20 S 82 St 488-0345-000 C-2, RB RB 26 2317 S 81 St 488-0345-000 C-2, RB RB 27 2234 S 81 St 488-034001 C-2, RB RB 28 2316 S 81 St 488-0242-001 C-2, RB RB 29 2237 S 80 St 488-0242-001 C-2, RB RB 20 2316 S 84 St 488-0345-000 C-2, RB RB 21 2339-21 S 83 St 488-0345-000 C-2, RB RB 22 2318-20 S 82 St 488-0242-001 C-2, RB RB 23 2322-24 S 83 St 488-0242-001 C-2, RB RB 24 2321 S 83 St 488-0240-000 C-2, RB RB 25 2318-20 S 82 St 488-0240-000 C-2, RB RB 26 2317 S 81 St 488-0240-000 C-2, RB RB 27 2234 S 81 St 477-0614-000 C-2, RB RB 28 2316 S 81 St 488-0261-000 C-2, RB RB 30 2323 S 80 St 477-0610-000 C-2, RB RB 31 2240 S 80 St 477-0610-000 C-2, RB RB 32 2233 S 79 St 477-0610-000 C-2, RB RB 33 2240 S 79 St 477-06595-000 C-2, RB RB 34 2241 S 78 St 477-0595-000 C-2, RB RB 35 2236 S 78 St 477-0595-000 C-2, RB RB 36 2240 S 79 St 477-0595-000 C-2, RB RB 37 7726 W Lincoln Ave 477-0556-000 C-2, RB RB 39 2233-35 S 77 St 477-0556-000 C-2, RB RB 30 2233-35 S 77 St 477-0556-000 C-2, RB RB 31 7718 W Lincoln Ave 477-0556-000 C-2, RB RB 34 2241 S 78 St 477-0556-000 C-2, RB RB 35 2236 S 76 St 477-0550-000 C-2, RB RB 36 2240 S 78 ST 477-0556-000 C-2, RB RB 37 7726 W Lincoln Ave 477-0556-000 C-2, RB RB 38 7718 W Lincoln Ave 477-0556-000 C-2, RB RB 39 2233-35 S 77 St 477-0560-000 C-2, RB RB 40 2317 S 77 St 488-0002-000 C-2, RB RB 41 2232 S 77 St 478-0000 C-2, RB RB 42 2236 S 76 St 478-00000 C-2	8	8733 W Lincoln Ave	487-0011-000	C-2, RB	C-2
11         8717 W Lincoln Ave         487-0014-000         C-2, RB         C-2           12         87** W Lincoln Ave         487-0017-001         C-2, RB         C-2           13         2319 S 86 St         487-0023-003         C-2, RB         RB           14         2317 S 85 St         487-0028-001         C-2, RB         RB           15         8516 W Lincoln Ave         478-0493-001         C-2, RB         RC           16         2316 S 85 St         487-0003-003         C-2, RB         RB           17         8416-18 W Lincoln Ave         478-0492-000         C-2, RB         C-2           18         2237-39 S 84 St         478-0492-000         C-2, RB         C-2           19         2315 S 84 St         487-0004-001         C-2, RB         RB           20         2316 S 84 St         488-0373-001         C-2, RB         RB           21         2319-21 S 83 St         488-0352-000         C-2, RB         RB           22         2312 S 83 St         488-0345-000         C-2, RB         RB           23         2322-24 S 83 St         488-0327-000         C-2, RB         RB           24         2321 S 82 St         488-0241-001         C-2, RB         RB <td>9</td> <td>8727 W Lincoln Ave</td> <td>487-0012-000</td> <td>C-2, RB</td> <td>C-2</td>	9	8727 W Lincoln Ave	487-0012-000	C-2, RB	C-2
12 87** W Lincoln Ave 487-0017-001 C-2, RB RB RB   13 2319 S 86 St 487-0023-003 C-2, RB RB   14 2317 S 85 St 487-0028-001 C-2, RB RB   15 8516 W Lincoln Ave 478-0493-001 C-2, RB RB   16 2316 S 85 St 487-0003-003 C-2, RB RB   17 8416-18 W Lincoln Ave 478-0490-000 C-2, RB C-2   18 2237-39 S 84 St 478-0492-000 C-2, RB C-2   19 2315 S 84 St 487-0004-001 C-2, RB RB   20 2316 S 84 St 487-0004-001 C-2, RB RB   20 2316 S 84 St 488-0373-001 C-2, RB RB   21 2319-21 S 83 St 488-0352-000 C-2, RB RB   22 2312 S 83 St 488-0345-000 C-2, RB RB   23 2322-24 S 83 St 488-0344-001 C-2, RB RB   24 2321 S 82 St 488-0344-001 C-2, RB RB   25 2318-20 S 82 St 488-0242-001 C-2, RB RB   26 2317 S 81 St 488-0242-001 C-2, RB RB   27 2234 S 81 St 488-0261-000 C-2, RB RB   28 2316 S 81 St 488-0261-000 C-2, RB RB   29 2237 S 80 St 477-0614-000 C-2, RB RB   29 2237 S 80 St 477-0614-000 C-2, RB RB   30 2323 S 80 St 477-0595-000 C-2, RB RB   31 2240 S 80 St 477-0595-000 C-2, RB RB   32 2233 S 79 St 477-0596-000 C-2, RB RB   33 2240 S 79 St 477-0576-000 C-2, RB RB   34 2241 S 78 St 477-0576-000 C-2, RB RB   35 2236 S 78 St 477-0579-001 C-2, RB RB   36 2240 S 78 ST 477-0576-000 C-2, RB RB   37 7726 W Lincoln Ave 477-0554-000 C-2, RB RB   38 7718 W Lincoln Ave 477-0553-000 C-2, RB RB   39 2233-35 S 77 St 477-0550-000 C-2, RB RB   40 22315 S 77 St 488-0025-000 C-2, RB RB   41 2232 S 77 St 488-0025-000 C-2, RB RB   42 2316 S 78 St 477-0550-001 C-2, RB RB   43 2255-57 S 76 St 477-0550-000 C-2, RB RB   44 2316 S 77 St 488-0025-000 C-2, RB RB   45 2256 S 76 St 476-0660-000 C-2, RB RB   46 2256 S 76 St 476-0660-000 C-2, RB RB   47 2256 S 76 St 476-0660-000 C-2, RB RB   48 2256 S 76 St 476-0660-000 C-2, RB RB   48 2256 S 76 St 476-0660-000 C-2, RB RB   48 2255-57 S 76 St 477-05000 C-2, RB RB   48 2255-57 S 76 St 477-05000 C-2, RB RB   48 2255-57 S 76 St 477-05000 C-2, RB RB   48 2255-57 S 76 St 477-05000 C-2, RB RB   48 2255-57 S 76 St 477-05000 C-2, RB RB   48 2255-57 S 76 St 477-05000 C-2, RB RB   48 2255-57 S 76 St 477-05000 C-2, RB RB   48 2255-57 S 76	10	8723 W Lincoln Ave	487-0013-000	C-2, RB	C-2
13	11	8717 W Lincoln Ave	487-0014-000	C-2, RB	C-2
14       2317 S 85 St       487-0028-001       C-2, RB       RB         15       8516 W Lincoln Ave       478-0493-001       C-2, RB       RC         16       2316 S 85 St       487-0003-003       C-2, RB       RB         17       8416-18 W Lincoln Ave       478-0490-000       C-2, RB       C-2         18       2237-39 S 84 St       478-0492-000       C-2, RB       C-2         19       2315 S 84 St       487-0004-001       C-2, RB       RB         20       2316 S 84 St       488-0352-000       C-2, RB       RB         21       2319-21 S 83 St       488-0345-000       C-2, RB       RB         22       2312 S 83 St       488-0345-000       C-2, RB       RB         23       2322-24 S 83 St       488-0344-001       C-2, RB       RB         24       2321 S 82 St       488-0327-000       C-2, RB       RB         25       2318-20 S 82 St       488-0261-000       C-2, RB       RB         26       2317 S 81 St       488-0218-000       C-2, RB       RB         27       2234 S 81 St       477-0614-000       C-2, RB       RB         28       2316 S 81 St       477-05900       C-2, RB       RB <td>12</td> <td>87** W Lincoln Ave</td> <td>487-0017-001</td> <td>C-2, RB</td> <td>C-2</td>	12	87** W Lincoln Ave	487-0017-001	C-2, RB	C-2
15         8516 W Lincoln Ave         478-0493-001         C-2, RB         RB           16         2316 S 85 St         487-0003-003         C-2, RB         RB           17         8416-18 W Lincoln Ave         478-0490-000         C-2, RB         C-2           18         2237-39 S 84 St         478-0492-000         C-2, RB         C-2           19         2315 S 84 St         487-0004-001         C-2, RB         RB           20         2316 S 84 St         488-0373-001         C-2, RB         RB           21         2319-21 S 83 St         488-0352-000         C-2, RB         RB           21         2319-21 S 83 St         488-0345-000         C-2, RB         RB           23         2322-24 S 83 St         488-0344-001         C-2, RB         RB           23         2322-24 S 83 St         488-0344-001         C-2, RB         RB           24         2321 S 82 St         488-0341-000         C-2, RB         RB           25         2318-20 S 82 St         488-0241-000         C-2, RB         RB           26         2317 S 81 St         477-0614-000         C-2, RB         RB           27         2234 S 80 St         477-05900         C-2, RB         RB </td <td>13</td> <td>2319 S 86 St</td> <td>487-0023-003</td> <td>C-2, RB</td> <td>RB</td>	13	2319 S 86 St	487-0023-003	C-2, RB	RB
16       2316 S 85 St       487-0003-003       C-2, RB       RB         17       8416-18 W Lincoln Ave       478-0490-000       C-2, RB       C-2         18       2237-39 S 84 St       478-0492-000       C-2, RB       C-2         19       2315 S 84 St       487-0004-001       C-2, RB       RB         20       2316 S 84 St       488-0373-001       C-2, RB       RB         21       2319-21 S 83 St       488-0352-000       C-2, RB       RB         22       2312 S 83 St       488-0345-000       C-2, RB       RB         23       2322-24 S 83 St       488-0344-001       C-2, RB       RB         24       2321 S 82 St       488-0344-001       C-2, RB       RB         25       2318-20 S 82 St       488-0242-001       C-2, RB       RB         26       2317 S 81 St       488-0218-000       C-2, RB       RB         27       2234 S 81 St       488-0218-000       C-2, RB       RB         28       2316 S 81 St       477-0614-000       C-2, RB       RB         30       2323 S 80 St       477-0595-000       C-2, RB       RB         31       2240 S 79 St       477-0599-001       C-2, RB       RB	14	2317 S 85 St	487-0028-001	C-2, RB	RB
17       8416-18 W Lincoln Ave       478-0490-000       C-2, RB       C-2         18       2237-39 S 84 St       478-0492-000       C-2, RB       C-2         19       2315 S 84 St       487-0004-001       C-2, RB       RB         20       2316 S 84 St       488-0373-001       C-2, RB       RB         21       2319-21 S 83 St       488-0352-000       C-2, RB       RB         22       2312 S 83 St       488-0345-000       C-2, RB       RB         23       2322-24 S 83 St       488-0345-000       C-2, RB       RB         24       2321 S 82 St       488-0327-000       C-2, RB       RB         25       2318-20 S 82 St       488-0221-000       C-2, RB       RB         26       2317 S 81 St       488-0221-000       C-2, RB       RB         27       2234 S 81 St       477-0614-000       C-2, RB       RB         28       2316 S 81 St       477-0510-000       C-2, RB       RB         30       2323 S 80 St       477-0595-000       C-2, RB       RB         31       2240 S 80 St       477-0595-000       C-2, RB       RB         32       2233 S 79 St       477-0570-000       C-2, RB       RB	15	8516 W Lincoln Ave	478-0493-001	C-2, RB	RC
18       2237-39 S 84 St       478-0492-000       C-2, RB       C-2         19       2315 S 84 St       487-0004-001       C-2, RB       RB         20       2316 S 84 St       488-0373-001       C-2, RB       RB         21       2319-21 S 83 St       488-0352-000       C-2, RB       RB         22       2312 S 83 St       488-0345-000       C-2, RB       RB         23       2322-24 S 83 St       488-0344-001       C-2, RB       RB         24       2321 S 82 St       488-0327-000       C-2, RB       RB         25       2318-20 S 82 St       488-0327-000       C-2, RB       RB         26       2317 S 81 St       488-0242-001       C-2, RB       RB         27       2234 S 81 St       488-0261-000       C-2, RB       RB         28       2316 S 81 St       488-0218-000       C-2, RB       RB         29       2237 S 80 St       477-0614-000       C-2, RB       RB         30       2323 S 80 St       477-0595-000       C-2, RB       RB         31       2240 S 80 St       477-0595-000       C-2, RB       RB         32       2233 S 79 St       477-0579-001       C-2, RB       RB	16	2316 S 85 St	487-0003-003	C-2, RB	RB
18       2237-39 S 84 St       478-0492-000       C-2, RB       C-2         19       2315 S 84 St       487-0004-001       C-2, RB       RB         20       2316 S 84 St       488-0373-001       C-2, RB       RB         21       2319-21 S 83 St       488-0352-000       C-2, RB       RB         22       2312 S 83 St       488-0345-000       C-2, RB       RB         23       2322-24 S 83 St       488-0347-000       C-2, RB       RB         24       2321 S 82 St       488-0327-000       C-2, RB       RB         25       2318-20 S 82 St       488-0242-001       C-2, RB       RB         26       2317 S 81 St       488-0261-000       C-2, RB       RB         27       2234 S 81 St       488-0218-000       C-2, RB       RB         28       2316 S 81 St       488-0218-000       C-2, RB       RB         29       2237 S 80 St       477-0610-000       C-2, RB       RB         30       2323 S 80 St       477-0595-000       C-2, RB       RB         31       2240 S 80 St       477-0595-000       C-2, RB       RB         32       2233 S 79 St       477-0576-000       C-2, RB       RB	17	8416-18 W Lincoln Ave	478-0490-000	C-2, RB	C-2
20	18	2237-39 S 84 St	478-0492-000		C-2
21	19	2315 S 84 St	487-0004-001	C-2, RB	RB
22       2312 S 83 St       488-0345-000       C-2, RB       RB         23       2322-24 S 83 St       488-0344-001       C-2, RB       RB         24       2321 S 82 St       488-0327-000       C-2, RB       RB         25       2318-20 S 82 St       488-0242-001       C-2, RB       RB         26       2317 S 81 St       488-0242-000       C-2, RB       RB         27       2234 S 81 St       477-0614-000       C-2, RB       RB         28       2316 S 81 St       488-0218-000       C-2, RB       RB         29       2237 S 80 St       477-0610-000       C-2, RB       RB         30       2323 S 80 St       477-0836-000       C-2, RB       RB         31       2240 S 80 St       477-0595-000       C-2, RB       RB         32       2233 S 79 St       477-0591-000       C-2, RB       RB         33       2240 S 79 St       477-0579-001       C-2, RB       RB         34       2241 S 78 St       477-0557-000       C-2, RB       RB         35       2236 S 78 St       477-0556-000       C-2, RB       RB         36       2240 S 78 ST       477-0550-001       C-2, RB       RB <td< td=""><td>20</td><td>2316 S 84 St</td><td>488-0373-001</td><td>C-2, RB</td><td>RB</td></td<>	20	2316 S 84 St	488-0373-001	C-2, RB	RB
23       2322-24 S 83 St       488-0344-001       C-2, RB       RB         24       2321 S 82 St       488-0327-000       C-2, RB       RB         25       2318-20 S 82 St       488-0242-001       C-2, RB       RB         26       2317 S 81 St       488-0261-000       C-2, RB       RB         27       2234 S 81 St       477-0614-000       C-2, RB       RB         28       2316 S 81 St       488-0218-000       C-2, RB       RB         29       2237 S 80 St       477-0610-000       C-2, RB       RB         30       2323 S 80 St       477-0595-000       C-2, RB       RB         31       2240 S 80 St       477-0595-000       C-2, RB       RB         32       2233 S 79 St       477-0591-000       C-2, RB       RB         33       2240 S 79 St       477-0579-001       C-2, RB       RB         34       2241 S 78 St       477-0576-000       C-2, RB       RB         35       2236 S 78 St       477-0556-000       C-2, RB       RB         36       2240 S 77 St       477-0550-001       C-2, RB       RB         37       7726 W Lincoln Ave       477-0550-001       C-2, RB       RB	21	2319-21 S 83 St	488-0352-000	C-2, RB	RB
24       2321 S 82 St       488-0327-000       C-2, RB       RB         25       2318-20 S 82 St       488-0242-001       C-2, RB       RB         26       2317 S 81 St       488-0261-000       C-2, RB       RB         27       2234 S 81 St       477-0614-000       C-2, RB       RB         28       2316 S 81 St       488-0218-000       C-2, RB       RB         29       2237 S 80 St       477-0610-000       C-2, RB       RB         30       2323 S 80 St       477-0595-000       C-2, RB       RB         31       2240 S 80 St       477-0595-000       C-2, RB       RB         32       2233 S 79 St       477-0591-000       C-2, RB       RB         33       2240 S 79 St       477-0576-000       C-2, RB       RB         34       2241 S 78 St       477-0576-000       C-2, RB       RB         35       2236 S 78 St       477-0556-000       C-2, RB       RB         36       2240 S 78 ST       477-0554-000       C-2, RB       RB         37       7726 W Lincoln Ave       477-0550-001       C-2, RB       RB         39       2233-35 S 77 St       477-0550-001       C-2, RB       RB	22	2312 S 83 St	488-0345-000	C-2, RB	RB
25       2318-20 S 82 St       488-0242-001       C-2, RB       RB         26       2317 S 81 St       488-0261-000       C-2, RB       RB         27       2234 S 81 St       477-0614-000       C-2, RB       RB         28       2316 S 81 St       488-0218-000       C-2, RB       RB         29       2237 S 80 St       477-0610-000       C-2, RB       RB         30       2323 S 80 St       477-0836-000       C-2, RB       RB         31       2240 S 80 St       477-0595-000       C-2, RB       RB         32       2233 S 79 St       477-0591-000       C-2, RB       RB         33       2240 S 79 St       477-0579-001       C-2, RB       RB         34       2241 S 78 St       477-0576-000       C-2, RB       RB         35       2236 S 78 St       477-0557-000       C-2, RB       RB         36       2240 S 78 ST       477-0554-000       C-2, RB       RB         37       7726 W Lincoln Ave       477-0553-000       C-2, RB       RB         39       2233-35 S 77 St       477-0550-001       C-2, RB       RB         40       2317 S 77 St       488-0046-000       C-2, RB       RB	23	2322-24 S 83 St	488-0344-001	C-2, RB	RB
26       2317 S 81 St       488-0261-000       C-2, RB       RB         27       2234 S 81 St       477-0614-000       C-2, RB       RB         28       2316 S 81 St       488-0218-000       C-2, RB       RB         29       2237 S 80 St       477-0610-000       C-2, RB       RB         30       2323 S 80 St       477-0836-000       C-2, RB       RB         31       2240 S 80 St       477-0595-000       C-2, RB       RB         32       2233 S 79 St       477-0591-000       C-2, RB       RB         33       2240 S 79 St       477-0579-001       C-2, RB       RB         34       2241 S 78 St       477-0576-000       C-2, RB       RB         35       2236 S 78 St       477-0557-000       C-2, RB       RB         36       2240 S 78 ST       477-0556-000       C-2, RB       RB         37       7726 W Lincoln Ave       477-0554-000       C-2, RB       RB         38       7718 W Lincoln Ave       477-0550-001       C-2, RB       RB         40       2317 S 77 St       488-0046-000       C-2, RB       RB         41       2232 S 77 St       477-0540-000       C-2, RB       RB	24	2321 S 82 St	488-0327-000	C-2, RB	RB
27       2234 S 81 St       477-0614-000       C-2, RB       RB         28       2316 S 81 St       488-0218-000       C-2, RB       RB         29       2237 S 80 St       477-0610-000       C-2, RB       RB         30       2323 S 80 St       477-0836-000       C-2, RB       RB         31       2240 S 80 St       477-0595-000       C-2, RB       RB         32       2233 S 79 St       477-0591-000       C-2, RB       RB         33       2240 S 79 St       477-0579-001       C-2, RB       RB         34       2241 S 78 St       477-0576-000       C-2, RB       RB         35       2236 S 78 St       477-0557-000       C-2, RB       RB         36       2240 S 78 ST       477-0556-000       C-2, RB       RB         37       7726 W Lincoln Ave       477-0554-000       C-2, RB       RB         38       7718 W Lincoln Ave       477-0550-001       C-2, RB       RB         40       2317 S 77 St       488-0046-000       C-2, RB       RB         41       2232 S 77 St       477-0540-000       C-2, RB       RB         42       2316 S 77 St       488-0025-000       C-2, RB       RB	25	2318-20 S 82 St	488-0242-001	C-2, RB	RB
28       2316 S 81 St       488-0218-000       C-2, RB       RB         29       2237 S 80 St       477-0610-000       C-2, RB       RB         30       2323 S 80 St       477-0836-000       C-2, RB       RB         31       2240 S 80 St       477-0595-000       C-2, RB       RB         32       2233 S 79 St       477-0591-000       C-2, RB       RB         33       2240 S 79 St       477-0579-001       C-2, RB       RB         34       2241 S 78 St       477-0576-000       C-2, RB       RB         35       2236 S 78 St       477-0557-000       C-2, RB       RB         36       2240 S 78 ST       477-0556-000       C-2, RB       RB         37       7726 W Lincoln Ave       477-0554-000       C-2, RB       RB         38       7718 W Lincoln Ave       477-0553-000       C-2, RB       RB         39       2233-35 S 77 St       477-0550-001       C-2, RB       RB         40       2317 S 77 St       488-0046-000       C-2, RB       RB         41       2232 S 77 St       477-0540-000       C-2, RB       RB         42       2316 S 77 St       488-0025-000       C-2, RB       RB	26	2317 S 81 St	488-0261-000	C-2, RB	RB
29       2237 S 80 St       477-0610-000       C-2, RB       RB         30       2323 S 80 St       477-0836-000       C-2, RB       RB         31       2240 S 80 St       477-0595-000       C-2, RB       RB         32       2233 S 79 St       477-0591-000       C-2, RB       RB         33       2240 S 79 St       477-0579-001       C-2, RB       RB         34       2241 S 78 St       477-0576-000       C-2, RB       RB         35       2236 S 78 St       477-0557-000       C-2, RB       RB         36       2240 S 78 ST       477-0556-000       C-2, RB       RB         37       7726 W Lincoln Ave       477-0554-000       C-2, RB       RB         38       7718 W Lincoln Ave       477-0553-000       C-2, RB       RB         40       2317 S 77 St       488-0046-000       C-2, RB       RB         41       2232 S 77 St       477-0540-000       C-2, RB       RB         42       2316 S 77 St       488-0025-000       C-2, RB       RB         43       2255-57 S 76 St       477-0820-000       C-2, RB       RB         44       2315 S 76 St       476-0660-000       C-2, RB       RB <td>27</td> <td>2234 S 81 St</td> <td>477-0614-000</td> <td>C-2, RB</td> <td>RB</td>	27	2234 S 81 St	477-0614-000	C-2, RB	RB
30	28	2316 S 81 St	488-0218-000	C-2, RB	RB
31       2240 S 80 St       477-0595-000       C-2, RB       RB         32       2233 S 79 St       477-0591-000       C-2, RB       RB         33       2240 S 79 St       477-0579-001       C-2, RB       RB         34       2241 S 78 St       477-0576-000       C-2, RB       RB         35       2236 S 78 St       477-0557-000       C-2, RB       RB         36       2240 S 78 ST       477-0556-000       C-2, RB       RB         37       7726 W Lincoln Ave       477-0554-000       C-2, RB       RB         38       7718 W Lincoln Ave       477-0553-000       C-2, RB       RB         39       2233-35 S 77 St       477-0550-001       C-2, RB       RB         40       2317 S 77 St       488-0046-000       C-2, RB       RB         41       2232 S 77 St       477-0540-000       C-2, RB       RB         42       2316 S 77 St       488-0025-000       C-2, RB       RB         43       2255-57 S 76 St       477-0820-000       C-2, RB       RB         44       2315 S 76 St       488-0002-003       C-2, RB       RB         45       2256 S 76 St       476-0660-000       C-2, RB       RB <td>29</td> <td>2237 S 80 St</td> <td>477-0610-000</td> <td>C-2, RB</td> <td>RB</td>	29	2237 S 80 St	477-0610-000	C-2, RB	RB
32       2233 S 79 St       477-0591-000       C-2, RB       RB         33       2240 S 79 St       477-0579-001       C-2, RB       RB         34       2241 S 78 St       477-0576-000       C-2, RB       RB         35       2236 S 78 St       477-0557-000       C-2, RB       RB         36       2240 S 78 ST       477-0556-000       C-2, RB       RB         37       7726 W Lincoln Ave       477-0554-000       C-2, RB       RB         38       7718 W Lincoln Ave       477-0553-000       C-2, RB       RB         39       2233-35 S 77 St       477-0550-001       C-2, RB       RB         40       2317 S 77 St       488-0046-000       C-2, RB       RB         41       2232 S 77 St       477-0540-000       C-2, RB       RB         42       2316 S 77 St       488-0025-000       C-2, RB       RB         43       2255-57 S 76 St       477-0820-000       C-2, RB       RB         44       2315 S 76 St       488-0002-003       C-2, RB       RB         45       2256 S 76 St       476-0660-000       C-2, RB       RB	30	2323 S 80 St	477-0836-000	C-2, RB	RB
33	31	2240 S 80 St	477-0595-000	C-2, RB	RB
34       2241 S 78 St       477-0576-000       C-2, RB       RB         35       2236 S 78 St       477-0557-000       C-2, RB       RB         36       2240 S 78 ST       477-0556-000       C-2, RB       RB         37       7726 W Lincoln Ave       477-0554-000       C-2, RB       RB         38       7718 W Lincoln Ave       477-0553-000       C-2, RB       RB         39       2233-35 S 77 St       477-0550-001       C-2, RB       RB         40       2317 S 77 St       488-0046-000       C-2, RB       RB         41       2232 S 77 St       477-0540-000       C-2, RB       RB         42       2316 S 77 St       488-0025-000       C-2, RB       RB         43       2255-57 S 76 St       477-0820-000       C-2, RB       RB         44       2315 S 76 St       488-0002-003       C-2, RB       RB         44       2315 S 76 St       476-0660-000       C-2, RB       RB	32	2233 S 79 St	477-0591-000	C-2, RB	RB
35       2236 S 78 St       477-0557-000       C-2, RB       RB         36       2240 S 78 ST       477-0556-000       C-2, RB       RB         37       7726 W Lincoln Ave       477-0554-000       C-2, RB       RB         38       7718 W Lincoln Ave       477-0553-000       C-2, RB       RB         39       2233-35 S 77 St       477-0550-001       C-2, RB       RB         40       2317 S 77 St       488-0046-000       C-2, RB       RB         41       2232 S 77 St       477-0540-000       C-2, RB       RB         42       2316 S 77 St       488-0025-000       C-2, RB       RB         43       2255-57 S 76 St       477-0820-000       C-2, RB       RB         44       2315 S 76 St       488-0002-003       C-2, RB       C-2         45       2256 S 76 St       476-0660-000       C-2, RB       RB	33	2240 S 79 St	477-0579-001	C-2, RB	RB
36       2240 S 78 ST       477-0556-000       C-2, RB       RB         37       7726 W Lincoln Ave       477-0554-000       C-2, RB       RB         38       7718 W Lincoln Ave       477-0553-000       C-2, RB       RB         39       2233-35 S 77 St       477-0550-001       C-2, RB       RB         40       2317 S 77 St       488-0046-000       C-2, RB       RB         41       2232 S 77 St       477-0540-000       C-2, RB       RB         42       2316 S 77 St       488-0025-000       C-2, RB       RB         43       2255-57 S 76 St       477-0820-000       C-2, RB       RB         44       2315 S 76 St       488-0002-003       C-2, RB       C-2         45       2256 S 76 St       476-0660-000       C-2, RB       RB	34	2241 S 78 St	477-0576-000	C-2, RB	RB
37       7726 W Lincoln Ave       477-0554-000       C-2, RB       RB         38       7718 W Lincoln Ave       477-0553-000       C-2, RB       RB         39       2233-35 S 77 St       477-0550-001       C-2, RB       RB         40       2317 S 77 St       488-0046-000       C-2, RB       RB         41       2232 S 77 St       477-0540-000       C-2, RB       RB         42       2316 S 77 St       488-0025-000       C-2, RB       RB         43       2255-57 S 76 St       477-0820-000       C-2, RB       RB         44       2315 S 76 St       488-0002-003       C-2, RB       C-2         45       2256 S 76 St       476-0660-000       C-2, RB       RB	35	2236 S 78 St	477-0557-000	C-2, RB	RB
38       7718 W Lincoln Ave       477-0553-000       C-2, RB       RB         39       2233-35 S 77 St       477-0550-001       C-2, RB       RB         40       2317 S 77 St       488-0046-000       C-2, RB       RB         41       2232 S 77 St       477-0540-000       C-2, RB       RB         42       2316 S 77 St       488-0025-000       C-2, RB       RB         43       2255-57 S 76 St       477-0820-000       C-2, RB       RB         44       2315 S 76 St       488-0002-003       C-2, RB       C-2         45       2256 S 76 St       476-0660-000       C-2, RB       RB	36	2240 S 78 ST	477-0556-000	C-2, RB	RB
39	37	7726 W Lincoln Ave	477-0554-000	C-2, RB	RB
40       2317 S 77 St       488-0046-000       C-2, RB       RB         41       2232 S 77 St       477-0540-000       C-2, RB       RB         42       2316 S 77 St       488-0025-000       C-2, RB       RB         43       2255-57 S 76 St       477-0820-000       C-2, RB       RB         44       2315 S 76 St       488-0002-003       C-2, RB       C-2         45       2256 S 76 St       476-0660-000       C-2, RB       RB	38	7718 W Lincoln Ave	477-0553-000	C-2, RB	RB
41       2232 S 77 St       477-0540-000       C-2, RB       RB         42       2316 S 77 St       488-0025-000       C-2, RB       RB         43       2255-57 S 76 St       477-0820-000       C-2, RB       RB         44       2315 S 76 St       488-0002-003       C-2, RB       C-2         45       2256 S 76 St       476-0660-000       C-2, RB       RB	39	2233-35 S 77 St	477-0550-001	C-2, RB	RB
42       2316 S 77 St       488-0025-000       C-2, RB       RB         43       2255-57 S 76 St       477-0820-000       C-2, RB       RB         44       2315 S 76 St       488-0002-003       C-2, RB       C-2         45       2256 S 76 St       476-0660-000       C-2, RB       RB	40	2317 S 77 St	488-0046-000	C-2, RB	RB
43       2255-57 S 76 St       477-0820-000       C-2, RB       RB         44       2315 S 76 St       488-0002-003       C-2, RB       C-2         45       2256 S 76 St       476-0660-000       C-2, RB       RB	41	2232 S 77 St	477-0540-000	C-2, RB	RB
44 2315 S 76 St 488-0002-003 C-2, RB C-2 45 2256 S 76 St 476-0660-000 C-2, RB RB	42	2316 S 77 St	488-0025-000	C-2, RB	RB
45 2256 S 76 St 476-0660-000 C-2, RB RB	43	2255-57 S 76 St	477-0820-000	C-2, RB	RB
· ·	44	2315 S 76 St	488-0002-003	C-2, RB	C-2
46 7530 W Lincoln Ave 476-0659-000 C-2, RB C-2			476-0660-000		
	46	7530 W Lincoln Ave	476-0659-000	C-2, RB	C-2


Map ID	Address	Taxkey	<b>Existing Zoning</b>	Proposed Zoning
47	2316 S 76 St	489-0361-001	C-2, RB	RB
48	2257 S 75 St	476-0655-000	C-2, RB	RB
49	2321 S 75 St	489-0335-000	C-2, RB	RB
50	2318 S 75 St	489-0330-000	C-2, RB	RB
51	2319 S 74 St	489-0307-000	C-2, RB	RB
52	2318 S 74 St	489-0299-000	C-2, RB	RB
53	2323 S 73 St	489-0278-000	C-2, RB	RB
54	2318 S 73 St	489-0270-002	C-2, RB	RB
55	2319 S 72 St	489-0246-000	C-2, RB	RB
EG	2307-2353 S 60 St & 6021-	490-0001-001		RC
56	6023 W Lincoln Ave	490-0001-001	C-2, RB	RC
57	5923 W Lincoln Ave	491-0148-000	C-2, RB	C-2
58	5909 W Lincoln Ave	491-0147-000	C-2, RB	C-2
59	5330 W Lincoln Ave	474-0012-000	C-2	M-1
60	5318 W Lincoln Ave	474-0011-001	M-1, C-2	M-1
61	5300 W Lincoln Ave	474-0010-002	M-1, C-2	M-1
62	52** W Lincoln Ave	474-0010-005	C-2	M-1
63	5132-5202 W Lincoln Ave	474-0008-003	M-1, C-2	M-1
64	5000-16 W Lincoln Ave	474-0007-003	M-1, C-2	M-1







# 59-6000 Block W.LINCOLNAVE. 57 58 18 ONZO 8





Tuesday, October 18, 2022 7:00 p.m.

WASA Properties LLC 2664 E Henry Ave Cudahy, WI 53110

NOTICE IS HEREBY GIVEN that the Common Council of the City of West Allis will conduct a public hearing on Tuesday October 18, 2022, at 7:00 P.M., or soon thereafter in the Common Council Chambers of West Allis City Hall, 7525 W. Greenfield Avenue, West Allis, Wisconsin on the:

Ordinance to amend section 19.01, the Official West Allis Zoning Map, for certain properties along the W. Lincoln Ave. corridor in alignment with the 2040 Comprehensive Plan.

Additional project information, comments or questions or concerns can be addressed by emailing planning@westalliswi.gov or calling 414-302-8460.

You may express your opinion in writing to the <u>clerk@westalliswi.gov</u>, prior to the meeting, or in person at the public hearing at the above date, time and location.

Dated at West Allis, Wisconsin, this September 16 City Clerk PUBLISH: September 23, 2022 and September 30, 2022 O-2022-0145

#### NONDISCRIMINATION STATEMENT

The City of West Allis does not discriminate against individuals on the basis of race, color, religion, age, marital or veterans' status, sex, national origin, disability or any other legally protected status in the admission or access to, or treatment or employment in, its services, programs or activities.

#### AMERICANS WITH DISABILITIES ACT NOTICE

Upon reasonable notice, the City will furnish appropriate auxiliary aids and services, when necessary, to afford individuals with disabilities an equal opportunity to participate in and enjoy benefits of a service, program or activity provided by the City.

#### LIMITED ENGLISH PROFICIENCY STATEMENT



RE: Ordinance to amend section 19.01, the Official West Allis Zoning Map, for certain properties along the W. Lincoln Ave. corridor in alignment with the 2040 Comprehensive Plan

Dear property owner,

This letter is an invitation to attend the public hearing regarding rezoning properties along the Lincoln Ave corridor. Your property has been identified as a potential candidate for rezoning by the City of West Allis Common Council.

Most proposed rezonings will change a property's zoning from "split" (ex: C-2 commercial and RB residential) to the most appropriate district of the two. Properties directly along Lincoln Ave will typically be adjusted to solely a commercial district while properties that are not directly along Lincoln Ave will typically be adjusted to a residential-only district.

The proposed zoning changes are intended to:

- 1. Eliminate split zoning (where a single property is in multiple zoning districts) to avoid confusion
- 2. Align the corridor's zoning with the 2040 Comprehensive Plan and Future Land Use Map
- 3. Encourage more organized and consistent development
- 4. Guide future development towards the City's vision of a vibrant, active, commercial and residential mixed-use corridor

#### What this means for you

Zoning districts determine what uses are allowed and how a given property can be built upon. In most cases, rezoned properties will be unaffected. If rezoned, any existing uses will be allowed to continue to operate. Rezoning may impact what a property can be used for in the future and how new structures on the property can be built.

#### **Public Meeting Information**

Location: City Hall, 7525 W. Greenfield Ave.

**Date:** Tuesday, October 18

**Time:** 7:00 pm


If you have questions, please contact the Planning & Zoning office at <u>planning@westalliswi.gov</u>, or by calling Steve Schaer at (414) 302-8466 or Zac Roder at (414) 302-8465.

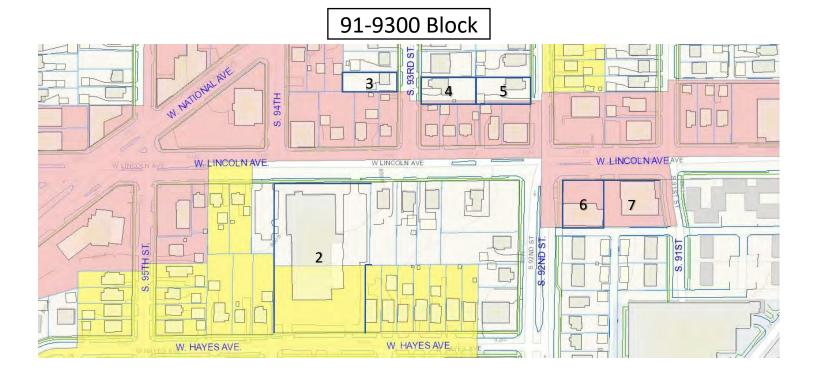
Steven J. Schaer, AICP


Manager, Planning & Zoning Office

11601 W Lincoln Ave - 2606-10 S 117 St	Map ID	Address	Taxkey	Existing Zoning	
2005-105 T17 ST 2 9333 W Lincoln Ave 486-0012-001 RA-3, RC C-2 3 2213 S 93 St 479-0775-000 C-2, RB RB 4 2214 S 93 St 479-0802-000 C-2, RB RB 5 2215 S 92 St 479-096-000 C-2, RB RB 6 9121-27 W Lincoln Ave 487-0091-000 C-2, RB C-2 7 9105 W Lincoln Ave 487-0091-000 C-2, RB C-2 8 8733 W Lincoln Ave 487-0011-000 C-2, RB C-2 9 8727 W Lincoln Ave 487-0012-000 C-2, RB C-2 10 8723 W Lincoln Ave 487-0013-000 C-2, RB C-2 11 8717 W Lincoln Ave 487-0013-000 C-2, RB C-2 12 87** W Lincoln Ave 487-0017-001 C-2, RB C-2 13 2319 S 86 St 487-0023-003 C-2, RB RB 14 2317 S 85 St 487-0023-003 C-2, RB RB 15 8516 W Lincoln Ave 478-0493-001 C-2, RB RB 16 2316 S 85 St 487-003-003 C-2, RB RB 17 8416-18 W Lincoln Ave 478-0490-000 C-2, RB RB 18 2237-39 S 84 St 478-0492-000 C-2, RB RB 20 2316 S 84 St 487-0024-000 C-2, RB RB 21 2319-21 S 83 St 488-0352-000 C-2, RB RB 22 2312 S 83 St 488-0352-000 C-2, RB RB 23 2322-24 S 83 St 488-0352-000 C-2, RB RB 24 2321 S 82 St 488-0327-000 C-2, RB RB 25 2318-20 S 82 St 488-0345-000 C-2, RB RB 26 2317 S 81 St 488-0344-001 C-2, RB RB 27 2234 S 81 St 488-034-000 C-2, RB RB 28 2316 S 81 St 488-034-000 C-2, RB RB 29 2237 S 80 St 488-034-000 C-2, RB RB 20 2316 S 84 St 488-034-000 C-2, RB RB 21 2319-21 S 83 St 488-034-000 C-2, RB RB 24 2321 S 82 St 488-0327-000 C-2, RB RB 25 2318-20 S 82 St 488-0327-000 C-2, RB RB 26 2317 S 81 St 488-034-000 C-2, RB RB 27 2234 S 81 St 488-034-000 C-2, RB RB 28 236 S 81 St 488-034-000 C-2, RB RB 29 2237 S 80 St 477-0614-000 C-2, RB RB 30 2232 S 80 St 477-0636-000 C-2, RB RB 31 2240 S 80 St 477-0656-000 C-2, RB RB 32 2233 S 79 St 477-0559-000 C-2, RB RB 33 2240 S 78 St 477-0559-000 C-2, RB RB 34 2241 S 78 St 477-0559-000 C-2, RB RB 35 2236 S 78 St 477-0550-001 C-2, RB RB 36 2240 S 78 ST 477-0550-000 C-2, RB RB 37 7726 W Lincoln Ave 477-0550-000 C-2, RB RB 38 7718 W Lincoln Ave 477-0550-000 C-2, RB RB 39 2233-35 S 77 St 477-0550-000 C-2, RB RB 31 2240 S 78 St 477-0550-000 C-2, RB RB 31 2240 S 76 St 477-0550-000 C-2, RB RB 31 2255-57 S 76 St 477-0560-000 C-2, RB RB 34 2255-57 S 76 St	1	11601 W Lincoln Ave -	183 0000 003		PC
3	ı	2606-10 S 117 St	403-9999-002	NA-1, NA-3, NO	NO
4         2214 S 93 St         479-0802-000         C-2, RB         RB           5         2215 S 92 St         479-0796-000         C-2, RB         C-2           6         9121-27 W Lincoln Ave         487-0091-000         C-2, RB         C-2           7         9105 W Lincoln Ave         487-0011-000         C-2, RB         C-2           8         8733 W Lincoln Ave         487-0012-000         C-2, RB         C-2           9         8727 W Lincoln Ave         487-0013-000         C-2, RB         C-2           10         8723 W Lincoln Ave         487-0013-000         C-2, RB         C-2           11         8717 W Lincoln Ave         487-0014-000         C-2, RB         C-2           12         87** W Lincoln Ave         487-0023-003         C-2, RB         C-2           13         2319 S 86 St         487-0028-001         C-2, RB         RB           14         2317 S 85 St         487-0028-001         C-2, RB         RB           15         8516 W Lincoln Ave         478-0493-001         C-2, RB         RB           17         8416-18 W Lincoln Ave         478-0492-000         C-2, RB         RB           17         8416-18 W Lincoln Ave         478-0492-000		9333 W Lincoln Ave	486-0012-001	RA-3, RC	C-2
5         2215 S 92 St         479-0796-000         C-2, RB         RB           6         9121-27 W Lincoln Ave         487-0091-000         C-2, RB         C-2           7         9105 W Lincoln Ave         487-0010-000         C-2, RB         C-2           8         8733 W Lincoln Ave         487-0011-000         C-2, RB         C-2           9         8727 W Lincoln Ave         487-0013-000         C-2, RB         C-2           10         8723 W Lincoln Ave         487-0014-000         C-2, RB         C-2           11         8717 W Lincoln Ave         487-0014-000         C-2, RB         C-2           12         87** W Lincoln Ave         487-0023-003         C-2, RB         C-2           13         2319 S 86 St         487-0028-001         C-2, RB         RB           14         2317 S 85 St         487-0028-001         C-2, RB         RB           15         8516 W Lincoln Ave         478-0493-001         C-2, RB         RC           16         2316 S 85 St         487-0003-003         C-2, RB         RB           17         8416-18 W Lincoln Ave         478-0490-000         C-2, RB         C-2           18         22315 S 84 St         487-0001-000         C-2, RB	3	2213 S 93 St	479-0775-000	C-2, RB	RB
6 9121-27 W Lincoln Ave 487-0091-000 C-2, RB C-2 7 9105 W Lincoln Ave 487-0088-001 C-2, RB C-2 8 8733 W Lincoln Ave 487-0011-000 C-2, RB C-2 9 8727 W Lincoln Ave 487-0012-000 C-2, RB C-2 10 8723 W Lincoln Ave 487-0013-000 C-2, RB C-2 11 8717 W Lincoln Ave 487-0013-000 C-2, RB C-2 12 87** W Lincoln Ave 487-0017-001 C-2, RB C-2 13 2319 S 86 St 487-0023-003 C-2, RB RB 14 2317 S 85 St 487-0023-003 C-2, RB RB 15 8516 W Lincoln Ave 478-0493-001 C-2, RB RB 16 2316 S 85 St 487-003-003 C-2, RB RB 17 8416-18 W Lincoln Ave 478-0493-001 C-2, RB RB 17 8416-18 W Lincoln Ave 478-0490-000 C-2, RB RB 18 2237-39 S 84 St 478-0492-000 C-2, RB RB 20 2316 S 84 St 488-0373-001 C-2, RB RB 21 2319-21 S 83 St 488-0345-000 C-2, RB RB 22 2312 S 83 St 488-0345-000 C-2, RB RB 23 2322-24 S 83 St 488-0345-000 C-2, RB RB 24 2321 S 82 St 488-0344-001 C-2, RB RB 25 2318-20 S 82 St 488-0344-001 C-2, RB RB 26 2317 S 81 St 488-0241-000 C-2, RB RB 27 2234 S 81 St 488-0261-000 C-2, RB RB 28 2316 S 81 St 488-0261-000 C-2, RB RB 29 2237 S 80 St 477-0614-000 C-2, RB RB 29 2237 S 80 St 477-0636-000 C-2, RB RB 30 2323 S 80 St 477-0836-000 C-2, RB RB 31 2240 S 80 St 477-0836-000 C-2, RB RB 32 2233 S 79 St 477-0536-000 C-2, RB RB 33 2240 S 79 St 477-0556-000 C-2, RB RB 34 2241 S 78 St 477-0556-000 C-2, RB RB 35 2236 S 78 St 477-0556-000 C-2, RB RB 36 2240 S 79 St 477-0556-000 C-2, RB RB 37 7726 W Lincoln Ave 477-0554-000 C-2, RB RB 38 7718 W Lincoln Ave 477-0554-000 C-2, RB RB 39 2233-35 S 77 St 477-0550-001 C-2, RB RB 40 2315 S 76 St 477-0560-000 C-2, RB RB 41 2232 S 77 St 477-0560-000 C-2, RB RB 42 2316 S 77 St 488-0025-000 C-2, RB RB 43 2255-57 S 76 St 477-0560-000 C-2, RB RB 44 2315 S 76 St 477-0600-000 C-2, RB RB 45 256 S 76 St 477-0600-000 C-2, RB RB 46 2315 S 76 St 477-0600-000 C-2, RB RB 47 25266 S 76 St 477-0600-000 C-2, RB RB		2214 S 93 St	479-0802-000	C-2, RB	RB
7 9105 W Lincoln Ave 487-0088-001 C-2, RB C-2 8 8733 W Lincoln Ave 487-0011-000 C-2, RB C-2 9 8727 W Lincoln Ave 487-0013-000 C-2, RB C-2 10 8723 W Lincoln Ave 487-0013-000 C-2, RB C-2 11 8717 W Lincoln Ave 487-0013-000 C-2, RB C-2 12 87** W Lincoln Ave 487-0014-000 C-2, RB C-2 13 2319 S 86 St 487-0023-003 C-2, RB RB 14 2317 S 85 St 487-0028-001 C-2, RB RB 15 8516 W Lincoln Ave 478-0493-001 C-2, RB RB 16 2316 S 85 St 487-00208-001 C-2, RB RB 17 8416-18 W Lincoln Ave 478-0490-000 C-2, RB RB 18 2237-39 S 84 St 478-0490-000 C-2, RB RB 19 2315 S 84 St 487-0004-001 C-2, RB RB 20 2316 S 84 St 488-0373-001 C-2, RB RB 21 2319-21 S 83 St 488-0352-000 C-2, RB RB 22 2312 S 83 St 488-0352-000 C-2, RB RB 23 2322-24 S 83 St 488-0344-001 C-2, RB RB 24 2321 S 82 St 488-0344-001 C-2, RB RB 25 2318-20 S 82 St 488-0344-001 C-2, RB RB 26 2317 S 81 St 488-0344-001 C-2, RB RB 27 2234 S 81 St 488-0344-001 C-2, RB RB 28 23 2322-24 S 83 St 488-03404-001 C-2, RB RB 29 2312 S 82 St 488-0342-000 C-2, RB RB 20 2316 S 82 St 488-03404-001 C-2, RB RB 21 2319-21 S 83 St 488-0240-001 C-2, RB RB 22 2312 S 83 St 488-0344-001 C-2, RB RB 23 2322-24 S 83 St 488-0344-001 C-2, RB RB 24 2321 S 82 St 488-0344-001 C-2, RB RB 25 2318-20 S 82 St 488-0240-001 C-2, RB RB 26 2317 S 81 St 488-0240-001 C-2, RB RB 27 2234 S 81 St 488-0240-000 C-2, RB RB 28 2316 S 81 St 488-0240-000 C-2, RB RB 30 2323 S 80 St 477-0614-000 C-2, RB RB 31 2240 S 80 St 477-0595-000 C-2, RB RB 32 2233 S 80 St 477-0595-000 C-2, RB RB 33 2240 S 79 St 477-0595-000 C-2, RB RB 34 2241 S 78 St 477-0557-000 C-2, RB RB 35 2236 S 78 St 477-0557-000 C-2, RB RB 36 2240 S 78 ST 477-0556-000 C-2, RB RB 37 7726 W Lincoln Ave 477-0553-000 C-2, RB RB 38 7718 W Lincoln Ave 477-0550-000 C-2, RB RB 39 2233 S 80 St 477-0550-000 C-2, RB RB 40 2315 S 76 St 476-0660-000 C-2, RB RB 41 2232 S 77 St 488-0025-000 C-2, RB RB 42 2316 S 77 St 488-0025-000 C-2, RB RB 43 2255-57 S 76 St 476-0660-000 C-2, RB RB 44 2315 S 76 St 476-0660-000 C-2, RB RB	5	2215 S 92 St	479-0796-000	C-2, RB	RB
8 8733 W Lincoln Ave 487-0011-000 C-2, RB C-2 9 8727 W Lincoln Ave 487-0012-000 C-2, RB C-2 10 8723 W Lincoln Ave 487-0013-000 C-2, RB C-2 11 8717 W Lincoln Ave 487-0014-000 C-2, RB C-2 12 87** W Lincoln Ave 487-0014-001 C-2, RB C-2 13 2319 S 86 St 487-0028-003 C-2, RB RB 14 2317 S 85 St 487-0028-001 C-2, RB RB 15 8516 W Lincoln Ave 478-0493-001 C-2, RB RB 16 2316 S 85 St 487-0028-001 C-2, RB RB 17 8416-18 W Lincoln Ave 478-0493-001 C-2, RB RB 18 C-2 19 2315 S 84 St 487-0003-003 C-2, RB RB 19 2315 S 84 St 487-0004-000 C-2, RB C-2 19 2315 S 84 St 488-0492-000 C-2, RB RB 20 2316 S 84 St 488-0345-000 C-2, RB RB 21 2319-21 S 83 St 488-0345-000 C-2, RB RB 22 2312 S 83 St 488-0344-001 C-2, RB RB 23 2322-24 S 83 St 488-0344-001 C-2, RB RB 24 2321 S 82 St 488-0345-000 C-2, RB RB 25 2318-20 S 82 St 488-0342-000 C-2, RB RB 26 2317 S 81 St 488-0261-000 C-2, RB RB 27 2234 S 81 St 488-0261-000 C-2, RB RB 28 23 18 S 81 St 488-0261-000 C-2, RB RB 29 2237 S 80 St 477-0614-000 C-2, RB RB 30 2323 S 80 St 477-0614-000 C-2, RB RB 31 2240 S 80 St 477-0614-000 C-2, RB RB 32 2233 S 80 St 477-0614-000 C-2, RB RB 33 22240 S 79 St 477-0595-000 C-2, RB RB 34 2241 S 78 St 477-0595-000 C-2, RB RB 35 2236 S 78 St 477-0596-000 C-2, RB RB 36 2240 S 78 ST 477-0559-000 C-2, RB RB 37 7726 W Lincoln Ave 477-0556-000 C-2, RB RB 38 7718 W Lincoln Ave 477-0556-000 C-2, RB RB 39 2233-3 S 87 St 477-0556-000 C-2, RB RB 30 2233 S 77 St 477-0556-000 C-2, RB RB 31 2240 S 78 ST 477-0556-000 C-2, RB RB 32 2231 S 77 St 488-0025-000 C-2, RB RB 34 2241 S 78 St 477-0556-000 C-2, RB RB 35 2236 S 77 St 477-0550-000 C-2, RB RB 36 2236 S 77 St 477-0550-000 C-2, RB RB 37 7726 W Lincoln Ave 477-0550-000 C-2, RB RB 38 7718 W Lincoln Ave 477-0550-000 C-2, RB RB 44 2315 S 76 St 477-0640-000 C-2, RB RB 45 2255-57 S 76 St 477-0660-000 C-2, RB RB 46 2255-57 S 76 St 477-0660-000 C-2, RB RB 47 2255-57 S 76 St 477-0560-000 C-2, RB RB 48 2255-57 S 76 St 478-0020-000 C-2, RB RB 48 2255-57 S 76 St 476-0660-000 C-2, RB RB	6	9121-27 W Lincoln Ave	487-0091-000	C-2, RB	C-2
9 8727 W Lincoln Ave 487-0012-000 C-2, RB C-2 10 8723 W Lincoln Ave 487-0013-000 C-2, RB C-2 11 8717 W Lincoln Ave 487-0014-000 C-2, RB C-2 12 87** W Lincoln Ave 487-0017-001 C-2, RB C-2 13 2319 S 86 St 487-0023-003 C-2, RB RB 14 2317 S 85 St 487-0023-001 C-2, RB RB 15 8516 W Lincoln Ave 478-0493-001 C-2, RB RB 16 2316 S 85 St 487-0003-003 C-2, RB RB 17 8416-18 W Lincoln Ave 478-0493-001 C-2, RB RB 17 8416-18 W Lincoln Ave 478-0490-000 C-2, RB RB 19 2315 S 84 St 487-0004-001 C-2, RB RB 20 2316 S 84 St 488-0373-001 C-2, RB RB 21 2319-21 S 83 St 488-0352-000 C-2, RB RB 22 2312 S 83 St 488-0352-000 C-2, RB RB 23 2322-24 S 83 St 488-0352-000 C-2, RB RB 24 2321 S 82 St 488-0352-000 C-2, RB RB 25 2318-20 S 82 St 488-0327-000 C-2, RB RB 26 2317 S 81 St 488-0327-000 C-2, RB RB 27 2234 S 81 St 488-0327-000 C-2, RB RB 28 2318-20 S 82 St 488-0242-001 C-2, RB RB 29 2237 S 80 St 488-0242-001 C-2, RB RB 20 2316 S 81 St 488-0242-001 C-2, RB RB 21 2319-21 S 83 St 488-0242-001 C-2, RB RB 22 2312 S 83 St 488-0242-001 C-2, RB RB 23 2322-34 S 81 St 488-0240-000 C-2, RB RB 24 2321 S 81 St 488-0240-000 C-2, RB RB 25 2318-20 S 82 St 488-0240-000 C-2, RB RB 26 2317 S 81 St 488-0261-000 C-2, RB RB 27 2234 S 81 St 488-0261-000 C-2, RB RB 28 2316 S 81 St 488-0261-000 C-2, RB RB 29 2237 S 80 St 477-0610-000 C-2, RB RB 30 2323 S 80 St 477-0610-000 C-2, RB RB 31 2240 S 80 St 477-0690-000 C-2, RB RB 32 2223 S 79 St 477-0690-000 C-2, RB RB 33 2240 S 79 St 477-0590-000 C-2, RB RB 34 2241 S 78 St 477-0590-000 C-2, RB RB 35 2236 S 78 St 477-0590-000 C-2, RB RB 36 2240 S 79 St 477-0590-000 C-2, RB RB 37 7726 W Lincoln Ave 477-0550-000 C-2, RB RB 39 2233-S5 S 77 St 477-0550-000 C-2, RB RB 40 2315 S 76 St 478-0600-000 C-2, RB RB 41 2232 S 77 St 477-0560-000 C-2, RB RB 42 2316 S 77 St 477-0560-000 C-2, RB RB 43 2255-57 S 76 St 477-0600-000 C-2, RB RB 44 2315 S 76 St 478-0600-000 C-2, RB RB 44 2315 S 76 St 478-0600-000 C-2, RB RB 45 2256 S 76 St 476-0600-000 C-2, RB RB	7	9105 W Lincoln Ave	487-0088-001	C-2, RB	C-2
10 8723 W Lincoln Ave 487-0013-000 C-2, RB C-2 11 8717 W Lincoln Ave 487-0014-000 C-2, RB C-2 12 87** W Lincoln Ave 487-0017-001 C-2, RB C-2 13 2319 S 86 St 487-0023-003 C-2, RB RB 14 2317 S 85 St 487-0028-001 C-2, RB RB 15 8516 W Lincoln Ave 478-0493-001 C-2, RB RB 16 2316 S 85 St 487-003-003 C-2, RB RB 17 8416-18 W Lincoln Ave 478-0493-001 C-2, RB RB 17 8416-18 W Lincoln Ave 478-0493-000 C-2, RB C-2 18 2237-39 S 84 St 487-0004-000 C-2, RB RB 20 2316 S 84 St 487-0004-001 C-2, RB RB 21 2319-21 S 83 St 488-0352-000 C-2, RB RB 22 2312 S 83 St 488-0352-000 C-2, RB RB 23 2322-24 S 83 St 488-0345-000 C-2, RB RB 24 2321 S 82 St 488-0345-000 C-2, RB RB 25 2318-20 S 82 St 488-0345-000 C-2, RB RB 26 2317 S 81 St 488-0345-000 C-2, RB RB 27 2234 S 81 St 488-034001 C-2, RB RB 28 2316 S 81 St 488-0242-001 C-2, RB RB 29 2237 S 80 St 488-0242-001 C-2, RB RB 20 2316 S 84 St 488-0345-000 C-2, RB RB 21 2339-21 S 83 St 488-0345-000 C-2, RB RB 22 2318-20 S 82 St 488-0242-001 C-2, RB RB 23 2322-24 S 83 St 488-0242-001 C-2, RB RB 24 2321 S 83 St 488-0240-000 C-2, RB RB 25 2318-20 S 82 St 488-0240-000 C-2, RB RB 26 2317 S 81 St 488-0240-000 C-2, RB RB 27 2234 S 81 St 477-0614-000 C-2, RB RB 28 2316 S 81 St 488-0261-000 C-2, RB RB 30 2323 S 80 St 477-0610-000 C-2, RB RB 31 2240 S 80 St 477-0610-000 C-2, RB RB 32 2233 S 79 St 477-0610-000 C-2, RB RB 33 2240 S 79 St 477-06595-000 C-2, RB RB 34 2241 S 78 St 477-0595-000 C-2, RB RB 35 2236 S 78 St 477-0595-000 C-2, RB RB 36 2240 S 79 St 477-0595-000 C-2, RB RB 37 7726 W Lincoln Ave 477-0556-000 C-2, RB RB 39 2233-35 S 77 St 477-0556-000 C-2, RB RB 30 2233-35 S 77 St 477-0556-000 C-2, RB RB 31 7718 W Lincoln Ave 477-0556-000 C-2, RB RB 34 2241 S 78 St 477-0556-000 C-2, RB RB 35 2236 S 76 St 477-0550-000 C-2, RB RB 36 2240 S 78 ST 477-0556-000 C-2, RB RB 37 7726 W Lincoln Ave 477-0556-000 C-2, RB RB 38 7718 W Lincoln Ave 477-0556-000 C-2, RB RB 39 2233-35 S 77 St 477-0560-000 C-2, RB RB 40 2317 S 77 St 488-0002-000 C-2, RB RB 41 2232 S 77 St 478-0000 C-2, RB RB 42 2236 S 76 St 478-00000 C-2	8	8733 W Lincoln Ave	487-0011-000	C-2, RB	C-2
11         8717 W Lincoln Ave         487-0014-000         C-2, RB         C-2           12         87** W Lincoln Ave         487-0017-001         C-2, RB         C-2           13         2319 S 86 St         487-0023-003         C-2, RB         RB           14         2317 S 85 St         487-0028-001         C-2, RB         RB           15         8516 W Lincoln Ave         478-0493-001         C-2, RB         RC           16         2316 S 85 St         487-0003-003         C-2, RB         RB           17         8416-18 W Lincoln Ave         478-0492-000         C-2, RB         C-2           18         2237-39 S 84 St         478-0492-000         C-2, RB         C-2           19         2315 S 84 St         487-0004-001         C-2, RB         RB           20         2316 S 84 St         488-0373-001         C-2, RB         RB           21         2319-21 S 83 St         488-0352-000         C-2, RB         RB           22         2312 S 83 St         488-0345-000         C-2, RB         RB           23         2322-24 S 83 St         488-0327-000         C-2, RB         RB           24         2321 S 82 St         488-0241-001         C-2, RB         RB <td>9</td> <td>8727 W Lincoln Ave</td> <td>487-0012-000</td> <td>C-2, RB</td> <td>C-2</td>	9	8727 W Lincoln Ave	487-0012-000	C-2, RB	C-2
12 87** W Lincoln Ave 487-0017-001 C-2, RB RB RB   13 2319 S 86 St 487-0023-003 C-2, RB RB   14 2317 S 85 St 487-0028-001 C-2, RB RB   15 8516 W Lincoln Ave 478-0493-001 C-2, RB RB   16 2316 S 85 St 487-0003-003 C-2, RB RB   17 8416-18 W Lincoln Ave 478-0490-000 C-2, RB C-2   18 2237-39 S 84 St 478-0492-000 C-2, RB C-2   19 2315 S 84 St 487-0004-001 C-2, RB RB   20 2316 S 84 St 487-0004-001 C-2, RB RB   20 2316 S 84 St 488-0373-001 C-2, RB RB   21 2319-21 S 83 St 488-0352-000 C-2, RB RB   22 2312 S 83 St 488-0345-000 C-2, RB RB   23 2322-24 S 83 St 488-0344-001 C-2, RB RB   24 2321 S 82 St 488-0344-001 C-2, RB RB   25 2318-20 S 82 St 488-0242-001 C-2, RB RB   26 2317 S 81 St 488-0242-001 C-2, RB RB   27 2234 S 81 St 488-0261-000 C-2, RB RB   28 2316 S 81 St 488-0261-000 C-2, RB RB   29 2237 S 80 St 477-0614-000 C-2, RB RB   29 2237 S 80 St 477-0614-000 C-2, RB RB   30 2323 S 80 St 477-0595-000 C-2, RB RB   31 2240 S 80 St 477-0595-000 C-2, RB RB   32 2233 S 79 St 477-0596-000 C-2, RB RB   33 2240 S 79 St 477-0576-000 C-2, RB RB   34 2241 S 78 St 477-0576-000 C-2, RB RB   35 2236 S 78 St 477-0579-001 C-2, RB RB   36 2240 S 78 ST 477-0576-000 C-2, RB RB   37 7726 W Lincoln Ave 477-0554-000 C-2, RB RB   38 7718 W Lincoln Ave 477-0553-000 C-2, RB RB   39 2233-35 S 77 St 477-0550-000 C-2, RB RB   40 22315 S 77 St 488-0025-000 C-2, RB RB   41 2232 S 77 St 488-0025-000 C-2, RB RB   42 2316 S 78 St 477-0550-001 C-2, RB RB   43 2255-57 S 76 St 477-0550-000 C-2, RB RB   44 2316 S 77 St 488-0025-000 C-2, RB RB   45 2256 S 76 St 476-0660-000 C-2, RB RB   46 2256 S 76 St 476-0660-000 C-2, RB RB   47 2256 S 76 St 476-0660-000 C-2, RB RB   48 2256 S 76 St 476-0660-000 C-2, RB RB   48 2256 S 76 St 476-0660-000 C-2, RB RB   48 2255-57 S 76 St 477-05000 C-2, RB RB   48 2255-57 S 76 St 477-05000 C-2, RB RB   48 2255-57 S 76 St 477-05000 C-2, RB RB   48 2255-57 S 76 St 477-05000 C-2, RB RB   48 2255-57 S 76 St 477-05000 C-2, RB RB   48 2255-57 S 76 St 477-05000 C-2, RB RB   48 2255-57 S 76 St 477-05000 C-2, RB RB   48 2255-57 S 76	10	8723 W Lincoln Ave	487-0013-000	C-2, RB	C-2
13	11	8717 W Lincoln Ave	487-0014-000	C-2, RB	C-2
14       2317 S 85 St       487-0028-001       C-2, RB       RB         15       8516 W Lincoln Ave       478-0493-001       C-2, RB       RC         16       2316 S 85 St       487-0003-003       C-2, RB       RB         17       8416-18 W Lincoln Ave       478-0490-000       C-2, RB       C-2         18       2237-39 S 84 St       478-0492-000       C-2, RB       C-2         19       2315 S 84 St       487-0004-001       C-2, RB       RB         20       2316 S 84 St       488-0352-000       C-2, RB       RB         21       2319-21 S 83 St       488-0345-000       C-2, RB       RB         22       2312 S 83 St       488-0345-000       C-2, RB       RB         23       2322-24 S 83 St       488-0344-001       C-2, RB       RB         24       2321 S 82 St       488-0327-000       C-2, RB       RB         25       2318-20 S 82 St       488-0261-000       C-2, RB       RB         26       2317 S 81 St       488-0218-000       C-2, RB       RB         27       2234 S 81 St       477-0614-000       C-2, RB       RB         28       2316 S 81 St       477-05900       C-2, RB       RB <td>12</td> <td>87** W Lincoln Ave</td> <td>487-0017-001</td> <td>C-2, RB</td> <td>C-2</td>	12	87** W Lincoln Ave	487-0017-001	C-2, RB	C-2
15         8516 W Lincoln Ave         478-0493-001         C-2, RB         RB           16         2316 S 85 St         487-0003-003         C-2, RB         RB           17         8416-18 W Lincoln Ave         478-0490-000         C-2, RB         C-2           18         2237-39 S 84 St         478-0492-000         C-2, RB         C-2           19         2315 S 84 St         487-0004-001         C-2, RB         RB           20         2316 S 84 St         488-0373-001         C-2, RB         RB           21         2319-21 S 83 St         488-0352-000         C-2, RB         RB           21         2319-21 S 83 St         488-0345-000         C-2, RB         RB           23         2322-24 S 83 St         488-0344-001         C-2, RB         RB           23         2322-24 S 83 St         488-0344-001         C-2, RB         RB           24         2321 S 82 St         488-0341-000         C-2, RB         RB           25         2318-20 S 82 St         488-0241-000         C-2, RB         RB           26         2317 S 81 St         477-0614-000         C-2, RB         RB           27         2234 S 80 St         477-05900         C-2, RB         RB </td <td>13</td> <td>2319 S 86 St</td> <td>487-0023-003</td> <td>C-2, RB</td> <td>RB</td>	13	2319 S 86 St	487-0023-003	C-2, RB	RB
16       2316 S 85 St       487-0003-003       C-2, RB       RB         17       8416-18 W Lincoln Ave       478-0490-000       C-2, RB       C-2         18       2237-39 S 84 St       478-0492-000       C-2, RB       C-2         19       2315 S 84 St       487-0004-001       C-2, RB       RB         20       2316 S 84 St       488-0373-001       C-2, RB       RB         21       2319-21 S 83 St       488-0352-000       C-2, RB       RB         22       2312 S 83 St       488-0345-000       C-2, RB       RB         23       2322-24 S 83 St       488-0344-001       C-2, RB       RB         24       2321 S 82 St       488-0344-001       C-2, RB       RB         25       2318-20 S 82 St       488-0242-001       C-2, RB       RB         26       2317 S 81 St       488-0218-000       C-2, RB       RB         27       2234 S 81 St       488-0218-000       C-2, RB       RB         28       2316 S 81 St       477-0614-000       C-2, RB       RB         30       2323 S 80 St       477-0595-000       C-2, RB       RB         31       2240 S 79 St       477-0599-001       C-2, RB       RB	14	2317 S 85 St	487-0028-001	C-2, RB	RB
17       8416-18 W Lincoln Ave       478-0490-000       C-2, RB       C-2         18       2237-39 S 84 St       478-0492-000       C-2, RB       C-2         19       2315 S 84 St       487-0004-001       C-2, RB       RB         20       2316 S 84 St       488-0373-001       C-2, RB       RB         21       2319-21 S 83 St       488-0352-000       C-2, RB       RB         22       2312 S 83 St       488-0345-000       C-2, RB       RB         23       2322-24 S 83 St       488-0345-000       C-2, RB       RB         24       2321 S 82 St       488-0327-000       C-2, RB       RB         25       2318-20 S 82 St       488-0221-000       C-2, RB       RB         26       2317 S 81 St       488-0221-000       C-2, RB       RB         27       2234 S 81 St       477-0614-000       C-2, RB       RB         28       2316 S 81 St       477-0510-000       C-2, RB       RB         30       2323 S 80 St       477-0595-000       C-2, RB       RB         31       2240 S 80 St       477-0595-000       C-2, RB       RB         32       2233 S 79 St       477-0570-000       C-2, RB       RB	15	8516 W Lincoln Ave	478-0493-001	C-2, RB	RC
18       2237-39 S 84 St       478-0492-000       C-2, RB       C-2         19       2315 S 84 St       487-0004-001       C-2, RB       RB         20       2316 S 84 St       488-0373-001       C-2, RB       RB         21       2319-21 S 83 St       488-0352-000       C-2, RB       RB         22       2312 S 83 St       488-0345-000       C-2, RB       RB         23       2322-24 S 83 St       488-0344-001       C-2, RB       RB         24       2321 S 82 St       488-0327-000       C-2, RB       RB         25       2318-20 S 82 St       488-0327-000       C-2, RB       RB         26       2317 S 81 St       488-0242-001       C-2, RB       RB         27       2234 S 81 St       488-0261-000       C-2, RB       RB         28       2316 S 81 St       488-0218-000       C-2, RB       RB         29       2237 S 80 St       477-0614-000       C-2, RB       RB         30       2323 S 80 St       477-0595-000       C-2, RB       RB         31       2240 S 80 St       477-0595-000       C-2, RB       RB         32       2233 S 79 St       477-0579-001       C-2, RB       RB	16	2316 S 85 St	487-0003-003	C-2, RB	RB
18       2237-39 S 84 St       478-0492-000       C-2, RB       C-2         19       2315 S 84 St       487-0004-001       C-2, RB       RB         20       2316 S 84 St       488-0373-001       C-2, RB       RB         21       2319-21 S 83 St       488-0352-000       C-2, RB       RB         22       2312 S 83 St       488-0345-000       C-2, RB       RB         23       2322-24 S 83 St       488-0347-000       C-2, RB       RB         24       2321 S 82 St       488-0327-000       C-2, RB       RB         25       2318-20 S 82 St       488-0242-001       C-2, RB       RB         26       2317 S 81 St       488-0261-000       C-2, RB       RB         27       2234 S 81 St       488-0218-000       C-2, RB       RB         28       2316 S 81 St       488-0218-000       C-2, RB       RB         29       2237 S 80 St       477-0610-000       C-2, RB       RB         30       2323 S 80 St       477-0595-000       C-2, RB       RB         31       2240 S 80 St       477-0595-000       C-2, RB       RB         32       2233 S 79 St       477-0576-000       C-2, RB       RB	17	8416-18 W Lincoln Ave	478-0490-000	C-2, RB	C-2
20	18	2237-39 S 84 St	478-0492-000		C-2
21	19	2315 S 84 St	487-0004-001	C-2, RB	RB
22       2312 S 83 St       488-0345-000       C-2, RB       RB         23       2322-24 S 83 St       488-0344-001       C-2, RB       RB         24       2321 S 82 St       488-0327-000       C-2, RB       RB         25       2318-20 S 82 St       488-0242-001       C-2, RB       RB         26       2317 S 81 St       488-0242-000       C-2, RB       RB         27       2234 S 81 St       477-0614-000       C-2, RB       RB         28       2316 S 81 St       488-0218-000       C-2, RB       RB         29       2237 S 80 St       477-0610-000       C-2, RB       RB         30       2323 S 80 St       477-0836-000       C-2, RB       RB         31       2240 S 80 St       477-0595-000       C-2, RB       RB         32       2233 S 79 St       477-0591-000       C-2, RB       RB         33       2240 S 79 St       477-0579-001       C-2, RB       RB         34       2241 S 78 St       477-0557-000       C-2, RB       RB         35       2236 S 78 St       477-0556-000       C-2, RB       RB         36       2240 S 78 ST       477-0550-001       C-2, RB       RB <td< td=""><td>20</td><td>2316 S 84 St</td><td>488-0373-001</td><td>C-2, RB</td><td>RB</td></td<>	20	2316 S 84 St	488-0373-001	C-2, RB	RB
23       2322-24 S 83 St       488-0344-001       C-2, RB       RB         24       2321 S 82 St       488-0327-000       C-2, RB       RB         25       2318-20 S 82 St       488-0242-001       C-2, RB       RB         26       2317 S 81 St       488-0261-000       C-2, RB       RB         27       2234 S 81 St       477-0614-000       C-2, RB       RB         28       2316 S 81 St       488-0218-000       C-2, RB       RB         29       2237 S 80 St       477-0610-000       C-2, RB       RB         30       2323 S 80 St       477-0595-000       C-2, RB       RB         31       2240 S 80 St       477-0595-000       C-2, RB       RB         32       2233 S 79 St       477-0591-000       C-2, RB       RB         33       2240 S 79 St       477-0579-001       C-2, RB       RB         34       2241 S 78 St       477-0576-000       C-2, RB       RB         35       2236 S 78 St       477-0556-000       C-2, RB       RB         36       2240 S 77 St       477-0550-001       C-2, RB       RB         37       7726 W Lincoln Ave       477-0550-001       C-2, RB       RB	21	2319-21 S 83 St	488-0352-000	C-2, RB	RB
24       2321 S 82 St       488-0327-000       C-2, RB       RB         25       2318-20 S 82 St       488-0242-001       C-2, RB       RB         26       2317 S 81 St       488-0261-000       C-2, RB       RB         27       2234 S 81 St       477-0614-000       C-2, RB       RB         28       2316 S 81 St       488-0218-000       C-2, RB       RB         29       2237 S 80 St       477-0610-000       C-2, RB       RB         30       2323 S 80 St       477-0595-000       C-2, RB       RB         31       2240 S 80 St       477-0595-000       C-2, RB       RB         32       2233 S 79 St       477-0591-000       C-2, RB       RB         33       2240 S 79 St       477-0576-000       C-2, RB       RB         34       2241 S 78 St       477-0576-000       C-2, RB       RB         35       2236 S 78 St       477-0556-000       C-2, RB       RB         36       2240 S 78 ST       477-0554-000       C-2, RB       RB         37       7726 W Lincoln Ave       477-0550-001       C-2, RB       RB         39       2233-35 S 77 St       477-0550-001       C-2, RB       RB	22	2312 S 83 St	488-0345-000	C-2, RB	RB
25       2318-20 S 82 St       488-0242-001       C-2, RB       RB         26       2317 S 81 St       488-0261-000       C-2, RB       RB         27       2234 S 81 St       477-0614-000       C-2, RB       RB         28       2316 S 81 St       488-0218-000       C-2, RB       RB         29       2237 S 80 St       477-0610-000       C-2, RB       RB         30       2323 S 80 St       477-0836-000       C-2, RB       RB         31       2240 S 80 St       477-0595-000       C-2, RB       RB         32       2233 S 79 St       477-0591-000       C-2, RB       RB         33       2240 S 79 St       477-0579-001       C-2, RB       RB         34       2241 S 78 St       477-0576-000       C-2, RB       RB         35       2236 S 78 St       477-0557-000       C-2, RB       RB         36       2240 S 78 ST       477-0554-000       C-2, RB       RB         37       7726 W Lincoln Ave       477-0553-000       C-2, RB       RB         39       2233-35 S 77 St       477-0550-001       C-2, RB       RB         40       2317 S 77 St       488-0046-000       C-2, RB       RB	23	2322-24 S 83 St	488-0344-001	C-2, RB	RB
26       2317 S 81 St       488-0261-000       C-2, RB       RB         27       2234 S 81 St       477-0614-000       C-2, RB       RB         28       2316 S 81 St       488-0218-000       C-2, RB       RB         29       2237 S 80 St       477-0610-000       C-2, RB       RB         30       2323 S 80 St       477-0836-000       C-2, RB       RB         31       2240 S 80 St       477-0595-000       C-2, RB       RB         32       2233 S 79 St       477-0591-000       C-2, RB       RB         33       2240 S 79 St       477-0579-001       C-2, RB       RB         34       2241 S 78 St       477-0576-000       C-2, RB       RB         35       2236 S 78 St       477-0557-000       C-2, RB       RB         36       2240 S 78 ST       477-0556-000       C-2, RB       RB         37       7726 W Lincoln Ave       477-0554-000       C-2, RB       RB         38       7718 W Lincoln Ave       477-0550-001       C-2, RB       RB         40       2317 S 77 St       488-0046-000       C-2, RB       RB         41       2232 S 77 St       477-0540-000       C-2, RB       RB	24	2321 S 82 St	488-0327-000	C-2, RB	RB
27       2234 S 81 St       477-0614-000       C-2, RB       RB         28       2316 S 81 St       488-0218-000       C-2, RB       RB         29       2237 S 80 St       477-0610-000       C-2, RB       RB         30       2323 S 80 St       477-0836-000       C-2, RB       RB         31       2240 S 80 St       477-0595-000       C-2, RB       RB         32       2233 S 79 St       477-0591-000       C-2, RB       RB         33       2240 S 79 St       477-0579-001       C-2, RB       RB         34       2241 S 78 St       477-0576-000       C-2, RB       RB         35       2236 S 78 St       477-0557-000       C-2, RB       RB         36       2240 S 78 ST       477-0556-000       C-2, RB       RB         37       7726 W Lincoln Ave       477-0554-000       C-2, RB       RB         38       7718 W Lincoln Ave       477-0550-001       C-2, RB       RB         40       2317 S 77 St       488-0046-000       C-2, RB       RB         41       2232 S 77 St       477-0540-000       C-2, RB       RB         42       2316 S 77 St       488-0025-000       C-2, RB       RB	25	2318-20 S 82 St	488-0242-001	C-2, RB	RB
28       2316 S 81 St       488-0218-000       C-2, RB       RB         29       2237 S 80 St       477-0610-000       C-2, RB       RB         30       2323 S 80 St       477-0836-000       C-2, RB       RB         31       2240 S 80 St       477-0595-000       C-2, RB       RB         32       2233 S 79 St       477-0591-000       C-2, RB       RB         33       2240 S 79 St       477-0579-001       C-2, RB       RB         34       2241 S 78 St       477-0576-000       C-2, RB       RB         35       2236 S 78 St       477-0557-000       C-2, RB       RB         36       2240 S 78 ST       477-0556-000       C-2, RB       RB         37       7726 W Lincoln Ave       477-0554-000       C-2, RB       RB         38       7718 W Lincoln Ave       477-0553-000       C-2, RB       RB         39       2233-35 S 77 St       477-0550-001       C-2, RB       RB         40       2317 S 77 St       488-0046-000       C-2, RB       RB         41       2232 S 77 St       477-0540-000       C-2, RB       RB         42       2316 S 77 St       488-0025-000       C-2, RB       RB	26	2317 S 81 St	488-0261-000	C-2, RB	RB
29       2237 S 80 St       477-0610-000       C-2, RB       RB         30       2323 S 80 St       477-0836-000       C-2, RB       RB         31       2240 S 80 St       477-0595-000       C-2, RB       RB         32       2233 S 79 St       477-0591-000       C-2, RB       RB         33       2240 S 79 St       477-0579-001       C-2, RB       RB         34       2241 S 78 St       477-0576-000       C-2, RB       RB         35       2236 S 78 St       477-0557-000       C-2, RB       RB         36       2240 S 78 ST       477-0556-000       C-2, RB       RB         37       7726 W Lincoln Ave       477-0554-000       C-2, RB       RB         38       7718 W Lincoln Ave       477-0550-001       C-2, RB       RB         40       2317 S 77 St       488-0046-000       C-2, RB       RB         41       2232 S 77 St       477-0540-000       C-2, RB       RB         42       2316 S 77 St       488-0025-000       C-2, RB       RB         43       2255-57 S 76 St       477-0820-000       C-2, RB       RB         44       2315 S 76 St       476-0660-000       C-2, RB       RB <td>27</td> <td>2234 S 81 St</td> <td>477-0614-000</td> <td>C-2, RB</td> <td>RB</td>	27	2234 S 81 St	477-0614-000	C-2, RB	RB
30	28	2316 S 81 St	488-0218-000	C-2, RB	RB
31       2240 S 80 St       477-0595-000       C-2, RB       RB         32       2233 S 79 St       477-0591-000       C-2, RB       RB         33       2240 S 79 St       477-0579-001       C-2, RB       RB         34       2241 S 78 St       477-0576-000       C-2, RB       RB         35       2236 S 78 St       477-0557-000       C-2, RB       RB         36       2240 S 78 ST       477-0556-000       C-2, RB       RB         37       7726 W Lincoln Ave       477-0554-000       C-2, RB       RB         38       7718 W Lincoln Ave       477-0553-000       C-2, RB       RB         39       2233-35 S 77 St       477-0550-001       C-2, RB       RB         40       2317 S 77 St       488-0046-000       C-2, RB       RB         41       2232 S 77 St       477-0540-000       C-2, RB       RB         42       2316 S 77 St       488-0025-000       C-2, RB       RB         43       2255-57 S 76 St       477-0820-000       C-2, RB       RB         44       2315 S 76 St       488-0002-003       C-2, RB       RB         45       2256 S 76 St       476-0660-000       C-2, RB       RB <td>29</td> <td>2237 S 80 St</td> <td>477-0610-000</td> <td>C-2, RB</td> <td>RB</td>	29	2237 S 80 St	477-0610-000	C-2, RB	RB
32       2233 S 79 St       477-0591-000       C-2, RB       RB         33       2240 S 79 St       477-0579-001       C-2, RB       RB         34       2241 S 78 St       477-0576-000       C-2, RB       RB         35       2236 S 78 St       477-0557-000       C-2, RB       RB         36       2240 S 78 ST       477-0556-000       C-2, RB       RB         37       7726 W Lincoln Ave       477-0554-000       C-2, RB       RB         38       7718 W Lincoln Ave       477-0553-000       C-2, RB       RB         39       2233-35 S 77 St       477-0550-001       C-2, RB       RB         40       2317 S 77 St       488-0046-000       C-2, RB       RB         41       2232 S 77 St       477-0540-000       C-2, RB       RB         42       2316 S 77 St       488-0025-000       C-2, RB       RB         43       2255-57 S 76 St       477-0820-000       C-2, RB       RB         44       2315 S 76 St       488-0002-003       C-2, RB       RB         45       2256 S 76 St       476-0660-000       C-2, RB       RB	30	2323 S 80 St	477-0836-000	C-2, RB	RB
33	31	2240 S 80 St	477-0595-000	C-2, RB	RB
34       2241 S 78 St       477-0576-000       C-2, RB       RB         35       2236 S 78 St       477-0557-000       C-2, RB       RB         36       2240 S 78 ST       477-0556-000       C-2, RB       RB         37       7726 W Lincoln Ave       477-0554-000       C-2, RB       RB         38       7718 W Lincoln Ave       477-0553-000       C-2, RB       RB         39       2233-35 S 77 St       477-0550-001       C-2, RB       RB         40       2317 S 77 St       488-0046-000       C-2, RB       RB         41       2232 S 77 St       477-0540-000       C-2, RB       RB         42       2316 S 77 St       488-0025-000       C-2, RB       RB         43       2255-57 S 76 St       477-0820-000       C-2, RB       RB         44       2315 S 76 St       488-0002-003       C-2, RB       RB         44       2315 S 76 St       476-0660-000       C-2, RB       RB	32	2233 S 79 St	477-0591-000	C-2, RB	RB
35       2236 S 78 St       477-0557-000       C-2, RB       RB         36       2240 S 78 ST       477-0556-000       C-2, RB       RB         37       7726 W Lincoln Ave       477-0554-000       C-2, RB       RB         38       7718 W Lincoln Ave       477-0553-000       C-2, RB       RB         39       2233-35 S 77 St       477-0550-001       C-2, RB       RB         40       2317 S 77 St       488-0046-000       C-2, RB       RB         41       2232 S 77 St       477-0540-000       C-2, RB       RB         42       2316 S 77 St       488-0025-000       C-2, RB       RB         43       2255-57 S 76 St       477-0820-000       C-2, RB       RB         44       2315 S 76 St       488-0002-003       C-2, RB       C-2         45       2256 S 76 St       476-0660-000       C-2, RB       RB	33	2240 S 79 St	477-0579-001	C-2, RB	RB
36       2240 S 78 ST       477-0556-000       C-2, RB       RB         37       7726 W Lincoln Ave       477-0554-000       C-2, RB       RB         38       7718 W Lincoln Ave       477-0553-000       C-2, RB       RB         39       2233-35 S 77 St       477-0550-001       C-2, RB       RB         40       2317 S 77 St       488-0046-000       C-2, RB       RB         41       2232 S 77 St       477-0540-000       C-2, RB       RB         42       2316 S 77 St       488-0025-000       C-2, RB       RB         43       2255-57 S 76 St       477-0820-000       C-2, RB       RB         44       2315 S 76 St       488-0002-003       C-2, RB       C-2         45       2256 S 76 St       476-0660-000       C-2, RB       RB	34	2241 S 78 St	477-0576-000	C-2, RB	RB
37       7726 W Lincoln Ave       477-0554-000       C-2, RB       RB         38       7718 W Lincoln Ave       477-0553-000       C-2, RB       RB         39       2233-35 S 77 St       477-0550-001       C-2, RB       RB         40       2317 S 77 St       488-0046-000       C-2, RB       RB         41       2232 S 77 St       477-0540-000       C-2, RB       RB         42       2316 S 77 St       488-0025-000       C-2, RB       RB         43       2255-57 S 76 St       477-0820-000       C-2, RB       RB         44       2315 S 76 St       488-0002-003       C-2, RB       C-2         45       2256 S 76 St       476-0660-000       C-2, RB       RB	35	2236 S 78 St	477-0557-000	C-2, RB	RB
38       7718 W Lincoln Ave       477-0553-000       C-2, RB       RB         39       2233-35 S 77 St       477-0550-001       C-2, RB       RB         40       2317 S 77 St       488-0046-000       C-2, RB       RB         41       2232 S 77 St       477-0540-000       C-2, RB       RB         42       2316 S 77 St       488-0025-000       C-2, RB       RB         43       2255-57 S 76 St       477-0820-000       C-2, RB       RB         44       2315 S 76 St       488-0002-003       C-2, RB       C-2         45       2256 S 76 St       476-0660-000       C-2, RB       RB	36	2240 S 78 ST	477-0556-000	C-2, RB	RB
39	37	7726 W Lincoln Ave	477-0554-000	C-2, RB	RB
40       2317 S 77 St       488-0046-000       C-2, RB       RB         41       2232 S 77 St       477-0540-000       C-2, RB       RB         42       2316 S 77 St       488-0025-000       C-2, RB       RB         43       2255-57 S 76 St       477-0820-000       C-2, RB       RB         44       2315 S 76 St       488-0002-003       C-2, RB       C-2         45       2256 S 76 St       476-0660-000       C-2, RB       RB	38	7718 W Lincoln Ave	477-0553-000	C-2, RB	RB
41       2232 S 77 St       477-0540-000       C-2, RB       RB         42       2316 S 77 St       488-0025-000       C-2, RB       RB         43       2255-57 S 76 St       477-0820-000       C-2, RB       RB         44       2315 S 76 St       488-0002-003       C-2, RB       C-2         45       2256 S 76 St       476-0660-000       C-2, RB       RB	39	2233-35 S 77 St	477-0550-001	C-2, RB	RB
42       2316 S 77 St       488-0025-000       C-2, RB       RB         43       2255-57 S 76 St       477-0820-000       C-2, RB       RB         44       2315 S 76 St       488-0002-003       C-2, RB       C-2         45       2256 S 76 St       476-0660-000       C-2, RB       RB	40	2317 S 77 St	488-0046-000	C-2, RB	RB
43       2255-57 S 76 St       477-0820-000       C-2, RB       RB         44       2315 S 76 St       488-0002-003       C-2, RB       C-2         45       2256 S 76 St       476-0660-000       C-2, RB       RB	41	2232 S 77 St	477-0540-000	C-2, RB	RB
44 2315 S 76 St 488-0002-003 C-2, RB C-2 45 2256 S 76 St 476-0660-000 C-2, RB RB	42	2316 S 77 St	488-0025-000	C-2, RB	RB
45 2256 S 76 St 476-0660-000 C-2, RB RB	43	2255-57 S 76 St	477-0820-000	C-2, RB	RB
· ·	44	2315 S 76 St	488-0002-003	C-2, RB	C-2
46 7530 W Lincoln Ave 476-0659-000 C-2, RB C-2			476-0660-000		
	46	7530 W Lincoln Ave	476-0659-000	C-2, RB	C-2


Map ID	Address	Taxkey	<b>Existing Zoning</b>	Proposed Zoning
47	2316 S 76 St	489-0361-001	C-2, RB	RB
48	2257 S 75 St	476-0655-000	C-2, RB	RB
49	2321 S 75 St	489-0335-000	C-2, RB	RB
50	2318 S 75 St	489-0330-000	C-2, RB	RB
51	2319 S 74 St	489-0307-000	C-2, RB	RB
52	2318 S 74 St	489-0299-000	C-2, RB	RB
53	2323 S 73 St	489-0278-000	C-2, RB	RB
54	2318 S 73 St	489-0270-002	C-2, RB	RB
55	2319 S 72 St	489-0246-000	C-2, RB	RB
EG	2307-2353 S 60 St & 6021-	490-0001-001		RC
56	6023 W Lincoln Ave	490-0001-001	C-2, RB	RC
57	5923 W Lincoln Ave	491-0148-000	C-2, RB	C-2
58	5909 W Lincoln Ave	491-0147-000	C-2, RB	C-2
59	5330 W Lincoln Ave	474-0012-000	C-2	M-1
60	5318 W Lincoln Ave	474-0011-001	M-1, C-2	M-1
61	5300 W Lincoln Ave	474-0010-002	M-1, C-2	M-1
62	52** W Lincoln Ave	474-0010-005	C-2	M-1
63	5132-5202 W Lincoln Ave	474-0008-003	M-1, C-2	M-1
64	5000-16 W Lincoln Ave	474-0007-003	M-1, C-2	M-1







# 





Tuesday, October 18, 2022 7:00 p.m.

James High and Christie Rivera 2316 S 81st St West Allis, WI 53219

NOTICE IS HEREBY GIVEN that the Common Council of the City of West Allis will conduct a public hearing on Tuesday October 18, 2022, at 7:00 P.M., or soon thereafter in the Common Council Chambers of West Allis City Hall, 7525 W. Greenfield Avenue, West Allis, Wisconsin on the:

Ordinance to amend section 19.01, the Official West Allis Zoning Map, for certain properties along the W. Lincoln Ave. corridor in alignment with the 2040 Comprehensive Plan.

Additional project information, comments or questions or concerns can be addressed by emailing planning@westalliswi.gov or calling 414-302-8460.

You may express your opinion in writing to the <u>clerk@westalliswi.gov</u>, prior to the meeting, or in person at the public hearing at the above date, time and location.

Dated at West Allis, Wisconsin, this September 16 City Clerk PUBLISH: September 23, 2022 and September 30, 2022 O-2022-0145

#### NONDISCRIMINATION STATEMENT

The City of West Allis does not discriminate against individuals on the basis of race, color, religion, age, marital or veterans' status, sex, national origin, disability or any other legally protected status in the admission or access to, or treatment or employment in, its services, programs or activities.

#### AMERICANS WITH DISABILITIES ACT NOTICE

Upon reasonable notice, the City will furnish appropriate auxiliary aids and services, when necessary, to afford individuals with disabilities an equal opportunity to participate in and enjoy benefits of a service, program or activity provided by the City.

#### LIMITED ENGLISH PROFICIENCY STATEMENT



RE: Ordinance to amend section 19.01, the Official West Allis Zoning Map, for certain properties along the W. Lincoln Ave. corridor in alignment with the 2040 Comprehensive Plan

Dear property owner,

This letter is an invitation to attend the public hearing regarding rezoning properties along the Lincoln Ave corridor. Your property has been identified as a potential candidate for rezoning by the City of West Allis Common Council.

Most proposed rezonings will change a property's zoning from "split" (ex: C-2 commercial and RB residential) to the most appropriate district of the two. Properties directly along Lincoln Ave will typically be adjusted to solely a commercial district while properties that are not directly along Lincoln Ave will typically be adjusted to a residential-only district.

The proposed zoning changes are intended to:

- 1. Eliminate split zoning (where a single property is in multiple zoning districts) to avoid confusion
- 2. Align the corridor's zoning with the 2040 Comprehensive Plan and Future Land Use Map
- 3. Encourage more organized and consistent development
- 4. Guide future development towards the City's vision of a vibrant, active, commercial and residential mixed-use corridor

#### What this means for you

Zoning districts determine what uses are allowed and how a given property can be built upon. In most cases, rezoned properties will be unaffected. If rezoned, any existing uses will be allowed to continue to operate. Rezoning may impact what a property can be used for in the future and how new structures on the property can be built.

#### **Public Meeting Information**

Location: City Hall, 7525 W. Greenfield Ave.

**Date:** Tuesday, October 18

**Time:** 7:00 pm


If you have questions, please contact the Planning & Zoning office at <u>planning@westalliswi.gov</u>, or by calling Steve Schaer at (414) 302-8466 or Zac Roder at (414) 302-8465.


Steven J. Schaer, AICP

Manager, Planning & Zoning Office

11601 W Lincoln Ave - 2606-10 S 117 St	Map ID	Address	Taxkey	Existing Zoning	
2005-105 T17 ST 2 9333 W Lincoln Ave 486-0012-001 RA-3, RC C-2 3 2213 S 93 St 479-0775-000 C-2, RB RB 4 2214 S 93 St 479-0802-000 C-2, RB RB 5 2215 S 92 St 479-096-000 C-2, RB RB 6 9121-27 W Lincoln Ave 487-0091-000 C-2, RB C-2 7 9105 W Lincoln Ave 487-0091-000 C-2, RB C-2 8 8733 W Lincoln Ave 487-0011-000 C-2, RB C-2 9 8727 W Lincoln Ave 487-0012-000 C-2, RB C-2 10 8723 W Lincoln Ave 487-0013-000 C-2, RB C-2 11 8717 W Lincoln Ave 487-0013-000 C-2, RB C-2 12 87** W Lincoln Ave 487-0017-001 C-2, RB C-2 13 2319 S 86 St 487-0023-003 C-2, RB RB 14 2317 S 85 St 487-0023-003 C-2, RB RB 15 8516 W Lincoln Ave 478-0493-001 C-2, RB RB 16 2316 S 85 St 487-003-003 C-2, RB RB 17 8416-18 W Lincoln Ave 478-0490-000 C-2, RB RB 18 2237-39 S 84 St 478-0492-000 C-2, RB RB 20 2316 S 84 St 487-0024-000 C-2, RB RB 21 2319-21 S 83 St 488-0352-000 C-2, RB RB 22 2312 S 83 St 488-0352-000 C-2, RB RB 23 2322-24 S 83 St 488-0352-000 C-2, RB RB 24 2321 S 82 St 488-0327-000 C-2, RB RB 25 2318-20 S 82 St 488-0345-000 C-2, RB RB 26 2317 S 81 St 488-0344-001 C-2, RB RB 27 2234 S 81 St 488-034-000 C-2, RB RB 28 2316 S 81 St 488-034-000 C-2, RB RB 29 2237 S 80 St 488-034-000 C-2, RB RB 20 2316 S 84 St 488-034-000 C-2, RB RB 21 2319-21 S 83 St 488-034-000 C-2, RB RB 24 2321 S 82 St 488-0327-000 C-2, RB RB 25 2318-20 S 82 St 488-0327-000 C-2, RB RB 26 2317 S 81 St 488-034-000 C-2, RB RB 27 2234 S 81 St 488-034-000 C-2, RB RB 28 236 S 81 St 488-034-000 C-2, RB RB 29 2237 S 80 St 477-0614-000 C-2, RB RB 30 2232 S 80 St 477-0636-000 C-2, RB RB 31 2240 S 80 St 477-0656-000 C-2, RB RB 32 2233 S 79 St 477-0559-000 C-2, RB RB 33 2240 S 78 St 477-0559-000 C-2, RB RB 34 2241 S 78 St 477-0559-000 C-2, RB RB 35 2236 S 78 St 477-0550-001 C-2, RB RB 36 2240 S 78 ST 477-0550-000 C-2, RB RB 37 7726 W Lincoln Ave 477-0550-000 C-2, RB RB 38 7718 W Lincoln Ave 477-0550-000 C-2, RB RB 39 2233-35 S 77 St 477-0550-000 C-2, RB RB 31 2240 S 78 St 477-0550-000 C-2, RB RB 31 2240 S 76 St 477-0550-000 C-2, RB RB 31 2255-57 S 76 St 477-0560-000 C-2, RB RB 34 2255-57 S 76 St	1	11601 W Lincoln Ave -	183 0000 003		PC
3	ı	2606-10 S 117 St	403-9999-002	NA-1, NA-3, NO	NO
4         2214 S 93 St         479-0802-000         C-2, RB         RB           5         2215 S 92 St         479-0796-000         C-2, RB         C-2           6         9121-27 W Lincoln Ave         487-0091-000         C-2, RB         C-2           7         9105 W Lincoln Ave         487-0011-000         C-2, RB         C-2           8         8733 W Lincoln Ave         487-0012-000         C-2, RB         C-2           9         8727 W Lincoln Ave         487-0013-000         C-2, RB         C-2           10         8723 W Lincoln Ave         487-0013-000         C-2, RB         C-2           11         8717 W Lincoln Ave         487-0014-000         C-2, RB         C-2           12         87** W Lincoln Ave         487-0023-003         C-2, RB         C-2           13         2319 S 86 St         487-0028-001         C-2, RB         RB           14         2317 S 85 St         487-0028-001         C-2, RB         RB           15         8516 W Lincoln Ave         478-0493-001         C-2, RB         RB           17         8416-18 W Lincoln Ave         478-0492-000         C-2, RB         RB           17         8416-18 W Lincoln Ave         478-0492-000		9333 W Lincoln Ave	486-0012-001	RA-3, RC	C-2
5         2215 S 92 St         479-0796-000         C-2, RB         RB           6         9121-27 W Lincoln Ave         487-0091-000         C-2, RB         C-2           7         9105 W Lincoln Ave         487-0010-000         C-2, RB         C-2           8         8733 W Lincoln Ave         487-0011-000         C-2, RB         C-2           9         8727 W Lincoln Ave         487-0013-000         C-2, RB         C-2           10         8723 W Lincoln Ave         487-0014-000         C-2, RB         C-2           11         8717 W Lincoln Ave         487-0014-000         C-2, RB         C-2           12         87** W Lincoln Ave         487-0023-003         C-2, RB         C-2           13         2319 S 86 St         487-0028-001         C-2, RB         RB           14         2317 S 85 St         487-0028-001         C-2, RB         RB           15         8516 W Lincoln Ave         478-0493-001         C-2, RB         RC           16         2316 S 85 St         487-0003-003         C-2, RB         RB           17         8416-18 W Lincoln Ave         478-0490-000         C-2, RB         C-2           18         22315 S 84 St         487-0001-000         C-2, RB	3	2213 S 93 St	479-0775-000	C-2, RB	RB
6 9121-27 W Lincoln Ave 487-0091-000 C-2, RB C-2 7 9105 W Lincoln Ave 487-0088-001 C-2, RB C-2 8 8733 W Lincoln Ave 487-0011-000 C-2, RB C-2 9 8727 W Lincoln Ave 487-0012-000 C-2, RB C-2 10 8723 W Lincoln Ave 487-0013-000 C-2, RB C-2 11 8717 W Lincoln Ave 487-0013-000 C-2, RB C-2 12 87** W Lincoln Ave 487-0017-001 C-2, RB C-2 13 2319 S 86 St 487-0023-003 C-2, RB RB 14 2317 S 85 St 487-0023-003 C-2, RB RB 15 8516 W Lincoln Ave 478-0493-001 C-2, RB RB 16 2316 S 85 St 487-003-003 C-2, RB RB 17 8416-18 W Lincoln Ave 478-0493-001 C-2, RB RB 17 8416-18 W Lincoln Ave 478-0490-000 C-2, RB RB 18 2237-39 S 84 St 478-0492-000 C-2, RB RB 20 2316 S 84 St 488-0373-001 C-2, RB RB 21 2319-21 S 83 St 488-0345-000 C-2, RB RB 22 2312 S 83 St 488-0345-000 C-2, RB RB 23 2322-24 S 83 St 488-0345-000 C-2, RB RB 24 2321 S 82 St 488-0344-001 C-2, RB RB 25 2318-20 S 82 St 488-0344-001 C-2, RB RB 26 2317 S 81 St 488-0241-000 C-2, RB RB 27 2234 S 81 St 488-0261-000 C-2, RB RB 28 2316 S 81 St 488-0261-000 C-2, RB RB 29 2237 S 80 St 477-0614-000 C-2, RB RB 29 2237 S 80 St 477-0636-000 C-2, RB RB 30 2323 S 80 St 477-0836-000 C-2, RB RB 31 2240 S 80 St 477-0836-000 C-2, RB RB 32 2233 S 79 St 477-0536-000 C-2, RB RB 33 2240 S 79 St 477-0556-000 C-2, RB RB 34 2241 S 78 St 477-0556-000 C-2, RB RB 35 2236 S 78 St 477-0556-000 C-2, RB RB 36 2240 S 79 St 477-0556-000 C-2, RB RB 37 7726 W Lincoln Ave 477-0554-000 C-2, RB RB 38 7718 W Lincoln Ave 477-0554-000 C-2, RB RB 39 2233-35 S 77 St 477-0550-001 C-2, RB RB 40 2315 S 76 St 477-0560-000 C-2, RB RB 41 2232 S 77 St 477-0560-000 C-2, RB RB 42 2316 S 77 St 488-0025-000 C-2, RB RB 43 2255-57 S 76 St 477-0560-000 C-2, RB RB 44 2315 S 76 St 477-0600-000 C-2, RB RB 45 256 S 76 St 477-0600-000 C-2, RB RB 46 2315 S 76 St 477-0600-000 C-2, RB RB 47 25266 S 76 St 477-0600-000 C-2, RB RB		2214 S 93 St	479-0802-000	C-2, RB	RB
7 9105 W Lincoln Ave 487-0088-001 C-2, RB C-2 8 8733 W Lincoln Ave 487-0011-000 C-2, RB C-2 9 8727 W Lincoln Ave 487-0013-000 C-2, RB C-2 10 8723 W Lincoln Ave 487-0013-000 C-2, RB C-2 11 8717 W Lincoln Ave 487-0013-000 C-2, RB C-2 12 87** W Lincoln Ave 487-0014-000 C-2, RB C-2 13 2319 S 86 St 487-0023-003 C-2, RB RB 14 2317 S 85 St 487-0028-001 C-2, RB RB 15 8516 W Lincoln Ave 478-0493-001 C-2, RB RB 16 2316 S 85 St 487-00208-001 C-2, RB RB 17 8416-18 W Lincoln Ave 478-0490-000 C-2, RB RB 18 2237-39 S 84 St 478-0490-000 C-2, RB RB 19 2315 S 84 St 487-0004-001 C-2, RB RB 20 2316 S 84 St 488-0373-001 C-2, RB RB 21 2319-21 S 83 St 488-0352-000 C-2, RB RB 22 2312 S 83 St 488-0352-000 C-2, RB RB 23 2322-24 S 83 St 488-0344-001 C-2, RB RB 24 2321 S 82 St 488-0344-001 C-2, RB RB 25 2318-20 S 82 St 488-0344-001 C-2, RB RB 26 2317 S 81 St 488-0344-001 C-2, RB RB 27 2234 S 81 St 488-0344-001 C-2, RB RB 28 23 2322-24 S 83 St 488-03404-001 C-2, RB RB 29 2312 S 82 St 488-0342-000 C-2, RB RB 20 2316 S 82 St 488-03404-001 C-2, RB RB 21 2319-21 S 83 St 488-0240-001 C-2, RB RB 22 2312 S 83 St 488-0344-001 C-2, RB RB 23 2322-24 S 83 St 488-0344-001 C-2, RB RB 24 2321 S 82 St 488-0344-001 C-2, RB RB 25 2318-20 S 82 St 488-0240-001 C-2, RB RB 26 2317 S 81 St 488-0240-001 C-2, RB RB 27 2234 S 81 St 488-0240-000 C-2, RB RB 28 2316 S 81 St 488-0240-000 C-2, RB RB 30 2323 S 80 St 477-0614-000 C-2, RB RB 31 2240 S 80 St 477-0595-000 C-2, RB RB 32 2233 S 80 St 477-0595-000 C-2, RB RB 33 2240 S 79 St 477-0595-000 C-2, RB RB 34 2241 S 78 St 477-0557-000 C-2, RB RB 35 2236 S 78 St 477-0557-000 C-2, RB RB 36 2240 S 78 ST 477-0556-000 C-2, RB RB 37 7726 W Lincoln Ave 477-0553-000 C-2, RB RB 38 7718 W Lincoln Ave 477-0550-000 C-2, RB RB 39 2233 S 80 St 477-0550-000 C-2, RB RB 40 2315 S 76 St 476-0660-000 C-2, RB RB 41 2232 S 77 St 488-0025-000 C-2, RB RB 42 2316 S 77 St 488-0025-000 C-2, RB RB 43 2255-57 S 76 St 476-0660-000 C-2, RB RB 44 2315 S 76 St 476-0660-000 C-2, RB RB	5	2215 S 92 St	479-0796-000	C-2, RB	RB
8 8733 W Lincoln Ave 487-0011-000 C-2, RB C-2 9 8727 W Lincoln Ave 487-0012-000 C-2, RB C-2 10 8723 W Lincoln Ave 487-0013-000 C-2, RB C-2 11 8717 W Lincoln Ave 487-0014-000 C-2, RB C-2 12 87** W Lincoln Ave 487-0014-001 C-2, RB C-2 13 2319 S 86 St 487-0028-003 C-2, RB RB 14 2317 S 85 St 487-0028-001 C-2, RB RB 15 8516 W Lincoln Ave 478-0493-001 C-2, RB RB 16 2316 S 85 St 487-0028-001 C-2, RB RB 17 8416-18 W Lincoln Ave 478-0493-001 C-2, RB RB 18 C-2 19 2315 S 84 St 487-0003-003 C-2, RB RB 19 2315 S 84 St 487-0004-000 C-2, RB C-2 19 2315 S 84 St 488-0492-000 C-2, RB RB 20 2316 S 84 St 488-0345-000 C-2, RB RB 21 2319-21 S 83 St 488-0345-000 C-2, RB RB 22 2312 S 83 St 488-0344-001 C-2, RB RB 23 2322-24 S 83 St 488-0344-001 C-2, RB RB 24 2321 S 82 St 488-0345-000 C-2, RB RB 25 2318-20 S 82 St 488-0342-000 C-2, RB RB 26 2317 S 81 St 488-0261-000 C-2, RB RB 27 2234 S 81 St 488-0261-000 C-2, RB RB 28 23 18 S 81 St 488-0261-000 C-2, RB RB 29 2237 S 80 St 477-0614-000 C-2, RB RB 30 2323 S 80 St 477-0614-000 C-2, RB RB 31 2240 S 80 St 477-0614-000 C-2, RB RB 32 2233 S 80 St 477-0614-000 C-2, RB RB 33 22240 S 79 St 477-0595-000 C-2, RB RB 34 2241 S 78 St 477-0595-000 C-2, RB RB 35 2236 S 78 St 477-0596-000 C-2, RB RB 36 2240 S 78 ST 477-0559-000 C-2, RB RB 37 7726 W Lincoln Ave 477-0556-000 C-2, RB RB 38 7718 W Lincoln Ave 477-0556-000 C-2, RB RB 39 2233-3 S 87 St 477-0556-000 C-2, RB RB 30 2233 S 77 St 477-0556-000 C-2, RB RB 31 2240 S 78 ST 477-0556-000 C-2, RB RB 32 2231 S 77 St 488-0025-000 C-2, RB RB 34 2241 S 78 St 477-0556-000 C-2, RB RB 35 2236 S 77 St 477-0550-000 C-2, RB RB 36 2236 S 77 St 477-0550-000 C-2, RB RB 37 7726 W Lincoln Ave 477-0550-000 C-2, RB RB 38 7718 W Lincoln Ave 477-0550-000 C-2, RB RB 44 2315 S 76 St 477-0640-000 C-2, RB RB 45 2255-57 S 76 St 477-0660-000 C-2, RB RB 46 2255-57 S 76 St 477-0660-000 C-2, RB RB 47 2255-57 S 76 St 477-0560-000 C-2, RB RB 48 2255-57 S 76 St 478-0020-000 C-2, RB RB 48 2255-57 S 76 St 476-0660-000 C-2, RB RB	6	9121-27 W Lincoln Ave	487-0091-000	C-2, RB	C-2
9 8727 W Lincoln Ave 487-0012-000 C-2, RB C-2 10 8723 W Lincoln Ave 487-0013-000 C-2, RB C-2 11 8717 W Lincoln Ave 487-0014-000 C-2, RB C-2 12 87** W Lincoln Ave 487-0017-001 C-2, RB C-2 13 2319 S 86 St 487-0023-003 C-2, RB RB 14 2317 S 85 St 487-0023-001 C-2, RB RB 15 8516 W Lincoln Ave 478-0493-001 C-2, RB RB 16 2316 S 85 St 487-0003-003 C-2, RB RB 17 8416-18 W Lincoln Ave 478-0493-001 C-2, RB RB 17 8416-18 W Lincoln Ave 478-0490-000 C-2, RB RB 19 2315 S 84 St 487-0004-001 C-2, RB RB 20 2316 S 84 St 488-0373-001 C-2, RB RB 21 2319-21 S 83 St 488-0352-000 C-2, RB RB 22 2312 S 83 St 488-0352-000 C-2, RB RB 23 2322-24 S 83 St 488-0352-000 C-2, RB RB 24 2321 S 82 St 488-0352-000 C-2, RB RB 25 2318-20 S 82 St 488-0327-000 C-2, RB RB 26 2317 S 81 St 488-0327-000 C-2, RB RB 27 2234 S 81 St 488-0327-000 C-2, RB RB 28 2318-20 S 82 St 488-0242-001 C-2, RB RB 29 2237 S 80 St 488-0242-001 C-2, RB RB 20 2316 S 81 St 488-0242-001 C-2, RB RB 21 2319-21 S 83 St 488-0242-001 C-2, RB RB 22 2312 S 83 St 488-0242-001 C-2, RB RB 23 2322-34 S 81 St 488-0240-000 C-2, RB RB 24 2321 S 81 St 488-0240-000 C-2, RB RB 25 2318-20 S 82 St 488-0240-000 C-2, RB RB 26 2317 S 81 St 488-0261-000 C-2, RB RB 27 2234 S 81 St 488-0261-000 C-2, RB RB 28 2316 S 81 St 488-0261-000 C-2, RB RB 29 2237 S 80 St 477-0610-000 C-2, RB RB 30 2323 S 80 St 477-0610-000 C-2, RB RB 31 2240 S 80 St 477-0690-000 C-2, RB RB 32 2223 S 79 St 477-0690-000 C-2, RB RB 33 2240 S 79 St 477-0590-000 C-2, RB RB 34 2241 S 78 St 477-0590-000 C-2, RB RB 35 2236 S 78 St 477-0590-000 C-2, RB RB 36 2240 S 79 St 477-0590-000 C-2, RB RB 37 7726 W Lincoln Ave 477-0550-000 C-2, RB RB 39 2233-S5 S 77 St 477-0550-000 C-2, RB RB 40 2315 S 76 St 478-0600-000 C-2, RB RB 41 2232 S 77 St 477-0560-000 C-2, RB RB 42 2316 S 77 St 477-0560-000 C-2, RB RB 43 2255-57 S 76 St 477-0600-000 C-2, RB RB 44 2315 S 76 St 478-0600-000 C-2, RB RB 44 2315 S 76 St 478-0600-000 C-2, RB RB 45 2256 S 76 St 476-0600-000 C-2, RB RB	7	9105 W Lincoln Ave	487-0088-001	C-2, RB	C-2
10 8723 W Lincoln Ave 487-0013-000 C-2, RB C-2 11 8717 W Lincoln Ave 487-0014-000 C-2, RB C-2 12 87** W Lincoln Ave 487-0017-001 C-2, RB C-2 13 2319 S 86 St 487-0023-003 C-2, RB RB 14 2317 S 85 St 487-0028-001 C-2, RB RB 15 8516 W Lincoln Ave 478-0493-001 C-2, RB RB 16 2316 S 85 St 487-003-003 C-2, RB RB 17 8416-18 W Lincoln Ave 478-0493-001 C-2, RB RB 17 8416-18 W Lincoln Ave 478-0493-000 C-2, RB C-2 18 2237-39 S 84 St 487-0004-000 C-2, RB RB 20 2316 S 84 St 487-0004-001 C-2, RB RB 21 2319-21 S 83 St 488-0352-000 C-2, RB RB 22 2312 S 83 St 488-0352-000 C-2, RB RB 23 2322-24 S 83 St 488-0345-000 C-2, RB RB 24 2321 S 82 St 488-0345-000 C-2, RB RB 25 2318-20 S 82 St 488-0345-000 C-2, RB RB 26 2317 S 81 St 488-0345-000 C-2, RB RB 27 2234 S 81 St 488-034001 C-2, RB RB 28 2316 S 81 St 488-0242-001 C-2, RB RB 29 2237 S 80 St 488-0242-001 C-2, RB RB 20 2316 S 84 St 488-0345-000 C-2, RB RB 21 2339-21 S 83 St 488-0345-000 C-2, RB RB 22 2318-20 S 82 St 488-0242-001 C-2, RB RB 23 2322-24 S 83 St 488-0242-001 C-2, RB RB 24 2321 S 83 St 488-0240-000 C-2, RB RB 25 2318-20 S 82 St 488-0240-000 C-2, RB RB 26 2317 S 81 St 488-0240-000 C-2, RB RB 27 2234 S 81 St 477-0614-000 C-2, RB RB 28 2316 S 81 St 488-0261-000 C-2, RB RB 30 2323 S 80 St 477-0610-000 C-2, RB RB 31 2240 S 80 St 477-0610-000 C-2, RB RB 32 2233 S 79 St 477-0610-000 C-2, RB RB 33 2240 S 79 St 477-06595-000 C-2, RB RB 34 2241 S 78 St 477-0595-000 C-2, RB RB 35 2236 S 78 St 477-0595-000 C-2, RB RB 36 2240 S 79 St 477-0595-000 C-2, RB RB 37 7726 W Lincoln Ave 477-0556-000 C-2, RB RB 39 2233-35 S 77 St 477-0556-000 C-2, RB RB 30 2233-35 S 77 St 477-0556-000 C-2, RB RB 31 7718 W Lincoln Ave 477-0556-000 C-2, RB RB 34 2241 S 78 St 477-0556-000 C-2, RB RB 35 2236 S 76 St 477-0550-000 C-2, RB RB 36 2240 S 78 ST 477-0556-000 C-2, RB RB 37 7726 W Lincoln Ave 477-0556-000 C-2, RB RB 38 7718 W Lincoln Ave 477-0556-000 C-2, RB RB 39 2233-35 S 77 St 477-0560-000 C-2, RB RB 40 2317 S 77 St 488-0002-000 C-2, RB RB 41 2232 S 77 St 478-0000 C-2, RB RB 42 2236 S 76 St 478-00000 C-2	8	8733 W Lincoln Ave	487-0011-000	C-2, RB	C-2
11         8717 W Lincoln Ave         487-0014-000         C-2, RB         C-2           12         87** W Lincoln Ave         487-0017-001         C-2, RB         C-2           13         2319 S 86 St         487-0023-003         C-2, RB         RB           14         2317 S 85 St         487-0028-001         C-2, RB         RB           15         8516 W Lincoln Ave         478-0493-001         C-2, RB         RC           16         2316 S 85 St         487-0003-003         C-2, RB         RB           17         8416-18 W Lincoln Ave         478-0492-000         C-2, RB         C-2           18         2237-39 S 84 St         478-0492-000         C-2, RB         C-2           19         2315 S 84 St         487-0004-001         C-2, RB         RB           20         2316 S 84 St         488-0373-001         C-2, RB         RB           21         2319-21 S 83 St         488-0352-000         C-2, RB         RB           22         2312 S 83 St         488-0345-000         C-2, RB         RB           23         2322-24 S 83 St         488-0327-000         C-2, RB         RB           24         2321 S 82 St         488-0241-001         C-2, RB         RB <td>9</td> <td>8727 W Lincoln Ave</td> <td>487-0012-000</td> <td>C-2, RB</td> <td>C-2</td>	9	8727 W Lincoln Ave	487-0012-000	C-2, RB	C-2
12 87** W Lincoln Ave 487-0017-001 C-2, RB RB RB   13 2319 S 86 St 487-0023-003 C-2, RB RB   14 2317 S 85 St 487-0028-001 C-2, RB RB   15 8516 W Lincoln Ave 478-0493-001 C-2, RB RB   16 2316 S 85 St 487-0003-003 C-2, RB RB   17 8416-18 W Lincoln Ave 478-0490-000 C-2, RB C-2   18 2237-39 S 84 St 478-0492-000 C-2, RB C-2   19 2315 S 84 St 487-0004-001 C-2, RB RB   20 2316 S 84 St 487-0004-001 C-2, RB RB   20 2316 S 84 St 488-0373-001 C-2, RB RB   21 2319-21 S 83 St 488-0352-000 C-2, RB RB   22 2312 S 83 St 488-0345-000 C-2, RB RB   23 2322-24 S 83 St 488-0344-001 C-2, RB RB   24 2321 S 82 St 488-0344-001 C-2, RB RB   25 2318-20 S 82 St 488-0242-001 C-2, RB RB   26 2317 S 81 St 488-0242-001 C-2, RB RB   27 2234 S 81 St 488-0261-000 C-2, RB RB   28 2316 S 81 St 488-0261-000 C-2, RB RB   29 2237 S 80 St 477-0614-000 C-2, RB RB   29 2237 S 80 St 477-0614-000 C-2, RB RB   30 2323 S 80 St 477-0595-000 C-2, RB RB   31 2240 S 80 St 477-0595-000 C-2, RB RB   32 2233 S 79 St 477-0596-000 C-2, RB RB   33 2240 S 79 St 477-0576-000 C-2, RB RB   34 2241 S 78 St 477-0576-000 C-2, RB RB   35 2236 S 78 St 477-0579-001 C-2, RB RB   36 2240 S 78 ST 477-0576-000 C-2, RB RB   37 7726 W Lincoln Ave 477-0554-000 C-2, RB RB   38 7718 W Lincoln Ave 477-0553-000 C-2, RB RB   39 2233-35 S 77 St 477-0550-000 C-2, RB RB   40 22315 S 77 St 488-0025-000 C-2, RB RB   41 2232 S 77 St 488-0025-000 C-2, RB RB   42 2316 S 78 St 477-0550-001 C-2, RB RB   43 2255-57 S 76 St 477-0550-000 C-2, RB RB   44 2316 S 77 St 488-0025-000 C-2, RB RB   45 2256 S 76 St 476-0660-000 C-2, RB RB   46 2256 S 76 St 476-0660-000 C-2, RB RB   47 2256 S 76 St 476-0660-000 C-2, RB RB   48 2256 S 76 St 476-0660-000 C-2, RB RB   48 2256 S 76 St 476-0660-000 C-2, RB RB   48 2255-57 S 76 St 477-05000 C-2, RB RB   48 2255-57 S 76 St 477-05000 C-2, RB RB   48 2255-57 S 76 St 477-05000 C-2, RB RB   48 2255-57 S 76 St 477-05000 C-2, RB RB   48 2255-57 S 76 St 477-05000 C-2, RB RB   48 2255-57 S 76 St 477-05000 C-2, RB RB   48 2255-57 S 76 St 477-05000 C-2, RB RB   48 2255-57 S 76	10	8723 W Lincoln Ave	487-0013-000	C-2, RB	C-2
13	11	8717 W Lincoln Ave	487-0014-000	C-2, RB	C-2
14       2317 S 85 St       487-0028-001       C-2, RB       RB         15       8516 W Lincoln Ave       478-0493-001       C-2, RB       RC         16       2316 S 85 St       487-0003-003       C-2, RB       RB         17       8416-18 W Lincoln Ave       478-0490-000       C-2, RB       C-2         18       2237-39 S 84 St       478-0492-000       C-2, RB       C-2         19       2315 S 84 St       487-0004-001       C-2, RB       RB         20       2316 S 84 St       488-0352-000       C-2, RB       RB         21       2319-21 S 83 St       488-0345-000       C-2, RB       RB         22       2312 S 83 St       488-0345-000       C-2, RB       RB         23       2322-24 S 83 St       488-0344-001       C-2, RB       RB         24       2321 S 82 St       488-0327-000       C-2, RB       RB         25       2318-20 S 82 St       488-0261-000       C-2, RB       RB         26       2317 S 81 St       488-0218-000       C-2, RB       RB         27       2234 S 81 St       477-0614-000       C-2, RB       RB         28       2316 S 81 St       477-05900       C-2, RB       RB <td>12</td> <td>87** W Lincoln Ave</td> <td>487-0017-001</td> <td>C-2, RB</td> <td>C-2</td>	12	87** W Lincoln Ave	487-0017-001	C-2, RB	C-2
15         8516 W Lincoln Ave         478-0493-001         C-2, RB         RB           16         2316 S 85 St         487-0003-003         C-2, RB         RB           17         8416-18 W Lincoln Ave         478-0490-000         C-2, RB         C-2           18         2237-39 S 84 St         478-0492-000         C-2, RB         C-2           19         2315 S 84 St         487-0004-001         C-2, RB         RB           20         2316 S 84 St         488-0373-001         C-2, RB         RB           21         2319-21 S 83 St         488-0352-000         C-2, RB         RB           21         2319-21 S 83 St         488-0345-000         C-2, RB         RB           23         2322-24 S 83 St         488-0344-001         C-2, RB         RB           23         2322-24 S 83 St         488-0344-001         C-2, RB         RB           24         2321 S 82 St         488-0341-000         C-2, RB         RB           25         2318-20 S 82 St         488-0241-000         C-2, RB         RB           26         2317 S 81 St         477-0614-000         C-2, RB         RB           27         2234 S 80 St         477-05900         C-2, RB         RB </td <td>13</td> <td>2319 S 86 St</td> <td>487-0023-003</td> <td>C-2, RB</td> <td>RB</td>	13	2319 S 86 St	487-0023-003	C-2, RB	RB
16       2316 S 85 St       487-0003-003       C-2, RB       RB         17       8416-18 W Lincoln Ave       478-0490-000       C-2, RB       C-2         18       2237-39 S 84 St       478-0492-000       C-2, RB       C-2         19       2315 S 84 St       487-0004-001       C-2, RB       RB         20       2316 S 84 St       488-0373-001       C-2, RB       RB         21       2319-21 S 83 St       488-0352-000       C-2, RB       RB         22       2312 S 83 St       488-0345-000       C-2, RB       RB         23       2322-24 S 83 St       488-0344-001       C-2, RB       RB         24       2321 S 82 St       488-0344-001       C-2, RB       RB         25       2318-20 S 82 St       488-0242-001       C-2, RB       RB         26       2317 S 81 St       488-0218-000       C-2, RB       RB         27       2234 S 81 St       488-0218-000       C-2, RB       RB         28       2316 S 81 St       477-0614-000       C-2, RB       RB         30       2323 S 80 St       477-0595-000       C-2, RB       RB         31       2240 S 79 St       477-0599-001       C-2, RB       RB	14	2317 S 85 St	487-0028-001	C-2, RB	RB
17       8416-18 W Lincoln Ave       478-0490-000       C-2, RB       C-2         18       2237-39 S 84 St       478-0492-000       C-2, RB       C-2         19       2315 S 84 St       487-0004-001       C-2, RB       RB         20       2316 S 84 St       488-0373-001       C-2, RB       RB         21       2319-21 S 83 St       488-0352-000       C-2, RB       RB         22       2312 S 83 St       488-0345-000       C-2, RB       RB         23       2322-24 S 83 St       488-0345-000       C-2, RB       RB         24       2321 S 82 St       488-0327-000       C-2, RB       RB         25       2318-20 S 82 St       488-0221-000       C-2, RB       RB         26       2317 S 81 St       488-0221-000       C-2, RB       RB         27       2234 S 81 St       477-0614-000       C-2, RB       RB         28       2316 S 81 St       477-0510-000       C-2, RB       RB         30       2323 S 80 St       477-0595-000       C-2, RB       RB         31       2240 S 80 St       477-0595-000       C-2, RB       RB         32       2233 S 79 St       477-0570-000       C-2, RB       RB	15	8516 W Lincoln Ave	478-0493-001	C-2, RB	RC
18       2237-39 S 84 St       478-0492-000       C-2, RB       C-2         19       2315 S 84 St       487-0004-001       C-2, RB       RB         20       2316 S 84 St       488-0373-001       C-2, RB       RB         21       2319-21 S 83 St       488-0352-000       C-2, RB       RB         22       2312 S 83 St       488-0345-000       C-2, RB       RB         23       2322-24 S 83 St       488-0344-001       C-2, RB       RB         24       2321 S 82 St       488-0327-000       C-2, RB       RB         25       2318-20 S 82 St       488-0327-000       C-2, RB       RB         26       2317 S 81 St       488-0242-001       C-2, RB       RB         27       2234 S 81 St       488-0261-000       C-2, RB       RB         28       2316 S 81 St       488-0218-000       C-2, RB       RB         29       2237 S 80 St       477-0614-000       C-2, RB       RB         30       2323 S 80 St       477-0595-000       C-2, RB       RB         31       2240 S 80 St       477-0595-000       C-2, RB       RB         32       2233 S 79 St       477-0579-001       C-2, RB       RB	16	2316 S 85 St	487-0003-003	C-2, RB	RB
18       2237-39 S 84 St       478-0492-000       C-2, RB       C-2         19       2315 S 84 St       487-0004-001       C-2, RB       RB         20       2316 S 84 St       488-0373-001       C-2, RB       RB         21       2319-21 S 83 St       488-0352-000       C-2, RB       RB         22       2312 S 83 St       488-0345-000       C-2, RB       RB         23       2322-24 S 83 St       488-0347-000       C-2, RB       RB         24       2321 S 82 St       488-0327-000       C-2, RB       RB         25       2318-20 S 82 St       488-0242-001       C-2, RB       RB         26       2317 S 81 St       488-0261-000       C-2, RB       RB         27       2234 S 81 St       488-0218-000       C-2, RB       RB         28       2316 S 81 St       488-0218-000       C-2, RB       RB         29       2237 S 80 St       477-0610-000       C-2, RB       RB         30       2323 S 80 St       477-0595-000       C-2, RB       RB         31       2240 S 80 St       477-0595-000       C-2, RB       RB         32       2233 S 79 St       477-0576-000       C-2, RB       RB	17	8416-18 W Lincoln Ave	478-0490-000	C-2, RB	C-2
20	18	2237-39 S 84 St	478-0492-000		C-2
21	19	2315 S 84 St	487-0004-001	C-2, RB	RB
22       2312 S 83 St       488-0345-000       C-2, RB       RB         23       2322-24 S 83 St       488-0344-001       C-2, RB       RB         24       2321 S 82 St       488-0327-000       C-2, RB       RB         25       2318-20 S 82 St       488-0242-001       C-2, RB       RB         26       2317 S 81 St       488-0242-000       C-2, RB       RB         27       2234 S 81 St       477-0614-000       C-2, RB       RB         28       2316 S 81 St       488-0218-000       C-2, RB       RB         29       2237 S 80 St       477-0610-000       C-2, RB       RB         30       2323 S 80 St       477-0836-000       C-2, RB       RB         31       2240 S 80 St       477-0595-000       C-2, RB       RB         32       2233 S 79 St       477-0591-000       C-2, RB       RB         33       2240 S 79 St       477-0579-001       C-2, RB       RB         34       2241 S 78 St       477-0557-000       C-2, RB       RB         35       2236 S 78 St       477-0556-000       C-2, RB       RB         36       2240 S 78 ST       477-0550-001       C-2, RB       RB <td< td=""><td>20</td><td>2316 S 84 St</td><td>488-0373-001</td><td>C-2, RB</td><td>RB</td></td<>	20	2316 S 84 St	488-0373-001	C-2, RB	RB
23       2322-24 S 83 St       488-0344-001       C-2, RB       RB         24       2321 S 82 St       488-0327-000       C-2, RB       RB         25       2318-20 S 82 St       488-0242-001       C-2, RB       RB         26       2317 S 81 St       488-0261-000       C-2, RB       RB         27       2234 S 81 St       477-0614-000       C-2, RB       RB         28       2316 S 81 St       488-0218-000       C-2, RB       RB         29       2237 S 80 St       477-0610-000       C-2, RB       RB         30       2323 S 80 St       477-0595-000       C-2, RB       RB         31       2240 S 80 St       477-0595-000       C-2, RB       RB         32       2233 S 79 St       477-0591-000       C-2, RB       RB         33       2240 S 79 St       477-0579-001       C-2, RB       RB         34       2241 S 78 St       477-0576-000       C-2, RB       RB         35       2236 S 78 St       477-0556-000       C-2, RB       RB         36       2240 S 77 St       477-0550-001       C-2, RB       RB         37       7726 W Lincoln Ave       477-0550-001       C-2, RB       RB	21	2319-21 S 83 St	488-0352-000	C-2, RB	RB
24       2321 S 82 St       488-0327-000       C-2, RB       RB         25       2318-20 S 82 St       488-0242-001       C-2, RB       RB         26       2317 S 81 St       488-0261-000       C-2, RB       RB         27       2234 S 81 St       477-0614-000       C-2, RB       RB         28       2316 S 81 St       488-0218-000       C-2, RB       RB         29       2237 S 80 St       477-0610-000       C-2, RB       RB         30       2323 S 80 St       477-0595-000       C-2, RB       RB         31       2240 S 80 St       477-0595-000       C-2, RB       RB         32       2233 S 79 St       477-0591-000       C-2, RB       RB         33       2240 S 79 St       477-0576-000       C-2, RB       RB         34       2241 S 78 St       477-0576-000       C-2, RB       RB         35       2236 S 78 St       477-0556-000       C-2, RB       RB         36       2240 S 78 ST       477-0554-000       C-2, RB       RB         37       7726 W Lincoln Ave       477-0550-001       C-2, RB       RB         39       2233-35 S 77 St       477-0550-001       C-2, RB       RB	22	2312 S 83 St	488-0345-000	C-2, RB	RB
25       2318-20 S 82 St       488-0242-001       C-2, RB       RB         26       2317 S 81 St       488-0261-000       C-2, RB       RB         27       2234 S 81 St       477-0614-000       C-2, RB       RB         28       2316 S 81 St       488-0218-000       C-2, RB       RB         29       2237 S 80 St       477-0610-000       C-2, RB       RB         30       2323 S 80 St       477-0836-000       C-2, RB       RB         31       2240 S 80 St       477-0595-000       C-2, RB       RB         32       2233 S 79 St       477-0591-000       C-2, RB       RB         33       2240 S 79 St       477-0579-001       C-2, RB       RB         34       2241 S 78 St       477-0576-000       C-2, RB       RB         35       2236 S 78 St       477-0557-000       C-2, RB       RB         36       2240 S 78 ST       477-0554-000       C-2, RB       RB         37       7726 W Lincoln Ave       477-0553-000       C-2, RB       RB         39       2233-35 S 77 St       477-0550-001       C-2, RB       RB         40       2317 S 77 St       488-0046-000       C-2, RB       RB	23	2322-24 S 83 St	488-0344-001	C-2, RB	RB
26       2317 S 81 St       488-0261-000       C-2, RB       RB         27       2234 S 81 St       477-0614-000       C-2, RB       RB         28       2316 S 81 St       488-0218-000       C-2, RB       RB         29       2237 S 80 St       477-0610-000       C-2, RB       RB         30       2323 S 80 St       477-0836-000       C-2, RB       RB         31       2240 S 80 St       477-0595-000       C-2, RB       RB         32       2233 S 79 St       477-0591-000       C-2, RB       RB         33       2240 S 79 St       477-0579-001       C-2, RB       RB         34       2241 S 78 St       477-0576-000       C-2, RB       RB         35       2236 S 78 St       477-0557-000       C-2, RB       RB         36       2240 S 78 ST       477-0556-000       C-2, RB       RB         37       7726 W Lincoln Ave       477-0554-000       C-2, RB       RB         38       7718 W Lincoln Ave       477-0550-001       C-2, RB       RB         40       2317 S 77 St       488-0046-000       C-2, RB       RB         41       2232 S 77 St       477-0540-000       C-2, RB       RB	24	2321 S 82 St	488-0327-000	C-2, RB	RB
27       2234 S 81 St       477-0614-000       C-2, RB       RB         28       2316 S 81 St       488-0218-000       C-2, RB       RB         29       2237 S 80 St       477-0610-000       C-2, RB       RB         30       2323 S 80 St       477-0836-000       C-2, RB       RB         31       2240 S 80 St       477-0595-000       C-2, RB       RB         32       2233 S 79 St       477-0591-000       C-2, RB       RB         33       2240 S 79 St       477-0579-001       C-2, RB       RB         34       2241 S 78 St       477-0576-000       C-2, RB       RB         35       2236 S 78 St       477-0557-000       C-2, RB       RB         36       2240 S 78 ST       477-0556-000       C-2, RB       RB         37       7726 W Lincoln Ave       477-0554-000       C-2, RB       RB         38       7718 W Lincoln Ave       477-0550-001       C-2, RB       RB         40       2317 S 77 St       488-0046-000       C-2, RB       RB         41       2232 S 77 St       477-0540-000       C-2, RB       RB         42       2316 S 77 St       488-0025-000       C-2, RB       RB	25	2318-20 S 82 St	488-0242-001	C-2, RB	RB
28       2316 S 81 St       488-0218-000       C-2, RB       RB         29       2237 S 80 St       477-0610-000       C-2, RB       RB         30       2323 S 80 St       477-0836-000       C-2, RB       RB         31       2240 S 80 St       477-0595-000       C-2, RB       RB         32       2233 S 79 St       477-0591-000       C-2, RB       RB         33       2240 S 79 St       477-0579-001       C-2, RB       RB         34       2241 S 78 St       477-0576-000       C-2, RB       RB         35       2236 S 78 St       477-0557-000       C-2, RB       RB         36       2240 S 78 ST       477-0556-000       C-2, RB       RB         37       7726 W Lincoln Ave       477-0554-000       C-2, RB       RB         38       7718 W Lincoln Ave       477-0553-000       C-2, RB       RB         39       2233-35 S 77 St       477-0550-001       C-2, RB       RB         40       2317 S 77 St       488-0046-000       C-2, RB       RB         41       2232 S 77 St       477-0540-000       C-2, RB       RB         42       2316 S 77 St       488-0025-000       C-2, RB       RB	26	2317 S 81 St	488-0261-000	C-2, RB	RB
29       2237 S 80 St       477-0610-000       C-2, RB       RB         30       2323 S 80 St       477-0836-000       C-2, RB       RB         31       2240 S 80 St       477-0595-000       C-2, RB       RB         32       2233 S 79 St       477-0591-000       C-2, RB       RB         33       2240 S 79 St       477-0579-001       C-2, RB       RB         34       2241 S 78 St       477-0576-000       C-2, RB       RB         35       2236 S 78 St       477-0557-000       C-2, RB       RB         36       2240 S 78 ST       477-0556-000       C-2, RB       RB         37       7726 W Lincoln Ave       477-0554-000       C-2, RB       RB         38       7718 W Lincoln Ave       477-0550-001       C-2, RB       RB         40       2317 S 77 St       488-0046-000       C-2, RB       RB         41       2232 S 77 St       477-0540-000       C-2, RB       RB         42       2316 S 77 St       488-0025-000       C-2, RB       RB         43       2255-57 S 76 St       477-0820-000       C-2, RB       RB         44       2315 S 76 St       476-0660-000       C-2, RB       RB <td>27</td> <td>2234 S 81 St</td> <td>477-0614-000</td> <td>C-2, RB</td> <td>RB</td>	27	2234 S 81 St	477-0614-000	C-2, RB	RB
30	28	2316 S 81 St	488-0218-000	C-2, RB	RB
31       2240 S 80 St       477-0595-000       C-2, RB       RB         32       2233 S 79 St       477-0591-000       C-2, RB       RB         33       2240 S 79 St       477-0579-001       C-2, RB       RB         34       2241 S 78 St       477-0576-000       C-2, RB       RB         35       2236 S 78 St       477-0557-000       C-2, RB       RB         36       2240 S 78 ST       477-0556-000       C-2, RB       RB         37       7726 W Lincoln Ave       477-0554-000       C-2, RB       RB         38       7718 W Lincoln Ave       477-0553-000       C-2, RB       RB         39       2233-35 S 77 St       477-0550-001       C-2, RB       RB         40       2317 S 77 St       488-0046-000       C-2, RB       RB         41       2232 S 77 St       477-0540-000       C-2, RB       RB         42       2316 S 77 St       488-0025-000       C-2, RB       RB         43       2255-57 S 76 St       477-0820-000       C-2, RB       RB         44       2315 S 76 St       488-0002-003       C-2, RB       RB         45       2256 S 76 St       476-0660-000       C-2, RB       RB <td>29</td> <td>2237 S 80 St</td> <td>477-0610-000</td> <td>C-2, RB</td> <td>RB</td>	29	2237 S 80 St	477-0610-000	C-2, RB	RB
32       2233 S 79 St       477-0591-000       C-2, RB       RB         33       2240 S 79 St       477-0579-001       C-2, RB       RB         34       2241 S 78 St       477-0576-000       C-2, RB       RB         35       2236 S 78 St       477-0557-000       C-2, RB       RB         36       2240 S 78 ST       477-0556-000       C-2, RB       RB         37       7726 W Lincoln Ave       477-0554-000       C-2, RB       RB         38       7718 W Lincoln Ave       477-0553-000       C-2, RB       RB         39       2233-35 S 77 St       477-0550-001       C-2, RB       RB         40       2317 S 77 St       488-0046-000       C-2, RB       RB         41       2232 S 77 St       477-0540-000       C-2, RB       RB         42       2316 S 77 St       488-0025-000       C-2, RB       RB         43       2255-57 S 76 St       477-0820-000       C-2, RB       RB         44       2315 S 76 St       488-0002-003       C-2, RB       RB         45       2256 S 76 St       476-0660-000       C-2, RB       RB	30	2323 S 80 St	477-0836-000	C-2, RB	RB
33	31	2240 S 80 St	477-0595-000	C-2, RB	RB
34       2241 S 78 St       477-0576-000       C-2, RB       RB         35       2236 S 78 St       477-0557-000       C-2, RB       RB         36       2240 S 78 ST       477-0556-000       C-2, RB       RB         37       7726 W Lincoln Ave       477-0554-000       C-2, RB       RB         38       7718 W Lincoln Ave       477-0553-000       C-2, RB       RB         39       2233-35 S 77 St       477-0550-001       C-2, RB       RB         40       2317 S 77 St       488-0046-000       C-2, RB       RB         41       2232 S 77 St       477-0540-000       C-2, RB       RB         42       2316 S 77 St       488-0025-000       C-2, RB       RB         43       2255-57 S 76 St       477-0820-000       C-2, RB       RB         44       2315 S 76 St       488-0002-003       C-2, RB       RB         44       2315 S 76 St       476-0660-000       C-2, RB       RB	32	2233 S 79 St	477-0591-000	C-2, RB	RB
35       2236 S 78 St       477-0557-000       C-2, RB       RB         36       2240 S 78 ST       477-0556-000       C-2, RB       RB         37       7726 W Lincoln Ave       477-0554-000       C-2, RB       RB         38       7718 W Lincoln Ave       477-0553-000       C-2, RB       RB         39       2233-35 S 77 St       477-0550-001       C-2, RB       RB         40       2317 S 77 St       488-0046-000       C-2, RB       RB         41       2232 S 77 St       477-0540-000       C-2, RB       RB         42       2316 S 77 St       488-0025-000       C-2, RB       RB         43       2255-57 S 76 St       477-0820-000       C-2, RB       RB         44       2315 S 76 St       488-0002-003       C-2, RB       C-2         45       2256 S 76 St       476-0660-000       C-2, RB       RB	33	2240 S 79 St	477-0579-001	C-2, RB	RB
36       2240 S 78 ST       477-0556-000       C-2, RB       RB         37       7726 W Lincoln Ave       477-0554-000       C-2, RB       RB         38       7718 W Lincoln Ave       477-0553-000       C-2, RB       RB         39       2233-35 S 77 St       477-0550-001       C-2, RB       RB         40       2317 S 77 St       488-0046-000       C-2, RB       RB         41       2232 S 77 St       477-0540-000       C-2, RB       RB         42       2316 S 77 St       488-0025-000       C-2, RB       RB         43       2255-57 S 76 St       477-0820-000       C-2, RB       RB         44       2315 S 76 St       488-0002-003       C-2, RB       C-2         45       2256 S 76 St       476-0660-000       C-2, RB       RB	34	2241 S 78 St	477-0576-000	C-2, RB	RB
37       7726 W Lincoln Ave       477-0554-000       C-2, RB       RB         38       7718 W Lincoln Ave       477-0553-000       C-2, RB       RB         39       2233-35 S 77 St       477-0550-001       C-2, RB       RB         40       2317 S 77 St       488-0046-000       C-2, RB       RB         41       2232 S 77 St       477-0540-000       C-2, RB       RB         42       2316 S 77 St       488-0025-000       C-2, RB       RB         43       2255-57 S 76 St       477-0820-000       C-2, RB       RB         44       2315 S 76 St       488-0002-003       C-2, RB       C-2         45       2256 S 76 St       476-0660-000       C-2, RB       RB	35	2236 S 78 St	477-0557-000	C-2, RB	RB
38       7718 W Lincoln Ave       477-0553-000       C-2, RB       RB         39       2233-35 S 77 St       477-0550-001       C-2, RB       RB         40       2317 S 77 St       488-0046-000       C-2, RB       RB         41       2232 S 77 St       477-0540-000       C-2, RB       RB         42       2316 S 77 St       488-0025-000       C-2, RB       RB         43       2255-57 S 76 St       477-0820-000       C-2, RB       RB         44       2315 S 76 St       488-0002-003       C-2, RB       C-2         45       2256 S 76 St       476-0660-000       C-2, RB       RB	36	2240 S 78 ST	477-0556-000	C-2, RB	RB
39	37	7726 W Lincoln Ave	477-0554-000	C-2, RB	RB
40       2317 S 77 St       488-0046-000       C-2, RB       RB         41       2232 S 77 St       477-0540-000       C-2, RB       RB         42       2316 S 77 St       488-0025-000       C-2, RB       RB         43       2255-57 S 76 St       477-0820-000       C-2, RB       RB         44       2315 S 76 St       488-0002-003       C-2, RB       C-2         45       2256 S 76 St       476-0660-000       C-2, RB       RB	38	7718 W Lincoln Ave	477-0553-000	C-2, RB	RB
41       2232 S 77 St       477-0540-000       C-2, RB       RB         42       2316 S 77 St       488-0025-000       C-2, RB       RB         43       2255-57 S 76 St       477-0820-000       C-2, RB       RB         44       2315 S 76 St       488-0002-003       C-2, RB       C-2         45       2256 S 76 St       476-0660-000       C-2, RB       RB	39	2233-35 S 77 St	477-0550-001	C-2, RB	RB
42       2316 S 77 St       488-0025-000       C-2, RB       RB         43       2255-57 S 76 St       477-0820-000       C-2, RB       RB         44       2315 S 76 St       488-0002-003       C-2, RB       C-2         45       2256 S 76 St       476-0660-000       C-2, RB       RB	40	2317 S 77 St	488-0046-000	C-2, RB	RB
43       2255-57 S 76 St       477-0820-000       C-2, RB       RB         44       2315 S 76 St       488-0002-003       C-2, RB       C-2         45       2256 S 76 St       476-0660-000       C-2, RB       RB	41	2232 S 77 St	477-0540-000	C-2, RB	RB
44 2315 S 76 St 488-0002-003 C-2, RB C-2 45 2256 S 76 St 476-0660-000 C-2, RB RB	42	2316 S 77 St	488-0025-000	C-2, RB	RB
45 2256 S 76 St 476-0660-000 C-2, RB RB	43	2255-57 S 76 St	477-0820-000	C-2, RB	RB
· ·	44	2315 S 76 St	488-0002-003	C-2, RB	C-2
46 7530 W Lincoln Ave 476-0659-000 C-2, RB C-2			476-0660-000		
	46	7530 W Lincoln Ave	476-0659-000	C-2, RB	C-2

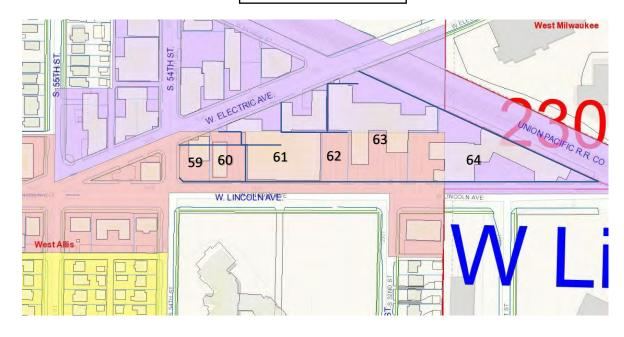
Map ID	Address	Taxkey	<b>Existing Zoning</b>	Proposed Zoning
47	2316 S 76 St	489-0361-001	C-2, RB	RB
48	2257 S 75 St	476-0655-000	C-2, RB	RB
49	2321 S 75 St	489-0335-000	C-2, RB	RB
50	2318 S 75 St	489-0330-000	C-2, RB	RB
51	2319 S 74 St	489-0307-000	C-2, RB	RB
52	2318 S 74 St	489-0299-000	C-2, RB	RB
53	2323 S 73 St	489-0278-000	C-2, RB	RB
54	2318 S 73 St	489-0270-002	C-2, RB	RB
55	2319 S 72 St	489-0246-000	C-2, RB	RB
EG	2307-2353 S 60 St & 6021-	490-0001-001		RC
56	6023 W Lincoln Ave	490-0001-001	C-2, RB	RC
57	5923 W Lincoln Ave	491-0148-000	C-2, RB	C-2
58	5909 W Lincoln Ave	491-0147-000	C-2, RB	C-2
59	5330 W Lincoln Ave	474-0012-000	C-2	M-1
60	5318 W Lincoln Ave	474-0011-001	M-1, C-2	M-1
61	5300 W Lincoln Ave	474-0010-002	M-1, C-2	M-1
62	52** W Lincoln Ave	474-0010-005	C-2	M-1
63	5132-5202 W Lincoln Ave	474-0008-003	M-1, C-2	M-1
64	5000-16 W Lincoln Ave	474-0007-003	M-1, C-2	M-1







# 59-6000 Block W. LINCOLNAVE. 57 58 15 0028 8





Tuesday, October 18, 2022 7:00 p.m.

Aaron Bahr and Shannon Schroeder 2237 S 80 St West Allis, WI 53219

NOTICE IS HEREBY GIVEN that the Common Council of the City of West Allis will conduct a public hearing on Tuesday October 18, 2022, at 7:00 P.M., or soon thereafter in the Common Council Chambers of West Allis City Hall, 7525 W. Greenfield Avenue, West Allis, Wisconsin on the:

Ordinance to amend section 19.01, the Official West Allis Zoning Map, for certain properties along the W. Lincoln Ave. corridor in alignment with the 2040 Comprehensive Plan.

Additional project information, comments or questions or concerns can be addressed by emailing <a href="mailto:planning@westalliswi.gov">planning@westalliswi.gov</a> or calling 414-302-8460.

You may express your opinion in writing to the <u>clerk@westalliswi.gov</u>, prior to the meeting, or in person at the public hearing at the above date, time and location.

Dated at West Allis, Wisconsin, this September 16 City Clerk PUBLISH: September 23, 2022 and September 30, 2022 O-2022-0145

#### NONDISCRIMINATION STATEMENT

The City of West Allis does not discriminate against individuals on the basis of race, color, religion, age, marital or veterans' status, sex, national origin, disability or any other legally protected status in the admission or access to, or treatment or employment in, its services, programs or activities.

#### AMERICANS WITH DISABILITIES ACT NOTICE

Upon reasonable notice, the City will furnish appropriate auxiliary aids and services, when necessary, to afford individuals with disabilities an equal opportunity to participate in and enjoy benefits of a service, program or activity provided by the City.

#### LIMITED ENGLISH PROFICIENCY STATEMENT



RE: Ordinance to amend section 19.01, the Official West Allis Zoning Map, for certain properties along the W. Lincoln Ave. corridor in alignment with the 2040 Comprehensive Plan

Dear property owner,

This letter is an invitation to attend the public hearing regarding rezoning properties along the Lincoln Ave corridor. Your property has been identified as a potential candidate for rezoning by the City of West Allis Common Council.

Most proposed rezonings will change a property's zoning from "split" (ex: C-2 commercial and RB residential) to the most appropriate district of the two. Properties directly along Lincoln Ave will typically be adjusted to solely a commercial district while properties that are not directly along Lincoln Ave will typically be adjusted to a residential-only district.

The proposed zoning changes are intended to:

- 1. Eliminate split zoning (where a single property is in multiple zoning districts) to avoid confusion
- 2. Align the corridor's zoning with the 2040 Comprehensive Plan and Future Land Use Map
- 3. Encourage more organized and consistent development
- 4. Guide future development towards the City's vision of a vibrant, active, commercial and residential mixed-use corridor

#### What this means for you

Zoning districts determine what uses are allowed and how a given property can be built upon. In most cases, rezoned properties will be unaffected. If rezoned, any existing uses will be allowed to continue to operate. Rezoning may impact what a property can be used for in the future and how new structures on the property can be built.

#### **Public Meeting Information**

**Location:** City Hall, 7525 W. Greenfield Ave.

**Date:** Tuesday, October 18

**Time:** 7:00 pm


If you have questions, please contact the Planning & Zoning office at <u>planning@westalliswi.gov</u>, or by calling Steve Schaer at (414) 302-8466 or Zac Roder at (414) 302-8465.


Steven J. Schaer, AICP

Manager, Planning & Zoning Office

11601 W Lincoln Ave - 2606-10 S 117 St	Map ID	Address	Taxkey	Existing Zoning	
2005-105 T17 ST 2 9333 W Lincoln Ave 486-0012-001 RA-3, RC C-2 3 2213 S 93 St 479-0775-000 C-2, RB RB 4 2214 S 93 St 479-0802-000 C-2, RB RB 5 2215 S 92 St 479-096-000 C-2, RB RB 6 9121-27 W Lincoln Ave 487-0091-000 C-2, RB C-2 7 9105 W Lincoln Ave 487-0091-000 C-2, RB C-2 8 8733 W Lincoln Ave 487-0011-000 C-2, RB C-2 9 8727 W Lincoln Ave 487-0012-000 C-2, RB C-2 10 8723 W Lincoln Ave 487-0013-000 C-2, RB C-2 11 8717 W Lincoln Ave 487-0013-000 C-2, RB C-2 12 87** W Lincoln Ave 487-0017-001 C-2, RB C-2 13 2319 S 86 St 487-0023-003 C-2, RB RB 14 2317 S 85 St 487-0023-003 C-2, RB RB 15 8516 W Lincoln Ave 478-0493-001 C-2, RB RB 16 2316 S 85 St 487-003-003 C-2, RB RB 17 8416-18 W Lincoln Ave 478-0490-000 C-2, RB RB 18 2237-39 S 84 St 478-0492-000 C-2, RB RB 20 2316 S 84 St 487-0024-000 C-2, RB RB 21 2319-21 S 83 St 488-0352-000 C-2, RB RB 22 2312 S 83 St 488-0352-000 C-2, RB RB 23 2322-24 S 83 St 488-0352-000 C-2, RB RB 24 2321 S 82 St 488-0327-000 C-2, RB RB 25 2318-20 S 82 St 488-0345-000 C-2, RB RB 26 2317 S 81 St 488-0344-001 C-2, RB RB 27 2234 S 81 St 488-034-000 C-2, RB RB 28 2316 S 81 St 488-034-000 C-2, RB RB 29 2237 S 80 St 488-034-000 C-2, RB RB 20 2316 S 84 St 488-034-000 C-2, RB RB 21 2319-21 S 83 St 488-034-000 C-2, RB RB 24 2321 S 82 St 488-0327-000 C-2, RB RB 25 2318-20 S 82 St 488-0327-000 C-2, RB RB 26 2317 S 81 St 488-034-000 C-2, RB RB 27 2234 S 81 St 488-034-000 C-2, RB RB 28 236 S 81 St 488-034-000 C-2, RB RB 29 2237 S 80 St 477-0614-000 C-2, RB RB 30 2232 S 80 St 477-0636-000 C-2, RB RB 31 2240 S 80 St 477-0656-000 C-2, RB RB 32 2233 S 79 St 477-0559-000 C-2, RB RB 33 2240 S 78 St 477-0559-000 C-2, RB RB 34 2241 S 78 St 477-0559-000 C-2, RB RB 35 2236 S 78 St 477-0550-001 C-2, RB RB 36 2240 S 78 ST 477-0550-000 C-2, RB RB 37 7726 W Lincoln Ave 477-0550-000 C-2, RB RB 38 7718 W Lincoln Ave 477-0550-000 C-2, RB RB 39 2233-35 S 77 St 477-0550-000 C-2, RB RB 31 2240 S 78 St 477-0550-000 C-2, RB RB 31 2240 S 76 St 477-0550-000 C-2, RB RB 31 2255-57 S 76 St 477-0560-000 C-2, RB RB 34 2255-57 S 76 St	1	11601 W Lincoln Ave -	183 0000 003		PC
3	ı	2606-10 S 117 St	403-9999-002	NA-1, NA-3, NO	NO
4         2214 S 93 St         479-0802-000         C-2, RB         RB           5         2215 S 92 St         479-0796-000         C-2, RB         C-2           6         9121-27 W Lincoln Ave         487-0091-000         C-2, RB         C-2           7         9105 W Lincoln Ave         487-0011-000         C-2, RB         C-2           8         8733 W Lincoln Ave         487-0012-000         C-2, RB         C-2           9         8727 W Lincoln Ave         487-0013-000         C-2, RB         C-2           10         8723 W Lincoln Ave         487-0013-000         C-2, RB         C-2           11         8717 W Lincoln Ave         487-0014-000         C-2, RB         C-2           12         87** W Lincoln Ave         487-0023-003         C-2, RB         C-2           13         2319 S 86 St         487-0028-001         C-2, RB         RB           14         2317 S 85 St         487-0028-001         C-2, RB         RB           15         8516 W Lincoln Ave         478-0493-001         C-2, RB         RB           17         8416-18 W Lincoln Ave         478-0492-000         C-2, RB         RB           17         8416-18 W Lincoln Ave         478-0492-000		9333 W Lincoln Ave	486-0012-001	RA-3, RC	C-2
5         2215 S 92 St         479-0796-000         C-2, RB         RB           6         9121-27 W Lincoln Ave         487-0091-000         C-2, RB         C-2           7         9105 W Lincoln Ave         487-0010-000         C-2, RB         C-2           8         8733 W Lincoln Ave         487-0011-000         C-2, RB         C-2           9         8727 W Lincoln Ave         487-0013-000         C-2, RB         C-2           10         8723 W Lincoln Ave         487-0014-000         C-2, RB         C-2           11         8717 W Lincoln Ave         487-0014-000         C-2, RB         C-2           12         87** W Lincoln Ave         487-0023-003         C-2, RB         C-2           13         2319 S 86 St         487-0028-001         C-2, RB         RB           14         2317 S 85 St         487-0028-001         C-2, RB         RB           15         8516 W Lincoln Ave         478-0493-001         C-2, RB         RC           16         2316 S 85 St         487-0003-003         C-2, RB         RB           17         8416-18 W Lincoln Ave         478-0490-000         C-2, RB         C-2           18         22315 S 84 St         487-0001-000         C-2, RB	3	2213 S 93 St	479-0775-000	C-2, RB	RB
6 9121-27 W Lincoln Ave 487-0091-000 C-2, RB C-2 7 9105 W Lincoln Ave 487-0088-001 C-2, RB C-2 8 8733 W Lincoln Ave 487-0011-000 C-2, RB C-2 9 8727 W Lincoln Ave 487-0012-000 C-2, RB C-2 10 8723 W Lincoln Ave 487-0013-000 C-2, RB C-2 11 8717 W Lincoln Ave 487-0013-000 C-2, RB C-2 12 87** W Lincoln Ave 487-0017-001 C-2, RB C-2 13 2319 S 86 St 487-0023-003 C-2, RB RB 14 2317 S 85 St 487-0023-003 C-2, RB RB 15 8516 W Lincoln Ave 478-0493-001 C-2, RB RB 16 2316 S 85 St 487-003-003 C-2, RB RB 17 8416-18 W Lincoln Ave 478-0493-001 C-2, RB RB 17 8416-18 W Lincoln Ave 478-0490-000 C-2, RB RB 18 2237-39 S 84 St 478-0492-000 C-2, RB RB 20 2316 S 84 St 488-0373-001 C-2, RB RB 21 2319-21 S 83 St 488-0345-000 C-2, RB RB 22 2312 S 83 St 488-0345-000 C-2, RB RB 23 2322-24 S 83 St 488-0345-000 C-2, RB RB 24 2321 S 82 St 488-0344-001 C-2, RB RB 25 2318-20 S 82 St 488-0344-001 C-2, RB RB 26 2317 S 81 St 488-0241-000 C-2, RB RB 27 2234 S 81 St 488-0261-000 C-2, RB RB 28 2316 S 81 St 488-0261-000 C-2, RB RB 29 2237 S 80 St 477-0614-000 C-2, RB RB 29 2237 S 80 St 477-0636-000 C-2, RB RB 30 2323 S 80 St 477-0836-000 C-2, RB RB 31 2240 S 80 St 477-0836-000 C-2, RB RB 32 2233 S 79 St 477-0536-000 C-2, RB RB 33 2240 S 79 St 477-0556-000 C-2, RB RB 34 2241 S 78 St 477-0556-000 C-2, RB RB 35 2236 S 78 St 477-0556-000 C-2, RB RB 36 2240 S 79 St 477-0556-000 C-2, RB RB 37 7726 W Lincoln Ave 477-0554-000 C-2, RB RB 38 7718 W Lincoln Ave 477-0554-000 C-2, RB RB 39 2233-35 S 77 St 477-0550-001 C-2, RB RB 40 2315 S 76 St 477-0560-000 C-2, RB RB 41 2232 S 77 St 477-0560-000 C-2, RB RB 42 2316 S 77 St 488-0025-000 C-2, RB RB 43 2255-57 S 76 St 477-0560-000 C-2, RB RB 44 2315 S 76 St 477-0600-000 C-2, RB RB 45 256 S 76 St 477-0600-000 C-2, RB RB 46 2315 S 76 St 477-0600-000 C-2, RB RB 47 25266 S 76 St 477-0600-000 C-2, RB RB		2214 S 93 St	479-0802-000	C-2, RB	RB
7 9105 W Lincoln Ave 487-0088-001 C-2, RB C-2 8 8733 W Lincoln Ave 487-0011-000 C-2, RB C-2 9 8727 W Lincoln Ave 487-0013-000 C-2, RB C-2 10 8723 W Lincoln Ave 487-0013-000 C-2, RB C-2 11 8717 W Lincoln Ave 487-0013-000 C-2, RB C-2 12 87** W Lincoln Ave 487-0014-000 C-2, RB C-2 13 2319 S 86 St 487-0023-003 C-2, RB RB 14 2317 S 85 St 487-0028-001 C-2, RB RB 15 8516 W Lincoln Ave 478-0493-001 C-2, RB RB 16 2316 S 85 St 487-00208-001 C-2, RB RB 17 8416-18 W Lincoln Ave 478-0490-000 C-2, RB RB 18 2237-39 S 84 St 478-0490-000 C-2, RB RB 19 2315 S 84 St 487-0004-001 C-2, RB RB 20 2316 S 84 St 488-0373-001 C-2, RB RB 21 2319-21 S 83 St 488-0352-000 C-2, RB RB 22 2312 S 83 St 488-0352-000 C-2, RB RB 23 2322-24 S 83 St 488-0344-001 C-2, RB RB 24 2321 S 82 St 488-0344-001 C-2, RB RB 25 2318-20 S 82 St 488-0344-001 C-2, RB RB 26 2317 S 81 St 488-0344-001 C-2, RB RB 27 2234 S 81 St 488-0344-001 C-2, RB RB 28 23 2322-24 S 83 St 488-03404-001 C-2, RB RB 29 2312 S 82 St 488-0342-000 C-2, RB RB 20 2316 S 82 St 488-03404-001 C-2, RB RB 21 2319-21 S 83 St 488-0240-001 C-2, RB RB 22 2312 S 83 St 488-0344-001 C-2, RB RB 23 2322-24 S 83 St 488-0344-001 C-2, RB RB 24 2321 S 82 St 488-0344-001 C-2, RB RB 25 2318-20 S 82 St 488-0240-001 C-2, RB RB 26 2317 S 81 St 488-0240-001 C-2, RB RB 27 2234 S 81 St 488-0240-000 C-2, RB RB 28 2316 S 81 St 488-0240-000 C-2, RB RB 30 2323 S 80 St 477-0614-000 C-2, RB RB 31 2240 S 80 St 477-0595-000 C-2, RB RB 32 2233 S 80 St 477-0595-000 C-2, RB RB 33 2240 S 79 St 477-0595-000 C-2, RB RB 34 2241 S 78 St 477-0557-000 C-2, RB RB 35 2236 S 78 St 477-0557-000 C-2, RB RB 36 2240 S 78 ST 477-0556-000 C-2, RB RB 37 7726 W Lincoln Ave 477-0553-000 C-2, RB RB 38 7718 W Lincoln Ave 477-0550-000 C-2, RB RB 39 2233 S 80 St 477-0550-000 C-2, RB RB 40 2315 S 76 St 476-0660-000 C-2, RB RB 41 2232 S 77 St 488-0025-000 C-2, RB RB 42 2316 S 77 St 488-0025-000 C-2, RB RB 43 2255-57 S 76 St 476-0660-000 C-2, RB RB 44 2315 S 76 St 476-0660-000 C-2, RB RB	5	2215 S 92 St	479-0796-000	C-2, RB	RB
8 8733 W Lincoln Ave 487-0011-000 C-2, RB C-2 9 8727 W Lincoln Ave 487-0012-000 C-2, RB C-2 10 8723 W Lincoln Ave 487-0013-000 C-2, RB C-2 11 8717 W Lincoln Ave 487-0014-000 C-2, RB C-2 12 87** W Lincoln Ave 487-0014-001 C-2, RB C-2 13 2319 S 86 St 487-0028-003 C-2, RB RB 14 2317 S 85 St 487-0028-001 C-2, RB RB 15 8516 W Lincoln Ave 478-0493-001 C-2, RB RB 16 2316 S 85 St 487-0028-001 C-2, RB RB 17 8416-18 W Lincoln Ave 478-0493-001 C-2, RB RB 18 C-2 19 2315 S 84 St 487-0003-003 C-2, RB RB 19 2315 S 84 St 487-0004-000 C-2, RB C-2 19 2315 S 84 St 488-0492-000 C-2, RB RB 20 2316 S 84 St 488-0345-000 C-2, RB RB 21 2319-21 S 83 St 488-0345-000 C-2, RB RB 22 2312 S 83 St 488-0344-001 C-2, RB RB 23 2322-24 S 83 St 488-0344-001 C-2, RB RB 24 2321 S 82 St 488-0345-000 C-2, RB RB 25 2318-20 S 82 St 488-0342-000 C-2, RB RB 26 2317 S 81 St 488-0261-000 C-2, RB RB 27 2234 S 81 St 488-0261-000 C-2, RB RB 28 23 18 S 81 St 488-0261-000 C-2, RB RB 29 2237 S 80 St 477-0614-000 C-2, RB RB 30 2323 S 80 St 477-0614-000 C-2, RB RB 31 2240 S 80 St 477-0614-000 C-2, RB RB 32 2233 S 80 St 477-0614-000 C-2, RB RB 33 22240 S 79 St 477-0595-000 C-2, RB RB 34 2241 S 78 St 477-0595-000 C-2, RB RB 35 2236 S 78 St 477-0596-000 C-2, RB RB 36 2240 S 78 ST 477-0559-000 C-2, RB RB 37 7726 W Lincoln Ave 477-0556-000 C-2, RB RB 38 7718 W Lincoln Ave 477-0556-000 C-2, RB RB 39 2233-3 S 87 St 477-0556-000 C-2, RB RB 30 2233 S 77 St 477-0556-000 C-2, RB RB 31 2240 S 78 ST 477-0556-000 C-2, RB RB 32 2231 S 77 St 488-0025-000 C-2, RB RB 34 2241 S 78 St 477-0556-000 C-2, RB RB 35 2236 S 77 St 477-0550-000 C-2, RB RB 36 2236 S 77 St 477-0550-000 C-2, RB RB 37 7726 W Lincoln Ave 477-0550-000 C-2, RB RB 38 7718 W Lincoln Ave 477-0550-000 C-2, RB RB 44 2315 S 76 St 477-0640-000 C-2, RB RB 45 2255-57 S 76 St 477-0660-000 C-2, RB RB 46 2255-57 S 76 St 477-0660-000 C-2, RB RB 47 2255-57 S 76 St 477-0560-000 C-2, RB RB 48 2255-57 S 76 St 478-0020-000 C-2, RB RB 48 2255-57 S 76 St 476-0660-000 C-2, RB RB	6	9121-27 W Lincoln Ave	487-0091-000	C-2, RB	C-2
9 8727 W Lincoln Ave 487-0012-000 C-2, RB C-2 10 8723 W Lincoln Ave 487-0013-000 C-2, RB C-2 11 8717 W Lincoln Ave 487-0014-000 C-2, RB C-2 12 87** W Lincoln Ave 487-0017-001 C-2, RB C-2 13 2319 S 86 St 487-0023-003 C-2, RB RB 14 2317 S 85 St 487-0023-001 C-2, RB RB 15 8516 W Lincoln Ave 478-0493-001 C-2, RB RB 16 2316 S 85 St 487-0003-003 C-2, RB RB 17 8416-18 W Lincoln Ave 478-0493-001 C-2, RB RB 17 8416-18 W Lincoln Ave 478-0490-000 C-2, RB RB 19 2315 S 84 St 487-0004-001 C-2, RB RB 20 2316 S 84 St 488-0373-001 C-2, RB RB 21 2319-21 S 83 St 488-0352-000 C-2, RB RB 22 2312 S 83 St 488-0352-000 C-2, RB RB 23 2322-24 S 83 St 488-0352-000 C-2, RB RB 24 2321 S 82 St 488-0352-000 C-2, RB RB 25 2318-20 S 82 St 488-0327-000 C-2, RB RB 26 2317 S 81 St 488-0327-000 C-2, RB RB 27 2234 S 81 St 488-0327-000 C-2, RB RB 28 2318-20 S 82 St 488-0242-001 C-2, RB RB 29 2237 S 80 St 488-0242-001 C-2, RB RB 20 2316 S 81 St 488-0242-001 C-2, RB RB 21 2319-21 S 83 St 488-0242-001 C-2, RB RB 22 2312 S 83 St 488-0242-001 C-2, RB RB 23 2322-34 S 81 St 488-0240-000 C-2, RB RB 24 2321 S 81 St 488-0240-000 C-2, RB RB 25 2318-20 S 82 St 488-0240-000 C-2, RB RB 26 2317 S 81 St 488-0261-000 C-2, RB RB 27 2234 S 81 St 488-0261-000 C-2, RB RB 28 2316 S 81 St 488-0261-000 C-2, RB RB 29 2237 S 80 St 477-0610-000 C-2, RB RB 30 2323 S 80 St 477-0610-000 C-2, RB RB 31 2240 S 80 St 477-0690-000 C-2, RB RB 32 2223 S 79 St 477-0690-000 C-2, RB RB 33 2240 S 79 St 477-0590-000 C-2, RB RB 34 2241 S 78 St 477-0590-000 C-2, RB RB 35 2236 S 78 St 477-0590-000 C-2, RB RB 36 2240 S 79 St 477-0590-000 C-2, RB RB 37 7726 W Lincoln Ave 477-0550-000 C-2, RB RB 39 2233-S5 S 77 St 477-0550-000 C-2, RB RB 40 2315 S 76 St 478-0600-000 C-2, RB RB 41 2232 S 77 St 477-0560-000 C-2, RB RB 42 2316 S 77 St 477-0560-000 C-2, RB RB 43 2255-57 S 76 St 477-0600-000 C-2, RB RB 44 2315 S 76 St 478-0600-000 C-2, RB RB 44 2315 S 76 St 478-0600-000 C-2, RB RB 45 2256 S 76 St 476-0600-000 C-2, RB RB	7	9105 W Lincoln Ave	487-0088-001	C-2, RB	C-2
10 8723 W Lincoln Ave 487-0013-000 C-2, RB C-2 11 8717 W Lincoln Ave 487-0014-000 C-2, RB C-2 12 87** W Lincoln Ave 487-0017-001 C-2, RB C-2 13 2319 S 86 St 487-0023-003 C-2, RB RB 14 2317 S 85 St 487-0028-001 C-2, RB RB 15 8516 W Lincoln Ave 478-0493-001 C-2, RB RB 16 2316 S 85 St 487-003-003 C-2, RB RB 17 8416-18 W Lincoln Ave 478-0493-001 C-2, RB RB 17 8416-18 W Lincoln Ave 478-0493-000 C-2, RB C-2 18 2237-39 S 84 St 487-0004-000 C-2, RB RB 20 2316 S 84 St 487-0004-001 C-2, RB RB 21 2319-21 S 83 St 488-0352-000 C-2, RB RB 22 2312 S 83 St 488-0352-000 C-2, RB RB 23 2322-24 S 83 St 488-0345-000 C-2, RB RB 24 2321 S 82 St 488-0345-000 C-2, RB RB 25 2318-20 S 82 St 488-0345-000 C-2, RB RB 26 2317 S 81 St 488-0345-000 C-2, RB RB 27 2234 S 81 St 488-034001 C-2, RB RB 28 2316 S 81 St 488-0242-001 C-2, RB RB 29 2237 S 80 St 488-0242-001 C-2, RB RB 20 2316 S 84 St 488-0345-000 C-2, RB RB 21 2339-21 S 83 St 488-0345-000 C-2, RB RB 22 2318-20 S 82 St 488-0242-001 C-2, RB RB 23 2322-24 S 83 St 488-0242-001 C-2, RB RB 24 2321 S 83 St 488-0240-000 C-2, RB RB 25 2318-20 S 82 St 488-0240-000 C-2, RB RB 26 2317 S 81 St 488-0240-000 C-2, RB RB 27 2234 S 81 St 477-0614-000 C-2, RB RB 28 2316 S 81 St 488-0261-000 C-2, RB RB 30 2323 S 80 St 477-0610-000 C-2, RB RB 31 2240 S 80 St 477-0610-000 C-2, RB RB 32 2233 S 79 St 477-0610-000 C-2, RB RB 33 2240 S 79 St 477-06595-000 C-2, RB RB 34 2241 S 78 St 477-0595-000 C-2, RB RB 35 2236 S 78 St 477-0595-000 C-2, RB RB 36 2240 S 79 St 477-0595-000 C-2, RB RB 37 7726 W Lincoln Ave 477-0556-000 C-2, RB RB 39 2233-35 S 77 St 477-0556-000 C-2, RB RB 30 2233-35 S 77 St 477-0556-000 C-2, RB RB 31 7718 W Lincoln Ave 477-0556-000 C-2, RB RB 34 2241 S 78 St 477-0556-000 C-2, RB RB 35 2236 S 76 St 477-0550-000 C-2, RB RB 36 2240 S 78 ST 477-0556-000 C-2, RB RB 37 7726 W Lincoln Ave 477-0556-000 C-2, RB RB 38 7718 W Lincoln Ave 477-0556-000 C-2, RB RB 39 2233-35 S 77 St 477-0560-000 C-2, RB RB 40 2317 S 77 St 488-0002-000 C-2, RB RB 41 2232 S 77 St 478-0000 C-2, RB RB 42 2236 S 76 St 478-00000 C-2	8	8733 W Lincoln Ave	487-0011-000	C-2, RB	C-2
11         8717 W Lincoln Ave         487-0014-000         C-2, RB         C-2           12         87** W Lincoln Ave         487-0017-001         C-2, RB         C-2           13         2319 S 86 St         487-0023-003         C-2, RB         RB           14         2317 S 85 St         487-0028-001         C-2, RB         RB           15         8516 W Lincoln Ave         478-0493-001         C-2, RB         RC           16         2316 S 85 St         487-0003-003         C-2, RB         RB           17         8416-18 W Lincoln Ave         478-0492-000         C-2, RB         C-2           18         2237-39 S 84 St         478-0492-000         C-2, RB         C-2           19         2315 S 84 St         487-0004-001         C-2, RB         RB           20         2316 S 84 St         488-0373-001         C-2, RB         RB           21         2319-21 S 83 St         488-0352-000         C-2, RB         RB           22         2312 S 83 St         488-0345-000         C-2, RB         RB           23         2322-24 S 83 St         488-0327-000         C-2, RB         RB           24         2321 S 82 St         488-0241-001         C-2, RB         RB <td>9</td> <td>8727 W Lincoln Ave</td> <td>487-0012-000</td> <td>C-2, RB</td> <td>C-2</td>	9	8727 W Lincoln Ave	487-0012-000	C-2, RB	C-2
12 87** W Lincoln Ave 487-0017-001 C-2, RB RB RB   13 2319 S 86 St 487-0023-003 C-2, RB RB   14 2317 S 85 St 487-0028-001 C-2, RB RB   15 8516 W Lincoln Ave 478-0493-001 C-2, RB RB   16 2316 S 85 St 487-0003-003 C-2, RB RB   17 8416-18 W Lincoln Ave 478-0490-000 C-2, RB C-2   18 2237-39 S 84 St 478-0492-000 C-2, RB C-2   19 2315 S 84 St 487-0004-001 C-2, RB RB   20 2316 S 84 St 487-0004-001 C-2, RB RB   20 2316 S 84 St 488-0373-001 C-2, RB RB   21 2319-21 S 83 St 488-0352-000 C-2, RB RB   22 2312 S 83 St 488-0345-000 C-2, RB RB   23 2322-24 S 83 St 488-0344-001 C-2, RB RB   24 2321 S 82 St 488-0344-001 C-2, RB RB   25 2318-20 S 82 St 488-0242-001 C-2, RB RB   26 2317 S 81 St 488-0242-001 C-2, RB RB   27 2234 S 81 St 488-0261-000 C-2, RB RB   28 2316 S 81 St 488-0261-000 C-2, RB RB   29 2237 S 80 St 477-0614-000 C-2, RB RB   29 2237 S 80 St 477-0614-000 C-2, RB RB   30 2323 S 80 St 477-0595-000 C-2, RB RB   31 2240 S 80 St 477-0595-000 C-2, RB RB   32 2233 S 79 St 477-0596-000 C-2, RB RB   33 2240 S 79 St 477-0576-000 C-2, RB RB   34 2241 S 78 St 477-0576-000 C-2, RB RB   35 2236 S 78 St 477-0579-001 C-2, RB RB   36 2240 S 78 ST 477-0576-000 C-2, RB RB   37 7726 W Lincoln Ave 477-0554-000 C-2, RB RB   38 7718 W Lincoln Ave 477-0553-000 C-2, RB RB   39 2233-35 S 77 St 477-0550-000 C-2, RB RB   40 22315 S 77 St 488-0025-000 C-2, RB RB   41 2232 S 77 St 488-0025-000 C-2, RB RB   42 2316 S 78 St 477-0550-001 C-2, RB RB   43 2255-57 S 76 St 477-0550-000 C-2, RB RB   44 2316 S 77 St 488-0025-000 C-2, RB RB   45 2256 S 76 St 476-0660-000 C-2, RB RB   46 2256 S 76 St 476-0660-000 C-2, RB RB   47 2256 S 76 St 476-0660-000 C-2, RB RB   48 2256 S 76 St 476-0660-000 C-2, RB RB   48 2256 S 76 St 476-0660-000 C-2, RB RB   48 2255-57 S 76 St 477-05000 C-2, RB RB   48 2255-57 S 76 St 477-05000 C-2, RB RB   48 2255-57 S 76 St 477-05000 C-2, RB RB   48 2255-57 S 76 St 477-05000 C-2, RB RB   48 2255-57 S 76 St 477-05000 C-2, RB RB   48 2255-57 S 76 St 477-05000 C-2, RB RB   48 2255-57 S 76 St 477-05000 C-2, RB RB   48 2255-57 S 76	10	8723 W Lincoln Ave	487-0013-000	C-2, RB	C-2
13	11	8717 W Lincoln Ave	487-0014-000	C-2, RB	C-2
14       2317 S 85 St       487-0028-001       C-2, RB       RB         15       8516 W Lincoln Ave       478-0493-001       C-2, RB       RC         16       2316 S 85 St       487-0003-003       C-2, RB       RB         17       8416-18 W Lincoln Ave       478-0490-000       C-2, RB       C-2         18       2237-39 S 84 St       478-0492-000       C-2, RB       C-2         19       2315 S 84 St       487-0004-001       C-2, RB       RB         20       2316 S 84 St       488-0352-000       C-2, RB       RB         21       2319-21 S 83 St       488-0345-000       C-2, RB       RB         22       2312 S 83 St       488-0345-000       C-2, RB       RB         23       2322-24 S 83 St       488-0344-001       C-2, RB       RB         24       2321 S 82 St       488-0327-000       C-2, RB       RB         25       2318-20 S 82 St       488-0261-000       C-2, RB       RB         26       2317 S 81 St       488-0218-000       C-2, RB       RB         27       2234 S 81 St       477-0614-000       C-2, RB       RB         28       2316 S 81 St       477-05900       C-2, RB       RB <td>12</td> <td>87** W Lincoln Ave</td> <td>487-0017-001</td> <td>C-2, RB</td> <td>C-2</td>	12	87** W Lincoln Ave	487-0017-001	C-2, RB	C-2
15         8516 W Lincoln Ave         478-0493-001         C-2, RB         RB           16         2316 S 85 St         487-0003-003         C-2, RB         RB           17         8416-18 W Lincoln Ave         478-0490-000         C-2, RB         C-2           18         2237-39 S 84 St         478-0492-000         C-2, RB         C-2           19         2315 S 84 St         487-0004-001         C-2, RB         RB           20         2316 S 84 St         488-0373-001         C-2, RB         RB           21         2319-21 S 83 St         488-0352-000         C-2, RB         RB           21         2319-21 S 83 St         488-0345-000         C-2, RB         RB           23         2322-24 S 83 St         488-0344-001         C-2, RB         RB           23         2322-24 S 83 St         488-0344-001         C-2, RB         RB           24         2321 S 82 St         488-0341-000         C-2, RB         RB           25         2318-20 S 82 St         488-0241-000         C-2, RB         RB           26         2317 S 81 St         477-0614-000         C-2, RB         RB           27         2234 S 80 St         477-05900         C-2, RB         RB </td <td>13</td> <td>2319 S 86 St</td> <td>487-0023-003</td> <td>C-2, RB</td> <td>RB</td>	13	2319 S 86 St	487-0023-003	C-2, RB	RB
16       2316 S 85 St       487-0003-003       C-2, RB       RB         17       8416-18 W Lincoln Ave       478-0490-000       C-2, RB       C-2         18       2237-39 S 84 St       478-0492-000       C-2, RB       C-2         19       2315 S 84 St       487-0004-001       C-2, RB       RB         20       2316 S 84 St       488-0373-001       C-2, RB       RB         21       2319-21 S 83 St       488-0352-000       C-2, RB       RB         22       2312 S 83 St       488-0345-000       C-2, RB       RB         23       2322-24 S 83 St       488-0344-001       C-2, RB       RB         24       2321 S 82 St       488-0344-001       C-2, RB       RB         25       2318-20 S 82 St       488-0242-001       C-2, RB       RB         26       2317 S 81 St       488-0218-000       C-2, RB       RB         27       2234 S 81 St       488-0218-000       C-2, RB       RB         28       2316 S 81 St       477-0614-000       C-2, RB       RB         30       2323 S 80 St       477-0595-000       C-2, RB       RB         31       2240 S 79 St       477-0599-001       C-2, RB       RB	14	2317 S 85 St	487-0028-001	C-2, RB	RB
17       8416-18 W Lincoln Ave       478-0490-000       C-2, RB       C-2         18       2237-39 S 84 St       478-0492-000       C-2, RB       C-2         19       2315 S 84 St       487-0004-001       C-2, RB       RB         20       2316 S 84 St       488-0373-001       C-2, RB       RB         21       2319-21 S 83 St       488-0352-000       C-2, RB       RB         22       2312 S 83 St       488-0345-000       C-2, RB       RB         23       2322-24 S 83 St       488-0345-000       C-2, RB       RB         24       2321 S 82 St       488-0327-000       C-2, RB       RB         25       2318-20 S 82 St       488-0221-000       C-2, RB       RB         26       2317 S 81 St       488-0221-000       C-2, RB       RB         27       2234 S 81 St       477-0614-000       C-2, RB       RB         28       2316 S 81 St       477-0510-000       C-2, RB       RB         30       2323 S 80 St       477-0595-000       C-2, RB       RB         31       2240 S 80 St       477-0595-000       C-2, RB       RB         32       2233 S 79 St       477-0570-000       C-2, RB       RB	15	8516 W Lincoln Ave	478-0493-001	C-2, RB	RC
18       2237-39 S 84 St       478-0492-000       C-2, RB       C-2         19       2315 S 84 St       487-0004-001       C-2, RB       RB         20       2316 S 84 St       488-0373-001       C-2, RB       RB         21       2319-21 S 83 St       488-0352-000       C-2, RB       RB         22       2312 S 83 St       488-0345-000       C-2, RB       RB         23       2322-24 S 83 St       488-0344-001       C-2, RB       RB         24       2321 S 82 St       488-0327-000       C-2, RB       RB         25       2318-20 S 82 St       488-0327-000       C-2, RB       RB         26       2317 S 81 St       488-0242-001       C-2, RB       RB         27       2234 S 81 St       488-0261-000       C-2, RB       RB         28       2316 S 81 St       488-0218-000       C-2, RB       RB         29       2237 S 80 St       477-0614-000       C-2, RB       RB         30       2323 S 80 St       477-0595-000       C-2, RB       RB         31       2240 S 80 St       477-0595-000       C-2, RB       RB         32       2233 S 79 St       477-0579-001       C-2, RB       RB	16	2316 S 85 St	487-0003-003	C-2, RB	RB
18       2237-39 S 84 St       478-0492-000       C-2, RB       C-2         19       2315 S 84 St       487-0004-001       C-2, RB       RB         20       2316 S 84 St       488-0373-001       C-2, RB       RB         21       2319-21 S 83 St       488-0352-000       C-2, RB       RB         22       2312 S 83 St       488-0345-000       C-2, RB       RB         23       2322-24 S 83 St       488-0347-000       C-2, RB       RB         24       2321 S 82 St       488-0327-000       C-2, RB       RB         25       2318-20 S 82 St       488-0242-001       C-2, RB       RB         26       2317 S 81 St       488-0261-000       C-2, RB       RB         27       2234 S 81 St       488-0218-000       C-2, RB       RB         28       2316 S 81 St       488-0218-000       C-2, RB       RB         29       2237 S 80 St       477-0610-000       C-2, RB       RB         30       2323 S 80 St       477-0595-000       C-2, RB       RB         31       2240 S 80 St       477-0595-000       C-2, RB       RB         32       2233 S 79 St       477-0576-000       C-2, RB       RB	17	8416-18 W Lincoln Ave	478-0490-000	C-2, RB	C-2
20	18	2237-39 S 84 St	478-0492-000		C-2
21	19	2315 S 84 St	487-0004-001	C-2, RB	RB
22       2312 S 83 St       488-0345-000       C-2, RB       RB         23       2322-24 S 83 St       488-0344-001       C-2, RB       RB         24       2321 S 82 St       488-0327-000       C-2, RB       RB         25       2318-20 S 82 St       488-0242-001       C-2, RB       RB         26       2317 S 81 St       488-0242-000       C-2, RB       RB         27       2234 S 81 St       477-0614-000       C-2, RB       RB         28       2316 S 81 St       488-0218-000       C-2, RB       RB         29       2237 S 80 St       477-0610-000       C-2, RB       RB         30       2323 S 80 St       477-0836-000       C-2, RB       RB         31       2240 S 80 St       477-0595-000       C-2, RB       RB         32       2233 S 79 St       477-0591-000       C-2, RB       RB         33       2240 S 79 St       477-0579-001       C-2, RB       RB         34       2241 S 78 St       477-0557-000       C-2, RB       RB         35       2236 S 78 St       477-0556-000       C-2, RB       RB         36       2240 S 78 ST       477-0550-001       C-2, RB       RB <td< td=""><td>20</td><td>2316 S 84 St</td><td>488-0373-001</td><td>C-2, RB</td><td>RB</td></td<>	20	2316 S 84 St	488-0373-001	C-2, RB	RB
23       2322-24 S 83 St       488-0344-001       C-2, RB       RB         24       2321 S 82 St       488-0327-000       C-2, RB       RB         25       2318-20 S 82 St       488-0242-001       C-2, RB       RB         26       2317 S 81 St       488-0261-000       C-2, RB       RB         27       2234 S 81 St       477-0614-000       C-2, RB       RB         28       2316 S 81 St       488-0218-000       C-2, RB       RB         29       2237 S 80 St       477-0610-000       C-2, RB       RB         30       2323 S 80 St       477-0595-000       C-2, RB       RB         31       2240 S 80 St       477-0595-000       C-2, RB       RB         32       2233 S 79 St       477-0591-000       C-2, RB       RB         33       2240 S 79 St       477-0579-001       C-2, RB       RB         34       2241 S 78 St       477-0576-000       C-2, RB       RB         35       2236 S 78 St       477-0556-000       C-2, RB       RB         36       2240 S 77 St       477-0550-001       C-2, RB       RB         37       7726 W Lincoln Ave       477-0550-001       C-2, RB       RB	21	2319-21 S 83 St	488-0352-000	C-2, RB	RB
24       2321 S 82 St       488-0327-000       C-2, RB       RB         25       2318-20 S 82 St       488-0242-001       C-2, RB       RB         26       2317 S 81 St       488-0261-000       C-2, RB       RB         27       2234 S 81 St       477-0614-000       C-2, RB       RB         28       2316 S 81 St       488-0218-000       C-2, RB       RB         29       2237 S 80 St       477-0610-000       C-2, RB       RB         30       2323 S 80 St       477-0595-000       C-2, RB       RB         31       2240 S 80 St       477-0595-000       C-2, RB       RB         32       2233 S 79 St       477-0591-000       C-2, RB       RB         33       2240 S 79 St       477-0576-000       C-2, RB       RB         34       2241 S 78 St       477-0576-000       C-2, RB       RB         35       2236 S 78 St       477-0556-000       C-2, RB       RB         36       2240 S 78 ST       477-0554-000       C-2, RB       RB         37       7726 W Lincoln Ave       477-0550-001       C-2, RB       RB         39       2233-35 S 77 St       477-0550-001       C-2, RB       RB	22	2312 S 83 St	488-0345-000	C-2, RB	RB
25       2318-20 S 82 St       488-0242-001       C-2, RB       RB         26       2317 S 81 St       488-0261-000       C-2, RB       RB         27       2234 S 81 St       477-0614-000       C-2, RB       RB         28       2316 S 81 St       488-0218-000       C-2, RB       RB         29       2237 S 80 St       477-0610-000       C-2, RB       RB         30       2323 S 80 St       477-0836-000       C-2, RB       RB         31       2240 S 80 St       477-0595-000       C-2, RB       RB         32       2233 S 79 St       477-0591-000       C-2, RB       RB         33       2240 S 79 St       477-0579-001       C-2, RB       RB         34       2241 S 78 St       477-0576-000       C-2, RB       RB         35       2236 S 78 St       477-0557-000       C-2, RB       RB         36       2240 S 78 ST       477-0554-000       C-2, RB       RB         37       7726 W Lincoln Ave       477-0553-000       C-2, RB       RB         39       2233-35 S 77 St       477-0550-001       C-2, RB       RB         40       2317 S 77 St       488-0046-000       C-2, RB       RB	23	2322-24 S 83 St	488-0344-001	C-2, RB	RB
26       2317 S 81 St       488-0261-000       C-2, RB       RB         27       2234 S 81 St       477-0614-000       C-2, RB       RB         28       2316 S 81 St       488-0218-000       C-2, RB       RB         29       2237 S 80 St       477-0610-000       C-2, RB       RB         30       2323 S 80 St       477-0836-000       C-2, RB       RB         31       2240 S 80 St       477-0595-000       C-2, RB       RB         32       2233 S 79 St       477-0591-000       C-2, RB       RB         33       2240 S 79 St       477-0579-001       C-2, RB       RB         34       2241 S 78 St       477-0576-000       C-2, RB       RB         35       2236 S 78 St       477-0557-000       C-2, RB       RB         36       2240 S 78 ST       477-0556-000       C-2, RB       RB         37       7726 W Lincoln Ave       477-0554-000       C-2, RB       RB         38       7718 W Lincoln Ave       477-0550-001       C-2, RB       RB         40       2317 S 77 St       488-0046-000       C-2, RB       RB         41       2232 S 77 St       477-0540-000       C-2, RB       RB	24	2321 S 82 St	488-0327-000	C-2, RB	RB
27       2234 S 81 St       477-0614-000       C-2, RB       RB         28       2316 S 81 St       488-0218-000       C-2, RB       RB         29       2237 S 80 St       477-0610-000       C-2, RB       RB         30       2323 S 80 St       477-0836-000       C-2, RB       RB         31       2240 S 80 St       477-0595-000       C-2, RB       RB         32       2233 S 79 St       477-0591-000       C-2, RB       RB         33       2240 S 79 St       477-0579-001       C-2, RB       RB         34       2241 S 78 St       477-0576-000       C-2, RB       RB         35       2236 S 78 St       477-0557-000       C-2, RB       RB         36       2240 S 78 ST       477-0556-000       C-2, RB       RB         37       7726 W Lincoln Ave       477-0554-000       C-2, RB       RB         38       7718 W Lincoln Ave       477-0550-001       C-2, RB       RB         40       2317 S 77 St       488-0046-000       C-2, RB       RB         41       2232 S 77 St       477-0540-000       C-2, RB       RB         42       2316 S 77 St       488-0025-000       C-2, RB       RB	25	2318-20 S 82 St	488-0242-001	C-2, RB	RB
28       2316 S 81 St       488-0218-000       C-2, RB       RB         29       2237 S 80 St       477-0610-000       C-2, RB       RB         30       2323 S 80 St       477-0836-000       C-2, RB       RB         31       2240 S 80 St       477-0595-000       C-2, RB       RB         32       2233 S 79 St       477-0591-000       C-2, RB       RB         33       2240 S 79 St       477-0579-001       C-2, RB       RB         34       2241 S 78 St       477-0576-000       C-2, RB       RB         35       2236 S 78 St       477-0557-000       C-2, RB       RB         36       2240 S 78 ST       477-0556-000       C-2, RB       RB         37       7726 W Lincoln Ave       477-0554-000       C-2, RB       RB         38       7718 W Lincoln Ave       477-0553-000       C-2, RB       RB         39       2233-35 S 77 St       477-0550-001       C-2, RB       RB         40       2317 S 77 St       488-0046-000       C-2, RB       RB         41       2232 S 77 St       477-0540-000       C-2, RB       RB         42       2316 S 77 St       488-0025-000       C-2, RB       RB	26	2317 S 81 St	488-0261-000	C-2, RB	RB
29       2237 S 80 St       477-0610-000       C-2, RB       RB         30       2323 S 80 St       477-0836-000       C-2, RB       RB         31       2240 S 80 St       477-0595-000       C-2, RB       RB         32       2233 S 79 St       477-0591-000       C-2, RB       RB         33       2240 S 79 St       477-0579-001       C-2, RB       RB         34       2241 S 78 St       477-0576-000       C-2, RB       RB         35       2236 S 78 St       477-0557-000       C-2, RB       RB         36       2240 S 78 ST       477-0556-000       C-2, RB       RB         37       7726 W Lincoln Ave       477-0554-000       C-2, RB       RB         38       7718 W Lincoln Ave       477-0550-001       C-2, RB       RB         40       2317 S 77 St       488-0046-000       C-2, RB       RB         41       2232 S 77 St       477-0540-000       C-2, RB       RB         42       2316 S 77 St       488-0025-000       C-2, RB       RB         43       2255-57 S 76 St       477-0820-000       C-2, RB       RB         44       2315 S 76 St       476-0660-000       C-2, RB       RB <td>27</td> <td>2234 S 81 St</td> <td>477-0614-000</td> <td>C-2, RB</td> <td>RB</td>	27	2234 S 81 St	477-0614-000	C-2, RB	RB
30	28	2316 S 81 St	488-0218-000	C-2, RB	RB
31       2240 S 80 St       477-0595-000       C-2, RB       RB         32       2233 S 79 St       477-0591-000       C-2, RB       RB         33       2240 S 79 St       477-0579-001       C-2, RB       RB         34       2241 S 78 St       477-0576-000       C-2, RB       RB         35       2236 S 78 St       477-0557-000       C-2, RB       RB         36       2240 S 78 ST       477-0556-000       C-2, RB       RB         37       7726 W Lincoln Ave       477-0554-000       C-2, RB       RB         38       7718 W Lincoln Ave       477-0553-000       C-2, RB       RB         39       2233-35 S 77 St       477-0550-001       C-2, RB       RB         40       2317 S 77 St       488-0046-000       C-2, RB       RB         41       2232 S 77 St       477-0540-000       C-2, RB       RB         42       2316 S 77 St       488-0025-000       C-2, RB       RB         43       2255-57 S 76 St       477-0820-000       C-2, RB       RB         44       2315 S 76 St       488-0002-003       C-2, RB       RB         45       2256 S 76 St       476-0660-000       C-2, RB       RB <td>29</td> <td>2237 S 80 St</td> <td>477-0610-000</td> <td>C-2, RB</td> <td>RB</td>	29	2237 S 80 St	477-0610-000	C-2, RB	RB
32       2233 S 79 St       477-0591-000       C-2, RB       RB         33       2240 S 79 St       477-0579-001       C-2, RB       RB         34       2241 S 78 St       477-0576-000       C-2, RB       RB         35       2236 S 78 St       477-0557-000       C-2, RB       RB         36       2240 S 78 ST       477-0556-000       C-2, RB       RB         37       7726 W Lincoln Ave       477-0554-000       C-2, RB       RB         38       7718 W Lincoln Ave       477-0553-000       C-2, RB       RB         39       2233-35 S 77 St       477-0550-001       C-2, RB       RB         40       2317 S 77 St       488-0046-000       C-2, RB       RB         41       2232 S 77 St       477-0540-000       C-2, RB       RB         42       2316 S 77 St       488-0025-000       C-2, RB       RB         43       2255-57 S 76 St       477-0820-000       C-2, RB       RB         44       2315 S 76 St       488-0002-003       C-2, RB       RB         45       2256 S 76 St       476-0660-000       C-2, RB       RB	30	2323 S 80 St	477-0836-000	C-2, RB	RB
33	31	2240 S 80 St	477-0595-000	C-2, RB	RB
34       2241 S 78 St       477-0576-000       C-2, RB       RB         35       2236 S 78 St       477-0557-000       C-2, RB       RB         36       2240 S 78 ST       477-0556-000       C-2, RB       RB         37       7726 W Lincoln Ave       477-0554-000       C-2, RB       RB         38       7718 W Lincoln Ave       477-0553-000       C-2, RB       RB         39       2233-35 S 77 St       477-0550-001       C-2, RB       RB         40       2317 S 77 St       488-0046-000       C-2, RB       RB         41       2232 S 77 St       477-0540-000       C-2, RB       RB         42       2316 S 77 St       488-0025-000       C-2, RB       RB         43       2255-57 S 76 St       477-0820-000       C-2, RB       RB         44       2315 S 76 St       488-0002-003       C-2, RB       RB         44       2315 S 76 St       476-0660-000       C-2, RB       RB	32	2233 S 79 St	477-0591-000	C-2, RB	RB
35       2236 S 78 St       477-0557-000       C-2, RB       RB         36       2240 S 78 ST       477-0556-000       C-2, RB       RB         37       7726 W Lincoln Ave       477-0554-000       C-2, RB       RB         38       7718 W Lincoln Ave       477-0553-000       C-2, RB       RB         39       2233-35 S 77 St       477-0550-001       C-2, RB       RB         40       2317 S 77 St       488-0046-000       C-2, RB       RB         41       2232 S 77 St       477-0540-000       C-2, RB       RB         42       2316 S 77 St       488-0025-000       C-2, RB       RB         43       2255-57 S 76 St       477-0820-000       C-2, RB       RB         44       2315 S 76 St       488-0002-003       C-2, RB       C-2         45       2256 S 76 St       476-0660-000       C-2, RB       RB	33	2240 S 79 St	477-0579-001	C-2, RB	RB
36       2240 S 78 ST       477-0556-000       C-2, RB       RB         37       7726 W Lincoln Ave       477-0554-000       C-2, RB       RB         38       7718 W Lincoln Ave       477-0553-000       C-2, RB       RB         39       2233-35 S 77 St       477-0550-001       C-2, RB       RB         40       2317 S 77 St       488-0046-000       C-2, RB       RB         41       2232 S 77 St       477-0540-000       C-2, RB       RB         42       2316 S 77 St       488-0025-000       C-2, RB       RB         43       2255-57 S 76 St       477-0820-000       C-2, RB       RB         44       2315 S 76 St       488-0002-003       C-2, RB       C-2         45       2256 S 76 St       476-0660-000       C-2, RB       RB	34	2241 S 78 St	477-0576-000	C-2, RB	RB
37       7726 W Lincoln Ave       477-0554-000       C-2, RB       RB         38       7718 W Lincoln Ave       477-0553-000       C-2, RB       RB         39       2233-35 S 77 St       477-0550-001       C-2, RB       RB         40       2317 S 77 St       488-0046-000       C-2, RB       RB         41       2232 S 77 St       477-0540-000       C-2, RB       RB         42       2316 S 77 St       488-0025-000       C-2, RB       RB         43       2255-57 S 76 St       477-0820-000       C-2, RB       RB         44       2315 S 76 St       488-0002-003       C-2, RB       C-2         45       2256 S 76 St       476-0660-000       C-2, RB       RB	35	2236 S 78 St	477-0557-000	C-2, RB	RB
38       7718 W Lincoln Ave       477-0553-000       C-2, RB       RB         39       2233-35 S 77 St       477-0550-001       C-2, RB       RB         40       2317 S 77 St       488-0046-000       C-2, RB       RB         41       2232 S 77 St       477-0540-000       C-2, RB       RB         42       2316 S 77 St       488-0025-000       C-2, RB       RB         43       2255-57 S 76 St       477-0820-000       C-2, RB       RB         44       2315 S 76 St       488-0002-003       C-2, RB       C-2         45       2256 S 76 St       476-0660-000       C-2, RB       RB	36	2240 S 78 ST	477-0556-000	C-2, RB	RB
39	37	7726 W Lincoln Ave	477-0554-000	C-2, RB	RB
40       2317 S 77 St       488-0046-000       C-2, RB       RB         41       2232 S 77 St       477-0540-000       C-2, RB       RB         42       2316 S 77 St       488-0025-000       C-2, RB       RB         43       2255-57 S 76 St       477-0820-000       C-2, RB       RB         44       2315 S 76 St       488-0002-003       C-2, RB       C-2         45       2256 S 76 St       476-0660-000       C-2, RB       RB	38	7718 W Lincoln Ave	477-0553-000	C-2, RB	RB
41       2232 S 77 St       477-0540-000       C-2, RB       RB         42       2316 S 77 St       488-0025-000       C-2, RB       RB         43       2255-57 S 76 St       477-0820-000       C-2, RB       RB         44       2315 S 76 St       488-0002-003       C-2, RB       C-2         45       2256 S 76 St       476-0660-000       C-2, RB       RB	39	2233-35 S 77 St	477-0550-001	C-2, RB	RB
42       2316 S 77 St       488-0025-000       C-2, RB       RB         43       2255-57 S 76 St       477-0820-000       C-2, RB       RB         44       2315 S 76 St       488-0002-003       C-2, RB       C-2         45       2256 S 76 St       476-0660-000       C-2, RB       RB	40	2317 S 77 St	488-0046-000	C-2, RB	RB
43       2255-57 S 76 St       477-0820-000       C-2, RB       RB         44       2315 S 76 St       488-0002-003       C-2, RB       C-2         45       2256 S 76 St       476-0660-000       C-2, RB       RB	41	2232 S 77 St	477-0540-000	C-2, RB	RB
44 2315 S 76 St 488-0002-003 C-2, RB C-2 45 2256 S 76 St 476-0660-000 C-2, RB RB	42	2316 S 77 St	488-0025-000	C-2, RB	RB
45 2256 S 76 St 476-0660-000 C-2, RB RB	43	2255-57 S 76 St	477-0820-000	C-2, RB	RB
· ·	44	2315 S 76 St	488-0002-003	C-2, RB	C-2
46 7530 W Lincoln Ave 476-0659-000 C-2, RB C-2			476-0660-000		
	46	7530 W Lincoln Ave	476-0659-000	C-2, RB	C-2

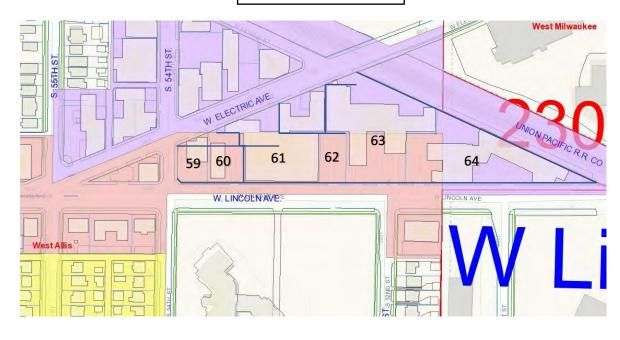
Map ID	Address	Taxkey	<b>Existing Zoning</b>	Proposed Zoning
47	2316 S 76 St	489-0361-001	C-2, RB	RB
48	2257 S 75 St	476-0655-000	C-2, RB	RB
49	2321 S 75 St	489-0335-000	C-2, RB	RB
50	2318 S 75 St	489-0330-000	C-2, RB	RB
51	2319 S 74 St	489-0307-000	C-2, RB	RB
52	2318 S 74 St	489-0299-000	C-2, RB	RB
53	2323 S 73 St	489-0278-000	C-2, RB	RB
54	2318 S 73 St	489-0270-002	C-2, RB	RB
55	2319 S 72 St	489-0246-000	C-2, RB	RB
56	2307-2353 S 60 St & 6021-	490-0001-001	C-2, RB	RC
50	6023 W Lincoln Ave	490-0001-001	C-2, ND	NO
57	5923 W Lincoln Ave	491-0148-000	C-2, RB	C-2
58	5909 W Lincoln Ave	491-0147-000	C-2, RB	C-2
59	5330 W Lincoln Ave	474-0012-000	C-2	M-1
60	5318 W Lincoln Ave	474-0011-001	M-1, C-2	M-1
61	5300 W Lincoln Ave	474-0010-002	M-1, C-2	M-1
62	52** W Lincoln Ave	474-0010-005	C-2	M-1
63	5132-5202 W Lincoln Ave	474-0008-003	M-1, C-2	M-1
64	5000-16 W Lincoln Ave	474-0007-003	M-1, C-2	M-1







# 





Tuesday, October 18, 2022 7:00 p.m.

Phillip W Renner 9727 S Shepard Hills Cir Oak Creek, WI 53154

NOTICE IS HEREBY GIVEN that the Common Council of the City of West Allis will conduct a public hearing on Tuesday October 18, 2022, at 7:00 P.M., or soon thereafter in the Common Council Chambers of West Allis City Hall, 7525 W. Greenfield Avenue, West Allis, Wisconsin on the:

Ordinance to amend section 19.01, the Official West Allis Zoning Map, for certain properties along the W. Lincoln Ave. corridor in alignment with the 2040 Comprehensive Plan.

Additional project information, comments or questions or concerns can be addressed by emailing planning@westalliswi.gov or calling 414-302-8460.

You may express your opinion in writing to the <u>clerk@westalliswi.gov</u>, prior to the meeting, or in person at the public hearing at the above date, time and location.

Dated at West Allis, Wisconsin, this September 16 City Clerk PUBLISH: September 23, 2022 and September 30, 2022 O-2022-0145

#### NONDISCRIMINATION STATEMENT

The City of West Allis does not discriminate against individuals on the basis of race, color, religion, age, marital or veterans' status, sex, national origin, disability or any other legally protected status in the admission or access to, or treatment or employment in, its services, programs or activities.

#### AMERICANS WITH DISABILITIES ACT NOTICE

Upon reasonable notice, the City will furnish appropriate auxiliary aids and services, when necessary, to afford individuals with disabilities an equal opportunity to participate in and enjoy benefits of a service, program or activity provided by the City.

#### LIMITED ENGLISH PROFICIENCY STATEMENT



RE: Ordinance to amend section 19.01, the Official West Allis Zoning Map, for certain properties along the W. Lincoln Ave. corridor in alignment with the 2040 Comprehensive Plan

Dear property owner,

This letter is an invitation to attend the public hearing regarding rezoning properties along the Lincoln Ave corridor. Your property has been identified as a potential candidate for rezoning by the City of West Allis Common Council.

Most proposed rezonings will change a property's zoning from "split" (ex: C-2 commercial and RB residential) to the most appropriate district of the two. Properties directly along Lincoln Ave will typically be adjusted to solely a commercial district while properties that are not directly along Lincoln Ave will typically be adjusted to a residential-only district.

The proposed zoning changes are intended to:

- 1. Eliminate split zoning (where a single property is in multiple zoning districts) to avoid confusion
- 2. Align the corridor's zoning with the 2040 Comprehensive Plan and Future Land Use Map
- 3. Encourage more organized and consistent development
- 4. Guide future development towards the City's vision of a vibrant, active, commercial and residential mixed-use corridor

#### What this means for you

Zoning districts determine what uses are allowed and how a given property can be built upon. In most cases, rezoned properties will be unaffected. If rezoned, any existing uses will be allowed to continue to operate. Rezoning may impact what a property can be used for in the future and how new structures on the property can be built.

#### **Public Meeting Information**

Location: City Hall, 7525 W. Greenfield Ave.

**Date:** Tuesday, October 18

**Time:** 7:00 pm


If you have questions, please contact the Planning & Zoning office at <u>planning@westalliswi.gov</u>, or by calling Steve Schaer at (414) 302-8466 or Zac Roder at (414) 302-8465.


Steven J. Schaer, AICP

Manager, Planning & Zoning Office

	LIIICOIII A	C Communic	ixczoiiiig.	•
Map ID	Address	Taxkey	<b>Existing Zoning</b>	Proposed Zoning
1	11601 W Lincoln Ave - 2606-10 S 117 St	483-9999-002	RA-1, RA-3, RC	RC
2	9333 W Lincoln Ave	486-0012-001	RA-3, RC	C-2
3	2213 S 93 St	479-0775-000	C-2, RB	RB
4	2214 S 93 St	479-0802-000	C-2, RB	RB
5	2215 S 92 St	479-0796-000	C-2, RB	RB
6	9121-27 W Lincoln Ave	487-0091-000	C-2, RB	C-2
7	9105 W Lincoln Ave	487-0088-001	C-2, RB	C-2
8	8733 W Lincoln Ave	487-0011-000	C-2, RB	C-2
9	8727 W Lincoln Ave	487-0012-000	C-2, RB	C-2
10	8723 W Lincoln Ave	487-0013-000	C-2, RB	C-2
11	8717 W Lincoln Ave	487-0014-000	C-2, RB	C-2
12	87** W Lincoln Ave	487-0017-001	C-2, RB	C-2
13	2319 S 86 St	487-0023-003	C-2, RB	RB
14	2317 S 85 St	487-0028-001	C-2, RB	RB
15	8516 W Lincoln Ave	478-0493-001	C-2, RB	RC
16	2316 S 85 St	487-0003-003	C-2, RB	RB
17	8416-18 W Lincoln Ave	478-0490-000	C-2, RB	C-2
18	2237-39 S 84 St	478-0492-000	C-2, RB	C-2
19	2315 S 84 St	487-0004-001	C-2, RB	RB
20	2316 S 84 St	488-0373-001	C-2, RB	RB
21	2319-21 S 83 St	488-0352-000	C-2, RB	RB
22	2312 S 83 St	488-0345-000	C-2, RB	RB
23	2322-24 S 83 St	488-0344-001	C-2, RB	RB
24	2321 S 82 St	488-0327-000	C-2, RB	RB
25	2318-20 S 82 St	488-0242-001	C-2, RB	RB
26	2317 S 81 St	488-0261-000	C-2, RB	RB
27	2234 S 81 St	477-0614-000	C-2, RB	RB
28	2316 S 81 St	488-0218-000	C-2, RB	RB
29	2237 S 80 St	477-0610-000	C-2, RB	RB
30	2323 S 80 St	477-0836-000	C-2, RB	RB
31	2240 S 80 St	477-0595-000	C-2, RB	RB
32	2233 S 79 St	477-0591-000	C-2, RB	RB
33	2240 S 79 St	477-0579-001	C-2, RB	RB
34	2241 S 78 St	477-0576-000	C-2, RB	RB
35	2236 S 78 St	477-0557-000	C-2, RB	RB
36	2240 S 78 ST	477-0556-000	C-2, RB	RB
37	7726 W Lincoln Ave	477-0554-000	C-2, RB	RB
38	7718 W Lincoln Ave	477-0553-000	C-2, RB	RB
39	2233-35 S 77 St	477-0550-001	C-2, RB	RB
40	2317 S 77 St	488-0046-000	C-2, RB	RB
41	2232 S 77 St	477-0540-000	C-2, RB	RB
42	2316 S 77 St	488-0025-000	C-2, RB	RB
43	2255-57 S 76 St	477-0820-000	C-2, RB	RB
44	2315 S 76 St	488-0002-003	C-2, RB	C-2
45	2256 S 76 St	476-0660-000	C-2, RB	RB
46	7530 W Lincoln Ave	476-0659-000	C-2, RB	C-2


Map ID	Address	Taxkey	<b>Existing Zoning</b>	<b>Proposed Zoning</b>
47	2316 S 76 St	489-0361-001	C-2, RB	RB
48	2257 S 75 St	476-0655-000	C-2, RB	RB
49	2321 S 75 St	489-0335-000	C-2, RB	RB
50	2318 S 75 St	489-0330-000	C-2, RB	RB
51	2319 S 74 St	489-0307-000	C-2, RB	RB
52	2318 S 74 St	489-0299-000	C-2, RB	RB
53	2323 S 73 St	489-0278-000	C-2, RB	RB
54	2318 S 73 St	489-0270-002	C-2, RB	RB
55	2319 S 72 St	489-0246-000	C-2, RB	RB
EG	2307-2353 S 60 St & 6021-	400 0004 004	C 2 DD	DC
56	6023 W Lincoln Ave	490-0001-001	C-2, RB	RC
57	5923 W Lincoln Ave	491-0148-000	C-2, RB	C-2
58	5909 W Lincoln Ave	491-0147-000	C-2, RB	C-2
59	5330 W Lincoln Ave	474-0012-000	C-2	M-1
60	5318 W Lincoln Ave	474-0011-001	M-1, C-2	M-1
61	5300 W Lincoln Ave	474-0010-002	M-1, C-2	M-1
62	52** W Lincoln Ave	474-0010-005	C-2	M-1
63	5132-5202 W Lincoln Ave	474-0008-003	M-1, C-2	M-1
64	5000-16 W Lincoln Ave	474-0007-003	M-1, C-2	M-1







# 





Tuesday, October 18, 2022 7:00 p.m.

Morgan Kruger and Brian Zakrzewski 2240 S 80th St West Allis, WI 53219

NOTICE IS HEREBY GIVEN that the Common Council of the City of West Allis will conduct a public hearing on Tuesday October 18, 2022, at 7:00 P.M., or soon thereafter in the Common Council Chambers of West Allis City Hall, 7525 W. Greenfield Avenue, West Allis, Wisconsin on the:

Ordinance to amend section 19.01, the Official West Allis Zoning Map, for certain properties along the W. Lincoln Ave. corridor in alignment with the 2040 Comprehensive Plan.

Additional project information, comments or questions or concerns can be addressed by emailing <a href="mailto:planning@westalliswi.gov">planning@westalliswi.gov</a> or calling 414-302-8460.

You may express your opinion in writing to the <u>clerk@westalliswi.gov</u>, prior to the meeting, or in person at the public hearing at the above date, time and location.

Dated at West Allis, Wisconsin, this September 16 City Clerk PUBLISH: September 23, 2022 and September 30, 2022 O-2022-0145

#### NONDISCRIMINATION STATEMENT

The City of West Allis does not discriminate against individuals on the basis of race, color, religion, age, marital or veterans' status, sex, national origin, disability or any other legally protected status in the admission or access to, or treatment or employment in, its services, programs or activities.

#### AMERICANS WITH DISABILITIES ACT NOTICE

Upon reasonable notice, the City will furnish appropriate auxiliary aids and services, when necessary, to afford individuals with disabilities an equal opportunity to participate in and enjoy benefits of a service, program or activity provided by the City.

#### LIMITED ENGLISH PROFICIENCY STATEMENT



RE: Ordinance to amend section 19.01, the Official West Allis Zoning Map, for certain properties along the W. Lincoln Ave. corridor in alignment with the 2040 Comprehensive Plan

Dear property owner,

This letter is an invitation to attend the public hearing regarding rezoning properties along the Lincoln Ave corridor. Your property has been identified as a potential candidate for rezoning by the City of West Allis Common Council.

Most proposed rezonings will change a property's zoning from "split" (ex: C-2 commercial and RB residential) to the most appropriate district of the two. Properties directly along Lincoln Ave will typically be adjusted to solely a commercial district while properties that are not directly along Lincoln Ave will typically be adjusted to a residential-only district.

The proposed zoning changes are intended to:

- 1. Eliminate split zoning (where a single property is in multiple zoning districts) to avoid confusion
- 2. Align the corridor's zoning with the 2040 Comprehensive Plan and Future Land Use Map
- 3. Encourage more organized and consistent development
- 4. Guide future development towards the City's vision of a vibrant, active, commercial and residential mixed-use corridor

#### What this means for you

Zoning districts determine what uses are allowed and how a given property can be built upon. In most cases, rezoned properties will be unaffected. If rezoned, any existing uses will be allowed to continue to operate. Rezoning may impact what a property can be used for in the future and how new structures on the property can be built.

#### **Public Meeting Information**

**Location:** City Hall, 7525 W. Greenfield Ave.

**Date:** Tuesday, October 18

**Time:** 7:00 pm

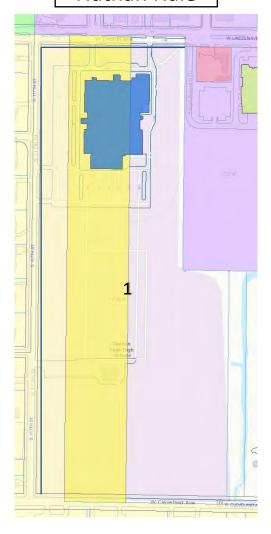
If you have questions, please contact the Planning & Zoning office at <u>planning@westalliswi.gov</u>, or by calling Steve Schaer at (414) 302-8466 or Zac Roder at (414) 302-8465.

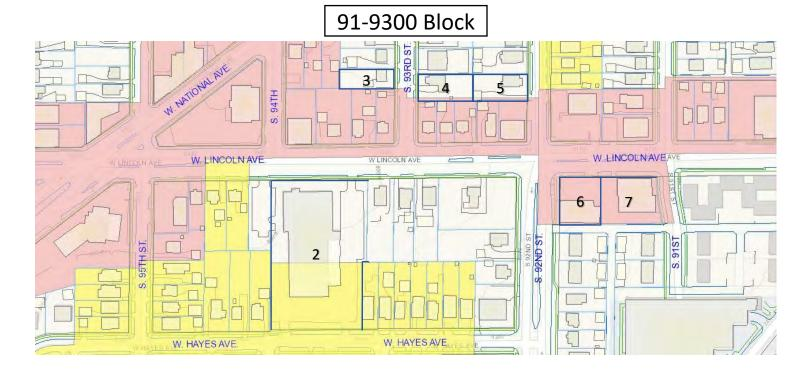
Steven J. Schaer, AICP

Manager, Planning & Zoning Office

11601 W Lincoln Ave - 2606-10 S 117 St	Map ID	Address	Taxkey	Existing Zoning	
2005-105 T17 ST 2 9333 W Lincoln Ave 486-0012-001 RA-3, RC C-2 3 2213 S 93 St 479-0775-000 C-2, RB RB 4 2214 S 93 St 479-0802-000 C-2, RB RB 5 2215 S 92 St 479-096-000 C-2, RB RB 6 9121-27 W Lincoln Ave 487-0091-000 C-2, RB C-2 7 9105 W Lincoln Ave 487-0091-000 C-2, RB C-2 8 8733 W Lincoln Ave 487-0011-000 C-2, RB C-2 9 8727 W Lincoln Ave 487-0012-000 C-2, RB C-2 10 8723 W Lincoln Ave 487-0013-000 C-2, RB C-2 11 8717 W Lincoln Ave 487-0013-000 C-2, RB C-2 12 87** W Lincoln Ave 487-0017-001 C-2, RB C-2 13 2319 S 86 St 487-0023-003 C-2, RB RB 14 2317 S 85 St 487-0023-003 C-2, RB RB 15 8516 W Lincoln Ave 478-0493-001 C-2, RB RB 16 2316 S 85 St 487-003-003 C-2, RB RB 17 8416-18 W Lincoln Ave 478-0490-000 C-2, RB RB 18 2237-39 S 84 St 478-0492-000 C-2, RB RB 20 2316 S 84 St 487-0024-000 C-2, RB RB 21 2319-21 S 83 St 488-0352-000 C-2, RB RB 22 2312 S 83 St 488-0352-000 C-2, RB RB 23 2322-24 S 83 St 488-0352-000 C-2, RB RB 24 2321 S 82 St 488-0327-000 C-2, RB RB 25 2318-20 S 82 St 488-0345-000 C-2, RB RB 26 2317 S 81 St 488-0344-001 C-2, RB RB 27 2234 S 81 St 488-034-000 C-2, RB RB 28 2316 S 81 St 488-034-000 C-2, RB RB 29 2237 S 80 St 488-034-000 C-2, RB RB 20 2316 S 84 St 488-034-000 C-2, RB RB 21 2319-21 S 83 St 488-034-000 C-2, RB RB 24 2321 S 82 St 488-0327-000 C-2, RB RB 25 2318-20 S 82 St 488-0327-000 C-2, RB RB 26 2317 S 81 St 488-034-000 C-2, RB RB 27 2234 S 81 St 488-034-000 C-2, RB RB 28 236 S 81 St 488-034-000 C-2, RB RB 29 2237 S 80 St 477-0614-000 C-2, RB RB 30 2232 S 80 St 477-0636-000 C-2, RB RB 31 2240 S 80 St 477-0656-000 C-2, RB RB 32 2233 S 79 St 477-0559-000 C-2, RB RB 33 2240 S 78 St 477-0559-000 C-2, RB RB 34 2241 S 78 St 477-0559-000 C-2, RB RB 35 2236 S 78 St 477-0550-001 C-2, RB RB 36 2240 S 78 ST 477-0550-000 C-2, RB RB 37 7726 W Lincoln Ave 477-0550-000 C-2, RB RB 38 7718 W Lincoln Ave 477-0550-000 C-2, RB RB 39 2233-35 S 77 St 477-0550-000 C-2, RB RB 31 2240 S 78 St 477-0550-000 C-2, RB RB 31 2240 S 76 St 477-0550-000 C-2, RB RB 31 2255-57 S 76 St 477-0560-000 C-2, RB RB 34 2255-57 S 76 St	1	11601 W Lincoln Ave -	183 0000 003		PC
3	ı	2606-10 S 117 St	403-9999-002	NA-1, NA-3, NO	NO
4         2214 S 93 St         479-0802-000         C-2, RB         RB           5         2215 S 92 St         479-0796-000         C-2, RB         C-2           6         9121-27 W Lincoln Ave         487-0091-000         C-2, RB         C-2           7         9105 W Lincoln Ave         487-0011-000         C-2, RB         C-2           8         8733 W Lincoln Ave         487-0012-000         C-2, RB         C-2           9         8727 W Lincoln Ave         487-0013-000         C-2, RB         C-2           10         8723 W Lincoln Ave         487-0013-000         C-2, RB         C-2           11         8717 W Lincoln Ave         487-0014-000         C-2, RB         C-2           12         87** W Lincoln Ave         487-0023-003         C-2, RB         C-2           13         2319 S 86 St         487-0028-001         C-2, RB         RB           14         2317 S 85 St         487-0028-001         C-2, RB         RB           15         8516 W Lincoln Ave         478-0493-001         C-2, RB         RB           17         8416-18 W Lincoln Ave         478-0492-000         C-2, RB         RB           17         8416-18 W Lincoln Ave         478-0492-000		9333 W Lincoln Ave	486-0012-001	RA-3, RC	C-2
5         2215 S 92 St         479-0796-000         C-2, RB         RB           6         9121-27 W Lincoln Ave         487-0091-000         C-2, RB         C-2           7         9105 W Lincoln Ave         487-0010-000         C-2, RB         C-2           8         8733 W Lincoln Ave         487-0011-000         C-2, RB         C-2           9         8727 W Lincoln Ave         487-0013-000         C-2, RB         C-2           10         8723 W Lincoln Ave         487-0014-000         C-2, RB         C-2           11         8717 W Lincoln Ave         487-0014-000         C-2, RB         C-2           12         87** W Lincoln Ave         487-0023-003         C-2, RB         C-2           13         2319 S 86 St         487-0028-001         C-2, RB         RB           14         2317 S 85 St         487-0028-001         C-2, RB         RB           15         8516 W Lincoln Ave         478-0493-001         C-2, RB         RC           16         2316 S 85 St         487-0003-003         C-2, RB         RB           17         8416-18 W Lincoln Ave         478-0490-000         C-2, RB         C-2           18         22315 S 84 St         487-0001-000         C-2, RB	3	2213 S 93 St	479-0775-000	C-2, RB	RB
6 9121-27 W Lincoln Ave 487-0091-000 C-2, RB C-2 7 9105 W Lincoln Ave 487-0088-001 C-2, RB C-2 8 8733 W Lincoln Ave 487-0011-000 C-2, RB C-2 9 8727 W Lincoln Ave 487-0012-000 C-2, RB C-2 10 8723 W Lincoln Ave 487-0013-000 C-2, RB C-2 11 8717 W Lincoln Ave 487-0013-000 C-2, RB C-2 12 87** W Lincoln Ave 487-0017-001 C-2, RB C-2 13 2319 S 86 St 487-0023-003 C-2, RB RB 14 2317 S 85 St 487-0023-003 C-2, RB RB 15 8516 W Lincoln Ave 478-0493-001 C-2, RB RB 16 2316 S 85 St 487-003-003 C-2, RB RB 17 8416-18 W Lincoln Ave 478-0493-001 C-2, RB RB 17 8416-18 W Lincoln Ave 478-0490-000 C-2, RB RB 18 2237-39 S 84 St 478-0492-000 C-2, RB RB 20 2316 S 84 St 488-0373-001 C-2, RB RB 21 2319-21 S 83 St 488-0345-000 C-2, RB RB 22 2312 S 83 St 488-0345-000 C-2, RB RB 23 2322-24 S 83 St 488-0345-000 C-2, RB RB 24 2321 S 82 St 488-0344-001 C-2, RB RB 25 2318-20 S 82 St 488-0344-001 C-2, RB RB 26 2317 S 81 St 488-0241-000 C-2, RB RB 27 2234 S 81 St 488-0261-000 C-2, RB RB 28 2316 S 81 St 488-0261-000 C-2, RB RB 29 2237 S 80 St 477-0614-000 C-2, RB RB 29 2237 S 80 St 477-0636-000 C-2, RB RB 30 2323 S 80 St 477-0836-000 C-2, RB RB 31 2240 S 80 St 477-0836-000 C-2, RB RB 32 2233 S 79 St 477-0536-000 C-2, RB RB 33 2240 S 79 St 477-0556-000 C-2, RB RB 34 2241 S 78 St 477-0556-000 C-2, RB RB 35 2236 S 78 St 477-0556-000 C-2, RB RB 36 2240 S 79 St 477-0556-000 C-2, RB RB 37 7726 W Lincoln Ave 477-0554-000 C-2, RB RB 38 7718 W Lincoln Ave 477-0554-000 C-2, RB RB 39 2233-35 S 77 St 477-0550-001 C-2, RB RB 40 2315 S 76 St 477-0560-000 C-2, RB RB 41 2232 S 77 St 477-0560-000 C-2, RB RB 42 2316 S 77 St 488-0025-000 C-2, RB RB 43 2255-57 S 76 St 477-0560-000 C-2, RB RB 44 2315 S 76 St 477-0600-000 C-2, RB RB 45 256 S 76 St 477-0600-000 C-2, RB RB 46 2315 S 76 St 477-0600-000 C-2, RB RB 47 25266 S 76 St 477-0600-000 C-2, RB RB		2214 S 93 St	479-0802-000	C-2, RB	RB
7 9105 W Lincoln Ave 487-0088-001 C-2, RB C-2 8 8733 W Lincoln Ave 487-0011-000 C-2, RB C-2 9 8727 W Lincoln Ave 487-0013-000 C-2, RB C-2 10 8723 W Lincoln Ave 487-0013-000 C-2, RB C-2 11 8717 W Lincoln Ave 487-0013-000 C-2, RB C-2 12 87** W Lincoln Ave 487-0014-000 C-2, RB C-2 13 2319 S 86 St 487-0023-003 C-2, RB RB 14 2317 S 85 St 487-0028-001 C-2, RB RB 15 8516 W Lincoln Ave 478-0493-001 C-2, RB RB 16 2316 S 85 St 487-00208-001 C-2, RB RB 17 8416-18 W Lincoln Ave 478-0490-000 C-2, RB RB 18 2237-39 S 84 St 478-0490-000 C-2, RB RB 19 2315 S 84 St 487-0004-001 C-2, RB RB 20 2316 S 84 St 488-0373-001 C-2, RB RB 21 2319-21 S 83 St 488-0352-000 C-2, RB RB 22 2312 S 83 St 488-0352-000 C-2, RB RB 23 2322-24 S 83 St 488-0344-001 C-2, RB RB 24 2321 S 82 St 488-0344-001 C-2, RB RB 25 2318-20 S 82 St 488-0344-001 C-2, RB RB 26 2317 S 81 St 488-0344-001 C-2, RB RB 27 2234 S 81 St 488-0344-001 C-2, RB RB 28 23 2322-24 S 83 St 488-03404-001 C-2, RB RB 29 2312 S 82 St 488-0342-000 C-2, RB RB 20 2316 S 82 St 488-03404-001 C-2, RB RB 21 2319-21 S 83 St 488-0240-001 C-2, RB RB 22 2312 S 83 St 488-0344-001 C-2, RB RB 23 2322-24 S 83 St 488-0344-001 C-2, RB RB 24 2321 S 82 St 488-0344-001 C-2, RB RB 25 2318-20 S 82 St 488-0240-001 C-2, RB RB 26 2317 S 81 St 488-0240-001 C-2, RB RB 27 2234 S 81 St 488-0240-000 C-2, RB RB 28 2316 S 81 St 488-0240-000 C-2, RB RB 30 2323 S 80 St 477-0614-000 C-2, RB RB 31 2240 S 80 St 477-0595-000 C-2, RB RB 32 2233 S 80 St 477-0595-000 C-2, RB RB 33 2240 S 79 St 477-0595-000 C-2, RB RB 34 2241 S 78 St 477-0557-000 C-2, RB RB 35 2236 S 78 St 477-0557-000 C-2, RB RB 36 2240 S 78 ST 477-0556-000 C-2, RB RB 37 7726 W Lincoln Ave 477-0553-000 C-2, RB RB 38 7718 W Lincoln Ave 477-0550-000 C-2, RB RB 39 2233 S 80 St 477-0550-000 C-2, RB RB 40 2315 S 76 St 476-0660-000 C-2, RB RB 41 2232 S 77 St 488-0025-000 C-2, RB RB 42 2316 S 77 St 488-0025-000 C-2, RB RB 43 2255-57 S 76 St 476-0660-000 C-2, RB RB 44 2315 S 76 St 476-0660-000 C-2, RB RB	5	2215 S 92 St	479-0796-000	C-2, RB	RB
8 8733 W Lincoln Ave 487-0011-000 C-2, RB C-2 9 8727 W Lincoln Ave 487-0012-000 C-2, RB C-2 10 8723 W Lincoln Ave 487-0013-000 C-2, RB C-2 11 8717 W Lincoln Ave 487-0014-000 C-2, RB C-2 12 87** W Lincoln Ave 487-0014-001 C-2, RB C-2 13 2319 S 86 St 487-0028-003 C-2, RB RB 14 2317 S 85 St 487-0028-001 C-2, RB RB 15 8516 W Lincoln Ave 478-0493-001 C-2, RB RB 16 2316 S 85 St 487-0028-001 C-2, RB RB 17 8416-18 W Lincoln Ave 478-0493-001 C-2, RB RB 18 C-2 19 2315 S 84 St 487-0003-003 C-2, RB RB 19 2315 S 84 St 487-0004-000 C-2, RB C-2 19 2315 S 84 St 488-0492-000 C-2, RB RB 20 2316 S 84 St 488-0345-000 C-2, RB RB 21 2319-21 S 83 St 488-0345-000 C-2, RB RB 22 2312 S 83 St 488-0344-001 C-2, RB RB 23 2322-24 S 83 St 488-0344-001 C-2, RB RB 24 2321 S 82 St 488-0345-000 C-2, RB RB 25 2318-20 S 82 St 488-0342-000 C-2, RB RB 26 2317 S 81 St 488-0261-000 C-2, RB RB 27 2234 S 81 St 488-0261-000 C-2, RB RB 28 23 18 S 81 St 488-0261-000 C-2, RB RB 29 2237 S 80 St 477-0614-000 C-2, RB RB 30 2323 S 80 St 477-0614-000 C-2, RB RB 31 2240 S 80 St 477-0614-000 C-2, RB RB 32 2233 S 80 St 477-0614-000 C-2, RB RB 33 22240 S 79 St 477-0595-000 C-2, RB RB 34 2241 S 78 St 477-0595-000 C-2, RB RB 35 2236 S 78 St 477-0596-000 C-2, RB RB 36 2240 S 78 ST 477-0559-000 C-2, RB RB 37 7726 W Lincoln Ave 477-0556-000 C-2, RB RB 38 7718 W Lincoln Ave 477-0556-000 C-2, RB RB 39 2233-3 S 87 St 477-0556-000 C-2, RB RB 30 2233 S 77 St 477-0556-000 C-2, RB RB 31 2240 S 78 ST 477-0556-000 C-2, RB RB 32 2231 S 77 St 488-0025-000 C-2, RB RB 34 2241 S 78 St 477-0556-000 C-2, RB RB 35 2236 S 77 St 477-0550-000 C-2, RB RB 36 2236 S 77 St 477-0550-000 C-2, RB RB 37 7726 W Lincoln Ave 477-0550-000 C-2, RB RB 38 7718 W Lincoln Ave 477-0550-000 C-2, RB RB 44 2315 S 76 St 477-0640-000 C-2, RB RB 45 2255-57 S 76 St 477-0660-000 C-2, RB RB 46 2255-57 S 76 St 477-0660-000 C-2, RB RB 47 2255-57 S 76 St 477-0560-000 C-2, RB RB 48 2255-57 S 76 St 478-0020-000 C-2, RB RB 48 2255-57 S 76 St 476-0660-000 C-2, RB RB	6	9121-27 W Lincoln Ave	487-0091-000	C-2, RB	C-2
9 8727 W Lincoln Ave 487-0012-000 C-2, RB C-2 10 8723 W Lincoln Ave 487-0013-000 C-2, RB C-2 11 8717 W Lincoln Ave 487-0014-000 C-2, RB C-2 12 87** W Lincoln Ave 487-0017-001 C-2, RB C-2 13 2319 S 86 St 487-0023-003 C-2, RB RB 14 2317 S 85 St 487-0023-001 C-2, RB RB 15 8516 W Lincoln Ave 478-0493-001 C-2, RB RB 16 2316 S 85 St 487-0003-003 C-2, RB RB 17 8416-18 W Lincoln Ave 478-0493-001 C-2, RB RB 17 8416-18 W Lincoln Ave 478-0490-000 C-2, RB RB 19 2315 S 84 St 487-0004-001 C-2, RB RB 20 2316 S 84 St 488-0373-001 C-2, RB RB 21 2319-21 S 83 St 488-0352-000 C-2, RB RB 22 2312 S 83 St 488-0352-000 C-2, RB RB 23 2322-24 S 83 St 488-0352-000 C-2, RB RB 24 2321 S 82 St 488-0352-000 C-2, RB RB 25 2318-20 S 82 St 488-0327-000 C-2, RB RB 26 2317 S 81 St 488-0327-000 C-2, RB RB 27 2234 S 81 St 488-0327-000 C-2, RB RB 28 2318-20 S 82 St 488-0242-001 C-2, RB RB 29 2237 S 80 St 488-0242-001 C-2, RB RB 20 2316 S 81 St 488-0242-001 C-2, RB RB 21 2319-21 S 83 St 488-0242-001 C-2, RB RB 22 2312 S 83 St 488-0242-001 C-2, RB RB 23 2322-34 S 81 St 488-0240-000 C-2, RB RB 24 2321 S 81 St 488-0240-000 C-2, RB RB 25 2318-20 S 82 St 488-0240-000 C-2, RB RB 26 2317 S 81 St 488-0261-000 C-2, RB RB 27 2234 S 81 St 488-0261-000 C-2, RB RB 28 2316 S 81 St 488-0261-000 C-2, RB RB 29 2237 S 80 St 477-0610-000 C-2, RB RB 30 2323 S 80 St 477-0610-000 C-2, RB RB 31 2240 S 80 St 477-0690-000 C-2, RB RB 32 2223 S 79 St 477-0690-000 C-2, RB RB 33 2240 S 79 St 477-0590-000 C-2, RB RB 34 2241 S 78 St 477-0590-000 C-2, RB RB 35 2236 S 78 St 477-0590-000 C-2, RB RB 36 2240 S 79 St 477-0590-000 C-2, RB RB 37 7726 W Lincoln Ave 477-0550-000 C-2, RB RB 39 2233-S5 S 77 St 477-0550-000 C-2, RB RB 40 2315 S 76 St 478-0600-000 C-2, RB RB 41 2232 S 77 St 477-0560-000 C-2, RB RB 42 2316 S 77 St 477-0560-000 C-2, RB RB 43 2255-57 S 76 St 477-0600-000 C-2, RB RB 44 2315 S 76 St 478-0600-000 C-2, RB RB 44 2315 S 76 St 478-0600-000 C-2, RB RB 45 2256 S 76 St 476-0600-000 C-2, RB RB	7	9105 W Lincoln Ave	487-0088-001	C-2, RB	C-2
10 8723 W Lincoln Ave 487-0013-000 C-2, RB C-2 11 8717 W Lincoln Ave 487-0014-000 C-2, RB C-2 12 87** W Lincoln Ave 487-0017-001 C-2, RB C-2 13 2319 S 86 St 487-0023-003 C-2, RB RB 14 2317 S 85 St 487-0028-001 C-2, RB RB 15 8516 W Lincoln Ave 478-0493-001 C-2, RB RB 16 2316 S 85 St 487-003-003 C-2, RB RB 17 8416-18 W Lincoln Ave 478-0493-001 C-2, RB RB 17 8416-18 W Lincoln Ave 478-0493-000 C-2, RB C-2 18 2237-39 S 84 St 487-0004-000 C-2, RB RB 20 2316 S 84 St 487-0004-001 C-2, RB RB 21 2319-21 S 83 St 488-0352-000 C-2, RB RB 22 2312 S 83 St 488-0352-000 C-2, RB RB 23 2322-24 S 83 St 488-0345-000 C-2, RB RB 24 2321 S 82 St 488-0345-000 C-2, RB RB 25 2318-20 S 82 St 488-0345-000 C-2, RB RB 26 2317 S 81 St 488-0345-000 C-2, RB RB 27 2234 S 81 St 488-034001 C-2, RB RB 28 2316 S 81 St 488-0242-001 C-2, RB RB 29 2237 S 80 St 488-0242-001 C-2, RB RB 20 2316 S 84 St 488-0345-000 C-2, RB RB 21 2339-21 S 83 St 488-0345-000 C-2, RB RB 22 2318-20 S 82 St 488-0242-001 C-2, RB RB 23 2322-24 S 83 St 488-0242-001 C-2, RB RB 24 2321 S 83 St 488-0240-000 C-2, RB RB 25 2318-20 S 82 St 488-0240-000 C-2, RB RB 26 2317 S 81 St 488-0240-000 C-2, RB RB 27 2234 S 81 St 477-0614-000 C-2, RB RB 28 2316 S 81 St 488-0261-000 C-2, RB RB 30 2323 S 80 St 477-0610-000 C-2, RB RB 31 2240 S 80 St 477-0610-000 C-2, RB RB 32 2233 S 79 St 477-0610-000 C-2, RB RB 33 2240 S 79 St 477-06595-000 C-2, RB RB 34 2241 S 78 St 477-0595-000 C-2, RB RB 35 2236 S 78 St 477-0595-000 C-2, RB RB 36 2240 S 79 St 477-0595-000 C-2, RB RB 37 7726 W Lincoln Ave 477-0556-000 C-2, RB RB 39 2233-35 S 77 St 477-0556-000 C-2, RB RB 30 2233-35 S 77 St 477-0556-000 C-2, RB RB 31 7718 W Lincoln Ave 477-0556-000 C-2, RB RB 34 2241 S 78 St 477-0556-000 C-2, RB RB 35 2236 S 76 St 477-0550-000 C-2, RB RB 36 2240 S 78 ST 477-0556-000 C-2, RB RB 37 7726 W Lincoln Ave 477-0556-000 C-2, RB RB 38 7718 W Lincoln Ave 477-0556-000 C-2, RB RB 39 2233-35 S 77 St 477-0560-000 C-2, RB RB 40 2317 S 77 St 488-0002-000 C-2, RB RB 41 2232 S 77 St 478-0000 C-2, RB RB 42 2236 S 76 St 478-00000 C-2	8	8733 W Lincoln Ave	487-0011-000	C-2, RB	C-2
11         8717 W Lincoln Ave         487-0014-000         C-2, RB         C-2           12         87** W Lincoln Ave         487-0017-001         C-2, RB         C-2           13         2319 S 86 St         487-0023-003         C-2, RB         RB           14         2317 S 85 St         487-0028-001         C-2, RB         RB           15         8516 W Lincoln Ave         478-0493-001         C-2, RB         RC           16         2316 S 85 St         487-0003-003         C-2, RB         RB           17         8416-18 W Lincoln Ave         478-0492-000         C-2, RB         C-2           18         2237-39 S 84 St         478-0492-000         C-2, RB         C-2           19         2315 S 84 St         487-0004-001         C-2, RB         RB           20         2316 S 84 St         488-0373-001         C-2, RB         RB           21         2319-21 S 83 St         488-0352-000         C-2, RB         RB           22         2312 S 83 St         488-0345-000         C-2, RB         RB           23         2322-24 S 83 St         488-0327-000         C-2, RB         RB           24         2321 S 82 St         488-0241-001         C-2, RB         RB <td>9</td> <td>8727 W Lincoln Ave</td> <td>487-0012-000</td> <td>C-2, RB</td> <td>C-2</td>	9	8727 W Lincoln Ave	487-0012-000	C-2, RB	C-2
12 87** W Lincoln Ave 487-0017-001 C-2, RB RB RB   13 2319 S 86 St 487-0023-003 C-2, RB RB   14 2317 S 85 St 487-0028-001 C-2, RB RB   15 8516 W Lincoln Ave 478-0493-001 C-2, RB RB   16 2316 S 85 St 487-0003-003 C-2, RB RB   17 8416-18 W Lincoln Ave 478-0490-000 C-2, RB C-2   18 2237-39 S 84 St 478-0492-000 C-2, RB C-2   19 2315 S 84 St 487-0004-001 C-2, RB RB   20 2316 S 84 St 487-0004-001 C-2, RB RB   20 2316 S 84 St 488-0373-001 C-2, RB RB   21 2319-21 S 83 St 488-0352-000 C-2, RB RB   22 2312 S 83 St 488-0345-000 C-2, RB RB   23 2322-24 S 83 St 488-0344-001 C-2, RB RB   24 2321 S 82 St 488-0344-001 C-2, RB RB   25 2318-20 S 82 St 488-0242-001 C-2, RB RB   26 2317 S 81 St 488-0242-001 C-2, RB RB   27 2234 S 81 St 488-0261-000 C-2, RB RB   28 2316 S 81 St 488-0261-000 C-2, RB RB   29 2237 S 80 St 477-0614-000 C-2, RB RB   29 2237 S 80 St 477-0614-000 C-2, RB RB   30 2323 S 80 St 477-0595-000 C-2, RB RB   31 2240 S 80 St 477-0595-000 C-2, RB RB   32 2233 S 79 St 477-0596-000 C-2, RB RB   33 2240 S 79 St 477-0576-000 C-2, RB RB   34 2241 S 78 St 477-0576-000 C-2, RB RB   35 2236 S 78 St 477-0579-001 C-2, RB RB   36 2240 S 78 ST 477-0576-000 C-2, RB RB   37 7726 W Lincoln Ave 477-0554-000 C-2, RB RB   38 7718 W Lincoln Ave 477-0553-000 C-2, RB RB   39 2233-35 S 77 St 477-0550-000 C-2, RB RB   40 22315 S 77 St 488-0025-000 C-2, RB RB   41 2232 S 77 St 488-0025-000 C-2, RB RB   42 2316 S 78 St 477-0550-001 C-2, RB RB   43 2255-57 S 76 St 477-0550-000 C-2, RB RB   44 2316 S 77 St 488-0025-000 C-2, RB RB   45 2256 S 76 St 476-0660-000 C-2, RB RB   46 2256 S 76 St 476-0660-000 C-2, RB RB   47 2256 S 76 St 476-0660-000 C-2, RB RB   48 2256 S 76 St 476-0660-000 C-2, RB RB   48 2256 S 76 St 476-0660-000 C-2, RB RB   48 2255-57 S 76 St 477-05000 C-2, RB RB   48 2255-57 S 76 St 477-05000 C-2, RB RB   48 2255-57 S 76 St 477-05000 C-2, RB RB   48 2255-57 S 76 St 477-05000 C-2, RB RB   48 2255-57 S 76 St 477-05000 C-2, RB RB   48 2255-57 S 76 St 477-05000 C-2, RB RB   48 2255-57 S 76 St 477-05000 C-2, RB RB   48 2255-57 S 76	10	8723 W Lincoln Ave	487-0013-000	C-2, RB	C-2
13	11	8717 W Lincoln Ave	487-0014-000	C-2, RB	C-2
14       2317 S 85 St       487-0028-001       C-2, RB       RB         15       8516 W Lincoln Ave       478-0493-001       C-2, RB       RC         16       2316 S 85 St       487-0003-003       C-2, RB       RB         17       8416-18 W Lincoln Ave       478-0490-000       C-2, RB       C-2         18       2237-39 S 84 St       478-0492-000       C-2, RB       C-2         19       2315 S 84 St       487-0004-001       C-2, RB       RB         20       2316 S 84 St       488-0352-000       C-2, RB       RB         21       2319-21 S 83 St       488-0345-000       C-2, RB       RB         22       2312 S 83 St       488-0345-000       C-2, RB       RB         23       2322-24 S 83 St       488-0344-001       C-2, RB       RB         24       2321 S 82 St       488-0327-000       C-2, RB       RB         25       2318-20 S 82 St       488-0261-000       C-2, RB       RB         26       2317 S 81 St       488-0218-000       C-2, RB       RB         27       2234 S 81 St       477-0614-000       C-2, RB       RB         28       2316 S 81 St       477-05900       C-2, RB       RB <td>12</td> <td>87** W Lincoln Ave</td> <td>487-0017-001</td> <td>C-2, RB</td> <td>C-2</td>	12	87** W Lincoln Ave	487-0017-001	C-2, RB	C-2
15         8516 W Lincoln Ave         478-0493-001         C-2, RB         RB           16         2316 S 85 St         487-0003-003         C-2, RB         RB           17         8416-18 W Lincoln Ave         478-0490-000         C-2, RB         C-2           18         2237-39 S 84 St         478-0492-000         C-2, RB         C-2           19         2315 S 84 St         487-0004-001         C-2, RB         RB           20         2316 S 84 St         488-0373-001         C-2, RB         RB           21         2319-21 S 83 St         488-0352-000         C-2, RB         RB           21         2319-21 S 83 St         488-0345-000         C-2, RB         RB           23         2322-24 S 83 St         488-0344-001         C-2, RB         RB           23         2322-24 S 83 St         488-0344-001         C-2, RB         RB           24         2321 S 82 St         488-0341-000         C-2, RB         RB           25         2318-20 S 82 St         488-0241-000         C-2, RB         RB           26         2317 S 81 St         477-0614-000         C-2, RB         RB           27         2234 S 80 St         477-05900         C-2, RB         RB </td <td>13</td> <td>2319 S 86 St</td> <td>487-0023-003</td> <td>C-2, RB</td> <td>RB</td>	13	2319 S 86 St	487-0023-003	C-2, RB	RB
16       2316 S 85 St       487-0003-003       C-2, RB       RB         17       8416-18 W Lincoln Ave       478-0490-000       C-2, RB       C-2         18       2237-39 S 84 St       478-0492-000       C-2, RB       C-2         19       2315 S 84 St       487-0004-001       C-2, RB       RB         20       2316 S 84 St       488-0373-001       C-2, RB       RB         21       2319-21 S 83 St       488-0352-000       C-2, RB       RB         22       2312 S 83 St       488-0345-000       C-2, RB       RB         23       2322-24 S 83 St       488-0344-001       C-2, RB       RB         24       2321 S 82 St       488-0344-001       C-2, RB       RB         25       2318-20 S 82 St       488-0242-001       C-2, RB       RB         26       2317 S 81 St       488-0218-000       C-2, RB       RB         27       2234 S 81 St       488-0218-000       C-2, RB       RB         28       2316 S 81 St       477-0614-000       C-2, RB       RB         30       2323 S 80 St       477-0595-000       C-2, RB       RB         31       2240 S 79 St       477-0599-001       C-2, RB       RB	14	2317 S 85 St	487-0028-001	C-2, RB	RB
17       8416-18 W Lincoln Ave       478-0490-000       C-2, RB       C-2         18       2237-39 S 84 St       478-0492-000       C-2, RB       C-2         19       2315 S 84 St       487-0004-001       C-2, RB       RB         20       2316 S 84 St       488-0373-001       C-2, RB       RB         21       2319-21 S 83 St       488-0352-000       C-2, RB       RB         22       2312 S 83 St       488-0345-000       C-2, RB       RB         23       2322-24 S 83 St       488-0345-000       C-2, RB       RB         24       2321 S 82 St       488-0327-000       C-2, RB       RB         25       2318-20 S 82 St       488-0221-000       C-2, RB       RB         26       2317 S 81 St       488-0221-000       C-2, RB       RB         27       2234 S 81 St       477-0614-000       C-2, RB       RB         28       2316 S 81 St       477-0510-000       C-2, RB       RB         30       2323 S 80 St       477-0595-000       C-2, RB       RB         31       2240 S 80 St       477-0595-000       C-2, RB       RB         32       2233 S 79 St       477-0570-000       C-2, RB       RB	15	8516 W Lincoln Ave	478-0493-001	C-2, RB	RC
18       2237-39 S 84 St       478-0492-000       C-2, RB       C-2         19       2315 S 84 St       487-0004-001       C-2, RB       RB         20       2316 S 84 St       488-0373-001       C-2, RB       RB         21       2319-21 S 83 St       488-0352-000       C-2, RB       RB         22       2312 S 83 St       488-0345-000       C-2, RB       RB         23       2322-24 S 83 St       488-0344-001       C-2, RB       RB         24       2321 S 82 St       488-0327-000       C-2, RB       RB         25       2318-20 S 82 St       488-0327-000       C-2, RB       RB         26       2317 S 81 St       488-0242-001       C-2, RB       RB         27       2234 S 81 St       488-0261-000       C-2, RB       RB         28       2316 S 81 St       488-0218-000       C-2, RB       RB         29       2237 S 80 St       477-0614-000       C-2, RB       RB         30       2323 S 80 St       477-0595-000       C-2, RB       RB         31       2240 S 80 St       477-0595-000       C-2, RB       RB         32       2233 S 79 St       477-0579-001       C-2, RB       RB	16	2316 S 85 St	487-0003-003	C-2, RB	RB
18       2237-39 S 84 St       478-0492-000       C-2, RB       C-2         19       2315 S 84 St       487-0004-001       C-2, RB       RB         20       2316 S 84 St       488-0373-001       C-2, RB       RB         21       2319-21 S 83 St       488-0352-000       C-2, RB       RB         22       2312 S 83 St       488-0345-000       C-2, RB       RB         23       2322-24 S 83 St       488-0347-000       C-2, RB       RB         24       2321 S 82 St       488-0327-000       C-2, RB       RB         25       2318-20 S 82 St       488-0242-001       C-2, RB       RB         26       2317 S 81 St       488-0261-000       C-2, RB       RB         27       2234 S 81 St       488-0218-000       C-2, RB       RB         28       2316 S 81 St       488-0218-000       C-2, RB       RB         29       2237 S 80 St       477-0610-000       C-2, RB       RB         30       2323 S 80 St       477-0595-000       C-2, RB       RB         31       2240 S 80 St       477-0595-000       C-2, RB       RB         32       2233 S 79 St       477-0576-000       C-2, RB       RB	17	8416-18 W Lincoln Ave	478-0490-000	C-2, RB	C-2
20	18	2237-39 S 84 St	478-0492-000		C-2
21	19	2315 S 84 St	487-0004-001	C-2, RB	RB
22       2312 S 83 St       488-0345-000       C-2, RB       RB         23       2322-24 S 83 St       488-0344-001       C-2, RB       RB         24       2321 S 82 St       488-0327-000       C-2, RB       RB         25       2318-20 S 82 St       488-0242-001       C-2, RB       RB         26       2317 S 81 St       488-0242-000       C-2, RB       RB         27       2234 S 81 St       477-0614-000       C-2, RB       RB         28       2316 S 81 St       488-0218-000       C-2, RB       RB         29       2237 S 80 St       477-0610-000       C-2, RB       RB         30       2323 S 80 St       477-0836-000       C-2, RB       RB         31       2240 S 80 St       477-0595-000       C-2, RB       RB         32       2233 S 79 St       477-0591-000       C-2, RB       RB         33       2240 S 79 St       477-0579-001       C-2, RB       RB         34       2241 S 78 St       477-0557-000       C-2, RB       RB         35       2236 S 78 St       477-0556-000       C-2, RB       RB         36       2240 S 78 ST       477-0550-001       C-2, RB       RB <td< td=""><td>20</td><td>2316 S 84 St</td><td>488-0373-001</td><td>C-2, RB</td><td>RB</td></td<>	20	2316 S 84 St	488-0373-001	C-2, RB	RB
23       2322-24 S 83 St       488-0344-001       C-2, RB       RB         24       2321 S 82 St       488-0327-000       C-2, RB       RB         25       2318-20 S 82 St       488-0242-001       C-2, RB       RB         26       2317 S 81 St       488-0261-000       C-2, RB       RB         27       2234 S 81 St       477-0614-000       C-2, RB       RB         28       2316 S 81 St       488-0218-000       C-2, RB       RB         29       2237 S 80 St       477-0610-000       C-2, RB       RB         30       2323 S 80 St       477-0595-000       C-2, RB       RB         31       2240 S 80 St       477-0595-000       C-2, RB       RB         32       2233 S 79 St       477-0591-000       C-2, RB       RB         33       2240 S 79 St       477-0579-001       C-2, RB       RB         34       2241 S 78 St       477-0576-000       C-2, RB       RB         35       2236 S 78 St       477-0556-000       C-2, RB       RB         36       2240 S 77 St       477-0550-001       C-2, RB       RB         37       7726 W Lincoln Ave       477-0550-001       C-2, RB       RB	21	2319-21 S 83 St	488-0352-000	C-2, RB	RB
24       2321 S 82 St       488-0327-000       C-2, RB       RB         25       2318-20 S 82 St       488-0242-001       C-2, RB       RB         26       2317 S 81 St       488-0261-000       C-2, RB       RB         27       2234 S 81 St       477-0614-000       C-2, RB       RB         28       2316 S 81 St       488-0218-000       C-2, RB       RB         29       2237 S 80 St       477-0610-000       C-2, RB       RB         30       2323 S 80 St       477-0595-000       C-2, RB       RB         31       2240 S 80 St       477-0595-000       C-2, RB       RB         32       2233 S 79 St       477-0591-000       C-2, RB       RB         33       2240 S 79 St       477-0576-000       C-2, RB       RB         34       2241 S 78 St       477-0576-000       C-2, RB       RB         35       2236 S 78 St       477-0556-000       C-2, RB       RB         36       2240 S 78 ST       477-0554-000       C-2, RB       RB         37       7726 W Lincoln Ave       477-0550-001       C-2, RB       RB         39       2233-35 S 77 St       477-0550-001       C-2, RB       RB	22	2312 S 83 St	488-0345-000	C-2, RB	RB
25       2318-20 S 82 St       488-0242-001       C-2, RB       RB         26       2317 S 81 St       488-0261-000       C-2, RB       RB         27       2234 S 81 St       477-0614-000       C-2, RB       RB         28       2316 S 81 St       488-0218-000       C-2, RB       RB         29       2237 S 80 St       477-0610-000       C-2, RB       RB         30       2323 S 80 St       477-0836-000       C-2, RB       RB         31       2240 S 80 St       477-0595-000       C-2, RB       RB         32       2233 S 79 St       477-0591-000       C-2, RB       RB         33       2240 S 79 St       477-0579-001       C-2, RB       RB         34       2241 S 78 St       477-0576-000       C-2, RB       RB         35       2236 S 78 St       477-0557-000       C-2, RB       RB         36       2240 S 78 ST       477-0554-000       C-2, RB       RB         37       7726 W Lincoln Ave       477-0553-000       C-2, RB       RB         39       2233-35 S 77 St       477-0550-001       C-2, RB       RB         40       2317 S 77 St       488-0046-000       C-2, RB       RB	23	2322-24 S 83 St	488-0344-001	C-2, RB	RB
26       2317 S 81 St       488-0261-000       C-2, RB       RB         27       2234 S 81 St       477-0614-000       C-2, RB       RB         28       2316 S 81 St       488-0218-000       C-2, RB       RB         29       2237 S 80 St       477-0610-000       C-2, RB       RB         30       2323 S 80 St       477-0836-000       C-2, RB       RB         31       2240 S 80 St       477-0595-000       C-2, RB       RB         32       2233 S 79 St       477-0591-000       C-2, RB       RB         33       2240 S 79 St       477-0579-001       C-2, RB       RB         34       2241 S 78 St       477-0576-000       C-2, RB       RB         35       2236 S 78 St       477-0557-000       C-2, RB       RB         36       2240 S 78 ST       477-0556-000       C-2, RB       RB         37       7726 W Lincoln Ave       477-0554-000       C-2, RB       RB         38       7718 W Lincoln Ave       477-0550-001       C-2, RB       RB         40       2317 S 77 St       488-0046-000       C-2, RB       RB         41       2232 S 77 St       477-0540-000       C-2, RB       RB	24	2321 S 82 St	488-0327-000	C-2, RB	RB
27       2234 S 81 St       477-0614-000       C-2, RB       RB         28       2316 S 81 St       488-0218-000       C-2, RB       RB         29       2237 S 80 St       477-0610-000       C-2, RB       RB         30       2323 S 80 St       477-0836-000       C-2, RB       RB         31       2240 S 80 St       477-0595-000       C-2, RB       RB         32       2233 S 79 St       477-0591-000       C-2, RB       RB         33       2240 S 79 St       477-0579-001       C-2, RB       RB         34       2241 S 78 St       477-0576-000       C-2, RB       RB         35       2236 S 78 St       477-0557-000       C-2, RB       RB         36       2240 S 78 ST       477-0556-000       C-2, RB       RB         37       7726 W Lincoln Ave       477-0554-000       C-2, RB       RB         38       7718 W Lincoln Ave       477-0550-001       C-2, RB       RB         40       2317 S 77 St       488-0046-000       C-2, RB       RB         41       2232 S 77 St       477-0540-000       C-2, RB       RB         42       2316 S 77 St       488-0025-000       C-2, RB       RB	25	2318-20 S 82 St	488-0242-001	C-2, RB	RB
28       2316 S 81 St       488-0218-000       C-2, RB       RB         29       2237 S 80 St       477-0610-000       C-2, RB       RB         30       2323 S 80 St       477-0836-000       C-2, RB       RB         31       2240 S 80 St       477-0595-000       C-2, RB       RB         32       2233 S 79 St       477-0591-000       C-2, RB       RB         33       2240 S 79 St       477-0579-001       C-2, RB       RB         34       2241 S 78 St       477-0576-000       C-2, RB       RB         35       2236 S 78 St       477-0557-000       C-2, RB       RB         36       2240 S 78 ST       477-0556-000       C-2, RB       RB         37       7726 W Lincoln Ave       477-0554-000       C-2, RB       RB         38       7718 W Lincoln Ave       477-0553-000       C-2, RB       RB         39       2233-35 S 77 St       477-0550-001       C-2, RB       RB         40       2317 S 77 St       488-0046-000       C-2, RB       RB         41       2232 S 77 St       477-0540-000       C-2, RB       RB         42       2316 S 77 St       488-0025-000       C-2, RB       RB	26	2317 S 81 St	488-0261-000	C-2, RB	RB
29       2237 S 80 St       477-0610-000       C-2, RB       RB         30       2323 S 80 St       477-0836-000       C-2, RB       RB         31       2240 S 80 St       477-0595-000       C-2, RB       RB         32       2233 S 79 St       477-0591-000       C-2, RB       RB         33       2240 S 79 St       477-0579-001       C-2, RB       RB         34       2241 S 78 St       477-0576-000       C-2, RB       RB         35       2236 S 78 St       477-0557-000       C-2, RB       RB         36       2240 S 78 ST       477-0556-000       C-2, RB       RB         37       7726 W Lincoln Ave       477-0554-000       C-2, RB       RB         38       7718 W Lincoln Ave       477-0550-001       C-2, RB       RB         40       2317 S 77 St       488-0046-000       C-2, RB       RB         41       2232 S 77 St       477-0540-000       C-2, RB       RB         42       2316 S 77 St       488-0025-000       C-2, RB       RB         43       2255-57 S 76 St       477-0820-000       C-2, RB       RB         44       2315 S 76 St       476-0660-000       C-2, RB       RB <td>27</td> <td>2234 S 81 St</td> <td>477-0614-000</td> <td>C-2, RB</td> <td>RB</td>	27	2234 S 81 St	477-0614-000	C-2, RB	RB
30	28	2316 S 81 St	488-0218-000	C-2, RB	RB
31       2240 S 80 St       477-0595-000       C-2, RB       RB         32       2233 S 79 St       477-0591-000       C-2, RB       RB         33       2240 S 79 St       477-0579-001       C-2, RB       RB         34       2241 S 78 St       477-0576-000       C-2, RB       RB         35       2236 S 78 St       477-0557-000       C-2, RB       RB         36       2240 S 78 ST       477-0556-000       C-2, RB       RB         37       7726 W Lincoln Ave       477-0554-000       C-2, RB       RB         38       7718 W Lincoln Ave       477-0553-000       C-2, RB       RB         39       2233-35 S 77 St       477-0550-001       C-2, RB       RB         40       2317 S 77 St       488-0046-000       C-2, RB       RB         41       2232 S 77 St       477-0540-000       C-2, RB       RB         42       2316 S 77 St       488-0025-000       C-2, RB       RB         43       2255-57 S 76 St       477-0820-000       C-2, RB       RB         44       2315 S 76 St       488-0002-003       C-2, RB       RB         45       2256 S 76 St       476-0660-000       C-2, RB       RB <td>29</td> <td>2237 S 80 St</td> <td>477-0610-000</td> <td>C-2, RB</td> <td>RB</td>	29	2237 S 80 St	477-0610-000	C-2, RB	RB
32       2233 S 79 St       477-0591-000       C-2, RB       RB         33       2240 S 79 St       477-0579-001       C-2, RB       RB         34       2241 S 78 St       477-0576-000       C-2, RB       RB         35       2236 S 78 St       477-0557-000       C-2, RB       RB         36       2240 S 78 ST       477-0556-000       C-2, RB       RB         37       7726 W Lincoln Ave       477-0554-000       C-2, RB       RB         38       7718 W Lincoln Ave       477-0553-000       C-2, RB       RB         39       2233-35 S 77 St       477-0550-001       C-2, RB       RB         40       2317 S 77 St       488-0046-000       C-2, RB       RB         41       2232 S 77 St       477-0540-000       C-2, RB       RB         42       2316 S 77 St       488-0025-000       C-2, RB       RB         43       2255-57 S 76 St       477-0820-000       C-2, RB       RB         44       2315 S 76 St       488-0002-003       C-2, RB       RB         45       2256 S 76 St       476-0660-000       C-2, RB       RB	30	2323 S 80 St	477-0836-000	C-2, RB	RB
33	31	2240 S 80 St	477-0595-000	C-2, RB	RB
34       2241 S 78 St       477-0576-000       C-2, RB       RB         35       2236 S 78 St       477-0557-000       C-2, RB       RB         36       2240 S 78 ST       477-0556-000       C-2, RB       RB         37       7726 W Lincoln Ave       477-0554-000       C-2, RB       RB         38       7718 W Lincoln Ave       477-0553-000       C-2, RB       RB         39       2233-35 S 77 St       477-0550-001       C-2, RB       RB         40       2317 S 77 St       488-0046-000       C-2, RB       RB         41       2232 S 77 St       477-0540-000       C-2, RB       RB         42       2316 S 77 St       488-0025-000       C-2, RB       RB         43       2255-57 S 76 St       477-0820-000       C-2, RB       RB         44       2315 S 76 St       488-0002-003       C-2, RB       RB         44       2315 S 76 St       476-0660-000       C-2, RB       RB	32	2233 S 79 St	477-0591-000	C-2, RB	RB
35       2236 S 78 St       477-0557-000       C-2, RB       RB         36       2240 S 78 ST       477-0556-000       C-2, RB       RB         37       7726 W Lincoln Ave       477-0554-000       C-2, RB       RB         38       7718 W Lincoln Ave       477-0553-000       C-2, RB       RB         39       2233-35 S 77 St       477-0550-001       C-2, RB       RB         40       2317 S 77 St       488-0046-000       C-2, RB       RB         41       2232 S 77 St       477-0540-000       C-2, RB       RB         42       2316 S 77 St       488-0025-000       C-2, RB       RB         43       2255-57 S 76 St       477-0820-000       C-2, RB       RB         44       2315 S 76 St       488-0002-003       C-2, RB       C-2         45       2256 S 76 St       476-0660-000       C-2, RB       RB	33	2240 S 79 St	477-0579-001	C-2, RB	RB
36       2240 S 78 ST       477-0556-000       C-2, RB       RB         37       7726 W Lincoln Ave       477-0554-000       C-2, RB       RB         38       7718 W Lincoln Ave       477-0553-000       C-2, RB       RB         39       2233-35 S 77 St       477-0550-001       C-2, RB       RB         40       2317 S 77 St       488-0046-000       C-2, RB       RB         41       2232 S 77 St       477-0540-000       C-2, RB       RB         42       2316 S 77 St       488-0025-000       C-2, RB       RB         43       2255-57 S 76 St       477-0820-000       C-2, RB       RB         44       2315 S 76 St       488-0002-003       C-2, RB       C-2         45       2256 S 76 St       476-0660-000       C-2, RB       RB	34	2241 S 78 St	477-0576-000	C-2, RB	RB
37       7726 W Lincoln Ave       477-0554-000       C-2, RB       RB         38       7718 W Lincoln Ave       477-0553-000       C-2, RB       RB         39       2233-35 S 77 St       477-0550-001       C-2, RB       RB         40       2317 S 77 St       488-0046-000       C-2, RB       RB         41       2232 S 77 St       477-0540-000       C-2, RB       RB         42       2316 S 77 St       488-0025-000       C-2, RB       RB         43       2255-57 S 76 St       477-0820-000       C-2, RB       RB         44       2315 S 76 St       488-0002-003       C-2, RB       C-2         45       2256 S 76 St       476-0660-000       C-2, RB       RB	35	2236 S 78 St	477-0557-000	C-2, RB	RB
38       7718 W Lincoln Ave       477-0553-000       C-2, RB       RB         39       2233-35 S 77 St       477-0550-001       C-2, RB       RB         40       2317 S 77 St       488-0046-000       C-2, RB       RB         41       2232 S 77 St       477-0540-000       C-2, RB       RB         42       2316 S 77 St       488-0025-000       C-2, RB       RB         43       2255-57 S 76 St       477-0820-000       C-2, RB       RB         44       2315 S 76 St       488-0002-003       C-2, RB       C-2         45       2256 S 76 St       476-0660-000       C-2, RB       RB	36	2240 S 78 ST	477-0556-000	C-2, RB	RB
39	37	7726 W Lincoln Ave	477-0554-000	C-2, RB	RB
40       2317 S 77 St       488-0046-000       C-2, RB       RB         41       2232 S 77 St       477-0540-000       C-2, RB       RB         42       2316 S 77 St       488-0025-000       C-2, RB       RB         43       2255-57 S 76 St       477-0820-000       C-2, RB       RB         44       2315 S 76 St       488-0002-003       C-2, RB       C-2         45       2256 S 76 St       476-0660-000       C-2, RB       RB	38	7718 W Lincoln Ave	477-0553-000	C-2, RB	RB
41       2232 S 77 St       477-0540-000       C-2, RB       RB         42       2316 S 77 St       488-0025-000       C-2, RB       RB         43       2255-57 S 76 St       477-0820-000       C-2, RB       RB         44       2315 S 76 St       488-0002-003       C-2, RB       C-2         45       2256 S 76 St       476-0660-000       C-2, RB       RB	39	2233-35 S 77 St	477-0550-001	C-2, RB	RB
42       2316 S 77 St       488-0025-000       C-2, RB       RB         43       2255-57 S 76 St       477-0820-000       C-2, RB       RB         44       2315 S 76 St       488-0002-003       C-2, RB       C-2         45       2256 S 76 St       476-0660-000       C-2, RB       RB	40	2317 S 77 St	488-0046-000	C-2, RB	RB
43       2255-57 S 76 St       477-0820-000       C-2, RB       RB         44       2315 S 76 St       488-0002-003       C-2, RB       C-2         45       2256 S 76 St       476-0660-000       C-2, RB       RB	41	2232 S 77 St	477-0540-000	C-2, RB	RB
44 2315 S 76 St 488-0002-003 C-2, RB C-2 45 2256 S 76 St 476-0660-000 C-2, RB RB	42	2316 S 77 St	488-0025-000	C-2, RB	RB
45 2256 S 76 St 476-0660-000 C-2, RB RB	43	2255-57 S 76 St	477-0820-000	C-2, RB	RB
· ·	44	2315 S 76 St	488-0002-003	C-2, RB	C-2
46 7530 W Lincoln Ave 476-0659-000 C-2, RB C-2			476-0660-000		
	46	7530 W Lincoln Ave	476-0659-000	C-2, RB	C-2

Map ID	Address	Taxkey	<b>Existing Zoning</b>	Proposed Zoning
47	2316 S 76 St	489-0361-001	C-2, RB	RB
48	2257 S 75 St	476-0655-000	C-2, RB	RB
49	2321 S 75 St	489-0335-000	C-2, RB	RB
50	2318 S 75 St	489-0330-000	C-2, RB	RB
51	2319 S 74 St	489-0307-000	C-2, RB	RB
52	2318 S 74 St	489-0299-000	C-2, RB	RB
53	2323 S 73 St	489-0278-000	C-2, RB	RB
54	2318 S 73 St	489-0270-002	C-2, RB	RB
55	2319 S 72 St	489-0246-000	C-2, RB	RB
EG	2307-2353 S 60 St & 6021-	490-0001-001		RC
56	6023 W Lincoln Ave	490-0001-001	C-2, RB	RC
57	5923 W Lincoln Ave	491-0148-000	C-2, RB	C-2
58	5909 W Lincoln Ave	491-0147-000	C-2, RB	C-2
59	5330 W Lincoln Ave	474-0012-000	C-2	M-1
60	5318 W Lincoln Ave	474-0011-001	M-1, C-2	M-1
61	5300 W Lincoln Ave	474-0010-002	M-1, C-2	M-1
62	52** W Lincoln Ave	474-0010-005	C-2	M-1
63	5132-5202 W Lincoln Ave	474-0008-003	M-1, C-2	M-1
64	5000-16 W Lincoln Ave	474-0007-003	M-1, C-2	M-1








# 59-6000 Block W. LINCOLN AVE ST 58 ST 58

# 51-5300 Block





# CITY OF WEST ALLIS NOTICE OF PUBLIC HEARING

Tuesday, October 18, 2022 7:00 p.m.

Ashley Miner 2233 S 79 St West Allis, WI 53219

NOTICE IS HEREBY GIVEN that the Common Council of the City of West Allis will conduct a public hearing on Tuesday October 18, 2022, at 7:00 P.M., or soon thereafter in the Common Council Chambers of West Allis City Hall, 7525 W. Greenfield Avenue, West Allis, Wisconsin on the:

Ordinance to amend section 19.01, the Official West Allis Zoning Map, for certain properties along the W. Lincoln Ave. corridor in alignment with the 2040 Comprehensive Plan.

Additional project information, comments or questions or concerns can be addressed by emailing planning@westalliswi.gov or calling 414-302-8460.

You may express your opinion in writing to the <u>clerk@westalliswi.gov</u>, prior to the meeting, or in person at the public hearing at the above date, time and location.

Dated at West Allis, Wisconsin, this September 16 City Clerk PUBLISH: September 23, 2022 and September 30, 2022 O-2022-0145

#### NONDISCRIMINATION STATEMENT

The City of West Allis does not discriminate against individuals on the basis of race, color, religion, age, marital or veterans' status, sex, national origin, disability or any other legally protected status in the admission or access to, or treatment or employment in, its services, programs or activities.

#### AMERICANS WITH DISABILITIES ACT NOTICE

Upon reasonable notice, the City will furnish appropriate auxiliary aids and services, when necessary, to afford individuals with disabilities an equal opportunity to participate in and enjoy benefits of a service, program or activity provided by the City.

#### LIMITED ENGLISH PROFICIENCY STATEMENT

It is the policy of the City of West Allis to provide language access services to populations of persons with Limited English Proficiency (LEP) who are eligible to be served or likely to be directly affected by our programs. Such services will be focused on providing meaningful access to our programs, services and/or benefits



September 16, 2022

RE: Ordinance to amend section 19.01, the Official West Allis Zoning Map, for certain properties along the W. Lincoln Ave. corridor in alignment with the 2040 Comprehensive Plan

Dear property owner,

This letter is an invitation to attend the public hearing regarding rezoning properties along the Lincoln Ave corridor. Your property has been identified as a potential candidate for rezoning by the City of West Allis Common Council.

Most proposed rezonings will change a property's zoning from "split" (ex: C-2 commercial and RB residential) to the most appropriate district of the two. Properties directly along Lincoln Ave will typically be adjusted to solely a commercial district while properties that are not directly along Lincoln Ave will typically be adjusted to a residential-only district.

The proposed zoning changes are intended to:

- 1. Eliminate split zoning (where a single property is in multiple zoning districts) to avoid confusion
- 2. Align the corridor's zoning with the 2040 Comprehensive Plan and Future Land Use Map
- 3. Encourage more organized and consistent development
- 4. Guide future development towards the City's vision of a vibrant, active, commercial and residential mixed-use corridor

#### What this means for you

Zoning districts determine what uses are allowed and how a given property can be built upon. In most cases, rezoned properties will be unaffected. If rezoned, any existing uses will be allowed to continue to operate. Rezoning may impact what a property can be used for in the future and how new structures on the property can be built.

#### **Public Meeting Information**

**Location:** City Hall, 7525 W. Greenfield Ave.

**Date:** Tuesday, October 18

**Time:** 7:00 pm

If you have questions, please contact the Planning & Zoning office at <u>planning@westalliswi.gov</u>, or by calling Steve Schaer at (414) 302-8466 or Zac Roder at (414) 302-8465.

Steven J. Schaer, AICP


Manager, Planning & Zoning Office

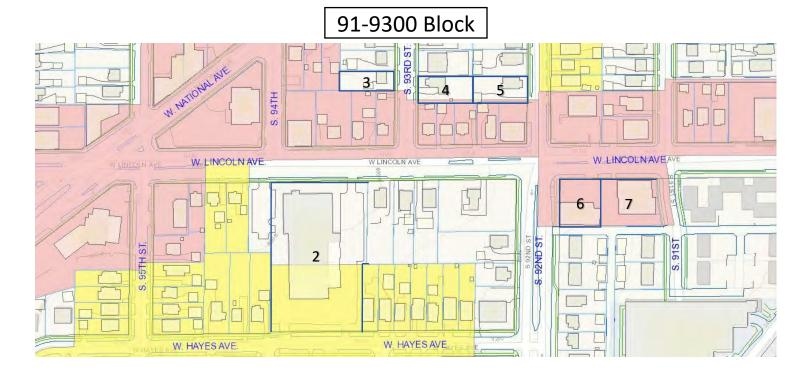
City of West Allis

# **Lincoln Ave Corridor Rezonings**

11601 W Lincoln Ave - 2606-10 S 117 St	Map ID	Address	Taxkey	Existing Zoning	
2005-105 T17 ST 2 9333 W Lincoln Ave 486-0012-001 RA-3, RC C-2 3 2213 S 93 St 479-0775-000 C-2, RB RB 4 2214 S 93 St 479-0802-000 C-2, RB RB 5 2215 S 92 St 479-096-000 C-2, RB RB 6 9121-27 W Lincoln Ave 487-0091-000 C-2, RB C-2 7 9105 W Lincoln Ave 487-0091-000 C-2, RB C-2 8 8733 W Lincoln Ave 487-0011-000 C-2, RB C-2 9 8727 W Lincoln Ave 487-0012-000 C-2, RB C-2 10 8723 W Lincoln Ave 487-0013-000 C-2, RB C-2 11 8717 W Lincoln Ave 487-0013-000 C-2, RB C-2 12 87** W Lincoln Ave 487-0017-001 C-2, RB C-2 13 2319 S 86 St 487-0023-003 C-2, RB RB 14 2317 S 85 St 487-0023-003 C-2, RB RB 15 8516 W Lincoln Ave 478-0493-001 C-2, RB RB 16 2316 S 85 St 487-003-003 C-2, RB RB 17 8416-18 W Lincoln Ave 478-0490-000 C-2, RB RB 18 2237-39 S 84 St 478-0492-000 C-2, RB RB 20 2316 S 84 St 487-0024-000 C-2, RB RB 21 2319-21 S 83 St 488-0352-000 C-2, RB RB 22 2312 S 83 St 488-0352-000 C-2, RB RB 23 2322-24 S 83 St 488-0352-000 C-2, RB RB 24 2321 S 82 St 488-0327-000 C-2, RB RB 25 2318-20 S 82 St 488-0345-000 C-2, RB RB 26 2317 S 81 St 488-0344-001 C-2, RB RB 27 2234 S 81 St 488-034-000 C-2, RB RB 28 2316 S 81 St 488-034-000 C-2, RB RB 29 2237 S 80 St 488-034-000 C-2, RB RB 20 2316 S 84 St 488-034-000 C-2, RB RB 21 2319-21 S 83 St 488-034-000 C-2, RB RB 24 2321 S 82 St 488-0327-000 C-2, RB RB 25 2318-20 S 82 St 488-0327-000 C-2, RB RB 26 2317 S 81 St 488-034-000 C-2, RB RB 27 2234 S 81 St 488-034-000 C-2, RB RB 28 236 S 81 St 488-034-000 C-2, RB RB 29 2237 S 80 St 477-0614-000 C-2, RB RB 30 2232 S 80 St 477-0636-000 C-2, RB RB 31 2240 S 80 St 477-0656-000 C-2, RB RB 32 2233 S 79 St 477-0559-000 C-2, RB RB 33 2240 S 78 St 477-0559-000 C-2, RB RB 34 2241 S 78 St 477-0559-000 C-2, RB RB 35 2236 S 78 St 477-0550-001 C-2, RB RB 36 2240 S 78 ST 477-0550-000 C-2, RB RB 37 7726 W Lincoln Ave 477-0550-000 C-2, RB RB 38 7718 W Lincoln Ave 477-0550-000 C-2, RB RB 39 2233-35 S 77 St 477-0550-000 C-2, RB RB 31 2240 S 78 St 477-0550-000 C-2, RB RB 31 2240 S 76 St 477-0550-000 C-2, RB RB 31 2255-57 S 76 St 477-0560-000 C-2, RB RB 34 2255-57 S 76 St	1	11601 W Lincoln Ave -	183 0000 003		PC
3	ı	2606-10 S 117 St	403-9999-002	NA-1, NA-3, NO	NO
4         2214 S 93 St         479-0802-000         C-2, RB         RB           5         2215 S 92 St         479-0796-000         C-2, RB         C-2           6         9121-27 W Lincoln Ave         487-0091-000         C-2, RB         C-2           7         9105 W Lincoln Ave         487-0011-000         C-2, RB         C-2           8         8733 W Lincoln Ave         487-0012-000         C-2, RB         C-2           9         8727 W Lincoln Ave         487-0013-000         C-2, RB         C-2           10         8723 W Lincoln Ave         487-0013-000         C-2, RB         C-2           11         8717 W Lincoln Ave         487-0014-000         C-2, RB         C-2           12         87** W Lincoln Ave         487-0023-003         C-2, RB         C-2           13         2319 S 86 St         487-0028-001         C-2, RB         RB           14         2317 S 85 St         487-0028-001         C-2, RB         RB           15         8516 W Lincoln Ave         478-0493-001         C-2, RB         RB           17         8416-18 W Lincoln Ave         478-0492-000         C-2, RB         RB           17         8416-18 W Lincoln Ave         478-0492-000		9333 W Lincoln Ave	486-0012-001	RA-3, RC	C-2
5         2215 S 92 St         479-0796-000         C-2, RB         RB           6         9121-27 W Lincoln Ave         487-0091-000         C-2, RB         C-2           7         9105 W Lincoln Ave         487-0010-000         C-2, RB         C-2           8         8733 W Lincoln Ave         487-0011-000         C-2, RB         C-2           9         8727 W Lincoln Ave         487-0013-000         C-2, RB         C-2           10         8723 W Lincoln Ave         487-0014-000         C-2, RB         C-2           11         8717 W Lincoln Ave         487-0014-000         C-2, RB         C-2           12         87** W Lincoln Ave         487-0023-003         C-2, RB         C-2           13         2319 S 86 St         487-0028-001         C-2, RB         RB           14         2317 S 85 St         487-0028-001         C-2, RB         RB           15         8516 W Lincoln Ave         478-0493-001         C-2, RB         RC           16         2316 S 85 St         487-0003-003         C-2, RB         RB           17         8416-18 W Lincoln Ave         478-0490-000         C-2, RB         C-2           18         22315 S 84 St         487-0001-000         C-2, RB	3	2213 S 93 St	479-0775-000	C-2, RB	RB
6 9121-27 W Lincoln Ave 487-0091-000 C-2, RB C-2 7 9105 W Lincoln Ave 487-0088-001 C-2, RB C-2 8 8733 W Lincoln Ave 487-0011-000 C-2, RB C-2 9 8727 W Lincoln Ave 487-0012-000 C-2, RB C-2 10 8723 W Lincoln Ave 487-0013-000 C-2, RB C-2 11 8717 W Lincoln Ave 487-0013-000 C-2, RB C-2 12 87** W Lincoln Ave 487-0017-001 C-2, RB C-2 13 2319 S 86 St 487-0023-003 C-2, RB RB 14 2317 S 85 St 487-0023-003 C-2, RB RB 15 8516 W Lincoln Ave 478-0493-001 C-2, RB RB 16 2316 S 85 St 487-003-003 C-2, RB RB 17 8416-18 W Lincoln Ave 478-0493-001 C-2, RB RB 17 8416-18 W Lincoln Ave 478-0490-000 C-2, RB RB 18 2237-39 S 84 St 478-0492-000 C-2, RB RB 20 2316 S 84 St 488-0373-001 C-2, RB RB 21 2319-21 S 83 St 488-0345-000 C-2, RB RB 22 2312 S 83 St 488-0345-000 C-2, RB RB 23 2322-24 S 83 St 488-0345-000 C-2, RB RB 24 2321 S 82 St 488-0344-001 C-2, RB RB 25 2318-20 S 82 St 488-0344-001 C-2, RB RB 26 2317 S 81 St 488-0241-000 C-2, RB RB 27 2234 S 81 St 488-0261-000 C-2, RB RB 28 2316 S 81 St 488-0261-000 C-2, RB RB 29 2237 S 80 St 477-0614-000 C-2, RB RB 29 2237 S 80 St 477-0636-000 C-2, RB RB 30 2323 S 80 St 477-0836-000 C-2, RB RB 31 2240 S 80 St 477-0836-000 C-2, RB RB 32 2233 S 79 St 477-0536-000 C-2, RB RB 33 2240 S 79 St 477-0556-000 C-2, RB RB 34 2241 S 78 St 477-0556-000 C-2, RB RB 35 2236 S 78 St 477-0556-000 C-2, RB RB 36 2240 S 79 St 477-0556-000 C-2, RB RB 37 7726 W Lincoln Ave 477-0554-000 C-2, RB RB 38 7718 W Lincoln Ave 477-0554-000 C-2, RB RB 39 2233-35 S 77 St 477-0550-001 C-2, RB RB 40 2315 S 76 St 477-0560-000 C-2, RB RB 41 2232 S 77 St 477-0560-000 C-2, RB RB 42 2316 S 77 St 488-0025-000 C-2, RB RB 43 2255-57 S 76 St 477-0560-000 C-2, RB RB 44 2315 S 76 St 477-0600-000 C-2, RB RB 45 256 S 76 St 477-0600-000 C-2, RB RB 46 2315 S 76 St 477-0600-000 C-2, RB RB 47 25266 S 76 St 477-0600-000 C-2, RB RB		2214 S 93 St	479-0802-000	C-2, RB	RB
7 9105 W Lincoln Ave 487-0088-001 C-2, RB C-2 8 8733 W Lincoln Ave 487-0011-000 C-2, RB C-2 9 8727 W Lincoln Ave 487-0013-000 C-2, RB C-2 10 8723 W Lincoln Ave 487-0013-000 C-2, RB C-2 11 8717 W Lincoln Ave 487-0013-000 C-2, RB C-2 12 87** W Lincoln Ave 487-0014-000 C-2, RB C-2 13 2319 S 86 St 487-0023-003 C-2, RB RB 14 2317 S 85 St 487-0028-001 C-2, RB RB 15 8516 W Lincoln Ave 478-0493-001 C-2, RB RB 16 2316 S 85 St 487-00208-001 C-2, RB RB 17 8416-18 W Lincoln Ave 478-0490-000 C-2, RB RB 18 2237-39 S 84 St 478-0490-000 C-2, RB RB 19 2315 S 84 St 487-0004-001 C-2, RB RB 20 2316 S 84 St 488-0373-001 C-2, RB RB 21 2319-21 S 83 St 488-0352-000 C-2, RB RB 22 2312 S 83 St 488-0352-000 C-2, RB RB 23 2322-24 S 83 St 488-0344-001 C-2, RB RB 24 2321 S 82 St 488-0344-001 C-2, RB RB 25 2318-20 S 82 St 488-0344-001 C-2, RB RB 26 2317 S 81 St 488-0344-001 C-2, RB RB 27 2234 S 81 St 488-0344-001 C-2, RB RB 28 23 2322-24 S 83 St 488-03404-001 C-2, RB RB 29 2312 S 82 St 488-0342-000 C-2, RB RB 20 2316 S 82 St 488-03404-001 C-2, RB RB 21 2319-21 S 83 St 488-0240-001 C-2, RB RB 22 2312 S 83 St 488-0344-001 C-2, RB RB 23 2322-24 S 83 St 488-0344-001 C-2, RB RB 24 2321 S 82 St 488-0344-001 C-2, RB RB 25 2318-20 S 82 St 488-0240-001 C-2, RB RB 26 2317 S 81 St 488-0240-001 C-2, RB RB 27 2234 S 81 St 488-0240-000 C-2, RB RB 28 2316 S 81 St 488-0240-000 C-2, RB RB 30 2323 S 80 St 477-0614-000 C-2, RB RB 31 2240 S 80 St 477-0595-000 C-2, RB RB 32 2233 S 80 St 477-0595-000 C-2, RB RB 33 2240 S 79 St 477-0595-000 C-2, RB RB 34 2241 S 78 St 477-0557-000 C-2, RB RB 35 2236 S 78 St 477-0557-000 C-2, RB RB 36 2240 S 78 ST 477-0556-000 C-2, RB RB 37 7726 W Lincoln Ave 477-0553-000 C-2, RB RB 38 7718 W Lincoln Ave 477-0550-000 C-2, RB RB 39 2233 S 80 St 477-0550-000 C-2, RB RB 40 2315 S 76 St 476-0660-000 C-2, RB RB 41 2232 S 77 St 488-0025-000 C-2, RB RB 42 2316 S 77 St 488-0025-000 C-2, RB RB 43 2255-57 S 76 St 476-0660-000 C-2, RB RB 44 2315 S 76 St 476-0660-000 C-2, RB RB	5	2215 S 92 St	479-0796-000	C-2, RB	RB
8 8733 W Lincoln Ave 487-0011-000 C-2, RB C-2 9 8727 W Lincoln Ave 487-0012-000 C-2, RB C-2 10 8723 W Lincoln Ave 487-0013-000 C-2, RB C-2 11 8717 W Lincoln Ave 487-0014-000 C-2, RB C-2 12 87** W Lincoln Ave 487-0014-001 C-2, RB C-2 13 2319 S 86 St 487-0028-003 C-2, RB RB 14 2317 S 85 St 487-0028-001 C-2, RB RB 15 8516 W Lincoln Ave 478-0493-001 C-2, RB RB 16 2316 S 85 St 487-0028-001 C-2, RB RB 17 8416-18 W Lincoln Ave 478-0493-001 C-2, RB RB 18 C-2 19 2315 S 84 St 487-0003-003 C-2, RB RB 19 2315 S 84 St 487-0004-000 C-2, RB C-2 19 2315 S 84 St 488-0492-000 C-2, RB RB 20 2316 S 84 St 488-0345-000 C-2, RB RB 21 2319-21 S 83 St 488-0345-000 C-2, RB RB 22 2312 S 83 St 488-0344-001 C-2, RB RB 23 2322-24 S 83 St 488-0344-001 C-2, RB RB 24 2321 S 82 St 488-0345-000 C-2, RB RB 25 2318-20 S 82 St 488-0342-000 C-2, RB RB 26 2317 S 81 St 488-0261-000 C-2, RB RB 27 2234 S 81 St 488-0261-000 C-2, RB RB 28 23 18 S 81 St 488-0261-000 C-2, RB RB 29 2237 S 80 St 477-0614-000 C-2, RB RB 30 2323 S 80 St 477-0614-000 C-2, RB RB 31 2240 S 80 St 477-0614-000 C-2, RB RB 32 2233 S 80 St 477-0614-000 C-2, RB RB 33 22240 S 79 St 477-0595-000 C-2, RB RB 34 2241 S 78 St 477-0595-000 C-2, RB RB 35 2236 S 78 St 477-0596-000 C-2, RB RB 36 2240 S 78 ST 477-0559-000 C-2, RB RB 37 7726 W Lincoln Ave 477-0556-000 C-2, RB RB 38 7718 W Lincoln Ave 477-0556-000 C-2, RB RB 39 2233-3 S 87 St 477-0556-000 C-2, RB RB 30 2233 S 77 St 477-0556-000 C-2, RB RB 31 2240 S 78 ST 477-0556-000 C-2, RB RB 32 2231 S 77 St 488-0025-000 C-2, RB RB 34 2241 S 78 St 477-0556-000 C-2, RB RB 35 2236 S 77 St 477-0550-000 C-2, RB RB 36 2236 S 77 St 477-0550-000 C-2, RB RB 37 7726 W Lincoln Ave 477-0550-000 C-2, RB RB 38 7718 W Lincoln Ave 477-0550-000 C-2, RB RB 44 2315 S 76 St 477-0640-000 C-2, RB RB 45 2255-57 S 76 St 477-0660-000 C-2, RB RB 46 2255-57 S 76 St 477-0660-000 C-2, RB RB 47 2255-57 S 76 St 477-0560-000 C-2, RB RB 48 2255-57 S 76 St 478-0020-000 C-2, RB RB 48 2255-57 S 76 St 476-0660-000 C-2, RB RB	6	9121-27 W Lincoln Ave	487-0091-000	C-2, RB	C-2
9 8727 W Lincoln Ave 487-0012-000 C-2, RB C-2 10 8723 W Lincoln Ave 487-0013-000 C-2, RB C-2 11 8717 W Lincoln Ave 487-0014-000 C-2, RB C-2 12 87** W Lincoln Ave 487-0017-001 C-2, RB C-2 13 2319 S 86 St 487-0023-003 C-2, RB RB 14 2317 S 85 St 487-0023-001 C-2, RB RB 15 8516 W Lincoln Ave 478-0493-001 C-2, RB RB 16 2316 S 85 St 487-0003-003 C-2, RB RB 17 8416-18 W Lincoln Ave 478-0493-001 C-2, RB RB 17 8416-18 W Lincoln Ave 478-0490-000 C-2, RB RB 19 2315 S 84 St 487-0004-001 C-2, RB RB 20 2316 S 84 St 488-0373-001 C-2, RB RB 21 2319-21 S 83 St 488-0352-000 C-2, RB RB 22 2312 S 83 St 488-0352-000 C-2, RB RB 23 2322-24 S 83 St 488-0352-000 C-2, RB RB 24 2321 S 82 St 488-0352-000 C-2, RB RB 25 2318-20 S 82 St 488-0327-000 C-2, RB RB 26 2317 S 81 St 488-0327-000 C-2, RB RB 27 2234 S 81 St 488-0327-000 C-2, RB RB 28 2318-20 S 82 St 488-0242-001 C-2, RB RB 29 2237 S 80 St 488-0242-001 C-2, RB RB 20 2316 S 81 St 488-0242-001 C-2, RB RB 21 2319-21 S 83 St 488-0242-001 C-2, RB RB 22 2312 S 83 St 488-0242-001 C-2, RB RB 23 2322-34 S 81 St 488-0240-000 C-2, RB RB 24 2321 S 81 St 488-0240-000 C-2, RB RB 25 2318-20 S 82 St 488-0240-000 C-2, RB RB 26 2317 S 81 St 488-0261-000 C-2, RB RB 27 2234 S 81 St 488-0261-000 C-2, RB RB 28 2316 S 81 St 488-0261-000 C-2, RB RB 29 2237 S 80 St 477-0610-000 C-2, RB RB 30 2323 S 80 St 477-0610-000 C-2, RB RB 31 2240 S 80 St 477-0690-000 C-2, RB RB 32 2223 S 79 St 477-0690-000 C-2, RB RB 33 2240 S 79 St 477-0590-000 C-2, RB RB 34 2241 S 78 St 477-0590-000 C-2, RB RB 35 2236 S 78 St 477-0590-000 C-2, RB RB 36 2240 S 79 St 477-0590-000 C-2, RB RB 37 7726 W Lincoln Ave 477-0550-000 C-2, RB RB 39 2233-S5 S 77 St 477-0550-000 C-2, RB RB 40 2315 S 76 St 478-0600-000 C-2, RB RB 41 2232 S 77 St 477-0560-000 C-2, RB RB 42 2316 S 77 St 477-0560-000 C-2, RB RB 43 2255-57 S 76 St 477-0600-000 C-2, RB RB 44 2315 S 76 St 478-0600-000 C-2, RB RB 44 2315 S 76 St 478-0600-000 C-2, RB RB 45 2256 S 76 St 476-0600-000 C-2, RB RB	7	9105 W Lincoln Ave	487-0088-001	C-2, RB	C-2
10 8723 W Lincoln Ave 487-0013-000 C-2, RB C-2 11 8717 W Lincoln Ave 487-0014-000 C-2, RB C-2 12 87** W Lincoln Ave 487-0017-001 C-2, RB C-2 13 2319 S 86 St 487-0023-003 C-2, RB RB 14 2317 S 85 St 487-0028-001 C-2, RB RB 15 8516 W Lincoln Ave 478-0493-001 C-2, RB RB 16 2316 S 85 St 487-003-003 C-2, RB RB 17 8416-18 W Lincoln Ave 478-0493-001 C-2, RB RB 17 8416-18 W Lincoln Ave 478-0493-000 C-2, RB C-2 18 2237-39 S 84 St 487-0004-000 C-2, RB RB 20 2316 S 84 St 487-0004-001 C-2, RB RB 21 2319-21 S 83 St 488-0352-000 C-2, RB RB 22 2312 S 83 St 488-0352-000 C-2, RB RB 23 2322-24 S 83 St 488-0345-000 C-2, RB RB 24 2321 S 82 St 488-0345-000 C-2, RB RB 25 2318-20 S 82 St 488-0345-000 C-2, RB RB 26 2317 S 81 St 488-0345-000 C-2, RB RB 27 2234 S 81 St 488-034001 C-2, RB RB 28 2316 S 81 St 488-0242-001 C-2, RB RB 29 2237 S 80 St 488-0242-001 C-2, RB RB 20 2316 S 84 St 488-0345-000 C-2, RB RB 21 2339-21 S 83 St 488-0345-000 C-2, RB RB 22 2318-20 S 82 St 488-0242-001 C-2, RB RB 23 2322-24 S 83 St 488-0242-001 C-2, RB RB 24 2321 S 83 St 488-0240-000 C-2, RB RB 25 2318-20 S 82 St 488-0240-000 C-2, RB RB 26 2317 S 81 St 488-0240-000 C-2, RB RB 27 2234 S 81 St 477-0614-000 C-2, RB RB 28 2316 S 81 St 488-0261-000 C-2, RB RB 30 2323 S 80 St 477-0610-000 C-2, RB RB 31 2240 S 80 St 477-0610-000 C-2, RB RB 32 2233 S 79 St 477-0610-000 C-2, RB RB 33 2240 S 79 St 477-06595-000 C-2, RB RB 34 2241 S 78 St 477-0595-000 C-2, RB RB 35 2236 S 78 St 477-0595-000 C-2, RB RB 36 2240 S 79 St 477-0595-000 C-2, RB RB 37 7726 W Lincoln Ave 477-0556-000 C-2, RB RB 39 2233-35 S 77 St 477-0556-000 C-2, RB RB 30 2233-35 S 77 St 477-0556-000 C-2, RB RB 31 7718 W Lincoln Ave 477-0556-000 C-2, RB RB 34 2241 S 78 St 477-0556-000 C-2, RB RB 35 2236 S 76 St 477-0550-000 C-2, RB RB 36 2240 S 78 ST 477-0556-000 C-2, RB RB 37 7726 W Lincoln Ave 477-0556-000 C-2, RB RB 38 7718 W Lincoln Ave 477-0556-000 C-2, RB RB 39 2233-35 S 77 St 477-0560-000 C-2, RB RB 40 2317 S 77 St 488-0002-000 C-2, RB RB 41 2232 S 77 St 478-0000 C-2, RB RB 42 2236 S 76 St 478-00000 C-2	8	8733 W Lincoln Ave	487-0011-000	C-2, RB	C-2
11         8717 W Lincoln Ave         487-0014-000         C-2, RB         C-2           12         87** W Lincoln Ave         487-0017-001         C-2, RB         C-2           13         2319 S 86 St         487-0023-003         C-2, RB         RB           14         2317 S 85 St         487-0028-001         C-2, RB         RB           15         8516 W Lincoln Ave         478-0493-001         C-2, RB         RC           16         2316 S 85 St         487-0003-003         C-2, RB         RB           17         8416-18 W Lincoln Ave         478-0492-000         C-2, RB         C-2           18         2237-39 S 84 St         478-0492-000         C-2, RB         C-2           19         2315 S 84 St         487-0004-001         C-2, RB         RB           20         2316 S 84 St         488-0373-001         C-2, RB         RB           21         2319-21 S 83 St         488-0352-000         C-2, RB         RB           22         2312 S 83 St         488-0345-000         C-2, RB         RB           23         2322-24 S 83 St         488-0327-000         C-2, RB         RB           24         2321 S 82 St         488-0241-001         C-2, RB         RB <td>9</td> <td>8727 W Lincoln Ave</td> <td>487-0012-000</td> <td>C-2, RB</td> <td>C-2</td>	9	8727 W Lincoln Ave	487-0012-000	C-2, RB	C-2
12 87** W Lincoln Ave 487-0017-001 C-2, RB RB RB   13 2319 S 86 St 487-0023-003 C-2, RB RB   14 2317 S 85 St 487-0028-001 C-2, RB RB   15 8516 W Lincoln Ave 478-0493-001 C-2, RB RB   16 2316 S 85 St 487-0003-003 C-2, RB RB   17 8416-18 W Lincoln Ave 478-0490-000 C-2, RB C-2   18 2237-39 S 84 St 478-0492-000 C-2, RB C-2   19 2315 S 84 St 487-0004-001 C-2, RB RB   20 2316 S 84 St 487-0004-001 C-2, RB RB   20 2316 S 84 St 488-0373-001 C-2, RB RB   21 2319-21 S 83 St 488-0352-000 C-2, RB RB   22 2312 S 83 St 488-0345-000 C-2, RB RB   23 2322-24 S 83 St 488-0344-001 C-2, RB RB   24 2321 S 82 St 488-0344-001 C-2, RB RB   25 2318-20 S 82 St 488-0242-001 C-2, RB RB   26 2317 S 81 St 488-0242-001 C-2, RB RB   27 2234 S 81 St 488-0261-000 C-2, RB RB   28 2316 S 81 St 488-0261-000 C-2, RB RB   29 2237 S 80 St 477-0614-000 C-2, RB RB   29 2237 S 80 St 477-0614-000 C-2, RB RB   30 2323 S 80 St 477-0595-000 C-2, RB RB   31 2240 S 80 St 477-0595-000 C-2, RB RB   32 2233 S 79 St 477-0596-000 C-2, RB RB   33 2240 S 79 St 477-0576-000 C-2, RB RB   34 2241 S 78 St 477-0576-000 C-2, RB RB   35 2236 S 78 St 477-0579-001 C-2, RB RB   36 2240 S 78 ST 477-0576-000 C-2, RB RB   37 7726 W Lincoln Ave 477-0554-000 C-2, RB RB   38 7718 W Lincoln Ave 477-0553-000 C-2, RB RB   39 2233-35 S 77 St 477-0550-000 C-2, RB RB   40 22315 S 77 St 488-0025-000 C-2, RB RB   41 2232 S 77 St 488-0025-000 C-2, RB RB   42 2316 S 78 St 477-0550-001 C-2, RB RB   43 2255-57 S 76 St 477-0550-000 C-2, RB RB   44 2316 S 77 St 488-0025-000 C-2, RB RB   45 2256 S 76 St 476-0660-000 C-2, RB RB   46 2256 S 76 St 476-0660-000 C-2, RB RB   47 2256 S 76 St 476-0660-000 C-2, RB RB   48 2256 S 76 St 476-0660-000 C-2, RB RB   48 2256 S 76 St 476-0660-000 C-2, RB RB   48 2255-57 S 76 St 477-05000 C-2, RB RB   48 2255-57 S 76 St 477-05000 C-2, RB RB   48 2255-57 S 76 St 477-05000 C-2, RB RB   48 2255-57 S 76 St 477-05000 C-2, RB RB   48 2255-57 S 76 St 477-05000 C-2, RB RB   48 2255-57 S 76 St 477-05000 C-2, RB RB   48 2255-57 S 76 St 477-05000 C-2, RB RB   48 2255-57 S 76	10	8723 W Lincoln Ave	487-0013-000	C-2, RB	C-2
13	11	8717 W Lincoln Ave	487-0014-000	C-2, RB	C-2
14       2317 S 85 St       487-0028-001       C-2, RB       RB         15       8516 W Lincoln Ave       478-0493-001       C-2, RB       RC         16       2316 S 85 St       487-0003-003       C-2, RB       RB         17       8416-18 W Lincoln Ave       478-0490-000       C-2, RB       C-2         18       2237-39 S 84 St       478-0492-000       C-2, RB       C-2         19       2315 S 84 St       487-0004-001       C-2, RB       RB         20       2316 S 84 St       488-0352-000       C-2, RB       RB         21       2319-21 S 83 St       488-0345-000       C-2, RB       RB         22       2312 S 83 St       488-0345-000       C-2, RB       RB         23       2322-24 S 83 St       488-0344-001       C-2, RB       RB         24       2321 S 82 St       488-0327-000       C-2, RB       RB         25       2318-20 S 82 St       488-0261-000       C-2, RB       RB         26       2317 S 81 St       488-0218-000       C-2, RB       RB         27       2234 S 81 St       477-0614-000       C-2, RB       RB         28       2316 S 81 St       477-05900       C-2, RB       RB <td>12</td> <td>87** W Lincoln Ave</td> <td>487-0017-001</td> <td>C-2, RB</td> <td>C-2</td>	12	87** W Lincoln Ave	487-0017-001	C-2, RB	C-2
15         8516 W Lincoln Ave         478-0493-001         C-2, RB         RB           16         2316 S 85 St         487-0003-003         C-2, RB         RB           17         8416-18 W Lincoln Ave         478-0490-000         C-2, RB         C-2           18         2237-39 S 84 St         478-0492-000         C-2, RB         C-2           19         2315 S 84 St         487-0004-001         C-2, RB         RB           20         2316 S 84 St         488-0373-001         C-2, RB         RB           21         2319-21 S 83 St         488-0352-000         C-2, RB         RB           21         2319-21 S 83 St         488-0345-000         C-2, RB         RB           23         2322-24 S 83 St         488-0344-001         C-2, RB         RB           23         2322-24 S 83 St         488-0344-001         C-2, RB         RB           24         2321 S 82 St         488-0341-000         C-2, RB         RB           25         2318-20 S 82 St         488-0241-000         C-2, RB         RB           26         2317 S 81 St         477-0614-000         C-2, RB         RB           27         2234 S 80 St         477-05900         C-2, RB         RB </td <td>13</td> <td>2319 S 86 St</td> <td>487-0023-003</td> <td>C-2, RB</td> <td>RB</td>	13	2319 S 86 St	487-0023-003	C-2, RB	RB
16       2316 S 85 St       487-0003-003       C-2, RB       RB         17       8416-18 W Lincoln Ave       478-0490-000       C-2, RB       C-2         18       2237-39 S 84 St       478-0492-000       C-2, RB       C-2         19       2315 S 84 St       487-0004-001       C-2, RB       RB         20       2316 S 84 St       488-0373-001       C-2, RB       RB         21       2319-21 S 83 St       488-0352-000       C-2, RB       RB         22       2312 S 83 St       488-0345-000       C-2, RB       RB         23       2322-24 S 83 St       488-0344-001       C-2, RB       RB         24       2321 S 82 St       488-0344-001       C-2, RB       RB         25       2318-20 S 82 St       488-0242-001       C-2, RB       RB         26       2317 S 81 St       488-0218-000       C-2, RB       RB         27       2234 S 81 St       488-0218-000       C-2, RB       RB         28       2316 S 81 St       477-0614-000       C-2, RB       RB         30       2323 S 80 St       477-0595-000       C-2, RB       RB         31       2240 S 79 St       477-0599-001       C-2, RB       RB	14	2317 S 85 St	487-0028-001	C-2, RB	RB
17       8416-18 W Lincoln Ave       478-0490-000       C-2, RB       C-2         18       2237-39 S 84 St       478-0492-000       C-2, RB       C-2         19       2315 S 84 St       487-0004-001       C-2, RB       RB         20       2316 S 84 St       488-0373-001       C-2, RB       RB         21       2319-21 S 83 St       488-0352-000       C-2, RB       RB         22       2312 S 83 St       488-0345-000       C-2, RB       RB         23       2322-24 S 83 St       488-0345-000       C-2, RB       RB         24       2321 S 82 St       488-0327-000       C-2, RB       RB         25       2318-20 S 82 St       488-0221-000       C-2, RB       RB         26       2317 S 81 St       488-0221-000       C-2, RB       RB         27       2234 S 81 St       477-0614-000       C-2, RB       RB         28       2316 S 81 St       477-0510-000       C-2, RB       RB         30       2323 S 80 St       477-0595-000       C-2, RB       RB         31       2240 S 80 St       477-0595-000       C-2, RB       RB         32       2233 S 79 St       477-0570-000       C-2, RB       RB	15	8516 W Lincoln Ave	478-0493-001	C-2, RB	RC
18       2237-39 S 84 St       478-0492-000       C-2, RB       C-2         19       2315 S 84 St       487-0004-001       C-2, RB       RB         20       2316 S 84 St       488-0373-001       C-2, RB       RB         21       2319-21 S 83 St       488-0352-000       C-2, RB       RB         22       2312 S 83 St       488-0345-000       C-2, RB       RB         23       2322-24 S 83 St       488-0344-001       C-2, RB       RB         24       2321 S 82 St       488-0327-000       C-2, RB       RB         25       2318-20 S 82 St       488-0327-000       C-2, RB       RB         26       2317 S 81 St       488-0242-001       C-2, RB       RB         27       2234 S 81 St       488-0261-000       C-2, RB       RB         28       2316 S 81 St       488-0218-000       C-2, RB       RB         29       2237 S 80 St       477-0614-000       C-2, RB       RB         30       2323 S 80 St       477-0595-000       C-2, RB       RB         31       2240 S 80 St       477-0595-000       C-2, RB       RB         32       2233 S 79 St       477-0579-001       C-2, RB       RB	16	2316 S 85 St	487-0003-003	C-2, RB	RB
18       2237-39 S 84 St       478-0492-000       C-2, RB       C-2         19       2315 S 84 St       487-0004-001       C-2, RB       RB         20       2316 S 84 St       488-0373-001       C-2, RB       RB         21       2319-21 S 83 St       488-0352-000       C-2, RB       RB         22       2312 S 83 St       488-0345-000       C-2, RB       RB         23       2322-24 S 83 St       488-0347-000       C-2, RB       RB         24       2321 S 82 St       488-0327-000       C-2, RB       RB         25       2318-20 S 82 St       488-0242-001       C-2, RB       RB         26       2317 S 81 St       488-0261-000       C-2, RB       RB         27       2234 S 81 St       488-0218-000       C-2, RB       RB         28       2316 S 81 St       488-0218-000       C-2, RB       RB         29       2237 S 80 St       477-0610-000       C-2, RB       RB         30       2323 S 80 St       477-0595-000       C-2, RB       RB         31       2240 S 80 St       477-0595-000       C-2, RB       RB         32       2233 S 79 St       477-0576-000       C-2, RB       RB	17	8416-18 W Lincoln Ave	478-0490-000	C-2, RB	C-2
20	18	2237-39 S 84 St	478-0492-000		C-2
21	19	2315 S 84 St	487-0004-001	C-2, RB	RB
22       2312 S 83 St       488-0345-000       C-2, RB       RB         23       2322-24 S 83 St       488-0344-001       C-2, RB       RB         24       2321 S 82 St       488-0327-000       C-2, RB       RB         25       2318-20 S 82 St       488-0242-001       C-2, RB       RB         26       2317 S 81 St       488-0242-000       C-2, RB       RB         27       2234 S 81 St       477-0614-000       C-2, RB       RB         28       2316 S 81 St       488-0218-000       C-2, RB       RB         29       2237 S 80 St       477-0610-000       C-2, RB       RB         30       2323 S 80 St       477-0836-000       C-2, RB       RB         31       2240 S 80 St       477-0595-000       C-2, RB       RB         32       2233 S 79 St       477-0591-000       C-2, RB       RB         33       2240 S 79 St       477-0579-001       C-2, RB       RB         34       2241 S 78 St       477-0557-000       C-2, RB       RB         35       2236 S 78 St       477-0556-000       C-2, RB       RB         36       2240 S 78 ST       477-0550-001       C-2, RB       RB <td< td=""><td>20</td><td>2316 S 84 St</td><td>488-0373-001</td><td>C-2, RB</td><td>RB</td></td<>	20	2316 S 84 St	488-0373-001	C-2, RB	RB
23       2322-24 S 83 St       488-0344-001       C-2, RB       RB         24       2321 S 82 St       488-0327-000       C-2, RB       RB         25       2318-20 S 82 St       488-0242-001       C-2, RB       RB         26       2317 S 81 St       488-0261-000       C-2, RB       RB         27       2234 S 81 St       477-0614-000       C-2, RB       RB         28       2316 S 81 St       488-0218-000       C-2, RB       RB         29       2237 S 80 St       477-0610-000       C-2, RB       RB         30       2323 S 80 St       477-0595-000       C-2, RB       RB         31       2240 S 80 St       477-0595-000       C-2, RB       RB         32       2233 S 79 St       477-0591-000       C-2, RB       RB         33       2240 S 79 St       477-0579-001       C-2, RB       RB         34       2241 S 78 St       477-0576-000       C-2, RB       RB         35       2236 S 78 St       477-0556-000       C-2, RB       RB         36       2240 S 77 St       477-0550-001       C-2, RB       RB         37       7726 W Lincoln Ave       477-0550-001       C-2, RB       RB	21	2319-21 S 83 St	488-0352-000	C-2, RB	RB
24       2321 S 82 St       488-0327-000       C-2, RB       RB         25       2318-20 S 82 St       488-0242-001       C-2, RB       RB         26       2317 S 81 St       488-0261-000       C-2, RB       RB         27       2234 S 81 St       477-0614-000       C-2, RB       RB         28       2316 S 81 St       488-0218-000       C-2, RB       RB         29       2237 S 80 St       477-0610-000       C-2, RB       RB         30       2323 S 80 St       477-0595-000       C-2, RB       RB         31       2240 S 80 St       477-0595-000       C-2, RB       RB         32       2233 S 79 St       477-0591-000       C-2, RB       RB         33       2240 S 79 St       477-0576-000       C-2, RB       RB         34       2241 S 78 St       477-0576-000       C-2, RB       RB         35       2236 S 78 St       477-0556-000       C-2, RB       RB         36       2240 S 78 ST       477-0554-000       C-2, RB       RB         37       7726 W Lincoln Ave       477-0550-001       C-2, RB       RB         39       2233-35 S 77 St       477-0550-001       C-2, RB       RB	22	2312 S 83 St	488-0345-000	C-2, RB	RB
25       2318-20 S 82 St       488-0242-001       C-2, RB       RB         26       2317 S 81 St       488-0261-000       C-2, RB       RB         27       2234 S 81 St       477-0614-000       C-2, RB       RB         28       2316 S 81 St       488-0218-000       C-2, RB       RB         29       2237 S 80 St       477-0610-000       C-2, RB       RB         30       2323 S 80 St       477-0836-000       C-2, RB       RB         31       2240 S 80 St       477-0595-000       C-2, RB       RB         32       2233 S 79 St       477-0591-000       C-2, RB       RB         33       2240 S 79 St       477-0579-001       C-2, RB       RB         34       2241 S 78 St       477-0576-000       C-2, RB       RB         35       2236 S 78 St       477-0557-000       C-2, RB       RB         36       2240 S 78 ST       477-0554-000       C-2, RB       RB         37       7726 W Lincoln Ave       477-0553-000       C-2, RB       RB         39       2233-35 S 77 St       477-0550-001       C-2, RB       RB         40       2317 S 77 St       488-0046-000       C-2, RB       RB	23	2322-24 S 83 St	488-0344-001	C-2, RB	RB
26       2317 S 81 St       488-0261-000       C-2, RB       RB         27       2234 S 81 St       477-0614-000       C-2, RB       RB         28       2316 S 81 St       488-0218-000       C-2, RB       RB         29       2237 S 80 St       477-0610-000       C-2, RB       RB         30       2323 S 80 St       477-0836-000       C-2, RB       RB         31       2240 S 80 St       477-0595-000       C-2, RB       RB         32       2233 S 79 St       477-0591-000       C-2, RB       RB         33       2240 S 79 St       477-0579-001       C-2, RB       RB         34       2241 S 78 St       477-0576-000       C-2, RB       RB         35       2236 S 78 St       477-0557-000       C-2, RB       RB         36       2240 S 78 ST       477-0556-000       C-2, RB       RB         37       7726 W Lincoln Ave       477-0554-000       C-2, RB       RB         38       7718 W Lincoln Ave       477-0550-001       C-2, RB       RB         40       2317 S 77 St       488-0046-000       C-2, RB       RB         41       2232 S 77 St       477-0540-000       C-2, RB       RB	24	2321 S 82 St	488-0327-000	C-2, RB	RB
27       2234 S 81 St       477-0614-000       C-2, RB       RB         28       2316 S 81 St       488-0218-000       C-2, RB       RB         29       2237 S 80 St       477-0610-000       C-2, RB       RB         30       2323 S 80 St       477-0836-000       C-2, RB       RB         31       2240 S 80 St       477-0595-000       C-2, RB       RB         32       2233 S 79 St       477-0591-000       C-2, RB       RB         33       2240 S 79 St       477-0579-001       C-2, RB       RB         34       2241 S 78 St       477-0576-000       C-2, RB       RB         35       2236 S 78 St       477-0557-000       C-2, RB       RB         36       2240 S 78 ST       477-0556-000       C-2, RB       RB         37       7726 W Lincoln Ave       477-0554-000       C-2, RB       RB         38       7718 W Lincoln Ave       477-0550-001       C-2, RB       RB         40       2317 S 77 St       488-0046-000       C-2, RB       RB         41       2232 S 77 St       477-0540-000       C-2, RB       RB         42       2316 S 77 St       488-0025-000       C-2, RB       RB	25	2318-20 S 82 St	488-0242-001	C-2, RB	RB
28       2316 S 81 St       488-0218-000       C-2, RB       RB         29       2237 S 80 St       477-0610-000       C-2, RB       RB         30       2323 S 80 St       477-0836-000       C-2, RB       RB         31       2240 S 80 St       477-0595-000       C-2, RB       RB         32       2233 S 79 St       477-0591-000       C-2, RB       RB         33       2240 S 79 St       477-0579-001       C-2, RB       RB         34       2241 S 78 St       477-0576-000       C-2, RB       RB         35       2236 S 78 St       477-0557-000       C-2, RB       RB         36       2240 S 78 ST       477-0556-000       C-2, RB       RB         37       7726 W Lincoln Ave       477-0554-000       C-2, RB       RB         38       7718 W Lincoln Ave       477-0553-000       C-2, RB       RB         39       2233-35 S 77 St       477-0550-001       C-2, RB       RB         40       2317 S 77 St       488-0046-000       C-2, RB       RB         41       2232 S 77 St       477-0540-000       C-2, RB       RB         42       2316 S 77 St       488-0025-000       C-2, RB       RB	26	2317 S 81 St	488-0261-000	C-2, RB	RB
29       2237 S 80 St       477-0610-000       C-2, RB       RB         30       2323 S 80 St       477-0836-000       C-2, RB       RB         31       2240 S 80 St       477-0595-000       C-2, RB       RB         32       2233 S 79 St       477-0591-000       C-2, RB       RB         33       2240 S 79 St       477-0579-001       C-2, RB       RB         34       2241 S 78 St       477-0576-000       C-2, RB       RB         35       2236 S 78 St       477-0557-000       C-2, RB       RB         36       2240 S 78 ST       477-0556-000       C-2, RB       RB         37       7726 W Lincoln Ave       477-0554-000       C-2, RB       RB         38       7718 W Lincoln Ave       477-0550-001       C-2, RB       RB         40       2317 S 77 St       488-0046-000       C-2, RB       RB         41       2232 S 77 St       477-0540-000       C-2, RB       RB         42       2316 S 77 St       488-0025-000       C-2, RB       RB         43       2255-57 S 76 St       477-0820-000       C-2, RB       RB         44       2315 S 76 St       476-0660-000       C-2, RB       RB <td>27</td> <td>2234 S 81 St</td> <td>477-0614-000</td> <td>C-2, RB</td> <td>RB</td>	27	2234 S 81 St	477-0614-000	C-2, RB	RB
30	28	2316 S 81 St	488-0218-000	C-2, RB	RB
31       2240 S 80 St       477-0595-000       C-2, RB       RB         32       2233 S 79 St       477-0591-000       C-2, RB       RB         33       2240 S 79 St       477-0579-001       C-2, RB       RB         34       2241 S 78 St       477-0576-000       C-2, RB       RB         35       2236 S 78 St       477-0557-000       C-2, RB       RB         36       2240 S 78 ST       477-0556-000       C-2, RB       RB         37       7726 W Lincoln Ave       477-0554-000       C-2, RB       RB         38       7718 W Lincoln Ave       477-0553-000       C-2, RB       RB         39       2233-35 S 77 St       477-0550-001       C-2, RB       RB         40       2317 S 77 St       488-0046-000       C-2, RB       RB         41       2232 S 77 St       477-0540-000       C-2, RB       RB         42       2316 S 77 St       488-0025-000       C-2, RB       RB         43       2255-57 S 76 St       477-0820-000       C-2, RB       RB         44       2315 S 76 St       488-0002-003       C-2, RB       RB         45       2256 S 76 St       476-0660-000       C-2, RB       RB <td>29</td> <td>2237 S 80 St</td> <td>477-0610-000</td> <td>C-2, RB</td> <td>RB</td>	29	2237 S 80 St	477-0610-000	C-2, RB	RB
32       2233 S 79 St       477-0591-000       C-2, RB       RB         33       2240 S 79 St       477-0579-001       C-2, RB       RB         34       2241 S 78 St       477-0576-000       C-2, RB       RB         35       2236 S 78 St       477-0557-000       C-2, RB       RB         36       2240 S 78 ST       477-0556-000       C-2, RB       RB         37       7726 W Lincoln Ave       477-0554-000       C-2, RB       RB         38       7718 W Lincoln Ave       477-0553-000       C-2, RB       RB         39       2233-35 S 77 St       477-0550-001       C-2, RB       RB         40       2317 S 77 St       488-0046-000       C-2, RB       RB         41       2232 S 77 St       477-0540-000       C-2, RB       RB         42       2316 S 77 St       488-0025-000       C-2, RB       RB         43       2255-57 S 76 St       477-0820-000       C-2, RB       RB         44       2315 S 76 St       488-0002-003       C-2, RB       RB         45       2256 S 76 St       476-0660-000       C-2, RB       RB	30	2323 S 80 St	477-0836-000	C-2, RB	RB
33	31	2240 S 80 St	477-0595-000	C-2, RB	RB
34       2241 S 78 St       477-0576-000       C-2, RB       RB         35       2236 S 78 St       477-0557-000       C-2, RB       RB         36       2240 S 78 ST       477-0556-000       C-2, RB       RB         37       7726 W Lincoln Ave       477-0554-000       C-2, RB       RB         38       7718 W Lincoln Ave       477-0553-000       C-2, RB       RB         39       2233-35 S 77 St       477-0550-001       C-2, RB       RB         40       2317 S 77 St       488-0046-000       C-2, RB       RB         41       2232 S 77 St       477-0540-000       C-2, RB       RB         42       2316 S 77 St       488-0025-000       C-2, RB       RB         43       2255-57 S 76 St       477-0820-000       C-2, RB       RB         44       2315 S 76 St       488-0002-003       C-2, RB       RB         44       2315 S 76 St       476-0660-000       C-2, RB       RB	32	2233 S 79 St	477-0591-000	C-2, RB	RB
35       2236 S 78 St       477-0557-000       C-2, RB       RB         36       2240 S 78 ST       477-0556-000       C-2, RB       RB         37       7726 W Lincoln Ave       477-0554-000       C-2, RB       RB         38       7718 W Lincoln Ave       477-0553-000       C-2, RB       RB         39       2233-35 S 77 St       477-0550-001       C-2, RB       RB         40       2317 S 77 St       488-0046-000       C-2, RB       RB         41       2232 S 77 St       477-0540-000       C-2, RB       RB         42       2316 S 77 St       488-0025-000       C-2, RB       RB         43       2255-57 S 76 St       477-0820-000       C-2, RB       RB         44       2315 S 76 St       488-0002-003       C-2, RB       C-2         45       2256 S 76 St       476-0660-000       C-2, RB       RB	33	2240 S 79 St	477-0579-001	C-2, RB	RB
36       2240 S 78 ST       477-0556-000       C-2, RB       RB         37       7726 W Lincoln Ave       477-0554-000       C-2, RB       RB         38       7718 W Lincoln Ave       477-0553-000       C-2, RB       RB         39       2233-35 S 77 St       477-0550-001       C-2, RB       RB         40       2317 S 77 St       488-0046-000       C-2, RB       RB         41       2232 S 77 St       477-0540-000       C-2, RB       RB         42       2316 S 77 St       488-0025-000       C-2, RB       RB         43       2255-57 S 76 St       477-0820-000       C-2, RB       RB         44       2315 S 76 St       488-0002-003       C-2, RB       C-2         45       2256 S 76 St       476-0660-000       C-2, RB       RB	34	2241 S 78 St	477-0576-000	C-2, RB	RB
37       7726 W Lincoln Ave       477-0554-000       C-2, RB       RB         38       7718 W Lincoln Ave       477-0553-000       C-2, RB       RB         39       2233-35 S 77 St       477-0550-001       C-2, RB       RB         40       2317 S 77 St       488-0046-000       C-2, RB       RB         41       2232 S 77 St       477-0540-000       C-2, RB       RB         42       2316 S 77 St       488-0025-000       C-2, RB       RB         43       2255-57 S 76 St       477-0820-000       C-2, RB       RB         44       2315 S 76 St       488-0002-003       C-2, RB       C-2         45       2256 S 76 St       476-0660-000       C-2, RB       RB	35	2236 S 78 St	477-0557-000	C-2, RB	RB
38       7718 W Lincoln Ave       477-0553-000       C-2, RB       RB         39       2233-35 S 77 St       477-0550-001       C-2, RB       RB         40       2317 S 77 St       488-0046-000       C-2, RB       RB         41       2232 S 77 St       477-0540-000       C-2, RB       RB         42       2316 S 77 St       488-0025-000       C-2, RB       RB         43       2255-57 S 76 St       477-0820-000       C-2, RB       RB         44       2315 S 76 St       488-0002-003       C-2, RB       C-2         45       2256 S 76 St       476-0660-000       C-2, RB       RB	36	2240 S 78 ST	477-0556-000	C-2, RB	RB
39	37	7726 W Lincoln Ave	477-0554-000	C-2, RB	RB
40       2317 S 77 St       488-0046-000       C-2, RB       RB         41       2232 S 77 St       477-0540-000       C-2, RB       RB         42       2316 S 77 St       488-0025-000       C-2, RB       RB         43       2255-57 S 76 St       477-0820-000       C-2, RB       RB         44       2315 S 76 St       488-0002-003       C-2, RB       C-2         45       2256 S 76 St       476-0660-000       C-2, RB       RB	38	7718 W Lincoln Ave	477-0553-000	C-2, RB	RB
41       2232 S 77 St       477-0540-000       C-2, RB       RB         42       2316 S 77 St       488-0025-000       C-2, RB       RB         43       2255-57 S 76 St       477-0820-000       C-2, RB       RB         44       2315 S 76 St       488-0002-003       C-2, RB       C-2         45       2256 S 76 St       476-0660-000       C-2, RB       RB	39	2233-35 S 77 St	477-0550-001	C-2, RB	RB
42       2316 S 77 St       488-0025-000       C-2, RB       RB         43       2255-57 S 76 St       477-0820-000       C-2, RB       RB         44       2315 S 76 St       488-0002-003       C-2, RB       C-2         45       2256 S 76 St       476-0660-000       C-2, RB       RB	40	2317 S 77 St	488-0046-000	C-2, RB	RB
43       2255-57 S 76 St       477-0820-000       C-2, RB       RB         44       2315 S 76 St       488-0002-003       C-2, RB       C-2         45       2256 S 76 St       476-0660-000       C-2, RB       RB	41	2232 S 77 St	477-0540-000	C-2, RB	RB
44 2315 S 76 St 488-0002-003 C-2, RB C-2 45 2256 S 76 St 476-0660-000 C-2, RB RB	42	2316 S 77 St	488-0025-000	C-2, RB	RB
45 2256 S 76 St 476-0660-000 C-2, RB RB	43	2255-57 S 76 St	477-0820-000	C-2, RB	RB
· ·	44	2315 S 76 St	488-0002-003	C-2, RB	C-2
46 7530 W Lincoln Ave 476-0659-000 C-2, RB C-2			476-0660-000		
	46	7530 W Lincoln Ave	476-0659-000	C-2, RB	C-2

Map ID	Address	Taxkey	<b>Existing Zoning</b>	<b>Proposed Zoning</b>
47	2316 S 76 St	489-0361-001	C-2, RB	RB
48	2257 S 75 St	476-0655-000	C-2, RB	RB
49	2321 S 75 St	489-0335-000	C-2, RB	RB
50	2318 S 75 St	489-0330-000	C-2, RB	RB
51	2319 S 74 St	489-0307-000	C-2, RB	RB
52	2318 S 74 St	489-0299-000	C-2, RB	RB
53	2323 S 73 St	489-0278-000	C-2, RB	RB
54	2318 S 73 St	489-0270-002	C-2, RB	RB
55	2319 S 72 St	489-0246-000	C-2, RB	RB
EC	2307-2353 S 60 St & 6021-	400 0004 004	C 2 DD	DC
56	6023 W Lincoln Ave	490-0001-001	C-2, RB	RC
57	5923 W Lincoln Ave	491-0148-000	C-2, RB	C-2
58	5909 W Lincoln Ave	491-0147-000	C-2, RB	C-2
59	5330 W Lincoln Ave	474-0012-000	C-2	M-1
60	5318 W Lincoln Ave	474-0011-001	M-1, C-2	M-1
61	5300 W Lincoln Ave	474-0010-002	M-1, C-2	M-1
62	52** W Lincoln Ave	474-0010-005	C-2	M-1
63	5132-5202 W Lincoln Ave	474-0008-003	M-1, C-2	M-1
64	5000-16 W Lincoln Ave	474-0007-003	M-1, C-2	M-1

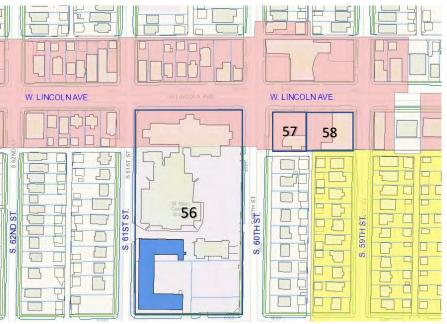







# W. LINCOLN AVE. W. LINCOLN AVE.

# 59-6000 Block



# 51-5300 Block





# CITY OF WEST ALLIS NOTICE OF PUBLIC HEARING

Tuesday, October 18, 2022 7:00 p.m.

Michael C Paprocki 2240 S 79 St West Allis, WI 53219

NOTICE IS HEREBY GIVEN that the Common Council of the City of West Allis will conduct a public hearing on Tuesday October 18, 2022, at 7:00 P.M., or soon thereafter in the Common Council Chambers of West Allis City Hall, 7525 W. Greenfield Avenue, West Allis, Wisconsin on the:

Ordinance to amend section 19.01, the Official West Allis Zoning Map, for certain properties along the W. Lincoln Ave. corridor in alignment with the 2040 Comprehensive Plan.

Additional project information, comments or questions or concerns can be addressed by emailing planning@westalliswi.gov or calling 414-302-8460.

You may express your opinion in writing to the <u>clerk@westalliswi.gov</u>, prior to the meeting, or in person at the public hearing at the above date, time and location.

Dated at West Allis, Wisconsin, this September 16 City Clerk PUBLISH: September 23, 2022 and September 30, 2022 O-2022-0145

#### NONDISCRIMINATION STATEMENT

The City of West Allis does not discriminate against individuals on the basis of race, color, religion, age, marital or veterans' status, sex, national origin, disability or any other legally protected status in the admission or access to, or treatment or employment in, its services, programs or activities.

#### AMERICANS WITH DISABILITIES ACT NOTICE

Upon reasonable notice, the City will furnish appropriate auxiliary aids and services, when necessary, to afford individuals with disabilities an equal opportunity to participate in and enjoy benefits of a service, program or activity provided by the City.

#### LIMITED ENGLISH PROFICIENCY STATEMENT

It is the policy of the City of West Allis to provide language access services to populations of persons with Limited English Proficiency (LEP) who are eligible to be served or likely to be directly affected by our programs. Such services will be focused on providing meaningful access to our programs, services and/or benefits



September 16, 2022

RE: Ordinance to amend section 19.01, the Official West Allis Zoning Map, for certain properties along the W. Lincoln Ave. corridor in alignment with the 2040 Comprehensive Plan

Dear property owner,

This letter is an invitation to attend the public hearing regarding rezoning properties along the Lincoln Ave corridor. Your property has been identified as a potential candidate for rezoning by the City of West Allis Common Council.

Most proposed rezonings will change a property's zoning from "split" (ex: C-2 commercial and RB residential) to the most appropriate district of the two. Properties directly along Lincoln Ave will typically be adjusted to solely a commercial district while properties that are not directly along Lincoln Ave will typically be adjusted to a residential-only district.

The proposed zoning changes are intended to:

- 1. Eliminate split zoning (where a single property is in multiple zoning districts) to avoid confusion
- 2. Align the corridor's zoning with the 2040 Comprehensive Plan and Future Land Use Map
- 3. Encourage more organized and consistent development
- 4. Guide future development towards the City's vision of a vibrant, active, commercial and residential mixed-use corridor

#### What this means for you

Zoning districts determine what uses are allowed and how a given property can be built upon. In most cases, rezoned properties will be unaffected. If rezoned, any existing uses will be allowed to continue to operate. Rezoning may impact what a property can be used for in the future and how new structures on the property can be built.

#### **Public Meeting Information**

**Location:** City Hall, 7525 W. Greenfield Ave.

**Date:** Tuesday, October 18

**Time:** 7:00 pm

If you have questions, please contact the Planning & Zoning office at <u>planning@westalliswi.gov</u>, or by calling Steve Schaer at (414) 302-8466 or Zac Roder at (414) 302-8465.

Steven J. Schaer, AICP


Manager, Planning & Zoning Office


City of West Allis


# **Lincoln Ave Corridor Rezonings**

11601 W Lincoln Ave - 2606-10 S 117 St	Map ID	Address	Taxkey	Existing Zoning	
2005-105 T17 ST 2 9333 W Lincoln Ave 486-0012-001 RA-3, RC C-2 3 2213 S 93 St 479-0775-000 C-2, RB RB 4 2214 S 93 St 479-0802-000 C-2, RB RB 5 2215 S 92 St 479-096-000 C-2, RB RB 6 9121-27 W Lincoln Ave 487-0091-000 C-2, RB C-2 7 9105 W Lincoln Ave 487-0091-000 C-2, RB C-2 8 8733 W Lincoln Ave 487-0011-000 C-2, RB C-2 9 8727 W Lincoln Ave 487-0012-000 C-2, RB C-2 10 8723 W Lincoln Ave 487-0013-000 C-2, RB C-2 11 8717 W Lincoln Ave 487-0013-000 C-2, RB C-2 12 87** W Lincoln Ave 487-0017-001 C-2, RB C-2 13 2319 S 86 St 487-0023-003 C-2, RB RB 14 2317 S 85 St 487-0023-003 C-2, RB RB 15 8516 W Lincoln Ave 478-0493-001 C-2, RB RB 16 2316 S 85 St 487-003-003 C-2, RB RB 17 8416-18 W Lincoln Ave 478-0490-000 C-2, RB RB 18 2237-39 S 84 St 478-0492-000 C-2, RB RB 20 2316 S 84 St 487-0024-000 C-2, RB RB 21 2319-21 S 83 St 488-0352-000 C-2, RB RB 22 2312 S 83 St 488-0352-000 C-2, RB RB 23 2322-24 S 83 St 488-0352-000 C-2, RB RB 24 2321 S 82 St 488-0327-000 C-2, RB RB 25 2318-20 S 82 St 488-0345-000 C-2, RB RB 26 2317 S 81 St 488-0344-001 C-2, RB RB 27 2234 S 81 St 488-034-000 C-2, RB RB 28 2316 S 81 St 488-034-000 C-2, RB RB 29 2237 S 80 St 488-034-000 C-2, RB RB 20 2316 S 84 St 488-034-000 C-2, RB RB 21 2319-21 S 83 St 488-034-000 C-2, RB RB 24 2321 S 82 St 488-0327-000 C-2, RB RB 25 2318-20 S 82 St 488-0327-000 C-2, RB RB 26 2317 S 81 St 488-034-000 C-2, RB RB 27 2234 S 81 St 488-034-000 C-2, RB RB 28 236 S 81 St 488-034-000 C-2, RB RB 29 2237 S 80 St 477-0614-000 C-2, RB RB 30 2232 S 80 St 477-0636-000 C-2, RB RB 31 2240 S 80 St 477-0656-000 C-2, RB RB 32 2233 S 79 St 477-0559-000 C-2, RB RB 33 2240 S 78 St 477-0559-000 C-2, RB RB 34 2241 S 78 St 477-0559-000 C-2, RB RB 35 2236 S 78 St 477-0550-001 C-2, RB RB 36 2240 S 78 ST 477-0550-000 C-2, RB RB 37 7726 W Lincoln Ave 477-0550-000 C-2, RB RB 38 7718 W Lincoln Ave 477-0550-000 C-2, RB RB 39 2233-35 S 77 St 477-0550-000 C-2, RB RB 31 2240 S 78 St 477-0550-000 C-2, RB RB 31 2240 S 76 St 477-0550-000 C-2, RB RB 31 2255-57 S 76 St 477-0560-000 C-2, RB RB 34 2255-57 S 76 St	1	11601 W Lincoln Ave -	183 0000 003		PC
3	ı	2606-10 S 117 St	403-9999-002	NA-1, NA-3, NO	NO
4         2214 S 93 St         479-0802-000         C-2, RB         RB           5         2215 S 92 St         479-0796-000         C-2, RB         C-2           6         9121-27 W Lincoln Ave         487-0091-000         C-2, RB         C-2           7         9105 W Lincoln Ave         487-0011-000         C-2, RB         C-2           8         8733 W Lincoln Ave         487-0012-000         C-2, RB         C-2           9         8727 W Lincoln Ave         487-0013-000         C-2, RB         C-2           10         8723 W Lincoln Ave         487-0013-000         C-2, RB         C-2           11         8717 W Lincoln Ave         487-0014-000         C-2, RB         C-2           12         87** W Lincoln Ave         487-0023-003         C-2, RB         C-2           13         2319 S 86 St         487-0028-001         C-2, RB         RB           14         2317 S 85 St         487-0028-001         C-2, RB         RB           15         8516 W Lincoln Ave         478-0493-001         C-2, RB         RB           17         8416-18 W Lincoln Ave         478-0492-000         C-2, RB         RB           17         8416-18 W Lincoln Ave         478-0492-000		9333 W Lincoln Ave	486-0012-001	RA-3, RC	C-2
5         2215 S 92 St         479-0796-000         C-2, RB         RB           6         9121-27 W Lincoln Ave         487-0091-000         C-2, RB         C-2           7         9105 W Lincoln Ave         487-0010-000         C-2, RB         C-2           8         8733 W Lincoln Ave         487-0011-000         C-2, RB         C-2           9         8727 W Lincoln Ave         487-0013-000         C-2, RB         C-2           10         8723 W Lincoln Ave         487-0014-000         C-2, RB         C-2           11         8717 W Lincoln Ave         487-0014-000         C-2, RB         C-2           12         87** W Lincoln Ave         487-0023-003         C-2, RB         C-2           13         2319 S 86 St         487-0028-001         C-2, RB         RB           14         2317 S 85 St         487-0028-001         C-2, RB         RB           15         8516 W Lincoln Ave         478-0493-001         C-2, RB         RC           16         2316 S 85 St         487-0003-003         C-2, RB         RB           17         8416-18 W Lincoln Ave         478-0490-000         C-2, RB         C-2           18         22315 S 84 St         487-0001-000         C-2, RB	3	2213 S 93 St	479-0775-000	C-2, RB	RB
6 9121-27 W Lincoln Ave 487-0091-000 C-2, RB C-2 7 9105 W Lincoln Ave 487-0088-001 C-2, RB C-2 8 8733 W Lincoln Ave 487-0011-000 C-2, RB C-2 9 8727 W Lincoln Ave 487-0012-000 C-2, RB C-2 10 8723 W Lincoln Ave 487-0013-000 C-2, RB C-2 11 8717 W Lincoln Ave 487-0013-000 C-2, RB C-2 12 87** W Lincoln Ave 487-0017-001 C-2, RB C-2 13 2319 S 86 St 487-0023-003 C-2, RB RB 14 2317 S 85 St 487-0023-003 C-2, RB RB 15 8516 W Lincoln Ave 478-0493-001 C-2, RB RB 16 2316 S 85 St 487-003-003 C-2, RB RB 17 8416-18 W Lincoln Ave 478-0493-001 C-2, RB RB 17 8416-18 W Lincoln Ave 478-0490-000 C-2, RB RB 18 2237-39 S 84 St 478-0492-000 C-2, RB RB 20 2316 S 84 St 488-0373-001 C-2, RB RB 21 2319-21 S 83 St 488-0345-000 C-2, RB RB 22 2312 S 83 St 488-0345-000 C-2, RB RB 23 2322-24 S 83 St 488-0345-000 C-2, RB RB 24 2321 S 82 St 488-0344-001 C-2, RB RB 25 2318-20 S 82 St 488-0344-001 C-2, RB RB 26 2317 S 81 St 488-0241-000 C-2, RB RB 27 2234 S 81 St 488-0261-000 C-2, RB RB 28 2316 S 81 St 488-0261-000 C-2, RB RB 29 2237 S 80 St 477-0614-000 C-2, RB RB 29 2237 S 80 St 477-0636-000 C-2, RB RB 30 2323 S 80 St 477-0836-000 C-2, RB RB 31 2240 S 80 St 477-0836-000 C-2, RB RB 32 2233 S 79 St 477-0536-000 C-2, RB RB 33 2240 S 79 St 477-0556-000 C-2, RB RB 34 2241 S 78 St 477-0556-000 C-2, RB RB 35 2236 S 78 St 477-0556-000 C-2, RB RB 36 2240 S 79 St 477-0556-000 C-2, RB RB 37 7726 W Lincoln Ave 477-0554-000 C-2, RB RB 38 7718 W Lincoln Ave 477-0554-000 C-2, RB RB 39 2233-35 S 77 St 477-0550-001 C-2, RB RB 40 2315 S 76 St 477-0560-000 C-2, RB RB 41 2232 S 77 St 477-0560-000 C-2, RB RB 42 2316 S 77 St 488-0025-000 C-2, RB RB 43 2255-57 S 76 St 477-0560-000 C-2, RB RB 44 2315 S 76 St 477-0600-000 C-2, RB RB 45 256 S 76 St 477-0600-000 C-2, RB RB 46 2315 S 76 St 477-0600-000 C-2, RB RB 47 25266 S 76 St 477-0600-000 C-2, RB RB		2214 S 93 St	479-0802-000	C-2, RB	RB
7 9105 W Lincoln Ave 487-0088-001 C-2, RB C-2 8 8733 W Lincoln Ave 487-0011-000 C-2, RB C-2 9 8727 W Lincoln Ave 487-0013-000 C-2, RB C-2 10 8723 W Lincoln Ave 487-0013-000 C-2, RB C-2 11 8717 W Lincoln Ave 487-0013-000 C-2, RB C-2 12 87** W Lincoln Ave 487-0014-000 C-2, RB C-2 13 2319 S 86 St 487-0023-003 C-2, RB RB 14 2317 S 85 St 487-0028-001 C-2, RB RB 15 8516 W Lincoln Ave 478-0493-001 C-2, RB RB 16 2316 S 85 St 487-00208-001 C-2, RB RB 17 8416-18 W Lincoln Ave 478-0490-000 C-2, RB RB 18 2237-39 S 84 St 478-0490-000 C-2, RB RB 19 2315 S 84 St 487-0004-001 C-2, RB RB 20 2316 S 84 St 488-0373-001 C-2, RB RB 21 2319-21 S 83 St 488-0352-000 C-2, RB RB 22 2312 S 83 St 488-0352-000 C-2, RB RB 23 2322-24 S 83 St 488-0344-001 C-2, RB RB 24 2321 S 82 St 488-0344-001 C-2, RB RB 25 2318-20 S 82 St 488-0344-001 C-2, RB RB 26 2317 S 81 St 488-0344-001 C-2, RB RB 27 2234 S 81 St 488-0344-001 C-2, RB RB 28 23 2322-24 S 83 St 488-03404-001 C-2, RB RB 29 2312 S 82 St 488-0342-000 C-2, RB RB 20 2316 S 82 St 488-03404-001 C-2, RB RB 21 2319-21 S 83 St 488-0240-001 C-2, RB RB 22 2312 S 83 St 488-0344-001 C-2, RB RB 23 2322-24 S 83 St 488-0344-001 C-2, RB RB 24 2321 S 82 St 488-0344-001 C-2, RB RB 25 2318-20 S 82 St 488-0240-001 C-2, RB RB 26 2317 S 81 St 488-0240-001 C-2, RB RB 27 2234 S 81 St 488-0240-000 C-2, RB RB 28 2316 S 81 St 488-0240-000 C-2, RB RB 30 2323 S 80 St 477-0614-000 C-2, RB RB 31 2240 S 80 St 477-0595-000 C-2, RB RB 32 2233 S 80 St 477-0595-000 C-2, RB RB 33 2240 S 79 St 477-0595-000 C-2, RB RB 34 2241 S 78 St 477-0557-000 C-2, RB RB 35 2236 S 78 St 477-0557-000 C-2, RB RB 36 2240 S 78 ST 477-0556-000 C-2, RB RB 37 7726 W Lincoln Ave 477-0553-000 C-2, RB RB 38 7718 W Lincoln Ave 477-0550-000 C-2, RB RB 39 2233 S 80 St 477-0550-000 C-2, RB RB 40 2315 S 76 St 476-0660-000 C-2, RB RB 41 2232 S 77 St 488-0025-000 C-2, RB RB 42 2316 S 77 St 488-0025-000 C-2, RB RB 43 2255-57 S 76 St 476-0660-000 C-2, RB RB 44 2315 S 76 St 476-0660-000 C-2, RB RB	5	2215 S 92 St	479-0796-000	C-2, RB	RB
8 8733 W Lincoln Ave 487-0011-000 C-2, RB C-2 9 8727 W Lincoln Ave 487-0012-000 C-2, RB C-2 10 8723 W Lincoln Ave 487-0013-000 C-2, RB C-2 11 8717 W Lincoln Ave 487-0014-000 C-2, RB C-2 12 87** W Lincoln Ave 487-0014-001 C-2, RB C-2 13 2319 S 86 St 487-0028-003 C-2, RB RB 14 2317 S 85 St 487-0028-001 C-2, RB RB 15 8516 W Lincoln Ave 478-0493-001 C-2, RB RB 16 2316 S 85 St 487-0028-001 C-2, RB RB 17 8416-18 W Lincoln Ave 478-0493-001 C-2, RB RB 18 C-2 19 2315 S 84 St 487-0003-003 C-2, RB RB 19 2315 S 84 St 487-0004-000 C-2, RB C-2 19 2315 S 84 St 488-0492-000 C-2, RB RB 20 2316 S 84 St 488-0345-000 C-2, RB RB 21 2319-21 S 83 St 488-0345-000 C-2, RB RB 22 2312 S 83 St 488-0344-001 C-2, RB RB 23 2322-24 S 83 St 488-0344-001 C-2, RB RB 24 2321 S 82 St 488-0345-000 C-2, RB RB 25 2318-20 S 82 St 488-0342-000 C-2, RB RB 26 2317 S 81 St 488-0261-000 C-2, RB RB 27 2234 S 81 St 488-0261-000 C-2, RB RB 28 23 18 S 81 St 488-0261-000 C-2, RB RB 29 2237 S 80 St 477-0614-000 C-2, RB RB 30 2323 S 80 St 477-0614-000 C-2, RB RB 31 2240 S 80 St 477-0614-000 C-2, RB RB 32 2233 S 80 St 477-0614-000 C-2, RB RB 33 22240 S 79 St 477-0595-000 C-2, RB RB 34 2241 S 78 St 477-0595-000 C-2, RB RB 35 2236 S 78 St 477-0596-000 C-2, RB RB 36 2240 S 78 ST 477-0559-000 C-2, RB RB 37 7726 W Lincoln Ave 477-0556-000 C-2, RB RB 38 7718 W Lincoln Ave 477-0556-000 C-2, RB RB 39 2233-3 S 87 St 477-0556-000 C-2, RB RB 30 2233 S 77 St 477-0556-000 C-2, RB RB 31 2240 S 78 ST 477-0556-000 C-2, RB RB 32 2231 S 77 St 488-0025-000 C-2, RB RB 34 2241 S 78 St 477-0556-000 C-2, RB RB 35 2236 S 77 St 477-0550-000 C-2, RB RB 36 2236 S 77 St 477-0550-000 C-2, RB RB 37 7726 W Lincoln Ave 477-0550-000 C-2, RB RB 38 7718 W Lincoln Ave 477-0550-000 C-2, RB RB 44 2315 S 76 St 477-0640-000 C-2, RB RB 45 2255-57 S 76 St 477-0660-000 C-2, RB RB 46 2255-57 S 76 St 477-0660-000 C-2, RB RB 47 2255-57 S 76 St 477-0560-000 C-2, RB RB 48 2255-57 S 76 St 478-0020-000 C-2, RB RB 48 2255-57 S 76 St 476-0660-000 C-2, RB RB	6	9121-27 W Lincoln Ave	487-0091-000	C-2, RB	C-2
9 8727 W Lincoln Ave 487-0012-000 C-2, RB C-2 10 8723 W Lincoln Ave 487-0013-000 C-2, RB C-2 11 8717 W Lincoln Ave 487-0014-000 C-2, RB C-2 12 87** W Lincoln Ave 487-0017-001 C-2, RB C-2 13 2319 S 86 St 487-0023-003 C-2, RB RB 14 2317 S 85 St 487-0023-001 C-2, RB RB 15 8516 W Lincoln Ave 478-0493-001 C-2, RB RB 16 2316 S 85 St 487-0003-003 C-2, RB RB 17 8416-18 W Lincoln Ave 478-0493-001 C-2, RB RB 17 8416-18 W Lincoln Ave 478-0490-000 C-2, RB RB 19 2315 S 84 St 487-0004-001 C-2, RB RB 20 2316 S 84 St 488-0373-001 C-2, RB RB 21 2319-21 S 83 St 488-0352-000 C-2, RB RB 22 2312 S 83 St 488-0352-000 C-2, RB RB 23 2322-24 S 83 St 488-0352-000 C-2, RB RB 24 2321 S 82 St 488-0352-000 C-2, RB RB 25 2318-20 S 82 St 488-0327-000 C-2, RB RB 26 2317 S 81 St 488-0327-000 C-2, RB RB 27 2234 S 81 St 488-0327-000 C-2, RB RB 28 2318-20 S 82 St 488-0242-001 C-2, RB RB 29 2237 S 80 St 488-0242-001 C-2, RB RB 20 2316 S 81 St 488-0242-001 C-2, RB RB 21 2319-21 S 83 St 488-0242-001 C-2, RB RB 22 2312 S 83 St 488-0242-001 C-2, RB RB 23 2322-34 S 81 St 488-0240-000 C-2, RB RB 24 2321 S 81 St 488-0240-000 C-2, RB RB 25 2318-20 S 82 St 488-0240-000 C-2, RB RB 26 2317 S 81 St 488-0261-000 C-2, RB RB 27 2234 S 81 St 488-0261-000 C-2, RB RB 28 2316 S 81 St 488-0261-000 C-2, RB RB 29 2237 S 80 St 477-0610-000 C-2, RB RB 30 2323 S 80 St 477-0610-000 C-2, RB RB 31 2240 S 80 St 477-0690-000 C-2, RB RB 32 2223 S 79 St 477-0690-000 C-2, RB RB 33 2240 S 79 St 477-0590-000 C-2, RB RB 34 2241 S 78 St 477-0590-000 C-2, RB RB 35 2236 S 78 St 477-0590-000 C-2, RB RB 36 2240 S 79 St 477-0590-000 C-2, RB RB 37 7726 W Lincoln Ave 477-0550-000 C-2, RB RB 39 2233-S5 S 77 St 477-0550-000 C-2, RB RB 40 2315 S 76 St 478-0600-000 C-2, RB RB 41 2232 S 77 St 477-0560-000 C-2, RB RB 42 2316 S 77 St 477-0560-000 C-2, RB RB 43 2255-57 S 76 St 477-0600-000 C-2, RB RB 44 2315 S 76 St 478-0600-000 C-2, RB RB 44 2315 S 76 St 478-0600-000 C-2, RB RB 45 2256 S 76 St 476-0600-000 C-2, RB RB	7	9105 W Lincoln Ave	487-0088-001	C-2, RB	C-2
10 8723 W Lincoln Ave 487-0013-000 C-2, RB C-2 11 8717 W Lincoln Ave 487-0014-000 C-2, RB C-2 12 87** W Lincoln Ave 487-0017-001 C-2, RB C-2 13 2319 S 86 St 487-0023-003 C-2, RB RB 14 2317 S 85 St 487-0028-001 C-2, RB RB 15 8516 W Lincoln Ave 478-0493-001 C-2, RB RB 16 2316 S 85 St 487-003-003 C-2, RB RB 17 8416-18 W Lincoln Ave 478-0493-001 C-2, RB RB 17 8416-18 W Lincoln Ave 478-0493-000 C-2, RB C-2 18 2237-39 S 84 St 487-0004-000 C-2, RB RB 20 2316 S 84 St 487-0004-001 C-2, RB RB 21 2319-21 S 83 St 488-0352-000 C-2, RB RB 22 2312 S 83 St 488-0352-000 C-2, RB RB 23 2322-24 S 83 St 488-0345-000 C-2, RB RB 24 2321 S 82 St 488-0345-000 C-2, RB RB 25 2318-20 S 82 St 488-0345-000 C-2, RB RB 26 2317 S 81 St 488-0345-000 C-2, RB RB 27 2234 S 81 St 488-034001 C-2, RB RB 28 2316 S 81 St 488-0242-001 C-2, RB RB 29 2237 S 80 St 488-0242-001 C-2, RB RB 20 2316 S 84 St 488-0345-000 C-2, RB RB 21 2339-21 S 83 St 488-0345-000 C-2, RB RB 22 2318-20 S 82 St 488-0242-001 C-2, RB RB 23 2322-24 S 83 St 488-0242-001 C-2, RB RB 24 2321 S 83 St 488-0240-000 C-2, RB RB 25 2318-20 S 82 St 488-0240-000 C-2, RB RB 26 2317 S 81 St 488-0240-000 C-2, RB RB 27 2234 S 81 St 477-0614-000 C-2, RB RB 28 2316 S 81 St 488-0261-000 C-2, RB RB 30 2323 S 80 St 477-0610-000 C-2, RB RB 31 2240 S 80 St 477-0610-000 C-2, RB RB 32 2233 S 79 St 477-0610-000 C-2, RB RB 33 2240 S 79 St 477-06595-000 C-2, RB RB 34 2241 S 78 St 477-0595-000 C-2, RB RB 35 2236 S 78 St 477-0595-000 C-2, RB RB 36 2240 S 79 St 477-0595-000 C-2, RB RB 37 7726 W Lincoln Ave 477-0556-000 C-2, RB RB 39 2233-35 S 77 St 477-0556-000 C-2, RB RB 30 2233-35 S 77 St 477-0556-000 C-2, RB RB 31 7718 W Lincoln Ave 477-0556-000 C-2, RB RB 34 2241 S 78 St 477-0556-000 C-2, RB RB 35 2236 S 76 St 477-0550-000 C-2, RB RB 36 2240 S 78 ST 477-0556-000 C-2, RB RB 37 7726 W Lincoln Ave 477-0556-000 C-2, RB RB 38 7718 W Lincoln Ave 477-0556-000 C-2, RB RB 39 2233-35 S 77 St 477-0560-000 C-2, RB RB 40 2317 S 77 St 488-0002-000 C-2, RB RB 41 2232 S 77 St 478-0000 C-2, RB RB 42 2236 S 76 St 478-00000 C-2	8	8733 W Lincoln Ave	487-0011-000	C-2, RB	C-2
11         8717 W Lincoln Ave         487-0014-000         C-2, RB         C-2           12         87** W Lincoln Ave         487-0017-001         C-2, RB         C-2           13         2319 S 86 St         487-0023-003         C-2, RB         RB           14         2317 S 85 St         487-0028-001         C-2, RB         RB           15         8516 W Lincoln Ave         478-0493-001         C-2, RB         RC           16         2316 S 85 St         487-0003-003         C-2, RB         RB           17         8416-18 W Lincoln Ave         478-0492-000         C-2, RB         C-2           18         2237-39 S 84 St         478-0492-000         C-2, RB         C-2           19         2315 S 84 St         487-0004-001         C-2, RB         RB           20         2316 S 84 St         488-0373-001         C-2, RB         RB           21         2319-21 S 83 St         488-0352-000         C-2, RB         RB           22         2312 S 83 St         488-0345-000         C-2, RB         RB           23         2322-24 S 83 St         488-0327-000         C-2, RB         RB           24         2321 S 82 St         488-0241-001         C-2, RB         RB <td>9</td> <td>8727 W Lincoln Ave</td> <td>487-0012-000</td> <td>C-2, RB</td> <td>C-2</td>	9	8727 W Lincoln Ave	487-0012-000	C-2, RB	C-2
12 87** W Lincoln Ave 487-0017-001 C-2, RB RB RB   13 2319 S 86 St 487-0023-003 C-2, RB RB   14 2317 S 85 St 487-0028-001 C-2, RB RB   15 8516 W Lincoln Ave 478-0493-001 C-2, RB RB   16 2316 S 85 St 487-0003-003 C-2, RB RB   17 8416-18 W Lincoln Ave 478-0490-000 C-2, RB C-2   18 2237-39 S 84 St 478-0492-000 C-2, RB C-2   19 2315 S 84 St 487-0004-001 C-2, RB RB   20 2316 S 84 St 487-0004-001 C-2, RB RB   20 2316 S 84 St 488-0373-001 C-2, RB RB   21 2319-21 S 83 St 488-0352-000 C-2, RB RB   22 2312 S 83 St 488-0345-000 C-2, RB RB   23 2322-24 S 83 St 488-0344-001 C-2, RB RB   24 2321 S 82 St 488-0344-001 C-2, RB RB   25 2318-20 S 82 St 488-0242-001 C-2, RB RB   26 2317 S 81 St 488-0242-001 C-2, RB RB   27 2234 S 81 St 488-0261-000 C-2, RB RB   28 2316 S 81 St 488-0261-000 C-2, RB RB   29 2237 S 80 St 477-0614-000 C-2, RB RB   29 2237 S 80 St 477-0614-000 C-2, RB RB   30 2323 S 80 St 477-0595-000 C-2, RB RB   31 2240 S 80 St 477-0595-000 C-2, RB RB   32 2233 S 79 St 477-0596-000 C-2, RB RB   33 2240 S 79 St 477-0576-000 C-2, RB RB   34 2241 S 78 St 477-0576-000 C-2, RB RB   35 2236 S 78 St 477-0579-001 C-2, RB RB   36 2240 S 78 ST 477-0576-000 C-2, RB RB   37 7726 W Lincoln Ave 477-0554-000 C-2, RB RB   38 7718 W Lincoln Ave 477-0553-000 C-2, RB RB   39 2233-35 S 77 St 477-0550-000 C-2, RB RB   40 22315 S 77 St 488-0025-000 C-2, RB RB   41 2232 S 77 St 488-0025-000 C-2, RB RB   42 2316 S 78 St 477-0550-001 C-2, RB RB   43 2255-57 S 76 St 477-0550-000 C-2, RB RB   44 2316 S 77 St 488-0025-000 C-2, RB RB   45 2256 S 76 St 476-0660-000 C-2, RB RB   46 2256 S 76 St 476-0660-000 C-2, RB RB   47 2256 S 76 St 476-0660-000 C-2, RB RB   48 2256 S 76 St 476-0660-000 C-2, RB RB   48 2256 S 76 St 476-0660-000 C-2, RB RB   48 2255-57 S 76 St 477-05000 C-2, RB RB   48 2255-57 S 76 St 477-05000 C-2, RB RB   48 2255-57 S 76 St 477-05000 C-2, RB RB   48 2255-57 S 76 St 477-05000 C-2, RB RB   48 2255-57 S 76 St 477-05000 C-2, RB RB   48 2255-57 S 76 St 477-05000 C-2, RB RB   48 2255-57 S 76 St 477-05000 C-2, RB RB   48 2255-57 S 76	10	8723 W Lincoln Ave	487-0013-000	C-2, RB	C-2
13	11	8717 W Lincoln Ave	487-0014-000	C-2, RB	C-2
14       2317 S 85 St       487-0028-001       C-2, RB       RB         15       8516 W Lincoln Ave       478-0493-001       C-2, RB       RC         16       2316 S 85 St       487-0003-003       C-2, RB       RB         17       8416-18 W Lincoln Ave       478-0490-000       C-2, RB       C-2         18       2237-39 S 84 St       478-0492-000       C-2, RB       C-2         19       2315 S 84 St       487-0004-001       C-2, RB       RB         20       2316 S 84 St       488-0352-000       C-2, RB       RB         21       2319-21 S 83 St       488-0345-000       C-2, RB       RB         22       2312 S 83 St       488-0345-000       C-2, RB       RB         23       2322-24 S 83 St       488-0344-001       C-2, RB       RB         24       2321 S 82 St       488-0327-000       C-2, RB       RB         25       2318-20 S 82 St       488-0261-000       C-2, RB       RB         26       2317 S 81 St       488-0218-000       C-2, RB       RB         27       2234 S 81 St       477-0614-000       C-2, RB       RB         28       2316 S 81 St       477-05900       C-2, RB       RB <td>12</td> <td>87** W Lincoln Ave</td> <td>487-0017-001</td> <td>C-2, RB</td> <td>C-2</td>	12	87** W Lincoln Ave	487-0017-001	C-2, RB	C-2
15         8516 W Lincoln Ave         478-0493-001         C-2, RB         RB           16         2316 S 85 St         487-0003-003         C-2, RB         RB           17         8416-18 W Lincoln Ave         478-0490-000         C-2, RB         C-2           18         2237-39 S 84 St         478-0492-000         C-2, RB         C-2           19         2315 S 84 St         487-0004-001         C-2, RB         RB           20         2316 S 84 St         488-0373-001         C-2, RB         RB           21         2319-21 S 83 St         488-0352-000         C-2, RB         RB           21         2319-21 S 83 St         488-0345-000         C-2, RB         RB           23         2322-24 S 83 St         488-0344-001         C-2, RB         RB           23         2322-24 S 83 St         488-0344-001         C-2, RB         RB           24         2321 S 82 St         488-0341-000         C-2, RB         RB           25         2318-20 S 82 St         488-0241-000         C-2, RB         RB           26         2317 S 81 St         477-0614-000         C-2, RB         RB           27         2234 S 80 St         477-05900         C-2, RB         RB </td <td>13</td> <td>2319 S 86 St</td> <td>487-0023-003</td> <td>C-2, RB</td> <td>RB</td>	13	2319 S 86 St	487-0023-003	C-2, RB	RB
16       2316 S 85 St       487-0003-003       C-2, RB       RB         17       8416-18 W Lincoln Ave       478-0490-000       C-2, RB       C-2         18       2237-39 S 84 St       478-0492-000       C-2, RB       C-2         19       2315 S 84 St       487-0004-001       C-2, RB       RB         20       2316 S 84 St       488-0373-001       C-2, RB       RB         21       2319-21 S 83 St       488-0352-000       C-2, RB       RB         22       2312 S 83 St       488-0345-000       C-2, RB       RB         23       2322-24 S 83 St       488-0344-001       C-2, RB       RB         24       2321 S 82 St       488-0344-001       C-2, RB       RB         25       2318-20 S 82 St       488-0242-001       C-2, RB       RB         26       2317 S 81 St       488-0218-000       C-2, RB       RB         27       2234 S 81 St       488-0218-000       C-2, RB       RB         28       2316 S 81 St       477-0614-000       C-2, RB       RB         30       2323 S 80 St       477-0595-000       C-2, RB       RB         31       2240 S 79 St       477-0599-001       C-2, RB       RB	14	2317 S 85 St	487-0028-001	C-2, RB	RB
17       8416-18 W Lincoln Ave       478-0490-000       C-2, RB       C-2         18       2237-39 S 84 St       478-0492-000       C-2, RB       C-2         19       2315 S 84 St       487-0004-001       C-2, RB       RB         20       2316 S 84 St       488-0373-001       C-2, RB       RB         21       2319-21 S 83 St       488-0352-000       C-2, RB       RB         22       2312 S 83 St       488-0345-000       C-2, RB       RB         23       2322-24 S 83 St       488-0345-000       C-2, RB       RB         24       2321 S 82 St       488-0327-000       C-2, RB       RB         25       2318-20 S 82 St       488-0221-000       C-2, RB       RB         26       2317 S 81 St       488-0221-000       C-2, RB       RB         27       2234 S 81 St       477-0614-000       C-2, RB       RB         28       2316 S 81 St       477-0510-000       C-2, RB       RB         30       2323 S 80 St       477-0595-000       C-2, RB       RB         31       2240 S 80 St       477-0595-000       C-2, RB       RB         32       2233 S 79 St       477-0570-000       C-2, RB       RB	15	8516 W Lincoln Ave	478-0493-001	C-2, RB	RC
18       2237-39 S 84 St       478-0492-000       C-2, RB       C-2         19       2315 S 84 St       487-0004-001       C-2, RB       RB         20       2316 S 84 St       488-0373-001       C-2, RB       RB         21       2319-21 S 83 St       488-0352-000       C-2, RB       RB         22       2312 S 83 St       488-0345-000       C-2, RB       RB         23       2322-24 S 83 St       488-0344-001       C-2, RB       RB         24       2321 S 82 St       488-0327-000       C-2, RB       RB         25       2318-20 S 82 St       488-0327-000       C-2, RB       RB         26       2317 S 81 St       488-0242-001       C-2, RB       RB         27       2234 S 81 St       488-0261-000       C-2, RB       RB         28       2316 S 81 St       488-0218-000       C-2, RB       RB         29       2237 S 80 St       477-0614-000       C-2, RB       RB         30       2323 S 80 St       477-0595-000       C-2, RB       RB         31       2240 S 80 St       477-0595-000       C-2, RB       RB         32       2233 S 79 St       477-0579-001       C-2, RB       RB	16	2316 S 85 St	487-0003-003	C-2, RB	RB
18       2237-39 S 84 St       478-0492-000       C-2, RB       C-2         19       2315 S 84 St       487-0004-001       C-2, RB       RB         20       2316 S 84 St       488-0373-001       C-2, RB       RB         21       2319-21 S 83 St       488-0352-000       C-2, RB       RB         22       2312 S 83 St       488-0345-000       C-2, RB       RB         23       2322-24 S 83 St       488-0347-000       C-2, RB       RB         24       2321 S 82 St       488-0327-000       C-2, RB       RB         25       2318-20 S 82 St       488-0242-001       C-2, RB       RB         26       2317 S 81 St       488-0261-000       C-2, RB       RB         27       2234 S 81 St       488-0218-000       C-2, RB       RB         28       2316 S 81 St       488-0218-000       C-2, RB       RB         29       2237 S 80 St       477-0610-000       C-2, RB       RB         30       2323 S 80 St       477-0595-000       C-2, RB       RB         31       2240 S 80 St       477-0595-000       C-2, RB       RB         32       2233 S 79 St       477-0576-000       C-2, RB       RB	17	8416-18 W Lincoln Ave	478-0490-000	C-2, RB	C-2
20	18	2237-39 S 84 St	478-0492-000		C-2
21	19	2315 S 84 St	487-0004-001	C-2, RB	RB
22       2312 S 83 St       488-0345-000       C-2, RB       RB         23       2322-24 S 83 St       488-0344-001       C-2, RB       RB         24       2321 S 82 St       488-0327-000       C-2, RB       RB         25       2318-20 S 82 St       488-0242-001       C-2, RB       RB         26       2317 S 81 St       488-0242-000       C-2, RB       RB         27       2234 S 81 St       477-0614-000       C-2, RB       RB         28       2316 S 81 St       488-0218-000       C-2, RB       RB         29       2237 S 80 St       477-0610-000       C-2, RB       RB         30       2323 S 80 St       477-0836-000       C-2, RB       RB         31       2240 S 80 St       477-0595-000       C-2, RB       RB         32       2233 S 79 St       477-0591-000       C-2, RB       RB         33       2240 S 79 St       477-0579-001       C-2, RB       RB         34       2241 S 78 St       477-0557-000       C-2, RB       RB         35       2236 S 78 St       477-0556-000       C-2, RB       RB         36       2240 S 78 ST       477-0550-001       C-2, RB       RB <td< td=""><td>20</td><td>2316 S 84 St</td><td>488-0373-001</td><td>C-2, RB</td><td>RB</td></td<>	20	2316 S 84 St	488-0373-001	C-2, RB	RB
23       2322-24 S 83 St       488-0344-001       C-2, RB       RB         24       2321 S 82 St       488-0327-000       C-2, RB       RB         25       2318-20 S 82 St       488-0242-001       C-2, RB       RB         26       2317 S 81 St       488-0261-000       C-2, RB       RB         27       2234 S 81 St       477-0614-000       C-2, RB       RB         28       2316 S 81 St       488-0218-000       C-2, RB       RB         29       2237 S 80 St       477-0610-000       C-2, RB       RB         30       2323 S 80 St       477-0595-000       C-2, RB       RB         31       2240 S 80 St       477-0595-000       C-2, RB       RB         32       2233 S 79 St       477-0591-000       C-2, RB       RB         33       2240 S 79 St       477-0579-001       C-2, RB       RB         34       2241 S 78 St       477-0576-000       C-2, RB       RB         35       2236 S 78 St       477-0556-000       C-2, RB       RB         36       2240 S 77 St       477-0550-001       C-2, RB       RB         37       7726 W Lincoln Ave       477-0550-001       C-2, RB       RB	21	2319-21 S 83 St	488-0352-000	C-2, RB	RB
24       2321 S 82 St       488-0327-000       C-2, RB       RB         25       2318-20 S 82 St       488-0242-001       C-2, RB       RB         26       2317 S 81 St       488-0261-000       C-2, RB       RB         27       2234 S 81 St       477-0614-000       C-2, RB       RB         28       2316 S 81 St       488-0218-000       C-2, RB       RB         29       2237 S 80 St       477-0610-000       C-2, RB       RB         30       2323 S 80 St       477-0595-000       C-2, RB       RB         31       2240 S 80 St       477-0595-000       C-2, RB       RB         32       2233 S 79 St       477-0591-000       C-2, RB       RB         33       2240 S 79 St       477-0576-000       C-2, RB       RB         34       2241 S 78 St       477-0576-000       C-2, RB       RB         35       2236 S 78 St       477-0556-000       C-2, RB       RB         36       2240 S 78 ST       477-0554-000       C-2, RB       RB         37       7726 W Lincoln Ave       477-0550-001       C-2, RB       RB         39       2233-35 S 77 St       477-0550-001       C-2, RB       RB	22	2312 S 83 St	488-0345-000	C-2, RB	RB
25       2318-20 S 82 St       488-0242-001       C-2, RB       RB         26       2317 S 81 St       488-0261-000       C-2, RB       RB         27       2234 S 81 St       477-0614-000       C-2, RB       RB         28       2316 S 81 St       488-0218-000       C-2, RB       RB         29       2237 S 80 St       477-0610-000       C-2, RB       RB         30       2323 S 80 St       477-0836-000       C-2, RB       RB         31       2240 S 80 St       477-0595-000       C-2, RB       RB         32       2233 S 79 St       477-0591-000       C-2, RB       RB         33       2240 S 79 St       477-0579-001       C-2, RB       RB         34       2241 S 78 St       477-0576-000       C-2, RB       RB         35       2236 S 78 St       477-0557-000       C-2, RB       RB         36       2240 S 78 ST       477-0554-000       C-2, RB       RB         37       7726 W Lincoln Ave       477-0553-000       C-2, RB       RB         39       2233-35 S 77 St       477-0550-001       C-2, RB       RB         40       2317 S 77 St       488-0046-000       C-2, RB       RB	23	2322-24 S 83 St	488-0344-001	C-2, RB	RB
26       2317 S 81 St       488-0261-000       C-2, RB       RB         27       2234 S 81 St       477-0614-000       C-2, RB       RB         28       2316 S 81 St       488-0218-000       C-2, RB       RB         29       2237 S 80 St       477-0610-000       C-2, RB       RB         30       2323 S 80 St       477-0836-000       C-2, RB       RB         31       2240 S 80 St       477-0595-000       C-2, RB       RB         32       2233 S 79 St       477-0591-000       C-2, RB       RB         33       2240 S 79 St       477-0579-001       C-2, RB       RB         34       2241 S 78 St       477-0576-000       C-2, RB       RB         35       2236 S 78 St       477-0557-000       C-2, RB       RB         36       2240 S 78 ST       477-0556-000       C-2, RB       RB         37       7726 W Lincoln Ave       477-0554-000       C-2, RB       RB         38       7718 W Lincoln Ave       477-0550-001       C-2, RB       RB         40       2317 S 77 St       488-0046-000       C-2, RB       RB         41       2232 S 77 St       477-0540-000       C-2, RB       RB	24	2321 S 82 St	488-0327-000	C-2, RB	RB
27       2234 S 81 St       477-0614-000       C-2, RB       RB         28       2316 S 81 St       488-0218-000       C-2, RB       RB         29       2237 S 80 St       477-0610-000       C-2, RB       RB         30       2323 S 80 St       477-0836-000       C-2, RB       RB         31       2240 S 80 St       477-0595-000       C-2, RB       RB         32       2233 S 79 St       477-0591-000       C-2, RB       RB         33       2240 S 79 St       477-0579-001       C-2, RB       RB         34       2241 S 78 St       477-0576-000       C-2, RB       RB         35       2236 S 78 St       477-0557-000       C-2, RB       RB         36       2240 S 78 ST       477-0556-000       C-2, RB       RB         37       7726 W Lincoln Ave       477-0554-000       C-2, RB       RB         38       7718 W Lincoln Ave       477-0550-001       C-2, RB       RB         40       2317 S 77 St       488-0046-000       C-2, RB       RB         41       2232 S 77 St       477-0540-000       C-2, RB       RB         42       2316 S 77 St       488-0025-000       C-2, RB       RB	25	2318-20 S 82 St	488-0242-001	C-2, RB	RB
28       2316 S 81 St       488-0218-000       C-2, RB       RB         29       2237 S 80 St       477-0610-000       C-2, RB       RB         30       2323 S 80 St       477-0836-000       C-2, RB       RB         31       2240 S 80 St       477-0595-000       C-2, RB       RB         32       2233 S 79 St       477-0591-000       C-2, RB       RB         33       2240 S 79 St       477-0579-001       C-2, RB       RB         34       2241 S 78 St       477-0576-000       C-2, RB       RB         35       2236 S 78 St       477-0557-000       C-2, RB       RB         36       2240 S 78 ST       477-0556-000       C-2, RB       RB         37       7726 W Lincoln Ave       477-0554-000       C-2, RB       RB         38       7718 W Lincoln Ave       477-0553-000       C-2, RB       RB         39       2233-35 S 77 St       477-0550-001       C-2, RB       RB         40       2317 S 77 St       488-0046-000       C-2, RB       RB         41       2232 S 77 St       477-0540-000       C-2, RB       RB         42       2316 S 77 St       488-0025-000       C-2, RB       RB	26	2317 S 81 St	488-0261-000	C-2, RB	RB
29       2237 S 80 St       477-0610-000       C-2, RB       RB         30       2323 S 80 St       477-0836-000       C-2, RB       RB         31       2240 S 80 St       477-0595-000       C-2, RB       RB         32       2233 S 79 St       477-0591-000       C-2, RB       RB         33       2240 S 79 St       477-0579-001       C-2, RB       RB         34       2241 S 78 St       477-0576-000       C-2, RB       RB         35       2236 S 78 St       477-0557-000       C-2, RB       RB         36       2240 S 78 ST       477-0556-000       C-2, RB       RB         37       7726 W Lincoln Ave       477-0554-000       C-2, RB       RB         38       7718 W Lincoln Ave       477-0550-001       C-2, RB       RB         40       2317 S 77 St       488-0046-000       C-2, RB       RB         41       2232 S 77 St       477-0540-000       C-2, RB       RB         42       2316 S 77 St       488-0025-000       C-2, RB       RB         43       2255-57 S 76 St       477-0820-000       C-2, RB       RB         44       2315 S 76 St       476-0660-000       C-2, RB       RB <td>27</td> <td>2234 S 81 St</td> <td>477-0614-000</td> <td>C-2, RB</td> <td>RB</td>	27	2234 S 81 St	477-0614-000	C-2, RB	RB
30	28	2316 S 81 St	488-0218-000	C-2, RB	RB
31       2240 S 80 St       477-0595-000       C-2, RB       RB         32       2233 S 79 St       477-0591-000       C-2, RB       RB         33       2240 S 79 St       477-0579-001       C-2, RB       RB         34       2241 S 78 St       477-0576-000       C-2, RB       RB         35       2236 S 78 St       477-0557-000       C-2, RB       RB         36       2240 S 78 ST       477-0556-000       C-2, RB       RB         37       7726 W Lincoln Ave       477-0554-000       C-2, RB       RB         38       7718 W Lincoln Ave       477-0553-000       C-2, RB       RB         39       2233-35 S 77 St       477-0550-001       C-2, RB       RB         40       2317 S 77 St       488-0046-000       C-2, RB       RB         41       2232 S 77 St       477-0540-000       C-2, RB       RB         42       2316 S 77 St       488-0025-000       C-2, RB       RB         43       2255-57 S 76 St       477-0820-000       C-2, RB       RB         44       2315 S 76 St       488-0002-003       C-2, RB       RB         45       2256 S 76 St       476-0660-000       C-2, RB       RB <td>29</td> <td>2237 S 80 St</td> <td>477-0610-000</td> <td>C-2, RB</td> <td>RB</td>	29	2237 S 80 St	477-0610-000	C-2, RB	RB
32       2233 S 79 St       477-0591-000       C-2, RB       RB         33       2240 S 79 St       477-0579-001       C-2, RB       RB         34       2241 S 78 St       477-0576-000       C-2, RB       RB         35       2236 S 78 St       477-0557-000       C-2, RB       RB         36       2240 S 78 ST       477-0556-000       C-2, RB       RB         37       7726 W Lincoln Ave       477-0554-000       C-2, RB       RB         38       7718 W Lincoln Ave       477-0553-000       C-2, RB       RB         39       2233-35 S 77 St       477-0550-001       C-2, RB       RB         40       2317 S 77 St       488-0046-000       C-2, RB       RB         41       2232 S 77 St       477-0540-000       C-2, RB       RB         42       2316 S 77 St       488-0025-000       C-2, RB       RB         43       2255-57 S 76 St       477-0820-000       C-2, RB       RB         44       2315 S 76 St       488-0002-003       C-2, RB       RB         45       2256 S 76 St       476-0660-000       C-2, RB       RB	30	2323 S 80 St	477-0836-000	C-2, RB	RB
33	31	2240 S 80 St	477-0595-000	C-2, RB	RB
34       2241 S 78 St       477-0576-000       C-2, RB       RB         35       2236 S 78 St       477-0557-000       C-2, RB       RB         36       2240 S 78 ST       477-0556-000       C-2, RB       RB         37       7726 W Lincoln Ave       477-0554-000       C-2, RB       RB         38       7718 W Lincoln Ave       477-0553-000       C-2, RB       RB         39       2233-35 S 77 St       477-0550-001       C-2, RB       RB         40       2317 S 77 St       488-0046-000       C-2, RB       RB         41       2232 S 77 St       477-0540-000       C-2, RB       RB         42       2316 S 77 St       488-0025-000       C-2, RB       RB         43       2255-57 S 76 St       477-0820-000       C-2, RB       RB         44       2315 S 76 St       488-0002-003       C-2, RB       RB         44       2315 S 76 St       476-0660-000       C-2, RB       RB	32	2233 S 79 St	477-0591-000	C-2, RB	RB
35       2236 S 78 St       477-0557-000       C-2, RB       RB         36       2240 S 78 ST       477-0556-000       C-2, RB       RB         37       7726 W Lincoln Ave       477-0554-000       C-2, RB       RB         38       7718 W Lincoln Ave       477-0553-000       C-2, RB       RB         39       2233-35 S 77 St       477-0550-001       C-2, RB       RB         40       2317 S 77 St       488-0046-000       C-2, RB       RB         41       2232 S 77 St       477-0540-000       C-2, RB       RB         42       2316 S 77 St       488-0025-000       C-2, RB       RB         43       2255-57 S 76 St       477-0820-000       C-2, RB       RB         44       2315 S 76 St       488-0002-003       C-2, RB       C-2         45       2256 S 76 St       476-0660-000       C-2, RB       RB	33	2240 S 79 St	477-0579-001	C-2, RB	RB
36       2240 S 78 ST       477-0556-000       C-2, RB       RB         37       7726 W Lincoln Ave       477-0554-000       C-2, RB       RB         38       7718 W Lincoln Ave       477-0553-000       C-2, RB       RB         39       2233-35 S 77 St       477-0550-001       C-2, RB       RB         40       2317 S 77 St       488-0046-000       C-2, RB       RB         41       2232 S 77 St       477-0540-000       C-2, RB       RB         42       2316 S 77 St       488-0025-000       C-2, RB       RB         43       2255-57 S 76 St       477-0820-000       C-2, RB       RB         44       2315 S 76 St       488-0002-003       C-2, RB       C-2         45       2256 S 76 St       476-0660-000       C-2, RB       RB	34	2241 S 78 St	477-0576-000	C-2, RB	RB
37       7726 W Lincoln Ave       477-0554-000       C-2, RB       RB         38       7718 W Lincoln Ave       477-0553-000       C-2, RB       RB         39       2233-35 S 77 St       477-0550-001       C-2, RB       RB         40       2317 S 77 St       488-0046-000       C-2, RB       RB         41       2232 S 77 St       477-0540-000       C-2, RB       RB         42       2316 S 77 St       488-0025-000       C-2, RB       RB         43       2255-57 S 76 St       477-0820-000       C-2, RB       RB         44       2315 S 76 St       488-0002-003       C-2, RB       C-2         45       2256 S 76 St       476-0660-000       C-2, RB       RB	35	2236 S 78 St	477-0557-000	C-2, RB	RB
38       7718 W Lincoln Ave       477-0553-000       C-2, RB       RB         39       2233-35 S 77 St       477-0550-001       C-2, RB       RB         40       2317 S 77 St       488-0046-000       C-2, RB       RB         41       2232 S 77 St       477-0540-000       C-2, RB       RB         42       2316 S 77 St       488-0025-000       C-2, RB       RB         43       2255-57 S 76 St       477-0820-000       C-2, RB       RB         44       2315 S 76 St       488-0002-003       C-2, RB       C-2         45       2256 S 76 St       476-0660-000       C-2, RB       RB	36	2240 S 78 ST	477-0556-000	C-2, RB	RB
39	37	7726 W Lincoln Ave	477-0554-000	C-2, RB	RB
40       2317 S 77 St       488-0046-000       C-2, RB       RB         41       2232 S 77 St       477-0540-000       C-2, RB       RB         42       2316 S 77 St       488-0025-000       C-2, RB       RB         43       2255-57 S 76 St       477-0820-000       C-2, RB       RB         44       2315 S 76 St       488-0002-003       C-2, RB       C-2         45       2256 S 76 St       476-0660-000       C-2, RB       RB	38	7718 W Lincoln Ave	477-0553-000	C-2, RB	RB
41       2232 S 77 St       477-0540-000       C-2, RB       RB         42       2316 S 77 St       488-0025-000       C-2, RB       RB         43       2255-57 S 76 St       477-0820-000       C-2, RB       RB         44       2315 S 76 St       488-0002-003       C-2, RB       C-2         45       2256 S 76 St       476-0660-000       C-2, RB       RB	39	2233-35 S 77 St	477-0550-001	C-2, RB	RB
42       2316 S 77 St       488-0025-000       C-2, RB       RB         43       2255-57 S 76 St       477-0820-000       C-2, RB       RB         44       2315 S 76 St       488-0002-003       C-2, RB       C-2         45       2256 S 76 St       476-0660-000       C-2, RB       RB	40	2317 S 77 St	488-0046-000	C-2, RB	RB
43       2255-57 S 76 St       477-0820-000       C-2, RB       RB         44       2315 S 76 St       488-0002-003       C-2, RB       C-2         45       2256 S 76 St       476-0660-000       C-2, RB       RB	41	2232 S 77 St	477-0540-000	C-2, RB	RB
44 2315 S 76 St 488-0002-003 C-2, RB C-2 45 2256 S 76 St 476-0660-000 C-2, RB RB	42	2316 S 77 St	488-0025-000	C-2, RB	RB
45 2256 S 76 St 476-0660-000 C-2, RB RB	43	2255-57 S 76 St	477-0820-000	C-2, RB	RB
· ·	44	2315 S 76 St	488-0002-003	C-2, RB	C-2
46 7530 W Lincoln Ave 476-0659-000 C-2, RB C-2			476-0660-000		
	46	7530 W Lincoln Ave	476-0659-000	C-2, RB	C-2

Map ID	Address	Taxkey	<b>Existing Zoning</b>	<b>Proposed Zoning</b>
47	2316 S 76 St	489-0361-001	C-2, RB	RB
48	2257 S 75 St	476-0655-000	C-2, RB	RB
49	2321 S 75 St	489-0335-000	C-2, RB	RB
50	2318 S 75 St	489-0330-000	C-2, RB	RB
51	2319 S 74 St	489-0307-000	C-2, RB	RB
52	2318 S 74 St	489-0299-000	C-2, RB	RB
53	2323 S 73 St	489-0278-000	C-2, RB	RB
54	2318 S 73 St	489-0270-002	C-2, RB	RB
55	2319 S 72 St	489-0246-000	C-2, RB	RB
EG	2307-2353 S 60 St & 6021-	400 0004 004		RC
56	6023 W Lincoln Ave	490-0001-001	C-2, RB	
57	5923 W Lincoln Ave	491-0148-000	C-2, RB	C-2
58	5909 W Lincoln Ave	491-0147-000	C-2, RB	C-2
59	5330 W Lincoln Ave	474-0012-000	C-2	M-1
60	5318 W Lincoln Ave	474-0011-001	M-1, C-2	M-1
61	5300 W Lincoln Ave	474-0010-002	M-1, C-2	M-1
62	52** W Lincoln Ave	474-0010-005	C-2	M-1
63	5132-5202 W Lincoln Ave	474-0008-003	M-1, C-2	M-1
64	5000-16 W Lincoln Ave	474-0007-003	M-1, C-2	M-1








# 

# 51-5300 Block





# CITY OF WEST ALLIS NOTICE OF PUBLIC HEARING

Tuesday, October 18, 2022 7:00 p.m.

Jennifer Kaja 2241 S 78 St West Allis, WI 53219

NOTICE IS HEREBY GIVEN that the Common Council of the City of West Allis will conduct a public hearing on Tuesday October 18, 2022, at 7:00 P.M., or soon thereafter in the Common Council Chambers of West Allis City Hall, 7525 W. Greenfield Avenue, West Allis, Wisconsin on the:

Ordinance to amend section 19.01, the Official West Allis Zoning Map, for certain properties along the W. Lincoln Ave. corridor in alignment with the 2040 Comprehensive Plan.

Additional project information, comments or questions or concerns can be addressed by emailing <a href="mailto:planning@westalliswi.gov">planning@westalliswi.gov</a> or calling 414-302-8460.

You may express your opinion in writing to the <u>clerk@westalliswi.gov</u>, prior to the meeting, or in person at the public hearing at the above date, time and location.

Dated at West Allis, Wisconsin, this September 16 City Clerk PUBLISH: September 23, 2022 and September 30, 2022 O-2022-0145

#### NONDISCRIMINATION STATEMENT

The City of West Allis does not discriminate against individuals on the basis of race, color, religion, age, marital or veterans' status, sex, national origin, disability or any other legally protected status in the admission or access to, or treatment or employment in, its services, programs or activities.

#### AMERICANS WITH DISABILITIES ACT NOTICE

Upon reasonable notice, the City will furnish appropriate auxiliary aids and services, when necessary, to afford individuals with disabilities an equal opportunity to participate in and enjoy benefits of a service, program or activity provided by the City.

#### LIMITED ENGLISH PROFICIENCY STATEMENT

It is the policy of the City of West Allis to provide language access services to populations of persons with Limited English Proficiency (LEP) who are eligible to be served or likely to be directly affected by our programs. Such services will be focused on providing meaningful access to our programs, services and/or benefits



September 16, 2022

RE: Ordinance to amend section 19.01, the Official West Allis Zoning Map, for certain properties along the W. Lincoln Ave. corridor in alignment with the 2040 Comprehensive Plan

Dear property owner,

This letter is an invitation to attend the public hearing regarding rezoning properties along the Lincoln Ave corridor. Your property has been identified as a potential candidate for rezoning by the City of West Allis Common Council.

Most proposed rezonings will change a property's zoning from "split" (ex: C-2 commercial and RB residential) to the most appropriate district of the two. Properties directly along Lincoln Ave will typically be adjusted to solely a commercial district while properties that are not directly along Lincoln Ave will typically be adjusted to a residential-only district.

The proposed zoning changes are intended to:

- 1. Eliminate split zoning (where a single property is in multiple zoning districts) to avoid confusion
- 2. Align the corridor's zoning with the 2040 Comprehensive Plan and Future Land Use Map
- 3. Encourage more organized and consistent development
- 4. Guide future development towards the City's vision of a vibrant, active, commercial and residential mixed-use corridor

#### What this means for you

Zoning districts determine what uses are allowed and how a given property can be built upon. In most cases, rezoned properties will be unaffected. If rezoned, any existing uses will be allowed to continue to operate. Rezoning may impact what a property can be used for in the future and how new structures on the property can be built.

#### **Public Meeting Information**

Location: City Hall, 7525 W. Greenfield Ave.

**Date:** Tuesday, October 18

**Time:** 7:00 pm

If you have questions, please contact the Planning & Zoning office at <u>planning@westalliswi.gov</u>, or by calling Steve Schaer at (414) 302-8466 or Zac Roder at (414) 302-8465.

Steven J. Schaer, AICP


Manager, Planning & Zoning Office


City of West Allis


# **Lincoln Ave Corridor Rezonings**

	LIIICOIII A	C Communic	ixczoiiiig.	•
Map ID	Address	Taxkey	<b>Existing Zoning</b>	Proposed Zoning
1	11601 W Lincoln Ave - 2606-10 S 117 St	483-9999-002	RA-1, RA-3, RC	RC
2	9333 W Lincoln Ave	486-0012-001	RA-3, RC	C-2
3	2213 S 93 St	479-0775-000	C-2, RB	RB
4	2214 S 93 St	479-0802-000	C-2, RB	RB
5	2215 S 92 St	479-0796-000	C-2, RB	RB
6	9121-27 W Lincoln Ave	487-0091-000	C-2, RB	C-2
7	9105 W Lincoln Ave	487-0088-001	C-2, RB	C-2
8	8733 W Lincoln Ave	487-0011-000	C-2, RB	C-2
9	8727 W Lincoln Ave	487-0012-000	C-2, RB	C-2
10	8723 W Lincoln Ave	487-0013-000	C-2, RB	C-2
11	8717 W Lincoln Ave	487-0014-000	C-2, RB	C-2
12	87** W Lincoln Ave	487-0017-001	C-2, RB	C-2
13	2319 S 86 St	487-0023-003	C-2, RB	RB
14	2317 S 85 St	487-0028-001	C-2, RB	RB
15	8516 W Lincoln Ave	478-0493-001	C-2, RB	RC
16	2316 S 85 St	487-0003-003	C-2, RB	RB
17	8416-18 W Lincoln Ave	478-0490-000	C-2, RB	C-2
18	2237-39 S 84 St	478-0492-000	C-2, RB	C-2
19	2315 S 84 St	487-0004-001	C-2, RB	RB
20	2316 S 84 St	488-0373-001	C-2, RB	RB
21	2319-21 S 83 St	488-0352-000	C-2, RB	RB
22	2312 S 83 St	488-0345-000	C-2, RB	RB
23	2322-24 S 83 St	488-0344-001	C-2, RB	RB
24	2321 S 82 St	488-0327-000	C-2, RB	RB
25	2318-20 S 82 St	488-0242-001	C-2, RB	RB
26	2317 S 81 St	488-0261-000	C-2, RB	RB
27	2234 S 81 St	477-0614-000	C-2, RB	RB
28	2316 S 81 St	488-0218-000	C-2, RB	RB
29	2237 S 80 St	477-0610-000	C-2, RB	RB
30	2323 S 80 St	477-0836-000	C-2, RB	RB
31	2240 S 80 St	477-0595-000	C-2, RB	RB
32	2233 S 79 St	477-0591-000	C-2, RB	RB
33	2240 S 79 St	477-0579-001	C-2, RB	RB
34	2241 S 78 St	477-0576-000	C-2, RB	RB
35	2236 S 78 St	477-0557-000	C-2, RB	RB
36	2240 S 78 ST	477-0556-000	C-2, RB	RB
37	7726 W Lincoln Ave	477-0554-000	C-2, RB	RB
38	7718 W Lincoln Ave	477-0553-000	C-2, RB	RB
39	2233-35 S 77 St	477-0550-001	C-2, RB	RB
40	2317 S 77 St	488-0046-000	C-2, RB	RB
41	2232 S 77 St	477-0540-000	C-2, RB	RB
42	2316 S 77 St	488-0025-000	C-2, RB	RB
43	2255-57 S 76 St	477-0820-000	C-2, RB	RB
44	2315 S 76 St	488-0002-003	C-2, RB	C-2
45	2256 S 76 St	476-0660-000	C-2, RB	RB
46	7530 W Lincoln Ave	476-0659-000	C-2, RB	C-2

Map ID	Address	Taxkey	<b>Existing Zoning</b>	<b>Proposed Zoning</b>
47	2316 S 76 St	489-0361-001	C-2, RB	RB
48	2257 S 75 St	476-0655-000	C-2, RB	RB
49	2321 S 75 St	489-0335-000	C-2, RB	RB
50	2318 S 75 St	489-0330-000	C-2, RB	RB
51	2319 S 74 St	489-0307-000	C-2, RB	RB
52	2318 S 74 St	489-0299-000	C-2, RB	RB
53	2323 S 73 St	489-0278-000	C-2, RB	RB
54	2318 S 73 St	489-0270-002	C-2, RB	RB
55	2319 S 72 St	489-0246-000	C-2, RB	RB
EC	2307-2353 S 60 St & 6021-	100 0001 001	C 2 DD	RC
56	6023 W Lincoln Ave	490-0001-001	C-2, RB	
57	5923 W Lincoln Ave	491-0148-000	C-2, RB	C-2
58	5909 W Lincoln Ave	491-0147-000	C-2, RB	C-2
59	5330 W Lincoln Ave	474-0012-000	C-2	M-1
60	5318 W Lincoln Ave	474-0011-001	M-1, C-2	M-1
61	5300 W Lincoln Ave	474-0010-002	M-1, C-2	M-1
62	52** W Lincoln Ave	474-0010-005	C-2	M-1
63	5132-5202 W Lincoln Ave	474-0008-003	M-1, C-2	M-1
64	5000-16 W Lincoln Ave	474-0007-003	M-1, C-2	M-1








# 59-6000 Block W. LINCOLNAVE ST 58 ST 58

# 51-5300 Block





# CITY OF WEST ALLIS NOTICE OF PUBLIC HEARING

Tuesday, October 18, 2022 7:00 p.m.

Dawn and Dennis Fleury 2236 S 78 St West Allis, WI 53219

NOTICE IS HEREBY GIVEN that the Common Council of the City of West Allis will conduct a public hearing on Tuesday October 18, 2022, at 7:00 P.M., or soon thereafter in the Common Council Chambers of West Allis City Hall, 7525 W. Greenfield Avenue, West Allis, Wisconsin on the:

Ordinance to amend section 19.01, the Official West Allis Zoning Map, for certain properties along the W. Lincoln Ave. corridor in alignment with the 2040 Comprehensive Plan.

Additional project information, comments or questions or concerns can be addressed by emailing planning@westalliswi.gov or calling 414-302-8460.

You may express your opinion in writing to the <u>clerk@westalliswi.gov</u>, prior to the meeting, or in person at the public hearing at the above date, time and location.

Dated at West Allis, Wisconsin, this September 16 City Clerk PUBLISH: September 23, 2022 and September 30, 2022 O-2022-0145

#### NONDISCRIMINATION STATEMENT

The City of West Allis does not discriminate against individuals on the basis of race, color, religion, age, marital or veterans' status, sex, national origin, disability or any other legally protected status in the admission or access to, or treatment or employment in, its services, programs or activities.

#### AMERICANS WITH DISABILITIES ACT NOTICE

Upon reasonable notice, the City will furnish appropriate auxiliary aids and services, when necessary, to afford individuals with disabilities an equal opportunity to participate in and enjoy benefits of a service, program or activity provided by the City.

#### LIMITED ENGLISH PROFICIENCY STATEMENT

It is the policy of the City of West Allis to provide language access services to populations of persons with Limited English Proficiency (LEP) who are eligible to be served or likely to be directly affected by our programs. Such services will be focused on providing meaningful access to our programs, services and/or benefits



September 16, 2022

RE: Ordinance to amend section 19.01, the Official West Allis Zoning Map, for certain properties along the W. Lincoln Ave. corridor in alignment with the 2040 Comprehensive Plan

Dear property owner,

This letter is an invitation to attend the public hearing regarding rezoning properties along the Lincoln Ave corridor. Your property has been identified as a potential candidate for rezoning by the City of West Allis Common Council.

Most proposed rezonings will change a property's zoning from "split" (ex: C-2 commercial and RB residential) to the most appropriate district of the two. Properties directly along Lincoln Ave will typically be adjusted to solely a commercial district while properties that are not directly along Lincoln Ave will typically be adjusted to a residential-only district.

The proposed zoning changes are intended to:

- 1. Eliminate split zoning (where a single property is in multiple zoning districts) to avoid confusion
- 2. Align the corridor's zoning with the 2040 Comprehensive Plan and Future Land Use Map
- 3. Encourage more organized and consistent development
- 4. Guide future development towards the City's vision of a vibrant, active, commercial and residential mixed-use corridor

#### What this means for you

Zoning districts determine what uses are allowed and how a given property can be built upon. In most cases, rezoned properties will be unaffected. If rezoned, any existing uses will be allowed to continue to operate. Rezoning may impact what a property can be used for in the future and how new structures on the property can be built.

#### **Public Meeting Information**

Location: City Hall, 7525 W. Greenfield Ave.

**Date:** Tuesday, October 18

**Time:** 7:00 pm

If you have questions, please contact the Planning & Zoning office at <u>planning@westalliswi.gov</u>, or by calling Steve Schaer at (414) 302-8466 or Zac Roder at (414) 302-8465.

Steven J. Schaer, AICP

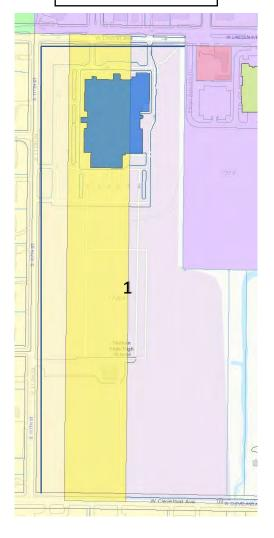
Manager, Planning & Zoning Office


City of West Allis


# **Lincoln Ave Corridor Rezonings**

11601 W Lincoln Ave - 2606-10 S 117 St	Map ID	Address	Taxkey	Existing Zoning	
2005-105 T17 ST 2 9333 W Lincoln Ave 486-0012-001 RA-3, RC C-2 3 2213 S 93 St 479-0775-000 C-2, RB RB 4 2214 S 93 St 479-0802-000 C-2, RB RB 5 2215 S 92 St 479-096-000 C-2, RB RB 6 9121-27 W Lincoln Ave 487-0091-000 C-2, RB C-2 7 9105 W Lincoln Ave 487-0091-000 C-2, RB C-2 8 8733 W Lincoln Ave 487-0011-000 C-2, RB C-2 9 8727 W Lincoln Ave 487-0012-000 C-2, RB C-2 10 8723 W Lincoln Ave 487-0013-000 C-2, RB C-2 11 8717 W Lincoln Ave 487-0013-000 C-2, RB C-2 12 87** W Lincoln Ave 487-0017-001 C-2, RB C-2 13 2319 S 86 St 487-0023-003 C-2, RB RB 14 2317 S 85 St 487-0023-003 C-2, RB RB 15 8516 W Lincoln Ave 478-0493-001 C-2, RB RB 16 2316 S 85 St 487-003-003 C-2, RB RB 17 8416-18 W Lincoln Ave 478-0490-000 C-2, RB RB 18 2237-39 S 84 St 478-0492-000 C-2, RB RB 20 2316 S 84 St 487-0024-000 C-2, RB RB 21 2319-21 S 83 St 488-0352-000 C-2, RB RB 22 2312 S 83 St 488-0352-000 C-2, RB RB 23 2322-24 S 83 St 488-0352-000 C-2, RB RB 24 2321 S 82 St 488-0327-000 C-2, RB RB 25 2318-20 S 82 St 488-0345-000 C-2, RB RB 26 2317 S 81 St 488-0344-001 C-2, RB RB 27 2234 S 81 St 488-034-000 C-2, RB RB 28 2316 S 81 St 488-034-000 C-2, RB RB 29 2237 S 80 St 488-034-000 C-2, RB RB 20 2316 S 84 St 488-034-000 C-2, RB RB 21 2319-21 S 83 St 488-034-000 C-2, RB RB 24 2321 S 82 St 488-0327-000 C-2, RB RB 25 2318-20 S 82 St 488-0327-000 C-2, RB RB 26 2317 S 81 St 488-034-000 C-2, RB RB 27 2234 S 81 St 488-034-000 C-2, RB RB 28 236 S 81 St 488-034-000 C-2, RB RB 29 2237 S 80 St 477-0614-000 C-2, RB RB 30 2232 S 80 St 477-0636-000 C-2, RB RB 31 2240 S 80 St 477-0656-000 C-2, RB RB 32 2233 S 79 St 477-0559-000 C-2, RB RB 33 2240 S 78 St 477-0559-000 C-2, RB RB 34 2241 S 78 St 477-0559-000 C-2, RB RB 35 2236 S 78 St 477-0550-001 C-2, RB RB 36 2240 S 78 ST 477-0550-000 C-2, RB RB 37 7726 W Lincoln Ave 477-0550-000 C-2, RB RB 38 7718 W Lincoln Ave 477-0550-000 C-2, RB RB 39 2233-35 S 77 St 477-0550-000 C-2, RB RB 31 2240 S 78 St 477-0550-000 C-2, RB RB 31 2240 S 76 St 477-0550-000 C-2, RB RB 31 2255-57 S 76 St 477-0560-000 C-2, RB RB 34 2255-57 S 76 St	1	11601 W Lincoln Ave -	183 0000 003		PC
3	ı	2606-10 S 117 St	403-9999-002	NA-1, NA-3, NO	NO
4         2214 S 93 St         479-0802-000         C-2, RB         RB           5         2215 S 92 St         479-0796-000         C-2, RB         C-2           6         9121-27 W Lincoln Ave         487-0091-000         C-2, RB         C-2           7         9105 W Lincoln Ave         487-0011-000         C-2, RB         C-2           8         8733 W Lincoln Ave         487-0012-000         C-2, RB         C-2           9         8727 W Lincoln Ave         487-0013-000         C-2, RB         C-2           10         8723 W Lincoln Ave         487-0013-000         C-2, RB         C-2           11         8717 W Lincoln Ave         487-0014-000         C-2, RB         C-2           12         87** W Lincoln Ave         487-0023-003         C-2, RB         C-2           13         2319 S 86 St         487-0028-001         C-2, RB         RB           14         2317 S 85 St         487-0028-001         C-2, RB         RB           15         8516 W Lincoln Ave         478-0493-001         C-2, RB         RB           17         8416-18 W Lincoln Ave         478-0492-000         C-2, RB         RB           17         8416-18 W Lincoln Ave         478-0492-000		9333 W Lincoln Ave	486-0012-001	RA-3, RC	C-2
5         2215 S 92 St         479-0796-000         C-2, RB         RB           6         9121-27 W Lincoln Ave         487-0091-000         C-2, RB         C-2           7         9105 W Lincoln Ave         487-0010-000         C-2, RB         C-2           8         8733 W Lincoln Ave         487-0011-000         C-2, RB         C-2           9         8727 W Lincoln Ave         487-0013-000         C-2, RB         C-2           10         8723 W Lincoln Ave         487-0014-000         C-2, RB         C-2           11         8717 W Lincoln Ave         487-0014-000         C-2, RB         C-2           12         87** W Lincoln Ave         487-0023-003         C-2, RB         C-2           13         2319 S 86 St         487-0028-001         C-2, RB         RB           14         2317 S 85 St         487-0028-001         C-2, RB         RB           15         8516 W Lincoln Ave         478-0493-001         C-2, RB         RC           16         2316 S 85 St         487-0003-003         C-2, RB         RB           17         8416-18 W Lincoln Ave         478-0490-000         C-2, RB         C-2           18         22315 S 84 St         487-0001-000         C-2, RB	3	2213 S 93 St	479-0775-000	C-2, RB	RB
6 9121-27 W Lincoln Ave 487-0091-000 C-2, RB C-2 7 9105 W Lincoln Ave 487-0088-001 C-2, RB C-2 8 8733 W Lincoln Ave 487-0011-000 C-2, RB C-2 9 8727 W Lincoln Ave 487-0012-000 C-2, RB C-2 10 8723 W Lincoln Ave 487-0013-000 C-2, RB C-2 11 8717 W Lincoln Ave 487-0013-000 C-2, RB C-2 12 87** W Lincoln Ave 487-0017-001 C-2, RB C-2 13 2319 S 86 St 487-0023-003 C-2, RB RB 14 2317 S 85 St 487-0023-003 C-2, RB RB 15 8516 W Lincoln Ave 478-0493-001 C-2, RB RB 16 2316 S 85 St 487-003-003 C-2, RB RB 17 8416-18 W Lincoln Ave 478-0493-001 C-2, RB RB 17 8416-18 W Lincoln Ave 478-0490-000 C-2, RB RB 18 2237-39 S 84 St 478-0492-000 C-2, RB RB 20 2316 S 84 St 488-0373-001 C-2, RB RB 21 2319-21 S 83 St 488-0345-000 C-2, RB RB 22 2312 S 83 St 488-0345-000 C-2, RB RB 23 2322-24 S 83 St 488-0345-000 C-2, RB RB 24 2321 S 82 St 488-0344-001 C-2, RB RB 25 2318-20 S 82 St 488-0344-001 C-2, RB RB 26 2317 S 81 St 488-0241-000 C-2, RB RB 27 2234 S 81 St 488-0261-000 C-2, RB RB 28 2316 S 81 St 488-0261-000 C-2, RB RB 29 2237 S 80 St 477-0614-000 C-2, RB RB 29 2237 S 80 St 477-0636-000 C-2, RB RB 30 2323 S 80 St 477-0836-000 C-2, RB RB 31 2240 S 80 St 477-0836-000 C-2, RB RB 32 2233 S 79 St 477-0536-000 C-2, RB RB 33 2240 S 79 St 477-0556-000 C-2, RB RB 34 2241 S 78 St 477-0556-000 C-2, RB RB 35 2236 S 78 St 477-0556-000 C-2, RB RB 36 2240 S 79 St 477-0556-000 C-2, RB RB 37 7726 W Lincoln Ave 477-0554-000 C-2, RB RB 38 7718 W Lincoln Ave 477-0554-000 C-2, RB RB 39 2233-35 S 77 St 477-0550-001 C-2, RB RB 40 2315 S 76 St 477-0560-000 C-2, RB RB 41 2232 S 77 St 477-0560-000 C-2, RB RB 42 2316 S 77 St 488-0025-000 C-2, RB RB 43 2255-57 S 76 St 477-0560-000 C-2, RB RB 44 2315 S 76 St 477-0600-000 C-2, RB RB 45 256 S 76 St 477-0600-000 C-2, RB RB 46 2315 S 76 St 477-0600-000 C-2, RB RB 47 25266 S 76 St 477-0600-000 C-2, RB RB		2214 S 93 St	479-0802-000	C-2, RB	RB
7 9105 W Lincoln Ave 487-0088-001 C-2, RB C-2 8 8733 W Lincoln Ave 487-0011-000 C-2, RB C-2 9 8727 W Lincoln Ave 487-0013-000 C-2, RB C-2 10 8723 W Lincoln Ave 487-0013-000 C-2, RB C-2 11 8717 W Lincoln Ave 487-0013-000 C-2, RB C-2 12 87** W Lincoln Ave 487-0014-000 C-2, RB C-2 13 2319 S 86 St 487-0023-003 C-2, RB RB 14 2317 S 85 St 487-0028-001 C-2, RB RB 15 8516 W Lincoln Ave 478-0493-001 C-2, RB RB 16 2316 S 85 St 487-00208-001 C-2, RB RB 17 8416-18 W Lincoln Ave 478-0490-000 C-2, RB RB 18 2237-39 S 84 St 478-0490-000 C-2, RB RB 19 2315 S 84 St 487-0004-001 C-2, RB RB 20 2316 S 84 St 488-0373-001 C-2, RB RB 21 2319-21 S 83 St 488-0352-000 C-2, RB RB 22 2312 S 83 St 488-0352-000 C-2, RB RB 23 2322-24 S 83 St 488-0344-001 C-2, RB RB 24 2321 S 82 St 488-0344-001 C-2, RB RB 25 2318-20 S 82 St 488-0344-001 C-2, RB RB 26 2317 S 81 St 488-0344-001 C-2, RB RB 27 2234 S 81 St 488-0344-001 C-2, RB RB 28 23 2322-24 S 83 St 488-03404-001 C-2, RB RB 29 2312 S 82 St 488-0342-000 C-2, RB RB 20 2316 S 82 St 488-03404-001 C-2, RB RB 21 2319-21 S 83 St 488-0240-001 C-2, RB RB 22 2312 S 83 St 488-0344-001 C-2, RB RB 23 2322-24 S 83 St 488-0344-001 C-2, RB RB 24 2321 S 82 St 488-0344-001 C-2, RB RB 25 2318-20 S 82 St 488-0240-001 C-2, RB RB 26 2317 S 81 St 488-0240-001 C-2, RB RB 27 2234 S 81 St 488-0240-000 C-2, RB RB 28 2316 S 81 St 488-0240-000 C-2, RB RB 30 2323 S 80 St 477-0614-000 C-2, RB RB 31 2240 S 80 St 477-0595-000 C-2, RB RB 32 2233 S 80 St 477-0595-000 C-2, RB RB 33 2240 S 79 St 477-0595-000 C-2, RB RB 34 2241 S 78 St 477-0557-000 C-2, RB RB 35 2236 S 78 St 477-0557-000 C-2, RB RB 36 2240 S 78 ST 477-0556-000 C-2, RB RB 37 7726 W Lincoln Ave 477-0553-000 C-2, RB RB 38 7718 W Lincoln Ave 477-0550-000 C-2, RB RB 39 2233 S 80 St 477-0550-000 C-2, RB RB 40 2315 S 76 St 476-0660-000 C-2, RB RB 41 2232 S 77 St 488-0025-000 C-2, RB RB 42 2316 S 77 St 488-0025-000 C-2, RB RB 43 2255-57 S 76 St 476-0660-000 C-2, RB RB 44 2315 S 76 St 476-0660-000 C-2, RB RB	5	2215 S 92 St	479-0796-000	C-2, RB	RB
8 8733 W Lincoln Ave 487-0011-000 C-2, RB C-2 9 8727 W Lincoln Ave 487-0012-000 C-2, RB C-2 10 8723 W Lincoln Ave 487-0013-000 C-2, RB C-2 11 8717 W Lincoln Ave 487-0014-000 C-2, RB C-2 12 87** W Lincoln Ave 487-0014-001 C-2, RB C-2 13 2319 S 86 St 487-0028-003 C-2, RB RB 14 2317 S 85 St 487-0028-001 C-2, RB RB 15 8516 W Lincoln Ave 478-0493-001 C-2, RB RB 16 2316 S 85 St 487-0028-001 C-2, RB RB 17 8416-18 W Lincoln Ave 478-0493-001 C-2, RB RB 18 C-2 19 2315 S 84 St 487-0003-003 C-2, RB RB 19 2315 S 84 St 487-0004-000 C-2, RB C-2 19 2315 S 84 St 488-0492-000 C-2, RB RB 20 2316 S 84 St 488-0345-000 C-2, RB RB 21 2319-21 S 83 St 488-0345-000 C-2, RB RB 22 2312 S 83 St 488-0344-001 C-2, RB RB 23 2322-24 S 83 St 488-0344-001 C-2, RB RB 24 2321 S 82 St 488-0345-000 C-2, RB RB 25 2318-20 S 82 St 488-0342-000 C-2, RB RB 26 2317 S 81 St 488-0261-000 C-2, RB RB 27 2234 S 81 St 488-0261-000 C-2, RB RB 28 23 18 S 81 St 488-0261-000 C-2, RB RB 29 2237 S 80 St 477-0614-000 C-2, RB RB 30 2323 S 80 St 477-0614-000 C-2, RB RB 31 2240 S 80 St 477-0614-000 C-2, RB RB 32 2233 S 80 St 477-0614-000 C-2, RB RB 33 22240 S 79 St 477-0595-000 C-2, RB RB 34 2241 S 78 St 477-0595-000 C-2, RB RB 35 2236 S 78 St 477-0596-000 C-2, RB RB 36 2240 S 78 ST 477-0559-000 C-2, RB RB 37 7726 W Lincoln Ave 477-0556-000 C-2, RB RB 38 7718 W Lincoln Ave 477-0556-000 C-2, RB RB 39 2233-3 S 87 St 477-0556-000 C-2, RB RB 30 2233 S 77 St 477-0556-000 C-2, RB RB 31 2240 S 78 ST 477-0556-000 C-2, RB RB 32 2231 S 77 St 488-0025-000 C-2, RB RB 34 2241 S 78 St 477-0556-000 C-2, RB RB 35 2236 S 77 St 477-0550-000 C-2, RB RB 36 2236 S 77 St 477-0550-000 C-2, RB RB 37 7726 W Lincoln Ave 477-0550-000 C-2, RB RB 38 7718 W Lincoln Ave 477-0550-000 C-2, RB RB 44 2315 S 76 St 477-0640-000 C-2, RB RB 45 2255-57 S 76 St 477-0660-000 C-2, RB RB 46 2255-57 S 76 St 477-0660-000 C-2, RB RB 47 2255-57 S 76 St 477-0560-000 C-2, RB RB 48 2255-57 S 76 St 478-0020-000 C-2, RB RB 48 2255-57 S 76 St 476-0660-000 C-2, RB RB	6	9121-27 W Lincoln Ave	487-0091-000	C-2, RB	C-2
9 8727 W Lincoln Ave 487-0012-000 C-2, RB C-2 10 8723 W Lincoln Ave 487-0013-000 C-2, RB C-2 11 8717 W Lincoln Ave 487-0014-000 C-2, RB C-2 12 87** W Lincoln Ave 487-0017-001 C-2, RB C-2 13 2319 S 86 St 487-0023-003 C-2, RB RB 14 2317 S 85 St 487-0023-001 C-2, RB RB 15 8516 W Lincoln Ave 478-0493-001 C-2, RB RB 16 2316 S 85 St 487-0003-003 C-2, RB RB 17 8416-18 W Lincoln Ave 478-0493-001 C-2, RB RB 17 8416-18 W Lincoln Ave 478-0490-000 C-2, RB RB 19 2315 S 84 St 487-0004-001 C-2, RB RB 20 2316 S 84 St 488-0373-001 C-2, RB RB 21 2319-21 S 83 St 488-0352-000 C-2, RB RB 22 2312 S 83 St 488-0352-000 C-2, RB RB 23 2322-24 S 83 St 488-0352-000 C-2, RB RB 24 2321 S 82 St 488-0352-000 C-2, RB RB 25 2318-20 S 82 St 488-0327-000 C-2, RB RB 26 2317 S 81 St 488-0327-000 C-2, RB RB 27 2234 S 81 St 488-0327-000 C-2, RB RB 28 2318-20 S 82 St 488-0242-001 C-2, RB RB 29 2237 S 80 St 488-0242-001 C-2, RB RB 20 2316 S 81 St 488-0242-001 C-2, RB RB 21 2319-21 S 83 St 488-0242-001 C-2, RB RB 22 2312 S 83 St 488-0242-001 C-2, RB RB 23 2322-34 S 81 St 488-0240-000 C-2, RB RB 24 2321 S 81 St 488-0240-000 C-2, RB RB 25 2318-20 S 82 St 488-0240-000 C-2, RB RB 26 2317 S 81 St 488-0261-000 C-2, RB RB 27 2234 S 81 St 488-0261-000 C-2, RB RB 28 2316 S 81 St 488-0261-000 C-2, RB RB 29 2237 S 80 St 477-0610-000 C-2, RB RB 30 2323 S 80 St 477-0610-000 C-2, RB RB 31 2240 S 80 St 477-0690-000 C-2, RB RB 32 2223 S 79 St 477-0690-000 C-2, RB RB 33 2240 S 79 St 477-0590-000 C-2, RB RB 34 2241 S 78 St 477-0590-000 C-2, RB RB 35 2236 S 78 St 477-0590-000 C-2, RB RB 36 2240 S 79 St 477-0590-000 C-2, RB RB 37 7726 W Lincoln Ave 477-0550-000 C-2, RB RB 39 2233-S5 S 77 St 477-0550-000 C-2, RB RB 40 2315 S 76 St 478-0600-000 C-2, RB RB 41 2232 S 77 St 477-0560-000 C-2, RB RB 42 2316 S 77 St 477-0560-000 C-2, RB RB 43 2255-57 S 76 St 477-0600-000 C-2, RB RB 44 2315 S 76 St 478-0600-000 C-2, RB RB 44 2315 S 76 St 478-0600-000 C-2, RB RB 45 2256 S 76 St 476-0600-000 C-2, RB RB	7	9105 W Lincoln Ave	487-0088-001	C-2, RB	C-2
10 8723 W Lincoln Ave 487-0013-000 C-2, RB C-2 11 8717 W Lincoln Ave 487-0014-000 C-2, RB C-2 12 87** W Lincoln Ave 487-0017-001 C-2, RB C-2 13 2319 S 86 St 487-0023-003 C-2, RB RB 14 2317 S 85 St 487-0028-001 C-2, RB RB 15 8516 W Lincoln Ave 478-0493-001 C-2, RB RB 16 2316 S 85 St 487-003-003 C-2, RB RB 17 8416-18 W Lincoln Ave 478-0493-001 C-2, RB RB 17 8416-18 W Lincoln Ave 478-0493-000 C-2, RB C-2 18 2237-39 S 84 St 487-0004-000 C-2, RB RB 20 2316 S 84 St 487-0004-001 C-2, RB RB 21 2319-21 S 83 St 488-0352-000 C-2, RB RB 22 2312 S 83 St 488-0352-000 C-2, RB RB 23 2322-24 S 83 St 488-0345-000 C-2, RB RB 24 2321 S 82 St 488-0345-000 C-2, RB RB 25 2318-20 S 82 St 488-0345-000 C-2, RB RB 26 2317 S 81 St 488-0345-000 C-2, RB RB 27 2234 S 81 St 488-034001 C-2, RB RB 28 2316 S 81 St 488-0242-001 C-2, RB RB 29 2237 S 80 St 488-0242-001 C-2, RB RB 20 2316 S 84 St 488-0345-000 C-2, RB RB 21 2339-21 S 83 St 488-0345-000 C-2, RB RB 22 2318-20 S 82 St 488-0242-001 C-2, RB RB 23 2322-24 S 83 St 488-0242-001 C-2, RB RB 24 2321 S 83 St 488-0240-000 C-2, RB RB 25 2318-20 S 82 St 488-0240-000 C-2, RB RB 26 2317 S 81 St 488-0240-000 C-2, RB RB 27 2234 S 81 St 477-0614-000 C-2, RB RB 28 2316 S 81 St 488-0261-000 C-2, RB RB 30 2323 S 80 St 477-0610-000 C-2, RB RB 31 2240 S 80 St 477-0610-000 C-2, RB RB 32 2233 S 79 St 477-0610-000 C-2, RB RB 33 2240 S 79 St 477-06595-000 C-2, RB RB 34 2241 S 78 St 477-0595-000 C-2, RB RB 35 2236 S 78 St 477-0595-000 C-2, RB RB 36 2240 S 79 St 477-0595-000 C-2, RB RB 37 7726 W Lincoln Ave 477-0556-000 C-2, RB RB 39 2233-35 S 77 St 477-0556-000 C-2, RB RB 30 2233-35 S 77 St 477-0556-000 C-2, RB RB 31 7718 W Lincoln Ave 477-0556-000 C-2, RB RB 34 2241 S 78 St 477-0556-000 C-2, RB RB 35 2236 S 76 St 477-0550-000 C-2, RB RB 36 2240 S 78 ST 477-0556-000 C-2, RB RB 37 7726 W Lincoln Ave 477-0556-000 C-2, RB RB 38 7718 W Lincoln Ave 477-0556-000 C-2, RB RB 39 2233-35 S 77 St 477-0560-000 C-2, RB RB 40 2317 S 77 St 488-0002-000 C-2, RB RB 41 2232 S 77 St 478-0000 C-2, RB RB 42 2236 S 76 St 478-00000 C-2	8	8733 W Lincoln Ave	487-0011-000	C-2, RB	C-2
11         8717 W Lincoln Ave         487-0014-000         C-2, RB         C-2           12         87** W Lincoln Ave         487-0017-001         C-2, RB         C-2           13         2319 S 86 St         487-0023-003         C-2, RB         RB           14         2317 S 85 St         487-0028-001         C-2, RB         RB           15         8516 W Lincoln Ave         478-0493-001         C-2, RB         RC           16         2316 S 85 St         487-0003-003         C-2, RB         RB           17         8416-18 W Lincoln Ave         478-0492-000         C-2, RB         C-2           18         2237-39 S 84 St         478-0492-000         C-2, RB         C-2           19         2315 S 84 St         487-0004-001         C-2, RB         RB           20         2316 S 84 St         488-0373-001         C-2, RB         RB           21         2319-21 S 83 St         488-0352-000         C-2, RB         RB           22         2312 S 83 St         488-0345-000         C-2, RB         RB           23         2322-24 S 83 St         488-0327-000         C-2, RB         RB           24         2321 S 82 St         488-0241-001         C-2, RB         RB <td>9</td> <td>8727 W Lincoln Ave</td> <td>487-0012-000</td> <td>C-2, RB</td> <td>C-2</td>	9	8727 W Lincoln Ave	487-0012-000	C-2, RB	C-2
12 87** W Lincoln Ave 487-0017-001 C-2, RB RB RB   13 2319 S 86 St 487-0023-003 C-2, RB RB   14 2317 S 85 St 487-0028-001 C-2, RB RB   15 8516 W Lincoln Ave 478-0493-001 C-2, RB RB   16 2316 S 85 St 487-0003-003 C-2, RB RB   17 8416-18 W Lincoln Ave 478-0490-000 C-2, RB C-2   18 2237-39 S 84 St 478-0492-000 C-2, RB C-2   19 2315 S 84 St 487-0004-001 C-2, RB RB   20 2316 S 84 St 487-0004-001 C-2, RB RB   20 2316 S 84 St 488-0373-001 C-2, RB RB   21 2319-21 S 83 St 488-0352-000 C-2, RB RB   22 2312 S 83 St 488-0345-000 C-2, RB RB   23 2322-24 S 83 St 488-0344-001 C-2, RB RB   24 2321 S 82 St 488-0344-001 C-2, RB RB   25 2318-20 S 82 St 488-0242-001 C-2, RB RB   26 2317 S 81 St 488-0242-001 C-2, RB RB   27 2234 S 81 St 488-0261-000 C-2, RB RB   28 2316 S 81 St 488-0261-000 C-2, RB RB   29 2237 S 80 St 477-0614-000 C-2, RB RB   29 2237 S 80 St 477-0614-000 C-2, RB RB   30 2323 S 80 St 477-0595-000 C-2, RB RB   31 2240 S 80 St 477-0595-000 C-2, RB RB   32 2233 S 79 St 477-0596-000 C-2, RB RB   33 2240 S 79 St 477-0576-000 C-2, RB RB   34 2241 S 78 St 477-0576-000 C-2, RB RB   35 2236 S 78 St 477-0579-001 C-2, RB RB   36 2240 S 78 ST 477-0576-000 C-2, RB RB   37 7726 W Lincoln Ave 477-0554-000 C-2, RB RB   38 7718 W Lincoln Ave 477-0553-000 C-2, RB RB   39 2233-35 S 77 St 477-0550-000 C-2, RB RB   40 22315 S 77 St 488-0025-000 C-2, RB RB   41 2232 S 77 St 488-0025-000 C-2, RB RB   42 2316 S 78 St 477-0550-001 C-2, RB RB   43 2255-57 S 76 St 477-0550-000 C-2, RB RB   44 2316 S 77 St 488-0025-000 C-2, RB RB   45 2256 S 76 St 476-0660-000 C-2, RB RB   46 2256 S 76 St 476-0660-000 C-2, RB RB   47 2256 S 76 St 476-0660-000 C-2, RB RB   48 2256 S 76 St 476-0660-000 C-2, RB RB   48 2256 S 76 St 476-0660-000 C-2, RB RB   48 2255-57 S 76 St 477-05000 C-2, RB RB   48 2255-57 S 76 St 477-05000 C-2, RB RB   48 2255-57 S 76 St 477-05000 C-2, RB RB   48 2255-57 S 76 St 477-05000 C-2, RB RB   48 2255-57 S 76 St 477-05000 C-2, RB RB   48 2255-57 S 76 St 477-05000 C-2, RB RB   48 2255-57 S 76 St 477-05000 C-2, RB RB   48 2255-57 S 76	10	8723 W Lincoln Ave	487-0013-000	C-2, RB	C-2
13	11	8717 W Lincoln Ave	487-0014-000	C-2, RB	C-2
14       2317 S 85 St       487-0028-001       C-2, RB       RB         15       8516 W Lincoln Ave       478-0493-001       C-2, RB       RC         16       2316 S 85 St       487-0003-003       C-2, RB       RB         17       8416-18 W Lincoln Ave       478-0490-000       C-2, RB       C-2         18       2237-39 S 84 St       478-0492-000       C-2, RB       C-2         19       2315 S 84 St       487-0004-001       C-2, RB       RB         20       2316 S 84 St       488-0352-000       C-2, RB       RB         21       2319-21 S 83 St       488-0345-000       C-2, RB       RB         22       2312 S 83 St       488-0345-000       C-2, RB       RB         23       2322-24 S 83 St       488-0344-001       C-2, RB       RB         24       2321 S 82 St       488-0327-000       C-2, RB       RB         25       2318-20 S 82 St       488-0261-000       C-2, RB       RB         26       2317 S 81 St       488-0218-000       C-2, RB       RB         27       2234 S 81 St       477-0614-000       C-2, RB       RB         28       2316 S 81 St       477-05900       C-2, RB       RB <td>12</td> <td>87** W Lincoln Ave</td> <td>487-0017-001</td> <td>C-2, RB</td> <td>C-2</td>	12	87** W Lincoln Ave	487-0017-001	C-2, RB	C-2
15         8516 W Lincoln Ave         478-0493-001         C-2, RB         RB           16         2316 S 85 St         487-0003-003         C-2, RB         RB           17         8416-18 W Lincoln Ave         478-0490-000         C-2, RB         C-2           18         2237-39 S 84 St         478-0492-000         C-2, RB         C-2           19         2315 S 84 St         487-0004-001         C-2, RB         RB           20         2316 S 84 St         488-0373-001         C-2, RB         RB           21         2319-21 S 83 St         488-0352-000         C-2, RB         RB           21         2319-21 S 83 St         488-0345-000         C-2, RB         RB           23         2322-24 S 83 St         488-0344-001         C-2, RB         RB           23         2322-24 S 83 St         488-0344-001         C-2, RB         RB           24         2321 S 82 St         488-0341-000         C-2, RB         RB           25         2318-20 S 82 St         488-0241-000         C-2, RB         RB           26         2317 S 81 St         477-0614-000         C-2, RB         RB           27         2234 S 80 St         477-05900         C-2, RB         RB </td <td>13</td> <td>2319 S 86 St</td> <td>487-0023-003</td> <td>C-2, RB</td> <td>RB</td>	13	2319 S 86 St	487-0023-003	C-2, RB	RB
16       2316 S 85 St       487-0003-003       C-2, RB       RB         17       8416-18 W Lincoln Ave       478-0490-000       C-2, RB       C-2         18       2237-39 S 84 St       478-0492-000       C-2, RB       C-2         19       2315 S 84 St       487-0004-001       C-2, RB       RB         20       2316 S 84 St       488-0373-001       C-2, RB       RB         21       2319-21 S 83 St       488-0352-000       C-2, RB       RB         22       2312 S 83 St       488-0345-000       C-2, RB       RB         23       2322-24 S 83 St       488-0344-001       C-2, RB       RB         24       2321 S 82 St       488-0344-001       C-2, RB       RB         25       2318-20 S 82 St       488-0242-001       C-2, RB       RB         26       2317 S 81 St       488-0218-000       C-2, RB       RB         27       2234 S 81 St       488-0218-000       C-2, RB       RB         28       2316 S 81 St       477-0614-000       C-2, RB       RB         30       2323 S 80 St       477-0595-000       C-2, RB       RB         31       2240 S 79 St       477-0599-001       C-2, RB       RB	14	2317 S 85 St	487-0028-001	C-2, RB	RB
17       8416-18 W Lincoln Ave       478-0490-000       C-2, RB       C-2         18       2237-39 S 84 St       478-0492-000       C-2, RB       C-2         19       2315 S 84 St       487-0004-001       C-2, RB       RB         20       2316 S 84 St       488-0373-001       C-2, RB       RB         21       2319-21 S 83 St       488-0352-000       C-2, RB       RB         22       2312 S 83 St       488-0345-000       C-2, RB       RB         23       2322-24 S 83 St       488-0345-000       C-2, RB       RB         24       2321 S 82 St       488-0327-000       C-2, RB       RB         25       2318-20 S 82 St       488-0221-000       C-2, RB       RB         26       2317 S 81 St       488-0221-000       C-2, RB       RB         27       2234 S 81 St       477-0614-000       C-2, RB       RB         28       2316 S 81 St       477-0510-000       C-2, RB       RB         30       2323 S 80 St       477-0595-000       C-2, RB       RB         31       2240 S 80 St       477-0595-000       C-2, RB       RB         32       2233 S 79 St       477-0570-000       C-2, RB       RB	15	8516 W Lincoln Ave	478-0493-001	C-2, RB	RC
18       2237-39 S 84 St       478-0492-000       C-2, RB       C-2         19       2315 S 84 St       487-0004-001       C-2, RB       RB         20       2316 S 84 St       488-0373-001       C-2, RB       RB         21       2319-21 S 83 St       488-0352-000       C-2, RB       RB         22       2312 S 83 St       488-0345-000       C-2, RB       RB         23       2322-24 S 83 St       488-0344-001       C-2, RB       RB         24       2321 S 82 St       488-0327-000       C-2, RB       RB         25       2318-20 S 82 St       488-0327-000       C-2, RB       RB         26       2317 S 81 St       488-0242-001       C-2, RB       RB         27       2234 S 81 St       488-0261-000       C-2, RB       RB         28       2316 S 81 St       488-0218-000       C-2, RB       RB         29       2237 S 80 St       477-0614-000       C-2, RB       RB         30       2323 S 80 St       477-0595-000       C-2, RB       RB         31       2240 S 80 St       477-0595-000       C-2, RB       RB         32       2233 S 79 St       477-0579-001       C-2, RB       RB	16	2316 S 85 St	487-0003-003	C-2, RB	RB
18       2237-39 S 84 St       478-0492-000       C-2, RB       C-2         19       2315 S 84 St       487-0004-001       C-2, RB       RB         20       2316 S 84 St       488-0373-001       C-2, RB       RB         21       2319-21 S 83 St       488-0352-000       C-2, RB       RB         22       2312 S 83 St       488-0345-000       C-2, RB       RB         23       2322-24 S 83 St       488-0347-000       C-2, RB       RB         24       2321 S 82 St       488-0327-000       C-2, RB       RB         25       2318-20 S 82 St       488-0242-001       C-2, RB       RB         26       2317 S 81 St       488-0261-000       C-2, RB       RB         27       2234 S 81 St       488-0218-000       C-2, RB       RB         28       2316 S 81 St       488-0218-000       C-2, RB       RB         29       2237 S 80 St       477-0610-000       C-2, RB       RB         30       2323 S 80 St       477-0595-000       C-2, RB       RB         31       2240 S 80 St       477-0595-000       C-2, RB       RB         32       2233 S 79 St       477-0576-000       C-2, RB       RB	17	8416-18 W Lincoln Ave	478-0490-000	C-2, RB	C-2
20	18	2237-39 S 84 St	478-0492-000		C-2
21	19	2315 S 84 St	487-0004-001	C-2, RB	RB
22       2312 S 83 St       488-0345-000       C-2, RB       RB         23       2322-24 S 83 St       488-0344-001       C-2, RB       RB         24       2321 S 82 St       488-0327-000       C-2, RB       RB         25       2318-20 S 82 St       488-0242-001       C-2, RB       RB         26       2317 S 81 St       488-0242-000       C-2, RB       RB         27       2234 S 81 St       477-0614-000       C-2, RB       RB         28       2316 S 81 St       488-0218-000       C-2, RB       RB         29       2237 S 80 St       477-0610-000       C-2, RB       RB         30       2323 S 80 St       477-0836-000       C-2, RB       RB         31       2240 S 80 St       477-0595-000       C-2, RB       RB         32       2233 S 79 St       477-0591-000       C-2, RB       RB         33       2240 S 79 St       477-0579-001       C-2, RB       RB         34       2241 S 78 St       477-0557-000       C-2, RB       RB         35       2236 S 78 St       477-0556-000       C-2, RB       RB         36       2240 S 78 ST       477-0550-001       C-2, RB       RB <td< td=""><td>20</td><td>2316 S 84 St</td><td>488-0373-001</td><td>C-2, RB</td><td>RB</td></td<>	20	2316 S 84 St	488-0373-001	C-2, RB	RB
23       2322-24 S 83 St       488-0344-001       C-2, RB       RB         24       2321 S 82 St       488-0327-000       C-2, RB       RB         25       2318-20 S 82 St       488-0242-001       C-2, RB       RB         26       2317 S 81 St       488-0261-000       C-2, RB       RB         27       2234 S 81 St       477-0614-000       C-2, RB       RB         28       2316 S 81 St       488-0218-000       C-2, RB       RB         29       2237 S 80 St       477-0610-000       C-2, RB       RB         30       2323 S 80 St       477-0595-000       C-2, RB       RB         31       2240 S 80 St       477-0595-000       C-2, RB       RB         32       2233 S 79 St       477-0591-000       C-2, RB       RB         33       2240 S 79 St       477-0579-001       C-2, RB       RB         34       2241 S 78 St       477-0576-000       C-2, RB       RB         35       2236 S 78 St       477-0556-000       C-2, RB       RB         36       2240 S 77 St       477-0550-001       C-2, RB       RB         37       7726 W Lincoln Ave       477-0550-001       C-2, RB       RB	21	2319-21 S 83 St	488-0352-000	C-2, RB	RB
24       2321 S 82 St       488-0327-000       C-2, RB       RB         25       2318-20 S 82 St       488-0242-001       C-2, RB       RB         26       2317 S 81 St       488-0261-000       C-2, RB       RB         27       2234 S 81 St       477-0614-000       C-2, RB       RB         28       2316 S 81 St       488-0218-000       C-2, RB       RB         29       2237 S 80 St       477-0610-000       C-2, RB       RB         30       2323 S 80 St       477-0595-000       C-2, RB       RB         31       2240 S 80 St       477-0595-000       C-2, RB       RB         32       2233 S 79 St       477-0591-000       C-2, RB       RB         33       2240 S 79 St       477-0576-000       C-2, RB       RB         34       2241 S 78 St       477-0576-000       C-2, RB       RB         35       2236 S 78 St       477-0556-000       C-2, RB       RB         36       2240 S 78 ST       477-0554-000       C-2, RB       RB         37       7726 W Lincoln Ave       477-0550-001       C-2, RB       RB         39       2233-35 S 77 St       477-0550-001       C-2, RB       RB	22	2312 S 83 St	488-0345-000	C-2, RB	RB
25       2318-20 S 82 St       488-0242-001       C-2, RB       RB         26       2317 S 81 St       488-0261-000       C-2, RB       RB         27       2234 S 81 St       477-0614-000       C-2, RB       RB         28       2316 S 81 St       488-0218-000       C-2, RB       RB         29       2237 S 80 St       477-0610-000       C-2, RB       RB         30       2323 S 80 St       477-0836-000       C-2, RB       RB         31       2240 S 80 St       477-0595-000       C-2, RB       RB         32       2233 S 79 St       477-0591-000       C-2, RB       RB         33       2240 S 79 St       477-0579-001       C-2, RB       RB         34       2241 S 78 St       477-0576-000       C-2, RB       RB         35       2236 S 78 St       477-0557-000       C-2, RB       RB         36       2240 S 78 ST       477-0554-000       C-2, RB       RB         37       7726 W Lincoln Ave       477-0553-000       C-2, RB       RB         39       2233-35 S 77 St       477-0550-001       C-2, RB       RB         40       2317 S 77 St       488-0046-000       C-2, RB       RB	23	2322-24 S 83 St	488-0344-001	C-2, RB	RB
26       2317 S 81 St       488-0261-000       C-2, RB       RB         27       2234 S 81 St       477-0614-000       C-2, RB       RB         28       2316 S 81 St       488-0218-000       C-2, RB       RB         29       2237 S 80 St       477-0610-000       C-2, RB       RB         30       2323 S 80 St       477-0836-000       C-2, RB       RB         31       2240 S 80 St       477-0595-000       C-2, RB       RB         32       2233 S 79 St       477-0591-000       C-2, RB       RB         33       2240 S 79 St       477-0579-001       C-2, RB       RB         34       2241 S 78 St       477-0576-000       C-2, RB       RB         35       2236 S 78 St       477-0557-000       C-2, RB       RB         36       2240 S 78 ST       477-0556-000       C-2, RB       RB         37       7726 W Lincoln Ave       477-0554-000       C-2, RB       RB         38       7718 W Lincoln Ave       477-0550-001       C-2, RB       RB         40       2317 S 77 St       488-0046-000       C-2, RB       RB         41       2232 S 77 St       477-0540-000       C-2, RB       RB	24	2321 S 82 St	488-0327-000	C-2, RB	RB
27       2234 S 81 St       477-0614-000       C-2, RB       RB         28       2316 S 81 St       488-0218-000       C-2, RB       RB         29       2237 S 80 St       477-0610-000       C-2, RB       RB         30       2323 S 80 St       477-0836-000       C-2, RB       RB         31       2240 S 80 St       477-0595-000       C-2, RB       RB         32       2233 S 79 St       477-0591-000       C-2, RB       RB         33       2240 S 79 St       477-0579-001       C-2, RB       RB         34       2241 S 78 St       477-0576-000       C-2, RB       RB         35       2236 S 78 St       477-0557-000       C-2, RB       RB         36       2240 S 78 ST       477-0556-000       C-2, RB       RB         37       7726 W Lincoln Ave       477-0554-000       C-2, RB       RB         38       7718 W Lincoln Ave       477-0550-001       C-2, RB       RB         40       2317 S 77 St       488-0046-000       C-2, RB       RB         41       2232 S 77 St       477-0540-000       C-2, RB       RB         42       2316 S 77 St       488-0025-000       C-2, RB       RB	25	2318-20 S 82 St	488-0242-001	C-2, RB	RB
28       2316 S 81 St       488-0218-000       C-2, RB       RB         29       2237 S 80 St       477-0610-000       C-2, RB       RB         30       2323 S 80 St       477-0836-000       C-2, RB       RB         31       2240 S 80 St       477-0595-000       C-2, RB       RB         32       2233 S 79 St       477-0591-000       C-2, RB       RB         33       2240 S 79 St       477-0579-001       C-2, RB       RB         34       2241 S 78 St       477-0576-000       C-2, RB       RB         35       2236 S 78 St       477-0557-000       C-2, RB       RB         36       2240 S 78 ST       477-0556-000       C-2, RB       RB         37       7726 W Lincoln Ave       477-0554-000       C-2, RB       RB         38       7718 W Lincoln Ave       477-0553-000       C-2, RB       RB         39       2233-35 S 77 St       477-0550-001       C-2, RB       RB         40       2317 S 77 St       488-0046-000       C-2, RB       RB         41       2232 S 77 St       477-0540-000       C-2, RB       RB         42       2316 S 77 St       488-0025-000       C-2, RB       RB	26	2317 S 81 St	488-0261-000	C-2, RB	RB
29       2237 S 80 St       477-0610-000       C-2, RB       RB         30       2323 S 80 St       477-0836-000       C-2, RB       RB         31       2240 S 80 St       477-0595-000       C-2, RB       RB         32       2233 S 79 St       477-0591-000       C-2, RB       RB         33       2240 S 79 St       477-0579-001       C-2, RB       RB         34       2241 S 78 St       477-0576-000       C-2, RB       RB         35       2236 S 78 St       477-0557-000       C-2, RB       RB         36       2240 S 78 ST       477-0556-000       C-2, RB       RB         37       7726 W Lincoln Ave       477-0554-000       C-2, RB       RB         38       7718 W Lincoln Ave       477-0550-001       C-2, RB       RB         40       2317 S 77 St       488-0046-000       C-2, RB       RB         41       2232 S 77 St       477-0540-000       C-2, RB       RB         42       2316 S 77 St       488-0025-000       C-2, RB       RB         43       2255-57 S 76 St       477-0820-000       C-2, RB       RB         44       2315 S 76 St       476-0660-000       C-2, RB       RB <td>27</td> <td>2234 S 81 St</td> <td>477-0614-000</td> <td>C-2, RB</td> <td>RB</td>	27	2234 S 81 St	477-0614-000	C-2, RB	RB
30	28	2316 S 81 St	488-0218-000	C-2, RB	RB
31       2240 S 80 St       477-0595-000       C-2, RB       RB         32       2233 S 79 St       477-0591-000       C-2, RB       RB         33       2240 S 79 St       477-0579-001       C-2, RB       RB         34       2241 S 78 St       477-0576-000       C-2, RB       RB         35       2236 S 78 St       477-0557-000       C-2, RB       RB         36       2240 S 78 ST       477-0556-000       C-2, RB       RB         37       7726 W Lincoln Ave       477-0554-000       C-2, RB       RB         38       7718 W Lincoln Ave       477-0553-000       C-2, RB       RB         39       2233-35 S 77 St       477-0550-001       C-2, RB       RB         40       2317 S 77 St       488-0046-000       C-2, RB       RB         41       2232 S 77 St       477-0540-000       C-2, RB       RB         42       2316 S 77 St       488-0025-000       C-2, RB       RB         43       2255-57 S 76 St       477-0820-000       C-2, RB       RB         44       2315 S 76 St       488-0002-003       C-2, RB       RB         45       2256 S 76 St       476-0660-000       C-2, RB       RB <td>29</td> <td>2237 S 80 St</td> <td>477-0610-000</td> <td>C-2, RB</td> <td>RB</td>	29	2237 S 80 St	477-0610-000	C-2, RB	RB
32       2233 S 79 St       477-0591-000       C-2, RB       RB         33       2240 S 79 St       477-0579-001       C-2, RB       RB         34       2241 S 78 St       477-0576-000       C-2, RB       RB         35       2236 S 78 St       477-0557-000       C-2, RB       RB         36       2240 S 78 ST       477-0556-000       C-2, RB       RB         37       7726 W Lincoln Ave       477-0554-000       C-2, RB       RB         38       7718 W Lincoln Ave       477-0553-000       C-2, RB       RB         39       2233-35 S 77 St       477-0550-001       C-2, RB       RB         40       2317 S 77 St       488-0046-000       C-2, RB       RB         41       2232 S 77 St       477-0540-000       C-2, RB       RB         42       2316 S 77 St       488-0025-000       C-2, RB       RB         43       2255-57 S 76 St       477-0820-000       C-2, RB       RB         44       2315 S 76 St       488-0002-003       C-2, RB       RB         45       2256 S 76 St       476-0660-000       C-2, RB       RB	30	2323 S 80 St	477-0836-000	C-2, RB	RB
33	31	2240 S 80 St	477-0595-000	C-2, RB	RB
34       2241 S 78 St       477-0576-000       C-2, RB       RB         35       2236 S 78 St       477-0557-000       C-2, RB       RB         36       2240 S 78 ST       477-0556-000       C-2, RB       RB         37       7726 W Lincoln Ave       477-0554-000       C-2, RB       RB         38       7718 W Lincoln Ave       477-0553-000       C-2, RB       RB         39       2233-35 S 77 St       477-0550-001       C-2, RB       RB         40       2317 S 77 St       488-0046-000       C-2, RB       RB         41       2232 S 77 St       477-0540-000       C-2, RB       RB         42       2316 S 77 St       488-0025-000       C-2, RB       RB         43       2255-57 S 76 St       477-0820-000       C-2, RB       RB         44       2315 S 76 St       488-0002-003       C-2, RB       RB         44       2315 S 76 St       476-0660-000       C-2, RB       RB	32	2233 S 79 St	477-0591-000	C-2, RB	RB
35       2236 S 78 St       477-0557-000       C-2, RB       RB         36       2240 S 78 ST       477-0556-000       C-2, RB       RB         37       7726 W Lincoln Ave       477-0554-000       C-2, RB       RB         38       7718 W Lincoln Ave       477-0553-000       C-2, RB       RB         39       2233-35 S 77 St       477-0550-001       C-2, RB       RB         40       2317 S 77 St       488-0046-000       C-2, RB       RB         41       2232 S 77 St       477-0540-000       C-2, RB       RB         42       2316 S 77 St       488-0025-000       C-2, RB       RB         43       2255-57 S 76 St       477-0820-000       C-2, RB       RB         44       2315 S 76 St       488-0002-003       C-2, RB       C-2         45       2256 S 76 St       476-0660-000       C-2, RB       RB	33	2240 S 79 St	477-0579-001	C-2, RB	RB
36       2240 S 78 ST       477-0556-000       C-2, RB       RB         37       7726 W Lincoln Ave       477-0554-000       C-2, RB       RB         38       7718 W Lincoln Ave       477-0553-000       C-2, RB       RB         39       2233-35 S 77 St       477-0550-001       C-2, RB       RB         40       2317 S 77 St       488-0046-000       C-2, RB       RB         41       2232 S 77 St       477-0540-000       C-2, RB       RB         42       2316 S 77 St       488-0025-000       C-2, RB       RB         43       2255-57 S 76 St       477-0820-000       C-2, RB       RB         44       2315 S 76 St       488-0002-003       C-2, RB       C-2         45       2256 S 76 St       476-0660-000       C-2, RB       RB	34	2241 S 78 St	477-0576-000	C-2, RB	RB
37       7726 W Lincoln Ave       477-0554-000       C-2, RB       RB         38       7718 W Lincoln Ave       477-0553-000       C-2, RB       RB         39       2233-35 S 77 St       477-0550-001       C-2, RB       RB         40       2317 S 77 St       488-0046-000       C-2, RB       RB         41       2232 S 77 St       477-0540-000       C-2, RB       RB         42       2316 S 77 St       488-0025-000       C-2, RB       RB         43       2255-57 S 76 St       477-0820-000       C-2, RB       RB         44       2315 S 76 St       488-0002-003       C-2, RB       C-2         45       2256 S 76 St       476-0660-000       C-2, RB       RB	35	2236 S 78 St	477-0557-000	C-2, RB	RB
38       7718 W Lincoln Ave       477-0553-000       C-2, RB       RB         39       2233-35 S 77 St       477-0550-001       C-2, RB       RB         40       2317 S 77 St       488-0046-000       C-2, RB       RB         41       2232 S 77 St       477-0540-000       C-2, RB       RB         42       2316 S 77 St       488-0025-000       C-2, RB       RB         43       2255-57 S 76 St       477-0820-000       C-2, RB       RB         44       2315 S 76 St       488-0002-003       C-2, RB       C-2         45       2256 S 76 St       476-0660-000       C-2, RB       RB	36	2240 S 78 ST	477-0556-000	C-2, RB	RB
39	37	7726 W Lincoln Ave	477-0554-000	C-2, RB	RB
40       2317 S 77 St       488-0046-000       C-2, RB       RB         41       2232 S 77 St       477-0540-000       C-2, RB       RB         42       2316 S 77 St       488-0025-000       C-2, RB       RB         43       2255-57 S 76 St       477-0820-000       C-2, RB       RB         44       2315 S 76 St       488-0002-003       C-2, RB       C-2         45       2256 S 76 St       476-0660-000       C-2, RB       RB	38	7718 W Lincoln Ave	477-0553-000	C-2, RB	RB
41       2232 S 77 St       477-0540-000       C-2, RB       RB         42       2316 S 77 St       488-0025-000       C-2, RB       RB         43       2255-57 S 76 St       477-0820-000       C-2, RB       RB         44       2315 S 76 St       488-0002-003       C-2, RB       C-2         45       2256 S 76 St       476-0660-000       C-2, RB       RB	39	2233-35 S 77 St	477-0550-001	C-2, RB	RB
42       2316 S 77 St       488-0025-000       C-2, RB       RB         43       2255-57 S 76 St       477-0820-000       C-2, RB       RB         44       2315 S 76 St       488-0002-003       C-2, RB       C-2         45       2256 S 76 St       476-0660-000       C-2, RB       RB	40	2317 S 77 St	488-0046-000	C-2, RB	RB
43       2255-57 S 76 St       477-0820-000       C-2, RB       RB         44       2315 S 76 St       488-0002-003       C-2, RB       C-2         45       2256 S 76 St       476-0660-000       C-2, RB       RB	41	2232 S 77 St	477-0540-000	C-2, RB	RB
44 2315 S 76 St 488-0002-003 C-2, RB C-2 45 2256 S 76 St 476-0660-000 C-2, RB RB	42	2316 S 77 St	488-0025-000	C-2, RB	RB
45 2256 S 76 St 476-0660-000 C-2, RB RB	43	2255-57 S 76 St	477-0820-000	C-2, RB	RB
· ·	44	2315 S 76 St	488-0002-003	C-2, RB	C-2
46 7530 W Lincoln Ave 476-0659-000 C-2, RB C-2			476-0660-000		
	46	7530 W Lincoln Ave	476-0659-000	C-2, RB	C-2

Map ID	Address	Taxkey	<b>Existing Zoning</b>	Proposed Zoning
47	2316 S 76 St	489-0361-001	C-2, RB	RB
48	2257 S 75 St	476-0655-000	C-2, RB	RB
49	2321 S 75 St	489-0335-000	C-2, RB	RB
50	2318 S 75 St	489-0330-000	C-2, RB	RB
51	2319 S 74 St	489-0307-000	C-2, RB	RB
52	2318 S 74 St	489-0299-000	C-2, RB	RB
53	2323 S 73 St	489-0278-000	C-2, RB	RB
54	2318 S 73 St	489-0270-002	C-2, RB	RB
55	2319 S 72 St	489-0246-000	C-2, RB	RB
EG	2307-2353 S 60 St & 6021-	400 0004 004		DC
56	6023 W Lincoln Ave	490-0001-001	C-2, RB	RC
57	5923 W Lincoln Ave	491-0148-000	C-2, RB	C-2
58	5909 W Lincoln Ave	491-0147-000	C-2, RB	C-2
59	5330 W Lincoln Ave	474-0012-000	C-2	M-1
60	5318 W Lincoln Ave	474-0011-001	M-1, C-2	M-1
61	5300 W Lincoln Ave	474-0010-002	M-1, C-2	M-1
62	52** W Lincoln Ave	474-0010-005	C-2	M-1
63	5132-5202 W Lincoln Ave	474-0008-003	M-1, C-2	M-1
64	5000-16 W Lincoln Ave	474-0007-003	M-1, C-2	M-1



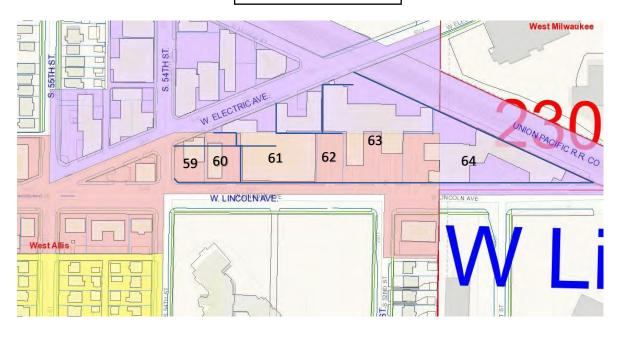




## 59-6000 Block



# 51-5300 Block





# CITY OF WEST ALLIS NOTICE OF PUBLIC HEARING

Tuesday, October 18, 2022 7:00 p.m.

Annaliza A Torres 2240 S 78 St West Allis, WI 53219

NOTICE IS HEREBY GIVEN that the Common Council of the City of West Allis will conduct a public hearing on Tuesday October 18, 2022, at 7:00 P.M., or soon thereafter in the Common Council Chambers of West Allis City Hall, 7525 W. Greenfield Avenue, West Allis, Wisconsin on the:

Ordinance to amend section 19.01, the Official West Allis Zoning Map, for certain properties along the W. Lincoln Ave. corridor in alignment with the 2040 Comprehensive Plan.

Additional project information, comments or questions or concerns can be addressed by emailing planning@westalliswi.gov or calling 414-302-8460.

You may express your opinion in writing to the <u>clerk@westalliswi.gov</u>, prior to the meeting, or in person at the public hearing at the above date, time and location.

Dated at West Allis, Wisconsin, this September 16 City Clerk PUBLISH: September 23, 2022 and September 30, 2022 O-2022-0145

#### NONDISCRIMINATION STATEMENT

The City of West Allis does not discriminate against individuals on the basis of race, color, religion, age, marital or veterans' status, sex, national origin, disability or any other legally protected status in the admission or access to, or treatment or employment in, its services, programs or activities.

#### AMERICANS WITH DISABILITIES ACT NOTICE

Upon reasonable notice, the City will furnish appropriate auxiliary aids and services, when necessary, to afford individuals with disabilities an equal opportunity to participate in and enjoy benefits of a service, program or activity provided by the City.

#### LIMITED ENGLISH PROFICIENCY STATEMENT

It is the policy of the City of West Allis to provide language access services to populations of persons with Limited English Proficiency (LEP) who are eligible to be served or likely to be directly affected by our programs. Such services will be focused on providing meaningful access to our programs, services and/or benefits



September 16, 2022

RE: Ordinance to amend section 19.01, the Official West Allis Zoning Map, for certain properties along the W. Lincoln Ave. corridor in alignment with the 2040 Comprehensive Plan

Dear property owner,

This letter is an invitation to attend the public hearing regarding rezoning properties along the Lincoln Ave corridor. Your property has been identified as a potential candidate for rezoning by the City of West Allis Common Council.

Most proposed rezonings will change a property's zoning from "split" (ex: C-2 commercial and RB residential) to the most appropriate district of the two. Properties directly along Lincoln Ave will typically be adjusted to solely a commercial district while properties that are not directly along Lincoln Ave will typically be adjusted to a residential-only district.

The proposed zoning changes are intended to:

- 1. Eliminate split zoning (where a single property is in multiple zoning districts) to avoid confusion
- 2. Align the corridor's zoning with the 2040 Comprehensive Plan and Future Land Use Map
- 3. Encourage more organized and consistent development
- 4. Guide future development towards the City's vision of a vibrant, active, commercial and residential mixed-use corridor

#### What this means for you

Zoning districts determine what uses are allowed and how a given property can be built upon. In most cases, rezoned properties will be unaffected. If rezoned, any existing uses will be allowed to continue to operate. Rezoning may impact what a property can be used for in the future and how new structures on the property can be built.

#### **Public Meeting Information**

Location: City Hall, 7525 W. Greenfield Ave.

**Date:** Tuesday, October 18

**Time:** 7:00 pm

If you have questions, please contact the Planning & Zoning office at <u>planning@westalliswi.gov</u>, or by calling Steve Schaer at (414) 302-8466 or Zac Roder at (414) 302-8465.

Steven J. Schaer, AICP


Manager, Planning & Zoning Office


City of West Allis


# **Lincoln Ave Corridor Rezonings**

	LIIICOIII A	C Communic	ixczoiiiig.	•
Map ID	Address	Taxkey	<b>Existing Zoning</b>	Proposed Zoning
1	11601 W Lincoln Ave - 2606-10 S 117 St	483-9999-002	RA-1, RA-3, RC	RC
2	9333 W Lincoln Ave	486-0012-001	RA-3, RC	C-2
3	2213 S 93 St	479-0775-000	C-2, RB	RB
4	2214 S 93 St	479-0802-000	C-2, RB	RB
5	2215 S 92 St	479-0796-000	C-2, RB	RB
6	9121-27 W Lincoln Ave	487-0091-000	C-2, RB	C-2
7	9105 W Lincoln Ave	487-0088-001	C-2, RB	C-2
8	8733 W Lincoln Ave	487-0011-000	C-2, RB	C-2
9	8727 W Lincoln Ave	487-0012-000	C-2, RB	C-2
10	8723 W Lincoln Ave	487-0013-000	C-2, RB	C-2
11	8717 W Lincoln Ave	487-0014-000	C-2, RB	C-2
12	87** W Lincoln Ave	487-0017-001	C-2, RB	C-2
13	2319 S 86 St	487-0023-003	C-2, RB	RB
14	2317 S 85 St	487-0028-001	C-2, RB	RB
15	8516 W Lincoln Ave	478-0493-001	C-2, RB	RC
16	2316 S 85 St	487-0003-003	C-2, RB	RB
17	8416-18 W Lincoln Ave	478-0490-000	C-2, RB	C-2
18	2237-39 S 84 St	478-0492-000	C-2, RB	C-2
19	2315 S 84 St	487-0004-001	C-2, RB	RB
20	2316 S 84 St	488-0373-001	C-2, RB	RB
21	2319-21 S 83 St	488-0352-000	C-2, RB	RB
22	2312 S 83 St	488-0345-000	C-2, RB	RB
23	2322-24 S 83 St	488-0344-001	C-2, RB	RB
24	2321 S 82 St	488-0327-000	C-2, RB	RB
25	2318-20 S 82 St	488-0242-001	C-2, RB	RB
26	2317 S 81 St	488-0261-000	C-2, RB	RB
27	2234 S 81 St	477-0614-000	C-2, RB	RB
28	2316 S 81 St	488-0218-000	C-2, RB	RB
29	2237 S 80 St	477-0610-000	C-2, RB	RB
30	2323 S 80 St	477-0836-000	C-2, RB	RB
31	2240 S 80 St	477-0595-000	C-2, RB	RB
32	2233 S 79 St	477-0591-000	C-2, RB	RB
33	2240 S 79 St	477-0579-001	C-2, RB	RB
34	2241 S 78 St	477-0576-000	C-2, RB	RB
35	2236 S 78 St	477-0557-000	C-2, RB	RB
36	2240 S 78 ST	477-0556-000	C-2, RB	RB
37	7726 W Lincoln Ave	477-0554-000	C-2, RB	RB
38	7718 W Lincoln Ave	477-0553-000	C-2, RB	RB
39	2233-35 S 77 St	477-0550-001	C-2, RB	RB
40	2317 S 77 St	488-0046-000	C-2, RB	RB
41	2232 S 77 St	477-0540-000	C-2, RB	RB
42	2316 S 77 St	488-0025-000	C-2, RB	RB
43	2255-57 S 76 St	477-0820-000	C-2, RB	RB
44	2315 S 76 St	488-0002-003	C-2, RB	C-2
45	2256 S 76 St	476-0660-000	C-2, RB	RB
46	7530 W Lincoln Ave	476-0659-000	C-2, RB	C-2

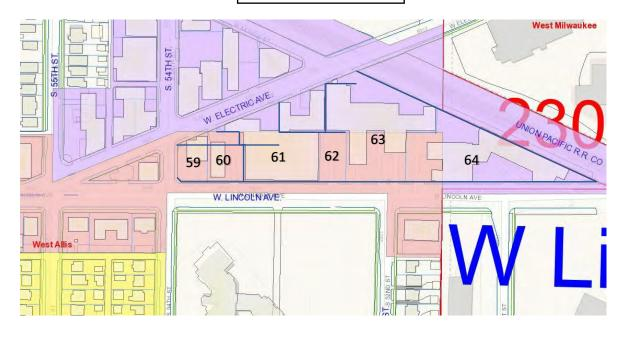
Map ID	Address	Taxkey	<b>Existing Zoning</b>	Proposed Zoning
47	2316 S 76 St	489-0361-001	C-2, RB	RB
48	2257 S 75 St	476-0655-000	C-2, RB	RB
49	2321 S 75 St	489-0335-000	C-2, RB	RB
50	2318 S 75 St	489-0330-000	C-2, RB	RB
51	2319 S 74 St	489-0307-000	C-2, RB	RB
52	2318 S 74 St	489-0299-000	C-2, RB	RB
53	2323 S 73 St	489-0278-000	C-2, RB	RB
54	2318 S 73 St	489-0270-002	C-2, RB	RB
55	2319 S 72 St	489-0246-000	C-2, RB	RB
EG	2307-2353 S 60 St & 6021-	400 0004 004		DC
56	6023 W Lincoln Ave	490-0001-001	C-2, RB	RC
57	5923 W Lincoln Ave	491-0148-000	C-2, RB	C-2
58	5909 W Lincoln Ave	491-0147-000	C-2, RB	C-2
59	5330 W Lincoln Ave	474-0012-000	C-2	M-1
60	5318 W Lincoln Ave	474-0011-001	M-1, C-2	M-1
61	5300 W Lincoln Ave	474-0010-002	M-1, C-2	M-1
62	52** W Lincoln Ave	474-0010-005	C-2	M-1
63	5132-5202 W Lincoln Ave	474-0008-003	M-1, C-2	M-1
64	5000-16 W Lincoln Ave	474-0007-003	M-1, C-2	M-1







# 





Tuesday, October 18, 2022 7:00 p.m.

Jesus A Montes 7726 W Lincoln Ave West Allis, WI 53219

NOTICE IS HEREBY GIVEN that the Common Council of the City of West Allis will conduct a public hearing on Tuesday October 18, 2022, at 7:00 P.M., or soon thereafter in the Common Council Chambers of West Allis City Hall, 7525 W. Greenfield Avenue, West Allis, Wisconsin on the:

Ordinance to amend section 19.01, the Official West Allis Zoning Map, for certain properties along the W. Lincoln Ave. corridor in alignment with the 2040 Comprehensive Plan.

Additional project information, comments or questions or concerns can be addressed by emailing <a href="mailto:planning@westalliswi.gov">planning@westalliswi.gov</a> or calling 414-302-8460.

You may express your opinion in writing to the <u>clerk@westalliswi.gov</u>, prior to the meeting, or in person at the public hearing at the above date, time and location.

Dated at West Allis, Wisconsin, this September 16 City Clerk PUBLISH: September 23, 2022 and September 30, 2022 O-2022-0145

#### NONDISCRIMINATION STATEMENT

The City of West Allis does not discriminate against individuals on the basis of race, color, religion, age, marital or veterans' status, sex, national origin, disability or any other legally protected status in the admission or access to, or treatment or employment in, its services, programs or activities.

#### AMERICANS WITH DISABILITIES ACT NOTICE

Upon reasonable notice, the City will furnish appropriate auxiliary aids and services, when necessary, to afford individuals with disabilities an equal opportunity to participate in and enjoy benefits of a service, program or activity provided by the City.

#### LIMITED ENGLISH PROFICIENCY STATEMENT



RE: Ordinance to amend section 19.01, the Official West Allis Zoning Map, for certain properties along the W. Lincoln Ave. corridor in alignment with the 2040 Comprehensive Plan

Dear property owner,

This letter is an invitation to attend the public hearing regarding rezoning properties along the Lincoln Ave corridor. Your property has been identified as a potential candidate for rezoning by the City of West Allis Common Council.

Most proposed rezonings will change a property's zoning from "split" (ex: C-2 commercial and RB residential) to the most appropriate district of the two. Properties directly along Lincoln Ave will typically be adjusted to solely a commercial district while properties that are not directly along Lincoln Ave will typically be adjusted to a residential-only district.

The proposed zoning changes are intended to:

- 1. Eliminate split zoning (where a single property is in multiple zoning districts) to avoid confusion
- 2. Align the corridor's zoning with the 2040 Comprehensive Plan and Future Land Use Map
- 3. Encourage more organized and consistent development
- 4. Guide future development towards the City's vision of a vibrant, active, commercial and residential mixed-use corridor

#### What this means for you

Zoning districts determine what uses are allowed and how a given property can be built upon. In most cases, rezoned properties will be unaffected. If rezoned, any existing uses will be allowed to continue to operate. Rezoning may impact what a property can be used for in the future and how new structures on the property can be built.

#### **Public Meeting Information**

**Location:** City Hall, 7525 W. Greenfield Ave.

Date: Tuesday, October 18

**Time:** 7:00 pm


If you have questions, please contact the Planning & Zoning office at <u>planning@westalliswi.gov</u>, or by calling Steve Schaer at (414) 302-8466 or Zac Roder at (414) 302-8465.

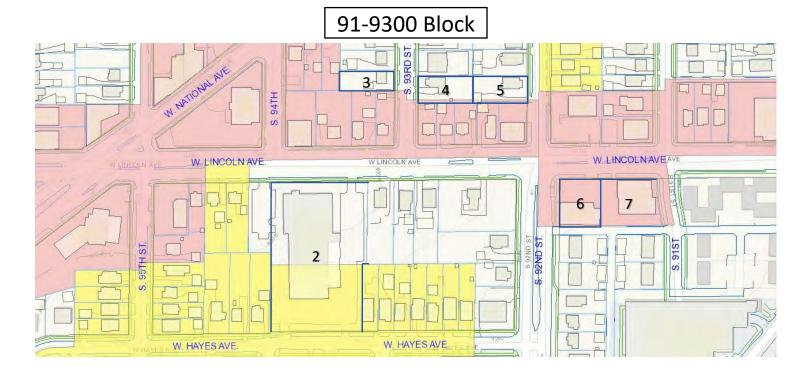
Steven J. Schaer, AICP

Manager, Planning & Zoning Office

	LIIICOIII A	o Cominadi	ixczoiiiig.	•
Map ID	Address	Taxkey	<b>Existing Zoning</b>	Proposed Zoning
1	11601 W Lincoln Ave - 2606-10 S 117 St	483-9999-002	RA-1, RA-3, RC	RC
2	9333 W Lincoln Ave	486-0012-001	RA-3, RC	C-2
3	2213 S 93 St	479-0775-000	C-2, RB	RB
4	2214 S 93 St	479-0802-000	C-2, RB	RB
5	2215 S 92 St	479-0796-000	C-2, RB	RB
6	9121-27 W Lincoln Ave	487-0091-000	C-2, RB	C-2
7	9105 W Lincoln Ave	487-0088-001	C-2, RB	C-2
8	8733 W Lincoln Ave	487-0011-000	C-2, RB	C-2
9	8727 W Lincoln Ave	487-0012-000	C-2, RB	C-2
10	8723 W Lincoln Ave	487-0013-000	C-2, RB	C-2
11	8717 W Lincoln Ave	487-0014-000	C-2, RB	C-2
12	87** W Lincoln Ave	487-0017-001	C-2, RB	C-2
13	2319 S 86 St	487-0023-003	C-2, RB	RB
14	2317 S 85 St	487-0028-001	C-2, RB	RB
15	8516 W Lincoln Ave	478-0493-001	C-2, RB	RC
16	2316 S 85 St	487-0003-003	C-2, RB	RB
17	8416-18 W Lincoln Ave	478-0490-000	C-2, RB	C-2
18	2237-39 S 84 St	478-0492-000	C-2, RB	C-2
19	2315 S 84 St	487-0004-001	C-2, RB	RB
20	2316 S 84 St	488-0373-001	C-2, RB	RB
21	2319-21 S 83 St	488-0352-000	C-2, RB	RB
22	2312 S 83 St	488-0345-000	C-2, RB	RB
23	2322-24 S 83 St	488-0344-001	C-2, RB	RB
24	2321 S 82 St	488-0327-000	C-2, RB	RB
25	2318-20 S 82 St	488-0242-001	C-2, RB	RB
26	2317 S 81 St	488-0261-000	C-2, RB	RB
27	2234 S 81 St	477-0614-000	C-2, RB	RB
28	2316 S 81 St	488-0218-000	C-2, RB	RB
29	2237 S 80 St	477-0610-000	C-2, RB	RB
30	2323 S 80 St	477-0836-000	C-2, RB	RB
31	2240 S 80 St	477-0595-000	C-2, RB	RB
32	2233 S 79 St	477-0591-000	C-2, RB	RB
33	2240 S 79 St	477-0579-001	C-2, RB	RB
34	2241 S 78 St	477-0576-000	C-2, RB	RB
35	2236 S 78 St	477-0557-000	C-2, RB	RB
36	2240 S 78 ST	477-0556-000	C-2, RB	RB
37	7726 W Lincoln Ave	477-0554-000	C-2, RB	RB
38	7718 W Lincoln Ave	477-0553-000	C-2, RB	RB
39	2233-35 S 77 St	477-0550-001	C-2, RB	RB
40	2317 S 77 St	488-0046-000	C-2, RB	RB
41	2232 S 77 St	477-0540-000	C-2, RB	RB
42	2316 S 77 St	488-0025-000	C-2, RB	RB
43	2255-57 S 76 St	477-0820-000	C-2, RB	RB
44	2315 S 76 St	488-0002-003	C-2, RB	C-2
45	2256 S 76 St	476-0660-000	C-2, RB	RB
46	7530 W Lincoln Ave	476-0659-000	C-2, RB	C-2


Map ID	Address	Taxkey	<b>Existing Zoning</b>	Proposed Zoning
47	2316 S 76 St	489-0361-001	C-2, RB	RB
48	2257 S 75 St	476-0655-000	C-2, RB	RB
49	2321 S 75 St	489-0335-000	C-2, RB	RB
50	2318 S 75 St	489-0330-000	C-2, RB	RB
51	2319 S 74 St	489-0307-000	C-2, RB	RB
52	2318 S 74 St	489-0299-000	C-2, RB	RB
53	2323 S 73 St	489-0278-000	C-2, RB	RB
54	2318 S 73 St	489-0270-002	C-2, RB	RB
55	2319 S 72 St	489-0246-000	C-2, RB	RB
EG	2307-2353 S 60 St & 6021-	490-0001-001		RC
56	6023 W Lincoln Ave	490-0001-001	C-2, RB	RC
57	5923 W Lincoln Ave	491-0148-000	C-2, RB	C-2
58	5909 W Lincoln Ave	491-0147-000	C-2, RB	C-2
59	5330 W Lincoln Ave	474-0012-000	C-2	M-1
60	5318 W Lincoln Ave	474-0011-001	M-1, C-2	M-1
61	5300 W Lincoln Ave	474-0010-002	M-1, C-2	M-1
62	52** W Lincoln Ave	474-0010-005	C-2	M-1
63	5132-5202 W Lincoln Ave	474-0008-003	M-1, C-2	M-1
64	5000-16 W Lincoln Ave	474-0007-003	M-1, C-2	M-1







# S9-6000 Block W. LINCOLNAVE WEINCOLNAVE S7 58





Tuesday, October 18, 2022 7:00 p.m.

Diane M Kronenberg 7718 W Lincoln Ave West Allis, WI 53219

NOTICE IS HEREBY GIVEN that the Common Council of the City of West Allis will conduct a public hearing on Tuesday October 18, 2022, at 7:00 P.M., or soon thereafter in the Common Council Chambers of West Allis City Hall, 7525 W. Greenfield Avenue, West Allis, Wisconsin on the:

Ordinance to amend section 19.01, the Official West Allis Zoning Map, for certain properties along the W. Lincoln Ave. corridor in alignment with the 2040 Comprehensive Plan.

Additional project information, comments or questions or concerns can be addressed by emailing planning@westalliswi.gov or calling 414-302-8460.

You may express your opinion in writing to the <u>clerk@westalliswi.gov</u>, prior to the meeting, or in person at the public hearing at the above date, time and location.

Dated at West Allis, Wisconsin, this September 16 City Clerk PUBLISH: September 23, 2022 and September 30, 2022 O-2022-0145

#### NONDISCRIMINATION STATEMENT

The City of West Allis does not discriminate against individuals on the basis of race, color, religion, age, marital or veterans' status, sex, national origin, disability or any other legally protected status in the admission or access to, or treatment or employment in, its services, programs or activities.

#### AMERICANS WITH DISABILITIES ACT NOTICE

Upon reasonable notice, the City will furnish appropriate auxiliary aids and services, when necessary, to afford individuals with disabilities an equal opportunity to participate in and enjoy benefits of a service, program or activity provided by the City.

#### LIMITED ENGLISH PROFICIENCY STATEMENT



RE: Ordinance to amend section 19.01, the Official West Allis Zoning Map, for certain properties along the W. Lincoln Ave. corridor in alignment with the 2040 Comprehensive Plan

Dear property owner,

This letter is an invitation to attend the public hearing regarding rezoning properties along the Lincoln Ave corridor. Your property has been identified as a potential candidate for rezoning by the City of West Allis Common Council.

Most proposed rezonings will change a property's zoning from "split" (ex: C-2 commercial and RB residential) to the most appropriate district of the two. Properties directly along Lincoln Ave will typically be adjusted to solely a commercial district while properties that are not directly along Lincoln Ave will typically be adjusted to a residential-only district.

The proposed zoning changes are intended to:

- 1. Eliminate split zoning (where a single property is in multiple zoning districts) to avoid confusion
- 2. Align the corridor's zoning with the 2040 Comprehensive Plan and Future Land Use Map
- 3. Encourage more organized and consistent development
- 4. Guide future development towards the City's vision of a vibrant, active, commercial and residential mixed-use corridor

#### What this means for you

Zoning districts determine what uses are allowed and how a given property can be built upon. In most cases, rezoned properties will be unaffected. If rezoned, any existing uses will be allowed to continue to operate. Rezoning may impact what a property can be used for in the future and how new structures on the property can be built.

#### **Public Meeting Information**

**Location:** City Hall, 7525 W. Greenfield Ave.

**Date:** Tuesday, October 18

**Time:** 7:00 pm


If you have questions, please contact the Planning & Zoning office at <u>planning@westalliswi.gov</u>, or by calling Steve Schaer at (414) 302-8466 or Zac Roder at (414) 302-8465.


Steven J. Schaer, AICP

Manager, Planning & Zoning Office

	LIIICOIII A	o Cominadi	ixczoiiiig.	•
Map ID	Address	Taxkey	<b>Existing Zoning</b>	Proposed Zoning
1	11601 W Lincoln Ave - 2606-10 S 117 St	483-9999-002	RA-1, RA-3, RC	RC
2	9333 W Lincoln Ave	486-0012-001	RA-3, RC	C-2
3	2213 S 93 St	479-0775-000	C-2, RB	RB
4	2214 S 93 St	479-0802-000	C-2, RB	RB
5	2215 S 92 St	479-0796-000	C-2, RB	RB
6	9121-27 W Lincoln Ave	487-0091-000	C-2, RB	C-2
7	9105 W Lincoln Ave	487-0088-001	C-2, RB	C-2
8	8733 W Lincoln Ave	487-0011-000	C-2, RB	C-2
9	8727 W Lincoln Ave	487-0012-000	C-2, RB	C-2
10	8723 W Lincoln Ave	487-0013-000	C-2, RB	C-2
11	8717 W Lincoln Ave	487-0014-000	C-2, RB	C-2
12	87** W Lincoln Ave	487-0017-001	C-2, RB	C-2
13	2319 S 86 St	487-0023-003	C-2, RB	RB
14	2317 S 85 St	487-0028-001	C-2, RB	RB
15	8516 W Lincoln Ave	478-0493-001	C-2, RB	RC
16	2316 S 85 St	487-0003-003	C-2, RB	RB
17	8416-18 W Lincoln Ave	478-0490-000	C-2, RB	C-2
18	2237-39 S 84 St	478-0492-000	C-2, RB	C-2
19	2315 S 84 St	487-0004-001	C-2, RB	RB
20	2316 S 84 St	488-0373-001	C-2, RB	RB
21	2319-21 S 83 St	488-0352-000	C-2, RB	RB
22	2312 S 83 St	488-0345-000	C-2, RB	RB
23	2322-24 S 83 St	488-0344-001	C-2, RB	RB
24	2321 S 82 St	488-0327-000	C-2, RB	RB
25	2318-20 S 82 St	488-0242-001	C-2, RB	RB
26	2317 S 81 St	488-0261-000	C-2, RB	RB
27	2234 S 81 St	477-0614-000	C-2, RB	RB
28	2316 S 81 St	488-0218-000	C-2, RB	RB
29	2237 S 80 St	477-0610-000	C-2, RB	RB
30	2323 S 80 St	477-0836-000	C-2, RB	RB
31	2240 S 80 St	477-0595-000	C-2, RB	RB
32	2233 S 79 St	477-0591-000	C-2, RB	RB
33	2240 S 79 St	477-0579-001	C-2, RB	RB
34	2241 S 78 St	477-0576-000	C-2, RB	RB
35	2236 S 78 St	477-0557-000	C-2, RB	RB
36	2240 S 78 ST	477-0556-000	C-2, RB	RB
37	7726 W Lincoln Ave	477-0554-000	C-2, RB	RB
38	7718 W Lincoln Ave	477-0553-000	C-2, RB	RB
39	2233-35 S 77 St	477-0550-001	C-2, RB	RB
40	2317 S 77 St	488-0046-000	C-2, RB	RB
41	2232 S 77 St	477-0540-000	C-2, RB	RB
42	2316 S 77 St	488-0025-000	C-2, RB	RB
43	2255-57 S 76 St	477-0820-000	C-2, RB	RB
44	2315 S 76 St	488-0002-003	C-2, RB	C-2
45	2256 S 76 St	476-0660-000	C-2, RB	RB
46	7530 W Lincoln Ave	476-0659-000	C-2, RB	C-2

Map ID	Address	Taxkey	<b>Existing Zoning</b>	<b>Proposed Zoning</b>
47	2316 S 76 St	489-0361-001	C-2, RB	RB
48	2257 S 75 St	476-0655-000	C-2, RB	RB
49	2321 S 75 St	489-0335-000	C-2, RB	RB
50	2318 S 75 St	489-0330-000	C-2, RB	RB
51	2319 S 74 St	489-0307-000	C-2, RB	RB
52	2318 S 74 St	489-0299-000	C-2, RB	RB
53	2323 S 73 St	489-0278-000	C-2, RB	RB
54	2318 S 73 St	489-0270-002	C-2, RB	RB
55	2319 S 72 St	489-0246-000	C-2, RB	RB
EG	2307-2353 S 60 St & 6021-	400 0004 004	C 2 DD	DC
56	6023 W Lincoln Ave	490-0001-001	C-2, RB	RC
57	5923 W Lincoln Ave	491-0148-000	C-2, RB	C-2
58	5909 W Lincoln Ave	491-0147-000	C-2, RB	C-2
59	5330 W Lincoln Ave	474-0012-000	C-2	M-1
60	5318 W Lincoln Ave	474-0011-001	M-1, C-2	M-1
61	5300 W Lincoln Ave	474-0010-002	M-1, C-2	M-1
62	52** W Lincoln Ave	474-0010-005	C-2	M-1
63	5132-5202 W Lincoln Ave	474-0008-003	M-1, C-2	M-1
64	5000-16 W Lincoln Ave	474-0007-003	M-1, C-2	M-1

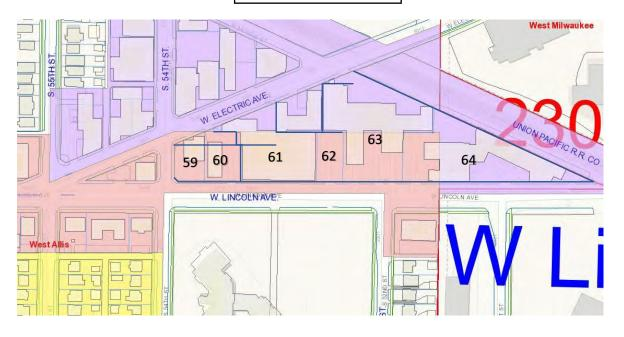






# 59-6000 Block







Tuesday, October 18, 2022 7:00 p.m.

Melissa M Steffin W195 S7695 W Lyn Dr Muskego, WI 53150

NOTICE IS HEREBY GIVEN that the Common Council of the City of West Allis will conduct a public hearing on Tuesday October 18, 2022, at 7:00 P.M., or soon thereafter in the Common Council Chambers of West Allis City Hall, 7525 W. Greenfield Avenue, West Allis, Wisconsin on the:

Ordinance to amend section 19.01, the Official West Allis Zoning Map, for certain properties along the W. Lincoln Ave. corridor in alignment with the 2040 Comprehensive Plan.

Additional project information, comments or questions or concerns can be addressed by emailing planning@westalliswi.gov or calling 414-302-8460.

You may express your opinion in writing to the <u>clerk@westalliswi.gov</u>, prior to the meeting, or in person at the public hearing at the above date, time and location.

Dated at West Allis, Wisconsin, this September 16 City Clerk PUBLISH: September 23, 2022 and September 30, 2022 O-2022-0145

#### NONDISCRIMINATION STATEMENT

The City of West Allis does not discriminate against individuals on the basis of race, color, religion, age, marital or veterans' status, sex, national origin, disability or any other legally protected status in the admission or access to, or treatment or employment in, its services, programs or activities.

#### AMERICANS WITH DISABILITIES ACT NOTICE

Upon reasonable notice, the City will furnish appropriate auxiliary aids and services, when necessary, to afford individuals with disabilities an equal opportunity to participate in and enjoy benefits of a service, program or activity provided by the City.

#### LIMITED ENGLISH PROFICIENCY STATEMENT



RE: Ordinance to amend section 19.01, the Official West Allis Zoning Map, for certain properties along the W. Lincoln Ave. corridor in alignment with the 2040 Comprehensive Plan

Dear property owner,

This letter is an invitation to attend the public hearing regarding rezoning properties along the Lincoln Ave corridor. Your property has been identified as a potential candidate for rezoning by the City of West Allis Common Council.

Most proposed rezonings will change a property's zoning from "split" (ex: C-2 commercial and RB residential) to the most appropriate district of the two. Properties directly along Lincoln Ave will typically be adjusted to solely a commercial district while properties that are not directly along Lincoln Ave will typically be adjusted to a residential-only district.

The proposed zoning changes are intended to:

- 1. Eliminate split zoning (where a single property is in multiple zoning districts) to avoid confusion
- 2. Align the corridor's zoning with the 2040 Comprehensive Plan and Future Land Use Map
- 3. Encourage more organized and consistent development
- 4. Guide future development towards the City's vision of a vibrant, active, commercial and residential mixed-use corridor

#### What this means for you

Zoning districts determine what uses are allowed and how a given property can be built upon. In most cases, rezoned properties will be unaffected. If rezoned, any existing uses will be allowed to continue to operate. Rezoning may impact what a property can be used for in the future and how new structures on the property can be built.

#### **Public Meeting Information**

**Location:** City Hall, 7525 W. Greenfield Ave.

Date: Tuesday, October 18

**Time:** 7:00 pm


If you have questions, please contact the Planning & Zoning office at <u>planning@westalliswi.gov</u>, or by calling Steve Schaer at (414) 302-8466 or Zac Roder at (414) 302-8465.


Steven J. Schaer, AICP

Manager, Planning & Zoning Office

11601 W Lincoln Ave - 2606-10 S 117 St	Map ID	Address	Taxkey	Existing Zoning	
2005-105 T17 ST 2 9333 W Lincoln Ave 486-0012-001 RA-3, RC C-2 3 2213 S 93 St 479-0775-000 C-2, RB RB 4 2214 S 93 St 479-0802-000 C-2, RB RB 5 2215 S 92 St 479-096-000 C-2, RB RB 6 9121-27 W Lincoln Ave 487-0091-000 C-2, RB C-2 7 9105 W Lincoln Ave 487-0091-000 C-2, RB C-2 8 8733 W Lincoln Ave 487-0011-000 C-2, RB C-2 9 8727 W Lincoln Ave 487-0012-000 C-2, RB C-2 10 8723 W Lincoln Ave 487-0013-000 C-2, RB C-2 11 8717 W Lincoln Ave 487-0013-000 C-2, RB C-2 12 87** W Lincoln Ave 487-0017-001 C-2, RB C-2 13 2319 S 86 St 487-0023-003 C-2, RB RB 14 2317 S 85 St 487-0023-003 C-2, RB RB 15 8516 W Lincoln Ave 478-0493-001 C-2, RB RB 16 2316 S 85 St 487-003-003 C-2, RB RB 17 8416-18 W Lincoln Ave 478-0490-000 C-2, RB RB 18 2237-39 S 84 St 478-0492-000 C-2, RB RB 20 2316 S 84 St 487-0024-000 C-2, RB RB 21 2319-21 S 83 St 488-0352-000 C-2, RB RB 22 2312 S 83 St 488-0352-000 C-2, RB RB 23 2322-24 S 83 St 488-0352-000 C-2, RB RB 24 2321 S 82 St 488-0327-000 C-2, RB RB 25 2318-20 S 82 St 488-0345-000 C-2, RB RB 26 2317 S 81 St 488-0344-001 C-2, RB RB 27 2234 S 81 St 488-034-000 C-2, RB RB 28 2316 S 81 St 488-034-000 C-2, RB RB 29 2237 S 80 St 488-034-000 C-2, RB RB 20 2316 S 84 St 488-034-000 C-2, RB RB 21 2319-21 S 83 St 488-034-000 C-2, RB RB 24 2321 S 82 St 488-0327-000 C-2, RB RB 25 2318-20 S 82 St 488-0327-000 C-2, RB RB 26 2317 S 81 St 488-034-000 C-2, RB RB 27 2234 S 81 St 488-034-000 C-2, RB RB 28 236 S 81 St 488-034-000 C-2, RB RB 29 2237 S 80 St 477-0614-000 C-2, RB RB 30 2232 S 80 St 477-0636-000 C-2, RB RB 31 2240 S 80 St 477-0595-000 C-2, RB RB 32 2233 S 79 St 477-0556-000 C-2, RB RB 33 2240 S 78 St 477-0556-000 C-2, RB RB 34 2241 S 78 St 477-0556-000 C-2, RB RB 35 2236 S 76 St 477-0550-001 C-2, RB RB 36 2240 S 78 ST 477-0550-001 C-2, RB RB 37 7726 W Lincoln Ave 477-0550-000 C-2, RB RB 38 7718 W Lincoln Ave 477-0550-000 C-2, RB RB 39 2233-35 S 77 St 477-0550-000 C-2, RB RB 31 2240 S 78 St 477-0550-000 C-2, RB RB 31 2240 S 76 St 477-0550-000 C-2, RB RB 31 2255-57 S 76 St 477-0560-000 C-2, RB RB 34 2255-57 S 76 St	1	11601 W Lincoln Ave -	183 0000 003		PC
3	ı	2606-10 S 117 St	403-9999-002	NA-1, NA-3, NO	NO
4         2214 S 93 St         479-0802-000         C-2, RB         RB           5         2215 S 92 St         479-0796-000         C-2, RB         C-2           6         9121-27 W Lincoln Ave         487-0091-000         C-2, RB         C-2           7         9105 W Lincoln Ave         487-0011-000         C-2, RB         C-2           8         8733 W Lincoln Ave         487-0012-000         C-2, RB         C-2           9         8727 W Lincoln Ave         487-0013-000         C-2, RB         C-2           10         8723 W Lincoln Ave         487-0013-000         C-2, RB         C-2           11         8717 W Lincoln Ave         487-0014-000         C-2, RB         C-2           12         87** W Lincoln Ave         487-0023-003         C-2, RB         C-2           13         2319 S 86 St         487-0028-001         C-2, RB         RB           14         2317 S 85 St         487-0028-001         C-2, RB         RB           15         8516 W Lincoln Ave         478-0493-001         C-2, RB         RB           17         8416-18 W Lincoln Ave         478-0492-000         C-2, RB         RB           17         8416-18 W Lincoln Ave         478-0492-000		9333 W Lincoln Ave	486-0012-001	RA-3, RC	C-2
5         2215 S 92 St         479-0796-000         C-2, RB         RB           6         9121-27 W Lincoln Ave         487-0091-000         C-2, RB         C-2           7         9105 W Lincoln Ave         487-0010-000         C-2, RB         C-2           8         8733 W Lincoln Ave         487-0011-000         C-2, RB         C-2           9         8727 W Lincoln Ave         487-0013-000         C-2, RB         C-2           10         8723 W Lincoln Ave         487-0014-000         C-2, RB         C-2           11         8717 W Lincoln Ave         487-0014-000         C-2, RB         C-2           12         87** W Lincoln Ave         487-0023-003         C-2, RB         C-2           13         2319 S 86 St         487-0028-001         C-2, RB         RB           14         2317 S 85 St         487-0028-001         C-2, RB         RB           15         8516 W Lincoln Ave         478-0493-001         C-2, RB         RC           16         2316 S 85 St         487-0003-003         C-2, RB         RB           17         8416-18 W Lincoln Ave         478-0490-000         C-2, RB         C-2           18         22315 S 84 St         487-0001-000         C-2, RB	3	2213 S 93 St	479-0775-000	C-2, RB	RB
6 9121-27 W Lincoln Ave 487-0091-000 C-2, RB C-2 7 9105 W Lincoln Ave 487-0088-001 C-2, RB C-2 8 8733 W Lincoln Ave 487-0011-000 C-2, RB C-2 9 8727 W Lincoln Ave 487-0012-000 C-2, RB C-2 10 8723 W Lincoln Ave 487-0013-000 C-2, RB C-2 11 8717 W Lincoln Ave 487-0013-000 C-2, RB C-2 12 87** W Lincoln Ave 487-0017-001 C-2, RB C-2 13 2319 S 86 St 487-0023-003 C-2, RB RB 14 2317 S 85 St 487-0023-003 C-2, RB RB 15 8516 W Lincoln Ave 478-0493-001 C-2, RB RB 16 2316 S 85 St 487-003-003 C-2, RB RB 17 8416-18 W Lincoln Ave 478-0493-001 C-2, RB RB 17 8416-18 W Lincoln Ave 478-0490-000 C-2, RB RB 18 2237-39 S 84 St 478-0492-000 C-2, RB RB 20 2316 S 84 St 488-0373-001 C-2, RB RB 21 2319-21 S 83 St 488-0345-000 C-2, RB RB 22 2312 S 83 St 488-0345-000 C-2, RB RB 23 2322-24 S 83 St 488-0345-000 C-2, RB RB 24 2321 S 82 St 488-0344-001 C-2, RB RB 25 2318-20 S 82 St 488-0344-001 C-2, RB RB 26 2317 S 81 St 488-0241-000 C-2, RB RB 27 2234 S 81 St 488-0261-000 C-2, RB RB 28 2316 S 81 St 488-0261-000 C-2, RB RB 29 2237 S 80 St 477-0614-000 C-2, RB RB 29 2237 S 80 St 477-0636-000 C-2, RB RB 30 2323 S 80 St 477-0836-000 C-2, RB RB 31 2240 S 80 St 477-0836-000 C-2, RB RB 32 2233 S 79 St 477-0595-000 C-2, RB RB 33 2240 S 79 St 477-0595-000 C-2, RB RB 34 2241 S 78 St 477-0595-000 C-2, RB RB 35 2236 S 78 St 477-0595-000 C-2, RB RB 36 2240 S 79 St 477-0595-000 C-2, RB RB 37 7726 W Lincoln Ave 477-0554-000 C-2, RB RB 38 7718 W Lincoln Ave 477-0554-000 C-2, RB RB 39 2233 S S 77 St 477-0554-000 C-2, RB RB 40 2315 S 75 St 477-0540-000 C-2, RB RB 41 2232 S 77 St 477-0540-000 C-2, RB RB 42 2316 S 77 St 488-0025-000 C-2, RB RB 43 2255-57 S 76 St 477-0600-000 C-2, RB RB 44 2315 S 76 St 477-0600-000 C-2, RB RB 45 2256 S 76 St 477-0600-000 C-2, RB RB 46 2315 S 76 St 477-0600-000 C-2, RB RB 47 2236 S 77 St 477-0600-000 C-2, RB RB 48 2255-57 S 76 St 477-0600-000 C-2, RB RB 48 2255-57 S 76 St 477-0600-000 C-2, RB RB		2214 S 93 St	479-0802-000	C-2, RB	RB
7 9105 W Lincoln Ave 487-0088-001 C-2, RB C-2 8 8733 W Lincoln Ave 487-0011-000 C-2, RB C-2 9 8727 W Lincoln Ave 487-0013-000 C-2, RB C-2 10 8723 W Lincoln Ave 487-0013-000 C-2, RB C-2 11 8717 W Lincoln Ave 487-0013-000 C-2, RB C-2 12 87** W Lincoln Ave 487-0014-000 C-2, RB C-2 13 2319 S 86 St 487-0023-003 C-2, RB RB 14 2317 S 85 St 487-0028-001 C-2, RB RB 15 8516 W Lincoln Ave 478-0493-001 C-2, RB RB 16 2316 S 85 St 487-00208-001 C-2, RB RB 17 8416-18 W Lincoln Ave 478-0490-000 C-2, RB RB 18 2237-39 S 84 St 487-0004-001 C-2, RB RB 19 2315 S 84 St 487-0004-001 C-2, RB RB 20 2316 S 84 St 488-0373-001 C-2, RB RB 21 2319-21 S 83 St 488-0352-000 C-2, RB RB 22 2312 S 83 St 488-0352-000 C-2, RB RB 23 2322-24 S 83 St 488-0344-001 C-2, RB RB 24 2321 S 82 St 488-0344-001 C-2, RB RB 25 2318-20 S 82 St 488-0344-001 C-2, RB RB 26 2317 S 81 St 488-0344-001 C-2, RB RB 27 2234 S 81 St 488-0344-001 C-2, RB RB 28 23 2322-24 S 83 St 488-03404-001 C-2, RB RB 29 2312 S 82 St 488-0342-000 C-2, RB RB 20 2316 S 82 St 488-03404-001 C-2, RB RB 21 2319-21 S 83 St 488-0240-001 C-2, RB RB 22 2312 S 83 St 488-0344-001 C-2, RB RB 23 2322-24 S 83 St 488-0344-001 C-2, RB RB 24 2321 S 82 St 488-0344-001 C-2, RB RB 25 2318-20 S 82 St 488-0240-001 C-2, RB RB 26 2317 S 81 St 488-0240-001 C-2, RB RB 27 2234 S 81 St 488-0240-000 C-2, RB RB 28 2316 S 81 St 488-0240-000 C-2, RB RB 30 2323 S 80 St 477-0614-000 C-2, RB RB 31 2240 S 80 St 477-0595-000 C-2, RB RB 32 2233 S 80 St 477-0595-000 C-2, RB RB 33 2240 S 79 St 477-0595-000 C-2, RB RB 34 2241 S 78 St 477-0557-000 C-2, RB RB 35 2236 S 78 St 477-0557-000 C-2, RB RB 36 2240 S 78 ST 477-0556-000 C-2, RB RB 37 7726 W Lincoln Ave 477-0553-000 C-2, RB RB 38 7718 W Lincoln Ave 477-0550-000 C-2, RB RB 39 2233 S 80 St 477-0550-000 C-2, RB RB 40 2315 S 76 St 476-0660-000 C-2, RB RB 41 2232 S 77 St 488-0025-000 C-2, RB RB 42 2316 S 77 St 488-0025-000 C-2, RB RB 43 2255-57 S 76 St 476-0660-000 C-2, RB RB 44 2315 S 76 St 476-0660-000 C-2, RB RB	5	2215 S 92 St	479-0796-000	C-2, RB	RB
8 8733 W Lincoln Ave 487-0011-000 C-2, RB C-2 9 8727 W Lincoln Ave 487-0012-000 C-2, RB C-2 10 8723 W Lincoln Ave 487-0013-000 C-2, RB C-2 11 8717 W Lincoln Ave 487-0014-000 C-2, RB C-2 12 87** W Lincoln Ave 487-0014-001 C-2, RB C-2 13 2319 S 86 St 487-0028-003 C-2, RB RB 14 2317 S 85 St 487-0028-001 C-2, RB RB 15 8516 W Lincoln Ave 478-0493-001 C-2, RB RB 16 2316 S 85 St 487-0028-001 C-2, RB RB 17 8416-18 W Lincoln Ave 478-0493-001 C-2, RB RB 18 2237-39 S 84 St 487-0003-003 C-2, RB RB 19 2315 S 84 St 487-0004-000 C-2, RB C-2 19 2315 S 84 St 488-0492-000 C-2, RB RB 20 2316 S 84 St 488-0345-000 C-2, RB RB 21 2319-21 S 83 St 488-0345-000 C-2, RB RB 22 2312 S 83 St 488-0344-001 C-2, RB RB 23 2322-24 S 83 St 488-0344-001 C-2, RB RB 24 2321 S 82 St 488-0342-000 C-2, RB RB 25 2318-20 S 82 St 488-0342-000 C-2, RB RB 26 2317 S 81 St 488-0261-000 C-2, RB RB 27 2234 S 81 St 488-0261-000 C-2, RB RB 28 23 18 S 81 St 488-0261-000 C-2, RB RB 29 2237 S 80 St 477-0614-000 C-2, RB RB 30 2323 S 80 St 477-0614-000 C-2, RB RB 31 2240 S 80 St 477-0614-000 C-2, RB RB 32 2233 S 80 St 477-0614-000 C-2, RB RB 33 2220 S 82 St 488-0261-000 C-2, RB RB 34 2240 S 79 St 477-0595-000 C-2, RB RB 35 2233 S 79 St 477-0595-000 C-2, RB RB 36 2240 S 78 ST 477-0576-000 C-2, RB RB 37 7726 W Lincoln Ave 477-0556-000 C-2, RB RB 38 7718 W Lincoln Ave 477-0556-000 C-2, RB RB 39 2233-3 S 87 St 477-0556-000 C-2, RB RB 40 2317 S 77 St 488-0025-000 C-2, RB RB 41 2232 S 77 St 477-0550-000 C-2, RB RB 42 2231 S 77 St 488-0025-000 C-2, RB RB 43 2255-57 S 76 St 477-0550-000 C-2, RB RB 44 2315 S 76 St 477-0550-000 C-2, RB RB 45 2256 S 76 St 477-0560-000 C-2, RB RB 46 2255-57 S 76 St 477-0550-000 C-2, RB RB 47 2236 S 77 St 477-0550-000 C-2, RB RB 48 2255-57 S 76 St 477-0560-000 C-2, RB RB 48 2255-57 S 76 St 477-0560-000 C-2, RB RB 48 2255-57 S 76 St 477-0560-000 C-2, RB RB 49 2255-57 S 76 St 477-0560-000 C-2, RB RB 40 2316 S 77 St 488-0025-000 C-2, RB RB 41 2232 S 77 St 477-0560-000 C-2, RB RB 42 2316 S 77 St 488-0025-000 C-2, RB RB 43 2255-57 S 76 St 477-0560-000	6	9121-27 W Lincoln Ave	487-0091-000	C-2, RB	C-2
9 8727 W Lincoln Ave 487-0012-000 C-2, RB C-2 10 8723 W Lincoln Ave 487-0013-000 C-2, RB C-2 11 8717 W Lincoln Ave 487-0014-000 C-2, RB C-2 12 87** W Lincoln Ave 487-0017-001 C-2, RB C-2 13 2319 S 86 St 487-0023-003 C-2, RB RB 14 2317 S 85 St 487-0023-001 C-2, RB RB 15 8516 W Lincoln Ave 478-0493-001 C-2, RB RB 16 2316 S 85 St 487-0003-003 C-2, RB RB 17 8416-18 W Lincoln Ave 478-0493-001 C-2, RB RB 17 8416-18 W Lincoln Ave 478-0490-000 C-2, RB RB 19 2315 S 84 St 487-0004-001 C-2, RB RB 20 2316 S 84 St 488-0373-001 C-2, RB RB 21 2319-21 S 83 St 488-0352-000 C-2, RB RB 22 2312 S 83 St 488-0352-000 C-2, RB RB 23 2322-24 S 83 St 488-0352-000 C-2, RB RB 24 2321 S 82 St 488-0352-000 C-2, RB RB 25 2318-20 S 82 St 488-0327-000 C-2, RB RB 26 2317 S 81 St 488-0327-000 C-2, RB RB 27 2234 S 81 St 488-0327-000 C-2, RB RB 28 2318-20 S 82 St 488-0242-001 C-2, RB RB 29 2237 S 80 St 488-0242-001 C-2, RB RB 20 2316 S 81 St 488-0242-001 C-2, RB RB 21 2319-21 S 83 St 488-0242-001 C-2, RB RB 22 2312 S 83 St 488-0242-001 C-2, RB RB 23 2322-34 S 81 St 488-0240-000 C-2, RB RB 24 2321 S 81 St 488-0240-000 C-2, RB RB 25 2318-20 S 82 St 488-0240-000 C-2, RB RB 26 2317 S 81 St 488-0261-000 C-2, RB RB 27 2234 S 81 St 488-0261-000 C-2, RB RB 28 2316 S 81 St 488-0261-000 C-2, RB RB 29 2237 S 80 St 477-0610-000 C-2, RB RB 30 2323 S 80 St 477-0610-000 C-2, RB RB 31 2240 S 80 St 477-0690-000 C-2, RB RB 32 2223 S 79 St 477-0690-000 C-2, RB RB 33 2240 S 79 St 477-0590-000 C-2, RB RB 34 2241 S 78 St 477-0590-000 C-2, RB RB 35 2236 S 78 St 477-0590-000 C-2, RB RB 36 2240 S 79 St 477-0590-000 C-2, RB RB 37 7726 W Lincoln Ave 477-0550-000 C-2, RB RB 39 2233-S5 S 77 St 477-0550-000 C-2, RB RB 40 2315 S 76 St 478-0600-000 C-2, RB RB 41 2232 S 77 St 477-0560-000 C-2, RB RB 42 2316 S 77 St 477-0560-000 C-2, RB RB 43 2255-57 S 76 St 477-0600-000 C-2, RB RB 44 2315 S 76 St 478-0600-000 C-2, RB RB 44 2315 S 76 St 478-0600-000 C-2, RB RB 45 2256 S 76 St 476-0600-000 C-2, RB RB	7	9105 W Lincoln Ave	487-0088-001	C-2, RB	C-2
10 8723 W Lincoln Ave 487-0013-000 C-2, RB C-2 11 8717 W Lincoln Ave 487-0014-000 C-2, RB C-2 12 87** W Lincoln Ave 487-0017-001 C-2, RB C-2 13 2319 S 86 St 487-0023-003 C-2, RB RB 14 2317 S 85 St 487-0028-001 C-2, RB RB 15 8516 W Lincoln Ave 478-0493-001 C-2, RB RB 16 2316 S 85 St 487-003-003 C-2, RB RB 17 8416-18 W Lincoln Ave 478-0493-001 C-2, RB RB 17 8416-18 W Lincoln Ave 478-0493-000 C-2, RB C-2 18 2237-39 S 84 St 487-0004-000 C-2, RB RB 20 2316 S 84 St 487-0004-001 C-2, RB RB 21 2319-21 S 83 St 488-0352-000 C-2, RB RB 22 2312 S 83 St 488-0352-000 C-2, RB RB 23 2322-24 S 83 St 488-0345-000 C-2, RB RB 24 2321 S 82 St 488-0345-000 C-2, RB RB 25 2318-20 S 82 St 488-0345-000 C-2, RB RB 26 2317 S 81 St 488-0345-000 C-2, RB RB 27 2234 S 81 St 488-034001 C-2, RB RB 28 2316 S 81 St 488-0242-001 C-2, RB RB 29 2237 S 80 St 488-0242-001 C-2, RB RB 20 2316 S 84 St 488-0345-000 C-2, RB RB 21 2339-21 S 83 St 488-0345-000 C-2, RB RB 22 2318-20 S 82 St 488-0242-001 C-2, RB RB 23 2322-24 S 83 St 488-0242-001 C-2, RB RB 24 2321 S 81 St 488-0240-000 C-2, RB RB 25 2318-20 S 82 St 488-0240-000 C-2, RB RB 26 2317 S 81 St 488-0240-000 C-2, RB RB 27 2234 S 81 St 477-0614-000 C-2, RB RB 28 2316 S 81 St 477-0614-000 C-2, RB RB 30 2323 S 80 St 477-0610-000 C-2, RB RB 31 2240 S 80 St 477-0610-000 C-2, RB RB 32 2233 S 79 St 477-0610-000 C-2, RB RB 33 2240 S 79 St 477-06595-000 C-2, RB RB 34 2241 S 78 St 477-0595-000 C-2, RB RB 35 2236 S 78 St 477-0595-000 C-2, RB RB 36 2240 S 79 St 477-0595-000 C-2, RB RB 37 7726 W Lincoln Ave 477-0556-000 C-2, RB RB 38 7718 W Lincoln Ave 477-0556-000 C-2, RB RB 39 2233-35 S 77 St 477-0556-000 C-2, RB RB 40 2317 S 77 St 488-0046-000 C-2, RB RB 41 2232 S 77 St 477-0550-000 C-2, RB RB 42 2316 S 77 St 477-0550-000 C-2, RB RB 43 2255-57 S 76 St 477-06000 C-2, RB RB 44 2315 S 76 St 476-0660-000 C-2, RB RB 44 2315 S 76 St 476-0660-000 C-2, RB RB 44 2315 S 76 St 476-0660-000 C-2, RB RB	8	8733 W Lincoln Ave	487-0011-000	C-2, RB	C-2
11         8717 W Lincoln Ave         487-0014-000         C-2, RB         C-2           12         87** W Lincoln Ave         487-0017-001         C-2, RB         C-2           13         2319 S 86 St         487-0023-003         C-2, RB         RB           14         2317 S 85 St         487-0028-001         C-2, RB         RB           15         8516 W Lincoln Ave         478-0493-001         C-2, RB         RC           16         2316 S 85 St         487-0003-003         C-2, RB         RB           17         8416-18 W Lincoln Ave         478-0492-000         C-2, RB         C-2           18         2237-39 S 84 St         478-0492-000         C-2, RB         C-2           19         2315 S 84 St         487-0004-001         C-2, RB         RB           20         2316 S 84 St         488-0373-001         C-2, RB         RB           21         2319-21 S 83 St         488-0352-000         C-2, RB         RB           22         2312 S 83 St         488-0345-000         C-2, RB         RB           23         2322-24 S 83 St         488-0327-000         C-2, RB         RB           24         2321 S 82 St         488-0241-001         C-2, RB         RB <td>9</td> <td>8727 W Lincoln Ave</td> <td>487-0012-000</td> <td>C-2, RB</td> <td>C-2</td>	9	8727 W Lincoln Ave	487-0012-000	C-2, RB	C-2
12 87** W Lincoln Ave 487-0017-001 C-2, RB RB RB   13 2319 S 86 St 487-0023-003 C-2, RB RB   14 2317 S 85 St 487-0028-001 C-2, RB RB   15 8516 W Lincoln Ave 478-0493-001 C-2, RB RB   16 2316 S 85 St 487-0003-003 C-2, RB RB   17 8416-18 W Lincoln Ave 478-0490-000 C-2, RB C-2   18 2237-39 S 84 St 478-0492-000 C-2, RB C-2   19 2315 S 84 St 487-0004-001 C-2, RB RB   20 2316 S 84 St 487-0004-001 C-2, RB RB   20 2316 S 84 St 488-0373-001 C-2, RB RB   21 2319-21 S 83 St 488-0352-000 C-2, RB RB   22 2312 S 83 St 488-0345-000 C-2, RB RB   23 2322-24 S 83 St 488-0344-001 C-2, RB RB   24 2321 S 82 St 488-0344-001 C-2, RB RB   25 2318-20 S 82 St 488-0242-001 C-2, RB RB   26 2317 S 81 St 488-0242-001 C-2, RB RB   27 2234 S 81 St 488-0261-000 C-2, RB RB   28 2316 S 81 St 488-0261-000 C-2, RB RB   29 2237 S 80 St 477-0614-000 C-2, RB RB   29 2237 S 80 St 477-0614-000 C-2, RB RB   30 2323 S 80 St 477-0595-000 C-2, RB RB   31 2240 S 80 St 477-0595-000 C-2, RB RB   32 2233 S 79 St 477-0596-000 C-2, RB RB   33 2240 S 79 St 477-0576-000 C-2, RB RB   34 2241 S 78 St 477-0576-000 C-2, RB RB   35 2236 S 78 St 477-0579-001 C-2, RB RB   36 2240 S 78 ST 477-0576-000 C-2, RB RB   37 7726 W Lincoln Ave 477-0554-000 C-2, RB RB   38 7718 W Lincoln Ave 477-0553-000 C-2, RB RB   39 2233-35 S 77 St 477-0550-001 C-2, RB RB   40 22315 S 77 St 488-0025-000 C-2, RB RB   41 2232 S 77 St 488-0025-000 C-2, RB RB   42 2316 S 78 St 477-0550-001 C-2, RB RB   43 2255-57 S 76 St 477-0550-000 C-2, RB RB   44 2316 S 77 St 488-0025-000 C-2, RB RB   45 2256 S 76 St 476-0660-000 C-2, RB RB   46 2256 S 76 St 476-0660-000 C-2, RB RB   47 2256 S 76 St 476-0660-000 C-2, RB RB   48 2256 S 76 St 476-0660-000 C-2, RB RB   48 2256 S 76 St 476-0660-000 C-2, RB RB   48 2255-57 S 76 St 477-05000 C-2, RB RB   48 2255-57 S 76 St 477-05000 C-2, RB RB   48 2255-57 S 76 St 477-0560-000 C-2, RB RB   48 2255-57 S 76 St 477-0560-000 C-2, RB RB   48 2255-57 S 76 St 477-0560-000 C-2, RB RB   49 2255-57 S 76 St 477-0500-000 C-2, RB RB   40 2256 S 76 St 476-0660-000 C-2, RB RB   41	10	8723 W Lincoln Ave	487-0013-000	C-2, RB	C-2
13	11	8717 W Lincoln Ave	487-0014-000	C-2, RB	C-2
14       2317 S 85 St       487-0028-001       C-2, RB       RB         15       8516 W Lincoln Ave       478-0493-001       C-2, RB       RC         16       2316 S 85 St       487-0003-003       C-2, RB       RB         17       8416-18 W Lincoln Ave       478-0490-000       C-2, RB       C-2         18       2237-39 S 84 St       478-0492-000       C-2, RB       C-2         19       2315 S 84 St       487-0004-001       C-2, RB       RB         20       2316 S 84 St       488-0352-000       C-2, RB       RB         21       2319-21 S 83 St       488-0345-000       C-2, RB       RB         22       2312 S 83 St       488-0345-000       C-2, RB       RB         23       2322-24 S 83 St       488-0344-001       C-2, RB       RB         24       2321 S 82 St       488-0327-000       C-2, RB       RB         25       2318-20 S 82 St       488-0261-000       C-2, RB       RB         26       2317 S 81 St       488-0218-000       C-2, RB       RB         27       2234 S 81 St       477-0614-000       C-2, RB       RB         28       2316 S 81 St       488-0218-000       C-2, RB       RB     <	12	87** W Lincoln Ave	487-0017-001	C-2, RB	C-2
15         8516 W Lincoln Ave         478-0493-001         C-2, RB         RB           16         2316 S 85 St         487-0003-003         C-2, RB         RB           17         8416-18 W Lincoln Ave         478-0490-000         C-2, RB         C-2           18         2237-39 S 84 St         478-0492-000         C-2, RB         C-2           19         2315 S 84 St         487-0004-001         C-2, RB         RB           20         2316 S 84 St         488-0373-001         C-2, RB         RB           21         2319-21 S 83 St         488-0352-000         C-2, RB         RB           21         2319-21 S 83 St         488-0345-000         C-2, RB         RB           23         2322-24 S 83 St         488-0344-001         C-2, RB         RB           23         2322-24 S 83 St         488-0344-001         C-2, RB         RB           24         2321 S 82 St         488-0341-000         C-2, RB         RB           25         2318-20 S 82 St         488-0241-000         C-2, RB         RB           26         2317 S 81 St         477-0614-000         C-2, RB         RB           27         2234 S 80 St         477-05900         C-2, RB         RB </td <td>13</td> <td>2319 S 86 St</td> <td>487-0023-003</td> <td>C-2, RB</td> <td>RB</td>	13	2319 S 86 St	487-0023-003	C-2, RB	RB
16       2316 S 85 St       487-0003-003       C-2, RB       RB         17       8416-18 W Lincoln Ave       478-0490-000       C-2, RB       C-2         18       2237-39 S 84 St       478-0492-000       C-2, RB       C-2         19       2315 S 84 St       487-0004-001       C-2, RB       RB         20       2316 S 84 St       488-0373-001       C-2, RB       RB         21       2319-21 S 83 St       488-0352-000       C-2, RB       RB         22       2312 S 83 St       488-0345-000       C-2, RB       RB         23       2322-24 S 83 St       488-0344-001       C-2, RB       RB         24       2321 S 82 St       488-0344-001       C-2, RB       RB         25       2318-20 S 82 St       488-0242-001       C-2, RB       RB         26       2317 S 81 St       488-0218-000       C-2, RB       RB         27       2234 S 81 St       488-0218-000       C-2, RB       RB         28       2316 S 81 St       477-0614-000       C-2, RB       RB         30       2323 S 80 St       477-0595-000       C-2, RB       RB         31       2240 S 79 St       477-0599-001       C-2, RB       RB	14	2317 S 85 St	487-0028-001	C-2, RB	RB
17       8416-18 W Lincoln Ave       478-0490-000       C-2, RB       C-2         18       2237-39 S 84 St       478-0492-000       C-2, RB       C-2         19       2315 S 84 St       487-0004-001       C-2, RB       RB         20       2316 S 84 St       488-0373-001       C-2, RB       RB         21       2319-21 S 83 St       488-0352-000       C-2, RB       RB         22       2312 S 83 St       488-0345-000       C-2, RB       RB         23       2322-24 S 83 St       488-0345-000       C-2, RB       RB         24       2321 S 82 St       488-0327-000       C-2, RB       RB         25       2318-20 S 82 St       488-0221-000       C-2, RB       RB         26       2317 S 81 St       488-0221-000       C-2, RB       RB         27       2234 S 81 St       477-0614-000       C-2, RB       RB         28       2316 S 81 St       477-0510-000       C-2, RB       RB         30       2323 S 80 St       477-0595-000       C-2, RB       RB         31       2240 S 80 St       477-0595-000       C-2, RB       RB         32       2233 S 79 St       477-0570-000       C-2, RB       RB	15	8516 W Lincoln Ave	478-0493-001	C-2, RB	RC
18       2237-39 S 84 St       478-0492-000       C-2, RB       C-2         19       2315 S 84 St       487-0004-001       C-2, RB       RB         20       2316 S 84 St       488-0373-001       C-2, RB       RB         21       2319-21 S 83 St       488-0352-000       C-2, RB       RB         22       2312 S 83 St       488-0345-000       C-2, RB       RB         23       2322-24 S 83 St       488-0344-001       C-2, RB       RB         24       2321 S 82 St       488-0327-000       C-2, RB       RB         25       2318-20 S 82 St       488-0242-001       C-2, RB       RB         26       2317 S 81 St       488-0261-000       C-2, RB       RB         27       2234 S 81 St       488-0218-000       C-2, RB       RB         28       2316 S 81 St       488-0218-000       C-2, RB       RB         29       2237 S 80 St       477-0614-000       C-2, RB       RB         30       2323 S 80 St       477-0595-000       C-2, RB       RB         31       2240 S 80 St       477-0595-000       C-2, RB       RB         32       2233 S 79 St       477-0579-001       C-2, RB       RB	16	2316 S 85 St	487-0003-003	C-2, RB	RB
18       2237-39 S 84 St       478-0492-000       C-2, RB       C-2         19       2315 S 84 St       487-0004-001       C-2, RB       RB         20       2316 S 84 St       488-0373-001       C-2, RB       RB         21       2319-21 S 83 St       488-0352-000       C-2, RB       RB         22       2312 S 83 St       488-0345-000       C-2, RB       RB         23       2322-24 S 83 St       488-0347-000       C-2, RB       RB         24       2321 S 82 St       488-0327-000       C-2, RB       RB         25       2318-20 S 82 St       488-0242-001       C-2, RB       RB         26       2317 S 81 St       488-0261-000       C-2, RB       RB         27       2234 S 81 St       488-0218-000       C-2, RB       RB         28       2316 S 81 St       488-0218-000       C-2, RB       RB         29       2237 S 80 St       477-0610-000       C-2, RB       RB         30       2323 S 80 St       477-0595-000       C-2, RB       RB         31       2240 S 80 St       477-0595-000       C-2, RB       RB         32       2233 S 79 St       477-0576-000       C-2, RB       RB	17	8416-18 W Lincoln Ave	478-0490-000	C-2, RB	C-2
20	18	2237-39 S 84 St	478-0492-000		C-2
21	19	2315 S 84 St	487-0004-001	C-2, RB	RB
22       2312 S 83 St       488-0345-000       C-2, RB       RB         23       2322-24 S 83 St       488-0344-001       C-2, RB       RB         24       2321 S 82 St       488-0327-000       C-2, RB       RB         25       2318-20 S 82 St       488-0242-001       C-2, RB       RB         26       2317 S 81 St       488-0242-000       C-2, RB       RB         27       2234 S 81 St       477-0614-000       C-2, RB       RB         28       2316 S 81 St       488-0218-000       C-2, RB       RB         29       2237 S 80 St       477-0610-000       C-2, RB       RB         30       2323 S 80 St       477-0836-000       C-2, RB       RB         31       2240 S 80 St       477-0595-000       C-2, RB       RB         32       2233 S 79 St       477-0591-000       C-2, RB       RB         33       2240 S 79 St       477-0579-001       C-2, RB       RB         34       2241 S 78 St       477-0557-000       C-2, RB       RB         35       2236 S 78 St       477-0556-000       C-2, RB       RB         36       2240 S 78 ST       477-0550-001       C-2, RB       RB <td< td=""><td>20</td><td>2316 S 84 St</td><td>488-0373-001</td><td>C-2, RB</td><td>RB</td></td<>	20	2316 S 84 St	488-0373-001	C-2, RB	RB
23       2322-24 S 83 St       488-0344-001       C-2, RB       RB         24       2321 S 82 St       488-0327-000       C-2, RB       RB         25       2318-20 S 82 St       488-0242-001       C-2, RB       RB         26       2317 S 81 St       488-0261-000       C-2, RB       RB         27       2234 S 81 St       477-0614-000       C-2, RB       RB         28       2316 S 81 St       488-0218-000       C-2, RB       RB         29       2237 S 80 St       477-0610-000       C-2, RB       RB         30       2323 S 80 St       477-0595-000       C-2, RB       RB         31       2240 S 80 St       477-0595-000       C-2, RB       RB         32       2233 S 79 St       477-0591-000       C-2, RB       RB         33       2240 S 79 St       477-0579-001       C-2, RB       RB         34       2241 S 78 St       477-0576-000       C-2, RB       RB         35       2236 S 78 St       477-0556-000       C-2, RB       RB         36       2240 S 77 St       477-0550-001       C-2, RB       RB         37       7726 W Lincoln Ave       477-0550-001       C-2, RB       RB	21	2319-21 S 83 St	488-0352-000	C-2, RB	RB
24       2321 S 82 St       488-0327-000       C-2, RB       RB         25       2318-20 S 82 St       488-0242-001       C-2, RB       RB         26       2317 S 81 St       488-0261-000       C-2, RB       RB         27       2234 S 81 St       477-0614-000       C-2, RB       RB         28       2316 S 81 St       488-0218-000       C-2, RB       RB         29       2237 S 80 St       477-0610-000       C-2, RB       RB         30       2323 S 80 St       477-0595-000       C-2, RB       RB         31       2240 S 80 St       477-0595-000       C-2, RB       RB         32       2233 S 79 St       477-0591-000       C-2, RB       RB         33       2240 S 79 St       477-0576-000       C-2, RB       RB         34       2241 S 78 St       477-0576-000       C-2, RB       RB         35       2236 S 78 St       477-0556-000       C-2, RB       RB         36       2240 S 78 ST       477-0554-000       C-2, RB       RB         37       7726 W Lincoln Ave       477-0550-001       C-2, RB       RB         39       2233-35 S 77 St       477-0550-001       C-2, RB       RB	22	2312 S 83 St	488-0345-000	C-2, RB	RB
25       2318-20 S 82 St       488-0242-001       C-2, RB       RB         26       2317 S 81 St       488-0261-000       C-2, RB       RB         27       2234 S 81 St       477-0614-000       C-2, RB       RB         28       2316 S 81 St       488-0218-000       C-2, RB       RB         29       2237 S 80 St       477-0610-000       C-2, RB       RB         30       2323 S 80 St       477-0836-000       C-2, RB       RB         31       2240 S 80 St       477-0595-000       C-2, RB       RB         32       2233 S 79 St       477-0591-000       C-2, RB       RB         33       2240 S 79 St       477-0579-001       C-2, RB       RB         34       2241 S 78 St       477-0576-000       C-2, RB       RB         35       2236 S 78 St       477-0557-000       C-2, RB       RB         36       2240 S 78 ST       477-0554-000       C-2, RB       RB         37       7726 W Lincoln Ave       477-0553-000       C-2, RB       RB         39       2233-35 S 77 St       477-0550-001       C-2, RB       RB         40       2317 S 77 St       488-0046-000       C-2, RB       RB	23	2322-24 S 83 St	488-0344-001	C-2, RB	RB
26       2317 S 81 St       488-0261-000       C-2, RB       RB         27       2234 S 81 St       477-0614-000       C-2, RB       RB         28       2316 S 81 St       488-0218-000       C-2, RB       RB         29       2237 S 80 St       477-0610-000       C-2, RB       RB         30       2323 S 80 St       477-0836-000       C-2, RB       RB         31       2240 S 80 St       477-0595-000       C-2, RB       RB         32       2233 S 79 St       477-0591-000       C-2, RB       RB         33       2240 S 79 St       477-0579-001       C-2, RB       RB         34       2241 S 78 St       477-0576-000       C-2, RB       RB         35       2236 S 78 St       477-0557-000       C-2, RB       RB         36       2240 S 78 ST       477-0556-000       C-2, RB       RB         37       7726 W Lincoln Ave       477-0554-000       C-2, RB       RB         38       7718 W Lincoln Ave       477-0550-001       C-2, RB       RB         40       2317 S 77 St       488-0046-000       C-2, RB       RB         41       2232 S 77 St       477-0540-000       C-2, RB       RB	24	2321 S 82 St	488-0327-000	C-2, RB	RB
27       2234 S 81 St       477-0614-000       C-2, RB       RB         28       2316 S 81 St       488-0218-000       C-2, RB       RB         29       2237 S 80 St       477-0610-000       C-2, RB       RB         30       2323 S 80 St       477-0836-000       C-2, RB       RB         31       2240 S 80 St       477-0595-000       C-2, RB       RB         32       2233 S 79 St       477-0591-000       C-2, RB       RB         33       2240 S 79 St       477-0579-001       C-2, RB       RB         34       2241 S 78 St       477-0576-000       C-2, RB       RB         35       2236 S 78 St       477-0557-000       C-2, RB       RB         36       2240 S 78 ST       477-0556-000       C-2, RB       RB         37       7726 W Lincoln Ave       477-0554-000       C-2, RB       RB         38       7718 W Lincoln Ave       477-0550-001       C-2, RB       RB         40       2317 S 77 St       488-0046-000       C-2, RB       RB         41       2232 S 77 St       477-0540-000       C-2, RB       RB         42       2316 S 77 St       488-0025-000       C-2, RB       RB	25	2318-20 S 82 St	488-0242-001	C-2, RB	RB
28       2316 S 81 St       488-0218-000       C-2, RB       RB         29       2237 S 80 St       477-0610-000       C-2, RB       RB         30       2323 S 80 St       477-0836-000       C-2, RB       RB         31       2240 S 80 St       477-0595-000       C-2, RB       RB         32       2233 S 79 St       477-0591-000       C-2, RB       RB         33       2240 S 79 St       477-0579-001       C-2, RB       RB         34       2241 S 78 St       477-0576-000       C-2, RB       RB         35       2236 S 78 St       477-0557-000       C-2, RB       RB         36       2240 S 78 ST       477-0556-000       C-2, RB       RB         37       7726 W Lincoln Ave       477-0554-000       C-2, RB       RB         38       7718 W Lincoln Ave       477-0553-000       C-2, RB       RB         39       2233-35 S 77 St       477-0550-001       C-2, RB       RB         40       2317 S 77 St       488-0046-000       C-2, RB       RB         41       2232 S 77 St       477-0540-000       C-2, RB       RB         42       2316 S 77 St       488-0025-000       C-2, RB       RB	26	2317 S 81 St	488-0261-000	C-2, RB	RB
29       2237 S 80 St       477-0610-000       C-2, RB       RB         30       2323 S 80 St       477-0836-000       C-2, RB       RB         31       2240 S 80 St       477-0595-000       C-2, RB       RB         32       2233 S 79 St       477-0591-000       C-2, RB       RB         33       2240 S 79 St       477-0579-001       C-2, RB       RB         34       2241 S 78 St       477-0576-000       C-2, RB       RB         35       2236 S 78 St       477-0557-000       C-2, RB       RB         36       2240 S 78 ST       477-0556-000       C-2, RB       RB         37       7726 W Lincoln Ave       477-0554-000       C-2, RB       RB         38       7718 W Lincoln Ave       477-0550-001       C-2, RB       RB         40       2317 S 77 St       488-0046-000       C-2, RB       RB         41       2232 S 77 St       477-0540-000       C-2, RB       RB         42       2316 S 77 St       488-0025-000       C-2, RB       RB         43       2255-57 S 76 St       477-0820-000       C-2, RB       RB         44       2315 S 76 St       476-0660-000       C-2, RB       RB <td>27</td> <td>2234 S 81 St</td> <td>477-0614-000</td> <td>C-2, RB</td> <td>RB</td>	27	2234 S 81 St	477-0614-000	C-2, RB	RB
30	28	2316 S 81 St	488-0218-000	C-2, RB	RB
31       2240 S 80 St       477-0595-000       C-2, RB       RB         32       2233 S 79 St       477-0591-000       C-2, RB       RB         33       2240 S 79 St       477-0579-001       C-2, RB       RB         34       2241 S 78 St       477-0576-000       C-2, RB       RB         35       2236 S 78 St       477-0557-000       C-2, RB       RB         36       2240 S 78 ST       477-0556-000       C-2, RB       RB         37       7726 W Lincoln Ave       477-0554-000       C-2, RB       RB         38       7718 W Lincoln Ave       477-0553-000       C-2, RB       RB         39       2233-35 S 77 St       477-0550-001       C-2, RB       RB         40       2317 S 77 St       488-0046-000       C-2, RB       RB         41       2232 S 77 St       477-0540-000       C-2, RB       RB         42       2316 S 77 St       488-0025-000       C-2, RB       RB         43       2255-57 S 76 St       477-0820-000       C-2, RB       RB         44       2315 S 76 St       488-0002-003       C-2, RB       RB         45       2256 S 76 St       476-0660-000       C-2, RB       RB <td>29</td> <td>2237 S 80 St</td> <td>477-0610-000</td> <td>C-2, RB</td> <td>RB</td>	29	2237 S 80 St	477-0610-000	C-2, RB	RB
32       2233 S 79 St       477-0591-000       C-2, RB       RB         33       2240 S 79 St       477-0579-001       C-2, RB       RB         34       2241 S 78 St       477-0576-000       C-2, RB       RB         35       2236 S 78 St       477-0557-000       C-2, RB       RB         36       2240 S 78 ST       477-0556-000       C-2, RB       RB         37       7726 W Lincoln Ave       477-0554-000       C-2, RB       RB         38       7718 W Lincoln Ave       477-0553-000       C-2, RB       RB         39       2233-35 S 77 St       477-0550-001       C-2, RB       RB         40       2317 S 77 St       488-0046-000       C-2, RB       RB         41       2232 S 77 St       477-0540-000       C-2, RB       RB         42       2316 S 77 St       488-0025-000       C-2, RB       RB         43       2255-57 S 76 St       477-0820-000       C-2, RB       RB         44       2315 S 76 St       488-0002-003       C-2, RB       RB         45       2256 S 76 St       476-0660-000       C-2, RB       RB	30	2323 S 80 St	477-0836-000	C-2, RB	RB
33	31	2240 S 80 St	477-0595-000	C-2, RB	RB
34       2241 S 78 St       477-0576-000       C-2, RB       RB         35       2236 S 78 St       477-0557-000       C-2, RB       RB         36       2240 S 78 ST       477-0556-000       C-2, RB       RB         37       7726 W Lincoln Ave       477-0554-000       C-2, RB       RB         38       7718 W Lincoln Ave       477-0553-000       C-2, RB       RB         39       2233-35 S 77 St       477-0550-001       C-2, RB       RB         40       2317 S 77 St       488-0046-000       C-2, RB       RB         41       2232 S 77 St       477-0540-000       C-2, RB       RB         42       2316 S 77 St       488-0025-000       C-2, RB       RB         43       2255-57 S 76 St       477-0820-000       C-2, RB       RB         44       2315 S 76 St       488-0002-003       C-2, RB       RB         44       2315 S 76 St       476-0660-000       C-2, RB       RB	32	2233 S 79 St	477-0591-000	C-2, RB	RB
35       2236 S 78 St       477-0557-000       C-2, RB       RB         36       2240 S 78 ST       477-0556-000       C-2, RB       RB         37       7726 W Lincoln Ave       477-0554-000       C-2, RB       RB         38       7718 W Lincoln Ave       477-0553-000       C-2, RB       RB         39       2233-35 S 77 St       477-0550-001       C-2, RB       RB         40       2317 S 77 St       488-0046-000       C-2, RB       RB         41       2232 S 77 St       477-0540-000       C-2, RB       RB         42       2316 S 77 St       488-0025-000       C-2, RB       RB         43       2255-57 S 76 St       477-0820-000       C-2, RB       RB         44       2315 S 76 St       488-0002-003       C-2, RB       C-2         45       2256 S 76 St       476-0660-000       C-2, RB       RB	33	2240 S 79 St	477-0579-001	C-2, RB	RB
36       2240 S 78 ST       477-0556-000       C-2, RB       RB         37       7726 W Lincoln Ave       477-0554-000       C-2, RB       RB         38       7718 W Lincoln Ave       477-0553-000       C-2, RB       RB         39       2233-35 S 77 St       477-0550-001       C-2, RB       RB         40       2317 S 77 St       488-0046-000       C-2, RB       RB         41       2232 S 77 St       477-0540-000       C-2, RB       RB         42       2316 S 77 St       488-0025-000       C-2, RB       RB         43       2255-57 S 76 St       477-0820-000       C-2, RB       RB         44       2315 S 76 St       488-0002-003       C-2, RB       C-2         45       2256 S 76 St       476-0660-000       C-2, RB       RB	34	2241 S 78 St	477-0576-000	C-2, RB	RB
37       7726 W Lincoln Ave       477-0554-000       C-2, RB       RB         38       7718 W Lincoln Ave       477-0553-000       C-2, RB       RB         39       2233-35 S 77 St       477-0550-001       C-2, RB       RB         40       2317 S 77 St       488-0046-000       C-2, RB       RB         41       2232 S 77 St       477-0540-000       C-2, RB       RB         42       2316 S 77 St       488-0025-000       C-2, RB       RB         43       2255-57 S 76 St       477-0820-000       C-2, RB       RB         44       2315 S 76 St       488-0002-003       C-2, RB       C-2         45       2256 S 76 St       476-0660-000       C-2, RB       RB	35	2236 S 78 St	477-0557-000	C-2, RB	RB
38       7718 W Lincoln Ave       477-0553-000       C-2, RB       RB         39       2233-35 S 77 St       477-0550-001       C-2, RB       RB         40       2317 S 77 St       488-0046-000       C-2, RB       RB         41       2232 S 77 St       477-0540-000       C-2, RB       RB         42       2316 S 77 St       488-0025-000       C-2, RB       RB         43       2255-57 S 76 St       477-0820-000       C-2, RB       RB         44       2315 S 76 St       488-0002-003       C-2, RB       C-2         45       2256 S 76 St       476-0660-000       C-2, RB       RB	36	2240 S 78 ST	477-0556-000	C-2, RB	RB
39	37	7726 W Lincoln Ave	477-0554-000	C-2, RB	RB
40       2317 S 77 St       488-0046-000       C-2, RB       RB         41       2232 S 77 St       477-0540-000       C-2, RB       RB         42       2316 S 77 St       488-0025-000       C-2, RB       RB         43       2255-57 S 76 St       477-0820-000       C-2, RB       RB         44       2315 S 76 St       488-0002-003       C-2, RB       C-2         45       2256 S 76 St       476-0660-000       C-2, RB       RB	38	7718 W Lincoln Ave	477-0553-000	C-2, RB	RB
41       2232 S 77 St       477-0540-000       C-2, RB       RB         42       2316 S 77 St       488-0025-000       C-2, RB       RB         43       2255-57 S 76 St       477-0820-000       C-2, RB       RB         44       2315 S 76 St       488-0002-003       C-2, RB       C-2         45       2256 S 76 St       476-0660-000       C-2, RB       RB	39	2233-35 S 77 St	477-0550-001	C-2, RB	RB
42       2316 S 77 St       488-0025-000       C-2, RB       RB         43       2255-57 S 76 St       477-0820-000       C-2, RB       RB         44       2315 S 76 St       488-0002-003       C-2, RB       C-2         45       2256 S 76 St       476-0660-000       C-2, RB       RB	40	2317 S 77 St	488-0046-000	C-2, RB	RB
43       2255-57 S 76 St       477-0820-000       C-2, RB       RB         44       2315 S 76 St       488-0002-003       C-2, RB       C-2         45       2256 S 76 St       476-0660-000       C-2, RB       RB	41	2232 S 77 St	477-0540-000	C-2, RB	RB
44 2315 S 76 St 488-0002-003 C-2, RB C-2 45 2256 S 76 St 476-0660-000 C-2, RB RB	42	2316 S 77 St	488-0025-000	C-2, RB	RB
45 2256 S 76 St 476-0660-000 C-2, RB RB	43	2255-57 S 76 St	477-0820-000	C-2, RB	RB
· ·	44	2315 S 76 St	488-0002-003	C-2, RB	C-2
46 7530 W Lincoln Ave 476-0659-000 C-2, RB C-2			476-0660-000		
	46	7530 W Lincoln Ave	476-0659-000	C-2, RB	C-2

Map ID	Address	Taxkey	<b>Existing Zoning</b>	Proposed Zoning
47	2316 S 76 St	489-0361-001	C-2, RB	RB
48	2257 S 75 St	476-0655-000	C-2, RB	RB
49	2321 S 75 St	489-0335-000	C-2, RB	RB
50	2318 S 75 St	489-0330-000	C-2, RB	RB
51	2319 S 74 St	489-0307-000	C-2, RB	RB
52	2318 S 74 St	489-0299-000	C-2, RB	RB
53	2323 S 73 St	489-0278-000	C-2, RB	RB
54	2318 S 73 St	489-0270-002	C-2, RB	RB
55	2319 S 72 St	489-0246-000	C-2, RB	RB
EG	2307-2353 S 60 St & 6021-	490-0001-001		RC
56	6023 W Lincoln Ave	490-0001-001	C-2, RB	RC
57	5923 W Lincoln Ave	491-0148-000	C-2, RB	C-2
58	5909 W Lincoln Ave	491-0147-000	C-2, RB	C-2
59	5330 W Lincoln Ave	474-0012-000	C-2	M-1
60	5318 W Lincoln Ave	474-0011-001	M-1, C-2	M-1
61	5300 W Lincoln Ave	474-0010-002	M-1, C-2	M-1
62	52** W Lincoln Ave	474-0010-005	C-2	M-1
63	5132-5202 W Lincoln Ave	474-0008-003	M-1, C-2	M-1
64	5000-16 W Lincoln Ave	474-0007-003	M-1, C-2	M-1

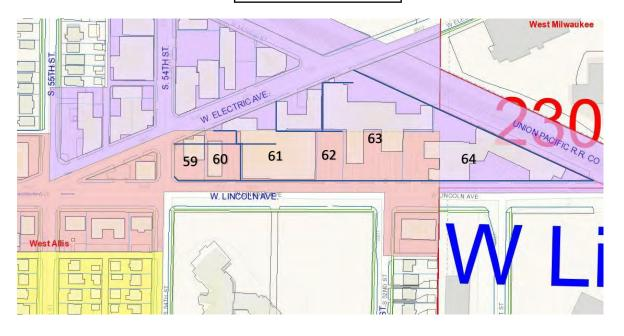






# 59-6000 Block







Tuesday, October 18, 2022 7:00 p.m.

Mark and Melanie Dufek N8011 Lac La Belle Dr Oconomowoc, WI 53066

NOTICE IS HEREBY GIVEN that the Common Council of the City of West Allis will conduct a public hearing on Tuesday October 18, 2022, at 7:00 P.M., or soon thereafter in the Common Council Chambers of West Allis City Hall, 7525 W. Greenfield Avenue, West Allis, Wisconsin on the:

Ordinance to amend section 19.01, the Official West Allis Zoning Map, for certain properties along the W. Lincoln Ave. corridor in alignment with the 2040 Comprehensive Plan.

Additional project information, comments or questions or concerns can be addressed by emailing <a href="mailto:planning@westalliswi.gov">planning@westalliswi.gov</a> or calling 414-302-8460.

You may express your opinion in writing to the <u>clerk@westalliswi.gov</u>, prior to the meeting, or in person at the public hearing at the above date, time and location.

Dated at West Allis, Wisconsin, this September 16 City Clerk PUBLISH: September 23, 2022 and September 30, 2022 O-2022-0145

#### NONDISCRIMINATION STATEMENT

The City of West Allis does not discriminate against individuals on the basis of race, color, religion, age, marital or veterans' status, sex, national origin, disability or any other legally protected status in the admission or access to, or treatment or employment in, its services, programs or activities.

#### AMERICANS WITH DISABILITIES ACT NOTICE

Upon reasonable notice, the City will furnish appropriate auxiliary aids and services, when necessary, to afford individuals with disabilities an equal opportunity to participate in and enjoy benefits of a service, program or activity provided by the City.

#### LIMITED ENGLISH PROFICIENCY STATEMENT



RE: Ordinance to amend section 19.01, the Official West Allis Zoning Map, for certain properties along the W. Lincoln Ave. corridor in alignment with the 2040 Comprehensive Plan

Dear property owner,

This letter is an invitation to attend the public hearing regarding rezoning properties along the Lincoln Ave corridor. Your property has been identified as a potential candidate for rezoning by the City of West Allis Common Council.

Most proposed rezonings will change a property's zoning from "split" (ex: C-2 commercial and RB residential) to the most appropriate district of the two. Properties directly along Lincoln Ave will typically be adjusted to solely a commercial district while properties that are not directly along Lincoln Ave will typically be adjusted to a residential-only district.

The proposed zoning changes are intended to:

- 1. Eliminate split zoning (where a single property is in multiple zoning districts) to avoid confusion
- 2. Align the corridor's zoning with the 2040 Comprehensive Plan and Future Land Use Map
- 3. Encourage more organized and consistent development
- 4. Guide future development towards the City's vision of a vibrant, active, commercial and residential mixed-use corridor

#### What this means for you

Zoning districts determine what uses are allowed and how a given property can be built upon. In most cases, rezoned properties will be unaffected. If rezoned, any existing uses will be allowed to continue to operate. Rezoning may impact what a property can be used for in the future and how new structures on the property can be built.

#### **Public Meeting Information**

Location: City Hall, 7525 W. Greenfield Ave.

**Date:** Tuesday, October 18

**Time:** 7:00 pm


If you have questions, please contact the Planning & Zoning office at <u>planning@westalliswi.gov</u>, or by calling Steve Schaer at (414) 302-8466 or Zac Roder at (414) 302-8465.


Steven J. Schaer, AICP

Manager, Planning & Zoning Office

	LIIICOIII A	o Cominadi	ixczoiiiig.	•
Map ID	Address	Taxkey	<b>Existing Zoning</b>	Proposed Zoning
1	11601 W Lincoln Ave - 2606-10 S 117 St	483-9999-002	RA-1, RA-3, RC	RC
2	9333 W Lincoln Ave	486-0012-001	RA-3, RC	C-2
3	2213 S 93 St	479-0775-000	C-2, RB	RB
4	2214 S 93 St	479-0802-000	C-2, RB	RB
5	2215 S 92 St	479-0796-000	C-2, RB	RB
6	9121-27 W Lincoln Ave	487-0091-000	C-2, RB	C-2
7	9105 W Lincoln Ave	487-0088-001	C-2, RB	C-2
8	8733 W Lincoln Ave	487-0011-000	C-2, RB	C-2
9	8727 W Lincoln Ave	487-0012-000	C-2, RB	C-2
10	8723 W Lincoln Ave	487-0013-000	C-2, RB	C-2
11	8717 W Lincoln Ave	487-0014-000	C-2, RB	C-2
12	87** W Lincoln Ave	487-0017-001	C-2, RB	C-2
13	2319 S 86 St	487-0023-003	C-2, RB	RB
14	2317 S 85 St	487-0028-001	C-2, RB	RB
15	8516 W Lincoln Ave	478-0493-001	C-2, RB	RC
16	2316 S 85 St	487-0003-003	C-2, RB	RB
17	8416-18 W Lincoln Ave	478-0490-000	C-2, RB	C-2
18	2237-39 S 84 St	478-0492-000	C-2, RB	C-2
19	2315 S 84 St	487-0004-001	C-2, RB	RB
20	2316 S 84 St	488-0373-001	C-2, RB	RB
21	2319-21 S 83 St	488-0352-000	C-2, RB	RB
22	2312 S 83 St	488-0345-000	C-2, RB	RB
23	2322-24 S 83 St	488-0344-001	C-2, RB	RB
24	2321 S 82 St	488-0327-000	C-2, RB	RB
25	2318-20 S 82 St	488-0242-001	C-2, RB	RB
26	2317 S 81 St	488-0261-000	C-2, RB	RB
27	2234 S 81 St	477-0614-000	C-2, RB	RB
28	2316 S 81 St	488-0218-000	C-2, RB	RB
29	2237 S 80 St	477-0610-000	C-2, RB	RB
30	2323 S 80 St	477-0836-000	C-2, RB	RB
31	2240 S 80 St	477-0595-000	C-2, RB	RB
32	2233 S 79 St	477-0591-000	C-2, RB	RB
33	2240 S 79 St	477-0579-001	C-2, RB	RB
34	2241 S 78 St	477-0576-000	C-2, RB	RB
35	2236 S 78 St	477-0557-000	C-2, RB	RB
36	2240 S 78 ST	477-0556-000	C-2, RB	RB
37	7726 W Lincoln Ave	477-0554-000	C-2, RB	RB
38	7718 W Lincoln Ave	477-0553-000	C-2, RB	RB
39	2233-35 S 77 St	477-0550-001	C-2, RB	RB
40	2317 S 77 St	488-0046-000	C-2, RB	RB
41	2232 S 77 St	477-0540-000	C-2, RB	RB
42	2316 S 77 St	488-0025-000	C-2, RB	RB
43	2255-57 S 76 St	477-0820-000	C-2, RB	RB
44	2315 S 76 St	488-0002-003	C-2, RB	C-2
45	2256 S 76 St	476-0660-000	C-2, RB	RB
46	7530 W Lincoln Ave	476-0659-000	C-2, RB	C-2


Map ID	Address	Taxkey	<b>Existing Zoning</b>	<b>Proposed Zoning</b>
47	2316 S 76 St	489-0361-001	C-2, RB	RB
48	2257 S 75 St	476-0655-000	C-2, RB	RB
49	2321 S 75 St	489-0335-000	C-2, RB	RB
50	2318 S 75 St	489-0330-000	C-2, RB	RB
51	2319 S 74 St	489-0307-000	C-2, RB	RB
52	2318 S 74 St	489-0299-000	C-2, RB	RB
53	2323 S 73 St	489-0278-000	C-2, RB	RB
54	2318 S 73 St	489-0270-002	C-2, RB	RB
55	2319 S 72 St	489-0246-000	C-2, RB	RB
EG	2307-2353 S 60 St & 6021-	400 0004 004	C 2 DD	DC
56	6023 W Lincoln Ave	490-0001-001	C-2, RB	RC
57	5923 W Lincoln Ave	491-0148-000	C-2, RB	C-2
58	5909 W Lincoln Ave	491-0147-000	C-2, RB	C-2
59	5330 W Lincoln Ave	474-0012-000	C-2	M-1
60	5318 W Lincoln Ave	474-0011-001	M-1, C-2	M-1
61	5300 W Lincoln Ave	474-0010-002	M-1, C-2	M-1
62	52** W Lincoln Ave	474-0010-005	C-2	M-1
63	5132-5202 W Lincoln Ave	474-0008-003	M-1, C-2	M-1
64	5000-16 W Lincoln Ave	474-0007-003	M-1, C-2	M-1







# 





Tuesday, October 18, 2022 7:00 p.m.

Matthew Kerhin, Emele Lozier, and Melissa Kerhin 2232 S 77 St West Allis, WI 53219

NOTICE IS HEREBY GIVEN that the Common Council of the City of West Allis will conduct a public hearing on Tuesday October 18, 2022, at 7:00 P.M., or soon thereafter in the Common Council Chambers of West Allis City Hall, 7525 W. Greenfield Avenue, West Allis, Wisconsin on the:

Ordinance to amend section 19.01, the Official West Allis Zoning Map, for certain properties along the W. Lincoln Ave. corridor in alignment with the 2040 Comprehensive Plan.

Additional project information, comments or questions or concerns can be addressed by emailing planning@westalliswi.gov or calling 414-302-8460.

You may express your opinion in writing to the <u>clerk@westalliswi.gov</u>, prior to the meeting, or in person at the public hearing at the above date, time and location.

Dated at West Allis, Wisconsin, this September 16 City Clerk PUBLISH: September 23, 2022 and September 30, 2022 O-2022-0145

#### NONDISCRIMINATION STATEMENT

The City of West Allis does not discriminate against individuals on the basis of race, color, religion, age, marital or veterans' status, sex, national origin, disability or any other legally protected status in the admission or access to, or treatment or employment in, its services, programs or activities.

#### AMERICANS WITH DISABILITIES ACT NOTICE

Upon reasonable notice, the City will furnish appropriate auxiliary aids and services, when necessary, to afford individuals with disabilities an equal opportunity to participate in and enjoy benefits of a service, program or activity provided by the City.

#### LIMITED ENGLISH PROFICIENCY STATEMENT



RE: Ordinance to amend section 19.01, the Official West Allis Zoning Map, for certain properties along the W. Lincoln Ave. corridor in alignment with the 2040 Comprehensive Plan

Dear property owner,

This letter is an invitation to attend the public hearing regarding rezoning properties along the Lincoln Ave corridor. Your property has been identified as a potential candidate for rezoning by the City of West Allis Common Council.

Most proposed rezonings will change a property's zoning from "split" (ex: C-2 commercial and RB residential) to the most appropriate district of the two. Properties directly along Lincoln Ave will typically be adjusted to solely a commercial district while properties that are not directly along Lincoln Ave will typically be adjusted to a residential-only district.

The proposed zoning changes are intended to:

- 1. Eliminate split zoning (where a single property is in multiple zoning districts) to avoid confusion
- 2. Align the corridor's zoning with the 2040 Comprehensive Plan and Future Land Use Map
- 3. Encourage more organized and consistent development
- 4. Guide future development towards the City's vision of a vibrant, active, commercial and residential mixed-use corridor

#### What this means for you

Zoning districts determine what uses are allowed and how a given property can be built upon. In most cases, rezoned properties will be unaffected. If rezoned, any existing uses will be allowed to continue to operate. Rezoning may impact what a property can be used for in the future and how new structures on the property can be built.

#### **Public Meeting Information**

**Location:** City Hall, 7525 W. Greenfield Ave.

**Date:** Tuesday, October 18

**Time:** 7:00 pm


If you have questions, please contact the Planning & Zoning office at <u>planning@westalliswi.gov</u>, or by calling Steve Schaer at (414) 302-8466 or Zac Roder at (414) 302-8465.


Steven J. Schaer, AICP

Manager, Planning & Zoning Office

11601 W Lincoln Ave - 2606-10 S 117 St	Map ID	Address	Taxkey	Existing Zoning	
2005-105 T17 ST 2 9333 W Lincoln Ave 486-0012-001 RA-3, RC C-2 3 2213 S 93 St 479-0775-000 C-2, RB RB 4 2214 S 93 St 479-0802-000 C-2, RB RB 5 2215 S 92 St 479-096-000 C-2, RB RB 6 9121-27 W Lincoln Ave 487-0091-000 C-2, RB C-2 7 9105 W Lincoln Ave 487-0091-000 C-2, RB C-2 8 8733 W Lincoln Ave 487-0011-000 C-2, RB C-2 9 8727 W Lincoln Ave 487-0012-000 C-2, RB C-2 10 8723 W Lincoln Ave 487-0013-000 C-2, RB C-2 11 8717 W Lincoln Ave 487-0013-000 C-2, RB C-2 12 87** W Lincoln Ave 487-0017-001 C-2, RB C-2 13 2319 S 86 St 487-0023-003 C-2, RB RB 14 2317 S 85 St 487-0023-003 C-2, RB RB 15 8516 W Lincoln Ave 478-0493-001 C-2, RB RB 16 2316 S 85 St 487-003-003 C-2, RB RB 17 8416-18 W Lincoln Ave 478-0490-000 C-2, RB RB 18 2237-39 S 84 St 478-0492-000 C-2, RB RB 20 2316 S 84 St 487-0024-000 C-2, RB RB 21 2319-21 S 83 St 488-0352-000 C-2, RB RB 22 2312 S 83 St 488-0352-000 C-2, RB RB 23 2322-24 S 83 St 488-0352-000 C-2, RB RB 24 2321 S 82 St 488-0327-000 C-2, RB RB 25 2318-20 S 82 St 488-0345-000 C-2, RB RB 26 2317 S 81 St 488-0344-001 C-2, RB RB 27 2234 S 81 St 488-034-000 C-2, RB RB 28 2316 S 81 St 488-034-000 C-2, RB RB 29 2237 S 80 St 488-034-000 C-2, RB RB 20 2316 S 84 St 488-034-000 C-2, RB RB 21 2319-21 S 83 St 488-034-000 C-2, RB RB 24 2321 S 82 St 488-0327-000 C-2, RB RB 25 2318-20 S 82 St 488-0327-000 C-2, RB RB 26 2317 S 81 St 488-034-000 C-2, RB RB 27 2234 S 81 St 488-034-000 C-2, RB RB 28 236 S 81 St 488-034-000 C-2, RB RB 29 2237 S 80 St 477-0614-000 C-2, RB RB 30 2232 S 80 St 477-0636-000 C-2, RB RB 31 2240 S 80 St 477-0595-000 C-2, RB RB 32 2233 S 79 St 477-0556-000 C-2, RB RB 33 2240 S 78 St 477-0556-000 C-2, RB RB 34 2241 S 78 St 477-0556-000 C-2, RB RB 35 2236 S 76 St 477-0550-001 C-2, RB RB 36 2240 S 78 ST 477-0550-001 C-2, RB RB 37 7726 W Lincoln Ave 477-0550-000 C-2, RB RB 38 7718 W Lincoln Ave 477-0550-000 C-2, RB RB 39 2233-35 S 77 St 477-0550-000 C-2, RB RB 31 2240 S 78 St 477-0550-000 C-2, RB RB 31 2240 S 76 St 477-0550-000 C-2, RB RB 31 2255-57 S 76 St 477-0560-000 C-2, RB RB 34 2255-57 S 76 St	1	11601 W Lincoln Ave -	183 0000 003		PC
3	ı	2606-10 S 117 St	403-9999-002	NA-1, NA-3, NO	NO
4         2214 S 93 St         479-0802-000         C-2, RB         RB           5         2215 S 92 St         479-0796-000         C-2, RB         C-2           6         9121-27 W Lincoln Ave         487-0091-000         C-2, RB         C-2           7         9105 W Lincoln Ave         487-0011-000         C-2, RB         C-2           8         8733 W Lincoln Ave         487-0012-000         C-2, RB         C-2           9         8727 W Lincoln Ave         487-0013-000         C-2, RB         C-2           10         8723 W Lincoln Ave         487-0013-000         C-2, RB         C-2           11         8717 W Lincoln Ave         487-0014-000         C-2, RB         C-2           12         87** W Lincoln Ave         487-0023-003         C-2, RB         C-2           13         2319 S 86 St         487-0028-001         C-2, RB         RB           14         2317 S 85 St         487-0028-001         C-2, RB         RB           15         8516 W Lincoln Ave         478-0493-001         C-2, RB         RB           17         8416-18 W Lincoln Ave         478-0492-000         C-2, RB         RB           17         8416-18 W Lincoln Ave         478-0492-000		9333 W Lincoln Ave	486-0012-001	RA-3, RC	C-2
5         2215 S 92 St         479-0796-000         C-2, RB         RB           6         9121-27 W Lincoln Ave         487-0091-000         C-2, RB         C-2           7         9105 W Lincoln Ave         487-0010-000         C-2, RB         C-2           8         8733 W Lincoln Ave         487-0011-000         C-2, RB         C-2           9         8727 W Lincoln Ave         487-0013-000         C-2, RB         C-2           10         8723 W Lincoln Ave         487-0014-000         C-2, RB         C-2           11         8717 W Lincoln Ave         487-0014-000         C-2, RB         C-2           12         87** W Lincoln Ave         487-0023-003         C-2, RB         C-2           13         2319 S 86 St         487-0028-001         C-2, RB         RB           14         2317 S 85 St         487-0028-001         C-2, RB         RB           15         8516 W Lincoln Ave         478-0493-001         C-2, RB         RC           16         2316 S 85 St         487-0003-003         C-2, RB         RB           17         8416-18 W Lincoln Ave         478-0490-000         C-2, RB         C-2           18         22315 S 84 St         487-0001-000         C-2, RB	3	2213 S 93 St	479-0775-000	C-2, RB	RB
6 9121-27 W Lincoln Ave 487-0091-000 C-2, RB C-2 7 9105 W Lincoln Ave 487-0088-001 C-2, RB C-2 8 8733 W Lincoln Ave 487-0011-000 C-2, RB C-2 9 8727 W Lincoln Ave 487-0012-000 C-2, RB C-2 10 8723 W Lincoln Ave 487-0013-000 C-2, RB C-2 11 8717 W Lincoln Ave 487-0013-000 C-2, RB C-2 12 87** W Lincoln Ave 487-0017-001 C-2, RB C-2 13 2319 S 86 St 487-0023-003 C-2, RB RB 14 2317 S 85 St 487-0023-003 C-2, RB RB 15 8516 W Lincoln Ave 478-0493-001 C-2, RB RB 16 2316 S 85 St 487-003-003 C-2, RB RB 17 8416-18 W Lincoln Ave 478-0493-001 C-2, RB RB 17 8416-18 W Lincoln Ave 478-0490-000 C-2, RB RB 18 2237-39 S 84 St 478-0492-000 C-2, RB RB 20 2316 S 84 St 488-0373-001 C-2, RB RB 21 2319-21 S 83 St 488-0345-000 C-2, RB RB 22 2312 S 83 St 488-0345-000 C-2, RB RB 23 2322-24 S 83 St 488-0345-000 C-2, RB RB 24 2321 S 82 St 488-0344-001 C-2, RB RB 25 2318-20 S 82 St 488-0344-001 C-2, RB RB 26 2317 S 81 St 488-0241-000 C-2, RB RB 27 2234 S 81 St 488-0261-000 C-2, RB RB 28 2316 S 81 St 488-0261-000 C-2, RB RB 29 2237 S 80 St 477-0614-000 C-2, RB RB 29 2237 S 80 St 477-0636-000 C-2, RB RB 30 2323 S 80 St 477-0836-000 C-2, RB RB 31 2240 S 80 St 477-0836-000 C-2, RB RB 32 2233 S 79 St 477-0595-000 C-2, RB RB 33 2240 S 79 St 477-0595-000 C-2, RB RB 34 2241 S 78 St 477-0595-000 C-2, RB RB 35 2236 S 78 St 477-0595-000 C-2, RB RB 36 2240 S 79 St 477-0595-000 C-2, RB RB 37 7726 W Lincoln Ave 477-0554-000 C-2, RB RB 38 7718 W Lincoln Ave 477-0554-000 C-2, RB RB 39 2233 S S 77 St 477-0554-000 C-2, RB RB 40 2315 S 75 St 477-0540-000 C-2, RB RB 41 2232 S 77 St 477-0540-000 C-2, RB RB 42 2316 S 77 St 488-0025-000 C-2, RB RB 43 2255-57 S 76 St 477-0600-000 C-2, RB RB 44 2315 S 76 St 477-0600-000 C-2, RB RB 45 2256 S 76 St 477-0600-000 C-2, RB RB 46 2315 S 76 St 477-0600-000 C-2, RB RB 47 2236 S 77 St 477-0600-000 C-2, RB RB 48 2255-57 S 76 St 477-0600-000 C-2, RB RB 48 2255-57 S 76 St 477-0600-000 C-2, RB RB		2214 S 93 St	479-0802-000	C-2, RB	RB
7 9105 W Lincoln Ave 487-0088-001 C-2, RB C-2 8 8733 W Lincoln Ave 487-0011-000 C-2, RB C-2 9 8727 W Lincoln Ave 487-0013-000 C-2, RB C-2 10 8723 W Lincoln Ave 487-0013-000 C-2, RB C-2 11 8717 W Lincoln Ave 487-0013-000 C-2, RB C-2 12 87** W Lincoln Ave 487-0014-000 C-2, RB C-2 13 2319 S 86 St 487-0023-003 C-2, RB RB 14 2317 S 85 St 487-0028-001 C-2, RB RB 15 8516 W Lincoln Ave 478-0493-001 C-2, RB RB 16 2316 S 85 St 487-00208-001 C-2, RB RB 17 8416-18 W Lincoln Ave 478-0490-000 C-2, RB RB 18 2237-39 S 84 St 487-0004-001 C-2, RB RB 19 2315 S 84 St 487-0004-001 C-2, RB RB 20 2316 S 84 St 488-0373-001 C-2, RB RB 21 2319-21 S 83 St 488-0352-000 C-2, RB RB 22 2312 S 83 St 488-0352-000 C-2, RB RB 23 2322-24 S 83 St 488-0344-001 C-2, RB RB 24 2321 S 82 St 488-0344-001 C-2, RB RB 25 2318-20 S 82 St 488-0344-001 C-2, RB RB 26 2317 S 81 St 488-0344-001 C-2, RB RB 27 2234 S 81 St 488-0344-001 C-2, RB RB 28 23 2322-24 S 83 St 488-03404-001 C-2, RB RB 29 2312 S 82 St 488-0342-000 C-2, RB RB 20 2316 S 82 St 488-03404-001 C-2, RB RB 21 2319-21 S 83 St 488-0240-001 C-2, RB RB 22 2312 S 83 St 488-0344-001 C-2, RB RB 23 2322-24 S 83 St 488-0344-001 C-2, RB RB 24 2321 S 82 St 488-0344-001 C-2, RB RB 25 2318-20 S 82 St 488-0240-001 C-2, RB RB 26 2317 S 81 St 488-0240-001 C-2, RB RB 27 2234 S 81 St 488-0240-000 C-2, RB RB 28 2316 S 81 St 488-0240-000 C-2, RB RB 30 2323 S 80 St 477-0614-000 C-2, RB RB 31 2240 S 80 St 477-0595-000 C-2, RB RB 32 2233 S 80 St 477-0595-000 C-2, RB RB 33 2240 S 79 St 477-0595-000 C-2, RB RB 34 2241 S 78 St 477-0557-000 C-2, RB RB 35 2236 S 78 St 477-0557-000 C-2, RB RB 36 2240 S 78 ST 477-0556-000 C-2, RB RB 37 7726 W Lincoln Ave 477-0553-000 C-2, RB RB 38 7718 W Lincoln Ave 477-0550-000 C-2, RB RB 39 2233 S 80 St 477-0550-000 C-2, RB RB 40 2315 S 76 St 476-0660-000 C-2, RB RB 41 2232 S 77 St 488-0025-000 C-2, RB RB 42 2316 S 77 St 488-0025-000 C-2, RB RB 43 2255-57 S 76 St 476-0660-000 C-2, RB RB 44 2315 S 76 St 476-0660-000 C-2, RB RB	5	2215 S 92 St	479-0796-000	C-2, RB	RB
8 8733 W Lincoln Ave 487-0011-000 C-2, RB C-2 9 8727 W Lincoln Ave 487-0012-000 C-2, RB C-2 10 8723 W Lincoln Ave 487-0013-000 C-2, RB C-2 11 8717 W Lincoln Ave 487-0014-000 C-2, RB C-2 12 87** W Lincoln Ave 487-0014-001 C-2, RB C-2 13 2319 S 86 St 487-0028-003 C-2, RB RB 14 2317 S 85 St 487-0028-001 C-2, RB RB 15 8516 W Lincoln Ave 478-0493-001 C-2, RB RB 16 2316 S 85 St 487-0028-001 C-2, RB RB 17 8416-18 W Lincoln Ave 478-0493-001 C-2, RB RB 18 2237-39 S 84 St 487-0003-003 C-2, RB RB 19 2315 S 84 St 487-0004-000 C-2, RB C-2 19 2315 S 84 St 488-0492-000 C-2, RB RB 20 2316 S 84 St 488-0345-000 C-2, RB RB 21 2319-21 S 83 St 488-0345-000 C-2, RB RB 22 2312 S 83 St 488-0344-001 C-2, RB RB 23 2322-24 S 83 St 488-0344-001 C-2, RB RB 24 2321 S 82 St 488-0342-000 C-2, RB RB 25 2318-20 S 82 St 488-0342-000 C-2, RB RB 26 2317 S 81 St 488-0261-000 C-2, RB RB 27 2234 S 81 St 488-0261-000 C-2, RB RB 28 23 18 S 81 St 488-0261-000 C-2, RB RB 29 2237 S 80 St 477-0614-000 C-2, RB RB 30 2323 S 80 St 477-0614-000 C-2, RB RB 31 2240 S 80 St 477-0614-000 C-2, RB RB 32 2233 S 80 St 477-0614-000 C-2, RB RB 33 2220 S 82 St 488-0261-000 C-2, RB RB 34 2240 S 79 St 477-0595-000 C-2, RB RB 35 2233 S 79 St 477-0595-000 C-2, RB RB 36 2240 S 78 ST 477-0576-000 C-2, RB RB 37 7726 W Lincoln Ave 477-0556-000 C-2, RB RB 38 7718 W Lincoln Ave 477-0556-000 C-2, RB RB 39 2233-3 S 87 St 477-0556-000 C-2, RB RB 40 2317 S 77 St 488-0025-000 C-2, RB RB 41 2232 S 77 St 477-0550-000 C-2, RB RB 42 2231 S 77 St 488-0025-000 C-2, RB RB 43 2255-57 S 76 St 477-0550-000 C-2, RB RB 44 2315 S 76 St 477-0550-000 C-2, RB RB 45 2256 S 76 St 477-0560-000 C-2, RB RB 46 2255-57 S 76 St 477-0550-000 C-2, RB RB 47 2236 S 77 St 477-0550-000 C-2, RB RB 48 2255-57 S 76 St 477-0560-000 C-2, RB RB 48 2255-57 S 76 St 477-0560-000 C-2, RB RB 48 2255-57 S 76 St 477-0560-000 C-2, RB RB 49 2255-57 S 76 St 477-0560-000 C-2, RB RB 40 2316 S 77 St 488-0025-000 C-2, RB RB 41 2232 S 77 St 477-0560-000 C-2, RB RB 42 2316 S 77 St 488-0025-000 C-2, RB RB 43 2255-57 S 76 St 477-0560-000	6	9121-27 W Lincoln Ave	487-0091-000	C-2, RB	C-2
9 8727 W Lincoln Ave 487-0012-000 C-2, RB C-2 10 8723 W Lincoln Ave 487-0013-000 C-2, RB C-2 11 8717 W Lincoln Ave 487-0014-000 C-2, RB C-2 12 87** W Lincoln Ave 487-0017-001 C-2, RB C-2 13 2319 S 86 St 487-0023-003 C-2, RB RB 14 2317 S 85 St 487-0023-001 C-2, RB RB 15 8516 W Lincoln Ave 478-0493-001 C-2, RB RB 16 2316 S 85 St 487-0003-003 C-2, RB RB 17 8416-18 W Lincoln Ave 478-0493-001 C-2, RB RB 17 8416-18 W Lincoln Ave 478-0490-000 C-2, RB RB 19 2315 S 84 St 487-0004-001 C-2, RB RB 20 2316 S 84 St 488-0373-001 C-2, RB RB 21 2319-21 S 83 St 488-0352-000 C-2, RB RB 22 2312 S 83 St 488-0352-000 C-2, RB RB 23 2322-24 S 83 St 488-0352-000 C-2, RB RB 24 2321 S 82 St 488-0352-000 C-2, RB RB 25 2318-20 S 82 St 488-0327-000 C-2, RB RB 26 2317 S 81 St 488-0327-000 C-2, RB RB 27 2234 S 81 St 488-0327-000 C-2, RB RB 28 2318-20 S 82 St 488-0242-001 C-2, RB RB 29 2237 S 80 St 488-0242-001 C-2, RB RB 20 2316 S 81 St 488-0242-001 C-2, RB RB 21 2319-21 S 83 St 488-0242-001 C-2, RB RB 22 2312 S 83 St 488-0242-001 C-2, RB RB 23 2322-34 S 81 St 488-0240-000 C-2, RB RB 24 2321 S 81 St 488-0240-000 C-2, RB RB 25 2318-20 S 82 St 488-0240-000 C-2, RB RB 26 2317 S 81 St 488-0261-000 C-2, RB RB 27 2234 S 81 St 488-0261-000 C-2, RB RB 28 2316 S 81 St 488-0261-000 C-2, RB RB 29 2237 S 80 St 477-0610-000 C-2, RB RB 30 2323 S 80 St 477-0610-000 C-2, RB RB 31 2240 S 80 St 477-0690-000 C-2, RB RB 32 2223 S 79 St 477-0690-000 C-2, RB RB 33 2240 S 79 St 477-0590-000 C-2, RB RB 34 2241 S 78 St 477-0590-000 C-2, RB RB 35 2236 S 78 St 477-0590-000 C-2, RB RB 36 2240 S 79 St 477-0590-000 C-2, RB RB 37 7726 W Lincoln Ave 477-0550-000 C-2, RB RB 39 2233-S5 S 77 St 477-0550-000 C-2, RB RB 40 2315 S 76 St 478-0600-000 C-2, RB RB 41 2232 S 77 St 477-0560-000 C-2, RB RB 42 2316 S 77 St 477-0560-000 C-2, RB RB 43 2255-57 S 76 St 477-0600-000 C-2, RB RB 44 2315 S 76 St 478-0600-000 C-2, RB RB 44 2315 S 76 St 478-0600-000 C-2, RB RB 45 2256 S 76 St 476-0600-000 C-2, RB RB	7	9105 W Lincoln Ave	487-0088-001	C-2, RB	C-2
10 8723 W Lincoln Ave 487-0013-000 C-2, RB C-2 11 8717 W Lincoln Ave 487-0014-000 C-2, RB C-2 12 87** W Lincoln Ave 487-0017-001 C-2, RB C-2 13 2319 S 86 St 487-0023-003 C-2, RB RB 14 2317 S 85 St 487-0028-001 C-2, RB RB 15 8516 W Lincoln Ave 478-0493-001 C-2, RB RB 16 2316 S 85 St 487-003-003 C-2, RB RB 17 8416-18 W Lincoln Ave 478-0493-001 C-2, RB RB 17 8416-18 W Lincoln Ave 478-0493-000 C-2, RB C-2 18 2237-39 S 84 St 487-0004-000 C-2, RB RB 20 2316 S 84 St 487-0004-001 C-2, RB RB 21 2319-21 S 83 St 488-0352-000 C-2, RB RB 22 2312 S 83 St 488-0352-000 C-2, RB RB 23 2322-24 S 83 St 488-0345-000 C-2, RB RB 24 2321 S 82 St 488-0345-000 C-2, RB RB 25 2318-20 S 82 St 488-0345-000 C-2, RB RB 26 2317 S 81 St 488-0345-000 C-2, RB RB 27 2234 S 81 St 488-034001 C-2, RB RB 28 2316 S 81 St 488-0242-001 C-2, RB RB 29 2237 S 80 St 488-0242-001 C-2, RB RB 20 2316 S 84 St 488-0345-000 C-2, RB RB 21 2339-21 S 83 St 488-0345-000 C-2, RB RB 22 2318-20 S 82 St 488-0242-001 C-2, RB RB 23 2322-24 S 83 St 488-0242-001 C-2, RB RB 24 2321 S 81 St 488-0240-000 C-2, RB RB 25 2318-20 S 82 St 488-0240-000 C-2, RB RB 26 2317 S 81 St 488-0240-000 C-2, RB RB 27 2234 S 81 St 477-0614-000 C-2, RB RB 28 2316 S 81 St 477-0614-000 C-2, RB RB 30 2323 S 80 St 477-0610-000 C-2, RB RB 31 2240 S 80 St 477-0610-000 C-2, RB RB 32 2233 S 79 St 477-0610-000 C-2, RB RB 33 2240 S 79 St 477-06595-000 C-2, RB RB 34 2241 S 78 St 477-0595-000 C-2, RB RB 35 2236 S 78 St 477-0595-000 C-2, RB RB 36 2240 S 79 St 477-0595-000 C-2, RB RB 37 7726 W Lincoln Ave 477-0556-000 C-2, RB RB 38 7718 W Lincoln Ave 477-0556-000 C-2, RB RB 39 2233-35 S 77 St 477-0556-000 C-2, RB RB 40 2317 S 77 St 488-0046-000 C-2, RB RB 41 2232 S 77 St 477-0550-000 C-2, RB RB 42 2316 S 77 St 477-0550-000 C-2, RB RB 43 2255-57 S 76 St 477-06000 C-2, RB RB 44 2315 S 76 St 476-0660-000 C-2, RB RB 44 2315 S 76 St 476-0660-000 C-2, RB RB 44 2315 S 76 St 476-0660-000 C-2, RB RB	8	8733 W Lincoln Ave	487-0011-000	C-2, RB	C-2
11         8717 W Lincoln Ave         487-0014-000         C-2, RB         C-2           12         87** W Lincoln Ave         487-0017-001         C-2, RB         C-2           13         2319 S 86 St         487-0023-003         C-2, RB         RB           14         2317 S 85 St         487-0028-001         C-2, RB         RB           15         8516 W Lincoln Ave         478-0493-001         C-2, RB         RC           16         2316 S 85 St         487-0003-003         C-2, RB         RB           17         8416-18 W Lincoln Ave         478-0492-000         C-2, RB         C-2           18         2237-39 S 84 St         478-0492-000         C-2, RB         C-2           19         2315 S 84 St         487-0004-001         C-2, RB         RB           20         2316 S 84 St         488-0373-001         C-2, RB         RB           21         2319-21 S 83 St         488-0352-000         C-2, RB         RB           22         2312 S 83 St         488-0345-000         C-2, RB         RB           23         2322-24 S 83 St         488-0327-000         C-2, RB         RB           24         2321 S 82 St         488-0241-001         C-2, RB         RB <td>9</td> <td>8727 W Lincoln Ave</td> <td>487-0012-000</td> <td>C-2, RB</td> <td>C-2</td>	9	8727 W Lincoln Ave	487-0012-000	C-2, RB	C-2
12 87** W Lincoln Ave 487-0017-001 C-2, RB RB RB   13 2319 S 86 St 487-0023-003 C-2, RB RB   14 2317 S 85 St 487-0028-001 C-2, RB RB   15 8516 W Lincoln Ave 478-0493-001 C-2, RB RB   16 2316 S 85 St 487-0003-003 C-2, RB RB   17 8416-18 W Lincoln Ave 478-0490-000 C-2, RB C-2   18 2237-39 S 84 St 478-0492-000 C-2, RB C-2   19 2315 S 84 St 487-0004-001 C-2, RB RB   20 2316 S 84 St 487-0004-001 C-2, RB RB   20 2316 S 84 St 488-0373-001 C-2, RB RB   21 2319-21 S 83 St 488-0352-000 C-2, RB RB   22 2312 S 83 St 488-0345-000 C-2, RB RB   23 2322-24 S 83 St 488-0344-001 C-2, RB RB   24 2321 S 82 St 488-0344-001 C-2, RB RB   25 2318-20 S 82 St 488-0242-001 C-2, RB RB   26 2317 S 81 St 488-0242-001 C-2, RB RB   27 2234 S 81 St 488-0261-000 C-2, RB RB   28 2316 S 81 St 488-0261-000 C-2, RB RB   29 2237 S 80 St 477-0614-000 C-2, RB RB   29 2237 S 80 St 477-0614-000 C-2, RB RB   30 2323 S 80 St 477-0595-000 C-2, RB RB   31 2240 S 80 St 477-0595-000 C-2, RB RB   32 2233 S 79 St 477-0596-000 C-2, RB RB   33 2240 S 79 St 477-0576-000 C-2, RB RB   34 2241 S 78 St 477-0576-000 C-2, RB RB   35 2236 S 78 St 477-0579-001 C-2, RB RB   36 2240 S 78 ST 477-0576-000 C-2, RB RB   37 7726 W Lincoln Ave 477-0554-000 C-2, RB RB   38 7718 W Lincoln Ave 477-0553-000 C-2, RB RB   39 2233-35 S 77 St 477-0550-001 C-2, RB RB   40 22315 S 77 St 488-0025-000 C-2, RB RB   41 2232 S 77 St 488-0025-000 C-2, RB RB   42 2316 S 78 St 477-0550-001 C-2, RB RB   43 2255-57 S 76 St 477-0550-000 C-2, RB RB   44 2316 S 77 St 488-0025-000 C-2, RB RB   45 2256 S 76 St 476-0660-000 C-2, RB RB   46 2256 S 76 St 476-0660-000 C-2, RB RB   47 2256 S 76 St 476-0660-000 C-2, RB RB   48 2256 S 76 St 476-0660-000 C-2, RB RB   48 2256 S 76 St 476-0660-000 C-2, RB RB   48 2255-57 S 76 St 477-05000 C-2, RB RB   48 2255-57 S 76 St 477-05000 C-2, RB RB   48 2255-57 S 76 St 477-0560-000 C-2, RB RB   48 2255-57 S 76 St 477-0560-000 C-2, RB RB   48 2255-57 S 76 St 477-0560-000 C-2, RB RB   49 2255-57 S 76 St 477-0500-000 C-2, RB RB   40 2256 S 76 St 476-0660-000 C-2, RB RB   41	10	8723 W Lincoln Ave	487-0013-000	C-2, RB	C-2
13	11	8717 W Lincoln Ave	487-0014-000	C-2, RB	C-2
14       2317 S 85 St       487-0028-001       C-2, RB       RB         15       8516 W Lincoln Ave       478-0493-001       C-2, RB       RC         16       2316 S 85 St       487-0003-003       C-2, RB       RB         17       8416-18 W Lincoln Ave       478-0490-000       C-2, RB       C-2         18       2237-39 S 84 St       478-0492-000       C-2, RB       C-2         19       2315 S 84 St       487-0004-001       C-2, RB       RB         20       2316 S 84 St       488-0352-000       C-2, RB       RB         21       2319-21 S 83 St       488-0345-000       C-2, RB       RB         22       2312 S 83 St       488-0345-000       C-2, RB       RB         23       2322-24 S 83 St       488-0344-001       C-2, RB       RB         24       2321 S 82 St       488-0327-000       C-2, RB       RB         25       2318-20 S 82 St       488-0261-000       C-2, RB       RB         26       2317 S 81 St       488-0218-000       C-2, RB       RB         27       2234 S 81 St       477-0614-000       C-2, RB       RB         28       2316 S 81 St       488-0218-000       C-2, RB       RB     <	12	87** W Lincoln Ave	487-0017-001	C-2, RB	C-2
15         8516 W Lincoln Ave         478-0493-001         C-2, RB         RB           16         2316 S 85 St         487-0003-003         C-2, RB         RB           17         8416-18 W Lincoln Ave         478-0490-000         C-2, RB         C-2           18         2237-39 S 84 St         478-0492-000         C-2, RB         C-2           19         2315 S 84 St         487-0004-001         C-2, RB         RB           20         2316 S 84 St         488-0373-001         C-2, RB         RB           21         2319-21 S 83 St         488-0352-000         C-2, RB         RB           21         2319-21 S 83 St         488-0345-000         C-2, RB         RB           23         2322-24 S 83 St         488-0344-001         C-2, RB         RB           23         2322-24 S 83 St         488-0344-001         C-2, RB         RB           24         2321 S 82 St         488-0341-000         C-2, RB         RB           25         2318-20 S 82 St         488-0241-000         C-2, RB         RB           26         2317 S 81 St         477-0614-000         C-2, RB         RB           27         2234 S 80 St         477-05900         C-2, RB         RB </td <td>13</td> <td>2319 S 86 St</td> <td>487-0023-003</td> <td>C-2, RB</td> <td>RB</td>	13	2319 S 86 St	487-0023-003	C-2, RB	RB
16       2316 S 85 St       487-0003-003       C-2, RB       RB         17       8416-18 W Lincoln Ave       478-0490-000       C-2, RB       C-2         18       2237-39 S 84 St       478-0492-000       C-2, RB       C-2         19       2315 S 84 St       487-0004-001       C-2, RB       RB         20       2316 S 84 St       488-0373-001       C-2, RB       RB         21       2319-21 S 83 St       488-0352-000       C-2, RB       RB         22       2312 S 83 St       488-0345-000       C-2, RB       RB         23       2322-24 S 83 St       488-0344-001       C-2, RB       RB         24       2321 S 82 St       488-0344-001       C-2, RB       RB         25       2318-20 S 82 St       488-0242-001       C-2, RB       RB         26       2317 S 81 St       488-0218-000       C-2, RB       RB         27       2234 S 81 St       488-0218-000       C-2, RB       RB         28       2316 S 81 St       477-0614-000       C-2, RB       RB         30       2323 S 80 St       477-0595-000       C-2, RB       RB         31       2240 S 79 St       477-0599-001       C-2, RB       RB	14	2317 S 85 St	487-0028-001	C-2, RB	RB
17       8416-18 W Lincoln Ave       478-0490-000       C-2, RB       C-2         18       2237-39 S 84 St       478-0492-000       C-2, RB       C-2         19       2315 S 84 St       487-0004-001       C-2, RB       RB         20       2316 S 84 St       488-0373-001       C-2, RB       RB         21       2319-21 S 83 St       488-0352-000       C-2, RB       RB         22       2312 S 83 St       488-0345-000       C-2, RB       RB         23       2322-24 S 83 St       488-0345-000       C-2, RB       RB         24       2321 S 82 St       488-0327-000       C-2, RB       RB         25       2318-20 S 82 St       488-0221-000       C-2, RB       RB         26       2317 S 81 St       488-0221-000       C-2, RB       RB         27       2234 S 81 St       477-0614-000       C-2, RB       RB         28       2316 S 81 St       477-0510-000       C-2, RB       RB         30       2323 S 80 St       477-0595-000       C-2, RB       RB         31       2240 S 80 St       477-0595-000       C-2, RB       RB         32       2233 S 79 St       477-0570-000       C-2, RB       RB	15	8516 W Lincoln Ave	478-0493-001	C-2, RB	RC
18       2237-39 S 84 St       478-0492-000       C-2, RB       C-2         19       2315 S 84 St       487-0004-001       C-2, RB       RB         20       2316 S 84 St       488-0373-001       C-2, RB       RB         21       2319-21 S 83 St       488-0352-000       C-2, RB       RB         22       2312 S 83 St       488-0345-000       C-2, RB       RB         23       2322-24 S 83 St       488-0344-001       C-2, RB       RB         24       2321 S 82 St       488-0327-000       C-2, RB       RB         25       2318-20 S 82 St       488-0242-001       C-2, RB       RB         26       2317 S 81 St       488-0261-000       C-2, RB       RB         27       2234 S 81 St       488-0218-000       C-2, RB       RB         28       2316 S 81 St       488-0218-000       C-2, RB       RB         29       2237 S 80 St       477-0614-000       C-2, RB       RB         30       2323 S 80 St       477-0595-000       C-2, RB       RB         31       2240 S 80 St       477-0595-000       C-2, RB       RB         32       2233 S 79 St       477-0579-001       C-2, RB       RB	16	2316 S 85 St	487-0003-003	C-2, RB	RB
18       2237-39 S 84 St       478-0492-000       C-2, RB       C-2         19       2315 S 84 St       487-0004-001       C-2, RB       RB         20       2316 S 84 St       488-0373-001       C-2, RB       RB         21       2319-21 S 83 St       488-0352-000       C-2, RB       RB         22       2312 S 83 St       488-0345-000       C-2, RB       RB         23       2322-24 S 83 St       488-0347-000       C-2, RB       RB         24       2321 S 82 St       488-0327-000       C-2, RB       RB         25       2318-20 S 82 St       488-0242-001       C-2, RB       RB         26       2317 S 81 St       488-0261-000       C-2, RB       RB         27       2234 S 81 St       488-0218-000       C-2, RB       RB         28       2316 S 81 St       488-0218-000       C-2, RB       RB         29       2237 S 80 St       477-0610-000       C-2, RB       RB         30       2323 S 80 St       477-0595-000       C-2, RB       RB         31       2240 S 80 St       477-0595-000       C-2, RB       RB         32       2233 S 79 St       477-0576-000       C-2, RB       RB	17	8416-18 W Lincoln Ave	478-0490-000	C-2, RB	C-2
20	18	2237-39 S 84 St	478-0492-000		C-2
21	19	2315 S 84 St	487-0004-001	C-2, RB	RB
22       2312 S 83 St       488-0345-000       C-2, RB       RB         23       2322-24 S 83 St       488-0344-001       C-2, RB       RB         24       2321 S 82 St       488-0327-000       C-2, RB       RB         25       2318-20 S 82 St       488-0242-001       C-2, RB       RB         26       2317 S 81 St       488-0242-000       C-2, RB       RB         27       2234 S 81 St       477-0614-000       C-2, RB       RB         28       2316 S 81 St       488-0218-000       C-2, RB       RB         29       2237 S 80 St       477-0610-000       C-2, RB       RB         30       2323 S 80 St       477-0836-000       C-2, RB       RB         31       2240 S 80 St       477-0595-000       C-2, RB       RB         32       2233 S 79 St       477-0591-000       C-2, RB       RB         33       2240 S 79 St       477-0579-001       C-2, RB       RB         34       2241 S 78 St       477-0557-000       C-2, RB       RB         35       2236 S 78 St       477-0556-000       C-2, RB       RB         36       2240 S 78 ST       477-0550-001       C-2, RB       RB <td< td=""><td>20</td><td>2316 S 84 St</td><td>488-0373-001</td><td>C-2, RB</td><td>RB</td></td<>	20	2316 S 84 St	488-0373-001	C-2, RB	RB
23       2322-24 S 83 St       488-0344-001       C-2, RB       RB         24       2321 S 82 St       488-0327-000       C-2, RB       RB         25       2318-20 S 82 St       488-0242-001       C-2, RB       RB         26       2317 S 81 St       488-0261-000       C-2, RB       RB         27       2234 S 81 St       477-0614-000       C-2, RB       RB         28       2316 S 81 St       488-0218-000       C-2, RB       RB         29       2237 S 80 St       477-0610-000       C-2, RB       RB         30       2323 S 80 St       477-0595-000       C-2, RB       RB         31       2240 S 80 St       477-0595-000       C-2, RB       RB         32       2233 S 79 St       477-0591-000       C-2, RB       RB         33       2240 S 79 St       477-0579-001       C-2, RB       RB         34       2241 S 78 St       477-0576-000       C-2, RB       RB         35       2236 S 78 St       477-0556-000       C-2, RB       RB         36       2240 S 77 St       477-0550-001       C-2, RB       RB         37       7726 W Lincoln Ave       477-0550-001       C-2, RB       RB	21	2319-21 S 83 St	488-0352-000	C-2, RB	RB
24       2321 S 82 St       488-0327-000       C-2, RB       RB         25       2318-20 S 82 St       488-0242-001       C-2, RB       RB         26       2317 S 81 St       488-0261-000       C-2, RB       RB         27       2234 S 81 St       477-0614-000       C-2, RB       RB         28       2316 S 81 St       488-0218-000       C-2, RB       RB         29       2237 S 80 St       477-0610-000       C-2, RB       RB         30       2323 S 80 St       477-0595-000       C-2, RB       RB         31       2240 S 80 St       477-0595-000       C-2, RB       RB         32       2233 S 79 St       477-0591-000       C-2, RB       RB         33       2240 S 79 St       477-0576-000       C-2, RB       RB         34       2241 S 78 St       477-0576-000       C-2, RB       RB         35       2236 S 78 St       477-0556-000       C-2, RB       RB         36       2240 S 78 ST       477-0554-000       C-2, RB       RB         37       7726 W Lincoln Ave       477-0550-001       C-2, RB       RB         39       2233-35 S 77 St       477-0550-001       C-2, RB       RB	22	2312 S 83 St	488-0345-000	C-2, RB	RB
25       2318-20 S 82 St       488-0242-001       C-2, RB       RB         26       2317 S 81 St       488-0261-000       C-2, RB       RB         27       2234 S 81 St       477-0614-000       C-2, RB       RB         28       2316 S 81 St       488-0218-000       C-2, RB       RB         29       2237 S 80 St       477-0610-000       C-2, RB       RB         30       2323 S 80 St       477-0836-000       C-2, RB       RB         31       2240 S 80 St       477-0595-000       C-2, RB       RB         32       2233 S 79 St       477-0591-000       C-2, RB       RB         33       2240 S 79 St       477-0579-001       C-2, RB       RB         34       2241 S 78 St       477-0576-000       C-2, RB       RB         35       2236 S 78 St       477-0557-000       C-2, RB       RB         36       2240 S 78 ST       477-0554-000       C-2, RB       RB         37       7726 W Lincoln Ave       477-0553-000       C-2, RB       RB         39       2233-35 S 77 St       477-0550-001       C-2, RB       RB         40       2317 S 77 St       488-0046-000       C-2, RB       RB	23	2322-24 S 83 St	488-0344-001	C-2, RB	RB
26       2317 S 81 St       488-0261-000       C-2, RB       RB         27       2234 S 81 St       477-0614-000       C-2, RB       RB         28       2316 S 81 St       488-0218-000       C-2, RB       RB         29       2237 S 80 St       477-0610-000       C-2, RB       RB         30       2323 S 80 St       477-0836-000       C-2, RB       RB         31       2240 S 80 St       477-0595-000       C-2, RB       RB         32       2233 S 79 St       477-0591-000       C-2, RB       RB         33       2240 S 79 St       477-0579-001       C-2, RB       RB         34       2241 S 78 St       477-0576-000       C-2, RB       RB         35       2236 S 78 St       477-0557-000       C-2, RB       RB         36       2240 S 78 ST       477-0556-000       C-2, RB       RB         37       7726 W Lincoln Ave       477-0554-000       C-2, RB       RB         38       7718 W Lincoln Ave       477-0550-001       C-2, RB       RB         40       2317 S 77 St       488-0046-000       C-2, RB       RB         41       2232 S 77 St       477-0540-000       C-2, RB       RB	24	2321 S 82 St	488-0327-000	C-2, RB	RB
27       2234 S 81 St       477-0614-000       C-2, RB       RB         28       2316 S 81 St       488-0218-000       C-2, RB       RB         29       2237 S 80 St       477-0610-000       C-2, RB       RB         30       2323 S 80 St       477-0836-000       C-2, RB       RB         31       2240 S 80 St       477-0595-000       C-2, RB       RB         32       2233 S 79 St       477-0591-000       C-2, RB       RB         33       2240 S 79 St       477-0579-001       C-2, RB       RB         34       2241 S 78 St       477-0576-000       C-2, RB       RB         35       2236 S 78 St       477-0557-000       C-2, RB       RB         36       2240 S 78 ST       477-0556-000       C-2, RB       RB         37       7726 W Lincoln Ave       477-0554-000       C-2, RB       RB         38       7718 W Lincoln Ave       477-0550-001       C-2, RB       RB         40       2317 S 77 St       488-0046-000       C-2, RB       RB         41       2232 S 77 St       477-0540-000       C-2, RB       RB         42       2316 S 77 St       488-0025-000       C-2, RB       RB	25	2318-20 S 82 St	488-0242-001	C-2, RB	RB
28       2316 S 81 St       488-0218-000       C-2, RB       RB         29       2237 S 80 St       477-0610-000       C-2, RB       RB         30       2323 S 80 St       477-0836-000       C-2, RB       RB         31       2240 S 80 St       477-0595-000       C-2, RB       RB         32       2233 S 79 St       477-0591-000       C-2, RB       RB         33       2240 S 79 St       477-0579-001       C-2, RB       RB         34       2241 S 78 St       477-0576-000       C-2, RB       RB         35       2236 S 78 St       477-0557-000       C-2, RB       RB         36       2240 S 78 ST       477-0556-000       C-2, RB       RB         37       7726 W Lincoln Ave       477-0554-000       C-2, RB       RB         38       7718 W Lincoln Ave       477-0553-000       C-2, RB       RB         39       2233-35 S 77 St       477-0550-001       C-2, RB       RB         40       2317 S 77 St       488-0046-000       C-2, RB       RB         41       2232 S 77 St       477-0540-000       C-2, RB       RB         42       2316 S 77 St       488-0025-000       C-2, RB       RB	26	2317 S 81 St	488-0261-000	C-2, RB	RB
29       2237 S 80 St       477-0610-000       C-2, RB       RB         30       2323 S 80 St       477-0836-000       C-2, RB       RB         31       2240 S 80 St       477-0595-000       C-2, RB       RB         32       2233 S 79 St       477-0591-000       C-2, RB       RB         33       2240 S 79 St       477-0579-001       C-2, RB       RB         34       2241 S 78 St       477-0576-000       C-2, RB       RB         35       2236 S 78 St       477-0557-000       C-2, RB       RB         36       2240 S 78 ST       477-0556-000       C-2, RB       RB         37       7726 W Lincoln Ave       477-0554-000       C-2, RB       RB         38       7718 W Lincoln Ave       477-0550-001       C-2, RB       RB         40       2317 S 77 St       488-0046-000       C-2, RB       RB         41       2232 S 77 St       477-0540-000       C-2, RB       RB         42       2316 S 77 St       488-0025-000       C-2, RB       RB         43       2255-57 S 76 St       477-0820-000       C-2, RB       RB         44       2315 S 76 St       476-0660-000       C-2, RB       RB <td>27</td> <td>2234 S 81 St</td> <td>477-0614-000</td> <td>C-2, RB</td> <td>RB</td>	27	2234 S 81 St	477-0614-000	C-2, RB	RB
30	28	2316 S 81 St	488-0218-000	C-2, RB	RB
31       2240 S 80 St       477-0595-000       C-2, RB       RB         32       2233 S 79 St       477-0591-000       C-2, RB       RB         33       2240 S 79 St       477-0579-001       C-2, RB       RB         34       2241 S 78 St       477-0576-000       C-2, RB       RB         35       2236 S 78 St       477-0557-000       C-2, RB       RB         36       2240 S 78 ST       477-0556-000       C-2, RB       RB         37       7726 W Lincoln Ave       477-0554-000       C-2, RB       RB         38       7718 W Lincoln Ave       477-0553-000       C-2, RB       RB         39       2233-35 S 77 St       477-0550-001       C-2, RB       RB         40       2317 S 77 St       488-0046-000       C-2, RB       RB         41       2232 S 77 St       477-0540-000       C-2, RB       RB         42       2316 S 77 St       488-0025-000       C-2, RB       RB         43       2255-57 S 76 St       477-0820-000       C-2, RB       RB         44       2315 S 76 St       488-0002-003       C-2, RB       RB         45       2256 S 76 St       476-0660-000       C-2, RB       RB <td>29</td> <td>2237 S 80 St</td> <td>477-0610-000</td> <td>C-2, RB</td> <td>RB</td>	29	2237 S 80 St	477-0610-000	C-2, RB	RB
32       2233 S 79 St       477-0591-000       C-2, RB       RB         33       2240 S 79 St       477-0579-001       C-2, RB       RB         34       2241 S 78 St       477-0576-000       C-2, RB       RB         35       2236 S 78 St       477-0557-000       C-2, RB       RB         36       2240 S 78 ST       477-0556-000       C-2, RB       RB         37       7726 W Lincoln Ave       477-0554-000       C-2, RB       RB         38       7718 W Lincoln Ave       477-0553-000       C-2, RB       RB         39       2233-35 S 77 St       477-0550-001       C-2, RB       RB         40       2317 S 77 St       488-0046-000       C-2, RB       RB         41       2232 S 77 St       477-0540-000       C-2, RB       RB         42       2316 S 77 St       488-0025-000       C-2, RB       RB         43       2255-57 S 76 St       477-0820-000       C-2, RB       RB         44       2315 S 76 St       488-0002-003       C-2, RB       RB         45       2256 S 76 St       476-0660-000       C-2, RB       RB	30	2323 S 80 St	477-0836-000	C-2, RB	RB
33	31	2240 S 80 St	477-0595-000	C-2, RB	RB
34       2241 S 78 St       477-0576-000       C-2, RB       RB         35       2236 S 78 St       477-0557-000       C-2, RB       RB         36       2240 S 78 ST       477-0556-000       C-2, RB       RB         37       7726 W Lincoln Ave       477-0554-000       C-2, RB       RB         38       7718 W Lincoln Ave       477-0553-000       C-2, RB       RB         39       2233-35 S 77 St       477-0550-001       C-2, RB       RB         40       2317 S 77 St       488-0046-000       C-2, RB       RB         41       2232 S 77 St       477-0540-000       C-2, RB       RB         42       2316 S 77 St       488-0025-000       C-2, RB       RB         43       2255-57 S 76 St       477-0820-000       C-2, RB       RB         44       2315 S 76 St       488-0002-003       C-2, RB       RB         44       2315 S 76 St       476-0660-000       C-2, RB       RB	32	2233 S 79 St	477-0591-000	C-2, RB	RB
35       2236 S 78 St       477-0557-000       C-2, RB       RB         36       2240 S 78 ST       477-0556-000       C-2, RB       RB         37       7726 W Lincoln Ave       477-0554-000       C-2, RB       RB         38       7718 W Lincoln Ave       477-0553-000       C-2, RB       RB         39       2233-35 S 77 St       477-0550-001       C-2, RB       RB         40       2317 S 77 St       488-0046-000       C-2, RB       RB         41       2232 S 77 St       477-0540-000       C-2, RB       RB         42       2316 S 77 St       488-0025-000       C-2, RB       RB         43       2255-57 S 76 St       477-0820-000       C-2, RB       RB         44       2315 S 76 St       488-0002-003       C-2, RB       C-2         45       2256 S 76 St       476-0660-000       C-2, RB       RB	33	2240 S 79 St	477-0579-001	C-2, RB	RB
36       2240 S 78 ST       477-0556-000       C-2, RB       RB         37       7726 W Lincoln Ave       477-0554-000       C-2, RB       RB         38       7718 W Lincoln Ave       477-0553-000       C-2, RB       RB         39       2233-35 S 77 St       477-0550-001       C-2, RB       RB         40       2317 S 77 St       488-0046-000       C-2, RB       RB         41       2232 S 77 St       477-0540-000       C-2, RB       RB         42       2316 S 77 St       488-0025-000       C-2, RB       RB         43       2255-57 S 76 St       477-0820-000       C-2, RB       RB         44       2315 S 76 St       488-0002-003       C-2, RB       C-2         45       2256 S 76 St       476-0660-000       C-2, RB       RB	34	2241 S 78 St	477-0576-000	C-2, RB	RB
37       7726 W Lincoln Ave       477-0554-000       C-2, RB       RB         38       7718 W Lincoln Ave       477-0553-000       C-2, RB       RB         39       2233-35 S 77 St       477-0550-001       C-2, RB       RB         40       2317 S 77 St       488-0046-000       C-2, RB       RB         41       2232 S 77 St       477-0540-000       C-2, RB       RB         42       2316 S 77 St       488-0025-000       C-2, RB       RB         43       2255-57 S 76 St       477-0820-000       C-2, RB       RB         44       2315 S 76 St       488-0002-003       C-2, RB       C-2         45       2256 S 76 St       476-0660-000       C-2, RB       RB	35	2236 S 78 St	477-0557-000	C-2, RB	RB
38       7718 W Lincoln Ave       477-0553-000       C-2, RB       RB         39       2233-35 S 77 St       477-0550-001       C-2, RB       RB         40       2317 S 77 St       488-0046-000       C-2, RB       RB         41       2232 S 77 St       477-0540-000       C-2, RB       RB         42       2316 S 77 St       488-0025-000       C-2, RB       RB         43       2255-57 S 76 St       477-0820-000       C-2, RB       RB         44       2315 S 76 St       488-0002-003       C-2, RB       C-2         45       2256 S 76 St       476-0660-000       C-2, RB       RB	36	2240 S 78 ST	477-0556-000	C-2, RB	RB
39	37	7726 W Lincoln Ave	477-0554-000	C-2, RB	RB
40       2317 S 77 St       488-0046-000       C-2, RB       RB         41       2232 S 77 St       477-0540-000       C-2, RB       RB         42       2316 S 77 St       488-0025-000       C-2, RB       RB         43       2255-57 S 76 St       477-0820-000       C-2, RB       RB         44       2315 S 76 St       488-0002-003       C-2, RB       C-2         45       2256 S 76 St       476-0660-000       C-2, RB       RB	38	7718 W Lincoln Ave	477-0553-000	C-2, RB	RB
41       2232 S 77 St       477-0540-000       C-2, RB       RB         42       2316 S 77 St       488-0025-000       C-2, RB       RB         43       2255-57 S 76 St       477-0820-000       C-2, RB       RB         44       2315 S 76 St       488-0002-003       C-2, RB       C-2         45       2256 S 76 St       476-0660-000       C-2, RB       RB	39	2233-35 S 77 St	477-0550-001	C-2, RB	RB
42       2316 S 77 St       488-0025-000       C-2, RB       RB         43       2255-57 S 76 St       477-0820-000       C-2, RB       RB         44       2315 S 76 St       488-0002-003       C-2, RB       C-2         45       2256 S 76 St       476-0660-000       C-2, RB       RB	40	2317 S 77 St	488-0046-000	C-2, RB	RB
43       2255-57 S 76 St       477-0820-000       C-2, RB       RB         44       2315 S 76 St       488-0002-003       C-2, RB       C-2         45       2256 S 76 St       476-0660-000       C-2, RB       RB	41	2232 S 77 St	477-0540-000	C-2, RB	RB
44 2315 S 76 St 488-0002-003 C-2, RB C-2 45 2256 S 76 St 476-0660-000 C-2, RB RB	42	2316 S 77 St	488-0025-000	C-2, RB	RB
45 2256 S 76 St 476-0660-000 C-2, RB RB	43	2255-57 S 76 St	477-0820-000	C-2, RB	RB
· ·	44	2315 S 76 St	488-0002-003	C-2, RB	C-2
46 7530 W Lincoln Ave 476-0659-000 C-2, RB C-2			476-0660-000		
	46	7530 W Lincoln Ave	476-0659-000	C-2, RB	C-2


Map ID	Address	Taxkey	<b>Existing Zoning</b>	<b>Proposed Zoning</b>
47	2316 S 76 St	489-0361-001	C-2, RB	RB
48	2257 S 75 St	476-0655-000	C-2, RB	RB
49	2321 S 75 St	489-0335-000	C-2, RB	RB
50	2318 S 75 St	489-0330-000	C-2, RB	RB
51	2319 S 74 St	489-0307-000	C-2, RB	RB
52	2318 S 74 St	489-0299-000	C-2, RB	RB
53	2323 S 73 St	489-0278-000	C-2, RB	RB
54	2318 S 73 St	489-0270-002	C-2, RB	RB
55	2319 S 72 St	489-0246-000	C-2, RB	RB
EG	2307-2353 S 60 St & 6021-	400 0004 004	C 2 DD	DC
56	6023 W Lincoln Ave	490-0001-001	C-2, RB	RC
57	5923 W Lincoln Ave	491-0148-000	C-2, RB	C-2
58	5909 W Lincoln Ave	491-0147-000	C-2, RB	C-2
59	5330 W Lincoln Ave	474-0012-000	C-2	M-1
60	5318 W Lincoln Ave	474-0011-001	M-1, C-2	M-1
61	5300 W Lincoln Ave	474-0010-002	M-1, C-2	M-1
62	52** W Lincoln Ave	474-0010-005	C-2	M-1
63	5132-5202 W Lincoln Ave	474-0008-003	M-1, C-2	M-1
64	5000-16 W Lincoln Ave	474-0007-003	M-1, C-2	M-1







# 59-6000 Block W. LINCOLNAVE. 57 58 15 9N29 8 15 9N29 8





# CITY OF WEST ALLIS NOTICE OF PUBLIC HEARING

Tuesday, October 18, 2022 7:00 p.m.

Natalee and Thomas Wegmann 2316 S 77th St West Allis, WI 53219

NOTICE IS HEREBY GIVEN that the Common Council of the City of West Allis will conduct a public hearing on Tuesday October 18, 2022, at 7:00 P.M., or soon thereafter in the Common Council Chambers of West Allis City Hall, 7525 W. Greenfield Avenue, West Allis, Wisconsin on the:

Ordinance to amend section 19.01, the Official West Allis Zoning Map, for certain properties along the W. Lincoln Ave. corridor in alignment with the 2040 Comprehensive Plan.

Additional project information, comments or questions or concerns can be addressed by emailing planning@westalliswi.gov or calling 414-302-8460.

You may express your opinion in writing to the <u>clerk@westalliswi.gov</u>, prior to the meeting, or in person at the public hearing at the above date, time and location.

Dated at West Allis, Wisconsin, this September 16 City Clerk PUBLISH: September 23, 2022 and September 30, 2022 O-2022-0145

### NONDISCRIMINATION STATEMENT

The City of West Allis does not discriminate against individuals on the basis of race, color, religion, age, marital or veterans' status, sex, national origin, disability or any other legally protected status in the admission or access to, or treatment or employment in, its services, programs or activities.

### AMERICANS WITH DISABILITIES ACT NOTICE

Upon reasonable notice, the City will furnish appropriate auxiliary aids and services, when necessary, to afford individuals with disabilities an equal opportunity to participate in and enjoy benefits of a service, program or activity provided by the City.

## LIMITED ENGLISH PROFICIENCY STATEMENT

It is the policy of the City of West Allis to provide language access services to populations of persons with Limited English Proficiency (LEP) who are eligible to be served or likely to be directly affected by our programs. Such services will be focused on providing meaningful access to our programs, services and/or benefits



September 16, 2022

RE: Ordinance to amend section 19.01, the Official West Allis Zoning Map, for certain properties along the W. Lincoln Ave. corridor in alignment with the 2040 Comprehensive Plan

Dear property owner,

This letter is an invitation to attend the public hearing regarding rezoning properties along the Lincoln Ave corridor. Your property has been identified as a potential candidate for rezoning by the City of West Allis Common Council.

Most proposed rezonings will change a property's zoning from "split" (ex: C-2 commercial and RB residential) to the most appropriate district of the two. Properties directly along Lincoln Ave will typically be adjusted to solely a commercial district while properties that are not directly along Lincoln Ave will typically be adjusted to a residential-only district.

The proposed zoning changes are intended to:

- 1. Eliminate split zoning (where a single property is in multiple zoning districts) to avoid confusion
- 2. Align the corridor's zoning with the 2040 Comprehensive Plan and Future Land Use Map
- 3. Encourage more organized and consistent development
- 4. Guide future development towards the City's vision of a vibrant, active, commercial and residential mixed-use corridor

## What this means for you

Zoning districts determine what uses are allowed and how a given property can be built upon. In most cases, rezoned properties will be unaffected. If rezoned, any existing uses will be allowed to continue to operate. Rezoning may impact what a property can be used for in the future and how new structures on the property can be built.

### **Public Meeting Information**

Location: City Hall, 7525 W. Greenfield Ave.

**Date:** Tuesday, October 18

**Time:** 7:00 pm

If you have questions, please contact the Planning & Zoning office at <u>planning@westalliswi.gov</u>, or by calling Steve Schaer at (414) 302-8466 or Zac Roder at (414) 302-8465.

Steven J. Schaer, AICP

Manager, Planning & Zoning Office


City of West Allis


# **Lincoln Ave Corridor Rezonings**


11601 W Lincoln Ave - 2606-10 S 117 St	Map ID	Address	Taxkey	Existing Zoning	
2005-105 T17 ST 2 9333 W Lincoln Ave 486-0012-001 RA-3, RC C-2 3 2213 S 93 St 479-0775-000 C-2, RB RB 4 2214 S 93 St 479-0802-000 C-2, RB RB 5 2215 S 92 St 479-096-000 C-2, RB RB 6 9121-27 W Lincoln Ave 487-0091-000 C-2, RB C-2 7 9105 W Lincoln Ave 487-0091-000 C-2, RB C-2 8 8733 W Lincoln Ave 487-0011-000 C-2, RB C-2 9 8727 W Lincoln Ave 487-0012-000 C-2, RB C-2 10 8723 W Lincoln Ave 487-0013-000 C-2, RB C-2 11 8717 W Lincoln Ave 487-0013-000 C-2, RB C-2 12 87** W Lincoln Ave 487-0017-001 C-2, RB C-2 13 2319 S 86 St 487-0023-003 C-2, RB RB 14 2317 S 85 St 487-0023-003 C-2, RB RB 15 8516 W Lincoln Ave 478-0493-001 C-2, RB RB 16 2316 S 85 St 487-003-003 C-2, RB RB 17 8416-18 W Lincoln Ave 478-0490-000 C-2, RB RB 18 2237-39 S 84 St 478-0492-000 C-2, RB RB 20 2316 S 84 St 487-0024-000 C-2, RB RB 21 2319-21 S 83 St 488-0352-000 C-2, RB RB 22 2312 S 83 St 488-0352-000 C-2, RB RB 23 2322-24 S 83 St 488-0352-000 C-2, RB RB 24 2321 S 82 St 488-0327-000 C-2, RB RB 25 2318-20 S 82 St 488-0345-000 C-2, RB RB 26 2317 S 81 St 488-0344-001 C-2, RB RB 27 2234 S 81 St 488-034-000 C-2, RB RB 28 2316 S 81 St 488-034-000 C-2, RB RB 29 2237 S 80 St 488-034-000 C-2, RB RB 20 2316 S 84 St 488-034-000 C-2, RB RB 21 2319-21 S 83 St 488-034-000 C-2, RB RB 24 2321 S 82 St 488-0327-000 C-2, RB RB 25 2318-20 S 82 St 488-0327-000 C-2, RB RB 26 2317 S 81 St 488-034-000 C-2, RB RB 27 2234 S 81 St 488-034-000 C-2, RB RB 28 236 S 81 St 488-034-000 C-2, RB RB 29 2237 S 80 St 477-0614-000 C-2, RB RB 30 2232 S 80 St 477-0636-000 C-2, RB RB 31 2240 S 80 St 477-0595-000 C-2, RB RB 32 2233 S 79 St 477-0556-000 C-2, RB RB 33 2240 S 78 St 477-0556-000 C-2, RB RB 34 2241 S 78 St 477-0556-000 C-2, RB RB 35 2236 S 76 St 477-0550-001 C-2, RB RB 36 2240 S 78 ST 477-0550-001 C-2, RB RB 37 7726 W Lincoln Ave 477-0550-000 C-2, RB RB 38 7718 W Lincoln Ave 477-0550-000 C-2, RB RB 39 2233-35 S 77 St 477-0550-000 C-2, RB RB 31 2240 S 78 St 477-0550-000 C-2, RB RB 31 2240 S 76 St 477-0550-000 C-2, RB RB 31 2255-57 S 76 St 477-0560-000 C-2, RB RB 34 2255-57 S 76 St	1	11601 W Lincoln Ave -	183 0000 003		PC
3	ı	2606-10 S 117 St	403-9999-002	NA-1, NA-3, NO	NO
4         2214 S 93 St         479-0802-000         C-2, RB         RB           5         2215 S 92 St         479-0796-000         C-2, RB         C-2           6         9121-27 W Lincoln Ave         487-0091-000         C-2, RB         C-2           7         9105 W Lincoln Ave         487-0011-000         C-2, RB         C-2           8         8733 W Lincoln Ave         487-0012-000         C-2, RB         C-2           9         8727 W Lincoln Ave         487-0013-000         C-2, RB         C-2           10         8723 W Lincoln Ave         487-0013-000         C-2, RB         C-2           11         8717 W Lincoln Ave         487-0014-000         C-2, RB         C-2           12         87** W Lincoln Ave         487-0023-003         C-2, RB         C-2           13         2319 S 86 St         487-0028-001         C-2, RB         RB           14         2317 S 85 St         487-0028-001         C-2, RB         RB           15         8516 W Lincoln Ave         478-0493-001         C-2, RB         RB           17         8416-18 W Lincoln Ave         478-0492-000         C-2, RB         RB           17         8416-18 W Lincoln Ave         478-0492-000		9333 W Lincoln Ave	486-0012-001	RA-3, RC	C-2
5         2215 S 92 St         479-0796-000         C-2, RB         RB           6         9121-27 W Lincoln Ave         487-0091-000         C-2, RB         C-2           7         9105 W Lincoln Ave         487-0010-000         C-2, RB         C-2           8         8733 W Lincoln Ave         487-0011-000         C-2, RB         C-2           9         8727 W Lincoln Ave         487-0013-000         C-2, RB         C-2           10         8723 W Lincoln Ave         487-0014-000         C-2, RB         C-2           11         8717 W Lincoln Ave         487-0014-000         C-2, RB         C-2           12         87** W Lincoln Ave         487-0023-003         C-2, RB         C-2           13         2319 S 86 St         487-0028-001         C-2, RB         RB           14         2317 S 85 St         487-0028-001         C-2, RB         RB           15         8516 W Lincoln Ave         478-0493-001         C-2, RB         RC           16         2316 S 85 St         487-0003-003         C-2, RB         RB           17         8416-18 W Lincoln Ave         478-0490-000         C-2, RB         C-2           18         22315 S 84 St         487-0001-000         C-2, RB	3	2213 S 93 St	479-0775-000	C-2, RB	RB
6 9121-27 W Lincoln Ave 487-0091-000 C-2, RB C-2 7 9105 W Lincoln Ave 487-0088-001 C-2, RB C-2 8 8733 W Lincoln Ave 487-0011-000 C-2, RB C-2 9 8727 W Lincoln Ave 487-0012-000 C-2, RB C-2 10 8723 W Lincoln Ave 487-0013-000 C-2, RB C-2 11 8717 W Lincoln Ave 487-0013-000 C-2, RB C-2 12 87** W Lincoln Ave 487-0017-001 C-2, RB C-2 13 2319 S 86 St 487-0023-003 C-2, RB RB 14 2317 S 85 St 487-0023-003 C-2, RB RB 15 8516 W Lincoln Ave 478-0493-001 C-2, RB RB 16 2316 S 85 St 487-003-003 C-2, RB RB 17 8416-18 W Lincoln Ave 478-0493-001 C-2, RB RB 17 8416-18 W Lincoln Ave 478-0490-000 C-2, RB RB 18 2237-39 S 84 St 478-0492-000 C-2, RB RB 20 2316 S 84 St 488-0373-001 C-2, RB RB 21 2319-21 S 83 St 488-0345-000 C-2, RB RB 22 2312 S 83 St 488-0345-000 C-2, RB RB 23 2322-24 S 83 St 488-0345-000 C-2, RB RB 24 2321 S 82 St 488-0344-001 C-2, RB RB 25 2318-20 S 82 St 488-0344-001 C-2, RB RB 26 2317 S 81 St 488-0241-000 C-2, RB RB 27 2234 S 81 St 488-0261-000 C-2, RB RB 28 2316 S 81 St 488-0261-000 C-2, RB RB 29 2237 S 80 St 477-0614-000 C-2, RB RB 29 2237 S 80 St 477-0636-000 C-2, RB RB 30 2323 S 80 St 477-0836-000 C-2, RB RB 31 2240 S 80 St 477-0836-000 C-2, RB RB 32 2233 S 79 St 477-0595-000 C-2, RB RB 33 2240 S 79 St 477-0595-000 C-2, RB RB 34 2241 S 78 St 477-0595-000 C-2, RB RB 35 2236 S 78 St 477-0595-000 C-2, RB RB 36 2240 S 79 St 477-0595-000 C-2, RB RB 37 7726 W Lincoln Ave 477-0554-000 C-2, RB RB 38 7718 W Lincoln Ave 477-0554-000 C-2, RB RB 39 2233 S S 77 St 477-0554-000 C-2, RB RB 40 2315 S 75 St 477-0540-000 C-2, RB RB 41 2232 S 77 St 477-0540-000 C-2, RB RB 42 2316 S 77 St 488-0025-000 C-2, RB RB 43 2255-57 S 76 St 477-0600-000 C-2, RB RB 44 2315 S 76 St 477-0600-000 C-2, RB RB 45 2256 S 76 St 477-0600-000 C-2, RB RB 46 2315 S 76 St 477-0600-000 C-2, RB RB 47 2236 S 77 St 477-0600-000 C-2, RB RB 48 2255-57 S 76 St 477-0600-000 C-2, RB RB 48 2255-57 S 76 St 477-0600-000 C-2, RB RB		2214 S 93 St	479-0802-000	C-2, RB	RB
7 9105 W Lincoln Ave 487-0088-001 C-2, RB C-2 8 8733 W Lincoln Ave 487-0011-000 C-2, RB C-2 9 8727 W Lincoln Ave 487-0013-000 C-2, RB C-2 10 8723 W Lincoln Ave 487-0013-000 C-2, RB C-2 11 8717 W Lincoln Ave 487-0013-000 C-2, RB C-2 12 87** W Lincoln Ave 487-0014-000 C-2, RB C-2 13 2319 S 86 St 487-0023-003 C-2, RB RB 14 2317 S 85 St 487-0028-001 C-2, RB RB 15 8516 W Lincoln Ave 478-0493-001 C-2, RB RB 16 2316 S 85 St 487-00208-001 C-2, RB RB 17 8416-18 W Lincoln Ave 478-0490-000 C-2, RB RB 18 2237-39 S 84 St 487-0004-001 C-2, RB RB 19 2315 S 84 St 487-0004-001 C-2, RB RB 20 2316 S 84 St 488-0373-001 C-2, RB RB 21 2319-21 S 83 St 488-0352-000 C-2, RB RB 22 2312 S 83 St 488-0352-000 C-2, RB RB 23 2322-24 S 83 St 488-0344-001 C-2, RB RB 24 2321 S 82 St 488-0344-001 C-2, RB RB 25 2318-20 S 82 St 488-0344-001 C-2, RB RB 26 2317 S 81 St 488-0344-001 C-2, RB RB 27 2234 S 81 St 488-0344-001 C-2, RB RB 28 23 2322-24 S 83 St 488-03404-001 C-2, RB RB 29 2312 S 82 St 488-0342-000 C-2, RB RB 20 2316 S 82 St 488-03404-001 C-2, RB RB 21 2319-21 S 83 St 488-0240-001 C-2, RB RB 22 2312 S 83 St 488-0344-001 C-2, RB RB 23 2322-24 S 83 St 488-0344-001 C-2, RB RB 24 2321 S 82 St 488-0344-001 C-2, RB RB 25 2318-20 S 82 St 488-0240-001 C-2, RB RB 26 2317 S 81 St 488-0240-001 C-2, RB RB 27 2234 S 81 St 488-0240-000 C-2, RB RB 28 2316 S 81 St 488-0240-000 C-2, RB RB 30 2323 S 80 St 477-0614-000 C-2, RB RB 31 2240 S 80 St 477-0595-000 C-2, RB RB 32 2233 S 80 St 477-0595-000 C-2, RB RB 33 2240 S 79 St 477-0595-000 C-2, RB RB 34 2241 S 78 St 477-0557-000 C-2, RB RB 35 2236 S 78 St 477-0557-000 C-2, RB RB 36 2240 S 78 ST 477-0556-000 C-2, RB RB 37 7726 W Lincoln Ave 477-0553-000 C-2, RB RB 38 7718 W Lincoln Ave 477-0550-000 C-2, RB RB 39 2233 S 80 St 477-0550-000 C-2, RB RB 40 2315 S 76 St 476-0660-000 C-2, RB RB 41 2232 S 77 St 488-0025-000 C-2, RB RB 42 2316 S 77 St 488-0025-000 C-2, RB RB 43 2255-57 S 76 St 476-0660-000 C-2, RB RB 44 2315 S 76 St 476-0660-000 C-2, RB RB	5	2215 S 92 St	479-0796-000	C-2, RB	RB
8 8733 W Lincoln Ave 487-0011-000 C-2, RB C-2 9 8727 W Lincoln Ave 487-0012-000 C-2, RB C-2 10 8723 W Lincoln Ave 487-0013-000 C-2, RB C-2 11 8717 W Lincoln Ave 487-0014-000 C-2, RB C-2 12 87** W Lincoln Ave 487-0014-001 C-2, RB C-2 13 2319 S 86 St 487-0028-003 C-2, RB RB 14 2317 S 85 St 487-0028-001 C-2, RB RB 15 8516 W Lincoln Ave 478-0493-001 C-2, RB RB 16 2316 S 85 St 487-0028-001 C-2, RB RB 17 8416-18 W Lincoln Ave 478-0493-001 C-2, RB RB 18 2237-39 S 84 St 487-0003-003 C-2, RB RB 19 2315 S 84 St 487-0004-000 C-2, RB C-2 19 2315 S 84 St 488-0492-000 C-2, RB RB 20 2316 S 84 St 488-0345-000 C-2, RB RB 21 2319-21 S 83 St 488-0345-000 C-2, RB RB 22 2312 S 83 St 488-0344-001 C-2, RB RB 23 2322-24 S 83 St 488-0344-001 C-2, RB RB 24 2321 S 82 St 488-0342-000 C-2, RB RB 25 2318-20 S 82 St 488-0342-000 C-2, RB RB 26 2317 S 81 St 488-0261-000 C-2, RB RB 27 2234 S 81 St 488-0261-000 C-2, RB RB 28 23 18 S 81 St 488-0261-000 C-2, RB RB 29 2237 S 80 St 477-0614-000 C-2, RB RB 30 2323 S 80 St 477-0614-000 C-2, RB RB 31 2240 S 80 St 477-0614-000 C-2, RB RB 32 2233 S 80 St 477-0614-000 C-2, RB RB 33 2220 S 82 St 488-0261-000 C-2, RB RB 34 2240 S 79 St 477-0595-000 C-2, RB RB 35 2233 S 79 St 477-0595-000 C-2, RB RB 36 2240 S 78 ST 477-0576-000 C-2, RB RB 37 7726 W Lincoln Ave 477-0556-000 C-2, RB RB 38 7718 W Lincoln Ave 477-0556-000 C-2, RB RB 39 2233-3 S 87 St 477-0556-000 C-2, RB RB 40 2317 S 77 St 488-0025-000 C-2, RB RB 41 2232 S 77 St 477-0550-000 C-2, RB RB 42 2231 S 77 St 488-0025-000 C-2, RB RB 43 2255-57 S 76 St 477-0550-000 C-2, RB RB 44 2315 S 76 St 477-0550-000 C-2, RB RB 45 2256 S 76 St 477-0560-000 C-2, RB RB 46 2255-57 S 76 St 477-0550-000 C-2, RB RB 47 2236 S 77 St 477-0550-000 C-2, RB RB 48 2255-57 S 76 St 477-0560-000 C-2, RB RB 48 2255-57 S 76 St 477-0560-000 C-2, RB RB 48 2255-57 S 76 St 477-0560-000 C-2, RB RB 49 2255-57 S 76 St 477-0560-000 C-2, RB RB 40 2316 S 77 St 488-0025-000 C-2, RB RB 41 2232 S 77 St 477-0560-000 C-2, RB RB 42 2316 S 77 St 488-0025-000 C-2, RB RB 43 2255-57 S 76 St 477-0560-000	6	9121-27 W Lincoln Ave	487-0091-000	C-2, RB	C-2
9 8727 W Lincoln Ave 487-0012-000 C-2, RB C-2 10 8723 W Lincoln Ave 487-0013-000 C-2, RB C-2 11 8717 W Lincoln Ave 487-0014-000 C-2, RB C-2 12 87** W Lincoln Ave 487-0017-001 C-2, RB C-2 13 2319 S 86 St 487-0023-003 C-2, RB RB 14 2317 S 85 St 487-0023-001 C-2, RB RB 15 8516 W Lincoln Ave 478-0493-001 C-2, RB RB 16 2316 S 85 St 487-0003-003 C-2, RB RB 17 8416-18 W Lincoln Ave 478-0493-001 C-2, RB RB 17 8416-18 W Lincoln Ave 478-0490-000 C-2, RB RB 19 2315 S 84 St 487-0004-001 C-2, RB RB 20 2316 S 84 St 488-0373-001 C-2, RB RB 21 2319-21 S 83 St 488-0352-000 C-2, RB RB 22 2312 S 83 St 488-0352-000 C-2, RB RB 23 2322-24 S 83 St 488-0352-000 C-2, RB RB 24 2321 S 82 St 488-0352-000 C-2, RB RB 25 2318-20 S 82 St 488-0327-000 C-2, RB RB 26 2317 S 81 St 488-0327-000 C-2, RB RB 27 2234 S 81 St 488-0327-000 C-2, RB RB 28 2318-20 S 82 St 488-0242-001 C-2, RB RB 29 2237 S 80 St 488-0242-001 C-2, RB RB 20 2316 S 81 St 488-0242-001 C-2, RB RB 21 2319-21 S 83 St 488-0242-001 C-2, RB RB 22 2312 S 83 St 488-0242-001 C-2, RB RB 23 2322-34 S 81 St 488-0240-000 C-2, RB RB 24 2321 S 81 St 488-0240-000 C-2, RB RB 25 2318-20 S 82 St 488-0240-000 C-2, RB RB 26 2317 S 81 St 488-0261-000 C-2, RB RB 27 2234 S 81 St 488-0261-000 C-2, RB RB 28 2316 S 81 St 488-0261-000 C-2, RB RB 29 2237 S 80 St 477-0610-000 C-2, RB RB 30 2323 S 80 St 477-0610-000 C-2, RB RB 31 2240 S 80 St 477-0690-000 C-2, RB RB 32 2223 S 79 St 477-0690-000 C-2, RB RB 33 2240 S 79 St 477-0590-000 C-2, RB RB 34 2241 S 78 St 477-0590-000 C-2, RB RB 35 2236 S 78 St 477-0590-000 C-2, RB RB 36 2240 S 79 St 477-0590-000 C-2, RB RB 37 7726 W Lincoln Ave 477-0550-000 C-2, RB RB 39 2233-S5 S 77 St 477-0550-000 C-2, RB RB 40 2315 S 76 St 478-0600-000 C-2, RB RB 41 2232 S 77 St 477-0560-000 C-2, RB RB 42 2316 S 77 St 477-0560-000 C-2, RB RB 43 2255-57 S 76 St 477-0600-000 C-2, RB RB 44 2315 S 76 St 478-0600-000 C-2, RB RB 44 2315 S 76 St 478-0600-000 C-2, RB RB 45 2256 S 76 St 476-0600-000 C-2, RB RB	7	9105 W Lincoln Ave	487-0088-001	C-2, RB	C-2
10 8723 W Lincoln Ave 487-0013-000 C-2, RB C-2 11 8717 W Lincoln Ave 487-0014-000 C-2, RB C-2 12 87** W Lincoln Ave 487-0017-001 C-2, RB C-2 13 2319 S 86 St 487-0023-003 C-2, RB RB 14 2317 S 85 St 487-0028-001 C-2, RB RB 15 8516 W Lincoln Ave 478-0493-001 C-2, RB RB 16 2316 S 85 St 487-003-003 C-2, RB RB 17 8416-18 W Lincoln Ave 478-0493-001 C-2, RB RB 17 8416-18 W Lincoln Ave 478-0493-000 C-2, RB C-2 18 2237-39 S 84 St 487-0004-000 C-2, RB RB 20 2316 S 84 St 487-0004-001 C-2, RB RB 21 2319-21 S 83 St 488-0352-000 C-2, RB RB 22 2312 S 83 St 488-0352-000 C-2, RB RB 23 2322-24 S 83 St 488-0345-000 C-2, RB RB 24 2321 S 82 St 488-0345-000 C-2, RB RB 25 2318-20 S 82 St 488-0345-000 C-2, RB RB 26 2317 S 81 St 488-0345-000 C-2, RB RB 27 2234 S 81 St 488-034001 C-2, RB RB 28 2316 S 81 St 488-0242-001 C-2, RB RB 29 2237 S 80 St 488-0242-001 C-2, RB RB 20 2316 S 84 St 488-0345-000 C-2, RB RB 21 2339-21 S 83 St 488-0345-000 C-2, RB RB 22 2318-20 S 82 St 488-0242-001 C-2, RB RB 23 2322-24 S 83 St 488-0242-001 C-2, RB RB 24 2321 S 81 St 488-0240-000 C-2, RB RB 25 2318-20 S 82 St 488-0240-000 C-2, RB RB 26 2317 S 81 St 488-0240-000 C-2, RB RB 27 2234 S 81 St 477-0614-000 C-2, RB RB 28 2316 S 81 St 477-0614-000 C-2, RB RB 30 2323 S 80 St 477-0610-000 C-2, RB RB 31 2240 S 80 St 477-0610-000 C-2, RB RB 32 2233 S 79 St 477-0610-000 C-2, RB RB 33 2240 S 79 St 477-06595-000 C-2, RB RB 34 2241 S 78 St 477-0595-000 C-2, RB RB 35 2236 S 78 St 477-0595-000 C-2, RB RB 36 2240 S 79 St 477-0595-000 C-2, RB RB 37 7726 W Lincoln Ave 477-0556-000 C-2, RB RB 38 7718 W Lincoln Ave 477-0556-000 C-2, RB RB 39 2233-35 S 77 St 477-0556-000 C-2, RB RB 40 2317 S 77 St 488-0046-000 C-2, RB RB 41 2232 S 77 St 477-0550-000 C-2, RB RB 42 2316 S 77 St 477-0550-000 C-2, RB RB 43 2255-57 S 76 St 477-06000 C-2, RB RB 44 2315 S 76 St 476-0660-000 C-2, RB RB 44 2315 S 76 St 476-0660-000 C-2, RB RB 44 2315 S 76 St 476-0660-000 C-2, RB RB	8	8733 W Lincoln Ave	487-0011-000	C-2, RB	C-2
11         8717 W Lincoln Ave         487-0014-000         C-2, RB         C-2           12         87** W Lincoln Ave         487-0017-001         C-2, RB         C-2           13         2319 S 86 St         487-0023-003         C-2, RB         RB           14         2317 S 85 St         487-0028-001         C-2, RB         RB           15         8516 W Lincoln Ave         478-0493-001         C-2, RB         RC           16         2316 S 85 St         487-0003-003         C-2, RB         RB           17         8416-18 W Lincoln Ave         478-0492-000         C-2, RB         C-2           18         2237-39 S 84 St         478-0492-000         C-2, RB         C-2           19         2315 S 84 St         487-0004-001         C-2, RB         RB           20         2316 S 84 St         488-0373-001         C-2, RB         RB           21         2319-21 S 83 St         488-0352-000         C-2, RB         RB           22         2312 S 83 St         488-0345-000         C-2, RB         RB           23         2322-24 S 83 St         488-0327-000         C-2, RB         RB           24         2321 S 82 St         488-0241-001         C-2, RB         RB <td>9</td> <td>8727 W Lincoln Ave</td> <td>487-0012-000</td> <td>C-2, RB</td> <td>C-2</td>	9	8727 W Lincoln Ave	487-0012-000	C-2, RB	C-2
12 87** W Lincoln Ave 487-0017-001 C-2, RB RB RB   13 2319 S 86 St 487-0023-003 C-2, RB RB   14 2317 S 85 St 487-0028-001 C-2, RB RB   15 8516 W Lincoln Ave 478-0493-001 C-2, RB RB   16 2316 S 85 St 487-0003-003 C-2, RB RB   17 8416-18 W Lincoln Ave 478-0490-000 C-2, RB C-2   18 2237-39 S 84 St 478-0492-000 C-2, RB C-2   19 2315 S 84 St 487-0004-001 C-2, RB RB   20 2316 S 84 St 487-0004-001 C-2, RB RB   20 2316 S 84 St 488-0373-001 C-2, RB RB   21 2319-21 S 83 St 488-0352-000 C-2, RB RB   22 2312 S 83 St 488-0345-000 C-2, RB RB   23 2322-24 S 83 St 488-0344-001 C-2, RB RB   24 2321 S 82 St 488-0344-001 C-2, RB RB   25 2318-20 S 82 St 488-0242-001 C-2, RB RB   26 2317 S 81 St 488-0242-001 C-2, RB RB   27 2234 S 81 St 488-0261-000 C-2, RB RB   28 2316 S 81 St 488-0261-000 C-2, RB RB   29 2237 S 80 St 477-0614-000 C-2, RB RB   29 2237 S 80 St 477-0614-000 C-2, RB RB   30 2323 S 80 St 477-0595-000 C-2, RB RB   31 2240 S 80 St 477-0595-000 C-2, RB RB   32 2233 S 79 St 477-0596-000 C-2, RB RB   33 2240 S 79 St 477-0596-000 C-2, RB RB   34 2241 S 78 St 477-0576-000 C-2, RB RB   35 2236 S 78 St 477-0576-000 C-2, RB RB   36 2240 S 78 ST 477-0576-000 C-2, RB RB   37 7726 W Lincoln Ave 477-0554-000 C-2, RB RB   38 7718 W Lincoln Ave 477-0553-000 C-2, RB RB   39 2233-35 S 77 St 477-0550-001 C-2, RB RB   40 22315 S 77 St 488-0025-000 C-2, RB RB   41 2232 S 77 St 488-0025-000 C-2, RB RB   42 2316 S 78 St 477-0550-001 C-2, RB RB   43 2255-57 S 76 St 477-0550-000 C-2, RB RB   44 2316 S 77 St 488-0025-000 C-2, RB RB   45 2256 S 76 St 476-0660-000 C-2, RB RB   46 2256 S 76 St 476-0660-000 C-2, RB RB   47 2256 S 76 St 476-0660-000 C-2, RB RB   48 2256 S 76 St 476-0660-000 C-2, RB RB   48 2256 S 76 St 476-0660-000 C-2, RB RB   48 2255-57 S 76 St 477-05000 C-2, RB RB   48 2255-57 S 76 St 477-05000 C-2, RB RB   48 2255-57 S 76 St 477-05000 C-2, RB RB   48 2255-57 S 76 St 477-05000 C-2, RB RB   48 2255-57 S 76 St 477-05000 C-2, RB RB   48 2255-57 S 76 St 477-05000 C-2, RB RB   48 2255-57 S 76 St 477-05000 C-2, RB RB   48 2255-57 S 76	10	8723 W Lincoln Ave	487-0013-000	C-2, RB	C-2
13	11	8717 W Lincoln Ave	487-0014-000	C-2, RB	C-2
14       2317 S 85 St       487-0028-001       C-2, RB       RB         15       8516 W Lincoln Ave       478-0493-001       C-2, RB       RC         16       2316 S 85 St       487-0003-003       C-2, RB       RB         17       8416-18 W Lincoln Ave       478-0490-000       C-2, RB       C-2         18       2237-39 S 84 St       478-0492-000       C-2, RB       C-2         19       2315 S 84 St       487-0004-001       C-2, RB       RB         20       2316 S 84 St       488-0352-000       C-2, RB       RB         21       2319-21 S 83 St       488-0345-000       C-2, RB       RB         22       2312 S 83 St       488-0345-000       C-2, RB       RB         23       2322-24 S 83 St       488-0344-001       C-2, RB       RB         24       2321 S 82 St       488-0327-000       C-2, RB       RB         25       2318-20 S 82 St       488-0261-000       C-2, RB       RB         26       2317 S 81 St       488-0261-000       C-2, RB       RB         27       2234 S 81 St       477-0614-000       C-2, RB       RB         28       2316 S 81 St       488-0218-000       C-2, RB       RB     <	12	87** W Lincoln Ave	487-0017-001	C-2, RB	C-2
15         8516 W Lincoln Ave         478-0493-001         C-2, RB         RB           16         2316 S 85 St         487-0003-003         C-2, RB         RB           17         8416-18 W Lincoln Ave         478-0490-000         C-2, RB         C-2           18         2237-39 S 84 St         478-0492-000         C-2, RB         C-2           19         2315 S 84 St         487-0004-001         C-2, RB         RB           20         2316 S 84 St         488-0373-001         C-2, RB         RB           21         2319-21 S 83 St         488-0352-000         C-2, RB         RB           21         2319-21 S 83 St         488-0345-000         C-2, RB         RB           23         2322-24 S 83 St         488-0344-001         C-2, RB         RB           23         2322-24 S 83 St         488-0344-001         C-2, RB         RB           24         2321 S 82 St         488-0341-000         C-2, RB         RB           25         2318-20 S 82 St         488-0241-000         C-2, RB         RB           26         2317 S 81 St         477-0614-000         C-2, RB         RB           27         2234 S 80 St         477-05900         C-2, RB         RB </td <td>13</td> <td>2319 S 86 St</td> <td>487-0023-003</td> <td>C-2, RB</td> <td>RB</td>	13	2319 S 86 St	487-0023-003	C-2, RB	RB
16       2316 S 85 St       487-0003-003       C-2, RB       RB         17       8416-18 W Lincoln Ave       478-0490-000       C-2, RB       C-2         18       2237-39 S 84 St       478-0492-000       C-2, RB       C-2         19       2315 S 84 St       487-0004-001       C-2, RB       RB         20       2316 S 84 St       488-0373-001       C-2, RB       RB         21       2319-21 S 83 St       488-0352-000       C-2, RB       RB         22       2312 S 83 St       488-0345-000       C-2, RB       RB         23       2322-24 S 83 St       488-0344-001       C-2, RB       RB         24       2321 S 82 St       488-0344-001       C-2, RB       RB         25       2318-20 S 82 St       488-0242-001       C-2, RB       RB         26       2317 S 81 St       488-0218-000       C-2, RB       RB         27       2234 S 81 St       488-0218-000       C-2, RB       RB         28       2316 S 81 St       477-0614-000       C-2, RB       RB         30       2323 S 80 St       477-0595-000       C-2, RB       RB         31       2240 S 79 St       477-0599-001       C-2, RB       RB	14	2317 S 85 St	487-0028-001	C-2, RB	RB
17       8416-18 W Lincoln Ave       478-0490-000       C-2, RB       C-2         18       2237-39 S 84 St       478-0492-000       C-2, RB       C-2         19       2315 S 84 St       487-0004-001       C-2, RB       RB         20       2316 S 84 St       488-0373-001       C-2, RB       RB         21       2319-21 S 83 St       488-0352-000       C-2, RB       RB         22       2312 S 83 St       488-0345-000       C-2, RB       RB         23       2322-24 S 83 St       488-0345-000       C-2, RB       RB         24       2321 S 82 St       488-0327-000       C-2, RB       RB         25       2318-20 S 82 St       488-0221-000       C-2, RB       RB         26       2317 S 81 St       488-0221-000       C-2, RB       RB         27       2234 S 81 St       477-0614-000       C-2, RB       RB         28       2316 S 81 St       477-0510-000       C-2, RB       RB         30       2323 S 80 St       477-0595-000       C-2, RB       RB         31       2240 S 80 St       477-0595-000       C-2, RB       RB         32       2233 S 79 St       477-0570-000       C-2, RB       RB	15	8516 W Lincoln Ave	478-0493-001	C-2, RB	RC
18       2237-39 S 84 St       478-0492-000       C-2, RB       C-2         19       2315 S 84 St       487-0004-001       C-2, RB       RB         20       2316 S 84 St       488-0373-001       C-2, RB       RB         21       2319-21 S 83 St       488-0352-000       C-2, RB       RB         22       2312 S 83 St       488-0345-000       C-2, RB       RB         23       2322-24 S 83 St       488-0344-001       C-2, RB       RB         24       2321 S 82 St       488-0327-000       C-2, RB       RB         25       2318-20 S 82 St       488-0327-000       C-2, RB       RB         26       2317 S 81 St       488-0242-001       C-2, RB       RB         27       2234 S 81 St       488-0261-000       C-2, RB       RB         28       2316 S 81 St       488-0218-000       C-2, RB       RB         29       2237 S 80 St       477-0614-000       C-2, RB       RB         30       2323 S 80 St       477-0595-000       C-2, RB       RB         31       2240 S 80 St       477-0595-000       C-2, RB       RB         32       2233 S 79 St       477-0579-001       C-2, RB       RB	16	2316 S 85 St	487-0003-003	C-2, RB	RB
18       2237-39 S 84 St       478-0492-000       C-2, RB       C-2         19       2315 S 84 St       487-0004-001       C-2, RB       RB         20       2316 S 84 St       488-0373-001       C-2, RB       RB         21       2319-21 S 83 St       488-0352-000       C-2, RB       RB         22       2312 S 83 St       488-0345-000       C-2, RB       RB         23       2322-24 S 83 St       488-0347-000       C-2, RB       RB         24       2321 S 82 St       488-0327-000       C-2, RB       RB         25       2318-20 S 82 St       488-0242-001       C-2, RB       RB         26       2317 S 81 St       488-0261-000       C-2, RB       RB         27       2234 S 81 St       488-0218-000       C-2, RB       RB         28       2316 S 81 St       488-0218-000       C-2, RB       RB         29       2237 S 80 St       477-0610-000       C-2, RB       RB         30       2323 S 80 St       477-0595-000       C-2, RB       RB         31       2240 S 80 St       477-0595-000       C-2, RB       RB         32       2233 S 79 St       477-0576-000       C-2, RB       RB	17	8416-18 W Lincoln Ave	478-0490-000	C-2, RB	C-2
20	18	2237-39 S 84 St	478-0492-000		C-2
21	19	2315 S 84 St	487-0004-001	C-2, RB	RB
22       2312 S 83 St       488-0345-000       C-2, RB       RB         23       2322-24 S 83 St       488-0344-001       C-2, RB       RB         24       2321 S 82 St       488-0327-000       C-2, RB       RB         25       2318-20 S 82 St       488-0242-001       C-2, RB       RB         26       2317 S 81 St       488-0242-000       C-2, RB       RB         27       2234 S 81 St       477-0614-000       C-2, RB       RB         28       2316 S 81 St       488-0218-000       C-2, RB       RB         29       2237 S 80 St       477-0610-000       C-2, RB       RB         30       2323 S 80 St       477-0836-000       C-2, RB       RB         31       2240 S 80 St       477-0595-000       C-2, RB       RB         32       2233 S 79 St       477-0591-000       C-2, RB       RB         33       2240 S 79 St       477-0579-001       C-2, RB       RB         34       2241 S 78 St       477-0576-000       C-2, RB       RB         35       2236 S 78 St       477-0557-000       C-2, RB       RB         36       2240 S 78 ST       477-0550-001       C-2, RB       RB <td< td=""><td>20</td><td>2316 S 84 St</td><td>488-0373-001</td><td>C-2, RB</td><td>RB</td></td<>	20	2316 S 84 St	488-0373-001	C-2, RB	RB
23       2322-24 S 83 St       488-0344-001       C-2, RB       RB         24       2321 S 82 St       488-0327-000       C-2, RB       RB         25       2318-20 S 82 St       488-0242-001       C-2, RB       RB         26       2317 S 81 St       488-0261-000       C-2, RB       RB         27       2234 S 81 St       477-0614-000       C-2, RB       RB         28       2316 S 81 St       488-0218-000       C-2, RB       RB         29       2237 S 80 St       477-0610-000       C-2, RB       RB         30       2323 S 80 St       477-0595-000       C-2, RB       RB         31       2240 S 80 St       477-0595-000       C-2, RB       RB         32       2233 S 79 St       477-0591-000       C-2, RB       RB         33       2240 S 79 St       477-0579-001       C-2, RB       RB         34       2241 S 78 St       477-0576-000       C-2, RB       RB         35       2236 S 78 St       477-0556-000       C-2, RB       RB         36       2240 S 77 St       477-0550-001       C-2, RB       RB         37       7726 W Lincoln Ave       477-0550-001       C-2, RB       RB	21	2319-21 S 83 St	488-0352-000	C-2, RB	RB
24       2321 S 82 St       488-0327-000       C-2, RB       RB         25       2318-20 S 82 St       488-0242-001       C-2, RB       RB         26       2317 S 81 St       488-0261-000       C-2, RB       RB         27       2234 S 81 St       477-0614-000       C-2, RB       RB         28       2316 S 81 St       488-0218-000       C-2, RB       RB         29       2237 S 80 St       477-0610-000       C-2, RB       RB         30       2323 S 80 St       477-0595-000       C-2, RB       RB         31       2240 S 80 St       477-0595-000       C-2, RB       RB         32       2233 S 79 St       477-0591-000       C-2, RB       RB         33       2240 S 79 St       477-0576-000       C-2, RB       RB         34       2241 S 78 St       477-0576-000       C-2, RB       RB         35       2236 S 78 St       477-0556-000       C-2, RB       RB         36       2240 S 78 ST       477-0554-000       C-2, RB       RB         37       7726 W Lincoln Ave       477-0550-001       C-2, RB       RB         39       2233-35 S 77 St       477-0550-001       C-2, RB       RB	22	2312 S 83 St	488-0345-000	C-2, RB	RB
25       2318-20 S 82 St       488-0242-001       C-2, RB       RB         26       2317 S 81 St       488-0261-000       C-2, RB       RB         27       2234 S 81 St       477-0614-000       C-2, RB       RB         28       2316 S 81 St       488-0218-000       C-2, RB       RB         29       2237 S 80 St       477-0610-000       C-2, RB       RB         30       2323 S 80 St       477-0836-000       C-2, RB       RB         31       2240 S 80 St       477-0595-000       C-2, RB       RB         32       2233 S 79 St       477-0591-000       C-2, RB       RB         33       2240 S 79 St       477-0579-001       C-2, RB       RB         34       2241 S 78 St       477-0576-000       C-2, RB       RB         35       2236 S 78 St       477-0557-000       C-2, RB       RB         36       2240 S 78 ST       477-0554-000       C-2, RB       RB         37       7726 W Lincoln Ave       477-0553-000       C-2, RB       RB         39       2233-35 S 77 St       477-0550-001       C-2, RB       RB         40       2317 S 77 St       488-0046-000       C-2, RB       RB	23	2322-24 S 83 St	488-0344-001	C-2, RB	RB
26       2317 S 81 St       488-0261-000       C-2, RB       RB         27       2234 S 81 St       477-0614-000       C-2, RB       RB         28       2316 S 81 St       488-0218-000       C-2, RB       RB         29       2237 S 80 St       477-0610-000       C-2, RB       RB         30       2323 S 80 St       477-0836-000       C-2, RB       RB         31       2240 S 80 St       477-0595-000       C-2, RB       RB         32       2233 S 79 St       477-0591-000       C-2, RB       RB         33       2240 S 79 St       477-0579-001       C-2, RB       RB         34       2241 S 78 St       477-0576-000       C-2, RB       RB         35       2236 S 78 St       477-0557-000       C-2, RB       RB         36       2240 S 78 ST       477-0556-000       C-2, RB       RB         37       7726 W Lincoln Ave       477-0554-000       C-2, RB       RB         38       7718 W Lincoln Ave       477-0550-001       C-2, RB       RB         40       2317 S 77 St       488-0046-000       C-2, RB       RB         41       2232 S 77 St       477-0540-000       C-2, RB       RB	24	2321 S 82 St	488-0327-000	C-2, RB	RB
27       2234 S 81 St       477-0614-000       C-2, RB       RB         28       2316 S 81 St       488-0218-000       C-2, RB       RB         29       2237 S 80 St       477-0610-000       C-2, RB       RB         30       2323 S 80 St       477-0836-000       C-2, RB       RB         31       2240 S 80 St       477-0595-000       C-2, RB       RB         32       2233 S 79 St       477-0591-000       C-2, RB       RB         33       2240 S 79 St       477-0579-001       C-2, RB       RB         34       2241 S 78 St       477-0576-000       C-2, RB       RB         35       2236 S 78 St       477-0557-000       C-2, RB       RB         36       2240 S 78 ST       477-0556-000       C-2, RB       RB         37       7726 W Lincoln Ave       477-0554-000       C-2, RB       RB         38       7718 W Lincoln Ave       477-0550-001       C-2, RB       RB         40       2317 S 77 St       488-0046-000       C-2, RB       RB         41       2232 S 77 St       477-0540-000       C-2, RB       RB         42       2316 S 77 St       488-0025-000       C-2, RB       RB	25	2318-20 S 82 St	488-0242-001	C-2, RB	RB
28       2316 S 81 St       488-0218-000       C-2, RB       RB         29       2237 S 80 St       477-0610-000       C-2, RB       RB         30       2323 S 80 St       477-0836-000       C-2, RB       RB         31       2240 S 80 St       477-0595-000       C-2, RB       RB         32       2233 S 79 St       477-0591-000       C-2, RB       RB         33       2240 S 79 St       477-0579-001       C-2, RB       RB         34       2241 S 78 St       477-0576-000       C-2, RB       RB         35       2236 S 78 St       477-0557-000       C-2, RB       RB         36       2240 S 78 ST       477-0556-000       C-2, RB       RB         37       7726 W Lincoln Ave       477-0554-000       C-2, RB       RB         38       7718 W Lincoln Ave       477-0553-000       C-2, RB       RB         39       2233-35 S 77 St       477-0550-001       C-2, RB       RB         40       2317 S 77 St       488-0046-000       C-2, RB       RB         41       2232 S 77 St       477-0540-000       C-2, RB       RB         42       2316 S 77 St       488-0025-000       C-2, RB       RB	26	2317 S 81 St	488-0261-000	C-2, RB	RB
29       2237 S 80 St       477-0610-000       C-2, RB       RB         30       2323 S 80 St       477-0836-000       C-2, RB       RB         31       2240 S 80 St       477-0595-000       C-2, RB       RB         32       2233 S 79 St       477-0591-000       C-2, RB       RB         33       2240 S 79 St       477-0579-001       C-2, RB       RB         34       2241 S 78 St       477-0576-000       C-2, RB       RB         35       2236 S 78 St       477-0557-000       C-2, RB       RB         36       2240 S 78 ST       477-0556-000       C-2, RB       RB         37       7726 W Lincoln Ave       477-0554-000       C-2, RB       RB         38       7718 W Lincoln Ave       477-0550-001       C-2, RB       RB         40       2317 S 77 St       488-0046-000       C-2, RB       RB         41       2232 S 77 St       477-0540-000       C-2, RB       RB         42       2316 S 77 St       488-0025-000       C-2, RB       RB         43       2255-57 S 76 St       477-0820-000       C-2, RB       RB         44       2315 S 76 St       476-0660-000       C-2, RB       RB <td>27</td> <td>2234 S 81 St</td> <td>477-0614-000</td> <td>C-2, RB</td> <td>RB</td>	27	2234 S 81 St	477-0614-000	C-2, RB	RB
30	28	2316 S 81 St	488-0218-000	C-2, RB	RB
31       2240 S 80 St       477-0595-000       C-2, RB       RB         32       2233 S 79 St       477-0591-000       C-2, RB       RB         33       2240 S 79 St       477-0579-001       C-2, RB       RB         34       2241 S 78 St       477-0576-000       C-2, RB       RB         35       2236 S 78 St       477-0557-000       C-2, RB       RB         36       2240 S 78 ST       477-0556-000       C-2, RB       RB         37       7726 W Lincoln Ave       477-0554-000       C-2, RB       RB         38       7718 W Lincoln Ave       477-0553-000       C-2, RB       RB         39       2233-35 S 77 St       477-0550-001       C-2, RB       RB         40       2317 S 77 St       488-0046-000       C-2, RB       RB         41       2232 S 77 St       477-0540-000       C-2, RB       RB         42       2316 S 77 St       488-0025-000       C-2, RB       RB         43       2255-57 S 76 St       477-0820-000       C-2, RB       RB         44       2315 S 76 St       488-0002-003       C-2, RB       RB         45       2256 S 76 St       476-0660-000       C-2, RB       RB <td>29</td> <td>2237 S 80 St</td> <td>477-0610-000</td> <td>C-2, RB</td> <td>RB</td>	29	2237 S 80 St	477-0610-000	C-2, RB	RB
32       2233 S 79 St       477-0591-000       C-2, RB       RB         33       2240 S 79 St       477-0579-001       C-2, RB       RB         34       2241 S 78 St       477-0576-000       C-2, RB       RB         35       2236 S 78 St       477-0557-000       C-2, RB       RB         36       2240 S 78 ST       477-0556-000       C-2, RB       RB         37       7726 W Lincoln Ave       477-0554-000       C-2, RB       RB         38       7718 W Lincoln Ave       477-0553-000       C-2, RB       RB         39       2233-35 S 77 St       477-0550-001       C-2, RB       RB         40       2317 S 77 St       488-0046-000       C-2, RB       RB         41       2232 S 77 St       477-0540-000       C-2, RB       RB         42       2316 S 77 St       488-0025-000       C-2, RB       RB         43       2255-57 S 76 St       477-0820-000       C-2, RB       RB         44       2315 S 76 St       488-0002-003       C-2, RB       RB         45       2256 S 76 St       476-0660-000       C-2, RB       RB	30	2323 S 80 St	477-0836-000	C-2, RB	RB
33	31	2240 S 80 St	477-0595-000	C-2, RB	RB
34       2241 S 78 St       477-0576-000       C-2, RB       RB         35       2236 S 78 St       477-0557-000       C-2, RB       RB         36       2240 S 78 ST       477-0556-000       C-2, RB       RB         37       7726 W Lincoln Ave       477-0554-000       C-2, RB       RB         38       7718 W Lincoln Ave       477-0553-000       C-2, RB       RB         39       2233-35 S 77 St       477-0550-001       C-2, RB       RB         40       2317 S 77 St       488-0046-000       C-2, RB       RB         41       2232 S 77 St       477-0540-000       C-2, RB       RB         42       2316 S 77 St       488-0025-000       C-2, RB       RB         43       2255-57 S 76 St       477-0820-000       C-2, RB       RB         44       2315 S 76 St       488-0002-003       C-2, RB       RB         44       2315 S 76 St       476-0660-000       C-2, RB       RB	32	2233 S 79 St	477-0591-000	C-2, RB	RB
35       2236 S 78 St       477-0557-000       C-2, RB       RB         36       2240 S 78 ST       477-0556-000       C-2, RB       RB         37       7726 W Lincoln Ave       477-0554-000       C-2, RB       RB         38       7718 W Lincoln Ave       477-0553-000       C-2, RB       RB         39       2233-35 S 77 St       477-0550-001       C-2, RB       RB         40       2317 S 77 St       488-0046-000       C-2, RB       RB         41       2232 S 77 St       477-0540-000       C-2, RB       RB         42       2316 S 77 St       488-0025-000       C-2, RB       RB         43       2255-57 S 76 St       477-0820-000       C-2, RB       RB         44       2315 S 76 St       488-0002-003       C-2, RB       C-2         45       2256 S 76 St       476-0660-000       C-2, RB       RB	33	2240 S 79 St	477-0579-001	C-2, RB	RB
36       2240 S 78 ST       477-0556-000       C-2, RB       RB         37       7726 W Lincoln Ave       477-0554-000       C-2, RB       RB         38       7718 W Lincoln Ave       477-0553-000       C-2, RB       RB         39       2233-35 S 77 St       477-0550-001       C-2, RB       RB         40       2317 S 77 St       488-0046-000       C-2, RB       RB         41       2232 S 77 St       477-0540-000       C-2, RB       RB         42       2316 S 77 St       488-0025-000       C-2, RB       RB         43       2255-57 S 76 St       477-0820-000       C-2, RB       RB         44       2315 S 76 St       488-0002-003       C-2, RB       C-2         45       2256 S 76 St       476-0660-000       C-2, RB       RB	34	2241 S 78 St	477-0576-000	C-2, RB	RB
37       7726 W Lincoln Ave       477-0554-000       C-2, RB       RB         38       7718 W Lincoln Ave       477-0553-000       C-2, RB       RB         39       2233-35 S 77 St       477-0550-001       C-2, RB       RB         40       2317 S 77 St       488-0046-000       C-2, RB       RB         41       2232 S 77 St       477-0540-000       C-2, RB       RB         42       2316 S 77 St       488-0025-000       C-2, RB       RB         43       2255-57 S 76 St       477-0820-000       C-2, RB       RB         44       2315 S 76 St       488-0002-003       C-2, RB       C-2         45       2256 S 76 St       476-0660-000       C-2, RB       RB	35	2236 S 78 St	477-0557-000	C-2, RB	RB
38       7718 W Lincoln Ave       477-0553-000       C-2, RB       RB         39       2233-35 S 77 St       477-0550-001       C-2, RB       RB         40       2317 S 77 St       488-0046-000       C-2, RB       RB         41       2232 S 77 St       477-0540-000       C-2, RB       RB         42       2316 S 77 St       488-0025-000       C-2, RB       RB         43       2255-57 S 76 St       477-0820-000       C-2, RB       RB         44       2315 S 76 St       488-0002-003       C-2, RB       C-2         45       2256 S 76 St       476-0660-000       C-2, RB       RB	36	2240 S 78 ST	477-0556-000	C-2, RB	RB
39	37	7726 W Lincoln Ave	477-0554-000	C-2, RB	RB
40       2317 S 77 St       488-0046-000       C-2, RB       RB         41       2232 S 77 St       477-0540-000       C-2, RB       RB         42       2316 S 77 St       488-0025-000       C-2, RB       RB         43       2255-57 S 76 St       477-0820-000       C-2, RB       RB         44       2315 S 76 St       488-0002-003       C-2, RB       C-2         45       2256 S 76 St       476-0660-000       C-2, RB       RB	38	7718 W Lincoln Ave	477-0553-000	C-2, RB	RB
41       2232 S 77 St       477-0540-000       C-2, RB       RB         42       2316 S 77 St       488-0025-000       C-2, RB       RB         43       2255-57 S 76 St       477-0820-000       C-2, RB       RB         44       2315 S 76 St       488-0002-003       C-2, RB       C-2         45       2256 S 76 St       476-0660-000       C-2, RB       RB	39	2233-35 S 77 St	477-0550-001	C-2, RB	RB
42       2316 S 77 St       488-0025-000       C-2, RB       RB         43       2255-57 S 76 St       477-0820-000       C-2, RB       RB         44       2315 S 76 St       488-0002-003       C-2, RB       C-2         45       2256 S 76 St       476-0660-000       C-2, RB       RB	40	2317 S 77 St	488-0046-000	C-2, RB	RB
43       2255-57 S 76 St       477-0820-000       C-2, RB       RB         44       2315 S 76 St       488-0002-003       C-2, RB       C-2         45       2256 S 76 St       476-0660-000       C-2, RB       RB	41	2232 S 77 St	477-0540-000	C-2, RB	RB
44 2315 S 76 St 488-0002-003 C-2, RB C-2 45 2256 S 76 St 476-0660-000 C-2, RB RB	42	2316 S 77 St	488-0025-000	C-2, RB	RB
45 2256 S 76 St 476-0660-000 C-2, RB RB	43	2255-57 S 76 St	477-0820-000	C-2, RB	RB
· ·	44	2315 S 76 St	488-0002-003	C-2, RB	C-2
46 7530 W Lincoln Ave 476-0659-000 C-2, RB C-2			476-0660-000		
	46	7530 W Lincoln Ave	476-0659-000	C-2, RB	C-2

Map ID	Address	Taxkey	<b>Existing Zoning</b>	Proposed Zoning
47	2316 S 76 St	489-0361-001	C-2, RB	RB
48	2257 S 75 St	476-0655-000	C-2, RB	RB
49	2321 S 75 St	489-0335-000	C-2, RB	RB
50	2318 S 75 St	489-0330-000	C-2, RB	RB
51	2319 S 74 St	489-0307-000	C-2, RB	RB
52	2318 S 74 St	489-0299-000	C-2, RB	RB
53	2323 S 73 St	489-0278-000	C-2, RB	RB
54	2318 S 73 St	489-0270-002	C-2, RB	RB
55	2319 S 72 St	489-0246-000	C-2, RB	RB
EG	2307-2353 S 60 St & 6021-	490-0001-001	C-2, RB	RC
56	6023 W Lincoln Ave	490-0001-001	C-2, I\D	RC
57	5923 W Lincoln Ave	491-0148-000	C-2, RB	C-2
58	5909 W Lincoln Ave	491-0147-000	C-2, RB	C-2
59	5330 W Lincoln Ave	474-0012-000	C-2	M-1
60	5318 W Lincoln Ave	474-0011-001	M-1, C-2	M-1
61	5300 W Lincoln Ave	474-0010-002	M-1, C-2	M-1
62	52** W Lincoln Ave	474-0010-005	C-2	M-1
63	5132-5202 W Lincoln Ave	474-0008-003	M-1, C-2	M-1
64	5000-16 W Lincoln Ave	474-0007-003	M-1, C-2	M-1

# Nathan Hale








# 59-6000 Block







# CITY OF WEST ALLIS NOTICE OF PUBLIC HEARING

Tuesday, October 18, 2022 7:00 p.m.

Craig L Podlesnik 2105 La Vela Cir Brookfield, WI 53005

NOTICE IS HEREBY GIVEN that the Common Council of the City of West Allis will conduct a public hearing on Tuesday October 18, 2022, at 7:00 P.M., or soon thereafter in the Common Council Chambers of West Allis City Hall, 7525 W. Greenfield Avenue, West Allis, Wisconsin on the:

Ordinance to amend section 19.01, the Official West Allis Zoning Map, for certain properties along the W. Lincoln Ave. corridor in alignment with the 2040 Comprehensive Plan.

Additional project information, comments or questions or concerns can be addressed by emailing planning@westalliswi.gov or calling 414-302-8460.

You may express your opinion in writing to the <u>clerk@westalliswi.gov</u>, prior to the meeting, or in person at the public hearing at the above date, time and location.

Dated at West Allis, Wisconsin, this September 16 City Clerk PUBLISH: September 23, 2022 and September 30, 2022 O-2022-0145

### NONDISCRIMINATION STATEMENT

The City of West Allis does not discriminate against individuals on the basis of race, color, religion, age, marital or veterans' status, sex, national origin, disability or any other legally protected status in the admission or access to, or treatment or employment in, its services, programs or activities.

### AMERICANS WITH DISABILITIES ACT NOTICE

Upon reasonable notice, the City will furnish appropriate auxiliary aids and services, when necessary, to afford individuals with disabilities an equal opportunity to participate in and enjoy benefits of a service, program or activity provided by the City.

## LIMITED ENGLISH PROFICIENCY STATEMENT

It is the policy of the City of West Allis to provide language access services to populations of persons with Limited English Proficiency (LEP) who are eligible to be served or likely to be directly affected by our programs. Such services will be focused on providing meaningful access to our programs, services and/or benefits



September 16, 2022

RE: Ordinance to amend section 19.01, the Official West Allis Zoning Map, for certain properties along the W. Lincoln Ave. corridor in alignment with the 2040 Comprehensive Plan

Dear property owner,

This letter is an invitation to attend the public hearing regarding rezoning properties along the Lincoln Ave corridor. Your property has been identified as a potential candidate for rezoning by the City of West Allis Common Council.

Most proposed rezonings will change a property's zoning from "split" (ex: C-2 commercial and RB residential) to the most appropriate district of the two. Properties directly along Lincoln Ave will typically be adjusted to solely a commercial district while properties that are not directly along Lincoln Ave will typically be adjusted to a residential-only district.

The proposed zoning changes are intended to:

- 1. Eliminate split zoning (where a single property is in multiple zoning districts) to avoid confusion
- 2. Align the corridor's zoning with the 2040 Comprehensive Plan and Future Land Use Map
- 3. Encourage more organized and consistent development
- 4. Guide future development towards the City's vision of a vibrant, active, commercial and residential mixed-use corridor

## What this means for you

Zoning districts determine what uses are allowed and how a given property can be built upon. In most cases, rezoned properties will be unaffected. If rezoned, any existing uses will be allowed to continue to operate. Rezoning may impact what a property can be used for in the future and how new structures on the property can be built.

### **Public Meeting Information**

Location: City Hall, 7525 W. Greenfield Ave.

**Date:** Tuesday, October 18

**Time:** 7:00 pm

If you have questions, please contact the Planning & Zoning office at <u>planning@westalliswi.gov</u>, or by calling Steve Schaer at (414) 302-8466 or Zac Roder at (414) 302-8465.

Steven J. Schaer, AICP

Manager, Planning & Zoning Office


City of West Allis


# **Lincoln Ave Corridor Rezonings**

11601 W Lincoln Ave - 2606-10 S 117 St	Map ID	Address	Taxkey	Existing Zoning	
2005-105 T17 ST 2 9333 W Lincoln Ave 486-0012-001 RA-3, RC C-2 3 2213 S 93 St 479-0775-000 C-2, RB RB 4 2214 S 93 St 479-0802-000 C-2, RB RB 5 2215 S 92 St 479-096-000 C-2, RB RB 6 9121-27 W Lincoln Ave 487-0091-000 C-2, RB C-2 7 9105 W Lincoln Ave 487-0091-000 C-2, RB C-2 8 8733 W Lincoln Ave 487-0011-000 C-2, RB C-2 9 8727 W Lincoln Ave 487-0012-000 C-2, RB C-2 10 8723 W Lincoln Ave 487-0013-000 C-2, RB C-2 11 8717 W Lincoln Ave 487-0013-000 C-2, RB C-2 12 87** W Lincoln Ave 487-0017-001 C-2, RB C-2 13 2319 S 86 St 487-0023-003 C-2, RB RB 14 2317 S 85 St 487-0023-003 C-2, RB RB 15 8516 W Lincoln Ave 478-0493-001 C-2, RB RB 16 2316 S 85 St 487-003-003 C-2, RB RB 17 8416-18 W Lincoln Ave 478-0490-000 C-2, RB RB 18 2237-39 S 84 St 478-0492-000 C-2, RB RB 20 2316 S 84 St 487-0024-000 C-2, RB RB 21 2319-21 S 83 St 488-0352-000 C-2, RB RB 22 2312 S 83 St 488-0352-000 C-2, RB RB 23 2322-24 S 83 St 488-0352-000 C-2, RB RB 24 2321 S 82 St 488-0327-000 C-2, RB RB 25 2318-20 S 82 St 488-0345-000 C-2, RB RB 26 2317 S 81 St 488-0344-001 C-2, RB RB 27 2234 S 81 St 488-034-000 C-2, RB RB 28 2316 S 81 St 488-034-000 C-2, RB RB 29 2237 S 80 St 488-034-000 C-2, RB RB 20 2316 S 84 St 488-034-000 C-2, RB RB 21 2319-21 S 83 St 488-034-000 C-2, RB RB 24 2321 S 82 St 488-0327-000 C-2, RB RB 25 2318-20 S 82 St 488-0327-000 C-2, RB RB 26 2317 S 81 St 488-034-000 C-2, RB RB 27 2234 S 81 St 488-034-000 C-2, RB RB 28 236 S 81 St 488-034-000 C-2, RB RB 29 2237 S 80 St 477-0614-000 C-2, RB RB 30 2232 S 80 St 477-0636-000 C-2, RB RB 31 2240 S 80 St 477-0595-000 C-2, RB RB 32 2233 S 79 St 477-0556-000 C-2, RB RB 33 2240 S 78 St 477-0556-000 C-2, RB RB 34 2241 S 78 St 477-0556-000 C-2, RB RB 35 2236 S 76 St 477-0550-001 C-2, RB RB 36 2240 S 78 ST 477-0550-001 C-2, RB RB 37 7726 W Lincoln Ave 477-0550-000 C-2, RB RB 38 7718 W Lincoln Ave 477-0550-000 C-2, RB RB 39 2233-35 S 77 St 477-0550-000 C-2, RB RB 31 2240 S 78 St 477-0550-000 C-2, RB RB 31 2240 S 76 St 477-0550-000 C-2, RB RB 31 2255-57 S 76 St 477-0560-000 C-2, RB RB 34 2255-57 S 76 St	1	11601 W Lincoln Ave -	183 0000 003		PC
3	ı	2606-10 S 117 St	403-9999-002	NA-1, NA-3, NO	NO
4         2214 S 93 St         479-0802-000         C-2, RB         RB           5         2215 S 92 St         479-0796-000         C-2, RB         C-2           6         9121-27 W Lincoln Ave         487-0091-000         C-2, RB         C-2           7         9105 W Lincoln Ave         487-0011-000         C-2, RB         C-2           8         8733 W Lincoln Ave         487-0012-000         C-2, RB         C-2           9         8727 W Lincoln Ave         487-0013-000         C-2, RB         C-2           10         8723 W Lincoln Ave         487-0013-000         C-2, RB         C-2           11         8717 W Lincoln Ave         487-0014-000         C-2, RB         C-2           12         87** W Lincoln Ave         487-0023-003         C-2, RB         C-2           13         2319 S 86 St         487-0028-001         C-2, RB         RB           14         2317 S 85 St         487-0028-001         C-2, RB         RB           15         8516 W Lincoln Ave         478-0493-001         C-2, RB         RB           17         8416-18 W Lincoln Ave         478-0492-000         C-2, RB         RB           17         8416-18 W Lincoln Ave         478-0492-000		9333 W Lincoln Ave	486-0012-001	RA-3, RC	C-2
5         2215 S 92 St         479-0796-000         C-2, RB         RB           6         9121-27 W Lincoln Ave         487-0091-000         C-2, RB         C-2           7         9105 W Lincoln Ave         487-0010-000         C-2, RB         C-2           8         8733 W Lincoln Ave         487-0011-000         C-2, RB         C-2           9         8727 W Lincoln Ave         487-0013-000         C-2, RB         C-2           10         8723 W Lincoln Ave         487-0014-000         C-2, RB         C-2           11         8717 W Lincoln Ave         487-0014-000         C-2, RB         C-2           12         87** W Lincoln Ave         487-0023-003         C-2, RB         C-2           13         2319 S 86 St         487-0028-001         C-2, RB         RB           14         2317 S 85 St         487-0028-001         C-2, RB         RB           15         8516 W Lincoln Ave         478-0493-001         C-2, RB         RC           16         2316 S 85 St         487-0003-003         C-2, RB         RB           17         8416-18 W Lincoln Ave         478-0490-000         C-2, RB         C-2           18         22315 S 84 St         487-0001-000         C-2, RB	3	2213 S 93 St	479-0775-000	C-2, RB	RB
6 9121-27 W Lincoln Ave 487-0091-000 C-2, RB C-2 7 9105 W Lincoln Ave 487-0088-001 C-2, RB C-2 8 8733 W Lincoln Ave 487-0011-000 C-2, RB C-2 9 8727 W Lincoln Ave 487-0012-000 C-2, RB C-2 10 8723 W Lincoln Ave 487-0013-000 C-2, RB C-2 11 8717 W Lincoln Ave 487-0013-000 C-2, RB C-2 12 87** W Lincoln Ave 487-0017-001 C-2, RB C-2 13 2319 S 86 St 487-0023-003 C-2, RB RB 14 2317 S 85 St 487-0023-003 C-2, RB RB 15 8516 W Lincoln Ave 478-0493-001 C-2, RB RB 16 2316 S 85 St 487-003-003 C-2, RB RB 17 8416-18 W Lincoln Ave 478-0493-001 C-2, RB RB 17 8416-18 W Lincoln Ave 478-0490-000 C-2, RB RB 18 2237-39 S 84 St 478-0492-000 C-2, RB RB 20 2316 S 84 St 488-0373-001 C-2, RB RB 21 2319-21 S 83 St 488-0345-000 C-2, RB RB 22 2312 S 83 St 488-0345-000 C-2, RB RB 23 2322-24 S 83 St 488-0345-000 C-2, RB RB 24 2321 S 82 St 488-0344-001 C-2, RB RB 25 2318-20 S 82 St 488-0344-001 C-2, RB RB 26 2317 S 81 St 488-0241-000 C-2, RB RB 27 2234 S 81 St 488-0261-000 C-2, RB RB 28 2316 S 81 St 488-0261-000 C-2, RB RB 29 2237 S 80 St 477-0614-000 C-2, RB RB 29 2237 S 80 St 477-0636-000 C-2, RB RB 30 2323 S 80 St 477-0836-000 C-2, RB RB 31 2240 S 80 St 477-0836-000 C-2, RB RB 32 2233 S 79 St 477-0595-000 C-2, RB RB 33 2240 S 79 St 477-0595-000 C-2, RB RB 34 2241 S 78 St 477-0595-000 C-2, RB RB 35 2236 S 78 St 477-0595-000 C-2, RB RB 36 2240 S 79 St 477-0595-000 C-2, RB RB 37 7726 W Lincoln Ave 477-0554-000 C-2, RB RB 38 7718 W Lincoln Ave 477-0554-000 C-2, RB RB 39 2233 S S 77 St 477-0554-000 C-2, RB RB 40 2315 S 75 St 477-0540-000 C-2, RB RB 41 2232 S 77 St 477-0540-000 C-2, RB RB 42 2316 S 77 St 488-0025-000 C-2, RB RB 43 2255-57 S 76 St 477-0600-000 C-2, RB RB 44 2315 S 76 St 477-0600-000 C-2, RB RB 45 2256 S 76 St 477-0600-000 C-2, RB RB 46 2315 S 76 St 477-0600-000 C-2, RB RB 47 2236 S 77 St 477-0600-000 C-2, RB RB 48 2255-57 S 76 St 477-0600-000 C-2, RB RB 48 2255-57 S 76 St 477-0600-000 C-2, RB RB		2214 S 93 St	479-0802-000	C-2, RB	RB
7 9105 W Lincoln Ave 487-0088-001 C-2, RB C-2 8 8733 W Lincoln Ave 487-0011-000 C-2, RB C-2 9 8727 W Lincoln Ave 487-0013-000 C-2, RB C-2 10 8723 W Lincoln Ave 487-0013-000 C-2, RB C-2 11 8717 W Lincoln Ave 487-0013-000 C-2, RB C-2 12 87** W Lincoln Ave 487-0014-000 C-2, RB C-2 13 2319 S 86 St 487-0023-003 C-2, RB RB 14 2317 S 85 St 487-0028-001 C-2, RB RB 15 8516 W Lincoln Ave 478-0493-001 C-2, RB RB 16 2316 S 85 St 487-00208-001 C-2, RB RB 17 8416-18 W Lincoln Ave 478-0490-000 C-2, RB RB 18 2237-39 S 84 St 487-0004-001 C-2, RB RB 19 2315 S 84 St 487-0004-001 C-2, RB RB 20 2316 S 84 St 488-0373-001 C-2, RB RB 21 2319-21 S 83 St 488-0352-000 C-2, RB RB 22 2312 S 83 St 488-0352-000 C-2, RB RB 23 2322-24 S 83 St 488-0344-001 C-2, RB RB 24 2321 S 82 St 488-0344-001 C-2, RB RB 25 2318-20 S 82 St 488-0344-001 C-2, RB RB 26 2317 S 81 St 488-0344-001 C-2, RB RB 27 2234 S 81 St 488-0344-001 C-2, RB RB 28 23 2322-24 S 83 St 488-03404-001 C-2, RB RB 29 2312 S 82 St 488-0342-000 C-2, RB RB 20 2316 S 82 St 488-03404-001 C-2, RB RB 21 2319-21 S 83 St 488-0240-001 C-2, RB RB 22 2312 S 83 St 488-0344-001 C-2, RB RB 23 2322-24 S 83 St 488-0344-001 C-2, RB RB 24 2321 S 82 St 488-0344-001 C-2, RB RB 25 2318-20 S 82 St 488-0240-001 C-2, RB RB 26 2317 S 81 St 488-0240-001 C-2, RB RB 27 2234 S 81 St 488-0240-000 C-2, RB RB 28 2316 S 81 St 488-0240-000 C-2, RB RB 30 2323 S 80 St 477-0614-000 C-2, RB RB 31 2240 S 80 St 477-0595-000 C-2, RB RB 32 2233 S 80 St 477-0595-000 C-2, RB RB 33 2240 S 79 St 477-0595-000 C-2, RB RB 34 2241 S 78 St 477-0557-000 C-2, RB RB 35 2236 S 78 St 477-0557-000 C-2, RB RB 36 2240 S 78 ST 477-0556-000 C-2, RB RB 37 7726 W Lincoln Ave 477-0553-000 C-2, RB RB 38 7718 W Lincoln Ave 477-0550-000 C-2, RB RB 39 2233 S 80 St 477-0550-000 C-2, RB RB 40 2315 S 76 St 476-0660-000 C-2, RB RB 41 2232 S 77 St 488-0025-000 C-2, RB RB 42 2316 S 77 St 488-0025-000 C-2, RB RB 43 2255-57 S 76 St 476-0660-000 C-2, RB RB 44 2315 S 76 St 476-0660-000 C-2, RB RB	5	2215 S 92 St	479-0796-000	C-2, RB	RB
8 8733 W Lincoln Ave 487-0011-000 C-2, RB C-2 9 8727 W Lincoln Ave 487-0012-000 C-2, RB C-2 10 8723 W Lincoln Ave 487-0013-000 C-2, RB C-2 11 8717 W Lincoln Ave 487-0014-000 C-2, RB C-2 12 87** W Lincoln Ave 487-0014-001 C-2, RB C-2 13 2319 S 86 St 487-0028-003 C-2, RB RB 14 2317 S 85 St 487-0028-001 C-2, RB RB 15 8516 W Lincoln Ave 478-0493-001 C-2, RB RB 16 2316 S 85 St 487-0028-001 C-2, RB RB 17 8416-18 W Lincoln Ave 478-0493-001 C-2, RB RB 18 2237-39 S 84 St 487-0003-003 C-2, RB RB 19 2315 S 84 St 487-0004-000 C-2, RB C-2 19 2315 S 84 St 488-0492-000 C-2, RB RB 20 2316 S 84 St 488-0345-000 C-2, RB RB 21 2319-21 S 83 St 488-0345-000 C-2, RB RB 22 2312 S 83 St 488-0344-001 C-2, RB RB 23 2322-24 S 83 St 488-0344-001 C-2, RB RB 24 2321 S 82 St 488-0342-000 C-2, RB RB 25 2318-20 S 82 St 488-0342-000 C-2, RB RB 26 2317 S 81 St 488-0261-000 C-2, RB RB 27 2234 S 81 St 488-0261-000 C-2, RB RB 28 23 18 S 81 St 488-0261-000 C-2, RB RB 29 2237 S 80 St 477-0614-000 C-2, RB RB 30 2323 S 80 St 477-0614-000 C-2, RB RB 31 2240 S 80 St 477-0614-000 C-2, RB RB 32 2233 S 80 St 477-0614-000 C-2, RB RB 33 2220 S 82 St 488-0261-000 C-2, RB RB 34 2240 S 79 St 477-0595-000 C-2, RB RB 35 2233 S 79 St 477-0595-000 C-2, RB RB 36 2240 S 78 ST 477-0576-000 C-2, RB RB 37 7726 W Lincoln Ave 477-0556-000 C-2, RB RB 38 7718 W Lincoln Ave 477-0556-000 C-2, RB RB 39 2233-3 S 87 St 477-0556-000 C-2, RB RB 40 2317 S 77 St 488-0025-000 C-2, RB RB 41 2232 S 77 St 477-0550-000 C-2, RB RB 42 2231 S 77 St 488-0025-000 C-2, RB RB 43 2255-57 S 76 St 477-0550-000 C-2, RB RB 44 2315 S 76 St 477-0550-000 C-2, RB RB 45 2256 S 76 St 477-0560-000 C-2, RB RB 46 2255-57 S 76 St 477-0550-000 C-2, RB RB 47 2236 S 77 St 477-0550-000 C-2, RB RB 48 2255-57 S 76 St 477-0560-000 C-2, RB RB 48 2255-57 S 76 St 477-0560-000 C-2, RB RB 48 2255-57 S 76 St 477-0560-000 C-2, RB RB 49 2255-57 S 76 St 477-0560-000 C-2, RB RB 40 2316 S 77 St 488-0025-000 C-2, RB RB 41 2232 S 77 St 477-0560-000 C-2, RB RB 42 2316 S 77 St 488-0025-000 C-2, RB RB 43 2255-57 S 76 St 477-0560-000	6	9121-27 W Lincoln Ave	487-0091-000	C-2, RB	C-2
9 8727 W Lincoln Ave 487-0012-000 C-2, RB C-2 10 8723 W Lincoln Ave 487-0013-000 C-2, RB C-2 11 8717 W Lincoln Ave 487-0014-000 C-2, RB C-2 12 87** W Lincoln Ave 487-0017-001 C-2, RB C-2 13 2319 S 86 St 487-0023-003 C-2, RB RB 14 2317 S 85 St 487-0023-001 C-2, RB RB 15 8516 W Lincoln Ave 478-0493-001 C-2, RB RB 16 2316 S 85 St 487-0003-003 C-2, RB RB 17 8416-18 W Lincoln Ave 478-0493-001 C-2, RB RB 17 8416-18 W Lincoln Ave 478-0490-000 C-2, RB RB 19 2315 S 84 St 487-0004-001 C-2, RB RB 20 2316 S 84 St 488-0373-001 C-2, RB RB 21 2319-21 S 83 St 488-0352-000 C-2, RB RB 22 2312 S 83 St 488-0352-000 C-2, RB RB 23 2322-24 S 83 St 488-0352-000 C-2, RB RB 24 2321 S 82 St 488-0352-000 C-2, RB RB 25 2318-20 S 82 St 488-0327-000 C-2, RB RB 26 2317 S 81 St 488-0327-000 C-2, RB RB 27 2234 S 81 St 488-0327-000 C-2, RB RB 28 2318-20 S 82 St 488-0242-001 C-2, RB RB 29 2237 S 80 St 488-0242-001 C-2, RB RB 20 2316 S 81 St 488-0242-001 C-2, RB RB 21 2319-21 S 83 St 488-0242-001 C-2, RB RB 22 2312 S 83 St 488-0242-001 C-2, RB RB 23 2322-34 S 81 St 488-0240-000 C-2, RB RB 24 2321 S 81 St 488-0240-000 C-2, RB RB 25 2318-20 S 82 St 488-0240-000 C-2, RB RB 26 2317 S 81 St 488-0261-000 C-2, RB RB 27 2234 S 81 St 488-0261-000 C-2, RB RB 28 2316 S 81 St 488-0261-000 C-2, RB RB 29 2237 S 80 St 477-0610-000 C-2, RB RB 30 2323 S 80 St 477-0610-000 C-2, RB RB 31 2240 S 80 St 477-0690-000 C-2, RB RB 32 2223 S 79 St 477-0690-000 C-2, RB RB 33 2240 S 79 St 477-0590-000 C-2, RB RB 34 2241 S 78 St 477-0590-000 C-2, RB RB 35 2236 S 78 St 477-0590-000 C-2, RB RB 36 2240 S 79 St 477-0590-000 C-2, RB RB 37 7726 W Lincoln Ave 477-0550-000 C-2, RB RB 39 2233-S5 S 77 St 477-0550-000 C-2, RB RB 40 2315 S 76 St 478-0600-000 C-2, RB RB 41 2232 S 77 St 477-0560-000 C-2, RB RB 42 2316 S 77 St 477-0560-000 C-2, RB RB 43 2255-57 S 76 St 477-0600-000 C-2, RB RB 44 2315 S 76 St 478-0600-000 C-2, RB RB 44 2315 S 76 St 478-0600-000 C-2, RB RB 45 2256 S 76 St 476-0600-000 C-2, RB RB	7	9105 W Lincoln Ave	487-0088-001	C-2, RB	C-2
10 8723 W Lincoln Ave 487-0013-000 C-2, RB C-2 11 8717 W Lincoln Ave 487-0014-000 C-2, RB C-2 12 87** W Lincoln Ave 487-0017-001 C-2, RB C-2 13 2319 S 86 St 487-0023-003 C-2, RB RB 14 2317 S 85 St 487-0028-001 C-2, RB RB 15 8516 W Lincoln Ave 478-0493-001 C-2, RB RB 16 2316 S 85 St 487-003-003 C-2, RB RB 17 8416-18 W Lincoln Ave 478-0493-001 C-2, RB RB 17 8416-18 W Lincoln Ave 478-0493-000 C-2, RB C-2 18 2237-39 S 84 St 487-0004-000 C-2, RB RB 20 2316 S 84 St 487-0004-001 C-2, RB RB 21 2319-21 S 83 St 488-0352-000 C-2, RB RB 22 2312 S 83 St 488-0352-000 C-2, RB RB 23 2322-24 S 83 St 488-0345-000 C-2, RB RB 24 2321 S 82 St 488-0345-000 C-2, RB RB 25 2318-20 S 82 St 488-0345-000 C-2, RB RB 26 2317 S 81 St 488-0345-000 C-2, RB RB 27 2234 S 81 St 488-034001 C-2, RB RB 28 2316 S 81 St 488-0242-001 C-2, RB RB 29 2237 S 80 St 488-0242-001 C-2, RB RB 20 2316 S 84 St 488-0345-000 C-2, RB RB 21 2339-21 S 83 St 488-0345-000 C-2, RB RB 22 2318-20 S 82 St 488-0242-001 C-2, RB RB 23 2322-24 S 83 St 488-0242-001 C-2, RB RB 24 2321 S 81 St 488-0240-000 C-2, RB RB 25 2318-20 S 82 St 488-0240-000 C-2, RB RB 26 2317 S 81 St 488-0240-000 C-2, RB RB 27 2234 S 81 St 477-0614-000 C-2, RB RB 28 2316 S 81 St 477-0614-000 C-2, RB RB 30 2323 S 80 St 477-0610-000 C-2, RB RB 31 2240 S 80 St 477-0610-000 C-2, RB RB 32 2233 S 79 St 477-0610-000 C-2, RB RB 33 2240 S 79 St 477-06595-000 C-2, RB RB 34 2241 S 78 St 477-0595-000 C-2, RB RB 35 2236 S 78 St 477-0595-000 C-2, RB RB 36 2240 S 79 St 477-0595-000 C-2, RB RB 37 7726 W Lincoln Ave 477-0556-000 C-2, RB RB 38 7718 W Lincoln Ave 477-0556-000 C-2, RB RB 39 2233-35 S 77 St 477-0556-000 C-2, RB RB 40 2317 S 77 St 488-0046-000 C-2, RB RB 41 2232 S 77 St 477-0550-000 C-2, RB RB 42 2316 S 77 St 477-0550-000 C-2, RB RB 43 2255-57 S 76 St 477-06000 C-2, RB RB 44 2315 S 76 St 476-0660-000 C-2, RB RB 44 2315 S 76 St 476-0660-000 C-2, RB RB 44 2315 S 76 St 476-0660-000 C-2, RB RB	8	8733 W Lincoln Ave	487-0011-000	C-2, RB	C-2
11         8717 W Lincoln Ave         487-0014-000         C-2, RB         C-2           12         87** W Lincoln Ave         487-0017-001         C-2, RB         C-2           13         2319 S 86 St         487-0023-003         C-2, RB         RB           14         2317 S 85 St         487-0028-001         C-2, RB         RB           15         8516 W Lincoln Ave         478-0493-001         C-2, RB         RC           16         2316 S 85 St         487-0003-003         C-2, RB         RB           17         8416-18 W Lincoln Ave         478-0492-000         C-2, RB         C-2           18         2237-39 S 84 St         478-0492-000         C-2, RB         C-2           19         2315 S 84 St         487-0004-001         C-2, RB         RB           20         2316 S 84 St         488-0373-001         C-2, RB         RB           21         2319-21 S 83 St         488-0352-000         C-2, RB         RB           22         2312 S 83 St         488-0345-000         C-2, RB         RB           23         2322-24 S 83 St         488-0327-000         C-2, RB         RB           24         2321 S 82 St         488-0241-001         C-2, RB         RB <td>9</td> <td>8727 W Lincoln Ave</td> <td>487-0012-000</td> <td>C-2, RB</td> <td>C-2</td>	9	8727 W Lincoln Ave	487-0012-000	C-2, RB	C-2
12 87** W Lincoln Ave 487-0017-001 C-2, RB RB RB   13 2319 S 86 St 487-0023-003 C-2, RB RB   14 2317 S 85 St 487-0028-001 C-2, RB RB   15 8516 W Lincoln Ave 478-0493-001 C-2, RB RB   16 2316 S 85 St 487-0003-003 C-2, RB RB   17 8416-18 W Lincoln Ave 478-0490-000 C-2, RB C-2   18 2237-39 S 84 St 478-0492-000 C-2, RB C-2   19 2315 S 84 St 487-0004-001 C-2, RB RB   20 2316 S 84 St 487-0004-001 C-2, RB RB   20 2316 S 84 St 488-0373-001 C-2, RB RB   21 2319-21 S 83 St 488-0352-000 C-2, RB RB   22 2312 S 83 St 488-0345-000 C-2, RB RB   23 2322-24 S 83 St 488-0344-001 C-2, RB RB   24 2321 S 82 St 488-0344-001 C-2, RB RB   25 2318-20 S 82 St 488-0242-001 C-2, RB RB   26 2317 S 81 St 488-0242-001 C-2, RB RB   27 2234 S 81 St 488-0261-000 C-2, RB RB   28 2316 S 81 St 488-0261-000 C-2, RB RB   29 2237 S 80 St 477-0614-000 C-2, RB RB   29 2237 S 80 St 477-0614-000 C-2, RB RB   30 2323 S 80 St 477-0595-000 C-2, RB RB   31 2240 S 80 St 477-0595-000 C-2, RB RB   32 2233 S 79 St 477-0596-000 C-2, RB RB   33 2240 S 79 St 477-0596-000 C-2, RB RB   34 2241 S 78 St 477-0576-000 C-2, RB RB   35 2236 S 78 St 477-0576-000 C-2, RB RB   36 2240 S 78 ST 477-0576-000 C-2, RB RB   37 7726 W Lincoln Ave 477-0554-000 C-2, RB RB   38 7718 W Lincoln Ave 477-0553-000 C-2, RB RB   39 2233-35 S 77 St 477-0550-001 C-2, RB RB   40 22315 S 77 St 488-0025-000 C-2, RB RB   41 2232 S 77 St 488-0025-000 C-2, RB RB   42 2316 S 78 St 477-0550-001 C-2, RB RB   43 2255-57 S 76 St 477-0550-000 C-2, RB RB   44 2316 S 77 St 488-0025-000 C-2, RB RB   45 2256 S 76 St 476-0660-000 C-2, RB RB   46 2256 S 76 St 476-0660-000 C-2, RB RB   47 2256 S 76 St 476-0660-000 C-2, RB RB   48 2256 S 76 St 476-0660-000 C-2, RB RB   48 2256 S 76 St 476-0660-000 C-2, RB RB   48 2255-57 S 76 St 477-05000 C-2, RB RB   48 2255-57 S 76 St 477-05000 C-2, RB RB   48 2255-57 S 76 St 477-05000 C-2, RB RB   48 2255-57 S 76 St 477-05000 C-2, RB RB   48 2255-57 S 76 St 477-05000 C-2, RB RB   48 2255-57 S 76 St 477-05000 C-2, RB RB   48 2255-57 S 76 St 477-05000 C-2, RB RB   48 2255-57 S 76	10	8723 W Lincoln Ave	487-0013-000	C-2, RB	C-2
13	11	8717 W Lincoln Ave	487-0014-000	C-2, RB	C-2
14       2317 S 85 St       487-0028-001       C-2, RB       RB         15       8516 W Lincoln Ave       478-0493-001       C-2, RB       RC         16       2316 S 85 St       487-0003-003       C-2, RB       RB         17       8416-18 W Lincoln Ave       478-0490-000       C-2, RB       C-2         18       2237-39 S 84 St       478-0492-000       C-2, RB       C-2         19       2315 S 84 St       487-0004-001       C-2, RB       RB         20       2316 S 84 St       488-0352-000       C-2, RB       RB         21       2319-21 S 83 St       488-0345-000       C-2, RB       RB         22       2312 S 83 St       488-0345-000       C-2, RB       RB         23       2322-24 S 83 St       488-0344-001       C-2, RB       RB         24       2321 S 82 St       488-0327-000       C-2, RB       RB         25       2318-20 S 82 St       488-0261-000       C-2, RB       RB         26       2317 S 81 St       488-0261-000       C-2, RB       RB         27       2234 S 81 St       477-0614-000       C-2, RB       RB         28       2316 S 81 St       488-0218-000       C-2, RB       RB     <	12	87** W Lincoln Ave	487-0017-001	C-2, RB	C-2
15         8516 W Lincoln Ave         478-0493-001         C-2, RB         RB           16         2316 S 85 St         487-0003-003         C-2, RB         RB           17         8416-18 W Lincoln Ave         478-0490-000         C-2, RB         C-2           18         2237-39 S 84 St         478-0492-000         C-2, RB         C-2           19         2315 S 84 St         487-0004-001         C-2, RB         RB           20         2316 S 84 St         488-0373-001         C-2, RB         RB           21         2319-21 S 83 St         488-0352-000         C-2, RB         RB           21         2319-21 S 83 St         488-0345-000         C-2, RB         RB           23         2322-24 S 83 St         488-0344-001         C-2, RB         RB           23         2322-24 S 83 St         488-0344-001         C-2, RB         RB           24         2321 S 82 St         488-0341-000         C-2, RB         RB           25         2318-20 S 82 St         488-0241-000         C-2, RB         RB           26         2317 S 81 St         477-0614-000         C-2, RB         RB           27         2234 S 80 St         477-05900         C-2, RB         RB </td <td>13</td> <td>2319 S 86 St</td> <td>487-0023-003</td> <td>C-2, RB</td> <td>RB</td>	13	2319 S 86 St	487-0023-003	C-2, RB	RB
16       2316 S 85 St       487-0003-003       C-2, RB       RB         17       8416-18 W Lincoln Ave       478-0490-000       C-2, RB       C-2         18       2237-39 S 84 St       478-0492-000       C-2, RB       C-2         19       2315 S 84 St       487-0004-001       C-2, RB       RB         20       2316 S 84 St       488-0373-001       C-2, RB       RB         21       2319-21 S 83 St       488-0352-000       C-2, RB       RB         22       2312 S 83 St       488-0345-000       C-2, RB       RB         23       2322-24 S 83 St       488-0344-001       C-2, RB       RB         24       2321 S 82 St       488-0344-001       C-2, RB       RB         25       2318-20 S 82 St       488-0242-001       C-2, RB       RB         26       2317 S 81 St       488-0218-000       C-2, RB       RB         27       2234 S 81 St       488-0218-000       C-2, RB       RB         28       2316 S 81 St       477-0614-000       C-2, RB       RB         30       2323 S 80 St       477-0595-000       C-2, RB       RB         31       2240 S 79 St       477-0599-001       C-2, RB       RB	14	2317 S 85 St	487-0028-001	C-2, RB	RB
17       8416-18 W Lincoln Ave       478-0490-000       C-2, RB       C-2         18       2237-39 S 84 St       478-0492-000       C-2, RB       C-2         19       2315 S 84 St       487-0004-001       C-2, RB       RB         20       2316 S 84 St       488-0373-001       C-2, RB       RB         21       2319-21 S 83 St       488-0352-000       C-2, RB       RB         22       2312 S 83 St       488-0345-000       C-2, RB       RB         23       2322-24 S 83 St       488-0345-000       C-2, RB       RB         24       2321 S 82 St       488-0327-000       C-2, RB       RB         25       2318-20 S 82 St       488-0221-000       C-2, RB       RB         26       2317 S 81 St       488-0221-000       C-2, RB       RB         27       2234 S 81 St       477-0614-000       C-2, RB       RB         28       2316 S 81 St       477-0510-000       C-2, RB       RB         30       2323 S 80 St       477-0595-000       C-2, RB       RB         31       2240 S 80 St       477-0595-000       C-2, RB       RB         32       2233 S 79 St       477-0570-000       C-2, RB       RB	15	8516 W Lincoln Ave	478-0493-001	C-2, RB	RC
18       2237-39 S 84 St       478-0492-000       C-2, RB       C-2         19       2315 S 84 St       487-0004-001       C-2, RB       RB         20       2316 S 84 St       488-0373-001       C-2, RB       RB         21       2319-21 S 83 St       488-0352-000       C-2, RB       RB         22       2312 S 83 St       488-0345-000       C-2, RB       RB         23       2322-24 S 83 St       488-0344-001       C-2, RB       RB         24       2321 S 82 St       488-0327-000       C-2, RB       RB         25       2318-20 S 82 St       488-0327-000       C-2, RB       RB         26       2317 S 81 St       488-0242-001       C-2, RB       RB         27       2234 S 81 St       488-0261-000       C-2, RB       RB         28       2316 S 81 St       488-0218-000       C-2, RB       RB         29       2237 S 80 St       477-0614-000       C-2, RB       RB         30       2323 S 80 St       477-0595-000       C-2, RB       RB         31       2240 S 80 St       477-0595-000       C-2, RB       RB         32       2233 S 79 St       477-0579-001       C-2, RB       RB	16	2316 S 85 St	487-0003-003	C-2, RB	RB
18       2237-39 S 84 St       478-0492-000       C-2, RB       C-2         19       2315 S 84 St       487-0004-001       C-2, RB       RB         20       2316 S 84 St       488-0373-001       C-2, RB       RB         21       2319-21 S 83 St       488-0352-000       C-2, RB       RB         22       2312 S 83 St       488-0345-000       C-2, RB       RB         23       2322-24 S 83 St       488-0347-000       C-2, RB       RB         24       2321 S 82 St       488-0327-000       C-2, RB       RB         25       2318-20 S 82 St       488-0242-001       C-2, RB       RB         26       2317 S 81 St       488-0261-000       C-2, RB       RB         27       2234 S 81 St       488-0218-000       C-2, RB       RB         28       2316 S 81 St       488-0218-000       C-2, RB       RB         29       2237 S 80 St       477-0610-000       C-2, RB       RB         30       2323 S 80 St       477-0595-000       C-2, RB       RB         31       2240 S 80 St       477-0595-000       C-2, RB       RB         32       2233 S 79 St       477-0576-000       C-2, RB       RB	17	8416-18 W Lincoln Ave	478-0490-000	C-2, RB	C-2
20	18	2237-39 S 84 St	478-0492-000		C-2
21	19	2315 S 84 St	487-0004-001	C-2, RB	RB
22       2312 S 83 St       488-0345-000       C-2, RB       RB         23       2322-24 S 83 St       488-0344-001       C-2, RB       RB         24       2321 S 82 St       488-0327-000       C-2, RB       RB         25       2318-20 S 82 St       488-0242-001       C-2, RB       RB         26       2317 S 81 St       488-0242-000       C-2, RB       RB         27       2234 S 81 St       477-0614-000       C-2, RB       RB         28       2316 S 81 St       488-0218-000       C-2, RB       RB         29       2237 S 80 St       477-0610-000       C-2, RB       RB         30       2323 S 80 St       477-0836-000       C-2, RB       RB         31       2240 S 80 St       477-0595-000       C-2, RB       RB         32       2233 S 79 St       477-0591-000       C-2, RB       RB         33       2240 S 79 St       477-0579-001       C-2, RB       RB         34       2241 S 78 St       477-0576-000       C-2, RB       RB         35       2236 S 78 St       477-0557-000       C-2, RB       RB         36       2240 S 78 ST       477-0550-001       C-2, RB       RB <td< td=""><td>20</td><td>2316 S 84 St</td><td>488-0373-001</td><td>C-2, RB</td><td>RB</td></td<>	20	2316 S 84 St	488-0373-001	C-2, RB	RB
23       2322-24 S 83 St       488-0344-001       C-2, RB       RB         24       2321 S 82 St       488-0327-000       C-2, RB       RB         25       2318-20 S 82 St       488-0242-001       C-2, RB       RB         26       2317 S 81 St       488-0261-000       C-2, RB       RB         27       2234 S 81 St       477-0614-000       C-2, RB       RB         28       2316 S 81 St       488-0218-000       C-2, RB       RB         29       2237 S 80 St       477-0610-000       C-2, RB       RB         30       2323 S 80 St       477-0595-000       C-2, RB       RB         31       2240 S 80 St       477-0595-000       C-2, RB       RB         32       2233 S 79 St       477-0591-000       C-2, RB       RB         33       2240 S 79 St       477-0579-001       C-2, RB       RB         34       2241 S 78 St       477-0576-000       C-2, RB       RB         35       2236 S 78 St       477-0556-000       C-2, RB       RB         36       2240 S 77 St       477-0550-001       C-2, RB       RB         37       7726 W Lincoln Ave       477-0550-001       C-2, RB       RB	21	2319-21 S 83 St	488-0352-000	C-2, RB	RB
24       2321 S 82 St       488-0327-000       C-2, RB       RB         25       2318-20 S 82 St       488-0242-001       C-2, RB       RB         26       2317 S 81 St       488-0261-000       C-2, RB       RB         27       2234 S 81 St       477-0614-000       C-2, RB       RB         28       2316 S 81 St       488-0218-000       C-2, RB       RB         29       2237 S 80 St       477-0610-000       C-2, RB       RB         30       2323 S 80 St       477-0595-000       C-2, RB       RB         31       2240 S 80 St       477-0595-000       C-2, RB       RB         32       2233 S 79 St       477-0591-000       C-2, RB       RB         33       2240 S 79 St       477-0576-000       C-2, RB       RB         34       2241 S 78 St       477-0576-000       C-2, RB       RB         35       2236 S 78 St       477-0556-000       C-2, RB       RB         36       2240 S 78 ST       477-0554-000       C-2, RB       RB         37       7726 W Lincoln Ave       477-0550-001       C-2, RB       RB         39       2233-35 S 77 St       477-0550-001       C-2, RB       RB	22	2312 S 83 St	488-0345-000	C-2, RB	RB
25       2318-20 S 82 St       488-0242-001       C-2, RB       RB         26       2317 S 81 St       488-0261-000       C-2, RB       RB         27       2234 S 81 St       477-0614-000       C-2, RB       RB         28       2316 S 81 St       488-0218-000       C-2, RB       RB         29       2237 S 80 St       477-0610-000       C-2, RB       RB         30       2323 S 80 St       477-0836-000       C-2, RB       RB         31       2240 S 80 St       477-0595-000       C-2, RB       RB         32       2233 S 79 St       477-0591-000       C-2, RB       RB         33       2240 S 79 St       477-0579-001       C-2, RB       RB         34       2241 S 78 St       477-0576-000       C-2, RB       RB         35       2236 S 78 St       477-0557-000       C-2, RB       RB         36       2240 S 78 ST       477-0554-000       C-2, RB       RB         37       7726 W Lincoln Ave       477-0553-000       C-2, RB       RB         39       2233-35 S 77 St       477-0550-001       C-2, RB       RB         40       2317 S 77 St       488-0046-000       C-2, RB       RB	23	2322-24 S 83 St	488-0344-001	C-2, RB	RB
26       2317 S 81 St       488-0261-000       C-2, RB       RB         27       2234 S 81 St       477-0614-000       C-2, RB       RB         28       2316 S 81 St       488-0218-000       C-2, RB       RB         29       2237 S 80 St       477-0610-000       C-2, RB       RB         30       2323 S 80 St       477-0836-000       C-2, RB       RB         31       2240 S 80 St       477-0595-000       C-2, RB       RB         32       2233 S 79 St       477-0591-000       C-2, RB       RB         33       2240 S 79 St       477-0579-001       C-2, RB       RB         34       2241 S 78 St       477-0576-000       C-2, RB       RB         35       2236 S 78 St       477-0557-000       C-2, RB       RB         36       2240 S 78 ST       477-0556-000       C-2, RB       RB         37       7726 W Lincoln Ave       477-0554-000       C-2, RB       RB         38       7718 W Lincoln Ave       477-0550-001       C-2, RB       RB         40       2317 S 77 St       488-0046-000       C-2, RB       RB         41       2232 S 77 St       477-0540-000       C-2, RB       RB	24	2321 S 82 St	488-0327-000	C-2, RB	RB
27       2234 S 81 St       477-0614-000       C-2, RB       RB         28       2316 S 81 St       488-0218-000       C-2, RB       RB         29       2237 S 80 St       477-0610-000       C-2, RB       RB         30       2323 S 80 St       477-0836-000       C-2, RB       RB         31       2240 S 80 St       477-0595-000       C-2, RB       RB         32       2233 S 79 St       477-0591-000       C-2, RB       RB         33       2240 S 79 St       477-0579-001       C-2, RB       RB         34       2241 S 78 St       477-0576-000       C-2, RB       RB         35       2236 S 78 St       477-0557-000       C-2, RB       RB         36       2240 S 78 ST       477-0556-000       C-2, RB       RB         37       7726 W Lincoln Ave       477-0554-000       C-2, RB       RB         38       7718 W Lincoln Ave       477-0550-001       C-2, RB       RB         40       2317 S 77 St       488-0046-000       C-2, RB       RB         41       2232 S 77 St       477-0540-000       C-2, RB       RB         42       2316 S 77 St       488-0025-000       C-2, RB       RB	25	2318-20 S 82 St	488-0242-001	C-2, RB	RB
28       2316 S 81 St       488-0218-000       C-2, RB       RB         29       2237 S 80 St       477-0610-000       C-2, RB       RB         30       2323 S 80 St       477-0836-000       C-2, RB       RB         31       2240 S 80 St       477-0595-000       C-2, RB       RB         32       2233 S 79 St       477-0591-000       C-2, RB       RB         33       2240 S 79 St       477-0579-001       C-2, RB       RB         34       2241 S 78 St       477-0576-000       C-2, RB       RB         35       2236 S 78 St       477-0557-000       C-2, RB       RB         36       2240 S 78 ST       477-0556-000       C-2, RB       RB         37       7726 W Lincoln Ave       477-0554-000       C-2, RB       RB         38       7718 W Lincoln Ave       477-0553-000       C-2, RB       RB         39       2233-35 S 77 St       477-0550-001       C-2, RB       RB         40       2317 S 77 St       488-0046-000       C-2, RB       RB         41       2232 S 77 St       477-0540-000       C-2, RB       RB         42       2316 S 77 St       488-0025-000       C-2, RB       RB	26	2317 S 81 St	488-0261-000	C-2, RB	RB
29       2237 S 80 St       477-0610-000       C-2, RB       RB         30       2323 S 80 St       477-0836-000       C-2, RB       RB         31       2240 S 80 St       477-0595-000       C-2, RB       RB         32       2233 S 79 St       477-0591-000       C-2, RB       RB         33       2240 S 79 St       477-0579-001       C-2, RB       RB         34       2241 S 78 St       477-0576-000       C-2, RB       RB         35       2236 S 78 St       477-0557-000       C-2, RB       RB         36       2240 S 78 ST       477-0556-000       C-2, RB       RB         37       7726 W Lincoln Ave       477-0554-000       C-2, RB       RB         38       7718 W Lincoln Ave       477-0550-001       C-2, RB       RB         40       2317 S 77 St       488-0046-000       C-2, RB       RB         41       2232 S 77 St       477-0540-000       C-2, RB       RB         42       2316 S 77 St       488-0025-000       C-2, RB       RB         43       2255-57 S 76 St       477-0820-000       C-2, RB       RB         44       2315 S 76 St       476-0660-000       C-2, RB       RB <td>27</td> <td>2234 S 81 St</td> <td>477-0614-000</td> <td>C-2, RB</td> <td>RB</td>	27	2234 S 81 St	477-0614-000	C-2, RB	RB
30	28	2316 S 81 St	488-0218-000	C-2, RB	RB
31       2240 S 80 St       477-0595-000       C-2, RB       RB         32       2233 S 79 St       477-0591-000       C-2, RB       RB         33       2240 S 79 St       477-0579-001       C-2, RB       RB         34       2241 S 78 St       477-0576-000       C-2, RB       RB         35       2236 S 78 St       477-0557-000       C-2, RB       RB         36       2240 S 78 ST       477-0556-000       C-2, RB       RB         37       7726 W Lincoln Ave       477-0554-000       C-2, RB       RB         38       7718 W Lincoln Ave       477-0553-000       C-2, RB       RB         39       2233-35 S 77 St       477-0550-001       C-2, RB       RB         40       2317 S 77 St       488-0046-000       C-2, RB       RB         41       2232 S 77 St       477-0540-000       C-2, RB       RB         42       2316 S 77 St       488-0025-000       C-2, RB       RB         43       2255-57 S 76 St       477-0820-000       C-2, RB       RB         44       2315 S 76 St       488-0002-003       C-2, RB       RB         45       2256 S 76 St       476-0660-000       C-2, RB       RB <td>29</td> <td>2237 S 80 St</td> <td>477-0610-000</td> <td>C-2, RB</td> <td>RB</td>	29	2237 S 80 St	477-0610-000	C-2, RB	RB
32       2233 S 79 St       477-0591-000       C-2, RB       RB         33       2240 S 79 St       477-0579-001       C-2, RB       RB         34       2241 S 78 St       477-0576-000       C-2, RB       RB         35       2236 S 78 St       477-0557-000       C-2, RB       RB         36       2240 S 78 ST       477-0556-000       C-2, RB       RB         37       7726 W Lincoln Ave       477-0554-000       C-2, RB       RB         38       7718 W Lincoln Ave       477-0553-000       C-2, RB       RB         39       2233-35 S 77 St       477-0550-001       C-2, RB       RB         40       2317 S 77 St       488-0046-000       C-2, RB       RB         41       2232 S 77 St       477-0540-000       C-2, RB       RB         42       2316 S 77 St       488-0025-000       C-2, RB       RB         43       2255-57 S 76 St       477-0820-000       C-2, RB       RB         44       2315 S 76 St       488-0002-003       C-2, RB       RB         45       2256 S 76 St       476-0660-000       C-2, RB       RB	30	2323 S 80 St	477-0836-000	C-2, RB	RB
33	31	2240 S 80 St	477-0595-000	C-2, RB	RB
34       2241 S 78 St       477-0576-000       C-2, RB       RB         35       2236 S 78 St       477-0557-000       C-2, RB       RB         36       2240 S 78 ST       477-0556-000       C-2, RB       RB         37       7726 W Lincoln Ave       477-0554-000       C-2, RB       RB         38       7718 W Lincoln Ave       477-0553-000       C-2, RB       RB         39       2233-35 S 77 St       477-0550-001       C-2, RB       RB         40       2317 S 77 St       488-0046-000       C-2, RB       RB         41       2232 S 77 St       477-0540-000       C-2, RB       RB         42       2316 S 77 St       488-0025-000       C-2, RB       RB         43       2255-57 S 76 St       477-0820-000       C-2, RB       RB         44       2315 S 76 St       488-0002-003       C-2, RB       RB         44       2315 S 76 St       476-0660-000       C-2, RB       RB	32	2233 S 79 St	477-0591-000	C-2, RB	RB
35       2236 S 78 St       477-0557-000       C-2, RB       RB         36       2240 S 78 ST       477-0556-000       C-2, RB       RB         37       7726 W Lincoln Ave       477-0554-000       C-2, RB       RB         38       7718 W Lincoln Ave       477-0553-000       C-2, RB       RB         39       2233-35 S 77 St       477-0550-001       C-2, RB       RB         40       2317 S 77 St       488-0046-000       C-2, RB       RB         41       2232 S 77 St       477-0540-000       C-2, RB       RB         42       2316 S 77 St       488-0025-000       C-2, RB       RB         43       2255-57 S 76 St       477-0820-000       C-2, RB       RB         44       2315 S 76 St       488-0002-003       C-2, RB       C-2         45       2256 S 76 St       476-0660-000       C-2, RB       RB	33	2240 S 79 St	477-0579-001	C-2, RB	RB
36       2240 S 78 ST       477-0556-000       C-2, RB       RB         37       7726 W Lincoln Ave       477-0554-000       C-2, RB       RB         38       7718 W Lincoln Ave       477-0553-000       C-2, RB       RB         39       2233-35 S 77 St       477-0550-001       C-2, RB       RB         40       2317 S 77 St       488-0046-000       C-2, RB       RB         41       2232 S 77 St       477-0540-000       C-2, RB       RB         42       2316 S 77 St       488-0025-000       C-2, RB       RB         43       2255-57 S 76 St       477-0820-000       C-2, RB       RB         44       2315 S 76 St       488-0002-003       C-2, RB       C-2         45       2256 S 76 St       476-0660-000       C-2, RB       RB	34	2241 S 78 St	477-0576-000	C-2, RB	RB
37       7726 W Lincoln Ave       477-0554-000       C-2, RB       RB         38       7718 W Lincoln Ave       477-0553-000       C-2, RB       RB         39       2233-35 S 77 St       477-0550-001       C-2, RB       RB         40       2317 S 77 St       488-0046-000       C-2, RB       RB         41       2232 S 77 St       477-0540-000       C-2, RB       RB         42       2316 S 77 St       488-0025-000       C-2, RB       RB         43       2255-57 S 76 St       477-0820-000       C-2, RB       RB         44       2315 S 76 St       488-0002-003       C-2, RB       C-2         45       2256 S 76 St       476-0660-000       C-2, RB       RB	35	2236 S 78 St	477-0557-000	C-2, RB	RB
38       7718 W Lincoln Ave       477-0553-000       C-2, RB       RB         39       2233-35 S 77 St       477-0550-001       C-2, RB       RB         40       2317 S 77 St       488-0046-000       C-2, RB       RB         41       2232 S 77 St       477-0540-000       C-2, RB       RB         42       2316 S 77 St       488-0025-000       C-2, RB       RB         43       2255-57 S 76 St       477-0820-000       C-2, RB       RB         44       2315 S 76 St       488-0002-003       C-2, RB       C-2         45       2256 S 76 St       476-0660-000       C-2, RB       RB	36	2240 S 78 ST	477-0556-000	C-2, RB	RB
39	37	7726 W Lincoln Ave	477-0554-000	C-2, RB	RB
40       2317 S 77 St       488-0046-000       C-2, RB       RB         41       2232 S 77 St       477-0540-000       C-2, RB       RB         42       2316 S 77 St       488-0025-000       C-2, RB       RB         43       2255-57 S 76 St       477-0820-000       C-2, RB       RB         44       2315 S 76 St       488-0002-003       C-2, RB       C-2         45       2256 S 76 St       476-0660-000       C-2, RB       RB	38	7718 W Lincoln Ave	477-0553-000	C-2, RB	RB
41       2232 S 77 St       477-0540-000       C-2, RB       RB         42       2316 S 77 St       488-0025-000       C-2, RB       RB         43       2255-57 S 76 St       477-0820-000       C-2, RB       RB         44       2315 S 76 St       488-0002-003       C-2, RB       C-2         45       2256 S 76 St       476-0660-000       C-2, RB       RB	39	2233-35 S 77 St	477-0550-001	C-2, RB	RB
42       2316 S 77 St       488-0025-000       C-2, RB       RB         43       2255-57 S 76 St       477-0820-000       C-2, RB       RB         44       2315 S 76 St       488-0002-003       C-2, RB       C-2         45       2256 S 76 St       476-0660-000       C-2, RB       RB	40	2317 S 77 St	488-0046-000	C-2, RB	RB
43       2255-57 S 76 St       477-0820-000       C-2, RB       RB         44       2315 S 76 St       488-0002-003       C-2, RB       C-2         45       2256 S 76 St       476-0660-000       C-2, RB       RB	41	2232 S 77 St	477-0540-000	C-2, RB	RB
44 2315 S 76 St 488-0002-003 C-2, RB C-2 45 2256 S 76 St 476-0660-000 C-2, RB RB	42	2316 S 77 St	488-0025-000	C-2, RB	RB
45 2256 S 76 St 476-0660-000 C-2, RB RB	43	2255-57 S 76 St	477-0820-000	C-2, RB	RB
· ·	44	2315 S 76 St	488-0002-003	C-2, RB	C-2
46 7530 W Lincoln Ave 476-0659-000 C-2, RB C-2			476-0660-000		
	46	7530 W Lincoln Ave	476-0659-000	C-2, RB	C-2

Map ID	Address	Taxkey	<b>Existing Zoning</b>	Proposed Zoning
47	2316 S 76 St	489-0361-001	C-2, RB	RB
48	2257 S 75 St	476-0655-000	C-2, RB	RB
49	2321 S 75 St	489-0335-000	C-2, RB	RB
50	2318 S 75 St	489-0330-000	C-2, RB	RB
51	2319 S 74 St	489-0307-000	C-2, RB	RB
52	2318 S 74 St	489-0299-000	C-2, RB	RB
53	2323 S 73 St	489-0278-000	C-2, RB	RB
54	2318 S 73 St	489-0270-002	C-2, RB	RB
55	2319 S 72 St	489-0246-000	C-2, RB	RB
EG	2307-2353 S 60 St & 6021-	490-0001-001	C-2, RB	RC
56	6023 W Lincoln Ave	490-0001-001	C-2, I\D	RC
57	5923 W Lincoln Ave	491-0148-000	C-2, RB	C-2
58	5909 W Lincoln Ave	491-0147-000	C-2, RB	C-2
59	5330 W Lincoln Ave	474-0012-000	C-2	M-1
60	5318 W Lincoln Ave	474-0011-001	M-1, C-2	M-1
61	5300 W Lincoln Ave	474-0010-002	M-1, C-2	M-1
62	52** W Lincoln Ave	474-0010-005	C-2	M-1
63	5132-5202 W Lincoln Ave	474-0008-003	M-1, C-2	M-1
64	5000-16 W Lincoln Ave	474-0007-003	M-1, C-2	M-1

# Nathan Hale

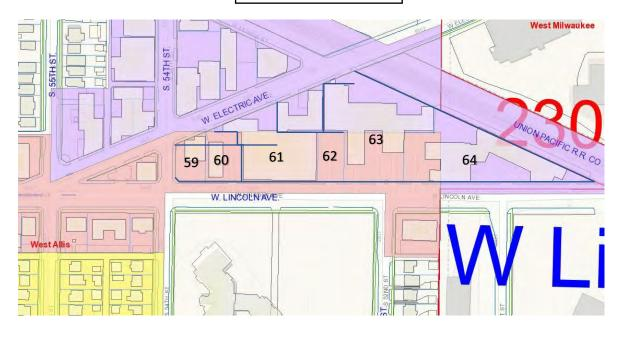






# 59-6000 Block







# CITY OF WEST ALLIS NOTICE OF PUBLIC HEARING

Tuesday, October 18, 2022 7:00 p.m.

Mac Services Inc 2315 S 76 St West Allis, WI 53219

NOTICE IS HEREBY GIVEN that the Common Council of the City of West Allis will conduct a public hearing on Tuesday October 18, 2022, at 7:00 P.M., or soon thereafter in the Common Council Chambers of West Allis City Hall, 7525 W. Greenfield Avenue, West Allis, Wisconsin on the:

Ordinance to amend section 19.01, the Official West Allis Zoning Map, for certain properties along the W. Lincoln Ave. corridor in alignment with the 2040 Comprehensive Plan.

Additional project information, comments or questions or concerns can be addressed by emailing planning@westalliswi.gov or calling 414-302-8460.

You may express your opinion in writing to the <u>clerk@westalliswi.gov</u>, prior to the meeting, or in person at the public hearing at the above date, time and location.

Dated at West Allis, Wisconsin, this September 16 City Clerk PUBLISH: September 23, 2022 and September 30, 2022 O-2022-0145

### NONDISCRIMINATION STATEMENT

The City of West Allis does not discriminate against individuals on the basis of race, color, religion, age, marital or veterans' status, sex, national origin, disability or any other legally protected status in the admission or access to, or treatment or employment in, its services, programs or activities.

### AMERICANS WITH DISABILITIES ACT NOTICE

Upon reasonable notice, the City will furnish appropriate auxiliary aids and services, when necessary, to afford individuals with disabilities an equal opportunity to participate in and enjoy benefits of a service, program or activity provided by the City.

## LIMITED ENGLISH PROFICIENCY STATEMENT

It is the policy of the City of West Allis to provide language access services to populations of persons with Limited English Proficiency (LEP) who are eligible to be served or likely to be directly affected by our programs. Such services will be focused on providing meaningful access to our programs, services and/or benefits



September 16, 2022

RE: Ordinance to amend section 19.01, the Official West Allis Zoning Map, for certain properties along the W. Lincoln Ave. corridor in alignment with the 2040 Comprehensive Plan

Dear property owner,

This letter is an invitation to attend the public hearing regarding rezoning properties along the Lincoln Ave corridor. Your property has been identified as a potential candidate for rezoning by the City of West Allis Common Council.

Most proposed rezonings will change a property's zoning from "split" (ex: C-2 commercial and RB residential) to the most appropriate district of the two. Properties directly along Lincoln Ave will typically be adjusted to solely a commercial district while properties that are not directly along Lincoln Ave will typically be adjusted to a residential-only district.

The proposed zoning changes are intended to:

- 1. Eliminate split zoning (where a single property is in multiple zoning districts) to avoid confusion
- 2. Align the corridor's zoning with the 2040 Comprehensive Plan and Future Land Use Map
- 3. Encourage more organized and consistent development
- 4. Guide future development towards the City's vision of a vibrant, active, commercial and residential mixed-use corridor

## What this means for you

Zoning districts determine what uses are allowed and how a given property can be built upon. In most cases, rezoned properties will be unaffected. If rezoned, any existing uses will be allowed to continue to operate. Rezoning may impact what a property can be used for in the future and how new structures on the property can be built.

### **Public Meeting Information**

**Location:** City Hall, 7525 W. Greenfield Ave.

**Date:** Tuesday, October 18

**Time:** 7:00 pm

If you have questions, please contact the Planning & Zoning office at <u>planning@westalliswi.gov</u>, or by calling Steve Schaer at (414) 302-8466 or Zac Roder at (414) 302-8465.

Steven J. Schaer, AICP

Manager, Planning & Zoning Office


City of West Allis


# **Lincoln Ave Corridor Rezonings**


11601 W Lincoln Ave - 2606-10 S 117 St	Map ID	Address	Taxkey	Existing Zoning	
2005-105 T17 ST 2 9333 W Lincoln Ave 486-0012-001 RA-3, RC C-2 3 2213 S 93 St 479-0775-000 C-2, RB RB 4 2214 S 93 St 479-0802-000 C-2, RB RB 5 2215 S 92 St 479-096-000 C-2, RB RB 6 9121-27 W Lincoln Ave 487-0091-000 C-2, RB C-2 7 9105 W Lincoln Ave 487-0091-000 C-2, RB C-2 8 8733 W Lincoln Ave 487-0011-000 C-2, RB C-2 9 8727 W Lincoln Ave 487-0012-000 C-2, RB C-2 10 8723 W Lincoln Ave 487-0013-000 C-2, RB C-2 11 8717 W Lincoln Ave 487-0013-000 C-2, RB C-2 12 87** W Lincoln Ave 487-0017-001 C-2, RB C-2 13 2319 S 86 St 487-0023-003 C-2, RB RB 14 2317 S 85 St 487-0023-003 C-2, RB RB 15 8516 W Lincoln Ave 478-0493-001 C-2, RB RB 16 2316 S 85 St 487-003-003 C-2, RB RB 17 8416-18 W Lincoln Ave 478-0490-000 C-2, RB RB 18 2237-39 S 84 St 478-0492-000 C-2, RB RB 20 2316 S 84 St 487-0024-000 C-2, RB RB 21 2319-21 S 83 St 488-0352-000 C-2, RB RB 22 2312 S 83 St 488-0352-000 C-2, RB RB 23 2322-24 S 83 St 488-0352-000 C-2, RB RB 24 2321 S 82 St 488-0327-000 C-2, RB RB 25 2318-20 S 82 St 488-0345-000 C-2, RB RB 26 2317 S 81 St 488-0344-001 C-2, RB RB 27 2234 S 81 St 488-034-000 C-2, RB RB 28 2316 S 81 St 488-034-000 C-2, RB RB 29 2237 S 80 St 488-034-000 C-2, RB RB 20 2316 S 84 St 488-034-000 C-2, RB RB 21 2319-21 S 83 St 488-034-000 C-2, RB RB 24 2321 S 82 St 488-0327-000 C-2, RB RB 25 2318-20 S 82 St 488-0327-000 C-2, RB RB 26 2317 S 81 St 488-034-000 C-2, RB RB 27 2234 S 81 St 488-034-000 C-2, RB RB 28 236 S 81 St 488-034-000 C-2, RB RB 29 2237 S 80 St 477-0614-000 C-2, RB RB 30 2232 S 80 St 477-0636-000 C-2, RB RB 31 2240 S 80 St 477-0595-000 C-2, RB RB 32 2233 S 79 St 477-0556-000 C-2, RB RB 33 2240 S 78 St 477-0556-000 C-2, RB RB 34 2241 S 78 St 477-0556-000 C-2, RB RB 35 2236 S 76 St 477-0550-001 C-2, RB RB 36 2240 S 78 ST 477-0550-001 C-2, RB RB 37 7726 W Lincoln Ave 477-0550-000 C-2, RB RB 38 7718 W Lincoln Ave 477-0550-000 C-2, RB RB 39 2233-35 S 77 St 477-0550-000 C-2, RB RB 31 2240 S 78 St 477-0550-000 C-2, RB RB 31 2240 S 76 St 477-0550-000 C-2, RB RB 31 2255-57 S 76 St 477-0560-000 C-2, RB RB 34 2255-57 S 76 St	1	11601 W Lincoln Ave -	183 0000 003		PC
3	ı	2606-10 S 117 St	403-9999-002	NA-1, NA-3, NO	NO
4         2214 S 93 St         479-0802-000         C-2, RB         RB           5         2215 S 92 St         479-0796-000         C-2, RB         C-2           6         9121-27 W Lincoln Ave         487-0091-000         C-2, RB         C-2           7         9105 W Lincoln Ave         487-0011-000         C-2, RB         C-2           8         8733 W Lincoln Ave         487-0012-000         C-2, RB         C-2           9         8727 W Lincoln Ave         487-0013-000         C-2, RB         C-2           10         8723 W Lincoln Ave         487-0013-000         C-2, RB         C-2           11         8717 W Lincoln Ave         487-0014-000         C-2, RB         C-2           12         87** W Lincoln Ave         487-0023-003         C-2, RB         C-2           13         2319 S 86 St         487-0028-001         C-2, RB         RB           14         2317 S 85 St         487-0028-001         C-2, RB         RB           15         8516 W Lincoln Ave         478-0493-001         C-2, RB         RB           17         8416-18 W Lincoln Ave         478-0492-000         C-2, RB         RB           17         8416-18 W Lincoln Ave         478-0492-000		9333 W Lincoln Ave	486-0012-001	RA-3, RC	C-2
5         2215 S 92 St         479-0796-000         C-2, RB         RB           6         9121-27 W Lincoln Ave         487-0091-000         C-2, RB         C-2           7         9105 W Lincoln Ave         487-0010-000         C-2, RB         C-2           8         8733 W Lincoln Ave         487-0011-000         C-2, RB         C-2           9         8727 W Lincoln Ave         487-0013-000         C-2, RB         C-2           10         8723 W Lincoln Ave         487-0014-000         C-2, RB         C-2           11         8717 W Lincoln Ave         487-0014-000         C-2, RB         C-2           12         87** W Lincoln Ave         487-0023-003         C-2, RB         C-2           13         2319 S 86 St         487-0028-001         C-2, RB         RB           14         2317 S 85 St         487-0028-001         C-2, RB         RB           15         8516 W Lincoln Ave         478-0493-001         C-2, RB         RC           16         2316 S 85 St         487-0003-003         C-2, RB         RB           17         8416-18 W Lincoln Ave         478-0490-000         C-2, RB         C-2           18         22315 S 84 St         487-0001-000         C-2, RB	3	2213 S 93 St	479-0775-000	C-2, RB	RB
6 9121-27 W Lincoln Ave 487-0091-000 C-2, RB C-2 7 9105 W Lincoln Ave 487-0088-001 C-2, RB C-2 8 8733 W Lincoln Ave 487-0011-000 C-2, RB C-2 9 8727 W Lincoln Ave 487-0012-000 C-2, RB C-2 10 8723 W Lincoln Ave 487-0013-000 C-2, RB C-2 11 8717 W Lincoln Ave 487-0013-000 C-2, RB C-2 12 87** W Lincoln Ave 487-0017-001 C-2, RB C-2 13 2319 S 86 St 487-0023-003 C-2, RB RB 14 2317 S 85 St 487-0023-003 C-2, RB RB 15 8516 W Lincoln Ave 478-0493-001 C-2, RB RB 16 2316 S 85 St 487-003-003 C-2, RB RB 17 8416-18 W Lincoln Ave 478-0493-001 C-2, RB RB 17 8416-18 W Lincoln Ave 478-0490-000 C-2, RB RB 18 2237-39 S 84 St 478-0492-000 C-2, RB RB 20 2316 S 84 St 488-0373-001 C-2, RB RB 21 2319-21 S 83 St 488-0345-000 C-2, RB RB 22 2312 S 83 St 488-0345-000 C-2, RB RB 23 2322-24 S 83 St 488-0345-000 C-2, RB RB 24 2321 S 82 St 488-0344-001 C-2, RB RB 25 2318-20 S 82 St 488-0344-001 C-2, RB RB 26 2317 S 81 St 488-0241-000 C-2, RB RB 27 2234 S 81 St 488-0261-000 C-2, RB RB 28 2316 S 81 St 488-0261-000 C-2, RB RB 29 2237 S 80 St 477-0614-000 C-2, RB RB 29 2237 S 80 St 477-0636-000 C-2, RB RB 30 2323 S 80 St 477-0836-000 C-2, RB RB 31 2240 S 80 St 477-0836-000 C-2, RB RB 32 2233 S 79 St 477-0595-000 C-2, RB RB 33 2240 S 79 St 477-0595-000 C-2, RB RB 34 2241 S 78 St 477-0595-000 C-2, RB RB 35 2236 S 78 St 477-0595-000 C-2, RB RB 36 2240 S 79 St 477-0595-000 C-2, RB RB 37 7726 W Lincoln Ave 477-0554-000 C-2, RB RB 38 7718 W Lincoln Ave 477-0554-000 C-2, RB RB 39 2233 S S 77 St 477-0554-000 C-2, RB RB 40 2315 S 75 St 477-0540-000 C-2, RB RB 41 2232 S 77 St 477-0540-000 C-2, RB RB 42 2316 S 77 St 488-0025-000 C-2, RB RB 43 2255-57 S 76 St 477-0600-000 C-2, RB RB 44 2315 S 76 St 477-0600-000 C-2, RB RB 45 2256 S 76 St 477-0600-000 C-2, RB RB 46 2315 S 76 St 477-0600-000 C-2, RB RB 47 2236 S 77 St 477-0600-000 C-2, RB RB 48 2255-57 S 76 St 477-0600-000 C-2, RB RB 48 2255-57 S 76 St 477-0600-000 C-2, RB RB		2214 S 93 St	479-0802-000	C-2, RB	RB
7 9105 W Lincoln Ave 487-0088-001 C-2, RB C-2 8 8733 W Lincoln Ave 487-0011-000 C-2, RB C-2 9 8727 W Lincoln Ave 487-0013-000 C-2, RB C-2 10 8723 W Lincoln Ave 487-0013-000 C-2, RB C-2 11 8717 W Lincoln Ave 487-0013-000 C-2, RB C-2 12 87** W Lincoln Ave 487-0014-000 C-2, RB C-2 13 2319 S 86 St 487-0023-003 C-2, RB RB 14 2317 S 85 St 487-0028-001 C-2, RB RB 15 8516 W Lincoln Ave 478-0493-001 C-2, RB RB 16 2316 S 85 St 487-00208-001 C-2, RB RB 17 8416-18 W Lincoln Ave 478-0490-000 C-2, RB RB 18 2237-39 S 84 St 487-0004-001 C-2, RB RB 19 2315 S 84 St 487-0004-001 C-2, RB RB 20 2316 S 84 St 488-0373-001 C-2, RB RB 21 2319-21 S 83 St 488-0352-000 C-2, RB RB 22 2312 S 83 St 488-0352-000 C-2, RB RB 23 2322-24 S 83 St 488-0344-001 C-2, RB RB 24 2321 S 82 St 488-0344-001 C-2, RB RB 25 2318-20 S 82 St 488-0344-001 C-2, RB RB 26 2317 S 81 St 488-0344-001 C-2, RB RB 27 2234 S 81 St 488-0344-001 C-2, RB RB 28 23 2322-24 S 83 St 488-03404-001 C-2, RB RB 29 2312 S 82 St 488-0342-000 C-2, RB RB 20 2316 S 82 St 488-03404-001 C-2, RB RB 21 2319-21 S 83 St 488-0240-001 C-2, RB RB 22 2312 S 83 St 488-0344-001 C-2, RB RB 23 2322-24 S 83 St 488-0344-001 C-2, RB RB 24 2321 S 82 St 488-0344-001 C-2, RB RB 25 2318-20 S 82 St 488-0240-001 C-2, RB RB 26 2317 S 81 St 488-0240-001 C-2, RB RB 27 2234 S 81 St 488-0240-000 C-2, RB RB 28 2316 S 81 St 488-0240-000 C-2, RB RB 30 2323 S 80 St 477-0614-000 C-2, RB RB 31 2240 S 80 St 477-0595-000 C-2, RB RB 32 2233 S 80 St 477-0595-000 C-2, RB RB 33 2240 S 79 St 477-0595-000 C-2, RB RB 34 2241 S 78 St 477-0557-000 C-2, RB RB 35 2236 S 78 St 477-0557-000 C-2, RB RB 36 2240 S 78 ST 477-0556-000 C-2, RB RB 37 7726 W Lincoln Ave 477-0553-000 C-2, RB RB 38 7718 W Lincoln Ave 477-0550-000 C-2, RB RB 39 2233 S 80 St 477-0550-000 C-2, RB RB 40 2315 S 76 St 476-0660-000 C-2, RB RB 41 2232 S 77 St 488-0025-000 C-2, RB RB 42 2316 S 77 St 488-0025-000 C-2, RB RB 43 2255-57 S 76 St 476-0660-000 C-2, RB RB 44 2315 S 76 St 476-0660-000 C-2, RB RB	5	2215 S 92 St	479-0796-000	C-2, RB	RB
8 8733 W Lincoln Ave 487-0011-000 C-2, RB C-2 9 8727 W Lincoln Ave 487-0012-000 C-2, RB C-2 10 8723 W Lincoln Ave 487-0013-000 C-2, RB C-2 11 8717 W Lincoln Ave 487-0014-000 C-2, RB C-2 12 87** W Lincoln Ave 487-0014-001 C-2, RB C-2 13 2319 S 86 St 487-0028-003 C-2, RB RB 14 2317 S 85 St 487-0028-001 C-2, RB RB 15 8516 W Lincoln Ave 478-0493-001 C-2, RB RB 16 2316 S 85 St 487-0028-001 C-2, RB RB 17 8416-18 W Lincoln Ave 478-0493-001 C-2, RB RB 18 2237-39 S 84 St 487-0003-003 C-2, RB RB 19 2315 S 84 St 487-0004-000 C-2, RB C-2 19 2315 S 84 St 488-0492-000 C-2, RB RB 20 2316 S 84 St 488-0345-000 C-2, RB RB 21 2319-21 S 83 St 488-0345-000 C-2, RB RB 22 2312 S 83 St 488-0344-001 C-2, RB RB 23 2322-24 S 83 St 488-0344-001 C-2, RB RB 24 2321 S 82 St 488-0342-000 C-2, RB RB 25 2318-20 S 82 St 488-0342-000 C-2, RB RB 26 2317 S 81 St 488-0261-000 C-2, RB RB 27 2234 S 81 St 488-0261-000 C-2, RB RB 28 23 18 S 81 St 488-0261-000 C-2, RB RB 29 2237 S 80 St 477-0614-000 C-2, RB RB 30 2323 S 80 St 477-0614-000 C-2, RB RB 31 2240 S 80 St 477-0614-000 C-2, RB RB 32 2233 S 80 St 477-0614-000 C-2, RB RB 33 2220 S 82 St 488-0261-000 C-2, RB RB 34 2240 S 79 St 477-0595-000 C-2, RB RB 35 2233 S 79 St 477-0595-000 C-2, RB RB 36 2240 S 78 ST 477-0576-000 C-2, RB RB 37 7726 W Lincoln Ave 477-0556-000 C-2, RB RB 38 7718 W Lincoln Ave 477-0556-000 C-2, RB RB 39 2233-3 S 87 St 477-0556-000 C-2, RB RB 40 2317 S 77 St 488-0025-000 C-2, RB RB 41 2232 S 77 St 477-0550-000 C-2, RB RB 42 2231 S 77 St 488-0025-000 C-2, RB RB 43 2255-57 S 76 St 477-0550-000 C-2, RB RB 44 2315 S 76 St 477-0550-000 C-2, RB RB 45 2256 S 76 St 477-0560-000 C-2, RB RB 46 2255-57 S 76 St 477-0550-000 C-2, RB RB 47 2236 S 77 St 477-0550-000 C-2, RB RB 48 2255-57 S 76 St 477-0560-000 C-2, RB RB 48 2255-57 S 76 St 477-0560-000 C-2, RB RB 48 2255-57 S 76 St 477-0560-000 C-2, RB RB 49 2255-57 S 76 St 477-0560-000 C-2, RB RB 40 2316 S 77 St 488-0025-000 C-2, RB RB 41 2232 S 77 St 477-0560-000 C-2, RB RB 42 2316 S 77 St 488-0025-000 C-2, RB RB 43 2255-57 S 76 St 477-0560-000	6	9121-27 W Lincoln Ave	487-0091-000	C-2, RB	C-2
9 8727 W Lincoln Ave 487-0012-000 C-2, RB C-2 10 8723 W Lincoln Ave 487-0013-000 C-2, RB C-2 11 8717 W Lincoln Ave 487-0014-000 C-2, RB C-2 12 87** W Lincoln Ave 487-0017-001 C-2, RB C-2 13 2319 S 86 St 487-0023-003 C-2, RB RB 14 2317 S 85 St 487-0023-001 C-2, RB RB 15 8516 W Lincoln Ave 478-0493-001 C-2, RB RB 16 2316 S 85 St 487-0003-003 C-2, RB RB 17 8416-18 W Lincoln Ave 478-0493-001 C-2, RB RB 17 8416-18 W Lincoln Ave 478-0490-000 C-2, RB RB 19 2315 S 84 St 487-0004-001 C-2, RB RB 20 2316 S 84 St 488-0373-001 C-2, RB RB 21 2319-21 S 83 St 488-0352-000 C-2, RB RB 22 2312 S 83 St 488-0352-000 C-2, RB RB 23 2322-24 S 83 St 488-0352-000 C-2, RB RB 24 2321 S 82 St 488-0352-000 C-2, RB RB 25 2318-20 S 82 St 488-0327-000 C-2, RB RB 26 2317 S 81 St 488-0327-000 C-2, RB RB 27 2234 S 81 St 488-0327-000 C-2, RB RB 28 2318-20 S 82 St 488-0242-001 C-2, RB RB 29 2237 S 80 St 488-0242-001 C-2, RB RB 20 2316 S 81 St 488-0242-001 C-2, RB RB 21 2319-21 S 83 St 488-0242-001 C-2, RB RB 22 2312 S 83 St 488-0242-001 C-2, RB RB 23 2322-34 S 81 St 488-0240-000 C-2, RB RB 24 2321 S 81 St 488-0240-000 C-2, RB RB 25 2318-20 S 82 St 488-0240-000 C-2, RB RB 26 2317 S 81 St 488-0261-000 C-2, RB RB 27 2234 S 81 St 488-0261-000 C-2, RB RB 28 2316 S 81 St 488-0261-000 C-2, RB RB 29 2237 S 80 St 477-0610-000 C-2, RB RB 30 2323 S 80 St 477-0610-000 C-2, RB RB 31 2240 S 80 St 477-0690-000 C-2, RB RB 32 2223 S 79 St 477-0690-000 C-2, RB RB 33 2240 S 79 St 477-0590-000 C-2, RB RB 34 2241 S 78 St 477-0590-000 C-2, RB RB 35 2236 S 78 St 477-0590-000 C-2, RB RB 36 2240 S 79 St 477-0590-000 C-2, RB RB 37 7726 W Lincoln Ave 477-0550-000 C-2, RB RB 39 2233-S5 S 77 St 477-0550-000 C-2, RB RB 40 2315 S 76 St 478-0600-000 C-2, RB RB 41 2232 S 77 St 477-0560-000 C-2, RB RB 42 2316 S 77 St 477-0560-000 C-2, RB RB 43 2255-57 S 76 St 477-0600-000 C-2, RB RB 44 2315 S 76 St 478-0600-000 C-2, RB RB 44 2315 S 76 St 478-0600-000 C-2, RB RB 45 2256 S 76 St 476-0600-000 C-2, RB RB	7	9105 W Lincoln Ave	487-0088-001	C-2, RB	C-2
10 8723 W Lincoln Ave 487-0013-000 C-2, RB C-2 11 8717 W Lincoln Ave 487-0014-000 C-2, RB C-2 12 87** W Lincoln Ave 487-0017-001 C-2, RB C-2 13 2319 S 86 St 487-0023-003 C-2, RB RB 14 2317 S 85 St 487-0028-001 C-2, RB RB 15 8516 W Lincoln Ave 478-0493-001 C-2, RB RB 16 2316 S 85 St 487-003-003 C-2, RB RB 17 8416-18 W Lincoln Ave 478-0493-001 C-2, RB RB 17 8416-18 W Lincoln Ave 478-0493-000 C-2, RB C-2 18 2237-39 S 84 St 487-0004-000 C-2, RB RB 20 2316 S 84 St 487-0004-001 C-2, RB RB 21 2319-21 S 83 St 488-0352-000 C-2, RB RB 22 2312 S 83 St 488-0352-000 C-2, RB RB 23 2322-24 S 83 St 488-0345-000 C-2, RB RB 24 2321 S 82 St 488-0345-000 C-2, RB RB 25 2318-20 S 82 St 488-0345-000 C-2, RB RB 26 2317 S 81 St 488-0345-000 C-2, RB RB 27 2234 S 81 St 488-034001 C-2, RB RB 28 2316 S 81 St 488-0242-001 C-2, RB RB 29 2237 S 80 St 488-0242-001 C-2, RB RB 20 2316 S 84 St 488-0345-000 C-2, RB RB 21 2339-21 S 83 St 488-0345-000 C-2, RB RB 22 2318-20 S 82 St 488-0242-001 C-2, RB RB 23 2322-24 S 83 St 488-0242-001 C-2, RB RB 24 2321 S 81 St 488-0240-000 C-2, RB RB 25 2318-20 S 82 St 488-0240-000 C-2, RB RB 26 2317 S 81 St 488-0240-000 C-2, RB RB 27 2234 S 81 St 477-0614-000 C-2, RB RB 28 2316 S 81 St 477-0614-000 C-2, RB RB 30 2323 S 80 St 477-0610-000 C-2, RB RB 31 2240 S 80 St 477-0610-000 C-2, RB RB 32 2233 S 79 St 477-0610-000 C-2, RB RB 33 2240 S 79 St 477-06595-000 C-2, RB RB 34 2241 S 78 St 477-0595-000 C-2, RB RB 35 2236 S 78 St 477-0595-000 C-2, RB RB 36 2240 S 79 St 477-0595-000 C-2, RB RB 37 7726 W Lincoln Ave 477-0556-000 C-2, RB RB 38 7718 W Lincoln Ave 477-0556-000 C-2, RB RB 39 2233-35 S 77 St 477-0556-000 C-2, RB RB 40 2317 S 77 St 488-0046-000 C-2, RB RB 41 2232 S 77 St 477-0550-000 C-2, RB RB 42 2316 S 77 St 477-0550-000 C-2, RB RB 43 2255-57 S 76 St 477-06000 C-2, RB RB 44 2315 S 76 St 476-0660-000 C-2, RB RB 44 2315 S 76 St 476-0660-000 C-2, RB RB 44 2315 S 76 St 476-0660-000 C-2, RB RB	8	8733 W Lincoln Ave	487-0011-000	C-2, RB	C-2
11         8717 W Lincoln Ave         487-0014-000         C-2, RB         C-2           12         87** W Lincoln Ave         487-0017-001         C-2, RB         C-2           13         2319 S 86 St         487-0023-003         C-2, RB         RB           14         2317 S 85 St         487-0028-001         C-2, RB         RB           15         8516 W Lincoln Ave         478-0493-001         C-2, RB         RC           16         2316 S 85 St         487-0003-003         C-2, RB         RB           17         8416-18 W Lincoln Ave         478-0492-000         C-2, RB         C-2           18         2237-39 S 84 St         478-0492-000         C-2, RB         C-2           19         2315 S 84 St         487-0004-001         C-2, RB         RB           20         2316 S 84 St         488-0373-001         C-2, RB         RB           21         2319-21 S 83 St         488-0352-000         C-2, RB         RB           22         2312 S 83 St         488-0345-000         C-2, RB         RB           23         2322-24 S 83 St         488-0327-000         C-2, RB         RB           24         2321 S 82 St         488-0241-001         C-2, RB         RB <td>9</td> <td>8727 W Lincoln Ave</td> <td>487-0012-000</td> <td>C-2, RB</td> <td>C-2</td>	9	8727 W Lincoln Ave	487-0012-000	C-2, RB	C-2
12 87** W Lincoln Ave 487-0017-001 C-2, RB RB RB   13 2319 S 86 St 487-0023-003 C-2, RB RB   14 2317 S 85 St 487-0028-001 C-2, RB RB   15 8516 W Lincoln Ave 478-0493-001 C-2, RB RB   16 2316 S 85 St 487-0003-003 C-2, RB RB   17 8416-18 W Lincoln Ave 478-0490-000 C-2, RB C-2   18 2237-39 S 84 St 478-0492-000 C-2, RB C-2   19 2315 S 84 St 487-0004-001 C-2, RB RB   20 2316 S 84 St 487-0004-001 C-2, RB RB   20 2316 S 84 St 488-0373-001 C-2, RB RB   21 2319-21 S 83 St 488-0352-000 C-2, RB RB   22 2312 S 83 St 488-0345-000 C-2, RB RB   23 2322-24 S 83 St 488-0344-001 C-2, RB RB   24 2321 S 82 St 488-0344-001 C-2, RB RB   25 2318-20 S 82 St 488-0242-001 C-2, RB RB   26 2317 S 81 St 488-0242-001 C-2, RB RB   27 2234 S 81 St 488-0261-000 C-2, RB RB   28 2316 S 81 St 488-0261-000 C-2, RB RB   29 2237 S 80 St 477-0614-000 C-2, RB RB   29 2237 S 80 St 477-0614-000 C-2, RB RB   30 2323 S 80 St 477-0595-000 C-2, RB RB   31 2240 S 80 St 477-0595-000 C-2, RB RB   32 2233 S 79 St 477-0596-000 C-2, RB RB   33 2240 S 79 St 477-0596-000 C-2, RB RB   34 2241 S 78 St 477-0576-000 C-2, RB RB   35 2236 S 78 St 477-0576-000 C-2, RB RB   36 2240 S 78 ST 477-0576-000 C-2, RB RB   37 7726 W Lincoln Ave 477-0554-000 C-2, RB RB   38 7718 W Lincoln Ave 477-0553-000 C-2, RB RB   39 2233-35 S 77 St 477-0550-001 C-2, RB RB   40 22315 S 77 St 488-0025-000 C-2, RB RB   41 2232 S 77 St 488-0025-000 C-2, RB RB   42 2316 S 78 St 477-0550-001 C-2, RB RB   43 2255-57 S 76 St 477-0550-000 C-2, RB RB   44 2316 S 77 St 488-0025-000 C-2, RB RB   45 2256 S 76 St 476-0660-000 C-2, RB RB   46 2256 S 76 St 476-0660-000 C-2, RB RB   47 2256 S 76 St 476-0660-000 C-2, RB RB   48 2256 S 76 St 476-0660-000 C-2, RB RB   48 2256 S 76 St 476-0660-000 C-2, RB RB   48 2255-57 S 76 St 477-05000 C-2, RB RB   48 2255-57 S 76 St 477-05000 C-2, RB RB   48 2255-57 S 76 St 477-05000 C-2, RB RB   48 2255-57 S 76 St 477-05000 C-2, RB RB   48 2255-57 S 76 St 477-05000 C-2, RB RB   48 2255-57 S 76 St 477-05000 C-2, RB RB   48 2255-57 S 76 St 477-05000 C-2, RB RB   48 2255-57 S 76	10	8723 W Lincoln Ave	487-0013-000	C-2, RB	C-2
13	11	8717 W Lincoln Ave	487-0014-000	C-2, RB	C-2
14       2317 S 85 St       487-0028-001       C-2, RB       RB         15       8516 W Lincoln Ave       478-0493-001       C-2, RB       RC         16       2316 S 85 St       487-0003-003       C-2, RB       RB         17       8416-18 W Lincoln Ave       478-0490-000       C-2, RB       C-2         18       2237-39 S 84 St       478-0492-000       C-2, RB       C-2         19       2315 S 84 St       487-0004-001       C-2, RB       RB         20       2316 S 84 St       488-0352-000       C-2, RB       RB         21       2319-21 S 83 St       488-0345-000       C-2, RB       RB         22       2312 S 83 St       488-0345-000       C-2, RB       RB         23       2322-24 S 83 St       488-0344-001       C-2, RB       RB         24       2321 S 82 St       488-0327-000       C-2, RB       RB         25       2318-20 S 82 St       488-0261-000       C-2, RB       RB         26       2317 S 81 St       488-0261-000       C-2, RB       RB         27       2234 S 81 St       477-0614-000       C-2, RB       RB         28       2316 S 81 St       488-0218-000       C-2, RB       RB     <	12	87** W Lincoln Ave	487-0017-001	C-2, RB	C-2
15         8516 W Lincoln Ave         478-0493-001         C-2, RB         RB           16         2316 S 85 St         487-0003-003         C-2, RB         RB           17         8416-18 W Lincoln Ave         478-0490-000         C-2, RB         C-2           18         2237-39 S 84 St         478-0492-000         C-2, RB         C-2           19         2315 S 84 St         487-0004-001         C-2, RB         RB           20         2316 S 84 St         488-0373-001         C-2, RB         RB           21         2319-21 S 83 St         488-0352-000         C-2, RB         RB           21         2319-21 S 83 St         488-0345-000         C-2, RB         RB           23         2322-24 S 83 St         488-0344-001         C-2, RB         RB           23         2322-24 S 83 St         488-0344-001         C-2, RB         RB           24         2321 S 82 St         488-0341-000         C-2, RB         RB           25         2318-20 S 82 St         488-0241-000         C-2, RB         RB           26         2317 S 81 St         477-0614-000         C-2, RB         RB           27         2234 S 80 St         477-05900         C-2, RB         RB </td <td>13</td> <td>2319 S 86 St</td> <td>487-0023-003</td> <td>C-2, RB</td> <td>RB</td>	13	2319 S 86 St	487-0023-003	C-2, RB	RB
16       2316 S 85 St       487-0003-003       C-2, RB       RB         17       8416-18 W Lincoln Ave       478-0490-000       C-2, RB       C-2         18       2237-39 S 84 St       478-0492-000       C-2, RB       C-2         19       2315 S 84 St       487-0004-001       C-2, RB       RB         20       2316 S 84 St       488-0373-001       C-2, RB       RB         21       2319-21 S 83 St       488-0352-000       C-2, RB       RB         22       2312 S 83 St       488-0345-000       C-2, RB       RB         23       2322-24 S 83 St       488-0344-001       C-2, RB       RB         24       2321 S 82 St       488-0344-001       C-2, RB       RB         25       2318-20 S 82 St       488-0242-001       C-2, RB       RB         26       2317 S 81 St       488-0218-000       C-2, RB       RB         27       2234 S 81 St       488-0218-000       C-2, RB       RB         28       2316 S 81 St       477-0614-000       C-2, RB       RB         30       2323 S 80 St       477-0595-000       C-2, RB       RB         31       2240 S 79 St       477-0599-001       C-2, RB       RB	14	2317 S 85 St	487-0028-001	C-2, RB	RB
17       8416-18 W Lincoln Ave       478-0490-000       C-2, RB       C-2         18       2237-39 S 84 St       478-0492-000       C-2, RB       C-2         19       2315 S 84 St       487-0004-001       C-2, RB       RB         20       2316 S 84 St       488-0373-001       C-2, RB       RB         21       2319-21 S 83 St       488-0352-000       C-2, RB       RB         22       2312 S 83 St       488-0345-000       C-2, RB       RB         23       2322-24 S 83 St       488-0345-000       C-2, RB       RB         24       2321 S 82 St       488-0327-000       C-2, RB       RB         25       2318-20 S 82 St       488-0221-000       C-2, RB       RB         26       2317 S 81 St       488-0221-000       C-2, RB       RB         27       2234 S 81 St       477-0614-000       C-2, RB       RB         28       2316 S 81 St       477-0510-000       C-2, RB       RB         30       2323 S 80 St       477-0595-000       C-2, RB       RB         31       2240 S 80 St       477-0595-000       C-2, RB       RB         32       2233 S 79 St       477-0570-000       C-2, RB       RB	15	8516 W Lincoln Ave	478-0493-001	C-2, RB	RC
18       2237-39 S 84 St       478-0492-000       C-2, RB       C-2         19       2315 S 84 St       487-0004-001       C-2, RB       RB         20       2316 S 84 St       488-0373-001       C-2, RB       RB         21       2319-21 S 83 St       488-0352-000       C-2, RB       RB         22       2312 S 83 St       488-0345-000       C-2, RB       RB         23       2322-24 S 83 St       488-0344-001       C-2, RB       RB         24       2321 S 82 St       488-0327-000       C-2, RB       RB         25       2318-20 S 82 St       488-0327-000       C-2, RB       RB         26       2317 S 81 St       488-0242-001       C-2, RB       RB         27       2234 S 81 St       488-0261-000       C-2, RB       RB         28       2316 S 81 St       488-0218-000       C-2, RB       RB         29       2237 S 80 St       477-0614-000       C-2, RB       RB         30       2323 S 80 St       477-0595-000       C-2, RB       RB         31       2240 S 80 St       477-0595-000       C-2, RB       RB         32       2233 S 79 St       477-0579-001       C-2, RB       RB	16	2316 S 85 St	487-0003-003	C-2, RB	RB
18       2237-39 S 84 St       478-0492-000       C-2, RB       C-2         19       2315 S 84 St       487-0004-001       C-2, RB       RB         20       2316 S 84 St       488-0373-001       C-2, RB       RB         21       2319-21 S 83 St       488-0352-000       C-2, RB       RB         22       2312 S 83 St       488-0345-000       C-2, RB       RB         23       2322-24 S 83 St       488-0347-000       C-2, RB       RB         24       2321 S 82 St       488-0327-000       C-2, RB       RB         25       2318-20 S 82 St       488-0242-001       C-2, RB       RB         26       2317 S 81 St       488-0261-000       C-2, RB       RB         27       2234 S 81 St       488-0218-000       C-2, RB       RB         28       2316 S 81 St       488-0218-000       C-2, RB       RB         29       2237 S 80 St       477-0610-000       C-2, RB       RB         30       2323 S 80 St       477-0595-000       C-2, RB       RB         31       2240 S 80 St       477-0595-000       C-2, RB       RB         32       2233 S 79 St       477-0576-000       C-2, RB       RB	17	8416-18 W Lincoln Ave	478-0490-000	C-2, RB	C-2
20	18	2237-39 S 84 St	478-0492-000		C-2
21	19	2315 S 84 St	487-0004-001	C-2, RB	RB
22       2312 S 83 St       488-0345-000       C-2, RB       RB         23       2322-24 S 83 St       488-0344-001       C-2, RB       RB         24       2321 S 82 St       488-0327-000       C-2, RB       RB         25       2318-20 S 82 St       488-0242-001       C-2, RB       RB         26       2317 S 81 St       488-0242-000       C-2, RB       RB         27       2234 S 81 St       477-0614-000       C-2, RB       RB         28       2316 S 81 St       488-0218-000       C-2, RB       RB         29       2237 S 80 St       477-0610-000       C-2, RB       RB         30       2323 S 80 St       477-0836-000       C-2, RB       RB         31       2240 S 80 St       477-0595-000       C-2, RB       RB         32       2233 S 79 St       477-0591-000       C-2, RB       RB         33       2240 S 79 St       477-0579-001       C-2, RB       RB         34       2241 S 78 St       477-0576-000       C-2, RB       RB         35       2236 S 78 St       477-0557-000       C-2, RB       RB         36       2240 S 78 ST       477-0550-001       C-2, RB       RB <td< td=""><td>20</td><td>2316 S 84 St</td><td>488-0373-001</td><td>C-2, RB</td><td>RB</td></td<>	20	2316 S 84 St	488-0373-001	C-2, RB	RB
23       2322-24 S 83 St       488-0344-001       C-2, RB       RB         24       2321 S 82 St       488-0327-000       C-2, RB       RB         25       2318-20 S 82 St       488-0242-001       C-2, RB       RB         26       2317 S 81 St       488-0261-000       C-2, RB       RB         27       2234 S 81 St       477-0614-000       C-2, RB       RB         28       2316 S 81 St       488-0218-000       C-2, RB       RB         29       2237 S 80 St       477-0610-000       C-2, RB       RB         30       2323 S 80 St       477-0595-000       C-2, RB       RB         31       2240 S 80 St       477-0595-000       C-2, RB       RB         32       2233 S 79 St       477-0591-000       C-2, RB       RB         33       2240 S 79 St       477-0579-001       C-2, RB       RB         34       2241 S 78 St       477-0576-000       C-2, RB       RB         35       2236 S 78 St       477-0556-000       C-2, RB       RB         36       2240 S 77 St       477-0550-001       C-2, RB       RB         37       7726 W Lincoln Ave       477-0550-001       C-2, RB       RB	21	2319-21 S 83 St	488-0352-000	C-2, RB	RB
24       2321 S 82 St       488-0327-000       C-2, RB       RB         25       2318-20 S 82 St       488-0242-001       C-2, RB       RB         26       2317 S 81 St       488-0261-000       C-2, RB       RB         27       2234 S 81 St       477-0614-000       C-2, RB       RB         28       2316 S 81 St       488-0218-000       C-2, RB       RB         29       2237 S 80 St       477-0610-000       C-2, RB       RB         30       2323 S 80 St       477-0595-000       C-2, RB       RB         31       2240 S 80 St       477-0595-000       C-2, RB       RB         32       2233 S 79 St       477-0591-000       C-2, RB       RB         33       2240 S 79 St       477-0576-000       C-2, RB       RB         34       2241 S 78 St       477-0576-000       C-2, RB       RB         35       2236 S 78 St       477-0556-000       C-2, RB       RB         36       2240 S 78 ST       477-0554-000       C-2, RB       RB         37       7726 W Lincoln Ave       477-0550-001       C-2, RB       RB         39       2233-35 S 77 St       477-0550-001       C-2, RB       RB	22	2312 S 83 St	488-0345-000	C-2, RB	RB
25       2318-20 S 82 St       488-0242-001       C-2, RB       RB         26       2317 S 81 St       488-0261-000       C-2, RB       RB         27       2234 S 81 St       477-0614-000       C-2, RB       RB         28       2316 S 81 St       488-0218-000       C-2, RB       RB         29       2237 S 80 St       477-0610-000       C-2, RB       RB         30       2323 S 80 St       477-0836-000       C-2, RB       RB         31       2240 S 80 St       477-0595-000       C-2, RB       RB         32       2233 S 79 St       477-0591-000       C-2, RB       RB         33       2240 S 79 St       477-0579-001       C-2, RB       RB         34       2241 S 78 St       477-0576-000       C-2, RB       RB         35       2236 S 78 St       477-0557-000       C-2, RB       RB         36       2240 S 78 ST       477-0554-000       C-2, RB       RB         37       7726 W Lincoln Ave       477-0553-000       C-2, RB       RB         39       2233-35 S 77 St       477-0550-001       C-2, RB       RB         40       2317 S 77 St       488-0046-000       C-2, RB       RB	23	2322-24 S 83 St	488-0344-001	C-2, RB	RB
26       2317 S 81 St       488-0261-000       C-2, RB       RB         27       2234 S 81 St       477-0614-000       C-2, RB       RB         28       2316 S 81 St       488-0218-000       C-2, RB       RB         29       2237 S 80 St       477-0610-000       C-2, RB       RB         30       2323 S 80 St       477-0836-000       C-2, RB       RB         31       2240 S 80 St       477-0595-000       C-2, RB       RB         32       2233 S 79 St       477-0591-000       C-2, RB       RB         33       2240 S 79 St       477-0579-001       C-2, RB       RB         34       2241 S 78 St       477-0576-000       C-2, RB       RB         35       2236 S 78 St       477-0557-000       C-2, RB       RB         36       2240 S 78 ST       477-0556-000       C-2, RB       RB         37       7726 W Lincoln Ave       477-0554-000       C-2, RB       RB         38       7718 W Lincoln Ave       477-0550-001       C-2, RB       RB         40       2317 S 77 St       488-0046-000       C-2, RB       RB         41       2232 S 77 St       477-0540-000       C-2, RB       RB	24	2321 S 82 St	488-0327-000	C-2, RB	RB
27       2234 S 81 St       477-0614-000       C-2, RB       RB         28       2316 S 81 St       488-0218-000       C-2, RB       RB         29       2237 S 80 St       477-0610-000       C-2, RB       RB         30       2323 S 80 St       477-0836-000       C-2, RB       RB         31       2240 S 80 St       477-0595-000       C-2, RB       RB         32       2233 S 79 St       477-0591-000       C-2, RB       RB         33       2240 S 79 St       477-0579-001       C-2, RB       RB         34       2241 S 78 St       477-0576-000       C-2, RB       RB         35       2236 S 78 St       477-0557-000       C-2, RB       RB         36       2240 S 78 ST       477-0556-000       C-2, RB       RB         37       7726 W Lincoln Ave       477-0554-000       C-2, RB       RB         38       7718 W Lincoln Ave       477-0550-001       C-2, RB       RB         40       2317 S 77 St       488-0046-000       C-2, RB       RB         41       2232 S 77 St       477-0540-000       C-2, RB       RB         42       2316 S 77 St       488-0025-000       C-2, RB       RB	25	2318-20 S 82 St	488-0242-001	C-2, RB	RB
28       2316 S 81 St       488-0218-000       C-2, RB       RB         29       2237 S 80 St       477-0610-000       C-2, RB       RB         30       2323 S 80 St       477-0836-000       C-2, RB       RB         31       2240 S 80 St       477-0595-000       C-2, RB       RB         32       2233 S 79 St       477-0591-000       C-2, RB       RB         33       2240 S 79 St       477-0579-001       C-2, RB       RB         34       2241 S 78 St       477-0576-000       C-2, RB       RB         35       2236 S 78 St       477-0557-000       C-2, RB       RB         36       2240 S 78 ST       477-0556-000       C-2, RB       RB         37       7726 W Lincoln Ave       477-0554-000       C-2, RB       RB         38       7718 W Lincoln Ave       477-0553-000       C-2, RB       RB         39       2233-35 S 77 St       477-0550-001       C-2, RB       RB         40       2317 S 77 St       488-0046-000       C-2, RB       RB         41       2232 S 77 St       477-0540-000       C-2, RB       RB         42       2316 S 77 St       488-0025-000       C-2, RB       RB	26	2317 S 81 St	488-0261-000	C-2, RB	RB
29       2237 S 80 St       477-0610-000       C-2, RB       RB         30       2323 S 80 St       477-0836-000       C-2, RB       RB         31       2240 S 80 St       477-0595-000       C-2, RB       RB         32       2233 S 79 St       477-0591-000       C-2, RB       RB         33       2240 S 79 St       477-0579-001       C-2, RB       RB         34       2241 S 78 St       477-0576-000       C-2, RB       RB         35       2236 S 78 St       477-0557-000       C-2, RB       RB         36       2240 S 78 ST       477-0556-000       C-2, RB       RB         37       7726 W Lincoln Ave       477-0554-000       C-2, RB       RB         38       7718 W Lincoln Ave       477-0550-001       C-2, RB       RB         40       2317 S 77 St       488-0046-000       C-2, RB       RB         41       2232 S 77 St       477-0540-000       C-2, RB       RB         42       2316 S 77 St       488-0025-000       C-2, RB       RB         43       2255-57 S 76 St       477-0820-000       C-2, RB       RB         44       2315 S 76 St       476-0660-000       C-2, RB       RB <td>27</td> <td>2234 S 81 St</td> <td>477-0614-000</td> <td>C-2, RB</td> <td>RB</td>	27	2234 S 81 St	477-0614-000	C-2, RB	RB
30	28	2316 S 81 St	488-0218-000	C-2, RB	RB
31       2240 S 80 St       477-0595-000       C-2, RB       RB         32       2233 S 79 St       477-0591-000       C-2, RB       RB         33       2240 S 79 St       477-0579-001       C-2, RB       RB         34       2241 S 78 St       477-0576-000       C-2, RB       RB         35       2236 S 78 St       477-0557-000       C-2, RB       RB         36       2240 S 78 ST       477-0556-000       C-2, RB       RB         37       7726 W Lincoln Ave       477-0554-000       C-2, RB       RB         38       7718 W Lincoln Ave       477-0553-000       C-2, RB       RB         39       2233-35 S 77 St       477-0550-001       C-2, RB       RB         40       2317 S 77 St       488-0046-000       C-2, RB       RB         41       2232 S 77 St       477-0540-000       C-2, RB       RB         42       2316 S 77 St       488-0025-000       C-2, RB       RB         43       2255-57 S 76 St       477-0820-000       C-2, RB       RB         44       2315 S 76 St       488-0002-003       C-2, RB       RB         45       2256 S 76 St       476-0660-000       C-2, RB       RB <td>29</td> <td>2237 S 80 St</td> <td>477-0610-000</td> <td>C-2, RB</td> <td>RB</td>	29	2237 S 80 St	477-0610-000	C-2, RB	RB
32       2233 S 79 St       477-0591-000       C-2, RB       RB         33       2240 S 79 St       477-0579-001       C-2, RB       RB         34       2241 S 78 St       477-0576-000       C-2, RB       RB         35       2236 S 78 St       477-0557-000       C-2, RB       RB         36       2240 S 78 ST       477-0556-000       C-2, RB       RB         37       7726 W Lincoln Ave       477-0554-000       C-2, RB       RB         38       7718 W Lincoln Ave       477-0553-000       C-2, RB       RB         39       2233-35 S 77 St       477-0550-001       C-2, RB       RB         40       2317 S 77 St       488-0046-000       C-2, RB       RB         41       2232 S 77 St       477-0540-000       C-2, RB       RB         42       2316 S 77 St       488-0025-000       C-2, RB       RB         43       2255-57 S 76 St       477-0820-000       C-2, RB       RB         44       2315 S 76 St       488-0002-003       C-2, RB       RB         45       2256 S 76 St       476-0660-000       C-2, RB       RB	30	2323 S 80 St	477-0836-000	C-2, RB	RB
33	31	2240 S 80 St	477-0595-000	C-2, RB	RB
34       2241 S 78 St       477-0576-000       C-2, RB       RB         35       2236 S 78 St       477-0557-000       C-2, RB       RB         36       2240 S 78 ST       477-0556-000       C-2, RB       RB         37       7726 W Lincoln Ave       477-0554-000       C-2, RB       RB         38       7718 W Lincoln Ave       477-0553-000       C-2, RB       RB         39       2233-35 S 77 St       477-0550-001       C-2, RB       RB         40       2317 S 77 St       488-0046-000       C-2, RB       RB         41       2232 S 77 St       477-0540-000       C-2, RB       RB         42       2316 S 77 St       488-0025-000       C-2, RB       RB         43       2255-57 S 76 St       477-0820-000       C-2, RB       RB         44       2315 S 76 St       488-0002-003       C-2, RB       RB         44       2315 S 76 St       476-0660-000       C-2, RB       RB	32	2233 S 79 St	477-0591-000	C-2, RB	RB
35       2236 S 78 St       477-0557-000       C-2, RB       RB         36       2240 S 78 ST       477-0556-000       C-2, RB       RB         37       7726 W Lincoln Ave       477-0554-000       C-2, RB       RB         38       7718 W Lincoln Ave       477-0553-000       C-2, RB       RB         39       2233-35 S 77 St       477-0550-001       C-2, RB       RB         40       2317 S 77 St       488-0046-000       C-2, RB       RB         41       2232 S 77 St       477-0540-000       C-2, RB       RB         42       2316 S 77 St       488-0025-000       C-2, RB       RB         43       2255-57 S 76 St       477-0820-000       C-2, RB       RB         44       2315 S 76 St       488-0002-003       C-2, RB       C-2         45       2256 S 76 St       476-0660-000       C-2, RB       RB	33	2240 S 79 St	477-0579-001	C-2, RB	RB
36       2240 S 78 ST       477-0556-000       C-2, RB       RB         37       7726 W Lincoln Ave       477-0554-000       C-2, RB       RB         38       7718 W Lincoln Ave       477-0553-000       C-2, RB       RB         39       2233-35 S 77 St       477-0550-001       C-2, RB       RB         40       2317 S 77 St       488-0046-000       C-2, RB       RB         41       2232 S 77 St       477-0540-000       C-2, RB       RB         42       2316 S 77 St       488-0025-000       C-2, RB       RB         43       2255-57 S 76 St       477-0820-000       C-2, RB       RB         44       2315 S 76 St       488-0002-003       C-2, RB       C-2         45       2256 S 76 St       476-0660-000       C-2, RB       RB	34	2241 S 78 St	477-0576-000	C-2, RB	RB
37       7726 W Lincoln Ave       477-0554-000       C-2, RB       RB         38       7718 W Lincoln Ave       477-0553-000       C-2, RB       RB         39       2233-35 S 77 St       477-0550-001       C-2, RB       RB         40       2317 S 77 St       488-0046-000       C-2, RB       RB         41       2232 S 77 St       477-0540-000       C-2, RB       RB         42       2316 S 77 St       488-0025-000       C-2, RB       RB         43       2255-57 S 76 St       477-0820-000       C-2, RB       RB         44       2315 S 76 St       488-0002-003       C-2, RB       C-2         45       2256 S 76 St       476-0660-000       C-2, RB       RB	35	2236 S 78 St	477-0557-000	C-2, RB	RB
38       7718 W Lincoln Ave       477-0553-000       C-2, RB       RB         39       2233-35 S 77 St       477-0550-001       C-2, RB       RB         40       2317 S 77 St       488-0046-000       C-2, RB       RB         41       2232 S 77 St       477-0540-000       C-2, RB       RB         42       2316 S 77 St       488-0025-000       C-2, RB       RB         43       2255-57 S 76 St       477-0820-000       C-2, RB       RB         44       2315 S 76 St       488-0002-003       C-2, RB       C-2         45       2256 S 76 St       476-0660-000       C-2, RB       RB	36	2240 S 78 ST	477-0556-000	C-2, RB	RB
39	37	7726 W Lincoln Ave	477-0554-000	C-2, RB	RB
40       2317 S 77 St       488-0046-000       C-2, RB       RB         41       2232 S 77 St       477-0540-000       C-2, RB       RB         42       2316 S 77 St       488-0025-000       C-2, RB       RB         43       2255-57 S 76 St       477-0820-000       C-2, RB       RB         44       2315 S 76 St       488-0002-003       C-2, RB       C-2         45       2256 S 76 St       476-0660-000       C-2, RB       RB	38	7718 W Lincoln Ave	477-0553-000	C-2, RB	RB
41       2232 S 77 St       477-0540-000       C-2, RB       RB         42       2316 S 77 St       488-0025-000       C-2, RB       RB         43       2255-57 S 76 St       477-0820-000       C-2, RB       RB         44       2315 S 76 St       488-0002-003       C-2, RB       C-2         45       2256 S 76 St       476-0660-000       C-2, RB       RB	39	2233-35 S 77 St	477-0550-001	C-2, RB	RB
42       2316 S 77 St       488-0025-000       C-2, RB       RB         43       2255-57 S 76 St       477-0820-000       C-2, RB       RB         44       2315 S 76 St       488-0002-003       C-2, RB       C-2         45       2256 S 76 St       476-0660-000       C-2, RB       RB	40	2317 S 77 St	488-0046-000	C-2, RB	RB
43       2255-57 S 76 St       477-0820-000       C-2, RB       RB         44       2315 S 76 St       488-0002-003       C-2, RB       C-2         45       2256 S 76 St       476-0660-000       C-2, RB       RB	41	2232 S 77 St	477-0540-000	C-2, RB	RB
44 2315 S 76 St 488-0002-003 C-2, RB C-2 45 2256 S 76 St 476-0660-000 C-2, RB RB	42	2316 S 77 St	488-0025-000	C-2, RB	RB
45 2256 S 76 St 476-0660-000 C-2, RB RB	43	2255-57 S 76 St	477-0820-000	C-2, RB	RB
· ·	44	2315 S 76 St	488-0002-003	C-2, RB	C-2
46 7530 W Lincoln Ave 476-0659-000 C-2, RB C-2			476-0660-000		
	46	7530 W Lincoln Ave	476-0659-000	C-2, RB	C-2

Map ID	Address	Taxkey	<b>Existing Zoning</b>	Proposed Zoning
47	2316 S 76 St	489-0361-001	C-2, RB	RB
48	2257 S 75 St	476-0655-000	C-2, RB	RB
49	2321 S 75 St	489-0335-000	C-2, RB	RB
50	2318 S 75 St	489-0330-000	C-2, RB	RB
51	2319 S 74 St	489-0307-000	C-2, RB	RB
52	2318 S 74 St	489-0299-000	C-2, RB	RB
53	2323 S 73 St	489-0278-000	C-2, RB	RB
54	2318 S 73 St	489-0270-002	C-2, RB	RB
55	2319 S 72 St	489-0246-000	C-2, RB	RB
EG	2307-2353 S 60 St & 6021-	490-0001-001	C-2, RB	RC
56	6023 W Lincoln Ave	490-0001-001	C-2, I\D	RC
57	5923 W Lincoln Ave	491-0148-000	C-2, RB	C-2
58	5909 W Lincoln Ave	491-0147-000	C-2, RB	C-2
59	5330 W Lincoln Ave	474-0012-000	C-2	M-1
60	5318 W Lincoln Ave	474-0011-001	M-1, C-2	M-1
61	5300 W Lincoln Ave	474-0010-002	M-1, C-2	M-1
62	52** W Lincoln Ave	474-0010-005	C-2	M-1
63	5132-5202 W Lincoln Ave	474-0008-003	M-1, C-2	M-1
64	5000-16 W Lincoln Ave	474-0007-003	M-1, C-2	M-1

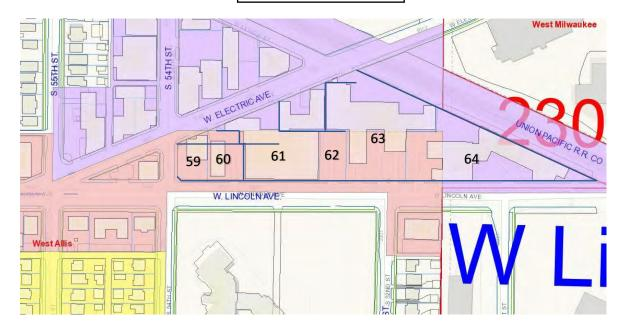
# Nathan Hale







# 59-6000 Block W. LINCOLNAVE ST. 58 ST. 58





# CITY OF WEST ALLIS NOTICE OF PUBLIC HEARING

Tuesday, October 18, 2022 7:00 p.m.

Patrick and Ronald Scheule 1723 Spruce St Grafton, WI 53024

NOTICE IS HEREBY GIVEN that the Common Council of the City of West Allis will conduct a public hearing on Tuesday October 18, 2022, at 7:00 P.M., or soon thereafter in the Common Council Chambers of West Allis City Hall, 7525 W. Greenfield Avenue, West Allis, Wisconsin on the:

Ordinance to amend section 19.01, the Official West Allis Zoning Map, for certain properties along the W. Lincoln Ave. corridor in alignment with the 2040 Comprehensive Plan.

Additional project information, comments or questions or concerns can be addressed by emailing planning@westalliswi.gov or calling 414-302-8460.

You may express your opinion in writing to the <u>clerk@westalliswi.gov</u>, prior to the meeting, or in person at the public hearing at the above date, time and location.

Dated at West Allis, Wisconsin, this September 16 City Clerk PUBLISH: September 23, 2022 and September 30, 2022 O-2022-0145

### NONDISCRIMINATION STATEMENT

The City of West Allis does not discriminate against individuals on the basis of race, color, religion, age, marital or veterans' status, sex, national origin, disability or any other legally protected status in the admission or access to, or treatment or employment in, its services, programs or activities.

### AMERICANS WITH DISABILITIES ACT NOTICE

Upon reasonable notice, the City will furnish appropriate auxiliary aids and services, when necessary, to afford individuals with disabilities an equal opportunity to participate in and enjoy benefits of a service, program or activity provided by the City.

## LIMITED ENGLISH PROFICIENCY STATEMENT

It is the policy of the City of West Allis to provide language access services to populations of persons with Limited English Proficiency (LEP) who are eligible to be served or likely to be directly affected by our programs. Such services will be focused on providing meaningful access to our programs, services and/or benefits



September 16, 2022

RE: Ordinance to amend section 19.01, the Official West Allis Zoning Map, for certain properties along the W. Lincoln Ave. corridor in alignment with the 2040 Comprehensive Plan

Dear property owner,

This letter is an invitation to attend the public hearing regarding rezoning properties along the Lincoln Ave corridor. Your property has been identified as a potential candidate for rezoning by the City of West Allis Common Council.

Most proposed rezonings will change a property's zoning from "split" (ex: C-2 commercial and RB residential) to the most appropriate district of the two. Properties directly along Lincoln Ave will typically be adjusted to solely a commercial district while properties that are not directly along Lincoln Ave will typically be adjusted to a residential-only district.

The proposed zoning changes are intended to:

- 1. Eliminate split zoning (where a single property is in multiple zoning districts) to avoid confusion
- 2. Align the corridor's zoning with the 2040 Comprehensive Plan and Future Land Use Map
- 3. Encourage more organized and consistent development
- 4. Guide future development towards the City's vision of a vibrant, active, commercial and residential mixed-use corridor

## What this means for you

Zoning districts determine what uses are allowed and how a given property can be built upon. In most cases, rezoned properties will be unaffected. If rezoned, any existing uses will be allowed to continue to operate. Rezoning may impact what a property can be used for in the future and how new structures on the property can be built.

### **Public Meeting Information**

**Location:** City Hall, 7525 W. Greenfield Ave.

**Date:** Tuesday, October 18

**Time:** 7:00 pm

If you have questions, please contact the Planning & Zoning office at <u>planning@westalliswi.gov</u>, or by calling Steve Schaer at (414) 302-8466 or Zac Roder at (414) 302-8465.

Steven J. Schaer, AICP

Manager, Planning & Zoning Office


City of West Allis


# **Lincoln Ave Corridor Rezonings**

11601 W Lincoln Ave - 2606-10 S 117 St	Map ID	Address	Taxkey	Existing Zoning	
2005-105 T17 ST 2 9333 W Lincoln Ave 486-0012-001 RA-3, RC C-2 3 2213 S 93 St 479-0775-000 C-2, RB RB 4 2214 S 93 St 479-0802-000 C-2, RB RB 5 2215 S 92 St 479-096-000 C-2, RB RB 6 9121-27 W Lincoln Ave 487-0091-000 C-2, RB C-2 7 9105 W Lincoln Ave 487-0091-000 C-2, RB C-2 8 8733 W Lincoln Ave 487-0011-000 C-2, RB C-2 9 8727 W Lincoln Ave 487-0012-000 C-2, RB C-2 10 8723 W Lincoln Ave 487-0013-000 C-2, RB C-2 11 8717 W Lincoln Ave 487-0013-000 C-2, RB C-2 12 87** W Lincoln Ave 487-0017-001 C-2, RB C-2 13 2319 S 86 St 487-0023-003 C-2, RB RB 14 2317 S 85 St 487-0023-003 C-2, RB RB 15 8516 W Lincoln Ave 478-0493-001 C-2, RB RB 16 2316 S 85 St 487-003-003 C-2, RB RB 17 8416-18 W Lincoln Ave 478-0490-000 C-2, RB RB 18 2237-39 S 84 St 478-0492-000 C-2, RB RB 20 2316 S 84 St 487-0024-000 C-2, RB RB 21 2319-21 S 83 St 488-0352-000 C-2, RB RB 22 2312 S 83 St 488-0352-000 C-2, RB RB 23 2322-24 S 83 St 488-0352-000 C-2, RB RB 24 2321 S 82 St 488-0327-000 C-2, RB RB 25 2318-20 S 82 St 488-0345-000 C-2, RB RB 26 2317 S 81 St 488-0344-001 C-2, RB RB 27 2234 S 81 St 488-034-000 C-2, RB RB 28 2316 S 81 St 488-034-000 C-2, RB RB 29 2237 S 80 St 488-034-000 C-2, RB RB 20 2316 S 84 St 488-034-000 C-2, RB RB 21 2319-21 S 83 St 488-034-000 C-2, RB RB 24 2321 S 82 St 488-0327-000 C-2, RB RB 25 2318-20 S 82 St 488-0327-000 C-2, RB RB 26 2317 S 81 St 488-034-000 C-2, RB RB 27 2234 S 81 St 488-034-000 C-2, RB RB 28 236 S 81 St 488-034-000 C-2, RB RB 29 2237 S 80 St 477-0614-000 C-2, RB RB 30 2232 S 80 St 477-0636-000 C-2, RB RB 31 2240 S 80 St 477-0595-000 C-2, RB RB 32 2233 S 79 St 477-0556-000 C-2, RB RB 33 2240 S 78 St 477-0556-000 C-2, RB RB 34 2241 S 78 St 477-0556-000 C-2, RB RB 35 2236 S 76 St 477-0550-001 C-2, RB RB 36 2240 S 78 ST 477-0550-001 C-2, RB RB 37 7726 W Lincoln Ave 477-0550-000 C-2, RB RB 38 7718 W Lincoln Ave 477-0550-000 C-2, RB RB 39 2233-35 S 77 St 477-0550-000 C-2, RB RB 31 2240 S 78 St 477-0550-000 C-2, RB RB 31 2240 S 76 St 477-0550-000 C-2, RB RB 31 2255-57 S 76 St 477-0560-000 C-2, RB RB 34 2255-57 S 76 St	1	11601 W Lincoln Ave -	183 0000 003		PC
3	ı	2606-10 S 117 St	403-9999-002	NA-1, NA-3, NO	NO
4         2214 S 93 St         479-0802-000         C-2, RB         RB           5         2215 S 92 St         479-0796-000         C-2, RB         C-2           6         9121-27 W Lincoln Ave         487-0091-000         C-2, RB         C-2           7         9105 W Lincoln Ave         487-0011-000         C-2, RB         C-2           8         8733 W Lincoln Ave         487-0012-000         C-2, RB         C-2           9         8727 W Lincoln Ave         487-0013-000         C-2, RB         C-2           10         8723 W Lincoln Ave         487-0013-000         C-2, RB         C-2           11         8717 W Lincoln Ave         487-0014-000         C-2, RB         C-2           12         87** W Lincoln Ave         487-0023-003         C-2, RB         C-2           13         2319 S 86 St         487-0028-001         C-2, RB         RB           14         2317 S 85 St         487-0028-001         C-2, RB         RB           15         8516 W Lincoln Ave         478-0493-001         C-2, RB         RB           17         8416-18 W Lincoln Ave         478-0492-000         C-2, RB         RB           17         8416-18 W Lincoln Ave         478-0492-000		9333 W Lincoln Ave	486-0012-001	RA-3, RC	C-2
5         2215 S 92 St         479-0796-000         C-2, RB         RB           6         9121-27 W Lincoln Ave         487-0091-000         C-2, RB         C-2           7         9105 W Lincoln Ave         487-0010-000         C-2, RB         C-2           8         8733 W Lincoln Ave         487-0011-000         C-2, RB         C-2           9         8727 W Lincoln Ave         487-0013-000         C-2, RB         C-2           10         8723 W Lincoln Ave         487-0014-000         C-2, RB         C-2           11         8717 W Lincoln Ave         487-0014-000         C-2, RB         C-2           12         87** W Lincoln Ave         487-0023-003         C-2, RB         C-2           13         2319 S 86 St         487-0028-001         C-2, RB         RB           14         2317 S 85 St         487-0028-001         C-2, RB         RB           15         8516 W Lincoln Ave         478-0493-001         C-2, RB         RC           16         2316 S 85 St         487-0003-003         C-2, RB         RB           17         8416-18 W Lincoln Ave         478-0490-000         C-2, RB         C-2           18         22315 S 84 St         487-0001-000         C-2, RB	3	2213 S 93 St	479-0775-000	C-2, RB	RB
6 9121-27 W Lincoln Ave 487-0091-000 C-2, RB C-2 7 9105 W Lincoln Ave 487-0088-001 C-2, RB C-2 8 8733 W Lincoln Ave 487-0011-000 C-2, RB C-2 9 8727 W Lincoln Ave 487-0012-000 C-2, RB C-2 10 8723 W Lincoln Ave 487-0013-000 C-2, RB C-2 11 8717 W Lincoln Ave 487-0013-000 C-2, RB C-2 12 87** W Lincoln Ave 487-0017-001 C-2, RB C-2 13 2319 S 86 St 487-0023-003 C-2, RB RB 14 2317 S 85 St 487-0023-003 C-2, RB RB 15 8516 W Lincoln Ave 478-0493-001 C-2, RB RB 16 2316 S 85 St 487-003-003 C-2, RB RB 17 8416-18 W Lincoln Ave 478-0493-001 C-2, RB RB 17 8416-18 W Lincoln Ave 478-0490-000 C-2, RB RB 18 2237-39 S 84 St 478-0492-000 C-2, RB RB 20 2316 S 84 St 488-0373-001 C-2, RB RB 21 2319-21 S 83 St 488-0345-000 C-2, RB RB 22 2312 S 83 St 488-0345-000 C-2, RB RB 23 2322-24 S 83 St 488-0345-000 C-2, RB RB 24 2321 S 82 St 488-0344-001 C-2, RB RB 25 2318-20 S 82 St 488-0344-001 C-2, RB RB 26 2317 S 81 St 488-0241-000 C-2, RB RB 27 2234 S 81 St 488-0261-000 C-2, RB RB 28 2316 S 81 St 488-0261-000 C-2, RB RB 29 2237 S 80 St 477-0614-000 C-2, RB RB 29 2237 S 80 St 477-0636-000 C-2, RB RB 30 2323 S 80 St 477-0836-000 C-2, RB RB 31 2240 S 80 St 477-0836-000 C-2, RB RB 32 2233 S 79 St 477-0595-000 C-2, RB RB 33 2240 S 79 St 477-0595-000 C-2, RB RB 34 2241 S 78 St 477-0595-000 C-2, RB RB 35 2236 S 78 St 477-0595-000 C-2, RB RB 36 2240 S 79 St 477-0595-000 C-2, RB RB 37 7726 W Lincoln Ave 477-0554-000 C-2, RB RB 38 7718 W Lincoln Ave 477-0554-000 C-2, RB RB 39 2233 S S 77 St 477-0554-000 C-2, RB RB 40 2315 S 75 St 477-0540-000 C-2, RB RB 41 2232 S 77 St 477-0540-000 C-2, RB RB 42 2316 S 77 St 488-0025-000 C-2, RB RB 43 2255-57 S 76 St 477-0600-000 C-2, RB RB 44 2315 S 76 St 477-0600-000 C-2, RB RB 45 2256 S 76 St 477-0600-000 C-2, RB RB 46 2315 S 76 St 477-0600-000 C-2, RB RB 47 2236 S 77 St 477-0600-000 C-2, RB RB 48 2255-57 S 76 St 477-0600-000 C-2, RB RB 48 2255-57 S 76 St 477-0600-000 C-2, RB RB		2214 S 93 St	479-0802-000	C-2, RB	RB
7 9105 W Lincoln Ave 487-0088-001 C-2, RB C-2 8 8733 W Lincoln Ave 487-0011-000 C-2, RB C-2 9 8727 W Lincoln Ave 487-0013-000 C-2, RB C-2 10 8723 W Lincoln Ave 487-0013-000 C-2, RB C-2 11 8717 W Lincoln Ave 487-0013-000 C-2, RB C-2 12 87** W Lincoln Ave 487-0014-000 C-2, RB C-2 13 2319 S 86 St 487-0023-003 C-2, RB RB 14 2317 S 85 St 487-0028-001 C-2, RB RB 15 8516 W Lincoln Ave 478-0493-001 C-2, RB RB 16 2316 S 85 St 487-00208-001 C-2, RB RB 17 8416-18 W Lincoln Ave 478-0490-000 C-2, RB RB 18 2237-39 S 84 St 487-0004-001 C-2, RB RB 19 2315 S 84 St 487-0004-001 C-2, RB RB 20 2316 S 84 St 488-0373-001 C-2, RB RB 21 2319-21 S 83 St 488-0352-000 C-2, RB RB 22 2312 S 83 St 488-0352-000 C-2, RB RB 23 2322-24 S 83 St 488-0344-001 C-2, RB RB 24 2321 S 82 St 488-0344-001 C-2, RB RB 25 2318-20 S 82 St 488-0344-001 C-2, RB RB 26 2317 S 81 St 488-0344-001 C-2, RB RB 27 2234 S 81 St 488-0344-001 C-2, RB RB 28 23 2322-24 S 83 St 488-03404-001 C-2, RB RB 29 2312 S 82 St 488-0342-000 C-2, RB RB 20 2316 S 82 St 488-03404-001 C-2, RB RB 21 2319-21 S 83 St 488-0240-001 C-2, RB RB 22 2312 S 83 St 488-0344-001 C-2, RB RB 23 2322-24 S 83 St 488-0344-001 C-2, RB RB 24 2321 S 82 St 488-0344-001 C-2, RB RB 25 2318-20 S 82 St 488-0240-001 C-2, RB RB 26 2317 S 81 St 488-0240-001 C-2, RB RB 27 2234 S 81 St 488-0240-000 C-2, RB RB 28 2316 S 81 St 488-0240-000 C-2, RB RB 30 2323 S 80 St 477-0614-000 C-2, RB RB 31 2240 S 80 St 477-0595-000 C-2, RB RB 32 2233 S 80 St 477-0595-000 C-2, RB RB 33 2240 S 79 St 477-0595-000 C-2, RB RB 34 2241 S 78 St 477-0557-000 C-2, RB RB 35 2236 S 78 St 477-0557-000 C-2, RB RB 36 2240 S 78 ST 477-0556-000 C-2, RB RB 37 7726 W Lincoln Ave 477-0553-000 C-2, RB RB 38 7718 W Lincoln Ave 477-0550-000 C-2, RB RB 39 2233 S 80 St 477-0550-000 C-2, RB RB 40 2315 S 76 St 476-0660-000 C-2, RB RB 41 2232 S 77 St 488-0025-000 C-2, RB RB 42 2316 S 77 St 488-0025-000 C-2, RB RB 43 2255-57 S 76 St 476-0660-000 C-2, RB RB 44 2315 S 76 St 476-0660-000 C-2, RB RB	5	2215 S 92 St	479-0796-000	C-2, RB	RB
8 8733 W Lincoln Ave 487-0011-000 C-2, RB C-2 9 8727 W Lincoln Ave 487-0012-000 C-2, RB C-2 10 8723 W Lincoln Ave 487-0013-000 C-2, RB C-2 11 8717 W Lincoln Ave 487-0014-000 C-2, RB C-2 12 87** W Lincoln Ave 487-0014-001 C-2, RB C-2 13 2319 S 86 St 487-0028-003 C-2, RB RB 14 2317 S 85 St 487-0028-001 C-2, RB RB 15 8516 W Lincoln Ave 478-0493-001 C-2, RB RB 16 2316 S 85 St 487-0028-001 C-2, RB RB 17 8416-18 W Lincoln Ave 478-0493-001 C-2, RB RB 18 2237-39 S 84 St 487-0003-003 C-2, RB RB 19 2315 S 84 St 487-0004-000 C-2, RB C-2 19 2315 S 84 St 488-0492-000 C-2, RB RB 20 2316 S 84 St 488-0345-000 C-2, RB RB 21 2319-21 S 83 St 488-0345-000 C-2, RB RB 22 2312 S 83 St 488-0344-001 C-2, RB RB 23 2322-24 S 83 St 488-0344-001 C-2, RB RB 24 2321 S 82 St 488-0342-000 C-2, RB RB 25 2318-20 S 82 St 488-0342-000 C-2, RB RB 26 2317 S 81 St 488-0261-000 C-2, RB RB 27 2234 S 81 St 488-0261-000 C-2, RB RB 28 23 18 S 81 St 488-0261-000 C-2, RB RB 29 2237 S 80 St 477-0614-000 C-2, RB RB 30 2323 S 80 St 477-0614-000 C-2, RB RB 31 2240 S 80 St 477-0614-000 C-2, RB RB 32 2233 S 80 St 477-0614-000 C-2, RB RB 33 2220 S 82 St 488-0261-000 C-2, RB RB 34 2240 S 79 St 477-0595-000 C-2, RB RB 35 2233 S 79 St 477-0595-000 C-2, RB RB 36 2240 S 78 ST 477-0576-000 C-2, RB RB 37 7726 W Lincoln Ave 477-0556-000 C-2, RB RB 38 7718 W Lincoln Ave 477-0556-000 C-2, RB RB 39 2233-3 S 87 St 477-0556-000 C-2, RB RB 40 2317 S 77 St 488-0025-000 C-2, RB RB 41 2232 S 77 St 477-0550-000 C-2, RB RB 42 2231 S 77 St 488-0025-000 C-2, RB RB 43 2255-57 S 76 St 477-0550-000 C-2, RB RB 44 2315 S 76 St 477-0550-000 C-2, RB RB 45 2256 S 76 St 477-0560-000 C-2, RB RB 46 2255-57 S 76 St 477-0550-000 C-2, RB RB 47 2236 S 77 St 477-0550-000 C-2, RB RB 48 2255-57 S 76 St 477-0560-000 C-2, RB RB 48 2255-57 S 76 St 477-0560-000 C-2, RB RB 48 2255-57 S 76 St 477-0560-000 C-2, RB RB 49 2255-57 S 76 St 477-0560-000 C-2, RB RB 40 2316 S 77 St 488-0025-000 C-2, RB RB 41 2232 S 77 St 477-0560-000 C-2, RB RB 42 2316 S 77 St 488-0025-000 C-2, RB RB 43 2255-57 S 76 St 477-0560-000	6	9121-27 W Lincoln Ave	487-0091-000	C-2, RB	C-2
9 8727 W Lincoln Ave 487-0012-000 C-2, RB C-2 10 8723 W Lincoln Ave 487-0013-000 C-2, RB C-2 11 8717 W Lincoln Ave 487-0014-000 C-2, RB C-2 12 87** W Lincoln Ave 487-0017-001 C-2, RB C-2 13 2319 S 86 St 487-0023-003 C-2, RB RB 14 2317 S 85 St 487-0023-001 C-2, RB RB 15 8516 W Lincoln Ave 478-0493-001 C-2, RB RB 16 2316 S 85 St 487-0003-003 C-2, RB RB 17 8416-18 W Lincoln Ave 478-0493-001 C-2, RB RB 17 8416-18 W Lincoln Ave 478-0490-000 C-2, RB RB 19 2315 S 84 St 487-0004-001 C-2, RB RB 20 2316 S 84 St 488-0373-001 C-2, RB RB 21 2319-21 S 83 St 488-0352-000 C-2, RB RB 22 2312 S 83 St 488-0352-000 C-2, RB RB 23 2322-24 S 83 St 488-0352-000 C-2, RB RB 24 2321 S 82 St 488-0352-000 C-2, RB RB 25 2318-20 S 82 St 488-0327-000 C-2, RB RB 26 2317 S 81 St 488-0327-000 C-2, RB RB 27 2234 S 81 St 488-0327-000 C-2, RB RB 28 2318-20 S 82 St 488-0242-001 C-2, RB RB 29 2237 S 80 St 488-0242-001 C-2, RB RB 20 2316 S 81 St 488-0242-001 C-2, RB RB 21 2319-21 S 83 St 488-0242-001 C-2, RB RB 22 2312 S 83 St 488-0242-001 C-2, RB RB 23 2322-34 S 81 St 488-0240-000 C-2, RB RB 24 2321 S 81 St 488-0240-000 C-2, RB RB 25 2318-20 S 82 St 488-0240-000 C-2, RB RB 26 2317 S 81 St 488-0261-000 C-2, RB RB 27 2234 S 81 St 488-0261-000 C-2, RB RB 28 2316 S 81 St 488-0261-000 C-2, RB RB 29 2237 S 80 St 477-0610-000 C-2, RB RB 30 2323 S 80 St 477-0610-000 C-2, RB RB 31 2240 S 80 St 477-0690-000 C-2, RB RB 32 2223 S 79 St 477-0690-000 C-2, RB RB 33 2240 S 79 St 477-0590-000 C-2, RB RB 34 2241 S 78 St 477-0590-000 C-2, RB RB 35 2236 S 78 St 477-0590-000 C-2, RB RB 36 2240 S 79 St 477-0590-000 C-2, RB RB 37 7726 W Lincoln Ave 477-0550-000 C-2, RB RB 39 2233-S5 S 77 St 477-0550-000 C-2, RB RB 40 2315 S 76 St 478-0600-000 C-2, RB RB 41 2232 S 77 St 477-0560-000 C-2, RB RB 42 2316 S 77 St 477-0560-000 C-2, RB RB 43 2255-57 S 76 St 477-0600-000 C-2, RB RB 44 2315 S 76 St 478-0600-000 C-2, RB RB 44 2315 S 76 St 478-0600-000 C-2, RB RB 45 2256 S 76 St 476-0600-000 C-2, RB RB	7	9105 W Lincoln Ave	487-0088-001	C-2, RB	C-2
10 8723 W Lincoln Ave 487-0013-000 C-2, RB C-2 11 8717 W Lincoln Ave 487-0014-000 C-2, RB C-2 12 87** W Lincoln Ave 487-0017-001 C-2, RB C-2 13 2319 S 86 St 487-0023-003 C-2, RB RB 14 2317 S 85 St 487-0028-001 C-2, RB RB 15 8516 W Lincoln Ave 478-0493-001 C-2, RB RB 16 2316 S 85 St 487-003-003 C-2, RB RB 17 8416-18 W Lincoln Ave 478-0493-001 C-2, RB RB 17 8416-18 W Lincoln Ave 478-0493-000 C-2, RB C-2 18 2237-39 S 84 St 487-0004-000 C-2, RB RB 20 2316 S 84 St 487-0004-001 C-2, RB RB 21 2319-21 S 83 St 488-0352-000 C-2, RB RB 22 2312 S 83 St 488-0352-000 C-2, RB RB 23 2322-24 S 83 St 488-0345-000 C-2, RB RB 24 2321 S 82 St 488-0345-000 C-2, RB RB 25 2318-20 S 82 St 488-0345-000 C-2, RB RB 26 2317 S 81 St 488-0345-000 C-2, RB RB 27 2234 S 81 St 488-034001 C-2, RB RB 28 2316 S 81 St 488-0242-001 C-2, RB RB 29 2237 S 80 St 488-0242-001 C-2, RB RB 20 2316 S 84 St 488-0345-000 C-2, RB RB 21 2339-21 S 83 St 488-0345-000 C-2, RB RB 22 2318-20 S 82 St 488-0242-001 C-2, RB RB 23 2322-24 S 83 St 488-0242-001 C-2, RB RB 24 2321 S 83 St 488-0240-000 C-2, RB RB 25 2318-20 S 82 St 488-0240-000 C-2, RB RB 26 2317 S 81 St 488-0240-000 C-2, RB RB 27 2234 S 81 St 477-0614-000 C-2, RB RB 28 2316 S 81 St 488-0261-000 C-2, RB RB 30 2323 S 80 St 477-0610-000 C-2, RB RB 31 2240 S 80 St 477-0610-000 C-2, RB RB 32 2233 S 79 St 477-0610-000 C-2, RB RB 33 2240 S 79 St 477-06595-000 C-2, RB RB 34 2241 S 78 St 477-0595-000 C-2, RB RB 35 2236 S 78 St 477-0595-000 C-2, RB RB 36 2240 S 79 St 477-0595-000 C-2, RB RB 37 7726 W Lincoln Ave 477-0556-000 C-2, RB RB 38 7718 W Lincoln Ave 477-0556-000 C-2, RB RB 39 2233-35 S 77 St 477-0556-000 C-2, RB RB 40 2317 S 77 St 488-0026-000 C-2, RB RB 41 2232 S 77 St 477-0550-000 C-2, RB RB 42 2316 S 77 St 477-0550-000 C-2, RB RB 43 2255-57 S 76 St 477-06000 C-2, RB RB 44 2315 S 76 St 478-0660-000 C-2, RB RB 44 2315 S 76 St 478-0660-000 C-2, RB RB 44 2315 S 76 St 478-0660-000 C-2, RB RB 44 2316 S 77 St 488-0026-000 C-2, RB RB 44 2316 S 77 St 488-0026-000 C-2, RB RB	8	8733 W Lincoln Ave	487-0011-000	C-2, RB	C-2
11         8717 W Lincoln Ave         487-0014-000         C-2, RB         C-2           12         87** W Lincoln Ave         487-0017-001         C-2, RB         C-2           13         2319 S 86 St         487-0023-003         C-2, RB         RB           14         2317 S 85 St         487-0028-001         C-2, RB         RB           15         8516 W Lincoln Ave         478-0493-001         C-2, RB         RC           16         2316 S 85 St         487-0003-003         C-2, RB         RB           17         8416-18 W Lincoln Ave         478-0492-000         C-2, RB         C-2           18         2237-39 S 84 St         478-0492-000         C-2, RB         C-2           19         2315 S 84 St         487-0004-001         C-2, RB         RB           20         2316 S 84 St         488-0373-001         C-2, RB         RB           21         2319-21 S 83 St         488-0352-000         C-2, RB         RB           22         2312 S 83 St         488-0345-000         C-2, RB         RB           23         2322-24 S 83 St         488-0327-000         C-2, RB         RB           24         2321 S 82 St         488-0241-001         C-2, RB         RB <td>9</td> <td>8727 W Lincoln Ave</td> <td>487-0012-000</td> <td>C-2, RB</td> <td>C-2</td>	9	8727 W Lincoln Ave	487-0012-000	C-2, RB	C-2
12 87** W Lincoln Ave 487-0017-001 C-2, RB RB RB   13 2319 S 86 St 487-0023-003 C-2, RB RB   14 2317 S 85 St 487-0028-001 C-2, RB RB   15 8516 W Lincoln Ave 478-0493-001 C-2, RB RB   16 2316 S 85 St 487-0003-003 C-2, RB RB   17 8416-18 W Lincoln Ave 478-0490-000 C-2, RB C-2   18 2237-39 S 84 St 478-0492-000 C-2, RB C-2   19 2315 S 84 St 487-0004-001 C-2, RB RB   20 2316 S 84 St 487-0004-001 C-2, RB RB   20 2316 S 84 St 488-0373-001 C-2, RB RB   21 2319-21 S 83 St 488-0352-000 C-2, RB RB   22 2312 S 83 St 488-0345-000 C-2, RB RB   23 2322-24 S 83 St 488-0344-001 C-2, RB RB   24 2321 S 82 St 488-0344-001 C-2, RB RB   25 2318-20 S 82 St 488-0242-001 C-2, RB RB   26 2317 S 81 St 488-0242-001 C-2, RB RB   27 2234 S 81 St 488-0261-000 C-2, RB RB   28 2316 S 81 St 488-0261-000 C-2, RB RB   29 2237 S 80 St 477-0614-000 C-2, RB RB   29 2237 S 80 St 477-0614-000 C-2, RB RB   30 2323 S 80 St 477-0595-000 C-2, RB RB   31 2240 S 80 St 477-0595-000 C-2, RB RB   32 2233 S 79 St 477-0595-000 C-2, RB RB   33 2240 S 79 St 477-0576-000 C-2, RB RB   34 2241 S 78 St 477-0576-000 C-2, RB RB   35 2236 S 78 St 477-0579-001 C-2, RB RB   36 2240 S 78 ST 477-0576-000 C-2, RB RB   37 7726 W Lincoln Ave 477-0554-000 C-2, RB RB   38 7718 W Lincoln Ave 477-0553-000 C-2, RB RB   39 2233-35 S 77 St 477-0550-000 C-2, RB RB   40 22315 S 77 St 488-0025-000 C-2, RB RB   41 2232 S 77 St 488-0025-000 C-2, RB RB   42 2316 S 78 St 477-0550-001 C-2, RB RB   43 2255-57 S 76 St 477-0550-000 C-2, RB RB   44 2316 S 77 St 488-0025-000 C-2, RB RB   45 2256 S 76 St 476-0660-000 C-2, RB RB   46 2256 S 76 St 476-0660-000 C-2, RB RB   47 2256 S 76 St 476-0660-000 C-2, RB RB   48 2256 S 76 St 476-0660-000 C-2, RB RB   48 2256 S 76 St 476-0660-000 C-2, RB RB   48 2255-57 S 76 St 477-05000 C-2, RB RB   48 2255-57 S 76 St 477-05000 C-2, RB RB   48 2255-57 S 76 St 477-0560-000 C-2, RB RB   48 2255-57 S 76 St 477-0560-000 C-2, RB RB   48 2255-57 S 76 St 477-0560-000 C-2, RB RB   49 2255-57 S 76 St 477-0500-000 C-2, RB RB   40 2256 S 76 St 476-0660-000 C-2, RB RB   41	10	8723 W Lincoln Ave	487-0013-000	C-2, RB	C-2
13	11	8717 W Lincoln Ave	487-0014-000	C-2, RB	C-2
14       2317 S 85 St       487-0028-001       C-2, RB       RB         15       8516 W Lincoln Ave       478-0493-001       C-2, RB       RC         16       2316 S 85 St       487-0003-003       C-2, RB       RB         17       8416-18 W Lincoln Ave       478-0490-000       C-2, RB       C-2         18       2237-39 S 84 St       478-0492-000       C-2, RB       C-2         19       2315 S 84 St       487-0004-001       C-2, RB       RB         20       2316 S 84 St       488-0352-000       C-2, RB       RB         21       2319-21 S 83 St       488-0345-000       C-2, RB       RB         22       2312 S 83 St       488-0345-000       C-2, RB       RB         23       2322-24 S 83 St       488-0344-001       C-2, RB       RB         24       2321 S 82 St       488-0327-000       C-2, RB       RB         25       2318-20 S 82 St       488-0261-000       C-2, RB       RB         26       2317 S 81 St       488-0261-000       C-2, RB       RB         27       2234 S 81 St       477-0614-000       C-2, RB       RB         28       2316 S 81 St       488-0218-000       C-2, RB       RB     <	12	87** W Lincoln Ave	487-0017-001	C-2, RB	C-2
15         8516 W Lincoln Ave         478-0493-001         C-2, RB         RB           16         2316 S 85 St         487-0003-003         C-2, RB         RB           17         8416-18 W Lincoln Ave         478-0490-000         C-2, RB         C-2           18         2237-39 S 84 St         478-0492-000         C-2, RB         C-2           19         2315 S 84 St         487-0004-001         C-2, RB         RB           20         2316 S 84 St         488-0373-001         C-2, RB         RB           21         2319-21 S 83 St         488-0352-000         C-2, RB         RB           21         2319-21 S 83 St         488-0345-000         C-2, RB         RB           23         2322-24 S 83 St         488-0344-001         C-2, RB         RB           23         2322-24 S 83 St         488-0344-001         C-2, RB         RB           24         2321 S 82 St         488-0341-000         C-2, RB         RB           25         2318-20 S 82 St         488-0241-000         C-2, RB         RB           26         2317 S 81 St         477-0614-000         C-2, RB         RB           27         2234 S 80 St         477-05900         C-2, RB         RB </td <td>13</td> <td>2319 S 86 St</td> <td>487-0023-003</td> <td>C-2, RB</td> <td>RB</td>	13	2319 S 86 St	487-0023-003	C-2, RB	RB
16       2316 S 85 St       487-0003-003       C-2, RB       RB         17       8416-18 W Lincoln Ave       478-0490-000       C-2, RB       C-2         18       2237-39 S 84 St       478-0492-000       C-2, RB       C-2         19       2315 S 84 St       487-0004-001       C-2, RB       RB         20       2316 S 84 St       488-0373-001       C-2, RB       RB         21       2319-21 S 83 St       488-0352-000       C-2, RB       RB         22       2312 S 83 St       488-0345-000       C-2, RB       RB         23       2322-24 S 83 St       488-0344-001       C-2, RB       RB         24       2321 S 82 St       488-0344-001       C-2, RB       RB         25       2318-20 S 82 St       488-0242-001       C-2, RB       RB         26       2317 S 81 St       488-0218-000       C-2, RB       RB         27       2234 S 81 St       488-0218-000       C-2, RB       RB         28       2316 S 81 St       477-0614-000       C-2, RB       RB         30       2323 S 80 St       477-0595-000       C-2, RB       RB         31       2240 S 79 St       477-0599-001       C-2, RB       RB	14	2317 S 85 St	487-0028-001	C-2, RB	RB
17       8416-18 W Lincoln Ave       478-0490-000       C-2, RB       C-2         18       2237-39 S 84 St       478-0492-000       C-2, RB       C-2         19       2315 S 84 St       487-0004-001       C-2, RB       RB         20       2316 S 84 St       488-0373-001       C-2, RB       RB         21       2319-21 S 83 St       488-0352-000       C-2, RB       RB         22       2312 S 83 St       488-0345-000       C-2, RB       RB         23       2322-24 S 83 St       488-0345-000       C-2, RB       RB         24       2321 S 82 St       488-0327-000       C-2, RB       RB         25       2318-20 S 82 St       488-0221-000       C-2, RB       RB         26       2317 S 81 St       488-0221-000       C-2, RB       RB         27       2234 S 81 St       477-0614-000       C-2, RB       RB         28       2316 S 81 St       477-0510-000       C-2, RB       RB         30       2323 S 80 St       477-0595-000       C-2, RB       RB         31       2240 S 80 St       477-0595-000       C-2, RB       RB         32       2233 S 79 St       477-0570-000       C-2, RB       RB	15	8516 W Lincoln Ave	478-0493-001	C-2, RB	RC
18       2237-39 S 84 St       478-0492-000       C-2, RB       C-2         19       2315 S 84 St       487-0004-001       C-2, RB       RB         20       2316 S 84 St       488-0373-001       C-2, RB       RB         21       2319-21 S 83 St       488-0352-000       C-2, RB       RB         22       2312 S 83 St       488-0345-000       C-2, RB       RB         23       2322-24 S 83 St       488-0344-001       C-2, RB       RB         24       2321 S 82 St       488-0327-000       C-2, RB       RB         25       2318-20 S 82 St       488-0327-000       C-2, RB       RB         26       2317 S 81 St       488-0242-001       C-2, RB       RB         27       2234 S 81 St       488-0261-000       C-2, RB       RB         28       2316 S 81 St       488-0218-000       C-2, RB       RB         29       2237 S 80 St       477-0614-000       C-2, RB       RB         30       2323 S 80 St       477-0595-000       C-2, RB       RB         31       2240 S 80 St       477-0595-000       C-2, RB       RB         32       2233 S 79 St       477-0579-001       C-2, RB       RB	16	2316 S 85 St	487-0003-003	C-2, RB	RB
18       2237-39 S 84 St       478-0492-000       C-2, RB       C-2         19       2315 S 84 St       487-0004-001       C-2, RB       RB         20       2316 S 84 St       488-0373-001       C-2, RB       RB         21       2319-21 S 83 St       488-0352-000       C-2, RB       RB         22       2312 S 83 St       488-0345-000       C-2, RB       RB         23       2322-24 S 83 St       488-0347-000       C-2, RB       RB         24       2321 S 82 St       488-0327-000       C-2, RB       RB         25       2318-20 S 82 St       488-0242-001       C-2, RB       RB         26       2317 S 81 St       488-0261-000       C-2, RB       RB         27       2234 S 81 St       488-0218-000       C-2, RB       RB         28       2316 S 81 St       488-0218-000       C-2, RB       RB         29       2237 S 80 St       477-0610-000       C-2, RB       RB         30       2323 S 80 St       477-0595-000       C-2, RB       RB         31       2240 S 80 St       477-0595-000       C-2, RB       RB         32       2233 S 79 St       477-0576-000       C-2, RB       RB	17	8416-18 W Lincoln Ave	478-0490-000	C-2, RB	C-2
20	18	2237-39 S 84 St	478-0492-000		C-2
21	19	2315 S 84 St	487-0004-001	C-2, RB	RB
22       2312 S 83 St       488-0345-000       C-2, RB       RB         23       2322-24 S 83 St       488-0344-001       C-2, RB       RB         24       2321 S 82 St       488-0327-000       C-2, RB       RB         25       2318-20 S 82 St       488-0242-001       C-2, RB       RB         26       2317 S 81 St       488-0242-000       C-2, RB       RB         27       2234 S 81 St       477-0614-000       C-2, RB       RB         28       2316 S 81 St       488-0218-000       C-2, RB       RB         29       2237 S 80 St       477-0610-000       C-2, RB       RB         30       2323 S 80 St       477-0836-000       C-2, RB       RB         31       2240 S 80 St       477-0595-000       C-2, RB       RB         32       2233 S 79 St       477-0591-000       C-2, RB       RB         33       2240 S 79 St       477-0579-001       C-2, RB       RB         34       2241 S 78 St       477-0576-000       C-2, RB       RB         35       2236 S 78 St       477-0557-000       C-2, RB       RB         36       2240 S 78 ST       477-0550-001       C-2, RB       RB <td< td=""><td>20</td><td>2316 S 84 St</td><td>488-0373-001</td><td>C-2, RB</td><td>RB</td></td<>	20	2316 S 84 St	488-0373-001	C-2, RB	RB
23       2322-24 S 83 St       488-0344-001       C-2, RB       RB         24       2321 S 82 St       488-0327-000       C-2, RB       RB         25       2318-20 S 82 St       488-0242-001       C-2, RB       RB         26       2317 S 81 St       488-0261-000       C-2, RB       RB         27       2234 S 81 St       477-0614-000       C-2, RB       RB         28       2316 S 81 St       488-0218-000       C-2, RB       RB         29       2237 S 80 St       477-0610-000       C-2, RB       RB         30       2323 S 80 St       477-0595-000       C-2, RB       RB         31       2240 S 80 St       477-0595-000       C-2, RB       RB         32       2233 S 79 St       477-0591-000       C-2, RB       RB         33       2240 S 79 St       477-0579-001       C-2, RB       RB         34       2241 S 78 St       477-0576-000       C-2, RB       RB         35       2236 S 78 St       477-0556-000       C-2, RB       RB         36       2240 S 77 St       477-0550-001       C-2, RB       RB         37       7726 W Lincoln Ave       477-0550-001       C-2, RB       RB	21	2319-21 S 83 St	488-0352-000	C-2, RB	RB
24       2321 S 82 St       488-0327-000       C-2, RB       RB         25       2318-20 S 82 St       488-0242-001       C-2, RB       RB         26       2317 S 81 St       488-0261-000       C-2, RB       RB         27       2234 S 81 St       477-0614-000       C-2, RB       RB         28       2316 S 81 St       488-0218-000       C-2, RB       RB         29       2237 S 80 St       477-0610-000       C-2, RB       RB         30       2323 S 80 St       477-0595-000       C-2, RB       RB         31       2240 S 80 St       477-0595-000       C-2, RB       RB         32       2233 S 79 St       477-0591-000       C-2, RB       RB         33       2240 S 79 St       477-0576-000       C-2, RB       RB         34       2241 S 78 St       477-0576-000       C-2, RB       RB         35       2236 S 78 St       477-0556-000       C-2, RB       RB         36       2240 S 78 ST       477-0554-000       C-2, RB       RB         37       7726 W Lincoln Ave       477-0550-001       C-2, RB       RB         39       2233-35 S 77 St       477-0550-001       C-2, RB       RB	22	2312 S 83 St	488-0345-000	C-2, RB	RB
25       2318-20 S 82 St       488-0242-001       C-2, RB       RB         26       2317 S 81 St       488-0261-000       C-2, RB       RB         27       2234 S 81 St       477-0614-000       C-2, RB       RB         28       2316 S 81 St       488-0218-000       C-2, RB       RB         29       2237 S 80 St       477-0610-000       C-2, RB       RB         30       2323 S 80 St       477-0836-000       C-2, RB       RB         31       2240 S 80 St       477-0595-000       C-2, RB       RB         32       2233 S 79 St       477-0591-000       C-2, RB       RB         33       2240 S 79 St       477-0579-001       C-2, RB       RB         34       2241 S 78 St       477-0576-000       C-2, RB       RB         35       2236 S 78 St       477-0557-000       C-2, RB       RB         36       2240 S 78 ST       477-0554-000       C-2, RB       RB         37       7726 W Lincoln Ave       477-0553-000       C-2, RB       RB         39       2233-35 S 77 St       477-0550-001       C-2, RB       RB         40       2317 S 77 St       488-0046-000       C-2, RB       RB	23	2322-24 S 83 St	488-0344-001	C-2, RB	RB
26       2317 S 81 St       488-0261-000       C-2, RB       RB         27       2234 S 81 St       477-0614-000       C-2, RB       RB         28       2316 S 81 St       488-0218-000       C-2, RB       RB         29       2237 S 80 St       477-0610-000       C-2, RB       RB         30       2323 S 80 St       477-0836-000       C-2, RB       RB         31       2240 S 80 St       477-0595-000       C-2, RB       RB         32       2233 S 79 St       477-0591-000       C-2, RB       RB         33       2240 S 79 St       477-0579-001       C-2, RB       RB         34       2241 S 78 St       477-0576-000       C-2, RB       RB         35       2236 S 78 St       477-0557-000       C-2, RB       RB         36       2240 S 78 ST       477-0556-000       C-2, RB       RB         37       7726 W Lincoln Ave       477-0554-000       C-2, RB       RB         38       7718 W Lincoln Ave       477-0550-001       C-2, RB       RB         40       2317 S 77 St       488-0046-000       C-2, RB       RB         41       2232 S 77 St       477-0540-000       C-2, RB       RB	24	2321 S 82 St	488-0327-000	C-2, RB	RB
27       2234 S 81 St       477-0614-000       C-2, RB       RB         28       2316 S 81 St       488-0218-000       C-2, RB       RB         29       2237 S 80 St       477-0610-000       C-2, RB       RB         30       2323 S 80 St       477-0836-000       C-2, RB       RB         31       2240 S 80 St       477-0595-000       C-2, RB       RB         32       2233 S 79 St       477-0591-000       C-2, RB       RB         33       2240 S 79 St       477-0579-001       C-2, RB       RB         34       2241 S 78 St       477-0576-000       C-2, RB       RB         35       2236 S 78 St       477-0557-000       C-2, RB       RB         36       2240 S 78 ST       477-0556-000       C-2, RB       RB         37       7726 W Lincoln Ave       477-0554-000       C-2, RB       RB         38       7718 W Lincoln Ave       477-0550-001       C-2, RB       RB         40       2317 S 77 St       488-0046-000       C-2, RB       RB         41       2232 S 77 St       477-0540-000       C-2, RB       RB         42       2316 S 77 St       488-0025-000       C-2, RB       RB	25	2318-20 S 82 St	488-0242-001	C-2, RB	RB
28       2316 S 81 St       488-0218-000       C-2, RB       RB         29       2237 S 80 St       477-0610-000       C-2, RB       RB         30       2323 S 80 St       477-0836-000       C-2, RB       RB         31       2240 S 80 St       477-0595-000       C-2, RB       RB         32       2233 S 79 St       477-0591-000       C-2, RB       RB         33       2240 S 79 St       477-0579-001       C-2, RB       RB         34       2241 S 78 St       477-0576-000       C-2, RB       RB         35       2236 S 78 St       477-0557-000       C-2, RB       RB         36       2240 S 78 ST       477-0556-000       C-2, RB       RB         37       7726 W Lincoln Ave       477-0554-000       C-2, RB       RB         38       7718 W Lincoln Ave       477-0553-000       C-2, RB       RB         39       2233-35 S 77 St       477-0550-001       C-2, RB       RB         40       2317 S 77 St       488-0046-000       C-2, RB       RB         41       2232 S 77 St       477-0540-000       C-2, RB       RB         42       2316 S 77 St       488-0025-000       C-2, RB       RB	26	2317 S 81 St	488-0261-000	C-2, RB	RB
29       2237 S 80 St       477-0610-000       C-2, RB       RB         30       2323 S 80 St       477-0836-000       C-2, RB       RB         31       2240 S 80 St       477-0595-000       C-2, RB       RB         32       2233 S 79 St       477-0591-000       C-2, RB       RB         33       2240 S 79 St       477-0579-001       C-2, RB       RB         34       2241 S 78 St       477-0576-000       C-2, RB       RB         35       2236 S 78 St       477-0557-000       C-2, RB       RB         36       2240 S 78 ST       477-0556-000       C-2, RB       RB         37       7726 W Lincoln Ave       477-0554-000       C-2, RB       RB         38       7718 W Lincoln Ave       477-0550-001       C-2, RB       RB         40       2317 S 77 St       488-0046-000       C-2, RB       RB         41       2232 S 77 St       477-0540-000       C-2, RB       RB         42       2316 S 77 St       488-0025-000       C-2, RB       RB         43       2255-57 S 76 St       477-0820-000       C-2, RB       RB         44       2315 S 76 St       476-0660-000       C-2, RB       RB <td>27</td> <td>2234 S 81 St</td> <td>477-0614-000</td> <td>C-2, RB</td> <td>RB</td>	27	2234 S 81 St	477-0614-000	C-2, RB	RB
30	28	2316 S 81 St	488-0218-000	C-2, RB	RB
31       2240 S 80 St       477-0595-000       C-2, RB       RB         32       2233 S 79 St       477-0591-000       C-2, RB       RB         33       2240 S 79 St       477-0579-001       C-2, RB       RB         34       2241 S 78 St       477-0576-000       C-2, RB       RB         35       2236 S 78 St       477-0557-000       C-2, RB       RB         36       2240 S 78 ST       477-0556-000       C-2, RB       RB         37       7726 W Lincoln Ave       477-0554-000       C-2, RB       RB         38       7718 W Lincoln Ave       477-0553-000       C-2, RB       RB         39       2233-35 S 77 St       477-0550-001       C-2, RB       RB         40       2317 S 77 St       488-0046-000       C-2, RB       RB         41       2232 S 77 St       477-0540-000       C-2, RB       RB         42       2316 S 77 St       488-0025-000       C-2, RB       RB         43       2255-57 S 76 St       477-0820-000       C-2, RB       RB         44       2315 S 76 St       488-0002-003       C-2, RB       RB         45       2256 S 76 St       476-0660-000       C-2, RB       RB <td>29</td> <td>2237 S 80 St</td> <td>477-0610-000</td> <td>C-2, RB</td> <td>RB</td>	29	2237 S 80 St	477-0610-000	C-2, RB	RB
32       2233 S 79 St       477-0591-000       C-2, RB       RB         33       2240 S 79 St       477-0579-001       C-2, RB       RB         34       2241 S 78 St       477-0576-000       C-2, RB       RB         35       2236 S 78 St       477-0557-000       C-2, RB       RB         36       2240 S 78 ST       477-0556-000       C-2, RB       RB         37       7726 W Lincoln Ave       477-0554-000       C-2, RB       RB         38       7718 W Lincoln Ave       477-0553-000       C-2, RB       RB         39       2233-35 S 77 St       477-0550-001       C-2, RB       RB         40       2317 S 77 St       488-0046-000       C-2, RB       RB         41       2232 S 77 St       477-0540-000       C-2, RB       RB         42       2316 S 77 St       488-0025-000       C-2, RB       RB         43       2255-57 S 76 St       477-0820-000       C-2, RB       RB         44       2315 S 76 St       488-0002-003       C-2, RB       RB         45       2256 S 76 St       476-0660-000       C-2, RB       RB	30	2323 S 80 St	477-0836-000	C-2, RB	RB
33	31	2240 S 80 St	477-0595-000	C-2, RB	RB
34       2241 S 78 St       477-0576-000       C-2, RB       RB         35       2236 S 78 St       477-0557-000       C-2, RB       RB         36       2240 S 78 ST       477-0556-000       C-2, RB       RB         37       7726 W Lincoln Ave       477-0554-000       C-2, RB       RB         38       7718 W Lincoln Ave       477-0553-000       C-2, RB       RB         39       2233-35 S 77 St       477-0550-001       C-2, RB       RB         40       2317 S 77 St       488-0046-000       C-2, RB       RB         41       2232 S 77 St       477-0540-000       C-2, RB       RB         42       2316 S 77 St       488-0025-000       C-2, RB       RB         43       2255-57 S 76 St       477-0820-000       C-2, RB       RB         44       2315 S 76 St       488-0002-003       C-2, RB       RB         44       2315 S 76 St       476-0660-000       C-2, RB       RB	32	2233 S 79 St	477-0591-000	C-2, RB	RB
35       2236 S 78 St       477-0557-000       C-2, RB       RB         36       2240 S 78 ST       477-0556-000       C-2, RB       RB         37       7726 W Lincoln Ave       477-0554-000       C-2, RB       RB         38       7718 W Lincoln Ave       477-0553-000       C-2, RB       RB         39       2233-35 S 77 St       477-0550-001       C-2, RB       RB         40       2317 S 77 St       488-0046-000       C-2, RB       RB         41       2232 S 77 St       477-0540-000       C-2, RB       RB         42       2316 S 77 St       488-0025-000       C-2, RB       RB         43       2255-57 S 76 St       477-0820-000       C-2, RB       RB         44       2315 S 76 St       488-0002-003       C-2, RB       C-2         45       2256 S 76 St       476-0660-000       C-2, RB       RB	33	2240 S 79 St	477-0579-001	C-2, RB	RB
36       2240 S 78 ST       477-0556-000       C-2, RB       RB         37       7726 W Lincoln Ave       477-0554-000       C-2, RB       RB         38       7718 W Lincoln Ave       477-0553-000       C-2, RB       RB         39       2233-35 S 77 St       477-0550-001       C-2, RB       RB         40       2317 S 77 St       488-0046-000       C-2, RB       RB         41       2232 S 77 St       477-0540-000       C-2, RB       RB         42       2316 S 77 St       488-0025-000       C-2, RB       RB         43       2255-57 S 76 St       477-0820-000       C-2, RB       RB         44       2315 S 76 St       488-0002-003       C-2, RB       C-2         45       2256 S 76 St       476-0660-000       C-2, RB       RB	34	2241 S 78 St	477-0576-000	C-2, RB	RB
37       7726 W Lincoln Ave       477-0554-000       C-2, RB       RB         38       7718 W Lincoln Ave       477-0553-000       C-2, RB       RB         39       2233-35 S 77 St       477-0550-001       C-2, RB       RB         40       2317 S 77 St       488-0046-000       C-2, RB       RB         41       2232 S 77 St       477-0540-000       C-2, RB       RB         42       2316 S 77 St       488-0025-000       C-2, RB       RB         43       2255-57 S 76 St       477-0820-000       C-2, RB       RB         44       2315 S 76 St       488-0002-003       C-2, RB       C-2         45       2256 S 76 St       476-0660-000       C-2, RB       RB	35	2236 S 78 St	477-0557-000	C-2, RB	RB
38       7718 W Lincoln Ave       477-0553-000       C-2, RB       RB         39       2233-35 S 77 St       477-0550-001       C-2, RB       RB         40       2317 S 77 St       488-0046-000       C-2, RB       RB         41       2232 S 77 St       477-0540-000       C-2, RB       RB         42       2316 S 77 St       488-0025-000       C-2, RB       RB         43       2255-57 S 76 St       477-0820-000       C-2, RB       RB         44       2315 S 76 St       488-0002-003       C-2, RB       C-2         45       2256 S 76 St       476-0660-000       C-2, RB       RB	36	2240 S 78 ST	477-0556-000	C-2, RB	RB
39	37	7726 W Lincoln Ave	477-0554-000	C-2, RB	RB
40       2317 S 77 St       488-0046-000       C-2, RB       RB         41       2232 S 77 St       477-0540-000       C-2, RB       RB         42       2316 S 77 St       488-0025-000       C-2, RB       RB         43       2255-57 S 76 St       477-0820-000       C-2, RB       RB         44       2315 S 76 St       488-0002-003       C-2, RB       C-2         45       2256 S 76 St       476-0660-000       C-2, RB       RB	38	7718 W Lincoln Ave	477-0553-000	C-2, RB	RB
41       2232 S 77 St       477-0540-000       C-2, RB       RB         42       2316 S 77 St       488-0025-000       C-2, RB       RB         43       2255-57 S 76 St       477-0820-000       C-2, RB       RB         44       2315 S 76 St       488-0002-003       C-2, RB       C-2         45       2256 S 76 St       476-0660-000       C-2, RB       RB	39	2233-35 S 77 St	477-0550-001	C-2, RB	RB
42       2316 S 77 St       488-0025-000       C-2, RB       RB         43       2255-57 S 76 St       477-0820-000       C-2, RB       RB         44       2315 S 76 St       488-0002-003       C-2, RB       C-2         45       2256 S 76 St       476-0660-000       C-2, RB       RB	40	2317 S 77 St	488-0046-000	C-2, RB	RB
43       2255-57 S 76 St       477-0820-000       C-2, RB       RB         44       2315 S 76 St       488-0002-003       C-2, RB       C-2         45       2256 S 76 St       476-0660-000       C-2, RB       RB	41	2232 S 77 St	477-0540-000	C-2, RB	RB
44 2315 S 76 St 488-0002-003 C-2, RB C-2 45 2256 S 76 St 476-0660-000 C-2, RB RB	42	2316 S 77 St	488-0025-000	C-2, RB	RB
45 2256 S 76 St 476-0660-000 C-2, RB RB	43	2255-57 S 76 St	477-0820-000	C-2, RB	RB
· ·	44	2315 S 76 St	488-0002-003	C-2, RB	C-2
46 7530 W Lincoln Ave 476-0659-000 C-2, RB C-2			476-0660-000		
	46	7530 W Lincoln Ave	476-0659-000	C-2, RB	C-2

Map ID	Address	Taxkey	<b>Existing Zoning</b>	Proposed Zoning
47	2316 S 76 St	489-0361-001	C-2, RB	RB
48	2257 S 75 St	476-0655-000	C-2, RB	RB
49	2321 S 75 St	489-0335-000	C-2, RB	RB
50	2318 S 75 St	489-0330-000	C-2, RB	RB
51	2319 S 74 St	489-0307-000	C-2, RB	RB
52	2318 S 74 St	489-0299-000	C-2, RB	RB
53	2323 S 73 St	489-0278-000	C-2, RB	RB
54	2318 S 73 St	489-0270-002	C-2, RB	RB
55	2319 S 72 St	489-0246-000	C-2, RB	RB
56	2307-2353 S 60 St & 6021- 6023 W Lincoln Ave	490-0001-001	C-2, RB	RC
57	5923 W Lincoln Ave	491-0148-000	C-2, RB	C-2
58	5909 W Lincoln Ave	491-0147-000	C-2, RB	C-2
59	5330 W Lincoln Ave	474-0012-000	C-2	M-1
60	5318 W Lincoln Ave	474-0011-001	M-1, C-2	M-1
61	5300 W Lincoln Ave	474-0010-002	M-1, C-2	M-1
62	52** W Lincoln Ave	474-0010-005	C-2	M-1
63	5132-5202 W Lincoln Ave	474-0008-003	M-1, C-2	M-1
64	5000-16 W Lincoln Ave	474-0007-003	M-1, C-2	M-1

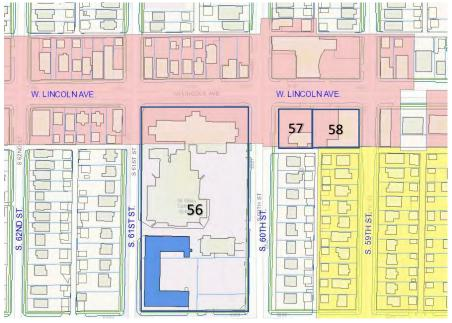
# Nathan Hale

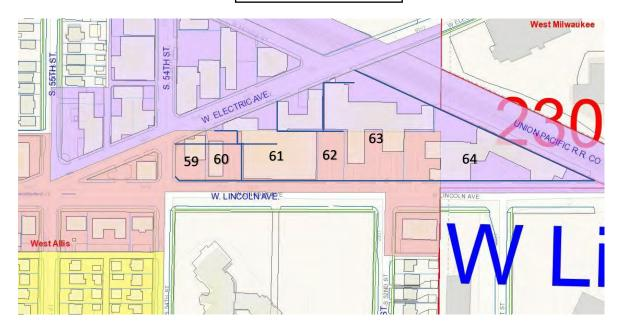






# 59-6000 Block







# CITY OF WEST ALLIS NOTICE OF PUBLIC HEARING

Tuesday, October 18, 2022 7:00 p.m.

Hoss Bros LLC 2601 Morningside Dr Eau Claire, WI 54703

NOTICE IS HEREBY GIVEN that the Common Council of the City of West Allis will conduct a public hearing on Tuesday October 18, 2022, at 7:00 P.M., or soon thereafter in the Common Council Chambers of West Allis City Hall, 7525 W. Greenfield Avenue, West Allis, Wisconsin on the:

Ordinance to amend section 19.01, the Official West Allis Zoning Map, for certain properties along the W. Lincoln Ave. corridor in alignment with the 2040 Comprehensive Plan.

Additional project information, comments or questions or concerns can be addressed by emailing planning@westalliswi.gov or calling 414-302-8460.

You may express your opinion in writing to the <u>clerk@westalliswi.gov</u>, prior to the meeting, or in person at the public hearing at the above date, time and location.

Dated at West Allis, Wisconsin, this September 16 City Clerk PUBLISH: September 23, 2022 and September 30, 2022 O-2022-0145

### NONDISCRIMINATION STATEMENT

The City of West Allis does not discriminate against individuals on the basis of race, color, religion, age, marital or veterans' status, sex, national origin, disability or any other legally protected status in the admission or access to, or treatment or employment in, its services, programs or activities.

### AMERICANS WITH DISABILITIES ACT NOTICE

Upon reasonable notice, the City will furnish appropriate auxiliary aids and services, when necessary, to afford individuals with disabilities an equal opportunity to participate in and enjoy benefits of a service, program or activity provided by the City.

## LIMITED ENGLISH PROFICIENCY STATEMENT

It is the policy of the City of West Allis to provide language access services to populations of persons with Limited English Proficiency (LEP) who are eligible to be served or likely to be directly affected by our programs. Such services will be focused on providing meaningful access to our programs, services and/or benefits



September 16, 2022

RE: Ordinance to amend section 19.01, the Official West Allis Zoning Map, for certain properties along the W. Lincoln Ave. corridor in alignment with the 2040 Comprehensive Plan

Dear property owner,

This letter is an invitation to attend the public hearing regarding rezoning properties along the Lincoln Ave corridor. Your property has been identified as a potential candidate for rezoning by the City of West Allis Common Council.

Most proposed rezonings will change a property's zoning from "split" (ex: C-2 commercial and RB residential) to the most appropriate district of the two. Properties directly along Lincoln Ave will typically be adjusted to solely a commercial district while properties that are not directly along Lincoln Ave will typically be adjusted to a residential-only district.

The proposed zoning changes are intended to:

- 1. Eliminate split zoning (where a single property is in multiple zoning districts) to avoid confusion
- 2. Align the corridor's zoning with the 2040 Comprehensive Plan and Future Land Use Map
- 3. Encourage more organized and consistent development
- 4. Guide future development towards the City's vision of a vibrant, active, commercial and residential mixed-use corridor

## What this means for you

Zoning districts determine what uses are allowed and how a given property can be built upon. In most cases, rezoned properties will be unaffected. If rezoned, any existing uses will be allowed to continue to operate. Rezoning may impact what a property can be used for in the future and how new structures on the property can be built.

### **Public Meeting Information**

**Location:** City Hall, 7525 W. Greenfield Ave.

**Date:** Tuesday, October 18

**Time:** 7:00 pm

If you have questions, please contact the Planning & Zoning office at <a href="mailto:planning@westalliswi.gov">planning@westalliswi.gov</a>, or by calling Steve Schaer at (414) 302-8466 or Zac Roder at (414) 302-8465.

Steven J. Schaer, AICP

Manager, Planning & Zoning Office


City of West Allis


# **Lincoln Ave Corridor Rezonings**


11601 W Lincoln Ave - 2606-10 S 117 St	Map ID	Address	Taxkey	Existing Zoning	
2005-105 T17 ST 2 9333 W Lincoln Ave 486-0012-001 RA-3, RC C-2 3 2213 S 93 St 479-0775-000 C-2, RB RB 4 2214 S 93 St 479-0802-000 C-2, RB RB 5 2215 S 92 St 479-096-000 C-2, RB RB 6 9121-27 W Lincoln Ave 487-0091-000 C-2, RB C-2 7 9105 W Lincoln Ave 487-0091-000 C-2, RB C-2 8 8733 W Lincoln Ave 487-0011-000 C-2, RB C-2 9 8727 W Lincoln Ave 487-0012-000 C-2, RB C-2 10 8723 W Lincoln Ave 487-0013-000 C-2, RB C-2 11 8717 W Lincoln Ave 487-0013-000 C-2, RB C-2 12 87** W Lincoln Ave 487-0017-001 C-2, RB C-2 13 2319 S 86 St 487-0023-003 C-2, RB RB 14 2317 S 85 St 487-0023-003 C-2, RB RB 15 8516 W Lincoln Ave 478-0493-001 C-2, RB RB 16 2316 S 85 St 487-003-003 C-2, RB RB 17 8416-18 W Lincoln Ave 478-0490-000 C-2, RB RB 18 2237-39 S 84 St 478-0492-000 C-2, RB RB 20 2316 S 84 St 487-0024-000 C-2, RB RB 21 2319-21 S 83 St 488-0352-000 C-2, RB RB 22 2312 S 83 St 488-0352-000 C-2, RB RB 23 2322-24 S 83 St 488-0352-000 C-2, RB RB 24 2321 S 82 St 488-0327-000 C-2, RB RB 25 2318-20 S 82 St 488-0345-000 C-2, RB RB 26 2317 S 81 St 488-0344-001 C-2, RB RB 27 2234 S 81 St 488-034-000 C-2, RB RB 28 2316 S 81 St 488-034-000 C-2, RB RB 29 2237 S 80 St 488-034-000 C-2, RB RB 20 2316 S 84 St 488-034-000 C-2, RB RB 21 2319-21 S 83 St 488-034-000 C-2, RB RB 24 2321 S 82 St 488-0327-000 C-2, RB RB 25 2318-20 S 82 St 488-0327-000 C-2, RB RB 26 2317 S 81 St 488-034-000 C-2, RB RB 27 2234 S 81 St 488-034-000 C-2, RB RB 28 236 S 81 St 488-034-000 C-2, RB RB 29 2237 S 80 St 477-0614-000 C-2, RB RB 30 2232 S 80 St 477-0636-000 C-2, RB RB 31 2240 S 80 St 477-0595-000 C-2, RB RB 32 2233 S 79 St 477-0556-000 C-2, RB RB 33 2240 S 78 St 477-0556-000 C-2, RB RB 34 2241 S 78 St 477-0556-000 C-2, RB RB 35 2236 S 76 St 477-0550-001 C-2, RB RB 36 2240 S 78 ST 477-0550-001 C-2, RB RB 37 7726 W Lincoln Ave 477-0550-000 C-2, RB RB 38 7718 W Lincoln Ave 477-0550-000 C-2, RB RB 39 2233-35 S 77 St 477-0550-000 C-2, RB RB 31 2240 S 78 St 477-0550-000 C-2, RB RB 31 2240 S 76 St 477-0550-000 C-2, RB RB 31 2255-57 S 76 St 477-0560-000 C-2, RB RB 34 2255-57 S 76 St	1	11601 W Lincoln Ave -	183 0000 003		PC
3	ı	2606-10 S 117 St	403-9999-002	NA-1, NA-3, NO	NO
4         2214 S 93 St         479-0802-000         C-2, RB         RB           5         2215 S 92 St         479-0796-000         C-2, RB         C-2           6         9121-27 W Lincoln Ave         487-0091-000         C-2, RB         C-2           7         9105 W Lincoln Ave         487-0011-000         C-2, RB         C-2           8         8733 W Lincoln Ave         487-0012-000         C-2, RB         C-2           9         8727 W Lincoln Ave         487-0013-000         C-2, RB         C-2           10         8723 W Lincoln Ave         487-0013-000         C-2, RB         C-2           11         8717 W Lincoln Ave         487-0014-000         C-2, RB         C-2           12         87** W Lincoln Ave         487-0023-003         C-2, RB         C-2           13         2319 S 86 St         487-0028-001         C-2, RB         RB           14         2317 S 85 St         487-0028-001         C-2, RB         RB           15         8516 W Lincoln Ave         478-0493-001         C-2, RB         RB           17         8416-18 W Lincoln Ave         478-0492-000         C-2, RB         RB           17         8416-18 W Lincoln Ave         478-0492-000		9333 W Lincoln Ave	486-0012-001	RA-3, RC	C-2
5         2215 S 92 St         479-0796-000         C-2, RB         RB           6         9121-27 W Lincoln Ave         487-0091-000         C-2, RB         C-2           7         9105 W Lincoln Ave         487-0010-000         C-2, RB         C-2           8         8733 W Lincoln Ave         487-0011-000         C-2, RB         C-2           9         8727 W Lincoln Ave         487-0013-000         C-2, RB         C-2           10         8723 W Lincoln Ave         487-0014-000         C-2, RB         C-2           11         8717 W Lincoln Ave         487-0014-000         C-2, RB         C-2           12         87** W Lincoln Ave         487-0023-003         C-2, RB         C-2           13         2319 S 86 St         487-0028-001         C-2, RB         RB           14         2317 S 85 St         487-0028-001         C-2, RB         RB           15         8516 W Lincoln Ave         478-0493-001         C-2, RB         RC           16         2316 S 85 St         487-0003-003         C-2, RB         RB           17         8416-18 W Lincoln Ave         478-0490-000         C-2, RB         C-2           18         22315 S 84 St         487-0001-000         C-2, RB	3	2213 S 93 St	479-0775-000	C-2, RB	RB
6 9121-27 W Lincoln Ave 487-0091-000 C-2, RB C-2 7 9105 W Lincoln Ave 487-0088-001 C-2, RB C-2 8 8733 W Lincoln Ave 487-0011-000 C-2, RB C-2 9 8727 W Lincoln Ave 487-0012-000 C-2, RB C-2 10 8723 W Lincoln Ave 487-0013-000 C-2, RB C-2 11 8717 W Lincoln Ave 487-0013-000 C-2, RB C-2 12 87** W Lincoln Ave 487-0017-001 C-2, RB C-2 13 2319 S 86 St 487-0023-003 C-2, RB RB 14 2317 S 85 St 487-0023-003 C-2, RB RB 15 8516 W Lincoln Ave 478-0493-001 C-2, RB RB 16 2316 S 85 St 487-003-003 C-2, RB RB 17 8416-18 W Lincoln Ave 478-0493-001 C-2, RB RB 17 8416-18 W Lincoln Ave 478-0490-000 C-2, RB RB 18 2237-39 S 84 St 478-0492-000 C-2, RB RB 20 2316 S 84 St 488-0373-001 C-2, RB RB 21 2319-21 S 83 St 488-0345-000 C-2, RB RB 22 2312 S 83 St 488-0345-000 C-2, RB RB 23 2322-24 S 83 St 488-0345-000 C-2, RB RB 24 2321 S 82 St 488-0344-001 C-2, RB RB 25 2318-20 S 82 St 488-0344-001 C-2, RB RB 26 2317 S 81 St 488-0241-000 C-2, RB RB 27 2234 S 81 St 488-0261-000 C-2, RB RB 28 2316 S 81 St 488-0261-000 C-2, RB RB 29 2237 S 80 St 477-0614-000 C-2, RB RB 29 2237 S 80 St 477-0636-000 C-2, RB RB 30 2323 S 80 St 477-0836-000 C-2, RB RB 31 2240 S 80 St 477-0836-000 C-2, RB RB 32 2233 S 79 St 477-0595-000 C-2, RB RB 33 2240 S 79 St 477-0595-000 C-2, RB RB 34 2241 S 78 St 477-0595-000 C-2, RB RB 35 2236 S 78 St 477-0595-000 C-2, RB RB 36 2240 S 79 St 477-0595-000 C-2, RB RB 37 7726 W Lincoln Ave 477-0554-000 C-2, RB RB 38 7718 W Lincoln Ave 477-0554-000 C-2, RB RB 39 2233 S S 77 St 477-0554-000 C-2, RB RB 40 2315 S 75 St 477-0540-000 C-2, RB RB 41 2232 S 77 St 477-0540-000 C-2, RB RB 42 2316 S 77 St 488-0025-000 C-2, RB RB 43 2255-57 S 76 St 477-0600-000 C-2, RB RB 44 2315 S 76 St 477-0600-000 C-2, RB RB 45 2256 S 76 St 477-0600-000 C-2, RB RB 46 2315 S 76 St 477-0600-000 C-2, RB RB 47 2236 S 77 St 477-0600-000 C-2, RB RB 48 2255-57 S 76 St 477-0600-000 C-2, RB RB 48 2255-57 S 76 St 477-0600-000 C-2, RB RB		2214 S 93 St	479-0802-000	C-2, RB	RB
7 9105 W Lincoln Ave 487-0088-001 C-2, RB C-2 8 8733 W Lincoln Ave 487-0011-000 C-2, RB C-2 9 8727 W Lincoln Ave 487-0013-000 C-2, RB C-2 10 8723 W Lincoln Ave 487-0013-000 C-2, RB C-2 11 8717 W Lincoln Ave 487-0013-000 C-2, RB C-2 12 87** W Lincoln Ave 487-0014-000 C-2, RB C-2 13 2319 S 86 St 487-0023-003 C-2, RB RB 14 2317 S 85 St 487-0028-001 C-2, RB RB 15 8516 W Lincoln Ave 478-0493-001 C-2, RB RB 16 2316 S 85 St 487-00208-001 C-2, RB RB 17 8416-18 W Lincoln Ave 478-0490-000 C-2, RB RB 18 2237-39 S 84 St 487-0004-001 C-2, RB RB 19 2315 S 84 St 487-0004-001 C-2, RB RB 20 2316 S 84 St 488-0373-001 C-2, RB RB 21 2319-21 S 83 St 488-0352-000 C-2, RB RB 22 2312 S 83 St 488-0352-000 C-2, RB RB 23 2322-24 S 83 St 488-0344-001 C-2, RB RB 24 2321 S 82 St 488-0344-001 C-2, RB RB 25 2318-20 S 82 St 488-0344-001 C-2, RB RB 26 2317 S 81 St 488-0344-001 C-2, RB RB 27 2234 S 81 St 488-0344-001 C-2, RB RB 28 23 2322-24 S 83 St 488-03404-001 C-2, RB RB 29 2312 S 82 St 488-0342-000 C-2, RB RB 20 2316 S 82 St 488-03404-001 C-2, RB RB 21 2319-21 S 83 St 488-0240-001 C-2, RB RB 22 2312 S 83 St 488-0344-001 C-2, RB RB 23 2322-24 S 83 St 488-0344-001 C-2, RB RB 24 2321 S 82 St 488-0344-001 C-2, RB RB 25 2318-20 S 82 St 488-0240-001 C-2, RB RB 26 2317 S 81 St 488-0240-001 C-2, RB RB 27 2234 S 81 St 488-0240-000 C-2, RB RB 28 2316 S 81 St 488-0240-000 C-2, RB RB 30 2323 S 80 St 477-0614-000 C-2, RB RB 31 2240 S 80 St 477-0595-000 C-2, RB RB 32 2233 S 80 St 477-0595-000 C-2, RB RB 33 2240 S 79 St 477-0595-000 C-2, RB RB 34 2241 S 78 St 477-0557-000 C-2, RB RB 35 2236 S 78 St 477-0557-000 C-2, RB RB 36 2240 S 78 ST 477-0556-000 C-2, RB RB 37 7726 W Lincoln Ave 477-0553-000 C-2, RB RB 38 7718 W Lincoln Ave 477-0550-000 C-2, RB RB 39 2233 S 80 St 477-0550-000 C-2, RB RB 40 2315 S 76 St 476-0660-000 C-2, RB RB 41 2232 S 77 St 488-0025-000 C-2, RB RB 42 2316 S 77 St 488-0025-000 C-2, RB RB 43 2255-57 S 76 St 476-0660-000 C-2, RB RB 44 2315 S 76 St 476-0660-000 C-2, RB RB	5	2215 S 92 St	479-0796-000	C-2, RB	RB
8 8733 W Lincoln Ave 487-0011-000 C-2, RB C-2 9 8727 W Lincoln Ave 487-0012-000 C-2, RB C-2 10 8723 W Lincoln Ave 487-0013-000 C-2, RB C-2 11 8717 W Lincoln Ave 487-0014-000 C-2, RB C-2 12 87** W Lincoln Ave 487-0014-001 C-2, RB C-2 13 2319 S 86 St 487-0028-003 C-2, RB RB 14 2317 S 85 St 487-0028-001 C-2, RB RB 15 8516 W Lincoln Ave 478-0493-001 C-2, RB RB 16 2316 S 85 St 487-0028-001 C-2, RB RB 17 8416-18 W Lincoln Ave 478-0493-001 C-2, RB RB 18 2237-39 S 84 St 487-0003-003 C-2, RB RB 19 2315 S 84 St 487-0004-000 C-2, RB C-2 19 2315 S 84 St 488-0492-000 C-2, RB RB 20 2316 S 84 St 488-0345-000 C-2, RB RB 21 2319-21 S 83 St 488-0345-000 C-2, RB RB 22 2312 S 83 St 488-0344-001 C-2, RB RB 23 2322-24 S 83 St 488-0344-001 C-2, RB RB 24 2321 S 82 St 488-0342-000 C-2, RB RB 25 2318-20 S 82 St 488-0342-000 C-2, RB RB 26 2317 S 81 St 488-0261-000 C-2, RB RB 27 2234 S 81 St 488-0261-000 C-2, RB RB 28 23 18 S 81 St 488-0261-000 C-2, RB RB 29 2237 S 80 St 477-0614-000 C-2, RB RB 30 2323 S 80 St 477-0614-000 C-2, RB RB 31 2240 S 80 St 477-0614-000 C-2, RB RB 32 2233 S 80 St 477-0614-000 C-2, RB RB 33 2220 S 82 St 488-0261-000 C-2, RB RB 34 2240 S 79 St 477-0595-000 C-2, RB RB 35 2233 S 79 St 477-0595-000 C-2, RB RB 36 2240 S 78 ST 477-0576-000 C-2, RB RB 37 7726 W Lincoln Ave 477-0556-000 C-2, RB RB 38 7718 W Lincoln Ave 477-0556-000 C-2, RB RB 39 2233-3 S 87 St 477-0556-000 C-2, RB RB 40 2317 S 77 St 488-0025-000 C-2, RB RB 41 2232 S 77 St 477-0550-000 C-2, RB RB 42 2231 S 77 St 488-0025-000 C-2, RB RB 43 2255-57 S 76 St 477-0550-000 C-2, RB RB 44 2315 S 76 St 477-0550-000 C-2, RB RB 45 2256 S 76 St 477-0560-000 C-2, RB RB 46 2255-57 S 76 St 477-0550-000 C-2, RB RB 47 2236 S 77 St 477-0550-000 C-2, RB RB 48 2255-57 S 76 St 477-0560-000 C-2, RB RB 48 2255-57 S 76 St 477-0560-000 C-2, RB RB 48 2255-57 S 76 St 477-0560-000 C-2, RB RB 49 2255-57 S 76 St 477-0560-000 C-2, RB RB 40 2316 S 77 St 488-0025-000 C-2, RB RB 41 2232 S 77 St 477-0560-000 C-2, RB RB 42 2316 S 77 St 488-0025-000 C-2, RB RB 43 2255-57 S 76 St 477-0560-000	6	9121-27 W Lincoln Ave	487-0091-000	C-2, RB	C-2
9 8727 W Lincoln Ave 487-0012-000 C-2, RB C-2 10 8723 W Lincoln Ave 487-0013-000 C-2, RB C-2 11 8717 W Lincoln Ave 487-0014-000 C-2, RB C-2 12 87** W Lincoln Ave 487-0017-001 C-2, RB C-2 13 2319 S 86 St 487-0023-003 C-2, RB RB 14 2317 S 85 St 487-0023-001 C-2, RB RB 15 8516 W Lincoln Ave 478-0493-001 C-2, RB RB 16 2316 S 85 St 487-0003-003 C-2, RB RB 17 8416-18 W Lincoln Ave 478-0493-001 C-2, RB RB 17 8416-18 W Lincoln Ave 478-0490-000 C-2, RB RB 19 2315 S 84 St 487-0004-001 C-2, RB RB 20 2316 S 84 St 488-0373-001 C-2, RB RB 21 2319-21 S 83 St 488-0352-000 C-2, RB RB 22 2312 S 83 St 488-0352-000 C-2, RB RB 23 2322-24 S 83 St 488-0352-000 C-2, RB RB 24 2321 S 82 St 488-0352-000 C-2, RB RB 25 2318-20 S 82 St 488-0327-000 C-2, RB RB 26 2317 S 81 St 488-0327-000 C-2, RB RB 27 2234 S 81 St 488-0327-000 C-2, RB RB 28 2318-20 S 82 St 488-0242-001 C-2, RB RB 29 2237 S 80 St 488-0242-001 C-2, RB RB 20 2316 S 81 St 488-0242-001 C-2, RB RB 21 2319-21 S 83 St 488-0242-001 C-2, RB RB 22 2312 S 83 St 488-0242-001 C-2, RB RB 23 2322-34 S 81 St 488-0240-000 C-2, RB RB 24 2321 S 81 St 488-0240-000 C-2, RB RB 25 2318-20 S 82 St 488-0240-000 C-2, RB RB 26 2317 S 81 St 488-0261-000 C-2, RB RB 27 2234 S 81 St 488-0261-000 C-2, RB RB 28 2316 S 81 St 488-0261-000 C-2, RB RB 29 2237 S 80 St 477-0610-000 C-2, RB RB 30 2323 S 80 St 477-0610-000 C-2, RB RB 31 2240 S 80 St 477-0690-000 C-2, RB RB 32 2223 S 79 St 477-0690-000 C-2, RB RB 33 2240 S 79 St 477-0590-000 C-2, RB RB 34 2241 S 78 St 477-0590-000 C-2, RB RB 35 2236 S 78 St 477-0590-000 C-2, RB RB 36 2240 S 79 St 477-0590-000 C-2, RB RB 37 7726 W Lincoln Ave 477-0550-000 C-2, RB RB 39 2233-S5 S 77 St 477-0550-000 C-2, RB RB 40 2315 S 76 St 478-0600-000 C-2, RB RB 41 2232 S 77 St 477-0560-000 C-2, RB RB 42 2316 S 77 St 477-0560-000 C-2, RB RB 43 2255-57 S 76 St 477-0600-000 C-2, RB RB 44 2315 S 76 St 478-0600-000 C-2, RB RB 44 2315 S 76 St 478-0600-000 C-2, RB RB 45 2256 S 76 St 476-0600-000 C-2, RB RB	7	9105 W Lincoln Ave	487-0088-001	C-2, RB	C-2
10 8723 W Lincoln Ave 487-0013-000 C-2, RB C-2 11 8717 W Lincoln Ave 487-0014-000 C-2, RB C-2 12 87** W Lincoln Ave 487-0017-001 C-2, RB C-2 13 2319 S 86 St 487-0023-003 C-2, RB RB 14 2317 S 85 St 487-0028-001 C-2, RB RB 15 8516 W Lincoln Ave 478-0493-001 C-2, RB RB 16 2316 S 85 St 487-003-003 C-2, RB RB 17 8416-18 W Lincoln Ave 478-0493-001 C-2, RB RB 17 8416-18 W Lincoln Ave 478-0493-000 C-2, RB C-2 18 2237-39 S 84 St 487-0004-000 C-2, RB RB 20 2316 S 84 St 487-0004-001 C-2, RB RB 21 2319-21 S 83 St 488-0352-000 C-2, RB RB 22 2312 S 83 St 488-0352-000 C-2, RB RB 23 2322-24 S 83 St 488-0345-000 C-2, RB RB 24 2321 S 82 St 488-0345-000 C-2, RB RB 25 2318-20 S 82 St 488-0345-000 C-2, RB RB 26 2317 S 81 St 488-0345-000 C-2, RB RB 27 2234 S 81 St 488-034001 C-2, RB RB 28 2316 S 81 St 488-0242-001 C-2, RB RB 29 2237 S 80 St 488-0242-001 C-2, RB RB 20 2316 S 84 St 488-0345-000 C-2, RB RB 21 2339-21 S 83 St 488-0345-000 C-2, RB RB 22 2318-20 S 82 St 488-0242-001 C-2, RB RB 23 2322-24 S 83 St 488-0242-001 C-2, RB RB 24 2321 S 83 St 488-0240-000 C-2, RB RB 25 2318-20 S 82 St 488-0240-000 C-2, RB RB 26 2317 S 81 St 488-0240-000 C-2, RB RB 27 2234 S 81 St 477-0614-000 C-2, RB RB 28 2316 S 81 St 488-0261-000 C-2, RB RB 30 2323 S 80 St 477-0610-000 C-2, RB RB 31 2240 S 80 St 477-0610-000 C-2, RB RB 32 2233 S 79 St 477-0610-000 C-2, RB RB 33 2240 S 79 St 477-06595-000 C-2, RB RB 34 2241 S 78 St 477-0595-000 C-2, RB RB 35 2236 S 78 St 477-0595-000 C-2, RB RB 36 2240 S 79 St 477-0595-000 C-2, RB RB 37 7726 W Lincoln Ave 477-0556-000 C-2, RB RB 38 7718 W Lincoln Ave 477-0556-000 C-2, RB RB 39 2233-35 S 77 St 477-0556-000 C-2, RB RB 40 2317 S 77 St 488-0026-000 C-2, RB RB 41 2232 S 77 St 477-0550-000 C-2, RB RB 42 2316 S 77 St 477-0550-000 C-2, RB RB 43 2255-57 S 76 St 477-06000 C-2, RB RB 44 2315 S 76 St 478-0660-000 C-2, RB RB 44 2315 S 76 St 478-0660-000 C-2, RB RB 44 2315 S 76 St 478-0660-000 C-2, RB RB 44 2316 S 77 St 488-0026-000 C-2, RB RB 44 2316 S 77 St 488-0026-000 C-2, RB RB	8	8733 W Lincoln Ave	487-0011-000	C-2, RB	C-2
11         8717 W Lincoln Ave         487-0014-000         C-2, RB         C-2           12         87** W Lincoln Ave         487-0017-001         C-2, RB         C-2           13         2319 S 86 St         487-0023-003         C-2, RB         RB           14         2317 S 85 St         487-0028-001         C-2, RB         RB           15         8516 W Lincoln Ave         478-0493-001         C-2, RB         RC           16         2316 S 85 St         487-0003-003         C-2, RB         RB           17         8416-18 W Lincoln Ave         478-0492-000         C-2, RB         C-2           18         2237-39 S 84 St         478-0492-000         C-2, RB         C-2           19         2315 S 84 St         487-0004-001         C-2, RB         RB           20         2316 S 84 St         488-0373-001         C-2, RB         RB           21         2319-21 S 83 St         488-0352-000         C-2, RB         RB           22         2312 S 83 St         488-0345-000         C-2, RB         RB           23         2322-24 S 83 St         488-0327-000         C-2, RB         RB           24         2321 S 82 St         488-0241-001         C-2, RB         RB <td>9</td> <td>8727 W Lincoln Ave</td> <td>487-0012-000</td> <td>C-2, RB</td> <td>C-2</td>	9	8727 W Lincoln Ave	487-0012-000	C-2, RB	C-2
12 87** W Lincoln Ave 487-0017-001 C-2, RB RB RB   13 2319 S 86 St 487-0023-003 C-2, RB RB   14 2317 S 85 St 487-0028-001 C-2, RB RB   15 8516 W Lincoln Ave 478-0493-001 C-2, RB RB   16 2316 S 85 St 487-0003-003 C-2, RB RB   17 8416-18 W Lincoln Ave 478-0490-000 C-2, RB C-2   18 2237-39 S 84 St 478-0492-000 C-2, RB C-2   19 2315 S 84 St 487-0004-001 C-2, RB RB   20 2316 S 84 St 487-0004-001 C-2, RB RB   20 2316 S 84 St 488-0373-001 C-2, RB RB   21 2319-21 S 83 St 488-0352-000 C-2, RB RB   22 2312 S 83 St 488-0345-000 C-2, RB RB   23 2322-24 S 83 St 488-0344-001 C-2, RB RB   24 2321 S 82 St 488-0344-001 C-2, RB RB   25 2318-20 S 82 St 488-0242-001 C-2, RB RB   26 2317 S 81 St 488-0242-001 C-2, RB RB   27 2234 S 81 St 488-0261-000 C-2, RB RB   28 2316 S 81 St 488-0261-000 C-2, RB RB   29 2237 S 80 St 477-0614-000 C-2, RB RB   29 2237 S 80 St 477-0614-000 C-2, RB RB   30 2323 S 80 St 477-0595-000 C-2, RB RB   31 2240 S 80 St 477-0595-000 C-2, RB RB   32 2233 S 79 St 477-0595-000 C-2, RB RB   33 2240 S 79 St 477-0576-000 C-2, RB RB   34 2241 S 78 St 477-0576-000 C-2, RB RB   35 2236 S 78 St 477-0579-001 C-2, RB RB   36 2240 S 78 ST 477-0576-000 C-2, RB RB   37 7726 W Lincoln Ave 477-0554-000 C-2, RB RB   38 7718 W Lincoln Ave 477-0553-000 C-2, RB RB   39 2233-35 S 77 St 477-0550-000 C-2, RB RB   40 22315 S 77 St 488-0025-000 C-2, RB RB   41 2232 S 77 St 488-0025-000 C-2, RB RB   42 2316 S 78 St 477-0550-001 C-2, RB RB   43 2255-57 S 76 St 477-0550-000 C-2, RB RB   44 2316 S 77 St 488-0025-000 C-2, RB RB   45 2256 S 76 St 476-0660-000 C-2, RB RB   46 2256 S 76 St 476-0660-000 C-2, RB RB   47 2256 S 76 St 476-0660-000 C-2, RB RB   48 2256 S 76 St 476-0660-000 C-2, RB RB   48 2256 S 76 St 476-0660-000 C-2, RB RB   48 2255-57 S 76 St 477-05000 C-2, RB RB   48 2255-57 S 76 St 477-05000 C-2, RB RB   48 2255-57 S 76 St 477-0560-000 C-2, RB RB   48 2255-57 S 76 St 477-0560-000 C-2, RB RB   48 2255-57 S 76 St 477-0560-000 C-2, RB RB   49 2255-57 S 76 St 477-0500-000 C-2, RB RB   40 2256 S 76 St 476-0660-000 C-2, RB RB   41	10	8723 W Lincoln Ave	487-0013-000	C-2, RB	C-2
13	11	8717 W Lincoln Ave	487-0014-000	C-2, RB	C-2
14       2317 S 85 St       487-0028-001       C-2, RB       RB         15       8516 W Lincoln Ave       478-0493-001       C-2, RB       RC         16       2316 S 85 St       487-0003-003       C-2, RB       RB         17       8416-18 W Lincoln Ave       478-0490-000       C-2, RB       C-2         18       2237-39 S 84 St       478-0492-000       C-2, RB       C-2         19       2315 S 84 St       487-0004-001       C-2, RB       RB         20       2316 S 84 St       488-0352-000       C-2, RB       RB         21       2319-21 S 83 St       488-0345-000       C-2, RB       RB         22       2312 S 83 St       488-0345-000       C-2, RB       RB         23       2322-24 S 83 St       488-0344-001       C-2, RB       RB         24       2321 S 82 St       488-0327-000       C-2, RB       RB         25       2318-20 S 82 St       488-0261-000       C-2, RB       RB         26       2317 S 81 St       488-0261-000       C-2, RB       RB         27       2234 S 81 St       477-0614-000       C-2, RB       RB         28       2316 S 81 St       488-0218-000       C-2, RB       RB     <	12	87** W Lincoln Ave	487-0017-001	C-2, RB	C-2
15         8516 W Lincoln Ave         478-0493-001         C-2, RB         RB           16         2316 S 85 St         487-0003-003         C-2, RB         RB           17         8416-18 W Lincoln Ave         478-0490-000         C-2, RB         C-2           18         2237-39 S 84 St         478-0492-000         C-2, RB         C-2           19         2315 S 84 St         487-0004-001         C-2, RB         RB           20         2316 S 84 St         488-0373-001         C-2, RB         RB           21         2319-21 S 83 St         488-0352-000         C-2, RB         RB           21         2319-21 S 83 St         488-0345-000         C-2, RB         RB           23         2322-24 S 83 St         488-0344-001         C-2, RB         RB           23         2322-24 S 83 St         488-0344-001         C-2, RB         RB           24         2321 S 82 St         488-0341-000         C-2, RB         RB           25         2318-20 S 82 St         488-0241-000         C-2, RB         RB           26         2317 S 81 St         477-0614-000         C-2, RB         RB           27         2234 S 80 St         477-05900         C-2, RB         RB </td <td>13</td> <td>2319 S 86 St</td> <td>487-0023-003</td> <td>C-2, RB</td> <td>RB</td>	13	2319 S 86 St	487-0023-003	C-2, RB	RB
16       2316 S 85 St       487-0003-003       C-2, RB       RB         17       8416-18 W Lincoln Ave       478-0490-000       C-2, RB       C-2         18       2237-39 S 84 St       478-0492-000       C-2, RB       C-2         19       2315 S 84 St       487-0004-001       C-2, RB       RB         20       2316 S 84 St       488-0373-001       C-2, RB       RB         21       2319-21 S 83 St       488-0352-000       C-2, RB       RB         22       2312 S 83 St       488-0345-000       C-2, RB       RB         23       2322-24 S 83 St       488-0344-001       C-2, RB       RB         24       2321 S 82 St       488-0344-001       C-2, RB       RB         25       2318-20 S 82 St       488-0242-001       C-2, RB       RB         26       2317 S 81 St       488-0218-000       C-2, RB       RB         27       2234 S 81 St       488-0218-000       C-2, RB       RB         28       2316 S 81 St       477-0614-000       C-2, RB       RB         30       2323 S 80 St       477-0595-000       C-2, RB       RB         31       2240 S 79 St       477-0599-001       C-2, RB       RB	14	2317 S 85 St	487-0028-001	C-2, RB	RB
17       8416-18 W Lincoln Ave       478-0490-000       C-2, RB       C-2         18       2237-39 S 84 St       478-0492-000       C-2, RB       C-2         19       2315 S 84 St       487-0004-001       C-2, RB       RB         20       2316 S 84 St       488-0373-001       C-2, RB       RB         21       2319-21 S 83 St       488-0352-000       C-2, RB       RB         22       2312 S 83 St       488-0345-000       C-2, RB       RB         23       2322-24 S 83 St       488-0345-000       C-2, RB       RB         24       2321 S 82 St       488-0327-000       C-2, RB       RB         25       2318-20 S 82 St       488-0221-000       C-2, RB       RB         26       2317 S 81 St       488-0221-000       C-2, RB       RB         27       2234 S 81 St       477-0614-000       C-2, RB       RB         28       2316 S 81 St       477-0510-000       C-2, RB       RB         30       2323 S 80 St       477-0595-000       C-2, RB       RB         31       2240 S 80 St       477-0595-000       C-2, RB       RB         32       2233 S 79 St       477-0570-000       C-2, RB       RB	15	8516 W Lincoln Ave	478-0493-001	C-2, RB	RC
18       2237-39 S 84 St       478-0492-000       C-2, RB       C-2         19       2315 S 84 St       487-0004-001       C-2, RB       RB         20       2316 S 84 St       488-0373-001       C-2, RB       RB         21       2319-21 S 83 St       488-0352-000       C-2, RB       RB         22       2312 S 83 St       488-0345-000       C-2, RB       RB         23       2322-24 S 83 St       488-0344-001       C-2, RB       RB         24       2321 S 82 St       488-0327-000       C-2, RB       RB         25       2318-20 S 82 St       488-0327-000       C-2, RB       RB         26       2317 S 81 St       488-0242-001       C-2, RB       RB         27       2234 S 81 St       488-0261-000       C-2, RB       RB         28       2316 S 81 St       488-0218-000       C-2, RB       RB         29       2237 S 80 St       477-0614-000       C-2, RB       RB         30       2323 S 80 St       477-0595-000       C-2, RB       RB         31       2240 S 80 St       477-0595-000       C-2, RB       RB         32       2233 S 79 St       477-0579-001       C-2, RB       RB	16	2316 S 85 St	487-0003-003	C-2, RB	RB
18       2237-39 S 84 St       478-0492-000       C-2, RB       C-2         19       2315 S 84 St       487-0004-001       C-2, RB       RB         20       2316 S 84 St       488-0373-001       C-2, RB       RB         21       2319-21 S 83 St       488-0352-000       C-2, RB       RB         22       2312 S 83 St       488-0345-000       C-2, RB       RB         23       2322-24 S 83 St       488-0347-000       C-2, RB       RB         24       2321 S 82 St       488-0327-000       C-2, RB       RB         25       2318-20 S 82 St       488-0242-001       C-2, RB       RB         26       2317 S 81 St       488-0261-000       C-2, RB       RB         27       2234 S 81 St       488-0218-000       C-2, RB       RB         28       2316 S 81 St       488-0218-000       C-2, RB       RB         29       2237 S 80 St       477-0610-000       C-2, RB       RB         30       2323 S 80 St       477-0595-000       C-2, RB       RB         31       2240 S 80 St       477-0595-000       C-2, RB       RB         32       2233 S 79 St       477-0576-000       C-2, RB       RB	17	8416-18 W Lincoln Ave	478-0490-000	C-2, RB	C-2
20	18	2237-39 S 84 St	478-0492-000		C-2
21	19	2315 S 84 St	487-0004-001	C-2, RB	RB
22       2312 S 83 St       488-0345-000       C-2, RB       RB         23       2322-24 S 83 St       488-0344-001       C-2, RB       RB         24       2321 S 82 St       488-0327-000       C-2, RB       RB         25       2318-20 S 82 St       488-0242-001       C-2, RB       RB         26       2317 S 81 St       488-0242-000       C-2, RB       RB         27       2234 S 81 St       477-0614-000       C-2, RB       RB         28       2316 S 81 St       488-0218-000       C-2, RB       RB         29       2237 S 80 St       477-0610-000       C-2, RB       RB         30       2323 S 80 St       477-0836-000       C-2, RB       RB         31       2240 S 80 St       477-0595-000       C-2, RB       RB         32       2233 S 79 St       477-0591-000       C-2, RB       RB         33       2240 S 79 St       477-0579-001       C-2, RB       RB         34       2241 S 78 St       477-0576-000       C-2, RB       RB         35       2236 S 78 St       477-0557-000       C-2, RB       RB         36       2240 S 78 ST       477-0550-001       C-2, RB       RB <td< td=""><td>20</td><td>2316 S 84 St</td><td>488-0373-001</td><td>C-2, RB</td><td>RB</td></td<>	20	2316 S 84 St	488-0373-001	C-2, RB	RB
23       2322-24 S 83 St       488-0344-001       C-2, RB       RB         24       2321 S 82 St       488-0327-000       C-2, RB       RB         25       2318-20 S 82 St       488-0242-001       C-2, RB       RB         26       2317 S 81 St       488-0261-000       C-2, RB       RB         27       2234 S 81 St       477-0614-000       C-2, RB       RB         28       2316 S 81 St       488-0218-000       C-2, RB       RB         29       2237 S 80 St       477-0610-000       C-2, RB       RB         30       2323 S 80 St       477-0595-000       C-2, RB       RB         31       2240 S 80 St       477-0595-000       C-2, RB       RB         32       2233 S 79 St       477-0591-000       C-2, RB       RB         33       2240 S 79 St       477-0579-001       C-2, RB       RB         34       2241 S 78 St       477-0576-000       C-2, RB       RB         35       2236 S 78 St       477-0556-000       C-2, RB       RB         36       2240 S 77 St       477-0550-001       C-2, RB       RB         37       7726 W Lincoln Ave       477-0550-001       C-2, RB       RB	21	2319-21 S 83 St	488-0352-000	C-2, RB	RB
24       2321 S 82 St       488-0327-000       C-2, RB       RB         25       2318-20 S 82 St       488-0242-001       C-2, RB       RB         26       2317 S 81 St       488-0261-000       C-2, RB       RB         27       2234 S 81 St       477-0614-000       C-2, RB       RB         28       2316 S 81 St       488-0218-000       C-2, RB       RB         29       2237 S 80 St       477-0610-000       C-2, RB       RB         30       2323 S 80 St       477-0595-000       C-2, RB       RB         31       2240 S 80 St       477-0595-000       C-2, RB       RB         32       2233 S 79 St       477-0591-000       C-2, RB       RB         33       2240 S 79 St       477-0576-000       C-2, RB       RB         34       2241 S 78 St       477-0576-000       C-2, RB       RB         35       2236 S 78 St       477-0556-000       C-2, RB       RB         36       2240 S 78 ST       477-0554-000       C-2, RB       RB         37       7726 W Lincoln Ave       477-0550-001       C-2, RB       RB         39       2233-35 S 77 St       477-0550-001       C-2, RB       RB	22	2312 S 83 St	488-0345-000	C-2, RB	RB
25       2318-20 S 82 St       488-0242-001       C-2, RB       RB         26       2317 S 81 St       488-0261-000       C-2, RB       RB         27       2234 S 81 St       477-0614-000       C-2, RB       RB         28       2316 S 81 St       488-0218-000       C-2, RB       RB         29       2237 S 80 St       477-0610-000       C-2, RB       RB         30       2323 S 80 St       477-0836-000       C-2, RB       RB         31       2240 S 80 St       477-0595-000       C-2, RB       RB         32       2233 S 79 St       477-0591-000       C-2, RB       RB         33       2240 S 79 St       477-0579-001       C-2, RB       RB         34       2241 S 78 St       477-0576-000       C-2, RB       RB         35       2236 S 78 St       477-0557-000       C-2, RB       RB         36       2240 S 78 ST       477-0554-000       C-2, RB       RB         37       7726 W Lincoln Ave       477-0553-000       C-2, RB       RB         39       2233-35 S 77 St       477-0550-001       C-2, RB       RB         40       2317 S 77 St       488-0046-000       C-2, RB       RB	23	2322-24 S 83 St	488-0344-001	C-2, RB	RB
26       2317 S 81 St       488-0261-000       C-2, RB       RB         27       2234 S 81 St       477-0614-000       C-2, RB       RB         28       2316 S 81 St       488-0218-000       C-2, RB       RB         29       2237 S 80 St       477-0610-000       C-2, RB       RB         30       2323 S 80 St       477-0836-000       C-2, RB       RB         31       2240 S 80 St       477-0595-000       C-2, RB       RB         32       2233 S 79 St       477-0591-000       C-2, RB       RB         33       2240 S 79 St       477-0579-001       C-2, RB       RB         34       2241 S 78 St       477-0576-000       C-2, RB       RB         35       2236 S 78 St       477-0557-000       C-2, RB       RB         36       2240 S 78 ST       477-0556-000       C-2, RB       RB         37       7726 W Lincoln Ave       477-0554-000       C-2, RB       RB         38       7718 W Lincoln Ave       477-0550-001       C-2, RB       RB         40       2317 S 77 St       488-0046-000       C-2, RB       RB         41       2232 S 77 St       477-0540-000       C-2, RB       RB	24	2321 S 82 St	488-0327-000	C-2, RB	RB
27       2234 S 81 St       477-0614-000       C-2, RB       RB         28       2316 S 81 St       488-0218-000       C-2, RB       RB         29       2237 S 80 St       477-0610-000       C-2, RB       RB         30       2323 S 80 St       477-0836-000       C-2, RB       RB         31       2240 S 80 St       477-0595-000       C-2, RB       RB         32       2233 S 79 St       477-0591-000       C-2, RB       RB         33       2240 S 79 St       477-0579-001       C-2, RB       RB         34       2241 S 78 St       477-0576-000       C-2, RB       RB         35       2236 S 78 St       477-0557-000       C-2, RB       RB         36       2240 S 78 ST       477-0556-000       C-2, RB       RB         37       7726 W Lincoln Ave       477-0554-000       C-2, RB       RB         38       7718 W Lincoln Ave       477-0550-001       C-2, RB       RB         40       2317 S 77 St       488-0046-000       C-2, RB       RB         41       2232 S 77 St       477-0540-000       C-2, RB       RB         42       2316 S 77 St       488-0025-000       C-2, RB       RB	25	2318-20 S 82 St	488-0242-001	C-2, RB	RB
28       2316 S 81 St       488-0218-000       C-2, RB       RB         29       2237 S 80 St       477-0610-000       C-2, RB       RB         30       2323 S 80 St       477-0836-000       C-2, RB       RB         31       2240 S 80 St       477-0595-000       C-2, RB       RB         32       2233 S 79 St       477-0591-000       C-2, RB       RB         33       2240 S 79 St       477-0579-001       C-2, RB       RB         34       2241 S 78 St       477-0576-000       C-2, RB       RB         35       2236 S 78 St       477-0557-000       C-2, RB       RB         36       2240 S 78 ST       477-0556-000       C-2, RB       RB         37       7726 W Lincoln Ave       477-0554-000       C-2, RB       RB         38       7718 W Lincoln Ave       477-0553-000       C-2, RB       RB         39       2233-35 S 77 St       477-0550-001       C-2, RB       RB         40       2317 S 77 St       488-0046-000       C-2, RB       RB         41       2232 S 77 St       477-0540-000       C-2, RB       RB         42       2316 S 77 St       488-0025-000       C-2, RB       RB	26	2317 S 81 St	488-0261-000	C-2, RB	RB
29       2237 S 80 St       477-0610-000       C-2, RB       RB         30       2323 S 80 St       477-0836-000       C-2, RB       RB         31       2240 S 80 St       477-0595-000       C-2, RB       RB         32       2233 S 79 St       477-0591-000       C-2, RB       RB         33       2240 S 79 St       477-0579-001       C-2, RB       RB         34       2241 S 78 St       477-0576-000       C-2, RB       RB         35       2236 S 78 St       477-0557-000       C-2, RB       RB         36       2240 S 78 ST       477-0556-000       C-2, RB       RB         37       7726 W Lincoln Ave       477-0554-000       C-2, RB       RB         38       7718 W Lincoln Ave       477-0550-001       C-2, RB       RB         40       2317 S 77 St       488-0046-000       C-2, RB       RB         41       2232 S 77 St       477-0540-000       C-2, RB       RB         42       2316 S 77 St       488-0025-000       C-2, RB       RB         43       2255-57 S 76 St       477-0820-000       C-2, RB       RB         44       2315 S 76 St       476-0660-000       C-2, RB       RB <td>27</td> <td>2234 S 81 St</td> <td>477-0614-000</td> <td>C-2, RB</td> <td>RB</td>	27	2234 S 81 St	477-0614-000	C-2, RB	RB
30	28	2316 S 81 St	488-0218-000	C-2, RB	RB
31       2240 S 80 St       477-0595-000       C-2, RB       RB         32       2233 S 79 St       477-0591-000       C-2, RB       RB         33       2240 S 79 St       477-0579-001       C-2, RB       RB         34       2241 S 78 St       477-0576-000       C-2, RB       RB         35       2236 S 78 St       477-0557-000       C-2, RB       RB         36       2240 S 78 ST       477-0556-000       C-2, RB       RB         37       7726 W Lincoln Ave       477-0554-000       C-2, RB       RB         38       7718 W Lincoln Ave       477-0553-000       C-2, RB       RB         39       2233-35 S 77 St       477-0550-001       C-2, RB       RB         40       2317 S 77 St       488-0046-000       C-2, RB       RB         41       2232 S 77 St       477-0540-000       C-2, RB       RB         42       2316 S 77 St       488-0025-000       C-2, RB       RB         43       2255-57 S 76 St       477-0820-000       C-2, RB       RB         44       2315 S 76 St       488-0002-003       C-2, RB       RB         45       2256 S 76 St       476-0660-000       C-2, RB       RB <td>29</td> <td>2237 S 80 St</td> <td>477-0610-000</td> <td>C-2, RB</td> <td>RB</td>	29	2237 S 80 St	477-0610-000	C-2, RB	RB
32       2233 S 79 St       477-0591-000       C-2, RB       RB         33       2240 S 79 St       477-0579-001       C-2, RB       RB         34       2241 S 78 St       477-0576-000       C-2, RB       RB         35       2236 S 78 St       477-0557-000       C-2, RB       RB         36       2240 S 78 ST       477-0556-000       C-2, RB       RB         37       7726 W Lincoln Ave       477-0554-000       C-2, RB       RB         38       7718 W Lincoln Ave       477-0553-000       C-2, RB       RB         39       2233-35 S 77 St       477-0550-001       C-2, RB       RB         40       2317 S 77 St       488-0046-000       C-2, RB       RB         41       2232 S 77 St       477-0540-000       C-2, RB       RB         42       2316 S 77 St       488-0025-000       C-2, RB       RB         43       2255-57 S 76 St       477-0820-000       C-2, RB       RB         44       2315 S 76 St       488-0002-003       C-2, RB       RB         45       2256 S 76 St       476-0660-000       C-2, RB       RB	30	2323 S 80 St	477-0836-000	C-2, RB	RB
33	31	2240 S 80 St	477-0595-000	C-2, RB	RB
34       2241 S 78 St       477-0576-000       C-2, RB       RB         35       2236 S 78 St       477-0557-000       C-2, RB       RB         36       2240 S 78 ST       477-0556-000       C-2, RB       RB         37       7726 W Lincoln Ave       477-0554-000       C-2, RB       RB         38       7718 W Lincoln Ave       477-0553-000       C-2, RB       RB         39       2233-35 S 77 St       477-0550-001       C-2, RB       RB         40       2317 S 77 St       488-0046-000       C-2, RB       RB         41       2232 S 77 St       477-0540-000       C-2, RB       RB         42       2316 S 77 St       488-0025-000       C-2, RB       RB         43       2255-57 S 76 St       477-0820-000       C-2, RB       RB         44       2315 S 76 St       488-0002-003       C-2, RB       RB         44       2315 S 76 St       476-0660-000       C-2, RB       RB	32	2233 S 79 St	477-0591-000	C-2, RB	RB
35       2236 S 78 St       477-0557-000       C-2, RB       RB         36       2240 S 78 ST       477-0556-000       C-2, RB       RB         37       7726 W Lincoln Ave       477-0554-000       C-2, RB       RB         38       7718 W Lincoln Ave       477-0553-000       C-2, RB       RB         39       2233-35 S 77 St       477-0550-001       C-2, RB       RB         40       2317 S 77 St       488-0046-000       C-2, RB       RB         41       2232 S 77 St       477-0540-000       C-2, RB       RB         42       2316 S 77 St       488-0025-000       C-2, RB       RB         43       2255-57 S 76 St       477-0820-000       C-2, RB       RB         44       2315 S 76 St       488-0002-003       C-2, RB       C-2         45       2256 S 76 St       476-0660-000       C-2, RB       RB	33	2240 S 79 St	477-0579-001	C-2, RB	RB
36       2240 S 78 ST       477-0556-000       C-2, RB       RB         37       7726 W Lincoln Ave       477-0554-000       C-2, RB       RB         38       7718 W Lincoln Ave       477-0553-000       C-2, RB       RB         39       2233-35 S 77 St       477-0550-001       C-2, RB       RB         40       2317 S 77 St       488-0046-000       C-2, RB       RB         41       2232 S 77 St       477-0540-000       C-2, RB       RB         42       2316 S 77 St       488-0025-000       C-2, RB       RB         43       2255-57 S 76 St       477-0820-000       C-2, RB       RB         44       2315 S 76 St       488-0002-003       C-2, RB       C-2         45       2256 S 76 St       476-0660-000       C-2, RB       RB	34	2241 S 78 St	477-0576-000	C-2, RB	RB
37       7726 W Lincoln Ave       477-0554-000       C-2, RB       RB         38       7718 W Lincoln Ave       477-0553-000       C-2, RB       RB         39       2233-35 S 77 St       477-0550-001       C-2, RB       RB         40       2317 S 77 St       488-0046-000       C-2, RB       RB         41       2232 S 77 St       477-0540-000       C-2, RB       RB         42       2316 S 77 St       488-0025-000       C-2, RB       RB         43       2255-57 S 76 St       477-0820-000       C-2, RB       RB         44       2315 S 76 St       488-0002-003       C-2, RB       C-2         45       2256 S 76 St       476-0660-000       C-2, RB       RB	35	2236 S 78 St	477-0557-000	C-2, RB	RB
38       7718 W Lincoln Ave       477-0553-000       C-2, RB       RB         39       2233-35 S 77 St       477-0550-001       C-2, RB       RB         40       2317 S 77 St       488-0046-000       C-2, RB       RB         41       2232 S 77 St       477-0540-000       C-2, RB       RB         42       2316 S 77 St       488-0025-000       C-2, RB       RB         43       2255-57 S 76 St       477-0820-000       C-2, RB       RB         44       2315 S 76 St       488-0002-003       C-2, RB       C-2         45       2256 S 76 St       476-0660-000       C-2, RB       RB	36	2240 S 78 ST	477-0556-000	C-2, RB	RB
39	37	7726 W Lincoln Ave	477-0554-000	C-2, RB	RB
40       2317 S 77 St       488-0046-000       C-2, RB       RB         41       2232 S 77 St       477-0540-000       C-2, RB       RB         42       2316 S 77 St       488-0025-000       C-2, RB       RB         43       2255-57 S 76 St       477-0820-000       C-2, RB       RB         44       2315 S 76 St       488-0002-003       C-2, RB       C-2         45       2256 S 76 St       476-0660-000       C-2, RB       RB	38	7718 W Lincoln Ave	477-0553-000	C-2, RB	RB
41       2232 S 77 St       477-0540-000       C-2, RB       RB         42       2316 S 77 St       488-0025-000       C-2, RB       RB         43       2255-57 S 76 St       477-0820-000       C-2, RB       RB         44       2315 S 76 St       488-0002-003       C-2, RB       C-2         45       2256 S 76 St       476-0660-000       C-2, RB       RB	39	2233-35 S 77 St	477-0550-001	C-2, RB	RB
42       2316 S 77 St       488-0025-000       C-2, RB       RB         43       2255-57 S 76 St       477-0820-000       C-2, RB       RB         44       2315 S 76 St       488-0002-003       C-2, RB       C-2         45       2256 S 76 St       476-0660-000       C-2, RB       RB	40	2317 S 77 St	488-0046-000	C-2, RB	RB
43       2255-57 S 76 St       477-0820-000       C-2, RB       RB         44       2315 S 76 St       488-0002-003       C-2, RB       C-2         45       2256 S 76 St       476-0660-000       C-2, RB       RB	41	2232 S 77 St	477-0540-000	C-2, RB	RB
44 2315 S 76 St 488-0002-003 C-2, RB C-2 45 2256 S 76 St 476-0660-000 C-2, RB RB	42	2316 S 77 St	488-0025-000	C-2, RB	RB
45 2256 S 76 St 476-0660-000 C-2, RB RB	43	2255-57 S 76 St	477-0820-000	C-2, RB	RB
· ·	44	2315 S 76 St	488-0002-003	C-2, RB	C-2
46 7530 W Lincoln Ave 476-0659-000 C-2, RB C-2			476-0660-000		
	46	7530 W Lincoln Ave	476-0659-000	C-2, RB	C-2

Map ID	Address	Taxkey	<b>Existing Zoning</b>	<b>Proposed Zoning</b>
47	2316 S 76 St	489-0361-001	C-2, RB	RB
48	2257 S 75 St	476-0655-000	C-2, RB	RB
49	2321 S 75 St	489-0335-000	C-2, RB	RB
50	2318 S 75 St	489-0330-000	C-2, RB	RB
51	2319 S 74 St	489-0307-000	C-2, RB	RB
52	2318 S 74 St	489-0299-000	C-2, RB	RB
53	2323 S 73 St	489-0278-000	C-2, RB	RB
54	2318 S 73 St	489-0270-002	C-2, RB	RB
55	2319 S 72 St	489-0246-000	C-2, RB	RB
EG	2307-2353 S 60 St & 6021-	400 0004 004	C 2 DD	DC
56	6023 W Lincoln Ave	490-0001-001	C-2, RB	RC
57	5923 W Lincoln Ave	491-0148-000	C-2, RB	C-2
58	5909 W Lincoln Ave	491-0147-000	C-2, RB	C-2
59	5330 W Lincoln Ave	474-0012-000	C-2	M-1
60	5318 W Lincoln Ave	474-0011-001	M-1, C-2	M-1
61	5300 W Lincoln Ave	474-0010-002	M-1, C-2	M-1
62	52** W Lincoln Ave	474-0010-005	C-2	M-1
63	5132-5202 W Lincoln Ave	474-0008-003	M-1, C-2	M-1
64	5000-16 W Lincoln Ave	474-0007-003	M-1, C-2	M-1


# Nathan Hale







# 59-6000 Block W. LINCOLNAVE. ST 58 ST 58





Tuesday, October 18, 2022 7:00 p.m.

Ian S Anderson 2316 S 76th St West Allis, WI 53219

NOTICE IS HEREBY GIVEN that the Common Council of the City of West Allis will conduct a public hearing on Tuesday October 18, 2022, at 7:00 P.M., or soon thereafter in the Common Council Chambers of West Allis City Hall, 7525 W. Greenfield Avenue, West Allis, Wisconsin on the:

Ordinance to amend section 19.01, the Official West Allis Zoning Map, for certain properties along the W. Lincoln Ave. corridor in alignment with the 2040 Comprehensive Plan.

Additional project information, comments or questions or concerns can be addressed by emailing <a href="mailto:planning@westalliswi.gov">planning@westalliswi.gov</a> or calling 414-302-8460.

You may express your opinion in writing to the <u>clerk@westalliswi.gov</u>, prior to the meeting, or in person at the public hearing at the above date, time and location.

Dated at West Allis, Wisconsin, this September 16 City Clerk PUBLISH: September 23, 2022 and September 30, 2022 O-2022-0145

#### NONDISCRIMINATION STATEMENT

The City of West Allis does not discriminate against individuals on the basis of race, color, religion, age, marital or veterans' status, sex, national origin, disability or any other legally protected status in the admission or access to, or treatment or employment in, its services, programs or activities.

#### AMERICANS WITH DISABILITIES ACT NOTICE

Upon reasonable notice, the City will furnish appropriate auxiliary aids and services, when necessary, to afford individuals with disabilities an equal opportunity to participate in and enjoy benefits of a service, program or activity provided by the City.

## LIMITED ENGLISH PROFICIENCY STATEMENT



September 16, 2022

RE: Ordinance to amend section 19.01, the Official West Allis Zoning Map, for certain properties along the W. Lincoln Ave. corridor in alignment with the 2040 Comprehensive Plan

Dear property owner,

This letter is an invitation to attend the public hearing regarding rezoning properties along the Lincoln Ave corridor. Your property has been identified as a potential candidate for rezoning by the City of West Allis Common Council.

Most proposed rezonings will change a property's zoning from "split" (ex: C-2 commercial and RB residential) to the most appropriate district of the two. Properties directly along Lincoln Ave will typically be adjusted to solely a commercial district while properties that are not directly along Lincoln Ave will typically be adjusted to a residential-only district.

The proposed zoning changes are intended to:

- 1. Eliminate split zoning (where a single property is in multiple zoning districts) to avoid confusion
- 2. Align the corridor's zoning with the 2040 Comprehensive Plan and Future Land Use Map
- 3. Encourage more organized and consistent development
- 4. Guide future development towards the City's vision of a vibrant, active, commercial and residential mixed-use corridor

## What this means for you

Zoning districts determine what uses are allowed and how a given property can be built upon. In most cases, rezoned properties will be unaffected. If rezoned, any existing uses will be allowed to continue to operate. Rezoning may impact what a property can be used for in the future and how new structures on the property can be built.

#### **Public Meeting Information**

**Location:** City Hall, 7525 W. Greenfield Ave.

**Date:** Tuesday, October 18

**Time:** 7:00 pm

If you have questions, please contact the Planning & Zoning office at <u>planning@westalliswi.gov</u>, or by calling Steve Schaer at (414) 302-8466 or Zac Roder at (414) 302-8465.

Steven J. Schaer, AICP

Manager, Planning & Zoning Office

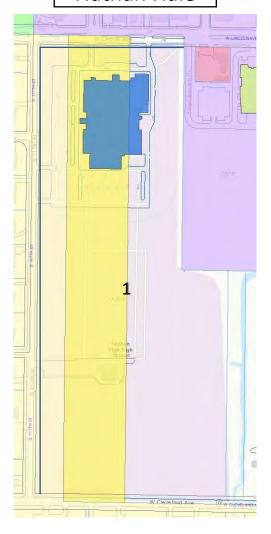
City of West Allis


## **Lincoln Ave Corridor Rezonings**

	LIIICOIII A	C Communic	ixczoiiiig.	•
Map ID	Address	Taxkey	<b>Existing Zoning</b>	Proposed Zoning
1	11601 W Lincoln Ave - 2606-10 S 117 St	483-9999-002	RA-1, RA-3, RC	RC
2	9333 W Lincoln Ave	486-0012-001	RA-3, RC	C-2
3	2213 S 93 St	479-0775-000	C-2, RB	RB
4	2214 S 93 St	479-0802-000	C-2, RB	RB
5	2215 S 92 St	479-0796-000	C-2, RB	RB
6	9121-27 W Lincoln Ave	487-0091-000	C-2, RB	C-2
7	9105 W Lincoln Ave	487-0088-001	C-2, RB	C-2
8	8733 W Lincoln Ave	487-0011-000	C-2, RB	C-2
9	8727 W Lincoln Ave	487-0012-000	C-2, RB	C-2
10	8723 W Lincoln Ave	487-0013-000	C-2, RB	C-2
11	8717 W Lincoln Ave	487-0014-000	C-2, RB	C-2
12	87** W Lincoln Ave	487-0017-001	C-2, RB	C-2
13	2319 S 86 St	487-0023-003	C-2, RB	RB
14	2317 S 85 St	487-0028-001	C-2, RB	RB
15	8516 W Lincoln Ave	478-0493-001	C-2, RB	RC
16	2316 S 85 St	487-0003-003	C-2, RB	RB
17	8416-18 W Lincoln Ave	478-0490-000	C-2, RB	C-2
18	2237-39 S 84 St	478-0492-000	C-2, RB	C-2
19	2315 S 84 St	487-0004-001	C-2, RB	RB
20	2316 S 84 St	488-0373-001	C-2, RB	RB
21	2319-21 S 83 St	488-0352-000	C-2, RB	RB
22	2312 S 83 St	488-0345-000	C-2, RB	RB
23	2322-24 S 83 St	488-0344-001	C-2, RB	RB
24	2321 S 82 St	488-0327-000	C-2, RB	RB
25	2318-20 S 82 St	488-0242-001	C-2, RB	RB
26	2317 S 81 St	488-0261-000	C-2, RB	RB
27	2234 S 81 St	477-0614-000	C-2, RB	RB
28	2316 S 81 St	488-0218-000	C-2, RB	RB
29	2237 S 80 St	477-0610-000	C-2, RB	RB
30	2323 S 80 St	477-0836-000	C-2, RB	RB
31	2240 S 80 St	477-0595-000	C-2, RB	RB
32	2233 S 79 St	477-0591-000	C-2, RB	RB
33	2240 S 79 St	477-0579-001	C-2, RB	RB
34	2241 S 78 St	477-0576-000	C-2, RB	RB
35	2236 S 78 St	477-0557-000	C-2, RB	RB
36	2240 S 78 ST	477-0556-000	C-2, RB	RB
37	7726 W Lincoln Ave	477-0554-000	C-2, RB	RB
38	7718 W Lincoln Ave	477-0553-000	C-2, RB	RB
39	2233-35 S 77 St	477-0550-001	C-2, RB	RB
40	2317 S 77 St	488-0046-000	C-2, RB	RB
41	2232 S 77 St	477-0540-000	C-2, RB	RB
42	2316 S 77 St	488-0025-000	C-2, RB	RB
43	2255-57 S 76 St	477-0820-000	C-2, RB	RB
44	2315 S 76 St	488-0002-003	C-2, RB	C-2
45	2256 S 76 St	476-0660-000	C-2, RB	RB
46	7530 W Lincoln Ave	476-0659-000	C-2, RB	C-2

Map ID	Address	Taxkey	<b>Existing Zoning</b>	Proposed Zoning
47	2316 S 76 St	489-0361-001	C-2, RB	RB
48	2257 S 75 St	476-0655-000	C-2, RB	RB
49	2321 S 75 St	489-0335-000	C-2, RB	RB
50	2318 S 75 St	489-0330-000	C-2, RB	RB
51	2319 S 74 St	489-0307-000	C-2, RB	RB
52	2318 S 74 St	489-0299-000	C-2, RB	RB
53	2323 S 73 St	489-0278-000	C-2, RB	RB
54	2318 S 73 St	489-0270-002	C-2, RB	RB
55	2319 S 72 St	489-0246-000	C-2, RB	RB
<b>50</b>	2307-2353 S 60 St & 6021-	490-0001-001	C-2, RB	RC
56	6023 W Lincoln Ave			
57	5923 W Lincoln Ave	491-0148-000	C-2, RB	C-2
58	5909 W Lincoln Ave	491-0147-000	C-2, RB	C-2
59	5330 W Lincoln Ave	474-0012-000	C-2	M-1
60	5318 W Lincoln Ave	474-0011-001	M-1, C-2	M-1
61	5300 W Lincoln Ave	474-0010-002	M-1, C-2	M-1
62	52** W Lincoln Ave	474-0010-005	C-2	M-1
63	5132-5202 W Lincoln Ave	474-0008-003	M-1, C-2	M-1
64	5000-16 W Lincoln Ave	474-0007-003	M-1, C-2	M-1

## Nathan Hale








# 59-6000 Block W. LINCOLNAVE ST. 58 St. 518 St. 518

## 51-5300 Block





Tuesday, October 18, 2022 7:00 p.m.

Terry Flechner, II 2257 S 75th St West Allis, WI 53219

NOTICE IS HEREBY GIVEN that the Common Council of the City of West Allis will conduct a public hearing on Tuesday October 18, 2022, at 7:00 P.M., or soon thereafter in the Common Council Chambers of West Allis City Hall, 7525 W. Greenfield Avenue, West Allis, Wisconsin on the:

Ordinance to amend section 19.01, the Official West Allis Zoning Map, for certain properties along the W. Lincoln Ave. corridor in alignment with the 2040 Comprehensive Plan.

Additional project information, comments or questions or concerns can be addressed by emailing planning@westalliswi.gov or calling 414-302-8460.

You may express your opinion in writing to the <u>clerk@westalliswi.gov</u>, prior to the meeting, or in person at the public hearing at the above date, time and location.

Dated at West Allis, Wisconsin, this September 16 City Clerk PUBLISH: September 23, 2022 and September 30, 2022 O-2022-0145

#### NONDISCRIMINATION STATEMENT

The City of West Allis does not discriminate against individuals on the basis of race, color, religion, age, marital or veterans' status, sex, national origin, disability or any other legally protected status in the admission or access to, or treatment or employment in, its services, programs or activities.

#### AMERICANS WITH DISABILITIES ACT NOTICE

Upon reasonable notice, the City will furnish appropriate auxiliary aids and services, when necessary, to afford individuals with disabilities an equal opportunity to participate in and enjoy benefits of a service, program or activity provided by the City.

## LIMITED ENGLISH PROFICIENCY STATEMENT



September 16, 2022

RE: Ordinance to amend section 19.01, the Official West Allis Zoning Map, for certain properties along the W. Lincoln Ave. corridor in alignment with the 2040 Comprehensive Plan

Dear property owner,

This letter is an invitation to attend the public hearing regarding rezoning properties along the Lincoln Ave corridor. Your property has been identified as a potential candidate for rezoning by the City of West Allis Common Council.

Most proposed rezonings will change a property's zoning from "split" (ex: C-2 commercial and RB residential) to the most appropriate district of the two. Properties directly along Lincoln Ave will typically be adjusted to solely a commercial district while properties that are not directly along Lincoln Ave will typically be adjusted to a residential-only district.

The proposed zoning changes are intended to:

- 1. Eliminate split zoning (where a single property is in multiple zoning districts) to avoid confusion
- 2. Align the corridor's zoning with the 2040 Comprehensive Plan and Future Land Use Map
- 3. Encourage more organized and consistent development
- 4. Guide future development towards the City's vision of a vibrant, active, commercial and residential mixed-use corridor

## What this means for you

Zoning districts determine what uses are allowed and how a given property can be built upon. In most cases, rezoned properties will be unaffected. If rezoned, any existing uses will be allowed to continue to operate. Rezoning may impact what a property can be used for in the future and how new structures on the property can be built.

#### **Public Meeting Information**

**Location:** City Hall, 7525 W. Greenfield Ave.

**Date:** Tuesday, October 18

**Time:** 7:00 pm

If you have questions, please contact the Planning & Zoning office at <u>planning@westalliswi.gov</u>, or by calling Steve Schaer at (414) 302-8466 or Zac Roder at (414) 302-8465.

Steven J. Schaer, AICP

Manager, Planning & Zoning Office


City of West Allis

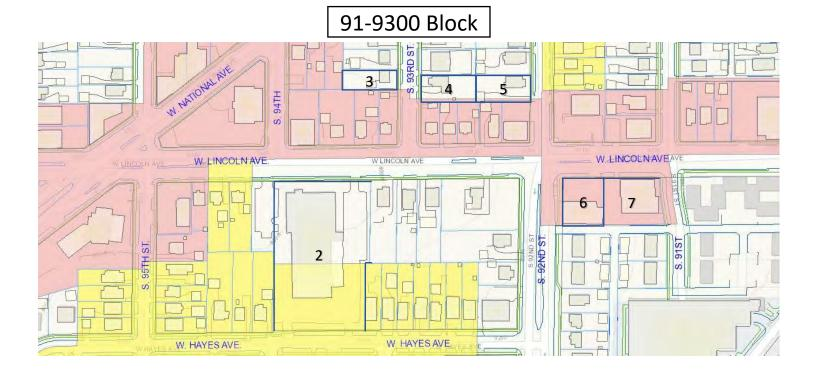
## **Lincoln Ave Corridor Rezonings**

	LIIICOIII A	C Communic	ixczoiiiig.	•
Map ID	Address	Taxkey	<b>Existing Zoning</b>	Proposed Zoning
1	11601 W Lincoln Ave - 2606-10 S 117 St	483-9999-002	RA-1, RA-3, RC	RC
2	9333 W Lincoln Ave	486-0012-001	RA-3, RC	C-2
3	2213 S 93 St	479-0775-000	C-2, RB	RB
4	2214 S 93 St	479-0802-000	C-2, RB	RB
5	2215 S 92 St	479-0796-000	C-2, RB	RB
6	9121-27 W Lincoln Ave	487-0091-000	C-2, RB	C-2
7	9105 W Lincoln Ave	487-0088-001	C-2, RB	C-2
8	8733 W Lincoln Ave	487-0011-000	C-2, RB	C-2
9	8727 W Lincoln Ave	487-0012-000	C-2, RB	C-2
10	8723 W Lincoln Ave	487-0013-000	C-2, RB	C-2
11	8717 W Lincoln Ave	487-0014-000	C-2, RB	C-2
12	87** W Lincoln Ave	487-0017-001	C-2, RB	C-2
13	2319 S 86 St	487-0023-003	C-2, RB	RB
14	2317 S 85 St	487-0028-001	C-2, RB	RB
15	8516 W Lincoln Ave	478-0493-001	C-2, RB	RC
16	2316 S 85 St	487-0003-003	C-2, RB	RB
17	8416-18 W Lincoln Ave	478-0490-000	C-2, RB	C-2
18	2237-39 S 84 St	478-0492-000	C-2, RB	C-2
19	2315 S 84 St	487-0004-001	C-2, RB	RB
20	2316 S 84 St	488-0373-001	C-2, RB	RB
21	2319-21 S 83 St	488-0352-000	C-2, RB	RB
22	2312 S 83 St	488-0345-000	C-2, RB	RB
23	2322-24 S 83 St	488-0344-001	C-2, RB	RB
24	2321 S 82 St	488-0327-000	C-2, RB	RB
25	2318-20 S 82 St	488-0242-001	C-2, RB	RB
26	2317 S 81 St	488-0261-000	C-2, RB	RB
27	2234 S 81 St	477-0614-000	C-2, RB	RB
28	2316 S 81 St	488-0218-000	C-2, RB	RB
29	2237 S 80 St	477-0610-000	C-2, RB	RB
30	2323 S 80 St	477-0836-000	C-2, RB	RB
31	2240 S 80 St	477-0595-000	C-2, RB	RB
32	2233 S 79 St	477-0591-000	C-2, RB	RB
33	2240 S 79 St	477-0579-001	C-2, RB	RB
34	2241 S 78 St	477-0576-000	C-2, RB	RB
35	2236 S 78 St	477-0557-000	C-2, RB	RB
36	2240 S 78 ST	477-0556-000	C-2, RB	RB
37	7726 W Lincoln Ave	477-0554-000	C-2, RB	RB
38	7718 W Lincoln Ave	477-0553-000	C-2, RB	RB
39	2233-35 S 77 St	477-0550-001	C-2, RB	RB
40	2317 S 77 St	488-0046-000	C-2, RB	RB
41	2232 S 77 St	477-0540-000	C-2, RB	RB
42	2316 S 77 St	488-0025-000	C-2, RB	RB
43	2255-57 S 76 St	477-0820-000	C-2, RB	RB
44	2315 S 76 St	488-0002-003	C-2, RB	C-2
45	2256 S 76 St	476-0660-000	C-2, RB	RB
46	7530 W Lincoln Ave	476-0659-000	C-2, RB	C-2

Map ID	Address	Taxkey	<b>Existing Zoning</b>	Proposed Zoning
47	2316 S 76 St	489-0361-001	C-2, RB	RB
48	2257 S 75 St	476-0655-000	C-2, RB	RB
49	2321 S 75 St	489-0335-000	C-2, RB	RB
50	2318 S 75 St	489-0330-000	C-2, RB	RB
51	2319 S 74 St	489-0307-000	C-2, RB	RB
52	2318 S 74 St	489-0299-000	C-2, RB	RB
53	2323 S 73 St	489-0278-000	C-2, RB	RB
54	2318 S 73 St	489-0270-002	C-2, RB	RB
55	2319 S 72 St	489-0246-000	C-2, RB	RB
<b>50</b>	2307-2353 S 60 St & 6021-	490-0001-001	C-2, RB	RC
56	6023 W Lincoln Ave			
57	5923 W Lincoln Ave	491-0148-000	C-2, RB	C-2
58	5909 W Lincoln Ave	491-0147-000	C-2, RB	C-2
59	5330 W Lincoln Ave	474-0012-000	C-2	M-1
60	5318 W Lincoln Ave	474-0011-001	M-1, C-2	M-1
61	5300 W Lincoln Ave	474-0010-002	M-1, C-2	M-1
62	52** W Lincoln Ave	474-0010-005	C-2	M-1
63	5132-5202 W Lincoln Ave	474-0008-003	M-1, C-2	M-1
64	5000-16 W Lincoln Ave	474-0007-003	M-1, C-2	M-1

## Nathan Hale








## 59-6000 Block



## 51-5300 Block





Tuesday, October 18, 2022 7:00 p.m.

Donna Simon 2321 S 75 St West Allis, WI 53219

NOTICE IS HEREBY GIVEN that the Common Council of the City of West Allis will conduct a public hearing on Tuesday October 18, 2022, at 7:00 P.M., or soon thereafter in the Common Council Chambers of West Allis City Hall, 7525 W. Greenfield Avenue, West Allis, Wisconsin on the:

Ordinance to amend section 19.01, the Official West Allis Zoning Map, for certain properties along the W. Lincoln Ave. corridor in alignment with the 2040 Comprehensive Plan.

Additional project information, comments or questions or concerns can be addressed by emailing planning@westalliswi.gov or calling 414-302-8460.

You may express your opinion in writing to the <u>clerk@westalliswi.gov</u>, prior to the meeting, or in person at the public hearing at the above date, time and location.

Dated at West Allis, Wisconsin, this September 16 City Clerk PUBLISH: September 23, 2022 and September 30, 2022 O-2022-0145

#### NONDISCRIMINATION STATEMENT

The City of West Allis does not discriminate against individuals on the basis of race, color, religion, age, marital or veterans' status, sex, national origin, disability or any other legally protected status in the admission or access to, or treatment or employment in, its services, programs or activities.

#### AMERICANS WITH DISABILITIES ACT NOTICE

Upon reasonable notice, the City will furnish appropriate auxiliary aids and services, when necessary, to afford individuals with disabilities an equal opportunity to participate in and enjoy benefits of a service, program or activity provided by the City.

## LIMITED ENGLISH PROFICIENCY STATEMENT



September 16, 2022

RE: Ordinance to amend section 19.01, the Official West Allis Zoning Map, for certain properties along the W. Lincoln Ave. corridor in alignment with the 2040 Comprehensive Plan

Dear property owner,

This letter is an invitation to attend the public hearing regarding rezoning properties along the Lincoln Ave corridor. Your property has been identified as a potential candidate for rezoning by the City of West Allis Common Council.

Most proposed rezonings will change a property's zoning from "split" (ex: C-2 commercial and RB residential) to the most appropriate district of the two. Properties directly along Lincoln Ave will typically be adjusted to solely a commercial district while properties that are not directly along Lincoln Ave will typically be adjusted to a residential-only district.

The proposed zoning changes are intended to:

- 1. Eliminate split zoning (where a single property is in multiple zoning districts) to avoid confusion
- 2. Align the corridor's zoning with the 2040 Comprehensive Plan and Future Land Use Map
- 3. Encourage more organized and consistent development
- 4. Guide future development towards the City's vision of a vibrant, active, commercial and residential mixed-use corridor

## What this means for you

Zoning districts determine what uses are allowed and how a given property can be built upon. In most cases, rezoned properties will be unaffected. If rezoned, any existing uses will be allowed to continue to operate. Rezoning may impact what a property can be used for in the future and how new structures on the property can be built.

#### **Public Meeting Information**

**Location:** City Hall, 7525 W. Greenfield Ave.

**Date:** Tuesday, October 18

**Time:** 7:00 pm

If you have questions, please contact the Planning & Zoning office at <u>planning@westalliswi.gov</u>, or by calling Steve Schaer at (414) 302-8466 or Zac Roder at (414) 302-8465.

Steven J. Schaer, AICP

Manager, Planning & Zoning Office

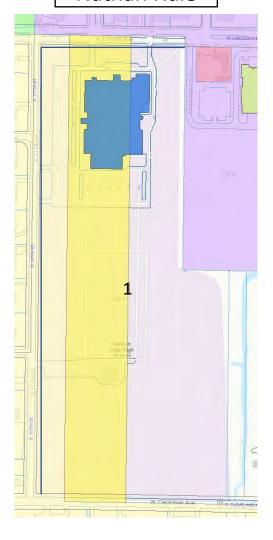
City of West Allis


## **Lincoln Ave Corridor Rezonings**

11601 W Lincoln Ave - 2606-10 S 117 St	Map ID	Address	Taxkey	Existing Zoning	
2005-105 T17 ST 2 9333 W Lincoln Ave 486-0012-001 RA-3, RC C-2 3 2213 S 93 St 479-0775-000 C-2, RB RB 4 2214 S 93 St 479-0802-000 C-2, RB RB 5 2215 S 92 St 479-096-000 C-2, RB RB 6 9121-27 W Lincoln Ave 487-0091-000 C-2, RB C-2 7 9105 W Lincoln Ave 487-0091-000 C-2, RB C-2 8 8733 W Lincoln Ave 487-0011-000 C-2, RB C-2 9 8727 W Lincoln Ave 487-0012-000 C-2, RB C-2 10 8723 W Lincoln Ave 487-0013-000 C-2, RB C-2 11 8717 W Lincoln Ave 487-0013-000 C-2, RB C-2 12 87** W Lincoln Ave 487-0017-001 C-2, RB C-2 13 2319 S 86 St 487-0023-003 C-2, RB RB 14 2317 S 85 St 487-0023-003 C-2, RB RB 15 8516 W Lincoln Ave 478-0493-001 C-2, RB RB 16 2316 S 85 St 487-003-003 C-2, RB RB 17 8416-18 W Lincoln Ave 478-0490-000 C-2, RB RB 18 2237-39 S 84 St 478-0492-000 C-2, RB RB 20 2316 S 84 St 487-0024-000 C-2, RB RB 21 2319-21 S 83 St 488-0352-000 C-2, RB RB 22 2312 S 83 St 488-0352-000 C-2, RB RB 23 2322-24 S 83 St 488-0352-000 C-2, RB RB 24 2321 S 82 St 488-0327-000 C-2, RB RB 25 2318-20 S 82 St 488-0345-000 C-2, RB RB 26 2317 S 81 St 488-0344-001 C-2, RB RB 27 2234 S 81 St 488-034-000 C-2, RB RB 28 2316 S 81 St 488-034-000 C-2, RB RB 29 2237 S 80 St 488-034-000 C-2, RB RB 20 2316 S 84 St 488-034-000 C-2, RB RB 21 2319-21 S 83 St 488-034-000 C-2, RB RB 24 2321 S 82 St 488-0327-000 C-2, RB RB 25 2318-20 S 82 St 488-0327-000 C-2, RB RB 26 2317 S 81 St 488-034-000 C-2, RB RB 27 2234 S 81 St 488-034-000 C-2, RB RB 28 236 S 81 St 488-034-000 C-2, RB RB 29 2237 S 80 St 477-0614-000 C-2, RB RB 30 2232 S 80 St 477-0636-000 C-2, RB RB 31 2240 S 80 St 477-0656-000 C-2, RB RB 32 2233 S 79 St 477-0559-000 C-2, RB RB 33 2240 S 78 St 477-0559-000 C-2, RB RB 34 2241 S 78 St 477-0559-000 C-2, RB RB 35 2236 S 78 St 477-0550-001 C-2, RB RB 36 2240 S 78 ST 477-0550-000 C-2, RB RB 37 7726 W Lincoln Ave 477-0550-000 C-2, RB RB 38 7718 W Lincoln Ave 477-0550-000 C-2, RB RB 39 2233-35 S 77 St 477-0550-000 C-2, RB RB 31 2240 S 78 St 477-0550-000 C-2, RB RB 31 2240 S 76 St 477-0550-000 C-2, RB RB 31 2255-57 S 76 St 477-0560-000 C-2, RB RB 34 2255-57 S 76 St	1	11601 W Lincoln Ave -	183 0000 003		PC
3	ı	2606-10 S 117 St	403-9999-002	NA-1, NA-3, NO	NO
4         2214 S 93 St         479-0802-000         C-2, RB         RB           5         2215 S 92 St         479-0796-000         C-2, RB         C-2           6         9121-27 W Lincoln Ave         487-0091-000         C-2, RB         C-2           7         9105 W Lincoln Ave         487-0011-000         C-2, RB         C-2           8         8733 W Lincoln Ave         487-0012-000         C-2, RB         C-2           9         8727 W Lincoln Ave         487-0013-000         C-2, RB         C-2           10         8723 W Lincoln Ave         487-0013-000         C-2, RB         C-2           11         8717 W Lincoln Ave         487-0014-000         C-2, RB         C-2           12         87** W Lincoln Ave         487-0023-003         C-2, RB         C-2           13         2319 S 86 St         487-0028-001         C-2, RB         RB           14         2317 S 85 St         487-0028-001         C-2, RB         RB           15         8516 W Lincoln Ave         478-0493-001         C-2, RB         RB           17         8416-18 W Lincoln Ave         478-0492-000         C-2, RB         RB           17         8416-18 W Lincoln Ave         478-0492-000		9333 W Lincoln Ave	486-0012-001	RA-3, RC	C-2
5         2215 S 92 St         479-0796-000         C-2, RB         RB           6         9121-27 W Lincoln Ave         487-0091-000         C-2, RB         C-2           7         9105 W Lincoln Ave         487-0010-000         C-2, RB         C-2           8         8733 W Lincoln Ave         487-0011-000         C-2, RB         C-2           9         8727 W Lincoln Ave         487-0013-000         C-2, RB         C-2           10         8723 W Lincoln Ave         487-0014-000         C-2, RB         C-2           11         8717 W Lincoln Ave         487-0014-000         C-2, RB         C-2           12         87** W Lincoln Ave         487-0023-003         C-2, RB         C-2           13         2319 S 86 St         487-0028-001         C-2, RB         RB           14         2317 S 85 St         487-0028-001         C-2, RB         RB           15         8516 W Lincoln Ave         478-0493-001         C-2, RB         RC           16         2316 S 85 St         487-0003-003         C-2, RB         RB           17         8416-18 W Lincoln Ave         478-0490-000         C-2, RB         C-2           18         22315 S 84 St         487-0001-000         C-2, RB	3	2213 S 93 St	479-0775-000	C-2, RB	RB
6 9121-27 W Lincoln Ave 487-0091-000 C-2, RB C-2 7 9105 W Lincoln Ave 487-0088-001 C-2, RB C-2 8 8733 W Lincoln Ave 487-0011-000 C-2, RB C-2 9 8727 W Lincoln Ave 487-0012-000 C-2, RB C-2 10 8723 W Lincoln Ave 487-0013-000 C-2, RB C-2 11 8717 W Lincoln Ave 487-0013-000 C-2, RB C-2 12 87** W Lincoln Ave 487-0017-001 C-2, RB C-2 13 2319 S 86 St 487-0023-003 C-2, RB RB 14 2317 S 85 St 487-0023-003 C-2, RB RB 15 8516 W Lincoln Ave 478-0493-001 C-2, RB RB 16 2316 S 85 St 487-003-003 C-2, RB RB 17 8416-18 W Lincoln Ave 478-0493-001 C-2, RB RB 17 8416-18 W Lincoln Ave 478-0490-000 C-2, RB RB 18 2237-39 S 84 St 478-0492-000 C-2, RB RB 20 2316 S 84 St 488-0373-001 C-2, RB RB 21 2319-21 S 83 St 488-0345-000 C-2, RB RB 22 2312 S 83 St 488-0345-000 C-2, RB RB 23 2322-24 S 83 St 488-0345-000 C-2, RB RB 24 2321 S 82 St 488-0344-001 C-2, RB RB 25 2318-20 S 82 St 488-0344-001 C-2, RB RB 26 2317 S 81 St 488-0241-000 C-2, RB RB 27 2234 S 81 St 488-0261-000 C-2, RB RB 28 2316 S 81 St 488-0261-000 C-2, RB RB 29 2237 S 80 St 477-0614-000 C-2, RB RB 29 2237 S 80 St 477-0636-000 C-2, RB RB 30 2323 S 80 St 477-0836-000 C-2, RB RB 31 2240 S 80 St 477-0836-000 C-2, RB RB 32 2233 S 79 St 477-0536-000 C-2, RB RB 33 2240 S 79 St 477-0556-000 C-2, RB RB 34 2241 S 78 St 477-0556-000 C-2, RB RB 35 2236 S 78 St 477-0556-000 C-2, RB RB 36 2240 S 79 St 477-0556-000 C-2, RB RB 37 7726 W Lincoln Ave 477-0554-000 C-2, RB RB 38 7718 W Lincoln Ave 477-0554-000 C-2, RB RB 39 2233 S 5 77 St 477-0550-001 C-2, RB RB 40 2315 S 75 St 477-0560-000 C-2, RB RB 41 2232 S 77 St 477-0560-000 C-2, RB RB 42 2316 S 77 St 488-0025-000 C-2, RB RB 43 2255-57 S 76 St 477-0560-000 C-2, RB RB 44 2315 S 76 St 477-0600-000 C-2, RB RB 45 2256 S 76 St 477-0600-000 C-2, RB RB 46 2315 S 76 St 477-0600-000 C-2, RB RB 47 25266 S 76 St 477-0600-000 C-2, RB RB		2214 S 93 St	479-0802-000	C-2, RB	RB
7 9105 W Lincoln Ave 487-0088-001 C-2, RB C-2 8 8733 W Lincoln Ave 487-0011-000 C-2, RB C-2 9 8727 W Lincoln Ave 487-0013-000 C-2, RB C-2 10 8723 W Lincoln Ave 487-0013-000 C-2, RB C-2 11 8717 W Lincoln Ave 487-0013-000 C-2, RB C-2 12 87** W Lincoln Ave 487-0014-000 C-2, RB C-2 13 2319 S 86 St 487-0023-003 C-2, RB RB 14 2317 S 85 St 487-0028-001 C-2, RB RB 15 8516 W Lincoln Ave 478-0493-001 C-2, RB RB 16 2316 S 85 St 487-00208-001 C-2, RB RB 17 8416-18 W Lincoln Ave 478-0490-000 C-2, RB RB 18 2237-39 S 84 St 478-0490-000 C-2, RB RB 19 2315 S 84 St 487-0004-001 C-2, RB RB 20 2316 S 84 St 488-0373-001 C-2, RB RB 21 2319-21 S 83 St 488-0352-000 C-2, RB RB 22 2312 S 83 St 488-0352-000 C-2, RB RB 23 2322-24 S 83 St 488-0344-001 C-2, RB RB 24 2321 S 82 St 488-0344-001 C-2, RB RB 25 2318-20 S 82 St 488-0344-001 C-2, RB RB 26 2317 S 81 St 488-0344-001 C-2, RB RB 27 2234 S 81 St 488-0344-001 C-2, RB RB 28 23 2322-24 S 83 St 488-03404-001 C-2, RB RB 29 2312 S 82 St 488-0342-000 C-2, RB RB 20 2316 S 82 St 488-03404-001 C-2, RB RB 21 2319-21 S 83 St 488-0240-001 C-2, RB RB 22 2312 S 83 St 488-0344-001 C-2, RB RB 23 2322-24 S 83 St 488-0344-001 C-2, RB RB 24 2321 S 82 St 488-0344-001 C-2, RB RB 25 2318-20 S 82 St 488-0240-001 C-2, RB RB 26 2317 S 81 St 488-0240-001 C-2, RB RB 27 2234 S 81 St 488-0240-000 C-2, RB RB 28 2316 S 81 St 488-0240-000 C-2, RB RB 30 2323 S 80 St 477-0614-000 C-2, RB RB 31 2240 S 80 St 477-0595-000 C-2, RB RB 32 2233 S 80 St 477-0595-000 C-2, RB RB 33 2240 S 79 St 477-0595-000 C-2, RB RB 34 2241 S 78 St 477-0557-000 C-2, RB RB 35 2236 S 78 St 477-0557-000 C-2, RB RB 36 2240 S 78 ST 477-0556-000 C-2, RB RB 37 7726 W Lincoln Ave 477-0553-000 C-2, RB RB 38 7718 W Lincoln Ave 477-0550-000 C-2, RB RB 39 2233 S 80 St 477-0550-000 C-2, RB RB 40 2315 S 76 St 476-0660-000 C-2, RB RB 41 2232 S 77 St 488-0025-000 C-2, RB RB 42 2316 S 77 St 488-0025-000 C-2, RB RB 43 2255-57 S 76 St 476-0660-000 C-2, RB RB 44 2315 S 76 St 476-0660-000 C-2, RB RB	5	2215 S 92 St	479-0796-000	C-2, RB	RB
8 8733 W Lincoln Ave 487-0011-000 C-2, RB C-2 9 8727 W Lincoln Ave 487-0012-000 C-2, RB C-2 10 8723 W Lincoln Ave 487-0013-000 C-2, RB C-2 11 8717 W Lincoln Ave 487-0014-000 C-2, RB C-2 12 87** W Lincoln Ave 487-0014-001 C-2, RB C-2 13 2319 S 86 St 487-0028-003 C-2, RB RB 14 2317 S 85 St 487-0028-001 C-2, RB RB 15 8516 W Lincoln Ave 478-0493-001 C-2, RB RB 16 2316 S 85 St 487-0028-001 C-2, RB RB 17 8416-18 W Lincoln Ave 478-0493-001 C-2, RB RB 18 C-2 19 2315 S 84 St 487-0003-003 C-2, RB RB 19 2315 S 84 St 487-0004-000 C-2, RB C-2 19 2315 S 84 St 488-0492-000 C-2, RB RB 20 2316 S 84 St 488-0345-000 C-2, RB RB 21 2319-21 S 83 St 488-0345-000 C-2, RB RB 22 2312 S 83 St 488-0344-001 C-2, RB RB 23 2322-24 S 83 St 488-0344-001 C-2, RB RB 24 2321 S 82 St 488-0345-000 C-2, RB RB 25 2318-20 S 82 St 488-0342-000 C-2, RB RB 26 2317 S 81 St 488-0261-000 C-2, RB RB 27 2234 S 81 St 488-0261-000 C-2, RB RB 28 23 18 S 81 St 488-0261-000 C-2, RB RB 29 2237 S 80 St 477-0614-000 C-2, RB RB 30 2323 S 80 St 477-0614-000 C-2, RB RB 31 2240 S 80 St 477-0614-000 C-2, RB RB 32 2233 S 80 St 477-0614-000 C-2, RB RB 33 22240 S 79 St 477-0595-000 C-2, RB RB 34 2241 S 78 St 477-0595-000 C-2, RB RB 35 2236 S 78 St 477-0596-000 C-2, RB RB 36 2240 S 78 ST 477-0559-000 C-2, RB RB 37 7726 W Lincoln Ave 477-0556-000 C-2, RB RB 38 7718 W Lincoln Ave 477-0556-000 C-2, RB RB 39 2233-3 S 87 St 477-0556-000 C-2, RB RB 30 2233 S 77 St 477-0556-000 C-2, RB RB 31 2240 S 78 ST 477-0556-000 C-2, RB RB 32 2231 S 77 St 488-0025-000 C-2, RB RB 34 2241 S 78 St 477-0556-000 C-2, RB RB 35 2236 S 77 St 477-0550-000 C-2, RB RB 36 2236 S 77 St 477-0550-000 C-2, RB RB 37 7726 W Lincoln Ave 477-0550-000 C-2, RB RB 38 7718 W Lincoln Ave 477-0550-000 C-2, RB RB 44 2315 S 76 St 477-0640-000 C-2, RB RB 45 2255-57 S 76 St 477-0660-000 C-2, RB RB 46 2255-57 S 76 St 477-0660-000 C-2, RB RB 47 2255-57 S 76 St 477-0560-000 C-2, RB RB 48 2255-57 S 76 St 478-0020-000 C-2, RB RB 48 2255-57 S 76 St 476-0660-000 C-2, RB RB	6	9121-27 W Lincoln Ave	487-0091-000	C-2, RB	C-2
9 8727 W Lincoln Ave 487-0012-000 C-2, RB C-2 10 8723 W Lincoln Ave 487-0013-000 C-2, RB C-2 11 8717 W Lincoln Ave 487-0014-000 C-2, RB C-2 12 87** W Lincoln Ave 487-0017-001 C-2, RB C-2 13 2319 S 86 St 487-0023-003 C-2, RB RB 14 2317 S 85 St 487-0023-001 C-2, RB RB 15 8516 W Lincoln Ave 478-0493-001 C-2, RB RB 16 2316 S 85 St 487-0003-003 C-2, RB RB 17 8416-18 W Lincoln Ave 478-0493-001 C-2, RB RB 17 8416-18 W Lincoln Ave 478-0490-000 C-2, RB RB 19 2315 S 84 St 487-0004-001 C-2, RB RB 20 2316 S 84 St 488-0373-001 C-2, RB RB 21 2319-21 S 83 St 488-0352-000 C-2, RB RB 22 2312 S 83 St 488-0352-000 C-2, RB RB 23 2322-24 S 83 St 488-0352-000 C-2, RB RB 24 2321 S 82 St 488-0352-000 C-2, RB RB 25 2318-20 S 82 St 488-0327-000 C-2, RB RB 26 2317 S 81 St 488-0327-000 C-2, RB RB 27 2234 S 81 St 488-0327-000 C-2, RB RB 28 2318-20 S 82 St 488-0242-001 C-2, RB RB 29 2237 S 80 St 488-0242-001 C-2, RB RB 20 2316 S 81 St 488-0242-001 C-2, RB RB 21 2319-21 S 83 St 488-0242-001 C-2, RB RB 22 2312 S 83 St 488-0242-001 C-2, RB RB 23 2322-34 S 81 St 488-0240-000 C-2, RB RB 24 2321 S 81 St 488-0240-000 C-2, RB RB 25 2318-20 S 82 St 488-0240-000 C-2, RB RB 26 2317 S 81 St 488-0261-000 C-2, RB RB 27 2234 S 81 St 488-0261-000 C-2, RB RB 28 2316 S 81 St 488-0261-000 C-2, RB RB 29 2237 S 80 St 477-0610-000 C-2, RB RB 30 2323 S 80 St 477-0610-000 C-2, RB RB 31 2240 S 80 St 477-0690-000 C-2, RB RB 32 2223 S 79 St 477-0690-000 C-2, RB RB 33 2240 S 79 St 477-0590-000 C-2, RB RB 34 2241 S 78 St 477-0590-000 C-2, RB RB 35 2236 S 78 St 477-0590-000 C-2, RB RB 36 2240 S 79 St 477-0590-000 C-2, RB RB 37 7726 W Lincoln Ave 477-0550-000 C-2, RB RB 39 2233-S5 S 77 St 477-0550-000 C-2, RB RB 40 2315 S 76 St 478-0600-000 C-2, RB RB 41 2232 S 77 St 477-0560-000 C-2, RB RB 42 2316 S 77 St 477-0560-000 C-2, RB RB 43 2255-57 S 76 St 477-0600-000 C-2, RB RB 44 2315 S 76 St 478-0600-000 C-2, RB RB 44 2315 S 76 St 478-0600-000 C-2, RB RB 45 2256 S 76 St 476-0600-000 C-2, RB RB	7	9105 W Lincoln Ave	487-0088-001	C-2, RB	C-2
10 8723 W Lincoln Ave 487-0013-000 C-2, RB C-2 11 8717 W Lincoln Ave 487-0014-000 C-2, RB C-2 12 87** W Lincoln Ave 487-0017-001 C-2, RB C-2 13 2319 S 86 St 487-0023-003 C-2, RB RB 14 2317 S 85 St 487-0028-001 C-2, RB RB 15 8516 W Lincoln Ave 478-0493-001 C-2, RB RB 16 2316 S 85 St 487-003-003 C-2, RB RB 17 8416-18 W Lincoln Ave 478-0493-001 C-2, RB RB 17 8416-18 W Lincoln Ave 478-0493-000 C-2, RB C-2 18 2237-39 S 84 St 487-0004-000 C-2, RB RB 20 2316 S 84 St 487-0004-001 C-2, RB RB 21 2319-21 S 83 St 488-0352-000 C-2, RB RB 22 2312 S 83 St 488-0352-000 C-2, RB RB 23 2322-24 S 83 St 488-0345-000 C-2, RB RB 24 2321 S 82 St 488-0345-000 C-2, RB RB 25 2318-20 S 82 St 488-0345-000 C-2, RB RB 26 2317 S 81 St 488-0345-000 C-2, RB RB 27 2234 S 81 St 488-034001 C-2, RB RB 28 2316 S 81 St 488-0242-001 C-2, RB RB 29 2237 S 80 St 488-0242-001 C-2, RB RB 20 2316 S 84 St 488-0345-000 C-2, RB RB 21 2339-21 S 83 St 488-0345-000 C-2, RB RB 22 2318-20 S 82 St 488-0242-001 C-2, RB RB 23 2322-24 S 83 St 488-0242-001 C-2, RB RB 24 2321 S 83 St 488-0240-000 C-2, RB RB 25 2318-20 S 82 St 488-0240-000 C-2, RB RB 26 2317 S 81 St 488-0240-000 C-2, RB RB 27 2234 S 81 St 477-0614-000 C-2, RB RB 28 2316 S 81 St 488-0261-000 C-2, RB RB 30 2323 S 80 St 477-0610-000 C-2, RB RB 31 2240 S 80 St 477-0610-000 C-2, RB RB 32 2233 S 79 St 477-0610-000 C-2, RB RB 33 2240 S 79 St 477-06595-000 C-2, RB RB 34 2241 S 78 St 477-0595-000 C-2, RB RB 35 2236 S 78 St 477-0595-000 C-2, RB RB 36 2240 S 79 St 477-0595-000 C-2, RB RB 37 7726 W Lincoln Ave 477-0556-000 C-2, RB RB 39 2233-35 S 77 St 477-0556-000 C-2, RB RB 30 2233-35 S 77 St 477-0556-000 C-2, RB RB 31 7718 W Lincoln Ave 477-0556-000 C-2, RB RB 34 2241 S 78 St 477-0556-000 C-2, RB RB 35 2236 S 76 St 477-0550-000 C-2, RB RB 36 2240 S 79 St 477-0556-000 C-2, RB RB 37 7726 W Lincoln Ave 477-0556-000 C-2, RB RB 38 7718 W Lincoln Ave 477-0556-000 C-2, RB RB 39 2233-35 S 77 St 477-0560-000 C-2, RB RB 40 2317 S 77 St 488-0002-000 C-2, RB RB 41 2232 S 77 St 478-0000 C-2, RB RB 42 2236 S 76 St 478-00000 C-2	8	8733 W Lincoln Ave	487-0011-000	C-2, RB	C-2
11         8717 W Lincoln Ave         487-0014-000         C-2, RB         C-2           12         87** W Lincoln Ave         487-0017-001         C-2, RB         C-2           13         2319 S 86 St         487-0023-003         C-2, RB         RB           14         2317 S 85 St         487-0028-001         C-2, RB         RB           15         8516 W Lincoln Ave         478-0493-001         C-2, RB         RC           16         2316 S 85 St         487-0003-003         C-2, RB         RB           17         8416-18 W Lincoln Ave         478-0492-000         C-2, RB         C-2           18         2237-39 S 84 St         478-0492-000         C-2, RB         C-2           19         2315 S 84 St         487-0004-001         C-2, RB         RB           20         2316 S 84 St         488-0373-001         C-2, RB         RB           21         2319-21 S 83 St         488-0352-000         C-2, RB         RB           22         2312 S 83 St         488-0345-000         C-2, RB         RB           23         2322-24 S 83 St         488-0327-000         C-2, RB         RB           24         2321 S 82 St         488-0241-001         C-2, RB         RB <td>9</td> <td>8727 W Lincoln Ave</td> <td>487-0012-000</td> <td>C-2, RB</td> <td>C-2</td>	9	8727 W Lincoln Ave	487-0012-000	C-2, RB	C-2
12 87** W Lincoln Ave 487-0017-001 C-2, RB RB RB   13 2319 S 86 St 487-0023-003 C-2, RB RB   14 2317 S 85 St 487-0028-001 C-2, RB RB   15 8516 W Lincoln Ave 478-0493-001 C-2, RB RB   16 2316 S 85 St 487-0003-003 C-2, RB RB   17 8416-18 W Lincoln Ave 478-0490-000 C-2, RB C-2   18 2237-39 S 84 St 478-0492-000 C-2, RB C-2   19 2315 S 84 St 487-0004-001 C-2, RB RB   20 2316 S 84 St 487-0004-001 C-2, RB RB   20 2316 S 84 St 488-0373-001 C-2, RB RB   21 2319-21 S 83 St 488-0352-000 C-2, RB RB   22 2312 S 83 St 488-0345-000 C-2, RB RB   23 2322-24 S 83 St 488-0344-001 C-2, RB RB   24 2321 S 82 St 488-0344-001 C-2, RB RB   25 2318-20 S 82 St 488-0242-001 C-2, RB RB   26 2317 S 81 St 488-0242-001 C-2, RB RB   27 2234 S 81 St 488-0261-000 C-2, RB RB   28 2316 S 81 St 488-0261-000 C-2, RB RB   29 2237 S 80 St 477-0614-000 C-2, RB RB   29 2237 S 80 St 477-0614-000 C-2, RB RB   30 2323 S 80 St 477-0595-000 C-2, RB RB   31 2240 S 80 St 477-0595-000 C-2, RB RB   32 2233 S 79 St 477-0596-000 C-2, RB RB   33 2240 S 79 St 477-0576-000 C-2, RB RB   34 2241 S 78 St 477-0576-000 C-2, RB RB   35 2236 S 78 St 477-0579-001 C-2, RB RB   36 2240 S 78 ST 477-0576-000 C-2, RB RB   37 7726 W Lincoln Ave 477-0554-000 C-2, RB RB   38 7718 W Lincoln Ave 477-0553-000 C-2, RB RB   39 2233-35 S 77 St 477-0550-001 C-2, RB RB   40 22315 S 77 St 488-0025-000 C-2, RB RB   41 2232 S 77 St 488-0025-000 C-2, RB RB   42 2316 S 78 St 477-0550-001 C-2, RB RB   43 2255-57 S 76 St 477-0550-000 C-2, RB RB   44 2316 S 77 St 488-0025-000 C-2, RB RB   45 2256 S 76 St 476-0660-000 C-2, RB RB   46 2256 S 76 St 476-0660-000 C-2, RB RB   47 2256 S 76 St 476-0660-000 C-2, RB RB   48 2256 S 76 St 476-0660-000 C-2, RB RB   48 2256 S 76 St 476-0660-000 C-2, RB RB   48 2255-57 S 76 St 477-05000 C-2, RB RB   48 2255-57 S 76 St 477-05000 C-2, RB RB   48 2255-57 S 76 St 477-05000 C-2, RB RB   48 2255-57 S 76 St 477-05000 C-2, RB RB   48 2255-57 S 76 St 477-05000 C-2, RB RB   48 2255-57 S 76 St 477-05000 C-2, RB RB   48 2255-57 S 76 St 477-05000 C-2, RB RB   48 2255-57 S 76	10	8723 W Lincoln Ave	487-0013-000	C-2, RB	C-2
13	11	8717 W Lincoln Ave	487-0014-000	C-2, RB	C-2
14       2317 S 85 St       487-0028-001       C-2, RB       RB         15       8516 W Lincoln Ave       478-0493-001       C-2, RB       RC         16       2316 S 85 St       487-0003-003       C-2, RB       RB         17       8416-18 W Lincoln Ave       478-0490-000       C-2, RB       C-2         18       2237-39 S 84 St       478-0492-000       C-2, RB       C-2         19       2315 S 84 St       487-0004-001       C-2, RB       RB         20       2316 S 84 St       488-0352-000       C-2, RB       RB         21       2319-21 S 83 St       488-0345-000       C-2, RB       RB         22       2312 S 83 St       488-0345-000       C-2, RB       RB         23       2322-24 S 83 St       488-0344-001       C-2, RB       RB         24       2321 S 82 St       488-0327-000       C-2, RB       RB         25       2318-20 S 82 St       488-0261-000       C-2, RB       RB         26       2317 S 81 St       488-0218-000       C-2, RB       RB         27       2234 S 81 St       477-0614-000       C-2, RB       RB         28       2316 S 81 St       488-0218-000       C-2, RB       RB     <	12	87** W Lincoln Ave	487-0017-001	C-2, RB	C-2
15         8516 W Lincoln Ave         478-0493-001         C-2, RB         RB           16         2316 S 85 St         487-0003-003         C-2, RB         RB           17         8416-18 W Lincoln Ave         478-0490-000         C-2, RB         C-2           18         2237-39 S 84 St         478-0492-000         C-2, RB         C-2           19         2315 S 84 St         487-0004-001         C-2, RB         RB           20         2316 S 84 St         488-0373-001         C-2, RB         RB           21         2319-21 S 83 St         488-0352-000         C-2, RB         RB           21         2319-21 S 83 St         488-0345-000         C-2, RB         RB           23         2322-24 S 83 St         488-0344-001         C-2, RB         RB           23         2322-24 S 83 St         488-0344-001         C-2, RB         RB           24         2321 S 82 St         488-0341-000         C-2, RB         RB           25         2318-20 S 82 St         488-0241-000         C-2, RB         RB           26         2317 S 81 St         477-0614-000         C-2, RB         RB           27         2234 S 80 St         477-05900         C-2, RB         RB </td <td>13</td> <td>2319 S 86 St</td> <td>487-0023-003</td> <td>C-2, RB</td> <td>RB</td>	13	2319 S 86 St	487-0023-003	C-2, RB	RB
16       2316 S 85 St       487-0003-003       C-2, RB       RB         17       8416-18 W Lincoln Ave       478-0490-000       C-2, RB       C-2         18       2237-39 S 84 St       478-0492-000       C-2, RB       C-2         19       2315 S 84 St       487-0004-001       C-2, RB       RB         20       2316 S 84 St       488-0373-001       C-2, RB       RB         21       2319-21 S 83 St       488-0352-000       C-2, RB       RB         22       2312 S 83 St       488-0345-000       C-2, RB       RB         23       2322-24 S 83 St       488-0344-001       C-2, RB       RB         24       2321 S 82 St       488-0344-001       C-2, RB       RB         25       2318-20 S 82 St       488-0242-001       C-2, RB       RB         26       2317 S 81 St       488-0218-000       C-2, RB       RB         27       2234 S 81 St       488-0218-000       C-2, RB       RB         28       2316 S 81 St       477-0614-000       C-2, RB       RB         30       2323 S 80 St       477-0595-000       C-2, RB       RB         31       2240 S 79 St       477-0599-001       C-2, RB       RB	14	2317 S 85 St	487-0028-001	C-2, RB	RB
17       8416-18 W Lincoln Ave       478-0490-000       C-2, RB       C-2         18       2237-39 S 84 St       478-0492-000       C-2, RB       C-2         19       2315 S 84 St       487-0004-001       C-2, RB       RB         20       2316 S 84 St       488-0373-001       C-2, RB       RB         21       2319-21 S 83 St       488-0352-000       C-2, RB       RB         22       2312 S 83 St       488-0345-000       C-2, RB       RB         23       2322-24 S 83 St       488-0345-000       C-2, RB       RB         24       2321 S 82 St       488-0327-000       C-2, RB       RB         25       2318-20 S 82 St       488-0221-000       C-2, RB       RB         26       2317 S 81 St       488-0221-000       C-2, RB       RB         27       2234 S 81 St       477-0614-000       C-2, RB       RB         28       2316 S 81 St       477-0510-000       C-2, RB       RB         30       2323 S 80 St       477-0595-000       C-2, RB       RB         31       2240 S 80 St       477-0595-000       C-2, RB       RB         32       2233 S 79 St       477-0570-000       C-2, RB       RB	15	8516 W Lincoln Ave	478-0493-001	C-2, RB	RC
18       2237-39 S 84 St       478-0492-000       C-2, RB       C-2         19       2315 S 84 St       487-0004-001       C-2, RB       RB         20       2316 S 84 St       488-0373-001       C-2, RB       RB         21       2319-21 S 83 St       488-0352-000       C-2, RB       RB         22       2312 S 83 St       488-0345-000       C-2, RB       RB         23       2322-24 S 83 St       488-0344-001       C-2, RB       RB         24       2321 S 82 St       488-0327-000       C-2, RB       RB         25       2318-20 S 82 St       488-0327-000       C-2, RB       RB         26       2317 S 81 St       488-0242-001       C-2, RB       RB         27       2234 S 81 St       488-0261-000       C-2, RB       RB         28       2316 S 81 St       488-0218-000       C-2, RB       RB         29       2237 S 80 St       477-0614-000       C-2, RB       RB         30       2323 S 80 St       477-0595-000       C-2, RB       RB         31       2240 S 80 St       477-0595-000       C-2, RB       RB         32       2233 S 79 St       477-0579-001       C-2, RB       RB	16	2316 S 85 St	487-0003-003	C-2, RB	RB
18       2237-39 S 84 St       478-0492-000       C-2, RB       C-2         19       2315 S 84 St       487-0004-001       C-2, RB       RB         20       2316 S 84 St       488-0373-001       C-2, RB       RB         21       2319-21 S 83 St       488-0352-000       C-2, RB       RB         22       2312 S 83 St       488-0345-000       C-2, RB       RB         23       2322-24 S 83 St       488-0347-000       C-2, RB       RB         24       2321 S 82 St       488-0327-000       C-2, RB       RB         25       2318-20 S 82 St       488-0242-001       C-2, RB       RB         26       2317 S 81 St       488-0261-000       C-2, RB       RB         27       2234 S 81 St       488-0218-000       C-2, RB       RB         28       2316 S 81 St       488-0218-000       C-2, RB       RB         29       2237 S 80 St       477-0610-000       C-2, RB       RB         30       2323 S 80 St       477-0595-000       C-2, RB       RB         31       2240 S 80 St       477-0595-000       C-2, RB       RB         32       2233 S 79 St       477-0576-000       C-2, RB       RB	17	8416-18 W Lincoln Ave	478-0490-000	C-2, RB	C-2
20	18	2237-39 S 84 St	478-0492-000		C-2
21	19	2315 S 84 St	487-0004-001	C-2, RB	RB
22       2312 S 83 St       488-0345-000       C-2, RB       RB         23       2322-24 S 83 St       488-0344-001       C-2, RB       RB         24       2321 S 82 St       488-0327-000       C-2, RB       RB         25       2318-20 S 82 St       488-0242-001       C-2, RB       RB         26       2317 S 81 St       488-0242-000       C-2, RB       RB         27       2234 S 81 St       477-0614-000       C-2, RB       RB         28       2316 S 81 St       488-0218-000       C-2, RB       RB         29       2237 S 80 St       477-0610-000       C-2, RB       RB         30       2323 S 80 St       477-0836-000       C-2, RB       RB         31       2240 S 80 St       477-0595-000       C-2, RB       RB         32       2233 S 79 St       477-0591-000       C-2, RB       RB         33       2240 S 79 St       477-0579-001       C-2, RB       RB         34       2241 S 78 St       477-0557-000       C-2, RB       RB         35       2236 S 78 St       477-0556-000       C-2, RB       RB         36       2240 S 78 ST       477-0550-001       C-2, RB       RB <td< td=""><td>20</td><td>2316 S 84 St</td><td>488-0373-001</td><td>C-2, RB</td><td>RB</td></td<>	20	2316 S 84 St	488-0373-001	C-2, RB	RB
23       2322-24 S 83 St       488-0344-001       C-2, RB       RB         24       2321 S 82 St       488-0327-000       C-2, RB       RB         25       2318-20 S 82 St       488-0242-001       C-2, RB       RB         26       2317 S 81 St       488-0261-000       C-2, RB       RB         27       2234 S 81 St       477-0614-000       C-2, RB       RB         28       2316 S 81 St       488-0218-000       C-2, RB       RB         29       2237 S 80 St       477-0610-000       C-2, RB       RB         30       2323 S 80 St       477-0595-000       C-2, RB       RB         31       2240 S 80 St       477-0595-000       C-2, RB       RB         32       2233 S 79 St       477-0591-000       C-2, RB       RB         33       2240 S 79 St       477-0579-001       C-2, RB       RB         34       2241 S 78 St       477-0576-000       C-2, RB       RB         35       2236 S 78 St       477-0556-000       C-2, RB       RB         36       2240 S 77 St       477-0550-001       C-2, RB       RB         37       7726 W Lincoln Ave       477-0550-001       C-2, RB       RB	21	2319-21 S 83 St	488-0352-000	C-2, RB	RB
24       2321 S 82 St       488-0327-000       C-2, RB       RB         25       2318-20 S 82 St       488-0242-001       C-2, RB       RB         26       2317 S 81 St       488-0261-000       C-2, RB       RB         27       2234 S 81 St       477-0614-000       C-2, RB       RB         28       2316 S 81 St       488-0218-000       C-2, RB       RB         29       2237 S 80 St       477-0610-000       C-2, RB       RB         30       2323 S 80 St       477-0595-000       C-2, RB       RB         31       2240 S 80 St       477-0595-000       C-2, RB       RB         32       2233 S 79 St       477-0591-000       C-2, RB       RB         33       2240 S 79 St       477-0576-000       C-2, RB       RB         34       2241 S 78 St       477-0576-000       C-2, RB       RB         35       2236 S 78 St       477-0556-000       C-2, RB       RB         36       2240 S 78 ST       477-0554-000       C-2, RB       RB         37       7726 W Lincoln Ave       477-0550-001       C-2, RB       RB         39       2233-35 S 77 St       477-0550-001       C-2, RB       RB	22	2312 S 83 St	488-0345-000	C-2, RB	RB
25       2318-20 S 82 St       488-0242-001       C-2, RB       RB         26       2317 S 81 St       488-0261-000       C-2, RB       RB         27       2234 S 81 St       477-0614-000       C-2, RB       RB         28       2316 S 81 St       488-0218-000       C-2, RB       RB         29       2237 S 80 St       477-0610-000       C-2, RB       RB         30       2323 S 80 St       477-0836-000       C-2, RB       RB         31       2240 S 80 St       477-0595-000       C-2, RB       RB         32       2233 S 79 St       477-0591-000       C-2, RB       RB         33       2240 S 79 St       477-0579-001       C-2, RB       RB         34       2241 S 78 St       477-0576-000       C-2, RB       RB         35       2236 S 78 St       477-0557-000       C-2, RB       RB         36       2240 S 78 ST       477-0554-000       C-2, RB       RB         37       7726 W Lincoln Ave       477-0553-000       C-2, RB       RB         39       2233-35 S 77 St       477-0550-001       C-2, RB       RB         40       2317 S 77 St       488-0046-000       C-2, RB       RB	23	2322-24 S 83 St	488-0344-001	C-2, RB	RB
26       2317 S 81 St       488-0261-000       C-2, RB       RB         27       2234 S 81 St       477-0614-000       C-2, RB       RB         28       2316 S 81 St       488-0218-000       C-2, RB       RB         29       2237 S 80 St       477-0610-000       C-2, RB       RB         30       2323 S 80 St       477-0836-000       C-2, RB       RB         31       2240 S 80 St       477-0595-000       C-2, RB       RB         32       2233 S 79 St       477-0591-000       C-2, RB       RB         33       2240 S 79 St       477-0579-001       C-2, RB       RB         34       2241 S 78 St       477-0576-000       C-2, RB       RB         35       2236 S 78 St       477-0557-000       C-2, RB       RB         36       2240 S 78 ST       477-0556-000       C-2, RB       RB         37       7726 W Lincoln Ave       477-0554-000       C-2, RB       RB         38       7718 W Lincoln Ave       477-0550-001       C-2, RB       RB         40       2317 S 77 St       488-0046-000       C-2, RB       RB         41       2232 S 77 St       477-0540-000       C-2, RB       RB	24	2321 S 82 St	488-0327-000	C-2, RB	RB
27       2234 S 81 St       477-0614-000       C-2, RB       RB         28       2316 S 81 St       488-0218-000       C-2, RB       RB         29       2237 S 80 St       477-0610-000       C-2, RB       RB         30       2323 S 80 St       477-0836-000       C-2, RB       RB         31       2240 S 80 St       477-0595-000       C-2, RB       RB         32       2233 S 79 St       477-0591-000       C-2, RB       RB         33       2240 S 79 St       477-0579-001       C-2, RB       RB         34       2241 S 78 St       477-0576-000       C-2, RB       RB         35       2236 S 78 St       477-0557-000       C-2, RB       RB         36       2240 S 78 ST       477-0556-000       C-2, RB       RB         37       7726 W Lincoln Ave       477-0554-000       C-2, RB       RB         38       7718 W Lincoln Ave       477-0550-001       C-2, RB       RB         40       2317 S 77 St       488-0046-000       C-2, RB       RB         41       2232 S 77 St       477-0540-000       C-2, RB       RB         42       2316 S 77 St       488-0025-000       C-2, RB       RB	25	2318-20 S 82 St	488-0242-001	C-2, RB	RB
28       2316 S 81 St       488-0218-000       C-2, RB       RB         29       2237 S 80 St       477-0610-000       C-2, RB       RB         30       2323 S 80 St       477-0836-000       C-2, RB       RB         31       2240 S 80 St       477-0595-000       C-2, RB       RB         32       2233 S 79 St       477-0591-000       C-2, RB       RB         33       2240 S 79 St       477-0579-001       C-2, RB       RB         34       2241 S 78 St       477-0576-000       C-2, RB       RB         35       2236 S 78 St       477-0557-000       C-2, RB       RB         36       2240 S 78 ST       477-0556-000       C-2, RB       RB         37       7726 W Lincoln Ave       477-0554-000       C-2, RB       RB         38       7718 W Lincoln Ave       477-0553-000       C-2, RB       RB         39       2233-35 S 77 St       477-0550-001       C-2, RB       RB         40       2317 S 77 St       488-0046-000       C-2, RB       RB         41       2232 S 77 St       477-0540-000       C-2, RB       RB         42       2316 S 77 St       488-0025-000       C-2, RB       RB	26	2317 S 81 St	488-0261-000	C-2, RB	RB
29       2237 S 80 St       477-0610-000       C-2, RB       RB         30       2323 S 80 St       477-0836-000       C-2, RB       RB         31       2240 S 80 St       477-0595-000       C-2, RB       RB         32       2233 S 79 St       477-0591-000       C-2, RB       RB         33       2240 S 79 St       477-0579-001       C-2, RB       RB         34       2241 S 78 St       477-0576-000       C-2, RB       RB         35       2236 S 78 St       477-0557-000       C-2, RB       RB         36       2240 S 78 ST       477-0556-000       C-2, RB       RB         37       7726 W Lincoln Ave       477-0554-000       C-2, RB       RB         38       7718 W Lincoln Ave       477-0550-001       C-2, RB       RB         40       2317 S 77 St       488-0046-000       C-2, RB       RB         41       2232 S 77 St       477-0540-000       C-2, RB       RB         42       2316 S 77 St       488-0025-000       C-2, RB       RB         43       2255-57 S 76 St       477-0820-000       C-2, RB       RB         44       2315 S 76 St       476-0660-000       C-2, RB       RB <td>27</td> <td>2234 S 81 St</td> <td>477-0614-000</td> <td>C-2, RB</td> <td>RB</td>	27	2234 S 81 St	477-0614-000	C-2, RB	RB
30	28	2316 S 81 St	488-0218-000	C-2, RB	RB
31       2240 S 80 St       477-0595-000       C-2, RB       RB         32       2233 S 79 St       477-0591-000       C-2, RB       RB         33       2240 S 79 St       477-0579-001       C-2, RB       RB         34       2241 S 78 St       477-0576-000       C-2, RB       RB         35       2236 S 78 St       477-0557-000       C-2, RB       RB         36       2240 S 78 ST       477-0556-000       C-2, RB       RB         37       7726 W Lincoln Ave       477-0554-000       C-2, RB       RB         38       7718 W Lincoln Ave       477-0553-000       C-2, RB       RB         39       2233-35 S 77 St       477-0550-001       C-2, RB       RB         40       2317 S 77 St       488-0046-000       C-2, RB       RB         41       2232 S 77 St       477-0540-000       C-2, RB       RB         42       2316 S 77 St       488-0025-000       C-2, RB       RB         43       2255-57 S 76 St       477-0820-000       C-2, RB       RB         44       2315 S 76 St       488-0002-003       C-2, RB       RB         45       2256 S 76 St       476-0660-000       C-2, RB       RB <td>29</td> <td>2237 S 80 St</td> <td>477-0610-000</td> <td>C-2, RB</td> <td>RB</td>	29	2237 S 80 St	477-0610-000	C-2, RB	RB
32       2233 S 79 St       477-0591-000       C-2, RB       RB         33       2240 S 79 St       477-0579-001       C-2, RB       RB         34       2241 S 78 St       477-0576-000       C-2, RB       RB         35       2236 S 78 St       477-0557-000       C-2, RB       RB         36       2240 S 78 ST       477-0556-000       C-2, RB       RB         37       7726 W Lincoln Ave       477-0554-000       C-2, RB       RB         38       7718 W Lincoln Ave       477-0553-000       C-2, RB       RB         39       2233-35 S 77 St       477-0550-001       C-2, RB       RB         40       2317 S 77 St       488-0046-000       C-2, RB       RB         41       2232 S 77 St       477-0540-000       C-2, RB       RB         42       2316 S 77 St       488-0025-000       C-2, RB       RB         43       2255-57 S 76 St       477-0820-000       C-2, RB       RB         44       2315 S 76 St       488-0002-003       C-2, RB       RB         45       2256 S 76 St       476-0660-000       C-2, RB       RB	30	2323 S 80 St	477-0836-000	C-2, RB	RB
33	31	2240 S 80 St	477-0595-000	C-2, RB	RB
34       2241 S 78 St       477-0576-000       C-2, RB       RB         35       2236 S 78 St       477-0557-000       C-2, RB       RB         36       2240 S 78 ST       477-0556-000       C-2, RB       RB         37       7726 W Lincoln Ave       477-0554-000       C-2, RB       RB         38       7718 W Lincoln Ave       477-0553-000       C-2, RB       RB         39       2233-35 S 77 St       477-0550-001       C-2, RB       RB         40       2317 S 77 St       488-0046-000       C-2, RB       RB         41       2232 S 77 St       477-0540-000       C-2, RB       RB         42       2316 S 77 St       488-0025-000       C-2, RB       RB         43       2255-57 S 76 St       477-0820-000       C-2, RB       RB         44       2315 S 76 St       488-0002-003       C-2, RB       RB         44       2315 S 76 St       476-0660-000       C-2, RB       RB	32	2233 S 79 St	477-0591-000	C-2, RB	RB
35       2236 S 78 St       477-0557-000       C-2, RB       RB         36       2240 S 78 ST       477-0556-000       C-2, RB       RB         37       7726 W Lincoln Ave       477-0554-000       C-2, RB       RB         38       7718 W Lincoln Ave       477-0553-000       C-2, RB       RB         39       2233-35 S 77 St       477-0550-001       C-2, RB       RB         40       2317 S 77 St       488-0046-000       C-2, RB       RB         41       2232 S 77 St       477-0540-000       C-2, RB       RB         42       2316 S 77 St       488-0025-000       C-2, RB       RB         43       2255-57 S 76 St       477-0820-000       C-2, RB       RB         44       2315 S 76 St       488-0002-003       C-2, RB       C-2         45       2256 S 76 St       476-0660-000       C-2, RB       RB	33	2240 S 79 St	477-0579-001	C-2, RB	RB
36       2240 S 78 ST       477-0556-000       C-2, RB       RB         37       7726 W Lincoln Ave       477-0554-000       C-2, RB       RB         38       7718 W Lincoln Ave       477-0553-000       C-2, RB       RB         39       2233-35 S 77 St       477-0550-001       C-2, RB       RB         40       2317 S 77 St       488-0046-000       C-2, RB       RB         41       2232 S 77 St       477-0540-000       C-2, RB       RB         42       2316 S 77 St       488-0025-000       C-2, RB       RB         43       2255-57 S 76 St       477-0820-000       C-2, RB       RB         44       2315 S 76 St       488-0002-003       C-2, RB       C-2         45       2256 S 76 St       476-0660-000       C-2, RB       RB	34	2241 S 78 St	477-0576-000	C-2, RB	RB
37       7726 W Lincoln Ave       477-0554-000       C-2, RB       RB         38       7718 W Lincoln Ave       477-0553-000       C-2, RB       RB         39       2233-35 S 77 St       477-0550-001       C-2, RB       RB         40       2317 S 77 St       488-0046-000       C-2, RB       RB         41       2232 S 77 St       477-0540-000       C-2, RB       RB         42       2316 S 77 St       488-0025-000       C-2, RB       RB         43       2255-57 S 76 St       477-0820-000       C-2, RB       RB         44       2315 S 76 St       488-0002-003       C-2, RB       C-2         45       2256 S 76 St       476-0660-000       C-2, RB       RB	35	2236 S 78 St	477-0557-000	C-2, RB	RB
38       7718 W Lincoln Ave       477-0553-000       C-2, RB       RB         39       2233-35 S 77 St       477-0550-001       C-2, RB       RB         40       2317 S 77 St       488-0046-000       C-2, RB       RB         41       2232 S 77 St       477-0540-000       C-2, RB       RB         42       2316 S 77 St       488-0025-000       C-2, RB       RB         43       2255-57 S 76 St       477-0820-000       C-2, RB       RB         44       2315 S 76 St       488-0002-003       C-2, RB       C-2         45       2256 S 76 St       476-0660-000       C-2, RB       RB	36	2240 S 78 ST	477-0556-000	C-2, RB	RB
39	37	7726 W Lincoln Ave	477-0554-000	C-2, RB	RB
40       2317 S 77 St       488-0046-000       C-2, RB       RB         41       2232 S 77 St       477-0540-000       C-2, RB       RB         42       2316 S 77 St       488-0025-000       C-2, RB       RB         43       2255-57 S 76 St       477-0820-000       C-2, RB       RB         44       2315 S 76 St       488-0002-003       C-2, RB       C-2         45       2256 S 76 St       476-0660-000       C-2, RB       RB	38	7718 W Lincoln Ave	477-0553-000	C-2, RB	RB
41       2232 S 77 St       477-0540-000       C-2, RB       RB         42       2316 S 77 St       488-0025-000       C-2, RB       RB         43       2255-57 S 76 St       477-0820-000       C-2, RB       RB         44       2315 S 76 St       488-0002-003       C-2, RB       C-2         45       2256 S 76 St       476-0660-000       C-2, RB       RB	39	2233-35 S 77 St	477-0550-001	C-2, RB	RB
42       2316 S 77 St       488-0025-000       C-2, RB       RB         43       2255-57 S 76 St       477-0820-000       C-2, RB       RB         44       2315 S 76 St       488-0002-003       C-2, RB       C-2         45       2256 S 76 St       476-0660-000       C-2, RB       RB	40	2317 S 77 St	488-0046-000	C-2, RB	RB
43       2255-57 S 76 St       477-0820-000       C-2, RB       RB         44       2315 S 76 St       488-0002-003       C-2, RB       C-2         45       2256 S 76 St       476-0660-000       C-2, RB       RB	41	2232 S 77 St	477-0540-000	C-2, RB	RB
44 2315 S 76 St 488-0002-003 C-2, RB C-2 45 2256 S 76 St 476-0660-000 C-2, RB RB	42	2316 S 77 St	488-0025-000	C-2, RB	RB
45 2256 S 76 St 476-0660-000 C-2, RB RB	43	2255-57 S 76 St	477-0820-000	C-2, RB	RB
· ·	44	2315 S 76 St	488-0002-003	C-2, RB	C-2
46 7530 W Lincoln Ave 476-0659-000 C-2, RB C-2			476-0660-000		
	46	7530 W Lincoln Ave	476-0659-000	C-2, RB	C-2

Map ID	Address	Taxkey	<b>Existing Zoning</b>	Proposed Zoning
47	2316 S 76 St	489-0361-001	C-2, RB	RB
48	2257 S 75 St	476-0655-000	C-2, RB	RB
49	2321 S 75 St	489-0335-000	C-2, RB	RB
50	2318 S 75 St	489-0330-000	C-2, RB	RB
51	2319 S 74 St	489-0307-000	C-2, RB	RB
52	2318 S 74 St	489-0299-000	C-2, RB	RB
53	2323 S 73 St	489-0278-000	C-2, RB	RB
54	2318 S 73 St	489-0270-002	C-2, RB	RB
55	2319 S 72 St	489-0246-000	C-2, RB	RB
<b>50</b>	2307-2353 S 60 St & 6021-	490-0001-001	C-2, RB	RC
56	6023 W Lincoln Ave			
57	5923 W Lincoln Ave	491-0148-000	C-2, RB	C-2
58	5909 W Lincoln Ave	491-0147-000	C-2, RB	C-2
59	5330 W Lincoln Ave	474-0012-000	C-2	M-1
60	5318 W Lincoln Ave	474-0011-001	M-1, C-2	M-1
61	5300 W Lincoln Ave	474-0010-002	M-1, C-2	M-1
62	52** W Lincoln Ave	474-0010-005	C-2	M-1
63	5132-5202 W Lincoln Ave	474-0008-003	M-1, C-2	M-1
64	5000-16 W Lincoln Ave	474-0007-003	M-1, C-2	M-1

## Nathan Hale








# 59-6000 Block



## 51-5300 Block





Tuesday, October 18, 2022 7:00 p.m.

Erin L Beeman 2318 S 75 St West Allis, WI 53219

NOTICE IS HEREBY GIVEN that the Common Council of the City of West Allis will conduct a public hearing on Tuesday October 18, 2022, at 7:00 P.M., or soon thereafter in the Common Council Chambers of West Allis City Hall, 7525 W. Greenfield Avenue, West Allis, Wisconsin on the:

Ordinance to amend section 19.01, the Official West Allis Zoning Map, for certain properties along the W. Lincoln Ave. corridor in alignment with the 2040 Comprehensive Plan.

Additional project information, comments or questions or concerns can be addressed by emailing planning@westalliswi.gov or calling 414-302-8460.

You may express your opinion in writing to the <u>clerk@westalliswi.gov</u>, prior to the meeting, or in person at the public hearing at the above date, time and location.

Dated at West Allis, Wisconsin, this September 16 City Clerk PUBLISH: September 23, 2022 and September 30, 2022 O-2022-0145

### NONDISCRIMINATION STATEMENT

The City of West Allis does not discriminate against individuals on the basis of race, color, religion, age, marital or veterans' status, sex, national origin, disability or any other legally protected status in the admission or access to, or treatment or employment in, its services, programs or activities.

#### AMERICANS WITH DISABILITIES ACT NOTICE

Upon reasonable notice, the City will furnish appropriate auxiliary aids and services, when necessary, to afford individuals with disabilities an equal opportunity to participate in and enjoy benefits of a service, program or activity provided by the City.

## LIMITED ENGLISH PROFICIENCY STATEMENT



September 16, 2022

RE: Ordinance to amend section 19.01, the Official West Allis Zoning Map, for certain properties along the W. Lincoln Ave. corridor in alignment with the 2040 Comprehensive Plan

Dear property owner,

This letter is an invitation to attend the public hearing regarding rezoning properties along the Lincoln Ave corridor. Your property has been identified as a potential candidate for rezoning by the City of West Allis Common Council.

Most proposed rezonings will change a property's zoning from "split" (ex: C-2 commercial and RB residential) to the most appropriate district of the two. Properties directly along Lincoln Ave will typically be adjusted to solely a commercial district while properties that are not directly along Lincoln Ave will typically be adjusted to a residential-only district.

The proposed zoning changes are intended to:

- 1. Eliminate split zoning (where a single property is in multiple zoning districts) to avoid confusion
- 2. Align the corridor's zoning with the 2040 Comprehensive Plan and Future Land Use Map
- 3. Encourage more organized and consistent development
- 4. Guide future development towards the City's vision of a vibrant, active, commercial and residential mixed-use corridor

## What this means for you

Zoning districts determine what uses are allowed and how a given property can be built upon. In most cases, rezoned properties will be unaffected. If rezoned, any existing uses will be allowed to continue to operate. Rezoning may impact what a property can be used for in the future and how new structures on the property can be built.

#### **Public Meeting Information**

**Location:** City Hall, 7525 W. Greenfield Ave.

Date: Tuesday, October 18

**Time:** 7:00 pm

If you have questions, please contact the Planning & Zoning office at <u>planning@westalliswi.gov</u>, or by calling Steve Schaer at (414) 302-8466 or Zac Roder at (414) 302-8465.

Steven J. Schaer, AICP

Manager, Planning & Zoning Office


City of West Allis


## **Lincoln Ave Corridor Rezonings**

	LIIICOIII A	C Communic	ixczoiiiig.	•
Map ID	Address	Taxkey	<b>Existing Zoning</b>	Proposed Zoning
1	11601 W Lincoln Ave - 2606-10 S 117 St	483-9999-002	RA-1, RA-3, RC	RC
2	9333 W Lincoln Ave	486-0012-001	RA-3, RC	C-2
3	2213 S 93 St	479-0775-000	C-2, RB	RB
4	2214 S 93 St	479-0802-000	C-2, RB	RB
5	2215 S 92 St	479-0796-000	C-2, RB	RB
6	9121-27 W Lincoln Ave	487-0091-000	C-2, RB	C-2
7	9105 W Lincoln Ave	487-0088-001	C-2, RB	C-2
8	8733 W Lincoln Ave	487-0011-000	C-2, RB	C-2
9	8727 W Lincoln Ave	487-0012-000	C-2, RB	C-2
10	8723 W Lincoln Ave	487-0013-000	C-2, RB	C-2
11	8717 W Lincoln Ave	487-0014-000	C-2, RB	C-2
12	87** W Lincoln Ave	487-0017-001	C-2, RB	C-2
13	2319 S 86 St	487-0023-003	C-2, RB	RB
14	2317 S 85 St	487-0028-001	C-2, RB	RB
15	8516 W Lincoln Ave	478-0493-001	C-2, RB	RC
16	2316 S 85 St	487-0003-003	C-2, RB	RB
17	8416-18 W Lincoln Ave	478-0490-000	C-2, RB	C-2
18	2237-39 S 84 St	478-0492-000	C-2, RB	C-2
19	2315 S 84 St	487-0004-001	C-2, RB	RB
20	2316 S 84 St	488-0373-001	C-2, RB	RB
21	2319-21 S 83 St	488-0352-000	C-2, RB	RB
22	2312 S 83 St	488-0345-000	C-2, RB	RB
23	2322-24 S 83 St	488-0344-001	C-2, RB	RB
24	2321 S 82 St	488-0327-000	C-2, RB	RB
25	2318-20 S 82 St	488-0242-001	C-2, RB	RB
26	2317 S 81 St	488-0261-000	C-2, RB	RB
27	2234 S 81 St	477-0614-000	C-2, RB	RB
28	2316 S 81 St	488-0218-000	C-2, RB	RB
29	2237 S 80 St	477-0610-000	C-2, RB	RB
30	2323 S 80 St	477-0836-000	C-2, RB	RB
31	2240 S 80 St	477-0595-000	C-2, RB	RB
32	2233 S 79 St	477-0591-000	C-2, RB	RB
33	2240 S 79 St	477-0579-001	C-2, RB	RB
34	2241 S 78 St	477-0576-000	C-2, RB	RB
35	2236 S 78 St	477-0557-000	C-2, RB	RB
36	2240 S 78 ST	477-0556-000	C-2, RB	RB
37	7726 W Lincoln Ave	477-0554-000	C-2, RB	RB
38	7718 W Lincoln Ave	477-0553-000	C-2, RB	RB
39	2233-35 S 77 St	477-0550-001	C-2, RB	RB
40	2317 S 77 St	488-0046-000	C-2, RB	RB
41	2232 S 77 St	477-0540-000	C-2, RB	RB
42	2316 S 77 St	488-0025-000	C-2, RB	RB
43	2255-57 S 76 St	477-0820-000	C-2, RB	RB
44	2315 S 76 St	488-0002-003	C-2, RB	C-2
45	2256 S 76 St	476-0660-000	C-2, RB	RB
46	7530 W Lincoln Ave	476-0659-000	C-2, RB	C-2

Map ID	Address	Taxkey	<b>Existing Zoning</b>	Proposed Zoning
47	2316 S 76 St	489-0361-001	C-2, RB	RB
48	2257 S 75 St	476-0655-000	C-2, RB	RB
49	2321 S 75 St	489-0335-000	C-2, RB	RB
50	2318 S 75 St	489-0330-000	C-2, RB	RB
51	2319 S 74 St	489-0307-000	C-2, RB	RB
52	2318 S 74 St	489-0299-000	C-2, RB	RB
53	2323 S 73 St	489-0278-000	C-2, RB	RB
54	2318 S 73 St	489-0270-002	C-2, RB	RB
55	2319 S 72 St	489-0246-000	C-2, RB	RB
<b>50</b>	2307-2353 S 60 St & 6021-	490-0001-001	C-2, RB	RC
56	6023 W Lincoln Ave			
57	5923 W Lincoln Ave	491-0148-000	C-2, RB	C-2
58	5909 W Lincoln Ave	491-0147-000	C-2, RB	C-2
59	5330 W Lincoln Ave	474-0012-000	C-2	M-1
60	5318 W Lincoln Ave	474-0011-001	M-1, C-2	M-1
61	5300 W Lincoln Ave	474-0010-002	M-1, C-2	M-1
62	52** W Lincoln Ave	474-0010-005	C-2	M-1
63	5132-5202 W Lincoln Ave	474-0008-003	M-1, C-2	M-1
64	5000-16 W Lincoln Ave	474-0007-003	M-1, C-2	M-1

## Nathan Hale








# 59-6000 Block



## 51-5300 Block





Tuesday, October 18, 2022 7:00 p.m.

Pamela A Stardy 2319 S 74 St West Allis, WI 53219

NOTICE IS HEREBY GIVEN that the Common Council of the City of West Allis will conduct a public hearing on Tuesday October 18, 2022, at 7:00 P.M., or soon thereafter in the Common Council Chambers of West Allis City Hall, 7525 W. Greenfield Avenue, West Allis, Wisconsin on the:

Ordinance to amend section 19.01, the Official West Allis Zoning Map, for certain properties along the W. Lincoln Ave. corridor in alignment with the 2040 Comprehensive Plan.

Additional project information, comments or questions or concerns can be addressed by emailing planning@westalliswi.gov or calling 414-302-8460.

You may express your opinion in writing to the <u>clerk@westalliswi.gov</u>, prior to the meeting, or in person at the public hearing at the above date, time and location.

Dated at West Allis, Wisconsin, this September 16 City Clerk PUBLISH: September 23, 2022 and September 30, 2022 O-2022-0145

#### NONDISCRIMINATION STATEMENT

The City of West Allis does not discriminate against individuals on the basis of race, color, religion, age, marital or veterans' status, sex, national origin, disability or any other legally protected status in the admission or access to, or treatment or employment in, its services, programs or activities.

#### AMERICANS WITH DISABILITIES ACT NOTICE

Upon reasonable notice, the City will furnish appropriate auxiliary aids and services, when necessary, to afford individuals with disabilities an equal opportunity to participate in and enjoy benefits of a service, program or activity provided by the City.

## LIMITED ENGLISH PROFICIENCY STATEMENT



September 16, 2022

RE: Ordinance to amend section 19.01, the Official West Allis Zoning Map, for certain properties along the W. Lincoln Ave. corridor in alignment with the 2040 Comprehensive Plan

Dear property owner,

This letter is an invitation to attend the public hearing regarding rezoning properties along the Lincoln Ave corridor. Your property has been identified as a potential candidate for rezoning by the City of West Allis Common Council.

Most proposed rezonings will change a property's zoning from "split" (ex: C-2 commercial and RB residential) to the most appropriate district of the two. Properties directly along Lincoln Ave will typically be adjusted to solely a commercial district while properties that are not directly along Lincoln Ave will typically be adjusted to a residential-only district.

The proposed zoning changes are intended to:

- 1. Eliminate split zoning (where a single property is in multiple zoning districts) to avoid confusion
- 2. Align the corridor's zoning with the 2040 Comprehensive Plan and Future Land Use Map
- 3. Encourage more organized and consistent development
- 4. Guide future development towards the City's vision of a vibrant, active, commercial and residential mixed-use corridor

## What this means for you

Zoning districts determine what uses are allowed and how a given property can be built upon. In most cases, rezoned properties will be unaffected. If rezoned, any existing uses will be allowed to continue to operate. Rezoning may impact what a property can be used for in the future and how new structures on the property can be built.

#### **Public Meeting Information**

**Location:** City Hall, 7525 W. Greenfield Ave.

**Date:** Tuesday, October 18

**Time:** 7:00 pm

If you have questions, please contact the Planning & Zoning office at <a href="mailto:planning@westalliswi.gov">planning@westalliswi.gov</a>, or by calling Steve Schaer at (414) 302-8466 or Zac Roder at (414) 302-8465.

Steven J. Schaer, AICP

Manager, Planning & Zoning Office


City of West Allis


## **Lincoln Ave Corridor Rezonings**


	LIIICOIII A	C Communic	ixczoiiiig.	•
Map ID	Address	Taxkey	<b>Existing Zoning</b>	Proposed Zoning
1	11601 W Lincoln Ave - 2606-10 S 117 St	483-9999-002	RA-1, RA-3, RC	RC
2	9333 W Lincoln Ave	486-0012-001	RA-3, RC	C-2
3	2213 S 93 St	479-0775-000	C-2, RB	RB
4	2214 S 93 St	479-0802-000	C-2, RB	RB
5	2215 S 92 St	479-0796-000	C-2, RB	RB
6	9121-27 W Lincoln Ave	487-0091-000	C-2, RB	C-2
7	9105 W Lincoln Ave	487-0088-001	C-2, RB	C-2
8	8733 W Lincoln Ave	487-0011-000	C-2, RB	C-2
9	8727 W Lincoln Ave	487-0012-000	C-2, RB	C-2
10	8723 W Lincoln Ave	487-0013-000	C-2, RB	C-2
11	8717 W Lincoln Ave	487-0014-000	C-2, RB	C-2
12	87** W Lincoln Ave	487-0017-001	C-2, RB	C-2
13	2319 S 86 St	487-0023-003	C-2, RB	RB
14	2317 S 85 St	487-0028-001	C-2, RB	RB
15	8516 W Lincoln Ave	478-0493-001	C-2, RB	RC
16	2316 S 85 St	487-0003-003	C-2, RB	RB
17	8416-18 W Lincoln Ave	478-0490-000	C-2, RB	C-2
18	2237-39 S 84 St	478-0492-000	C-2, RB	C-2
19	2315 S 84 St	487-0004-001	C-2, RB	RB
20	2316 S 84 St	488-0373-001	C-2, RB	RB
21	2319-21 S 83 St	488-0352-000	C-2, RB	RB
22	2312 S 83 St	488-0345-000	C-2, RB	RB
23	2322-24 S 83 St	488-0344-001	C-2, RB	RB
24	2321 S 82 St	488-0327-000	C-2, RB	RB
25	2318-20 S 82 St	488-0242-001	C-2, RB	RB
26	2317 S 81 St	488-0261-000	C-2, RB	RB
27	2234 S 81 St	477-0614-000	C-2, RB	RB
28	2316 S 81 St	488-0218-000	C-2, RB	RB
29	2237 S 80 St	477-0610-000	C-2, RB	RB
30	2323 S 80 St	477-0836-000	C-2, RB	RB
31	2240 S 80 St	477-0595-000	C-2, RB	RB
32	2233 S 79 St	477-0591-000	C-2, RB	RB
33	2240 S 79 St	477-0579-001	C-2, RB	RB
34	2241 S 78 St	477-0576-000	C-2, RB	RB
35	2236 S 78 St	477-0557-000	C-2, RB	RB
36	2240 S 78 ST	477-0556-000	C-2, RB	RB
37	7726 W Lincoln Ave	477-0554-000	C-2, RB	RB
38	7718 W Lincoln Ave	477-0553-000	C-2, RB	RB
39	2233-35 S 77 St	477-0550-001	C-2, RB	RB
40	2317 S 77 St	488-0046-000	C-2, RB	RB
41	2232 S 77 St	477-0540-000	C-2, RB	RB
42	2316 S 77 St	488-0025-000	C-2, RB	RB
43	2255-57 S 76 St	477-0820-000	C-2, RB	RB
44	2315 S 76 St	488-0002-003	C-2, RB	C-2
45	2256 S 76 St	476-0660-000	C-2, RB	RB
46	7530 W Lincoln Ave	476-0659-000	C-2, RB	C-2

Map ID	Address	Taxkey	<b>Existing Zoning</b>	Proposed Zoning
47	2316 S 76 St	489-0361-001	C-2, RB	RB
48	2257 S 75 St	476-0655-000	C-2, RB	RB
49	2321 S 75 St	489-0335-000	C-2, RB	RB
50	2318 S 75 St	489-0330-000	C-2, RB	RB
51	2319 S 74 St	489-0307-000	C-2, RB	RB
52	2318 S 74 St	489-0299-000	C-2, RB	RB
53	2323 S 73 St	489-0278-000	C-2, RB	RB
54	2318 S 73 St	489-0270-002	C-2, RB	RB
55	2319 S 72 St	489-0246-000	C-2, RB	RB
<b>50</b>	2307-2353 S 60 St & 6021-	490-0001-001	C-2, RB	RC
56	6023 W Lincoln Ave			
57	5923 W Lincoln Ave	491-0148-000	C-2, RB	C-2
58	5909 W Lincoln Ave	491-0147-000	C-2, RB	C-2
59	5330 W Lincoln Ave	474-0012-000	C-2	M-1
60	5318 W Lincoln Ave	474-0011-001	M-1, C-2	M-1
61	5300 W Lincoln Ave	474-0010-002	M-1, C-2	M-1
62	52** W Lincoln Ave	474-0010-005	C-2	M-1
63	5132-5202 W Lincoln Ave	474-0008-003	M-1, C-2	M-1
64	5000-16 W Lincoln Ave	474-0007-003	M-1, C-2	M-1

## Nathan Hale








## 59-6000 Block



## 51-5300 Block





Tuesday, October 18, 2022 7:00 p.m.

Burkard Barbara A Trust 3750 S Massachusetts Ave Milwaukee, WI 53220

NOTICE IS HEREBY GIVEN that the Common Council of the City of West Allis will conduct a public hearing on Tuesday October 18, 2022, at 7:00 P.M., or soon thereafter in the Common Council Chambers of West Allis City Hall, 7525 W. Greenfield Avenue, West Allis, Wisconsin on the:

Ordinance to amend section 19.01, the Official West Allis Zoning Map, for certain properties along the W. Lincoln Ave. corridor in alignment with the 2040 Comprehensive Plan.

Additional project information, comments or questions or concerns can be addressed by emailing planning@westalliswi.gov or calling 414-302-8460.

You may express your opinion in writing to the <u>clerk@westalliswi.gov</u>, prior to the meeting, or in person at the public hearing at the above date, time and location.

Dated at West Allis, Wisconsin, this September 16 City Clerk PUBLISH: September 23, 2022 and September 30, 2022 O-2022-0145

#### NONDISCRIMINATION STATEMENT

The City of West Allis does not discriminate against individuals on the basis of race, color, religion, age, marital or veterans' status, sex, national origin, disability or any other legally protected status in the admission or access to, or treatment or employment in, its services, programs or activities.

#### AMERICANS WITH DISABILITIES ACT NOTICE

Upon reasonable notice, the City will furnish appropriate auxiliary aids and services, when necessary, to afford individuals with disabilities an equal opportunity to participate in and enjoy benefits of a service, program or activity provided by the City.

## LIMITED ENGLISH PROFICIENCY STATEMENT



RE: Ordinance to amend section 19.01, the Official West Allis Zoning Map, for certain properties along the W. Lincoln Ave. corridor in alignment with the 2040 Comprehensive Plan

Dear property owner,

This letter is an invitation to attend the public hearing regarding rezoning properties along the Lincoln Ave corridor. Your property has been identified as a potential candidate for rezoning by the City of West Allis Common Council.

Most proposed rezonings will change a property's zoning from "split" (ex: C-2 commercial and RB residential) to the most appropriate district of the two. Properties directly along Lincoln Ave will typically be adjusted to solely a commercial district while properties that are not directly along Lincoln Ave will typically be adjusted to a residential-only district.

The proposed zoning changes are intended to:

- 1. Eliminate split zoning (where a single property is in multiple zoning districts) to avoid confusion
- 2. Align the corridor's zoning with the 2040 Comprehensive Plan and Future Land Use Map
- 3. Encourage more organized and consistent development
- 4. Guide future development towards the City's vision of a vibrant, active, commercial and residential mixed-use corridor

#### What this means for you

Zoning districts determine what uses are allowed and how a given property can be built upon. In most cases, rezoned properties will be unaffected. If rezoned, any existing uses will be allowed to continue to operate. Rezoning may impact what a property can be used for in the future and how new structures on the property can be built.

#### **Public Meeting Information**

**Location:** City Hall, 7525 W. Greenfield Ave.

**Date:** Tuesday, October 18

**Time:** 7:00 pm

If you have questions, please contact the Planning & Zoning office at <u>planning@westalliswi.gov</u>, or by calling Steve Schaer at (414) 302-8466 or Zac Roder at (414) 302-8465.

Steven J. Schaer, AICP


Manager, Planning & Zoning Office


# **Lincoln Ave Corridor Rezonings**


11601 W Lincoln Ave - 2606-10 S 117 St	Map ID	Address	Taxkey	Existing Zoning	
2005-105 T17 ST 2 9333 W Lincoln Ave 486-0012-001 RA-3, RC C-2 3 2213 S 93 St 479-0775-000 C-2, RB RB 4 2214 S 93 St 479-0802-000 C-2, RB RB 5 2215 S 92 St 479-096-000 C-2, RB RB 6 9121-27 W Lincoln Ave 487-0091-000 C-2, RB C-2 7 9105 W Lincoln Ave 487-0091-000 C-2, RB C-2 8 8733 W Lincoln Ave 487-0011-000 C-2, RB C-2 9 8727 W Lincoln Ave 487-0012-000 C-2, RB C-2 10 8723 W Lincoln Ave 487-0013-000 C-2, RB C-2 11 8717 W Lincoln Ave 487-0013-000 C-2, RB C-2 12 87** W Lincoln Ave 487-0017-001 C-2, RB C-2 13 2319 S 86 St 487-0023-003 C-2, RB RB 14 2317 S 85 St 487-0023-003 C-2, RB RB 15 8516 W Lincoln Ave 478-0493-001 C-2, RB RB 16 2316 S 85 St 487-003-003 C-2, RB RB 17 8416-18 W Lincoln Ave 478-0490-000 C-2, RB RB 18 2237-39 S 84 St 478-0492-000 C-2, RB RB 20 2316 S 84 St 487-0024-000 C-2, RB RB 21 2319-21 S 83 St 488-0352-000 C-2, RB RB 22 2312 S 83 St 488-0352-000 C-2, RB RB 23 2322-24 S 83 St 488-0352-000 C-2, RB RB 24 2321 S 82 St 488-0327-000 C-2, RB RB 25 2318-20 S 82 St 488-0345-000 C-2, RB RB 26 2317 S 81 St 488-0344-001 C-2, RB RB 27 2234 S 81 St 488-034-000 C-2, RB RB 28 2316 S 81 St 488-034-000 C-2, RB RB 29 2237 S 80 St 488-034-000 C-2, RB RB 20 2316 S 84 St 488-034-000 C-2, RB RB 21 2319-21 S 83 St 488-034-000 C-2, RB RB 24 2321 S 82 St 488-0327-000 C-2, RB RB 25 2318-20 S 82 St 488-0327-000 C-2, RB RB 26 2317 S 81 St 488-034-000 C-2, RB RB 27 2234 S 81 St 488-034-000 C-2, RB RB 28 236 S 81 St 488-034-000 C-2, RB RB 29 2237 S 80 St 477-0614-000 C-2, RB RB 30 2232 S 80 St 477-0636-000 C-2, RB RB 31 2240 S 80 St 477-0595-000 C-2, RB RB 32 2233 S 79 St 477-0556-000 C-2, RB RB 33 2240 S 78 St 477-0556-000 C-2, RB RB 34 2241 S 78 St 477-0556-000 C-2, RB RB 35 2236 S 76 St 477-0550-001 C-2, RB RB 36 2240 S 78 ST 477-0550-001 C-2, RB RB 37 7726 W Lincoln Ave 477-0550-000 C-2, RB RB 38 7718 W Lincoln Ave 477-0550-000 C-2, RB RB 39 2233-35 S 77 St 477-0550-000 C-2, RB RB 31 2240 S 78 St 477-0550-000 C-2, RB RB 31 2240 S 76 St 477-0550-000 C-2, RB RB 31 2255-57 S 76 St 477-0560-000 C-2, RB RB 34 2255-57 S 76 St	1	11601 W Lincoln Ave -	183 0000 003		PC
3	ı	2606-10 S 117 St	403-9999-002	NA-1, NA-3, NO	NO
4         2214 S 93 St         479-0802-000         C-2, RB         RB           5         2215 S 92 St         479-0796-000         C-2, RB         C-2           6         9121-27 W Lincoln Ave         487-0091-000         C-2, RB         C-2           7         9105 W Lincoln Ave         487-0011-000         C-2, RB         C-2           8         8733 W Lincoln Ave         487-0012-000         C-2, RB         C-2           9         8727 W Lincoln Ave         487-0013-000         C-2, RB         C-2           10         8723 W Lincoln Ave         487-0013-000         C-2, RB         C-2           11         8717 W Lincoln Ave         487-0014-000         C-2, RB         C-2           12         87** W Lincoln Ave         487-0023-003         C-2, RB         C-2           13         2319 S 86 St         487-0028-001         C-2, RB         RB           14         2317 S 85 St         487-0028-001         C-2, RB         RB           15         8516 W Lincoln Ave         478-0493-001         C-2, RB         RB           17         8416-18 W Lincoln Ave         478-0492-000         C-2, RB         RB           17         8416-18 W Lincoln Ave         478-0492-000		9333 W Lincoln Ave	486-0012-001	RA-3, RC	C-2
5         2215 S 92 St         479-0796-000         C-2, RB         RB           6         9121-27 W Lincoln Ave         487-0091-000         C-2, RB         C-2           7         9105 W Lincoln Ave         487-0010-000         C-2, RB         C-2           8         8733 W Lincoln Ave         487-0011-000         C-2, RB         C-2           9         8727 W Lincoln Ave         487-0013-000         C-2, RB         C-2           10         8723 W Lincoln Ave         487-0014-000         C-2, RB         C-2           11         8717 W Lincoln Ave         487-0014-000         C-2, RB         C-2           12         87** W Lincoln Ave         487-0023-003         C-2, RB         C-2           13         2319 S 86 St         487-0028-001         C-2, RB         RB           14         2317 S 85 St         487-0028-001         C-2, RB         RB           15         8516 W Lincoln Ave         478-0493-001         C-2, RB         RC           16         2316 S 85 St         487-0003-003         C-2, RB         RB           17         8416-18 W Lincoln Ave         478-0490-000         C-2, RB         C-2           18         22315 S 84 St         487-0001-000         C-2, RB	3	2213 S 93 St	479-0775-000	C-2, RB	RB
6 9121-27 W Lincoln Ave 487-0091-000 C-2, RB C-2 7 9105 W Lincoln Ave 487-0088-001 C-2, RB C-2 8 8733 W Lincoln Ave 487-0011-000 C-2, RB C-2 9 8727 W Lincoln Ave 487-0012-000 C-2, RB C-2 10 8723 W Lincoln Ave 487-0013-000 C-2, RB C-2 11 8717 W Lincoln Ave 487-0013-000 C-2, RB C-2 12 87** W Lincoln Ave 487-0017-001 C-2, RB C-2 13 2319 S 86 St 487-0023-003 C-2, RB RB 14 2317 S 85 St 487-0023-003 C-2, RB RB 15 8516 W Lincoln Ave 478-0493-001 C-2, RB RB 16 2316 S 85 St 487-003-003 C-2, RB RB 17 8416-18 W Lincoln Ave 478-0493-001 C-2, RB RB 17 8416-18 W Lincoln Ave 478-0490-000 C-2, RB RB 18 2237-39 S 84 St 478-0492-000 C-2, RB RB 20 2316 S 84 St 488-0373-001 C-2, RB RB 21 2319-21 S 83 St 488-0345-000 C-2, RB RB 22 2312 S 83 St 488-0345-000 C-2, RB RB 23 2322-24 S 83 St 488-0345-000 C-2, RB RB 24 2321 S 82 St 488-0344-001 C-2, RB RB 25 2318-20 S 82 St 488-0344-001 C-2, RB RB 26 2317 S 81 St 488-0241-000 C-2, RB RB 27 2234 S 81 St 488-0261-000 C-2, RB RB 28 2316 S 81 St 488-0261-000 C-2, RB RB 29 2237 S 80 St 477-0614-000 C-2, RB RB 29 2237 S 80 St 477-0636-000 C-2, RB RB 30 2323 S 80 St 477-0836-000 C-2, RB RB 31 2240 S 80 St 477-0836-000 C-2, RB RB 32 2233 S 79 St 477-0595-000 C-2, RB RB 33 2240 S 79 St 477-0595-000 C-2, RB RB 34 2241 S 78 St 477-0595-000 C-2, RB RB 35 2236 S 78 St 477-0595-000 C-2, RB RB 36 2240 S 79 St 477-0595-000 C-2, RB RB 37 7726 W Lincoln Ave 477-0554-000 C-2, RB RB 38 7718 W Lincoln Ave 477-0554-000 C-2, RB RB 39 2233 S S 77 St 477-0554-000 C-2, RB RB 40 2315 S 75 St 477-0540-000 C-2, RB RB 41 2232 S 77 St 477-0540-000 C-2, RB RB 42 2316 S 77 St 488-0025-000 C-2, RB RB 43 2255-57 S 76 St 477-0600-000 C-2, RB RB 44 2315 S 76 St 477-0600-000 C-2, RB RB 45 2256 S 76 St 477-0600-000 C-2, RB RB 46 2315 S 76 St 477-0600-000 C-2, RB RB 47 2236 S 77 St 477-0600-000 C-2, RB RB 48 2255-57 S 76 St 477-0600-000 C-2, RB RB 48 2255-57 S 76 St 477-0600-000 C-2, RB RB		2214 S 93 St	479-0802-000	C-2, RB	RB
7 9105 W Lincoln Ave 487-0088-001 C-2, RB C-2 8 8733 W Lincoln Ave 487-0011-000 C-2, RB C-2 9 8727 W Lincoln Ave 487-0013-000 C-2, RB C-2 10 8723 W Lincoln Ave 487-0013-000 C-2, RB C-2 11 8717 W Lincoln Ave 487-0013-000 C-2, RB C-2 12 87** W Lincoln Ave 487-0014-000 C-2, RB C-2 13 2319 S 86 St 487-0023-003 C-2, RB RB 14 2317 S 85 St 487-0028-001 C-2, RB RB 15 8516 W Lincoln Ave 478-0493-001 C-2, RB RB 16 2316 S 85 St 487-00208-001 C-2, RB RB 17 8416-18 W Lincoln Ave 478-0490-000 C-2, RB RB 18 2237-39 S 84 St 487-0004-001 C-2, RB RB 19 2315 S 84 St 487-0004-001 C-2, RB RB 20 2316 S 84 St 488-0373-001 C-2, RB RB 21 2319-21 S 83 St 488-0352-000 C-2, RB RB 22 2312 S 83 St 488-0352-000 C-2, RB RB 23 2322-24 S 83 St 488-0344-001 C-2, RB RB 24 2321 S 82 St 488-0344-001 C-2, RB RB 25 2318-20 S 82 St 488-0344-001 C-2, RB RB 26 2317 S 81 St 488-0344-001 C-2, RB RB 27 2234 S 81 St 488-0344-001 C-2, RB RB 28 23 2322-24 S 83 St 488-03404-001 C-2, RB RB 29 2312 S 82 St 488-0342-000 C-2, RB RB 20 2316 S 82 St 488-03404-001 C-2, RB RB 21 2319-21 S 83 St 488-0240-001 C-2, RB RB 22 2312 S 83 St 488-0344-001 C-2, RB RB 23 2322-24 S 83 St 488-0344-001 C-2, RB RB 24 2321 S 82 St 488-0344-001 C-2, RB RB 25 2318-20 S 82 St 488-0240-001 C-2, RB RB 26 2317 S 81 St 488-0240-001 C-2, RB RB 27 2234 S 81 St 488-0240-000 C-2, RB RB 28 2316 S 81 St 488-0240-000 C-2, RB RB 30 2323 S 80 St 477-0614-000 C-2, RB RB 31 2240 S 80 St 477-0595-000 C-2, RB RB 32 2233 S 80 St 477-0595-000 C-2, RB RB 33 2240 S 79 St 477-0595-000 C-2, RB RB 34 2241 S 78 St 477-0557-000 C-2, RB RB 35 2236 S 78 St 477-0557-000 C-2, RB RB 36 2240 S 78 ST 477-0556-000 C-2, RB RB 37 7726 W Lincoln Ave 477-0553-000 C-2, RB RB 38 7718 W Lincoln Ave 477-0550-000 C-2, RB RB 39 2233 S 80 St 477-0550-000 C-2, RB RB 40 2315 S 76 St 476-0660-000 C-2, RB RB 41 2232 S 77 St 488-0025-000 C-2, RB RB 42 2316 S 77 St 488-0025-000 C-2, RB RB 43 2255-57 S 76 St 476-0660-000 C-2, RB RB 44 2315 S 76 St 476-0660-000 C-2, RB RB	5	2215 S 92 St	479-0796-000	C-2, RB	RB
8 8733 W Lincoln Ave 487-0011-000 C-2, RB C-2 9 8727 W Lincoln Ave 487-0012-000 C-2, RB C-2 10 8723 W Lincoln Ave 487-0013-000 C-2, RB C-2 11 8717 W Lincoln Ave 487-0014-000 C-2, RB C-2 12 87** W Lincoln Ave 487-0014-001 C-2, RB C-2 13 2319 S 86 St 487-0028-003 C-2, RB RB 14 2317 S 85 St 487-0028-001 C-2, RB RB 15 8516 W Lincoln Ave 478-0493-001 C-2, RB RB 16 2316 S 85 St 487-0028-001 C-2, RB RB 17 8416-18 W Lincoln Ave 478-0493-001 C-2, RB RB 18 2237-39 S 84 St 487-0003-003 C-2, RB RB 19 2315 S 84 St 487-0004-000 C-2, RB C-2 19 2315 S 84 St 488-0492-000 C-2, RB RB 20 2316 S 84 St 488-0345-000 C-2, RB RB 21 2319-21 S 83 St 488-0345-000 C-2, RB RB 22 2312 S 83 St 488-0344-001 C-2, RB RB 23 2322-24 S 83 St 488-0344-001 C-2, RB RB 24 2321 S 82 St 488-0342-000 C-2, RB RB 25 2318-20 S 82 St 488-0342-000 C-2, RB RB 26 2317 S 81 St 488-0261-000 C-2, RB RB 27 2234 S 81 St 488-0261-000 C-2, RB RB 28 23 18 S 81 St 488-0261-000 C-2, RB RB 29 2237 S 80 St 477-0614-000 C-2, RB RB 30 2323 S 80 St 477-0614-000 C-2, RB RB 31 2240 S 80 St 477-0614-000 C-2, RB RB 32 2233 S 80 St 477-0614-000 C-2, RB RB 33 2220 S 82 St 488-0261-000 C-2, RB RB 34 2240 S 79 St 477-0595-000 C-2, RB RB 35 2233 S 79 St 477-0595-000 C-2, RB RB 36 2240 S 78 ST 477-0576-000 C-2, RB RB 37 7726 W Lincoln Ave 477-0556-000 C-2, RB RB 38 7718 W Lincoln Ave 477-0556-000 C-2, RB RB 39 2233-3 S 87 St 477-0556-000 C-2, RB RB 40 2317 S 77 St 488-0025-000 C-2, RB RB 41 2232 S 77 St 477-0550-000 C-2, RB RB 42 2231 S 77 St 488-0025-000 C-2, RB RB 43 2255-57 S 76 St 477-0550-000 C-2, RB RB 44 2315 S 76 St 477-0550-000 C-2, RB RB 45 2256 S 76 St 477-0560-000 C-2, RB RB 46 2255-57 S 76 St 477-0550-000 C-2, RB RB 47 2236 S 77 St 477-0550-000 C-2, RB RB 48 2255-57 S 76 St 477-0560-000 C-2, RB RB 48 2255-57 S 76 St 477-0560-000 C-2, RB RB 48 2255-57 S 76 St 477-0560-000 C-2, RB RB 49 2255-57 S 76 St 477-0560-000 C-2, RB RB 40 2316 S 77 St 488-0025-000 C-2, RB RB 41 2232 S 77 St 477-0560-000 C-2, RB RB 42 2316 S 77 St 488-0025-000 C-2, RB RB 43 2255-57 S 76 St 477-0560-000	6	9121-27 W Lincoln Ave	487-0091-000	C-2, RB	C-2
9 8727 W Lincoln Ave 487-0012-000 C-2, RB C-2 10 8723 W Lincoln Ave 487-0013-000 C-2, RB C-2 11 8717 W Lincoln Ave 487-0014-000 C-2, RB C-2 12 87** W Lincoln Ave 487-0017-001 C-2, RB C-2 13 2319 S 86 St 487-0023-003 C-2, RB RB 14 2317 S 85 St 487-0023-001 C-2, RB RB 15 8516 W Lincoln Ave 478-0493-001 C-2, RB RB 16 2316 S 85 St 487-0003-003 C-2, RB RB 17 8416-18 W Lincoln Ave 478-0493-001 C-2, RB RB 17 8416-18 W Lincoln Ave 478-0490-000 C-2, RB RB 19 2315 S 84 St 487-0004-001 C-2, RB RB 20 2316 S 84 St 488-0373-001 C-2, RB RB 21 2319-21 S 83 St 488-0352-000 C-2, RB RB 22 2312 S 83 St 488-0352-000 C-2, RB RB 23 2322-24 S 83 St 488-0352-000 C-2, RB RB 24 2321 S 82 St 488-0352-000 C-2, RB RB 25 2318-20 S 82 St 488-0327-000 C-2, RB RB 26 2317 S 81 St 488-0327-000 C-2, RB RB 27 2234 S 81 St 488-0327-000 C-2, RB RB 28 2318-20 S 82 St 488-0242-001 C-2, RB RB 29 2237 S 80 St 488-0242-001 C-2, RB RB 20 2316 S 81 St 488-0242-001 C-2, RB RB 21 2319-21 S 83 St 488-0242-001 C-2, RB RB 22 2312 S 83 St 488-0242-001 C-2, RB RB 23 2322-34 S 81 St 488-0240-000 C-2, RB RB 24 2321 S 81 St 488-0240-000 C-2, RB RB 25 2318-20 S 82 St 488-0240-000 C-2, RB RB 26 2317 S 81 St 488-0261-000 C-2, RB RB 27 2234 S 81 St 488-0261-000 C-2, RB RB 28 2316 S 81 St 488-0261-000 C-2, RB RB 29 2237 S 80 St 477-0610-000 C-2, RB RB 30 2323 S 80 St 477-0610-000 C-2, RB RB 31 2240 S 80 St 477-0690-000 C-2, RB RB 32 2223 S 79 St 477-0690-000 C-2, RB RB 33 2240 S 79 St 477-0590-000 C-2, RB RB 34 2241 S 78 St 477-0590-000 C-2, RB RB 35 2236 S 78 St 477-0590-000 C-2, RB RB 36 2240 S 79 St 477-0590-000 C-2, RB RB 37 7726 W Lincoln Ave 477-0550-000 C-2, RB RB 39 2233-S5 S 77 St 477-0550-000 C-2, RB RB 40 2315 S 76 St 478-0600-000 C-2, RB RB 41 2232 S 77 St 477-0560-000 C-2, RB RB 42 2316 S 77 St 477-0560-000 C-2, RB RB 43 2255-57 S 76 St 477-0600-000 C-2, RB RB 44 2315 S 76 St 478-0600-000 C-2, RB RB 44 2315 S 76 St 478-0600-000 C-2, RB RB 45 2256 S 76 St 476-0600-000 C-2, RB RB	7	9105 W Lincoln Ave	487-0088-001	C-2, RB	C-2
10 8723 W Lincoln Ave 487-0013-000 C-2, RB C-2 11 8717 W Lincoln Ave 487-0014-000 C-2, RB C-2 12 87** W Lincoln Ave 487-0017-001 C-2, RB C-2 13 2319 S 86 St 487-0023-003 C-2, RB RB 14 2317 S 85 St 487-0028-001 C-2, RB RB 15 8516 W Lincoln Ave 478-0493-001 C-2, RB RB 16 2316 S 85 St 487-003-003 C-2, RB RB 17 8416-18 W Lincoln Ave 478-0493-001 C-2, RB RB 17 8416-18 W Lincoln Ave 478-0493-000 C-2, RB C-2 18 2237-39 S 84 St 487-0004-000 C-2, RB RB 20 2316 S 84 St 487-0004-001 C-2, RB RB 21 2319-21 S 83 St 488-0352-000 C-2, RB RB 22 2312 S 83 St 488-0352-000 C-2, RB RB 23 2322-24 S 83 St 488-0345-000 C-2, RB RB 24 2321 S 82 St 488-0345-000 C-2, RB RB 25 2318-20 S 82 St 488-0345-000 C-2, RB RB 26 2317 S 81 St 488-0345-000 C-2, RB RB 27 2234 S 81 St 488-034001 C-2, RB RB 28 2316 S 81 St 488-0242-001 C-2, RB RB 29 2237 S 80 St 488-0242-001 C-2, RB RB 20 2316 S 84 St 488-0345-000 C-2, RB RB 21 2339-21 S 83 St 488-0345-000 C-2, RB RB 22 2318-20 S 82 St 488-0242-001 C-2, RB RB 23 2322-24 S 83 St 488-0242-001 C-2, RB RB 24 2321 S 81 St 488-0240-000 C-2, RB RB 25 2318-20 S 82 St 488-0240-000 C-2, RB RB 26 2317 S 81 St 488-0240-000 C-2, RB RB 27 2234 S 81 St 477-0614-000 C-2, RB RB 28 2316 S 81 St 477-0614-000 C-2, RB RB 30 2323 S 80 St 477-0610-000 C-2, RB RB 31 2240 S 80 St 477-0610-000 C-2, RB RB 32 2233 S 79 St 477-0610-000 C-2, RB RB 33 2240 S 79 St 477-06595-000 C-2, RB RB 34 2241 S 78 St 477-0595-000 C-2, RB RB 35 2236 S 78 St 477-0595-000 C-2, RB RB 36 2240 S 79 St 477-0595-000 C-2, RB RB 37 7726 W Lincoln Ave 477-0556-000 C-2, RB RB 38 7718 W Lincoln Ave 477-0556-000 C-2, RB RB 39 2233-35 S 77 St 477-0556-000 C-2, RB RB 40 2317 S 77 St 488-0046-000 C-2, RB RB 41 2232 S 77 St 477-0550-000 C-2, RB RB 42 2316 S 77 St 477-0550-000 C-2, RB RB 43 2255-57 S 76 St 477-06000 C-2, RB RB 44 2315 S 76 St 476-0660-000 C-2, RB RB 44 2315 S 76 St 476-0660-000 C-2, RB RB 44 2315 S 76 St 476-0660-000 C-2, RB RB	8	8733 W Lincoln Ave	487-0011-000	C-2, RB	C-2
11         8717 W Lincoln Ave         487-0014-000         C-2, RB         C-2           12         87** W Lincoln Ave         487-0017-001         C-2, RB         C-2           13         2319 S 86 St         487-0023-003         C-2, RB         RB           14         2317 S 85 St         487-0028-001         C-2, RB         RB           15         8516 W Lincoln Ave         478-0493-001         C-2, RB         RC           16         2316 S 85 St         487-0003-003         C-2, RB         RB           17         8416-18 W Lincoln Ave         478-0492-000         C-2, RB         C-2           18         2237-39 S 84 St         478-0492-000         C-2, RB         C-2           19         2315 S 84 St         487-0004-001         C-2, RB         RB           20         2316 S 84 St         488-0373-001         C-2, RB         RB           21         2319-21 S 83 St         488-0352-000         C-2, RB         RB           22         2312 S 83 St         488-0345-000         C-2, RB         RB           23         2322-24 S 83 St         488-0327-000         C-2, RB         RB           24         2321 S 82 St         488-0241-001         C-2, RB         RB <td>9</td> <td>8727 W Lincoln Ave</td> <td>487-0012-000</td> <td>C-2, RB</td> <td>C-2</td>	9	8727 W Lincoln Ave	487-0012-000	C-2, RB	C-2
12 87** W Lincoln Ave 487-0017-001 C-2, RB RB RB   13 2319 S 86 St 487-0023-003 C-2, RB RB   14 2317 S 85 St 487-0028-001 C-2, RB RB   15 8516 W Lincoln Ave 478-0493-001 C-2, RB RB   16 2316 S 85 St 487-0003-003 C-2, RB RB   17 8416-18 W Lincoln Ave 478-0490-000 C-2, RB C-2   18 2237-39 S 84 St 478-0492-000 C-2, RB C-2   19 2315 S 84 St 487-0004-001 C-2, RB RB   20 2316 S 84 St 487-0004-001 C-2, RB RB   20 2316 S 84 St 488-0373-001 C-2, RB RB   21 2319-21 S 83 St 488-0352-000 C-2, RB RB   22 2312 S 83 St 488-0345-000 C-2, RB RB   23 2322-24 S 83 St 488-0344-001 C-2, RB RB   24 2321 S 82 St 488-0344-001 C-2, RB RB   25 2318-20 S 82 St 488-0242-001 C-2, RB RB   26 2317 S 81 St 488-0242-001 C-2, RB RB   27 2234 S 81 St 488-0261-000 C-2, RB RB   28 2316 S 81 St 488-0261-000 C-2, RB RB   29 2237 S 80 St 477-0614-000 C-2, RB RB   29 2237 S 80 St 477-0614-000 C-2, RB RB   30 2323 S 80 St 477-0595-000 C-2, RB RB   31 2240 S 80 St 477-0595-000 C-2, RB RB   32 2233 S 79 St 477-0596-000 C-2, RB RB   33 2240 S 79 St 477-0596-000 C-2, RB RB   34 2241 S 78 St 477-0576-000 C-2, RB RB   35 2236 S 78 St 477-0576-000 C-2, RB RB   36 2240 S 78 ST 477-0576-000 C-2, RB RB   37 7726 W Lincoln Ave 477-0554-000 C-2, RB RB   38 7718 W Lincoln Ave 477-0553-000 C-2, RB RB   39 2233-35 S 77 St 477-0550-001 C-2, RB RB   40 22315 S 77 St 488-0025-000 C-2, RB RB   41 2232 S 77 St 488-0025-000 C-2, RB RB   42 2316 S 78 St 477-0550-001 C-2, RB RB   43 2255-57 S 76 St 477-0550-000 C-2, RB RB   44 2316 S 77 St 488-0025-000 C-2, RB RB   45 2256 S 76 St 476-0660-000 C-2, RB RB   46 2256 S 76 St 476-0660-000 C-2, RB RB   47 2256 S 76 St 476-0660-000 C-2, RB RB   48 2256 S 76 St 476-0660-000 C-2, RB RB   48 2256 S 76 St 476-0660-000 C-2, RB RB   48 2255-57 S 76 St 477-05000 C-2, RB RB   48 2255-57 S 76 St 477-05000 C-2, RB RB   48 2255-57 S 76 St 477-05000 C-2, RB RB   48 2255-57 S 76 St 477-05000 C-2, RB RB   48 2255-57 S 76 St 477-05000 C-2, RB RB   48 2255-57 S 76 St 477-05000 C-2, RB RB   48 2255-57 S 76 St 477-05000 C-2, RB RB   48 2255-57 S 76	10	8723 W Lincoln Ave	487-0013-000	C-2, RB	C-2
13	11	8717 W Lincoln Ave	487-0014-000	C-2, RB	C-2
14       2317 S 85 St       487-0028-001       C-2, RB       RB         15       8516 W Lincoln Ave       478-0493-001       C-2, RB       RC         16       2316 S 85 St       487-0003-003       C-2, RB       RB         17       8416-18 W Lincoln Ave       478-0490-000       C-2, RB       C-2         18       2237-39 S 84 St       478-0492-000       C-2, RB       C-2         19       2315 S 84 St       487-0004-001       C-2, RB       RB         20       2316 S 84 St       488-0352-000       C-2, RB       RB         21       2319-21 S 83 St       488-0345-000       C-2, RB       RB         22       2312 S 83 St       488-0345-000       C-2, RB       RB         23       2322-24 S 83 St       488-0344-001       C-2, RB       RB         24       2321 S 82 St       488-0327-000       C-2, RB       RB         25       2318-20 S 82 St       488-0261-000       C-2, RB       RB         26       2317 S 81 St       488-0261-000       C-2, RB       RB         27       2234 S 81 St       477-0614-000       C-2, RB       RB         28       2316 S 81 St       488-0218-000       C-2, RB       RB     <	12	87** W Lincoln Ave	487-0017-001	C-2, RB	C-2
15         8516 W Lincoln Ave         478-0493-001         C-2, RB         RB           16         2316 S 85 St         487-0003-003         C-2, RB         RB           17         8416-18 W Lincoln Ave         478-0490-000         C-2, RB         C-2           18         2237-39 S 84 St         478-0492-000         C-2, RB         C-2           19         2315 S 84 St         487-0004-001         C-2, RB         RB           20         2316 S 84 St         488-0373-001         C-2, RB         RB           21         2319-21 S 83 St         488-0352-000         C-2, RB         RB           21         2319-21 S 83 St         488-0345-000         C-2, RB         RB           23         2322-24 S 83 St         488-0344-001         C-2, RB         RB           23         2322-24 S 83 St         488-0344-001         C-2, RB         RB           24         2321 S 82 St         488-0341-000         C-2, RB         RB           25         2318-20 S 82 St         488-0241-000         C-2, RB         RB           26         2317 S 81 St         477-0614-000         C-2, RB         RB           27         2234 S 80 St         477-05900         C-2, RB         RB </td <td>13</td> <td>2319 S 86 St</td> <td>487-0023-003</td> <td>C-2, RB</td> <td>RB</td>	13	2319 S 86 St	487-0023-003	C-2, RB	RB
16       2316 S 85 St       487-0003-003       C-2, RB       RB         17       8416-18 W Lincoln Ave       478-0490-000       C-2, RB       C-2         18       2237-39 S 84 St       478-0492-000       C-2, RB       C-2         19       2315 S 84 St       487-0004-001       C-2, RB       RB         20       2316 S 84 St       488-0373-001       C-2, RB       RB         21       2319-21 S 83 St       488-0352-000       C-2, RB       RB         22       2312 S 83 St       488-0345-000       C-2, RB       RB         23       2322-24 S 83 St       488-0344-001       C-2, RB       RB         24       2321 S 82 St       488-0344-001       C-2, RB       RB         25       2318-20 S 82 St       488-0242-001       C-2, RB       RB         26       2317 S 81 St       488-0218-000       C-2, RB       RB         27       2234 S 81 St       488-0218-000       C-2, RB       RB         28       2316 S 81 St       477-0614-000       C-2, RB       RB         30       2323 S 80 St       477-0595-000       C-2, RB       RB         31       2240 S 79 St       477-0599-001       C-2, RB       RB	14	2317 S 85 St	487-0028-001	C-2, RB	RB
17       8416-18 W Lincoln Ave       478-0490-000       C-2, RB       C-2         18       2237-39 S 84 St       478-0492-000       C-2, RB       C-2         19       2315 S 84 St       487-0004-001       C-2, RB       RB         20       2316 S 84 St       488-0373-001       C-2, RB       RB         21       2319-21 S 83 St       488-0352-000       C-2, RB       RB         22       2312 S 83 St       488-0345-000       C-2, RB       RB         23       2322-24 S 83 St       488-0345-000       C-2, RB       RB         24       2321 S 82 St       488-0327-000       C-2, RB       RB         25       2318-20 S 82 St       488-0221-000       C-2, RB       RB         26       2317 S 81 St       488-0221-000       C-2, RB       RB         27       2234 S 81 St       477-0614-000       C-2, RB       RB         28       2316 S 81 St       477-0510-000       C-2, RB       RB         30       2323 S 80 St       477-0595-000       C-2, RB       RB         31       2240 S 80 St       477-0595-000       C-2, RB       RB         32       2233 S 79 St       477-0570-000       C-2, RB       RB	15	8516 W Lincoln Ave	478-0493-001	C-2, RB	RC
18       2237-39 S 84 St       478-0492-000       C-2, RB       C-2         19       2315 S 84 St       487-0004-001       C-2, RB       RB         20       2316 S 84 St       488-0373-001       C-2, RB       RB         21       2319-21 S 83 St       488-0352-000       C-2, RB       RB         22       2312 S 83 St       488-0345-000       C-2, RB       RB         23       2322-24 S 83 St       488-0344-001       C-2, RB       RB         24       2321 S 82 St       488-0327-000       C-2, RB       RB         25       2318-20 S 82 St       488-0327-000       C-2, RB       RB         26       2317 S 81 St       488-0242-001       C-2, RB       RB         27       2234 S 81 St       488-0261-000       C-2, RB       RB         28       2316 S 81 St       488-0218-000       C-2, RB       RB         29       2237 S 80 St       477-0614-000       C-2, RB       RB         30       2323 S 80 St       477-0595-000       C-2, RB       RB         31       2240 S 80 St       477-0595-000       C-2, RB       RB         32       2233 S 79 St       477-0579-001       C-2, RB       RB	16	2316 S 85 St	487-0003-003	C-2, RB	RB
18       2237-39 S 84 St       478-0492-000       C-2, RB       C-2         19       2315 S 84 St       487-0004-001       C-2, RB       RB         20       2316 S 84 St       488-0373-001       C-2, RB       RB         21       2319-21 S 83 St       488-0352-000       C-2, RB       RB         22       2312 S 83 St       488-0345-000       C-2, RB       RB         23       2322-24 S 83 St       488-0347-000       C-2, RB       RB         24       2321 S 82 St       488-0327-000       C-2, RB       RB         25       2318-20 S 82 St       488-0242-001       C-2, RB       RB         26       2317 S 81 St       488-0261-000       C-2, RB       RB         27       2234 S 81 St       488-0218-000       C-2, RB       RB         28       2316 S 81 St       488-0218-000       C-2, RB       RB         29       2237 S 80 St       477-0610-000       C-2, RB       RB         30       2323 S 80 St       477-0595-000       C-2, RB       RB         31       2240 S 80 St       477-0595-000       C-2, RB       RB         32       2233 S 79 St       477-0576-000       C-2, RB       RB	17	8416-18 W Lincoln Ave	478-0490-000	C-2, RB	C-2
20	18	2237-39 S 84 St	478-0492-000		C-2
21	19	2315 S 84 St	487-0004-001	C-2, RB	RB
22       2312 S 83 St       488-0345-000       C-2, RB       RB         23       2322-24 S 83 St       488-0344-001       C-2, RB       RB         24       2321 S 82 St       488-0327-000       C-2, RB       RB         25       2318-20 S 82 St       488-0242-001       C-2, RB       RB         26       2317 S 81 St       488-0242-000       C-2, RB       RB         27       2234 S 81 St       477-0614-000       C-2, RB       RB         28       2316 S 81 St       488-0218-000       C-2, RB       RB         29       2237 S 80 St       477-0610-000       C-2, RB       RB         30       2323 S 80 St       477-0836-000       C-2, RB       RB         31       2240 S 80 St       477-0595-000       C-2, RB       RB         32       2233 S 79 St       477-0591-000       C-2, RB       RB         33       2240 S 79 St       477-0579-001       C-2, RB       RB         34       2241 S 78 St       477-0576-000       C-2, RB       RB         35       2236 S 78 St       477-0557-000       C-2, RB       RB         36       2240 S 78 ST       477-0550-001       C-2, RB       RB <td< td=""><td>20</td><td>2316 S 84 St</td><td>488-0373-001</td><td>C-2, RB</td><td>RB</td></td<>	20	2316 S 84 St	488-0373-001	C-2, RB	RB
23       2322-24 S 83 St       488-0344-001       C-2, RB       RB         24       2321 S 82 St       488-0327-000       C-2, RB       RB         25       2318-20 S 82 St       488-0242-001       C-2, RB       RB         26       2317 S 81 St       488-0261-000       C-2, RB       RB         27       2234 S 81 St       477-0614-000       C-2, RB       RB         28       2316 S 81 St       488-0218-000       C-2, RB       RB         29       2237 S 80 St       477-0610-000       C-2, RB       RB         30       2323 S 80 St       477-0595-000       C-2, RB       RB         31       2240 S 80 St       477-0595-000       C-2, RB       RB         32       2233 S 79 St       477-0591-000       C-2, RB       RB         33       2240 S 79 St       477-0579-001       C-2, RB       RB         34       2241 S 78 St       477-0576-000       C-2, RB       RB         35       2236 S 78 St       477-0556-000       C-2, RB       RB         36       2240 S 77 St       477-0550-001       C-2, RB       RB         37       7726 W Lincoln Ave       477-0550-001       C-2, RB       RB	21	2319-21 S 83 St	488-0352-000	C-2, RB	RB
24       2321 S 82 St       488-0327-000       C-2, RB       RB         25       2318-20 S 82 St       488-0242-001       C-2, RB       RB         26       2317 S 81 St       488-0261-000       C-2, RB       RB         27       2234 S 81 St       477-0614-000       C-2, RB       RB         28       2316 S 81 St       488-0218-000       C-2, RB       RB         29       2237 S 80 St       477-0610-000       C-2, RB       RB         30       2323 S 80 St       477-0595-000       C-2, RB       RB         31       2240 S 80 St       477-0595-000       C-2, RB       RB         32       2233 S 79 St       477-0591-000       C-2, RB       RB         33       2240 S 79 St       477-0576-000       C-2, RB       RB         34       2241 S 78 St       477-0576-000       C-2, RB       RB         35       2236 S 78 St       477-0556-000       C-2, RB       RB         36       2240 S 78 ST       477-0554-000       C-2, RB       RB         37       7726 W Lincoln Ave       477-0550-001       C-2, RB       RB         39       2233-35 S 77 St       477-0550-001       C-2, RB       RB	22	2312 S 83 St	488-0345-000	C-2, RB	RB
25       2318-20 S 82 St       488-0242-001       C-2, RB       RB         26       2317 S 81 St       488-0261-000       C-2, RB       RB         27       2234 S 81 St       477-0614-000       C-2, RB       RB         28       2316 S 81 St       488-0218-000       C-2, RB       RB         29       2237 S 80 St       477-0610-000       C-2, RB       RB         30       2323 S 80 St       477-0836-000       C-2, RB       RB         31       2240 S 80 St       477-0595-000       C-2, RB       RB         32       2233 S 79 St       477-0591-000       C-2, RB       RB         33       2240 S 79 St       477-0579-001       C-2, RB       RB         34       2241 S 78 St       477-0576-000       C-2, RB       RB         35       2236 S 78 St       477-0557-000       C-2, RB       RB         36       2240 S 78 ST       477-0554-000       C-2, RB       RB         37       7726 W Lincoln Ave       477-0553-000       C-2, RB       RB         39       2233-35 S 77 St       477-0550-001       C-2, RB       RB         40       2317 S 77 St       488-0046-000       C-2, RB       RB	23	2322-24 S 83 St	488-0344-001	C-2, RB	RB
26       2317 S 81 St       488-0261-000       C-2, RB       RB         27       2234 S 81 St       477-0614-000       C-2, RB       RB         28       2316 S 81 St       488-0218-000       C-2, RB       RB         29       2237 S 80 St       477-0610-000       C-2, RB       RB         30       2323 S 80 St       477-0836-000       C-2, RB       RB         31       2240 S 80 St       477-0595-000       C-2, RB       RB         32       2233 S 79 St       477-0591-000       C-2, RB       RB         33       2240 S 79 St       477-0579-001       C-2, RB       RB         34       2241 S 78 St       477-0576-000       C-2, RB       RB         35       2236 S 78 St       477-0557-000       C-2, RB       RB         36       2240 S 78 ST       477-0556-000       C-2, RB       RB         37       7726 W Lincoln Ave       477-0554-000       C-2, RB       RB         38       7718 W Lincoln Ave       477-0550-001       C-2, RB       RB         40       2317 S 77 St       488-0046-000       C-2, RB       RB         41       2232 S 77 St       477-0540-000       C-2, RB       RB	24	2321 S 82 St	488-0327-000	C-2, RB	RB
27       2234 S 81 St       477-0614-000       C-2, RB       RB         28       2316 S 81 St       488-0218-000       C-2, RB       RB         29       2237 S 80 St       477-0610-000       C-2, RB       RB         30       2323 S 80 St       477-0836-000       C-2, RB       RB         31       2240 S 80 St       477-0595-000       C-2, RB       RB         32       2233 S 79 St       477-0591-000       C-2, RB       RB         33       2240 S 79 St       477-0579-001       C-2, RB       RB         34       2241 S 78 St       477-0576-000       C-2, RB       RB         35       2236 S 78 St       477-0557-000       C-2, RB       RB         36       2240 S 78 ST       477-0556-000       C-2, RB       RB         37       7726 W Lincoln Ave       477-0554-000       C-2, RB       RB         38       7718 W Lincoln Ave       477-0550-001       C-2, RB       RB         40       2317 S 77 St       488-0046-000       C-2, RB       RB         41       2232 S 77 St       477-0540-000       C-2, RB       RB         42       2316 S 77 St       488-0025-000       C-2, RB       RB	25	2318-20 S 82 St	488-0242-001	C-2, RB	RB
28       2316 S 81 St       488-0218-000       C-2, RB       RB         29       2237 S 80 St       477-0610-000       C-2, RB       RB         30       2323 S 80 St       477-0836-000       C-2, RB       RB         31       2240 S 80 St       477-0595-000       C-2, RB       RB         32       2233 S 79 St       477-0591-000       C-2, RB       RB         33       2240 S 79 St       477-0579-001       C-2, RB       RB         34       2241 S 78 St       477-0576-000       C-2, RB       RB         35       2236 S 78 St       477-0557-000       C-2, RB       RB         36       2240 S 78 ST       477-0556-000       C-2, RB       RB         37       7726 W Lincoln Ave       477-0554-000       C-2, RB       RB         38       7718 W Lincoln Ave       477-0553-000       C-2, RB       RB         39       2233-35 S 77 St       477-0550-001       C-2, RB       RB         40       2317 S 77 St       488-0046-000       C-2, RB       RB         41       2232 S 77 St       477-0540-000       C-2, RB       RB         42       2316 S 77 St       488-0025-000       C-2, RB       RB	26	2317 S 81 St	488-0261-000	C-2, RB	RB
29       2237 S 80 St       477-0610-000       C-2, RB       RB         30       2323 S 80 St       477-0836-000       C-2, RB       RB         31       2240 S 80 St       477-0595-000       C-2, RB       RB         32       2233 S 79 St       477-0591-000       C-2, RB       RB         33       2240 S 79 St       477-0579-001       C-2, RB       RB         34       2241 S 78 St       477-0576-000       C-2, RB       RB         35       2236 S 78 St       477-0557-000       C-2, RB       RB         36       2240 S 78 ST       477-0556-000       C-2, RB       RB         37       7726 W Lincoln Ave       477-0554-000       C-2, RB       RB         38       7718 W Lincoln Ave       477-0550-001       C-2, RB       RB         40       2317 S 77 St       488-0046-000       C-2, RB       RB         41       2232 S 77 St       477-0540-000       C-2, RB       RB         42       2316 S 77 St       488-0025-000       C-2, RB       RB         43       2255-57 S 76 St       477-0820-000       C-2, RB       RB         44       2315 S 76 St       476-0660-000       C-2, RB       RB <td>27</td> <td>2234 S 81 St</td> <td>477-0614-000</td> <td>C-2, RB</td> <td>RB</td>	27	2234 S 81 St	477-0614-000	C-2, RB	RB
30	28	2316 S 81 St	488-0218-000	C-2, RB	RB
31       2240 S 80 St       477-0595-000       C-2, RB       RB         32       2233 S 79 St       477-0591-000       C-2, RB       RB         33       2240 S 79 St       477-0579-001       C-2, RB       RB         34       2241 S 78 St       477-0576-000       C-2, RB       RB         35       2236 S 78 St       477-0557-000       C-2, RB       RB         36       2240 S 78 ST       477-0556-000       C-2, RB       RB         37       7726 W Lincoln Ave       477-0554-000       C-2, RB       RB         38       7718 W Lincoln Ave       477-0553-000       C-2, RB       RB         39       2233-35 S 77 St       477-0550-001       C-2, RB       RB         40       2317 S 77 St       488-0046-000       C-2, RB       RB         41       2232 S 77 St       477-0540-000       C-2, RB       RB         42       2316 S 77 St       488-0025-000       C-2, RB       RB         43       2255-57 S 76 St       477-0820-000       C-2, RB       RB         44       2315 S 76 St       488-0002-003       C-2, RB       RB         45       2256 S 76 St       476-0660-000       C-2, RB       RB <td>29</td> <td>2237 S 80 St</td> <td>477-0610-000</td> <td>C-2, RB</td> <td>RB</td>	29	2237 S 80 St	477-0610-000	C-2, RB	RB
32       2233 S 79 St       477-0591-000       C-2, RB       RB         33       2240 S 79 St       477-0579-001       C-2, RB       RB         34       2241 S 78 St       477-0576-000       C-2, RB       RB         35       2236 S 78 St       477-0557-000       C-2, RB       RB         36       2240 S 78 ST       477-0556-000       C-2, RB       RB         37       7726 W Lincoln Ave       477-0554-000       C-2, RB       RB         38       7718 W Lincoln Ave       477-0553-000       C-2, RB       RB         39       2233-35 S 77 St       477-0550-001       C-2, RB       RB         40       2317 S 77 St       488-0046-000       C-2, RB       RB         41       2232 S 77 St       477-0540-000       C-2, RB       RB         42       2316 S 77 St       488-0025-000       C-2, RB       RB         43       2255-57 S 76 St       477-0820-000       C-2, RB       RB         44       2315 S 76 St       488-0002-003       C-2, RB       RB         45       2256 S 76 St       476-0660-000       C-2, RB       RB	30	2323 S 80 St	477-0836-000	C-2, RB	RB
33	31	2240 S 80 St	477-0595-000	C-2, RB	RB
34       2241 S 78 St       477-0576-000       C-2, RB       RB         35       2236 S 78 St       477-0557-000       C-2, RB       RB         36       2240 S 78 ST       477-0556-000       C-2, RB       RB         37       7726 W Lincoln Ave       477-0554-000       C-2, RB       RB         38       7718 W Lincoln Ave       477-0553-000       C-2, RB       RB         39       2233-35 S 77 St       477-0550-001       C-2, RB       RB         40       2317 S 77 St       488-0046-000       C-2, RB       RB         41       2232 S 77 St       477-0540-000       C-2, RB       RB         42       2316 S 77 St       488-0025-000       C-2, RB       RB         43       2255-57 S 76 St       477-0820-000       C-2, RB       RB         44       2315 S 76 St       488-0002-003       C-2, RB       RB         44       2315 S 76 St       476-0660-000       C-2, RB       RB	32	2233 S 79 St	477-0591-000	C-2, RB	RB
35       2236 S 78 St       477-0557-000       C-2, RB       RB         36       2240 S 78 ST       477-0556-000       C-2, RB       RB         37       7726 W Lincoln Ave       477-0554-000       C-2, RB       RB         38       7718 W Lincoln Ave       477-0553-000       C-2, RB       RB         39       2233-35 S 77 St       477-0550-001       C-2, RB       RB         40       2317 S 77 St       488-0046-000       C-2, RB       RB         41       2232 S 77 St       477-0540-000       C-2, RB       RB         42       2316 S 77 St       488-0025-000       C-2, RB       RB         43       2255-57 S 76 St       477-0820-000       C-2, RB       RB         44       2315 S 76 St       488-0002-003       C-2, RB       C-2         45       2256 S 76 St       476-0660-000       C-2, RB       RB	33	2240 S 79 St	477-0579-001	C-2, RB	RB
36       2240 S 78 ST       477-0556-000       C-2, RB       RB         37       7726 W Lincoln Ave       477-0554-000       C-2, RB       RB         38       7718 W Lincoln Ave       477-0553-000       C-2, RB       RB         39       2233-35 S 77 St       477-0550-001       C-2, RB       RB         40       2317 S 77 St       488-0046-000       C-2, RB       RB         41       2232 S 77 St       477-0540-000       C-2, RB       RB         42       2316 S 77 St       488-0025-000       C-2, RB       RB         43       2255-57 S 76 St       477-0820-000       C-2, RB       RB         44       2315 S 76 St       488-0002-003       C-2, RB       C-2         45       2256 S 76 St       476-0660-000       C-2, RB       RB	34	2241 S 78 St	477-0576-000	C-2, RB	RB
37       7726 W Lincoln Ave       477-0554-000       C-2, RB       RB         38       7718 W Lincoln Ave       477-0553-000       C-2, RB       RB         39       2233-35 S 77 St       477-0550-001       C-2, RB       RB         40       2317 S 77 St       488-0046-000       C-2, RB       RB         41       2232 S 77 St       477-0540-000       C-2, RB       RB         42       2316 S 77 St       488-0025-000       C-2, RB       RB         43       2255-57 S 76 St       477-0820-000       C-2, RB       RB         44       2315 S 76 St       488-0002-003       C-2, RB       C-2         45       2256 S 76 St       476-0660-000       C-2, RB       RB	35	2236 S 78 St	477-0557-000	C-2, RB	RB
38       7718 W Lincoln Ave       477-0553-000       C-2, RB       RB         39       2233-35 S 77 St       477-0550-001       C-2, RB       RB         40       2317 S 77 St       488-0046-000       C-2, RB       RB         41       2232 S 77 St       477-0540-000       C-2, RB       RB         42       2316 S 77 St       488-0025-000       C-2, RB       RB         43       2255-57 S 76 St       477-0820-000       C-2, RB       RB         44       2315 S 76 St       488-0002-003       C-2, RB       C-2         45       2256 S 76 St       476-0660-000       C-2, RB       RB	36	2240 S 78 ST	477-0556-000	C-2, RB	RB
39	37	7726 W Lincoln Ave	477-0554-000	C-2, RB	RB
40       2317 S 77 St       488-0046-000       C-2, RB       RB         41       2232 S 77 St       477-0540-000       C-2, RB       RB         42       2316 S 77 St       488-0025-000       C-2, RB       RB         43       2255-57 S 76 St       477-0820-000       C-2, RB       RB         44       2315 S 76 St       488-0002-003       C-2, RB       C-2         45       2256 S 76 St       476-0660-000       C-2, RB       RB	38	7718 W Lincoln Ave	477-0553-000	C-2, RB	RB
41       2232 S 77 St       477-0540-000       C-2, RB       RB         42       2316 S 77 St       488-0025-000       C-2, RB       RB         43       2255-57 S 76 St       477-0820-000       C-2, RB       RB         44       2315 S 76 St       488-0002-003       C-2, RB       C-2         45       2256 S 76 St       476-0660-000       C-2, RB       RB	39	2233-35 S 77 St	477-0550-001	C-2, RB	RB
42       2316 S 77 St       488-0025-000       C-2, RB       RB         43       2255-57 S 76 St       477-0820-000       C-2, RB       RB         44       2315 S 76 St       488-0002-003       C-2, RB       C-2         45       2256 S 76 St       476-0660-000       C-2, RB       RB	40	2317 S 77 St	488-0046-000	C-2, RB	RB
43       2255-57 S 76 St       477-0820-000       C-2, RB       RB         44       2315 S 76 St       488-0002-003       C-2, RB       C-2         45       2256 S 76 St       476-0660-000       C-2, RB       RB	41	2232 S 77 St	477-0540-000	C-2, RB	RB
44 2315 S 76 St 488-0002-003 C-2, RB C-2 45 2256 S 76 St 476-0660-000 C-2, RB RB	42	2316 S 77 St	488-0025-000	C-2, RB	RB
45 2256 S 76 St 476-0660-000 C-2, RB RB	43	2255-57 S 76 St	477-0820-000	C-2, RB	RB
· ·	44	2315 S 76 St	488-0002-003	C-2, RB	C-2
46 7530 W Lincoln Ave 476-0659-000 C-2, RB C-2			476-0660-000		
	46	7530 W Lincoln Ave	476-0659-000	C-2, RB	C-2

Map ID	Address	Taxkey	<b>Existing Zoning</b>	<b>Proposed Zoning</b>
47	2316 S 76 St	489-0361-001	C-2, RB	RB
48	2257 S 75 St	476-0655-000	C-2, RB	RB
49	2321 S 75 St	489-0335-000	C-2, RB	RB
50	2318 S 75 St	489-0330-000	C-2, RB	RB
51	2319 S 74 St	489-0307-000	C-2, RB	RB
52	2318 S 74 St	489-0299-000	C-2, RB	RB
53	2323 S 73 St	489-0278-000	C-2, RB	RB
54	2318 S 73 St	489-0270-002	C-2, RB	RB
55	2319 S 72 St	489-0246-000	C-2, RB	RB
EG	2307-2353 S 60 St & 6021-	400 0004 004	C 2 DD	DC
56	6023 W Lincoln Ave	490-0001-001	C-2, RB	RC
57	5923 W Lincoln Ave	491-0148-000	C-2, RB	C-2
58	5909 W Lincoln Ave	491-0147-000	C-2, RB	C-2
59	5330 W Lincoln Ave	474-0012-000	C-2	M-1
60	5318 W Lincoln Ave	474-0011-001	M-1, C-2	M-1
61	5300 W Lincoln Ave	474-0010-002	M-1, C-2	M-1
62	52** W Lincoln Ave	474-0010-005	C-2	M-1
63	5132-5202 W Lincoln Ave	474-0008-003	M-1, C-2	M-1
64	5000-16 W Lincoln Ave	474-0007-003	M-1, C-2	M-1

# Nathan Hale








# 59-6000 Block



# 51-5300 Block





# CITY OF WEST ALLIS NOTICE OF PUBLIC HEARING

Tuesday, October 18, 2022 7:00 p.m.

Shari L Fritsch 2323 S 73 St West Allis, WI 53219

NOTICE IS HEREBY GIVEN that the Common Council of the City of West Allis will conduct a public hearing on Tuesday October 18, 2022, at 7:00 P.M., or soon thereafter in the Common Council Chambers of West Allis City Hall, 7525 W. Greenfield Avenue, West Allis, Wisconsin on the:

Ordinance to amend section 19.01, the Official West Allis Zoning Map, for certain properties along the W. Lincoln Ave. corridor in alignment with the 2040 Comprehensive Plan.

Additional project information, comments or questions or concerns can be addressed by emailing planning@westalliswi.gov or calling 414-302-8460.

You may express your opinion in writing to the <u>clerk@westalliswi.gov</u>, prior to the meeting, or in person at the public hearing at the above date, time and location.

Dated at West Allis, Wisconsin, this September 16 City Clerk PUBLISH: September 23, 2022 and September 30, 2022 O-2022-0145

#### NONDISCRIMINATION STATEMENT

The City of West Allis does not discriminate against individuals on the basis of race, color, religion, age, marital or veterans' status, sex, national origin, disability or any other legally protected status in the admission or access to, or treatment or employment in, its services, programs or activities.

#### AMERICANS WITH DISABILITIES ACT NOTICE

Upon reasonable notice, the City will furnish appropriate auxiliary aids and services, when necessary, to afford individuals with disabilities an equal opportunity to participate in and enjoy benefits of a service, program or activity provided by the City.

#### LIMITED ENGLISH PROFICIENCY STATEMENT

It is the policy of the City of West Allis to provide language access services to populations of persons with Limited English Proficiency (LEP) who are eligible to be served or likely to be directly affected by our programs. Such services will be focused on providing meaningful access to our programs, services and/or benefits



RE: Ordinance to amend section 19.01, the Official West Allis Zoning Map, for certain properties along the W. Lincoln Ave. corridor in alignment with the 2040 Comprehensive Plan

Dear property owner,

This letter is an invitation to attend the public hearing regarding rezoning properties along the Lincoln Ave corridor. Your property has been identified as a potential candidate for rezoning by the City of West Allis Common Council.

Most proposed rezonings will change a property's zoning from "split" (ex: C-2 commercial and RB residential) to the most appropriate district of the two. Properties directly along Lincoln Ave will typically be adjusted to solely a commercial district while properties that are not directly along Lincoln Ave will typically be adjusted to a residential-only district.

The proposed zoning changes are intended to:

- 1. Eliminate split zoning (where a single property is in multiple zoning districts) to avoid confusion
- 2. Align the corridor's zoning with the 2040 Comprehensive Plan and Future Land Use Map
- 3. Encourage more organized and consistent development
- 4. Guide future development towards the City's vision of a vibrant, active, commercial and residential mixed-use corridor

#### What this means for you

Zoning districts determine what uses are allowed and how a given property can be built upon. In most cases, rezoned properties will be unaffected. If rezoned, any existing uses will be allowed to continue to operate. Rezoning may impact what a property can be used for in the future and how new structures on the property can be built.

#### **Public Meeting Information**

**Location:** City Hall, 7525 W. Greenfield Ave.

Date: Tuesday, October 18

**Time:** 7:00 pm

If you have questions, please contact the Planning & Zoning office at <u>planning@westalliswi.gov</u>, or by calling Steve Schaer at (414) 302-8466 or Zac Roder at (414) 302-8465.

Steven J. Schaer, AICP


Manager, Planning & Zoning Office


# **Lincoln Ave Corridor Rezonings**

11601 W Lincoln Ave - 2606-10 S 117 St	Map ID	Address	Taxkey	Existing Zoning	
2005-105 T17 ST 2 9333 W Lincoln Ave 486-0012-001 RA-3, RC C-2 3 2213 S 93 St 479-0775-000 C-2, RB RB 4 2214 S 93 St 479-0802-000 C-2, RB RB 5 2215 S 92 St 479-096-000 C-2, RB RB 6 9121-27 W Lincoln Ave 487-0091-000 C-2, RB C-2 7 9105 W Lincoln Ave 487-0091-000 C-2, RB C-2 8 8733 W Lincoln Ave 487-0011-000 C-2, RB C-2 9 8727 W Lincoln Ave 487-0012-000 C-2, RB C-2 10 8723 W Lincoln Ave 487-0013-000 C-2, RB C-2 11 8717 W Lincoln Ave 487-0013-000 C-2, RB C-2 12 87** W Lincoln Ave 487-0017-001 C-2, RB C-2 13 2319 S 86 St 487-0023-003 C-2, RB RB 14 2317 S 85 St 487-0023-003 C-2, RB RB 15 8516 W Lincoln Ave 478-0493-001 C-2, RB RB 16 2316 S 85 St 487-003-003 C-2, RB RB 17 8416-18 W Lincoln Ave 478-0490-000 C-2, RB RB 18 2237-39 S 84 St 478-0492-000 C-2, RB RB 20 2316 S 84 St 487-0024-000 C-2, RB RB 21 2319-21 S 83 St 488-0352-000 C-2, RB RB 22 2312 S 83 St 488-0352-000 C-2, RB RB 23 2322-24 S 83 St 488-0352-000 C-2, RB RB 24 2321 S 82 St 488-0327-000 C-2, RB RB 25 2318-20 S 82 St 488-0345-000 C-2, RB RB 26 2317 S 81 St 488-0344-001 C-2, RB RB 27 2234 S 81 St 488-034-000 C-2, RB RB 28 2316 S 81 St 488-034-000 C-2, RB RB 29 2237 S 80 St 488-034-000 C-2, RB RB 20 2316 S 84 St 488-034-000 C-2, RB RB 21 2319-21 S 83 St 488-034-000 C-2, RB RB 24 2321 S 82 St 488-0327-000 C-2, RB RB 25 2318-20 S 82 St 488-0327-000 C-2, RB RB 26 2317 S 81 St 488-034-000 C-2, RB RB 27 2234 S 81 St 488-034-000 C-2, RB RB 28 236 S 81 St 488-034-000 C-2, RB RB 29 2237 S 80 St 477-0614-000 C-2, RB RB 30 2232 S 80 St 477-0636-000 C-2, RB RB 31 2240 S 80 St 477-0595-000 C-2, RB RB 32 2233 S 79 St 477-0556-000 C-2, RB RB 33 2240 S 78 St 477-0556-000 C-2, RB RB 34 2241 S 78 St 477-0556-000 C-2, RB RB 35 2236 S 76 St 477-0550-001 C-2, RB RB 36 2240 S 78 ST 477-0550-001 C-2, RB RB 37 7726 W Lincoln Ave 477-0550-000 C-2, RB RB 38 7718 W Lincoln Ave 477-0550-000 C-2, RB RB 39 2233-35 S 77 St 477-0550-000 C-2, RB RB 31 2240 S 78 St 477-0550-000 C-2, RB RB 31 2240 S 76 St 477-0550-000 C-2, RB RB 31 2255-57 S 76 St 477-0560-000 C-2, RB RB 34 2255-57 S 76 St	1	11601 W Lincoln Ave -	183 0000 003		PC
3	ı	2606-10 S 117 St	403-9999-002	NA-1, NA-3, NO	NO
4         2214 S 93 St         479-0802-000         C-2, RB         RB           5         2215 S 92 St         479-0796-000         C-2, RB         C-2           6         9121-27 W Lincoln Ave         487-0091-000         C-2, RB         C-2           7         9105 W Lincoln Ave         487-0011-000         C-2, RB         C-2           8         8733 W Lincoln Ave         487-0012-000         C-2, RB         C-2           9         8727 W Lincoln Ave         487-0013-000         C-2, RB         C-2           10         8723 W Lincoln Ave         487-0013-000         C-2, RB         C-2           11         8717 W Lincoln Ave         487-0014-000         C-2, RB         C-2           12         87** W Lincoln Ave         487-0023-003         C-2, RB         C-2           13         2319 S 86 St         487-0028-001         C-2, RB         RB           14         2317 S 85 St         487-0028-001         C-2, RB         RB           15         8516 W Lincoln Ave         478-0493-001         C-2, RB         RB           17         8416-18 W Lincoln Ave         478-0492-000         C-2, RB         RB           17         8416-18 W Lincoln Ave         478-0492-000		9333 W Lincoln Ave	486-0012-001	RA-3, RC	C-2
5         2215 S 92 St         479-0796-000         C-2, RB         RB           6         9121-27 W Lincoln Ave         487-0091-000         C-2, RB         C-2           7         9105 W Lincoln Ave         487-0010-000         C-2, RB         C-2           8         8733 W Lincoln Ave         487-0011-000         C-2, RB         C-2           9         8727 W Lincoln Ave         487-0013-000         C-2, RB         C-2           10         8723 W Lincoln Ave         487-0014-000         C-2, RB         C-2           11         8717 W Lincoln Ave         487-0014-000         C-2, RB         C-2           12         87** W Lincoln Ave         487-0023-003         C-2, RB         C-2           13         2319 S 86 St         487-0028-001         C-2, RB         RB           14         2317 S 85 St         487-0028-001         C-2, RB         RB           15         8516 W Lincoln Ave         478-0493-001         C-2, RB         RC           16         2316 S 85 St         487-0003-003         C-2, RB         RB           17         8416-18 W Lincoln Ave         478-0490-000         C-2, RB         C-2           18         22315 S 84 St         487-0001-000         C-2, RB	3	2213 S 93 St	479-0775-000	C-2, RB	RB
6 9121-27 W Lincoln Ave 487-0091-000 C-2, RB C-2 7 9105 W Lincoln Ave 487-0088-001 C-2, RB C-2 8 8733 W Lincoln Ave 487-0011-000 C-2, RB C-2 9 8727 W Lincoln Ave 487-0012-000 C-2, RB C-2 10 8723 W Lincoln Ave 487-0013-000 C-2, RB C-2 11 8717 W Lincoln Ave 487-0013-000 C-2, RB C-2 12 87** W Lincoln Ave 487-0017-001 C-2, RB C-2 13 2319 S 86 St 487-0023-003 C-2, RB RB 14 2317 S 85 St 487-0023-003 C-2, RB RB 15 8516 W Lincoln Ave 478-0493-001 C-2, RB RB 16 2316 S 85 St 487-003-003 C-2, RB RB 17 8416-18 W Lincoln Ave 478-0493-001 C-2, RB RB 17 8416-18 W Lincoln Ave 478-0490-000 C-2, RB RB 18 2237-39 S 84 St 478-0492-000 C-2, RB RB 20 2316 S 84 St 488-0373-001 C-2, RB RB 21 2319-21 S 83 St 488-0345-000 C-2, RB RB 22 2312 S 83 St 488-0345-000 C-2, RB RB 23 2322-24 S 83 St 488-0345-000 C-2, RB RB 24 2321 S 82 St 488-0344-001 C-2, RB RB 25 2318-20 S 82 St 488-0344-001 C-2, RB RB 26 2317 S 81 St 488-0241-000 C-2, RB RB 27 2234 S 81 St 488-0261-000 C-2, RB RB 28 2316 S 81 St 488-0261-000 C-2, RB RB 29 2237 S 80 St 477-0614-000 C-2, RB RB 29 2237 S 80 St 477-0636-000 C-2, RB RB 30 2323 S 80 St 477-0836-000 C-2, RB RB 31 2240 S 80 St 477-0836-000 C-2, RB RB 32 2233 S 79 St 477-0595-000 C-2, RB RB 33 2240 S 79 St 477-0595-000 C-2, RB RB 34 2241 S 78 St 477-0595-000 C-2, RB RB 35 2236 S 78 St 477-0595-000 C-2, RB RB 36 2240 S 79 St 477-0595-000 C-2, RB RB 37 7726 W Lincoln Ave 477-0554-000 C-2, RB RB 38 7718 W Lincoln Ave 477-0554-000 C-2, RB RB 39 2233 S S 77 St 477-0554-000 C-2, RB RB 40 2315 S 75 St 477-0540-000 C-2, RB RB 41 2232 S 77 St 477-0540-000 C-2, RB RB 42 2316 S 77 St 488-0025-000 C-2, RB RB 43 2255-57 S 76 St 477-0600-000 C-2, RB RB 44 2315 S 76 St 477-0600-000 C-2, RB RB 45 2256 S 76 St 477-0600-000 C-2, RB RB 46 2315 S 76 St 477-0600-000 C-2, RB RB 47 2236 S 77 St 477-0600-000 C-2, RB RB 48 2255-57 S 76 St 477-0600-000 C-2, RB RB 48 2255-57 S 76 St 477-0600-000 C-2, RB RB		2214 S 93 St	479-0802-000	C-2, RB	RB
7 9105 W Lincoln Ave 487-0088-001 C-2, RB C-2 8 8733 W Lincoln Ave 487-0011-000 C-2, RB C-2 9 8727 W Lincoln Ave 487-0013-000 C-2, RB C-2 10 8723 W Lincoln Ave 487-0013-000 C-2, RB C-2 11 8717 W Lincoln Ave 487-0013-000 C-2, RB C-2 12 87** W Lincoln Ave 487-0014-000 C-2, RB C-2 13 2319 S 86 St 487-0023-003 C-2, RB RB 14 2317 S 85 St 487-0028-001 C-2, RB RB 15 8516 W Lincoln Ave 478-0493-001 C-2, RB RB 16 2316 S 85 St 487-00208-001 C-2, RB RB 17 8416-18 W Lincoln Ave 478-0490-000 C-2, RB RB 18 2237-39 S 84 St 487-0004-001 C-2, RB RB 19 2315 S 84 St 487-0004-001 C-2, RB RB 20 2316 S 84 St 488-0373-001 C-2, RB RB 21 2319-21 S 83 St 488-0352-000 C-2, RB RB 22 2312 S 83 St 488-0352-000 C-2, RB RB 23 2322-24 S 83 St 488-0344-001 C-2, RB RB 24 2321 S 82 St 488-0344-001 C-2, RB RB 25 2318-20 S 82 St 488-0344-001 C-2, RB RB 26 2317 S 81 St 488-0344-001 C-2, RB RB 27 2234 S 81 St 488-0344-001 C-2, RB RB 28 23 2322-24 S 83 St 488-03404-001 C-2, RB RB 29 2312 S 82 St 488-0342-000 C-2, RB RB 20 2316 S 82 St 488-03404-001 C-2, RB RB 21 2319-21 S 83 St 488-0240-001 C-2, RB RB 22 2312 S 83 St 488-0344-001 C-2, RB RB 23 2322-24 S 83 St 488-0344-001 C-2, RB RB 24 2321 S 82 St 488-0344-001 C-2, RB RB 25 2318-20 S 82 St 488-0240-001 C-2, RB RB 26 2317 S 81 St 488-0240-001 C-2, RB RB 27 2234 S 81 St 488-0240-000 C-2, RB RB 28 2316 S 81 St 488-0240-000 C-2, RB RB 30 2323 S 80 St 477-0614-000 C-2, RB RB 31 2240 S 80 St 477-0595-000 C-2, RB RB 32 2233 S 80 St 477-0595-000 C-2, RB RB 33 2240 S 79 St 477-0595-000 C-2, RB RB 34 2241 S 78 St 477-0557-000 C-2, RB RB 35 2236 S 78 St 477-0557-000 C-2, RB RB 36 2240 S 78 ST 477-0556-000 C-2, RB RB 37 7726 W Lincoln Ave 477-0553-000 C-2, RB RB 38 7718 W Lincoln Ave 477-0550-000 C-2, RB RB 39 2233 S 80 St 477-0550-000 C-2, RB RB 40 2315 S 76 St 476-0660-000 C-2, RB RB 41 2232 S 77 St 488-0025-000 C-2, RB RB 42 2316 S 77 St 488-0025-000 C-2, RB RB 43 2255-57 S 76 St 476-0660-000 C-2, RB RB 44 2315 S 76 St 476-0660-000 C-2, RB RB	5	2215 S 92 St	479-0796-000	C-2, RB	RB
8 8733 W Lincoln Ave 487-0011-000 C-2, RB C-2 9 8727 W Lincoln Ave 487-0012-000 C-2, RB C-2 10 8723 W Lincoln Ave 487-0013-000 C-2, RB C-2 11 8717 W Lincoln Ave 487-0014-000 C-2, RB C-2 12 87** W Lincoln Ave 487-0014-001 C-2, RB C-2 13 2319 S 86 St 487-0028-003 C-2, RB RB 14 2317 S 85 St 487-0028-001 C-2, RB RB 15 8516 W Lincoln Ave 478-0493-001 C-2, RB RB 16 2316 S 85 St 487-0028-001 C-2, RB RB 17 8416-18 W Lincoln Ave 478-0493-001 C-2, RB RB 18 2237-39 S 84 St 487-0003-003 C-2, RB RB 19 2315 S 84 St 487-0004-000 C-2, RB C-2 19 2315 S 84 St 488-0492-000 C-2, RB RB 20 2316 S 84 St 488-0345-000 C-2, RB RB 21 2319-21 S 83 St 488-0345-000 C-2, RB RB 22 2312 S 83 St 488-0344-001 C-2, RB RB 23 2322-24 S 83 St 488-0344-001 C-2, RB RB 24 2321 S 82 St 488-0342-000 C-2, RB RB 25 2318-20 S 82 St 488-0342-000 C-2, RB RB 26 2317 S 81 St 488-0261-000 C-2, RB RB 27 2234 S 81 St 488-0261-000 C-2, RB RB 28 23 18 S 81 St 488-0261-000 C-2, RB RB 29 2237 S 80 St 477-0614-000 C-2, RB RB 30 2323 S 80 St 477-0614-000 C-2, RB RB 31 2240 S 80 St 477-0614-000 C-2, RB RB 32 2233 S 80 St 477-0614-000 C-2, RB RB 33 2220 S 82 St 488-0261-000 C-2, RB RB 34 2240 S 79 St 477-0595-000 C-2, RB RB 35 2233 S 79 St 477-0595-000 C-2, RB RB 36 2240 S 78 ST 477-0576-000 C-2, RB RB 37 7726 W Lincoln Ave 477-0556-000 C-2, RB RB 38 7718 W Lincoln Ave 477-0556-000 C-2, RB RB 39 2233-3 S 87 St 477-0556-000 C-2, RB RB 40 2317 S 77 St 488-0025-000 C-2, RB RB 41 2232 S 77 St 477-0550-000 C-2, RB RB 42 2231 S 77 St 488-0025-000 C-2, RB RB 43 2255-57 S 76 St 477-0550-000 C-2, RB RB 44 2315 S 76 St 477-0550-000 C-2, RB RB 45 2256 S 76 St 477-0560-000 C-2, RB RB 46 2255-57 S 76 St 477-0550-000 C-2, RB RB 47 2236 S 77 St 477-0550-000 C-2, RB RB 48 2255-57 S 76 St 477-0560-000 C-2, RB RB 48 2255-57 S 76 St 477-0560-000 C-2, RB RB 48 2255-57 S 76 St 477-0560-000 C-2, RB RB 49 2255-57 S 76 St 477-0560-000 C-2, RB RB 40 2316 S 77 St 488-0025-000 C-2, RB RB 41 2232 S 77 St 477-0560-000 C-2, RB RB 42 2316 S 77 St 488-0025-000 C-2, RB RB 43 2255-57 S 76 St 477-0560-000	6	9121-27 W Lincoln Ave	487-0091-000	C-2, RB	C-2
9 8727 W Lincoln Ave 487-0012-000 C-2, RB C-2 10 8723 W Lincoln Ave 487-0013-000 C-2, RB C-2 11 8717 W Lincoln Ave 487-0014-000 C-2, RB C-2 12 87** W Lincoln Ave 487-0017-001 C-2, RB C-2 13 2319 S 86 St 487-0023-003 C-2, RB RB 14 2317 S 85 St 487-0023-001 C-2, RB RB 15 8516 W Lincoln Ave 478-0493-001 C-2, RB RB 16 2316 S 85 St 487-0003-003 C-2, RB RB 17 8416-18 W Lincoln Ave 478-0493-001 C-2, RB RB 17 8416-18 W Lincoln Ave 478-0490-000 C-2, RB RB 19 2315 S 84 St 487-0004-001 C-2, RB RB 20 2316 S 84 St 488-0373-001 C-2, RB RB 21 2319-21 S 83 St 488-0352-000 C-2, RB RB 22 2312 S 83 St 488-0352-000 C-2, RB RB 23 2322-24 S 83 St 488-0352-000 C-2, RB RB 24 2321 S 82 St 488-0352-000 C-2, RB RB 25 2318-20 S 82 St 488-0327-000 C-2, RB RB 26 2317 S 81 St 488-0327-000 C-2, RB RB 27 2234 S 81 St 488-0327-000 C-2, RB RB 28 2318-20 S 82 St 488-0242-001 C-2, RB RB 29 2237 S 80 St 488-0242-001 C-2, RB RB 20 2316 S 81 St 488-0242-001 C-2, RB RB 21 2319-21 S 83 St 488-0242-001 C-2, RB RB 22 2312 S 83 St 488-0242-001 C-2, RB RB 23 2322-34 S 81 St 488-0240-000 C-2, RB RB 24 2321 S 81 St 488-0240-000 C-2, RB RB 25 2318-20 S 82 St 488-0240-000 C-2, RB RB 26 2317 S 81 St 488-0261-000 C-2, RB RB 27 2234 S 81 St 488-0261-000 C-2, RB RB 28 2316 S 81 St 488-0261-000 C-2, RB RB 29 2237 S 80 St 477-0610-000 C-2, RB RB 30 2323 S 80 St 477-0610-000 C-2, RB RB 31 2240 S 80 St 477-0690-000 C-2, RB RB 32 2223 S 79 St 477-0690-000 C-2, RB RB 33 2240 S 79 St 477-0590-000 C-2, RB RB 34 2241 S 78 St 477-0590-000 C-2, RB RB 35 2236 S 78 St 477-0590-000 C-2, RB RB 36 2240 S 79 St 477-0590-000 C-2, RB RB 37 7726 W Lincoln Ave 477-0550-000 C-2, RB RB 39 2233-S5 S 77 St 477-0550-000 C-2, RB RB 40 2315 S 76 St 478-0600-000 C-2, RB RB 41 2232 S 77 St 477-0560-000 C-2, RB RB 42 2316 S 77 St 477-0560-000 C-2, RB RB 43 2255-57 S 76 St 477-0600-000 C-2, RB RB 44 2315 S 76 St 478-0600-000 C-2, RB RB 44 2315 S 76 St 478-0600-000 C-2, RB RB 45 2256 S 76 St 476-0600-000 C-2, RB RB	7	9105 W Lincoln Ave	487-0088-001	C-2, RB	C-2
10 8723 W Lincoln Ave 487-0013-000 C-2, RB C-2 11 8717 W Lincoln Ave 487-0014-000 C-2, RB C-2 12 87** W Lincoln Ave 487-0017-001 C-2, RB C-2 13 2319 S 86 St 487-0023-003 C-2, RB RB 14 2317 S 85 St 487-0028-001 C-2, RB RB 15 8516 W Lincoln Ave 478-0493-001 C-2, RB RB 16 2316 S 85 St 487-003-003 C-2, RB RB 17 8416-18 W Lincoln Ave 478-0493-001 C-2, RB RB 17 8416-18 W Lincoln Ave 478-0493-000 C-2, RB C-2 18 2237-39 S 84 St 487-0004-000 C-2, RB RB 20 2316 S 84 St 487-0004-001 C-2, RB RB 21 2319-21 S 83 St 488-0352-000 C-2, RB RB 22 2312 S 83 St 488-0352-000 C-2, RB RB 23 2322-24 S 83 St 488-0345-000 C-2, RB RB 24 2321 S 82 St 488-0345-000 C-2, RB RB 25 2318-20 S 82 St 488-0345-000 C-2, RB RB 26 2317 S 81 St 488-0345-000 C-2, RB RB 27 2234 S 81 St 488-034001 C-2, RB RB 28 2316 S 81 St 488-0242-001 C-2, RB RB 29 2237 S 80 St 488-0242-001 C-2, RB RB 20 2316 S 84 St 488-0345-000 C-2, RB RB 21 2339-21 S 83 St 488-0345-000 C-2, RB RB 22 2318-20 S 82 St 488-0242-001 C-2, RB RB 23 2322-24 S 83 St 488-0242-001 C-2, RB RB 24 2321 S 81 St 488-0240-000 C-2, RB RB 25 2318-20 S 82 St 488-0240-000 C-2, RB RB 26 2317 S 81 St 488-0240-000 C-2, RB RB 27 2234 S 81 St 477-0614-000 C-2, RB RB 28 2316 S 81 St 477-0614-000 C-2, RB RB 30 2323 S 80 St 477-0610-000 C-2, RB RB 31 2240 S 80 St 477-0610-000 C-2, RB RB 32 2233 S 79 St 477-0610-000 C-2, RB RB 33 2240 S 79 St 477-06595-000 C-2, RB RB 34 2241 S 78 St 477-0595-000 C-2, RB RB 35 2236 S 78 St 477-0595-000 C-2, RB RB 36 2240 S 79 St 477-0595-000 C-2, RB RB 37 7726 W Lincoln Ave 477-0556-000 C-2, RB RB 38 7718 W Lincoln Ave 477-0556-000 C-2, RB RB 39 2233-35 S 77 St 477-0556-000 C-2, RB RB 40 2317 S 77 St 488-0046-000 C-2, RB RB 41 2232 S 77 St 477-0550-000 C-2, RB RB 42 2316 S 77 St 477-0550-000 C-2, RB RB 43 2255-57 S 76 St 477-06000 C-2, RB RB 44 2315 S 76 St 476-0660-000 C-2, RB RB 44 2315 S 76 St 476-0660-000 C-2, RB RB 44 2315 S 76 St 476-0660-000 C-2, RB RB	8	8733 W Lincoln Ave	487-0011-000	C-2, RB	C-2
11         8717 W Lincoln Ave         487-0014-000         C-2, RB         C-2           12         87** W Lincoln Ave         487-0017-001         C-2, RB         C-2           13         2319 S 86 St         487-0023-003         C-2, RB         RB           14         2317 S 85 St         487-0028-001         C-2, RB         RB           15         8516 W Lincoln Ave         478-0493-001         C-2, RB         RC           16         2316 S 85 St         487-0003-003         C-2, RB         RB           17         8416-18 W Lincoln Ave         478-0492-000         C-2, RB         C-2           18         2237-39 S 84 St         478-0492-000         C-2, RB         C-2           19         2315 S 84 St         487-0004-001         C-2, RB         RB           20         2316 S 84 St         488-0373-001         C-2, RB         RB           21         2319-21 S 83 St         488-0352-000         C-2, RB         RB           22         2312 S 83 St         488-0345-000         C-2, RB         RB           23         2322-24 S 83 St         488-0327-000         C-2, RB         RB           24         2321 S 82 St         488-0241-001         C-2, RB         RB <td>9</td> <td>8727 W Lincoln Ave</td> <td>487-0012-000</td> <td>C-2, RB</td> <td>C-2</td>	9	8727 W Lincoln Ave	487-0012-000	C-2, RB	C-2
12 87** W Lincoln Ave 487-0017-001 C-2, RB RB RB   13 2319 S 86 St 487-0023-003 C-2, RB RB   14 2317 S 85 St 487-0028-001 C-2, RB RB   15 8516 W Lincoln Ave 478-0493-001 C-2, RB RB   16 2316 S 85 St 487-0003-003 C-2, RB RB   17 8416-18 W Lincoln Ave 478-0490-000 C-2, RB C-2   18 2237-39 S 84 St 478-0492-000 C-2, RB C-2   19 2315 S 84 St 487-0004-001 C-2, RB RB   20 2316 S 84 St 487-0004-001 C-2, RB RB   20 2316 S 84 St 488-0373-001 C-2, RB RB   21 2319-21 S 83 St 488-0352-000 C-2, RB RB   22 2312 S 83 St 488-0345-000 C-2, RB RB   23 2322-24 S 83 St 488-0344-001 C-2, RB RB   24 2321 S 82 St 488-0344-001 C-2, RB RB   25 2318-20 S 82 St 488-0242-001 C-2, RB RB   26 2317 S 81 St 488-0242-001 C-2, RB RB   27 2234 S 81 St 488-0261-000 C-2, RB RB   28 2316 S 81 St 488-0261-000 C-2, RB RB   29 2237 S 80 St 477-0614-000 C-2, RB RB   29 2237 S 80 St 477-0614-000 C-2, RB RB   30 2323 S 80 St 477-0595-000 C-2, RB RB   31 2240 S 80 St 477-0595-000 C-2, RB RB   32 2233 S 79 St 477-0596-000 C-2, RB RB   33 2240 S 79 St 477-0596-000 C-2, RB RB   34 2241 S 78 St 477-0576-000 C-2, RB RB   35 2236 S 78 St 477-0576-000 C-2, RB RB   36 2240 S 78 ST 477-0576-000 C-2, RB RB   37 7726 W Lincoln Ave 477-0554-000 C-2, RB RB   38 7718 W Lincoln Ave 477-0553-000 C-2, RB RB   39 2233-35 S 77 St 477-0550-001 C-2, RB RB   40 22315 S 77 St 488-0025-000 C-2, RB RB   41 2232 S 77 St 488-0025-000 C-2, RB RB   42 2316 S 78 St 477-0550-001 C-2, RB RB   43 2255-57 S 76 St 477-0550-000 C-2, RB RB   44 2316 S 77 St 488-0025-000 C-2, RB RB   45 2256 S 76 St 476-0660-000 C-2, RB RB   46 2256 S 76 St 476-0660-000 C-2, RB RB   47 2256 S 76 St 476-0660-000 C-2, RB RB   48 2256 S 76 St 476-0660-000 C-2, RB RB   48 2256 S 76 St 476-0660-000 C-2, RB RB   48 2255-57 S 76 St 477-05000 C-2, RB RB   48 2255-57 S 76 St 477-05000 C-2, RB RB   48 2255-57 S 76 St 477-05000 C-2, RB RB   48 2255-57 S 76 St 477-05000 C-2, RB RB   48 2255-57 S 76 St 477-05000 C-2, RB RB   48 2255-57 S 76 St 477-05000 C-2, RB RB   48 2255-57 S 76 St 477-05000 C-2, RB RB   48 2255-57 S 76	10	8723 W Lincoln Ave	487-0013-000	C-2, RB	C-2
13	11	8717 W Lincoln Ave	487-0014-000	C-2, RB	C-2
14       2317 S 85 St       487-0028-001       C-2, RB       RB         15       8516 W Lincoln Ave       478-0493-001       C-2, RB       RC         16       2316 S 85 St       487-0003-003       C-2, RB       RB         17       8416-18 W Lincoln Ave       478-0490-000       C-2, RB       C-2         18       2237-39 S 84 St       478-0492-000       C-2, RB       C-2         19       2315 S 84 St       487-0004-001       C-2, RB       RB         20       2316 S 84 St       488-0352-000       C-2, RB       RB         21       2319-21 S 83 St       488-0345-000       C-2, RB       RB         22       2312 S 83 St       488-0345-000       C-2, RB       RB         23       2322-24 S 83 St       488-0344-001       C-2, RB       RB         24       2321 S 82 St       488-0327-000       C-2, RB       RB         25       2318-20 S 82 St       488-0261-000       C-2, RB       RB         26       2317 S 81 St       488-0261-000       C-2, RB       RB         27       2234 S 81 St       477-0614-000       C-2, RB       RB         28       2316 S 81 St       488-0218-000       C-2, RB       RB     <	12	87** W Lincoln Ave	487-0017-001	C-2, RB	C-2
15         8516 W Lincoln Ave         478-0493-001         C-2, RB         RB           16         2316 S 85 St         487-0003-003         C-2, RB         RB           17         8416-18 W Lincoln Ave         478-0490-000         C-2, RB         C-2           18         2237-39 S 84 St         478-0492-000         C-2, RB         C-2           19         2315 S 84 St         487-0004-001         C-2, RB         RB           20         2316 S 84 St         488-0373-001         C-2, RB         RB           21         2319-21 S 83 St         488-0352-000         C-2, RB         RB           21         2319-21 S 83 St         488-0345-000         C-2, RB         RB           23         2322-24 S 83 St         488-0344-001         C-2, RB         RB           23         2322-24 S 83 St         488-0344-001         C-2, RB         RB           24         2321 S 82 St         488-0341-000         C-2, RB         RB           25         2318-20 S 82 St         488-0241-000         C-2, RB         RB           26         2317 S 81 St         477-0614-000         C-2, RB         RB           27         2234 S 80 St         477-05900         C-2, RB         RB </td <td>13</td> <td>2319 S 86 St</td> <td>487-0023-003</td> <td>C-2, RB</td> <td>RB</td>	13	2319 S 86 St	487-0023-003	C-2, RB	RB
16       2316 S 85 St       487-0003-003       C-2, RB       RB         17       8416-18 W Lincoln Ave       478-0490-000       C-2, RB       C-2         18       2237-39 S 84 St       478-0492-000       C-2, RB       C-2         19       2315 S 84 St       487-0004-001       C-2, RB       RB         20       2316 S 84 St       488-0373-001       C-2, RB       RB         21       2319-21 S 83 St       488-0352-000       C-2, RB       RB         22       2312 S 83 St       488-0345-000       C-2, RB       RB         23       2322-24 S 83 St       488-0344-001       C-2, RB       RB         24       2321 S 82 St       488-0344-001       C-2, RB       RB         25       2318-20 S 82 St       488-0242-001       C-2, RB       RB         26       2317 S 81 St       488-0218-000       C-2, RB       RB         27       2234 S 81 St       488-0218-000       C-2, RB       RB         28       2316 S 81 St       477-0614-000       C-2, RB       RB         30       2323 S 80 St       477-0595-000       C-2, RB       RB         31       2240 S 79 St       477-0599-001       C-2, RB       RB	14	2317 S 85 St	487-0028-001	C-2, RB	RB
17       8416-18 W Lincoln Ave       478-0490-000       C-2, RB       C-2         18       2237-39 S 84 St       478-0492-000       C-2, RB       C-2         19       2315 S 84 St       487-0004-001       C-2, RB       RB         20       2316 S 84 St       488-0373-001       C-2, RB       RB         21       2319-21 S 83 St       488-0352-000       C-2, RB       RB         22       2312 S 83 St       488-0345-000       C-2, RB       RB         23       2322-24 S 83 St       488-0345-000       C-2, RB       RB         24       2321 S 82 St       488-0327-000       C-2, RB       RB         25       2318-20 S 82 St       488-0221-000       C-2, RB       RB         26       2317 S 81 St       488-0221-000       C-2, RB       RB         27       2234 S 81 St       477-0614-000       C-2, RB       RB         28       2316 S 81 St       477-0510-000       C-2, RB       RB         30       2323 S 80 St       477-0595-000       C-2, RB       RB         31       2240 S 80 St       477-0595-000       C-2, RB       RB         32       2233 S 79 St       477-0570-000       C-2, RB       RB	15	8516 W Lincoln Ave	478-0493-001	C-2, RB	RC
18       2237-39 S 84 St       478-0492-000       C-2, RB       C-2         19       2315 S 84 St       487-0004-001       C-2, RB       RB         20       2316 S 84 St       488-0373-001       C-2, RB       RB         21       2319-21 S 83 St       488-0352-000       C-2, RB       RB         22       2312 S 83 St       488-0345-000       C-2, RB       RB         23       2322-24 S 83 St       488-0344-001       C-2, RB       RB         24       2321 S 82 St       488-0327-000       C-2, RB       RB         25       2318-20 S 82 St       488-0327-000       C-2, RB       RB         26       2317 S 81 St       488-0242-001       C-2, RB       RB         27       2234 S 81 St       488-0261-000       C-2, RB       RB         28       2316 S 81 St       488-0218-000       C-2, RB       RB         29       2237 S 80 St       477-0614-000       C-2, RB       RB         30       2323 S 80 St       477-0595-000       C-2, RB       RB         31       2240 S 80 St       477-0595-000       C-2, RB       RB         32       2233 S 79 St       477-0579-001       C-2, RB       RB	16	2316 S 85 St	487-0003-003	C-2, RB	RB
18       2237-39 S 84 St       478-0492-000       C-2, RB       C-2         19       2315 S 84 St       487-0004-001       C-2, RB       RB         20       2316 S 84 St       488-0373-001       C-2, RB       RB         21       2319-21 S 83 St       488-0352-000       C-2, RB       RB         22       2312 S 83 St       488-0345-000       C-2, RB       RB         23       2322-24 S 83 St       488-0347-000       C-2, RB       RB         24       2321 S 82 St       488-0327-000       C-2, RB       RB         25       2318-20 S 82 St       488-0242-001       C-2, RB       RB         26       2317 S 81 St       488-0261-000       C-2, RB       RB         27       2234 S 81 St       488-0218-000       C-2, RB       RB         28       2316 S 81 St       488-0218-000       C-2, RB       RB         29       2237 S 80 St       477-0610-000       C-2, RB       RB         30       2323 S 80 St       477-0595-000       C-2, RB       RB         31       2240 S 80 St       477-0595-000       C-2, RB       RB         32       2233 S 79 St       477-0576-000       C-2, RB       RB	17	8416-18 W Lincoln Ave	478-0490-000	C-2, RB	C-2
20	18	2237-39 S 84 St	478-0492-000		C-2
21	19	2315 S 84 St	487-0004-001	C-2, RB	RB
22       2312 S 83 St       488-0345-000       C-2, RB       RB         23       2322-24 S 83 St       488-0344-001       C-2, RB       RB         24       2321 S 82 St       488-0327-000       C-2, RB       RB         25       2318-20 S 82 St       488-0242-001       C-2, RB       RB         26       2317 S 81 St       488-0242-000       C-2, RB       RB         27       2234 S 81 St       477-0614-000       C-2, RB       RB         28       2316 S 81 St       488-0218-000       C-2, RB       RB         29       2237 S 80 St       477-0610-000       C-2, RB       RB         30       2323 S 80 St       477-0836-000       C-2, RB       RB         31       2240 S 80 St       477-0595-000       C-2, RB       RB         32       2233 S 79 St       477-0591-000       C-2, RB       RB         33       2240 S 79 St       477-0579-001       C-2, RB       RB         34       2241 S 78 St       477-0576-000       C-2, RB       RB         35       2236 S 78 St       477-0557-000       C-2, RB       RB         36       2240 S 78 ST       477-0550-001       C-2, RB       RB <td< td=""><td>20</td><td>2316 S 84 St</td><td>488-0373-001</td><td>C-2, RB</td><td>RB</td></td<>	20	2316 S 84 St	488-0373-001	C-2, RB	RB
23       2322-24 S 83 St       488-0344-001       C-2, RB       RB         24       2321 S 82 St       488-0327-000       C-2, RB       RB         25       2318-20 S 82 St       488-0242-001       C-2, RB       RB         26       2317 S 81 St       488-0261-000       C-2, RB       RB         27       2234 S 81 St       477-0614-000       C-2, RB       RB         28       2316 S 81 St       488-0218-000       C-2, RB       RB         29       2237 S 80 St       477-0610-000       C-2, RB       RB         30       2323 S 80 St       477-0595-000       C-2, RB       RB         31       2240 S 80 St       477-0595-000       C-2, RB       RB         32       2233 S 79 St       477-0591-000       C-2, RB       RB         33       2240 S 79 St       477-0579-001       C-2, RB       RB         34       2241 S 78 St       477-0576-000       C-2, RB       RB         35       2236 S 78 St       477-0556-000       C-2, RB       RB         36       2240 S 77 St       477-0550-001       C-2, RB       RB         37       7726 W Lincoln Ave       477-0550-001       C-2, RB       RB	21	2319-21 S 83 St	488-0352-000	C-2, RB	RB
24       2321 S 82 St       488-0327-000       C-2, RB       RB         25       2318-20 S 82 St       488-0242-001       C-2, RB       RB         26       2317 S 81 St       488-0261-000       C-2, RB       RB         27       2234 S 81 St       477-0614-000       C-2, RB       RB         28       2316 S 81 St       488-0218-000       C-2, RB       RB         29       2237 S 80 St       477-0610-000       C-2, RB       RB         30       2323 S 80 St       477-0595-000       C-2, RB       RB         31       2240 S 80 St       477-0595-000       C-2, RB       RB         32       2233 S 79 St       477-0591-000       C-2, RB       RB         33       2240 S 79 St       477-0576-000       C-2, RB       RB         34       2241 S 78 St       477-0576-000       C-2, RB       RB         35       2236 S 78 St       477-0556-000       C-2, RB       RB         36       2240 S 78 ST       477-0554-000       C-2, RB       RB         37       7726 W Lincoln Ave       477-0550-001       C-2, RB       RB         39       2233-35 S 77 St       477-0550-001       C-2, RB       RB	22	2312 S 83 St	488-0345-000	C-2, RB	RB
25       2318-20 S 82 St       488-0242-001       C-2, RB       RB         26       2317 S 81 St       488-0261-000       C-2, RB       RB         27       2234 S 81 St       477-0614-000       C-2, RB       RB         28       2316 S 81 St       488-0218-000       C-2, RB       RB         29       2237 S 80 St       477-0610-000       C-2, RB       RB         30       2323 S 80 St       477-0836-000       C-2, RB       RB         31       2240 S 80 St       477-0595-000       C-2, RB       RB         32       2233 S 79 St       477-0591-000       C-2, RB       RB         33       2240 S 79 St       477-0579-001       C-2, RB       RB         34       2241 S 78 St       477-0576-000       C-2, RB       RB         35       2236 S 78 St       477-0557-000       C-2, RB       RB         36       2240 S 78 ST       477-0554-000       C-2, RB       RB         37       7726 W Lincoln Ave       477-0553-000       C-2, RB       RB         39       2233-35 S 77 St       477-0550-001       C-2, RB       RB         40       2317 S 77 St       488-0046-000       C-2, RB       RB	23	2322-24 S 83 St	488-0344-001	C-2, RB	RB
26       2317 S 81 St       488-0261-000       C-2, RB       RB         27       2234 S 81 St       477-0614-000       C-2, RB       RB         28       2316 S 81 St       488-0218-000       C-2, RB       RB         29       2237 S 80 St       477-0610-000       C-2, RB       RB         30       2323 S 80 St       477-0836-000       C-2, RB       RB         31       2240 S 80 St       477-0595-000       C-2, RB       RB         32       2233 S 79 St       477-0591-000       C-2, RB       RB         33       2240 S 79 St       477-0579-001       C-2, RB       RB         34       2241 S 78 St       477-0576-000       C-2, RB       RB         35       2236 S 78 St       477-0557-000       C-2, RB       RB         36       2240 S 78 ST       477-0556-000       C-2, RB       RB         37       7726 W Lincoln Ave       477-0554-000       C-2, RB       RB         38       7718 W Lincoln Ave       477-0550-001       C-2, RB       RB         40       2317 S 77 St       488-0046-000       C-2, RB       RB         41       2232 S 77 St       477-0540-000       C-2, RB       RB	24	2321 S 82 St	488-0327-000	C-2, RB	RB
27       2234 S 81 St       477-0614-000       C-2, RB       RB         28       2316 S 81 St       488-0218-000       C-2, RB       RB         29       2237 S 80 St       477-0610-000       C-2, RB       RB         30       2323 S 80 St       477-0836-000       C-2, RB       RB         31       2240 S 80 St       477-0595-000       C-2, RB       RB         32       2233 S 79 St       477-0591-000       C-2, RB       RB         33       2240 S 79 St       477-0579-001       C-2, RB       RB         34       2241 S 78 St       477-0576-000       C-2, RB       RB         35       2236 S 78 St       477-0557-000       C-2, RB       RB         36       2240 S 78 ST       477-0556-000       C-2, RB       RB         37       7726 W Lincoln Ave       477-0554-000       C-2, RB       RB         38       7718 W Lincoln Ave       477-0550-001       C-2, RB       RB         40       2317 S 77 St       488-0046-000       C-2, RB       RB         41       2232 S 77 St       477-0540-000       C-2, RB       RB         42       2316 S 77 St       488-0025-000       C-2, RB       RB	25	2318-20 S 82 St	488-0242-001	C-2, RB	RB
28       2316 S 81 St       488-0218-000       C-2, RB       RB         29       2237 S 80 St       477-0610-000       C-2, RB       RB         30       2323 S 80 St       477-0836-000       C-2, RB       RB         31       2240 S 80 St       477-0595-000       C-2, RB       RB         32       2233 S 79 St       477-0591-000       C-2, RB       RB         33       2240 S 79 St       477-0579-001       C-2, RB       RB         34       2241 S 78 St       477-0576-000       C-2, RB       RB         35       2236 S 78 St       477-0557-000       C-2, RB       RB         36       2240 S 78 ST       477-0556-000       C-2, RB       RB         37       7726 W Lincoln Ave       477-0554-000       C-2, RB       RB         38       7718 W Lincoln Ave       477-0553-000       C-2, RB       RB         39       2233-35 S 77 St       477-0550-001       C-2, RB       RB         40       2317 S 77 St       488-0046-000       C-2, RB       RB         41       2232 S 77 St       477-0540-000       C-2, RB       RB         42       2316 S 77 St       488-0025-000       C-2, RB       RB	26	2317 S 81 St	488-0261-000	C-2, RB	RB
29       2237 S 80 St       477-0610-000       C-2, RB       RB         30       2323 S 80 St       477-0836-000       C-2, RB       RB         31       2240 S 80 St       477-0595-000       C-2, RB       RB         32       2233 S 79 St       477-0591-000       C-2, RB       RB         33       2240 S 79 St       477-0579-001       C-2, RB       RB         34       2241 S 78 St       477-0576-000       C-2, RB       RB         35       2236 S 78 St       477-0557-000       C-2, RB       RB         36       2240 S 78 ST       477-0556-000       C-2, RB       RB         37       7726 W Lincoln Ave       477-0554-000       C-2, RB       RB         38       7718 W Lincoln Ave       477-0550-001       C-2, RB       RB         40       2317 S 77 St       488-0046-000       C-2, RB       RB         41       2232 S 77 St       477-0540-000       C-2, RB       RB         42       2316 S 77 St       488-0025-000       C-2, RB       RB         43       2255-57 S 76 St       477-0820-000       C-2, RB       RB         44       2315 S 76 St       476-0660-000       C-2, RB       RB <td>27</td> <td>2234 S 81 St</td> <td>477-0614-000</td> <td>C-2, RB</td> <td>RB</td>	27	2234 S 81 St	477-0614-000	C-2, RB	RB
30	28	2316 S 81 St	488-0218-000	C-2, RB	RB
31       2240 S 80 St       477-0595-000       C-2, RB       RB         32       2233 S 79 St       477-0591-000       C-2, RB       RB         33       2240 S 79 St       477-0579-001       C-2, RB       RB         34       2241 S 78 St       477-0576-000       C-2, RB       RB         35       2236 S 78 St       477-0557-000       C-2, RB       RB         36       2240 S 78 ST       477-0556-000       C-2, RB       RB         37       7726 W Lincoln Ave       477-0554-000       C-2, RB       RB         38       7718 W Lincoln Ave       477-0553-000       C-2, RB       RB         39       2233-35 S 77 St       477-0550-001       C-2, RB       RB         40       2317 S 77 St       488-0046-000       C-2, RB       RB         41       2232 S 77 St       477-0540-000       C-2, RB       RB         42       2316 S 77 St       488-0025-000       C-2, RB       RB         43       2255-57 S 76 St       477-0820-000       C-2, RB       RB         44       2315 S 76 St       488-0002-003       C-2, RB       RB         45       2256 S 76 St       476-0660-000       C-2, RB       RB <td>29</td> <td>2237 S 80 St</td> <td>477-0610-000</td> <td>C-2, RB</td> <td>RB</td>	29	2237 S 80 St	477-0610-000	C-2, RB	RB
32       2233 S 79 St       477-0591-000       C-2, RB       RB         33       2240 S 79 St       477-0579-001       C-2, RB       RB         34       2241 S 78 St       477-0576-000       C-2, RB       RB         35       2236 S 78 St       477-0557-000       C-2, RB       RB         36       2240 S 78 ST       477-0556-000       C-2, RB       RB         37       7726 W Lincoln Ave       477-0554-000       C-2, RB       RB         38       7718 W Lincoln Ave       477-0553-000       C-2, RB       RB         39       2233-35 S 77 St       477-0550-001       C-2, RB       RB         40       2317 S 77 St       488-0046-000       C-2, RB       RB         41       2232 S 77 St       477-0540-000       C-2, RB       RB         42       2316 S 77 St       488-0025-000       C-2, RB       RB         43       2255-57 S 76 St       477-0820-000       C-2, RB       RB         44       2315 S 76 St       488-0002-003       C-2, RB       RB         45       2256 S 76 St       476-0660-000       C-2, RB       RB	30	2323 S 80 St	477-0836-000	C-2, RB	RB
33	31	2240 S 80 St	477-0595-000	C-2, RB	RB
34       2241 S 78 St       477-0576-000       C-2, RB       RB         35       2236 S 78 St       477-0557-000       C-2, RB       RB         36       2240 S 78 ST       477-0556-000       C-2, RB       RB         37       7726 W Lincoln Ave       477-0554-000       C-2, RB       RB         38       7718 W Lincoln Ave       477-0553-000       C-2, RB       RB         39       2233-35 S 77 St       477-0550-001       C-2, RB       RB         40       2317 S 77 St       488-0046-000       C-2, RB       RB         41       2232 S 77 St       477-0540-000       C-2, RB       RB         42       2316 S 77 St       488-0025-000       C-2, RB       RB         43       2255-57 S 76 St       477-0820-000       C-2, RB       RB         44       2315 S 76 St       488-0002-003       C-2, RB       RB         44       2315 S 76 St       476-0660-000       C-2, RB       RB	32	2233 S 79 St	477-0591-000	C-2, RB	RB
35       2236 S 78 St       477-0557-000       C-2, RB       RB         36       2240 S 78 ST       477-0556-000       C-2, RB       RB         37       7726 W Lincoln Ave       477-0554-000       C-2, RB       RB         38       7718 W Lincoln Ave       477-0553-000       C-2, RB       RB         39       2233-35 S 77 St       477-0550-001       C-2, RB       RB         40       2317 S 77 St       488-0046-000       C-2, RB       RB         41       2232 S 77 St       477-0540-000       C-2, RB       RB         42       2316 S 77 St       488-0025-000       C-2, RB       RB         43       2255-57 S 76 St       477-0820-000       C-2, RB       RB         44       2315 S 76 St       488-0002-003       C-2, RB       C-2         45       2256 S 76 St       476-0660-000       C-2, RB       RB	33	2240 S 79 St	477-0579-001	C-2, RB	RB
36       2240 S 78 ST       477-0556-000       C-2, RB       RB         37       7726 W Lincoln Ave       477-0554-000       C-2, RB       RB         38       7718 W Lincoln Ave       477-0553-000       C-2, RB       RB         39       2233-35 S 77 St       477-0550-001       C-2, RB       RB         40       2317 S 77 St       488-0046-000       C-2, RB       RB         41       2232 S 77 St       477-0540-000       C-2, RB       RB         42       2316 S 77 St       488-0025-000       C-2, RB       RB         43       2255-57 S 76 St       477-0820-000       C-2, RB       RB         44       2315 S 76 St       488-0002-003       C-2, RB       C-2         45       2256 S 76 St       476-0660-000       C-2, RB       RB	34	2241 S 78 St	477-0576-000	C-2, RB	RB
37       7726 W Lincoln Ave       477-0554-000       C-2, RB       RB         38       7718 W Lincoln Ave       477-0553-000       C-2, RB       RB         39       2233-35 S 77 St       477-0550-001       C-2, RB       RB         40       2317 S 77 St       488-0046-000       C-2, RB       RB         41       2232 S 77 St       477-0540-000       C-2, RB       RB         42       2316 S 77 St       488-0025-000       C-2, RB       RB         43       2255-57 S 76 St       477-0820-000       C-2, RB       RB         44       2315 S 76 St       488-0002-003       C-2, RB       C-2         45       2256 S 76 St       476-0660-000       C-2, RB       RB	35	2236 S 78 St	477-0557-000	C-2, RB	RB
38       7718 W Lincoln Ave       477-0553-000       C-2, RB       RB         39       2233-35 S 77 St       477-0550-001       C-2, RB       RB         40       2317 S 77 St       488-0046-000       C-2, RB       RB         41       2232 S 77 St       477-0540-000       C-2, RB       RB         42       2316 S 77 St       488-0025-000       C-2, RB       RB         43       2255-57 S 76 St       477-0820-000       C-2, RB       RB         44       2315 S 76 St       488-0002-003       C-2, RB       C-2         45       2256 S 76 St       476-0660-000       C-2, RB       RB	36	2240 S 78 ST	477-0556-000	C-2, RB	RB
39	37	7726 W Lincoln Ave	477-0554-000	C-2, RB	RB
40       2317 S 77 St       488-0046-000       C-2, RB       RB         41       2232 S 77 St       477-0540-000       C-2, RB       RB         42       2316 S 77 St       488-0025-000       C-2, RB       RB         43       2255-57 S 76 St       477-0820-000       C-2, RB       RB         44       2315 S 76 St       488-0002-003       C-2, RB       C-2         45       2256 S 76 St       476-0660-000       C-2, RB       RB	38	7718 W Lincoln Ave	477-0553-000	C-2, RB	RB
41       2232 S 77 St       477-0540-000       C-2, RB       RB         42       2316 S 77 St       488-0025-000       C-2, RB       RB         43       2255-57 S 76 St       477-0820-000       C-2, RB       RB         44       2315 S 76 St       488-0002-003       C-2, RB       C-2         45       2256 S 76 St       476-0660-000       C-2, RB       RB	39	2233-35 S 77 St	477-0550-001	C-2, RB	RB
42       2316 S 77 St       488-0025-000       C-2, RB       RB         43       2255-57 S 76 St       477-0820-000       C-2, RB       RB         44       2315 S 76 St       488-0002-003       C-2, RB       C-2         45       2256 S 76 St       476-0660-000       C-2, RB       RB	40	2317 S 77 St	488-0046-000	C-2, RB	RB
43       2255-57 S 76 St       477-0820-000       C-2, RB       RB         44       2315 S 76 St       488-0002-003       C-2, RB       C-2         45       2256 S 76 St       476-0660-000       C-2, RB       RB	41	2232 S 77 St	477-0540-000	C-2, RB	RB
44 2315 S 76 St 488-0002-003 C-2, RB C-2 45 2256 S 76 St 476-0660-000 C-2, RB RB	42	2316 S 77 St	488-0025-000	C-2, RB	RB
45 2256 S 76 St 476-0660-000 C-2, RB RB	43	2255-57 S 76 St	477-0820-000	C-2, RB	RB
· ·	44	2315 S 76 St	488-0002-003	C-2, RB	C-2
46 7530 W Lincoln Ave 476-0659-000 C-2, RB C-2			476-0660-000		
	46	7530 W Lincoln Ave	476-0659-000	C-2, RB	C-2

Map ID	Address	Taxkey	<b>Existing Zoning</b>	Proposed Zoning
47	2316 S 76 St	489-0361-001	C-2, RB	RB
48	2257 S 75 St	476-0655-000	C-2, RB	RB
49	2321 S 75 St	489-0335-000	C-2, RB	RB
50	2318 S 75 St	489-0330-000	C-2, RB	RB
51	2319 S 74 St	489-0307-000	C-2, RB	RB
52	2318 S 74 St	489-0299-000	C-2, RB	RB
53	2323 S 73 St	489-0278-000	C-2, RB	RB
54	2318 S 73 St	489-0270-002	C-2, RB	RB
55	2319 S 72 St	489-0246-000	C-2, RB	RB
EG	2307-2353 S 60 St & 6021-	400 0004 004		DC
56	6023 W Lincoln Ave	490-0001-001	C-2, RB	RC
57	5923 W Lincoln Ave	491-0148-000	C-2, RB	C-2
58	5909 W Lincoln Ave	491-0147-000	C-2, RB	C-2
59	5330 W Lincoln Ave	474-0012-000	C-2	M-1
60	5318 W Lincoln Ave	474-0011-001	M-1, C-2	M-1
61	5300 W Lincoln Ave	474-0010-002	M-1, C-2	M-1
62	52** W Lincoln Ave	474-0010-005	C-2	M-1
63	5132-5202 W Lincoln Ave	474-0008-003	M-1, C-2	M-1
64	5000-16 W Lincoln Ave	474-0007-003	M-1, C-2	M-1

## Nathan Hale

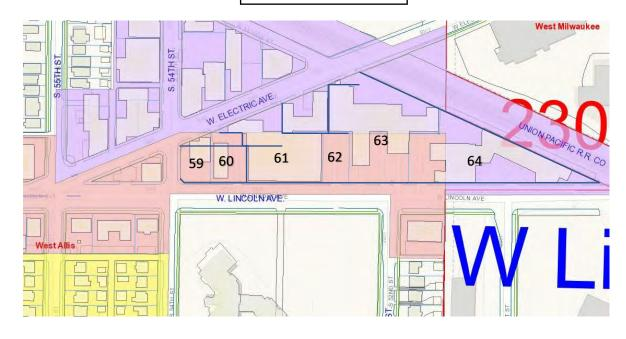






# 

# 51-5300 Block





# CITY OF WEST ALLIS NOTICE OF PUBLIC HEARING

Tuesday, October 18, 2022 7:00 p.m.

Olga Santana 2318 S 73 St West Allis, WI 53219

NOTICE IS HEREBY GIVEN that the Common Council of the City of West Allis will conduct a public hearing on Tuesday October 18, 2022, at 7:00 P.M., or soon thereafter in the Common Council Chambers of West Allis City Hall, 7525 W. Greenfield Avenue, West Allis, Wisconsin on the:

Ordinance to amend section 19.01, the Official West Allis Zoning Map, for certain properties along the W. Lincoln Ave. corridor in alignment with the 2040 Comprehensive Plan.

Additional project information, comments or questions or concerns can be addressed by emailing planning@westalliswi.gov or calling 414-302-8460.

You may express your opinion in writing to the <u>clerk@westalliswi.gov</u>, prior to the meeting, or in person at the public hearing at the above date, time and location.

Dated at West Allis, Wisconsin, this September 16 City Clerk PUBLISH: September 23, 2022 and September 30, 2022 O-2022-0145

#### NONDISCRIMINATION STATEMENT

The City of West Allis does not discriminate against individuals on the basis of race, color, religion, age, marital or veterans' status, sex, national origin, disability or any other legally protected status in the admission or access to, or treatment or employment in, its services, programs or activities.

#### AMERICANS WITH DISABILITIES ACT NOTICE

Upon reasonable notice, the City will furnish appropriate auxiliary aids and services, when necessary, to afford individuals with disabilities an equal opportunity to participate in and enjoy benefits of a service, program or activity provided by the City.

#### LIMITED ENGLISH PROFICIENCY STATEMENT

It is the policy of the City of West Allis to provide language access services to populations of persons with Limited English Proficiency (LEP) who are eligible to be served or likely to be directly affected by our programs. Such services will be focused on providing meaningful access to our programs, services and/or benefits



RE: Ordinance to amend section 19.01, the Official West Allis Zoning Map, for certain properties along the W. Lincoln Ave. corridor in alignment with the 2040 Comprehensive Plan

Dear property owner,

This letter is an invitation to attend the public hearing regarding rezoning properties along the Lincoln Ave corridor. Your property has been identified as a potential candidate for rezoning by the City of West Allis Common Council.

Most proposed rezonings will change a property's zoning from "split" (ex: C-2 commercial and RB residential) to the most appropriate district of the two. Properties directly along Lincoln Ave will typically be adjusted to solely a commercial district while properties that are not directly along Lincoln Ave will typically be adjusted to a residential-only district.

The proposed zoning changes are intended to:

- 1. Eliminate split zoning (where a single property is in multiple zoning districts) to avoid confusion
- 2. Align the corridor's zoning with the 2040 Comprehensive Plan and Future Land Use Map
- 3. Encourage more organized and consistent development
- 4. Guide future development towards the City's vision of a vibrant, active, commercial and residential mixed-use corridor

#### What this means for you

Zoning districts determine what uses are allowed and how a given property can be built upon. In most cases, rezoned properties will be unaffected. If rezoned, any existing uses will be allowed to continue to operate. Rezoning may impact what a property can be used for in the future and how new structures on the property can be built.

#### **Public Meeting Information**

**Location:** City Hall, 7525 W. Greenfield Ave.

**Date:** Tuesday, October 18

**Time:** 7:00 pm

If you have questions, please contact the Planning & Zoning office at <u>planning@westalliswi.gov</u>, or by calling Steve Schaer at (414) 302-8466 or Zac Roder at (414) 302-8465.

Steven J. Schaer, AICP


Manager, Planning & Zoning Office


# **Lincoln Ave Corridor Rezonings**

11601 W Lincoln Ave - 2606-10 S 117 St	Map ID	Address	Taxkey	Existing Zoning	
2005-105 T17 ST 2 9333 W Lincoln Ave 486-0012-001 RA-3, RC C-2 3 2213 S 93 St 479-0775-000 C-2, RB RB 4 2214 S 93 St 479-0802-000 C-2, RB RB 5 2215 S 92 St 479-096-000 C-2, RB RB 6 9121-27 W Lincoln Ave 487-0091-000 C-2, RB C-2 7 9105 W Lincoln Ave 487-0091-000 C-2, RB C-2 8 8733 W Lincoln Ave 487-0011-000 C-2, RB C-2 9 8727 W Lincoln Ave 487-0012-000 C-2, RB C-2 10 8723 W Lincoln Ave 487-0013-000 C-2, RB C-2 11 8717 W Lincoln Ave 487-0013-000 C-2, RB C-2 12 87** W Lincoln Ave 487-0017-001 C-2, RB C-2 13 2319 S 86 St 487-0023-003 C-2, RB RB 14 2317 S 85 St 487-0023-003 C-2, RB RB 15 8516 W Lincoln Ave 478-0493-001 C-2, RB RB 16 2316 S 85 St 487-003-003 C-2, RB RB 17 8416-18 W Lincoln Ave 478-0490-000 C-2, RB RB 18 2237-39 S 84 St 478-0492-000 C-2, RB RB 20 2316 S 84 St 487-0024-000 C-2, RB RB 21 2319-21 S 83 St 488-0352-000 C-2, RB RB 22 2312 S 83 St 488-0352-000 C-2, RB RB 23 2322-24 S 83 St 488-0352-000 C-2, RB RB 24 2321 S 82 St 488-0327-000 C-2, RB RB 25 2318-20 S 82 St 488-0345-000 C-2, RB RB 26 2317 S 81 St 488-0344-001 C-2, RB RB 27 2234 S 81 St 488-034-000 C-2, RB RB 28 2316 S 81 St 488-034-000 C-2, RB RB 29 2237 S 80 St 488-034-000 C-2, RB RB 20 2316 S 84 St 488-034-000 C-2, RB RB 21 2319-21 S 83 St 488-034-000 C-2, RB RB 24 2321 S 82 St 488-0327-000 C-2, RB RB 25 2318-20 S 82 St 488-0327-000 C-2, RB RB 26 2317 S 81 St 488-034-000 C-2, RB RB 27 2234 S 81 St 488-034-000 C-2, RB RB 28 236 S 81 St 488-034-000 C-2, RB RB 29 2237 S 80 St 477-0614-000 C-2, RB RB 30 2232 S 80 St 477-0636-000 C-2, RB RB 31 2240 S 80 St 477-0595-000 C-2, RB RB 32 2233 S 79 St 477-0556-000 C-2, RB RB 33 2240 S 78 St 477-0556-000 C-2, RB RB 34 2241 S 78 St 477-0556-000 C-2, RB RB 35 2236 S 76 St 477-0550-001 C-2, RB RB 36 2240 S 78 ST 477-0550-001 C-2, RB RB 37 7726 W Lincoln Ave 477-0550-000 C-2, RB RB 38 7718 W Lincoln Ave 477-0550-000 C-2, RB RB 39 2233-35 S 77 St 477-0550-000 C-2, RB RB 31 2240 S 78 St 477-0550-000 C-2, RB RB 31 2240 S 76 St 477-0550-000 C-2, RB RB 31 2255-57 S 76 St 477-0560-000 C-2, RB RB 34 2255-57 S 76 St	1	11601 W Lincoln Ave -	183 0000 003		PC
3	ı	2606-10 S 117 St	403-9999-002	NA-1, NA-3, NO	NO
4         2214 S 93 St         479-0802-000         C-2, RB         RB           5         2215 S 92 St         479-0796-000         C-2, RB         C-2           6         9121-27 W Lincoln Ave         487-0091-000         C-2, RB         C-2           7         9105 W Lincoln Ave         487-0011-000         C-2, RB         C-2           8         8733 W Lincoln Ave         487-0012-000         C-2, RB         C-2           9         8727 W Lincoln Ave         487-0013-000         C-2, RB         C-2           10         8723 W Lincoln Ave         487-0013-000         C-2, RB         C-2           11         8717 W Lincoln Ave         487-0014-000         C-2, RB         C-2           12         87** W Lincoln Ave         487-0023-003         C-2, RB         C-2           13         2319 S 86 St         487-0028-001         C-2, RB         RB           14         2317 S 85 St         487-0028-001         C-2, RB         RB           15         8516 W Lincoln Ave         478-0493-001         C-2, RB         RB           17         8416-18 W Lincoln Ave         478-0492-000         C-2, RB         RB           17         8416-18 W Lincoln Ave         478-0492-000		9333 W Lincoln Ave	486-0012-001	RA-3, RC	C-2
5         2215 S 92 St         479-0796-000         C-2, RB         RB           6         9121-27 W Lincoln Ave         487-0091-000         C-2, RB         C-2           7         9105 W Lincoln Ave         487-0010-000         C-2, RB         C-2           8         8733 W Lincoln Ave         487-0011-000         C-2, RB         C-2           9         8727 W Lincoln Ave         487-0013-000         C-2, RB         C-2           10         8723 W Lincoln Ave         487-0014-000         C-2, RB         C-2           11         8717 W Lincoln Ave         487-0014-000         C-2, RB         C-2           12         87** W Lincoln Ave         487-0023-003         C-2, RB         C-2           13         2319 S 86 St         487-0028-001         C-2, RB         RB           14         2317 S 85 St         487-0028-001         C-2, RB         RB           15         8516 W Lincoln Ave         478-0493-001         C-2, RB         RC           16         2316 S 85 St         487-0003-003         C-2, RB         RB           17         8416-18 W Lincoln Ave         478-0490-000         C-2, RB         C-2           18         22315 S 84 St         487-0001-000         C-2, RB	3	2213 S 93 St	479-0775-000	C-2, RB	RB
6 9121-27 W Lincoln Ave 487-0091-000 C-2, RB C-2 7 9105 W Lincoln Ave 487-0088-001 C-2, RB C-2 8 8733 W Lincoln Ave 487-0011-000 C-2, RB C-2 9 8727 W Lincoln Ave 487-0012-000 C-2, RB C-2 10 8723 W Lincoln Ave 487-0013-000 C-2, RB C-2 11 8717 W Lincoln Ave 487-0013-000 C-2, RB C-2 12 87** W Lincoln Ave 487-0017-001 C-2, RB C-2 13 2319 S 86 St 487-0023-003 C-2, RB RB 14 2317 S 85 St 487-0023-003 C-2, RB RB 15 8516 W Lincoln Ave 478-0493-001 C-2, RB RB 16 2316 S 85 St 487-003-003 C-2, RB RB 17 8416-18 W Lincoln Ave 478-0493-001 C-2, RB RB 17 8416-18 W Lincoln Ave 478-0490-000 C-2, RB RB 18 2237-39 S 84 St 478-0492-000 C-2, RB RB 20 2316 S 84 St 488-0373-001 C-2, RB RB 21 2319-21 S 83 St 488-0345-000 C-2, RB RB 22 2312 S 83 St 488-0345-000 C-2, RB RB 23 2322-24 S 83 St 488-0345-000 C-2, RB RB 24 2321 S 82 St 488-0344-001 C-2, RB RB 25 2318-20 S 82 St 488-0344-001 C-2, RB RB 26 2317 S 81 St 488-0241-000 C-2, RB RB 27 2234 S 81 St 488-0261-000 C-2, RB RB 28 2316 S 81 St 488-0261-000 C-2, RB RB 29 2237 S 80 St 477-0614-000 C-2, RB RB 29 2237 S 80 St 477-0636-000 C-2, RB RB 30 2323 S 80 St 477-0836-000 C-2, RB RB 31 2240 S 80 St 477-0836-000 C-2, RB RB 32 2233 S 79 St 477-0595-000 C-2, RB RB 33 2240 S 79 St 477-0595-000 C-2, RB RB 34 2241 S 78 St 477-0595-000 C-2, RB RB 35 2236 S 78 St 477-0595-000 C-2, RB RB 36 2240 S 79 St 477-0595-000 C-2, RB RB 37 7726 W Lincoln Ave 477-0554-000 C-2, RB RB 38 7718 W Lincoln Ave 477-0554-000 C-2, RB RB 39 2233 S S 77 St 477-0554-000 C-2, RB RB 40 2315 S 75 St 477-0540-000 C-2, RB RB 41 2232 S 77 St 477-0540-000 C-2, RB RB 42 2316 S 77 St 488-0025-000 C-2, RB RB 43 2255-57 S 76 St 477-0600-000 C-2, RB RB 44 2315 S 76 St 477-0600-000 C-2, RB RB 45 2256 S 76 St 477-0600-000 C-2, RB RB 46 2315 S 76 St 477-0600-000 C-2, RB RB 47 2236 S 77 St 477-0600-000 C-2, RB RB 48 2255-57 S 76 St 477-0600-000 C-2, RB RB 48 2255-57 S 76 St 477-0600-000 C-2, RB RB		2214 S 93 St	479-0802-000	C-2, RB	RB
7 9105 W Lincoln Ave 487-0088-001 C-2, RB C-2 8 8733 W Lincoln Ave 487-0011-000 C-2, RB C-2 9 8727 W Lincoln Ave 487-0013-000 C-2, RB C-2 10 8723 W Lincoln Ave 487-0013-000 C-2, RB C-2 11 8717 W Lincoln Ave 487-0013-000 C-2, RB C-2 12 87** W Lincoln Ave 487-0014-000 C-2, RB C-2 13 2319 S 86 St 487-0023-003 C-2, RB RB 14 2317 S 85 St 487-0028-001 C-2, RB RB 15 8516 W Lincoln Ave 478-0493-001 C-2, RB RB 16 2316 S 85 St 487-00208-001 C-2, RB RB 17 8416-18 W Lincoln Ave 478-0490-000 C-2, RB RB 18 2237-39 S 84 St 487-0004-001 C-2, RB RB 19 2315 S 84 St 487-0004-001 C-2, RB RB 20 2316 S 84 St 488-0373-001 C-2, RB RB 21 2319-21 S 83 St 488-0352-000 C-2, RB RB 22 2312 S 83 St 488-0352-000 C-2, RB RB 23 2322-24 S 83 St 488-0344-001 C-2, RB RB 24 2321 S 82 St 488-0344-001 C-2, RB RB 25 2318-20 S 82 St 488-0344-001 C-2, RB RB 26 2317 S 81 St 488-0344-001 C-2, RB RB 27 2234 S 81 St 488-0344-001 C-2, RB RB 28 23 2322-24 S 83 St 488-03404-001 C-2, RB RB 29 2312 S 82 St 488-0342-000 C-2, RB RB 20 2316 S 82 St 488-03404-001 C-2, RB RB 21 2319-21 S 83 St 488-0240-001 C-2, RB RB 22 2312 S 83 St 488-0344-001 C-2, RB RB 23 2322-24 S 83 St 488-0344-001 C-2, RB RB 24 2321 S 82 St 488-0344-001 C-2, RB RB 25 2318-20 S 82 St 488-0240-001 C-2, RB RB 26 2317 S 81 St 488-0240-001 C-2, RB RB 27 2234 S 81 St 488-0240-000 C-2, RB RB 28 2316 S 81 St 488-0240-000 C-2, RB RB 30 2323 S 80 St 477-0614-000 C-2, RB RB 31 2240 S 80 St 477-0595-000 C-2, RB RB 32 2233 S 80 St 477-0595-000 C-2, RB RB 33 2240 S 79 St 477-0595-000 C-2, RB RB 34 2241 S 78 St 477-0557-000 C-2, RB RB 35 2236 S 78 St 477-0557-000 C-2, RB RB 36 2240 S 78 ST 477-0556-000 C-2, RB RB 37 7726 W Lincoln Ave 477-0553-000 C-2, RB RB 38 7718 W Lincoln Ave 477-0550-000 C-2, RB RB 39 2233 S 80 St 477-0550-000 C-2, RB RB 40 2315 S 76 St 476-0660-000 C-2, RB RB 41 2232 S 77 St 488-0025-000 C-2, RB RB 42 2316 S 77 St 488-0025-000 C-2, RB RB 43 2255-57 S 76 St 476-0660-000 C-2, RB RB 44 2315 S 76 St 476-0660-000 C-2, RB RB	5	2215 S 92 St	479-0796-000	C-2, RB	RB
8 8733 W Lincoln Ave 487-0011-000 C-2, RB C-2 9 8727 W Lincoln Ave 487-0012-000 C-2, RB C-2 10 8723 W Lincoln Ave 487-0013-000 C-2, RB C-2 11 8717 W Lincoln Ave 487-0014-000 C-2, RB C-2 12 87** W Lincoln Ave 487-0014-001 C-2, RB C-2 13 2319 S 86 St 487-0028-003 C-2, RB RB 14 2317 S 85 St 487-0028-001 C-2, RB RB 15 8516 W Lincoln Ave 478-0493-001 C-2, RB RB 16 2316 S 85 St 487-0028-001 C-2, RB RB 17 8416-18 W Lincoln Ave 478-0493-001 C-2, RB RB 18 2237-39 S 84 St 487-0003-003 C-2, RB RB 19 2315 S 84 St 487-0004-000 C-2, RB C-2 19 2315 S 84 St 488-0492-000 C-2, RB RB 20 2316 S 84 St 488-0345-000 C-2, RB RB 21 2319-21 S 83 St 488-0345-000 C-2, RB RB 22 2312 S 83 St 488-0344-001 C-2, RB RB 23 2322-24 S 83 St 488-0344-001 C-2, RB RB 24 2321 S 82 St 488-0342-000 C-2, RB RB 25 2318-20 S 82 St 488-0342-000 C-2, RB RB 26 2317 S 81 St 488-0261-000 C-2, RB RB 27 2234 S 81 St 488-0261-000 C-2, RB RB 28 23 18 S 81 St 488-0261-000 C-2, RB RB 29 2237 S 80 St 477-0614-000 C-2, RB RB 30 2323 S 80 St 477-0614-000 C-2, RB RB 31 2240 S 80 St 477-0614-000 C-2, RB RB 32 2233 S 80 St 477-0614-000 C-2, RB RB 33 2220 S 82 St 488-0261-000 C-2, RB RB 34 2240 S 79 St 477-0595-000 C-2, RB RB 35 2233 S 79 St 477-0595-000 C-2, RB RB 36 2240 S 78 ST 477-0576-000 C-2, RB RB 37 7726 W Lincoln Ave 477-0556-000 C-2, RB RB 38 7718 W Lincoln Ave 477-0556-000 C-2, RB RB 39 2233-3 S 87 St 477-0556-000 C-2, RB RB 40 2317 S 77 St 488-0025-000 C-2, RB RB 41 2232 S 77 St 477-0550-000 C-2, RB RB 42 2231 S 77 St 488-0025-000 C-2, RB RB 43 2255-57 S 76 St 477-0550-000 C-2, RB RB 44 2315 S 76 St 477-0550-000 C-2, RB RB 45 2256 S 76 St 477-0560-000 C-2, RB RB 46 2255-57 S 76 St 477-0550-000 C-2, RB RB 47 2236 S 77 St 477-0550-000 C-2, RB RB 48 2255-57 S 76 St 477-0560-000 C-2, RB RB 48 2255-57 S 76 St 477-0560-000 C-2, RB RB 48 2255-57 S 76 St 477-0560-000 C-2, RB RB 49 2255-57 S 76 St 477-0560-000 C-2, RB RB 40 2316 S 77 St 488-0025-000 C-2, RB RB 41 2232 S 77 St 477-0560-000 C-2, RB RB 42 2316 S 77 St 488-0025-000 C-2, RB RB 43 2255-57 S 76 St 477-0560-000	6	9121-27 W Lincoln Ave	487-0091-000	C-2, RB	C-2
9 8727 W Lincoln Ave 487-0012-000 C-2, RB C-2 10 8723 W Lincoln Ave 487-0013-000 C-2, RB C-2 11 8717 W Lincoln Ave 487-0014-000 C-2, RB C-2 12 87** W Lincoln Ave 487-0017-001 C-2, RB C-2 13 2319 S 86 St 487-0023-003 C-2, RB RB 14 2317 S 85 St 487-0023-001 C-2, RB RB 15 8516 W Lincoln Ave 478-0493-001 C-2, RB RB 16 2316 S 85 St 487-0003-003 C-2, RB RB 17 8416-18 W Lincoln Ave 478-0493-001 C-2, RB RB 17 8416-18 W Lincoln Ave 478-0490-000 C-2, RB RB 19 2315 S 84 St 487-0004-001 C-2, RB RB 20 2316 S 84 St 488-0373-001 C-2, RB RB 21 2319-21 S 83 St 488-0352-000 C-2, RB RB 22 2312 S 83 St 488-0352-000 C-2, RB RB 23 2322-24 S 83 St 488-0352-000 C-2, RB RB 24 2321 S 82 St 488-0352-000 C-2, RB RB 25 2318-20 S 82 St 488-0327-000 C-2, RB RB 26 2317 S 81 St 488-0327-000 C-2, RB RB 27 2234 S 81 St 488-0327-000 C-2, RB RB 28 2318-20 S 82 St 488-0242-001 C-2, RB RB 29 2237 S 80 St 488-0242-001 C-2, RB RB 20 2316 S 81 St 488-0242-001 C-2, RB RB 21 2319-21 S 83 St 488-0242-001 C-2, RB RB 22 2312 S 83 St 488-0242-001 C-2, RB RB 23 2322-34 S 81 St 488-0240-000 C-2, RB RB 24 2321 S 81 St 488-0240-000 C-2, RB RB 25 2318-20 S 82 St 488-0240-000 C-2, RB RB 26 2317 S 81 St 488-0261-000 C-2, RB RB 27 2234 S 81 St 488-0261-000 C-2, RB RB 28 2316 S 81 St 488-0261-000 C-2, RB RB 29 2237 S 80 St 477-0610-000 C-2, RB RB 30 2323 S 80 St 477-0610-000 C-2, RB RB 31 2240 S 80 St 477-0690-000 C-2, RB RB 32 2223 S 79 St 477-0690-000 C-2, RB RB 33 2240 S 79 St 477-0590-000 C-2, RB RB 34 2241 S 78 St 477-0590-000 C-2, RB RB 35 2236 S 78 St 477-0590-000 C-2, RB RB 36 2240 S 79 St 477-0590-000 C-2, RB RB 37 7726 W Lincoln Ave 477-0550-000 C-2, RB RB 39 2233-S5 S 77 St 477-0550-000 C-2, RB RB 40 2315 S 76 St 478-0600-000 C-2, RB RB 41 2232 S 77 St 477-0560-000 C-2, RB RB 42 2316 S 77 St 477-0560-000 C-2, RB RB 43 2255-57 S 76 St 477-0600-000 C-2, RB RB 44 2315 S 76 St 478-0600-000 C-2, RB RB 44 2315 S 76 St 478-0600-000 C-2, RB RB 45 2256 S 76 St 476-0600-000 C-2, RB RB	7	9105 W Lincoln Ave	487-0088-001	C-2, RB	C-2
10 8723 W Lincoln Ave 487-0013-000 C-2, RB C-2 11 8717 W Lincoln Ave 487-0014-000 C-2, RB C-2 12 87** W Lincoln Ave 487-0017-001 C-2, RB C-2 13 2319 S 86 St 487-0023-003 C-2, RB RB 14 2317 S 85 St 487-0028-001 C-2, RB RB 15 8516 W Lincoln Ave 478-0493-001 C-2, RB RB 16 2316 S 85 St 487-003-003 C-2, RB RB 17 8416-18 W Lincoln Ave 478-0493-001 C-2, RB RB 17 8416-18 W Lincoln Ave 478-0493-000 C-2, RB C-2 18 2237-39 S 84 St 487-0004-000 C-2, RB RB 20 2316 S 84 St 487-0004-001 C-2, RB RB 21 2319-21 S 83 St 488-0352-000 C-2, RB RB 22 2312 S 83 St 488-0352-000 C-2, RB RB 23 2322-24 S 83 St 488-0345-000 C-2, RB RB 24 2321 S 82 St 488-0345-000 C-2, RB RB 25 2318-20 S 82 St 488-0345-000 C-2, RB RB 26 2317 S 81 St 488-0345-000 C-2, RB RB 27 2234 S 81 St 488-034001 C-2, RB RB 28 2316 S 81 St 488-0242-001 C-2, RB RB 29 2237 S 80 St 488-0242-001 C-2, RB RB 20 2316 S 84 St 488-0345-000 C-2, RB RB 21 2339-21 S 83 St 488-0345-000 C-2, RB RB 22 2318-20 S 82 St 488-0242-001 C-2, RB RB 23 2322-24 S 83 St 488-0242-001 C-2, RB RB 24 2321 S 81 St 488-0240-000 C-2, RB RB 25 2318-20 S 82 St 488-0240-000 C-2, RB RB 26 2317 S 81 St 488-0240-000 C-2, RB RB 27 2234 S 81 St 477-0614-000 C-2, RB RB 28 2316 S 81 St 477-0614-000 C-2, RB RB 30 2323 S 80 St 477-0610-000 C-2, RB RB 31 2240 S 80 St 477-0610-000 C-2, RB RB 32 2233 S 79 St 477-0610-000 C-2, RB RB 33 2240 S 79 St 477-06595-000 C-2, RB RB 34 2241 S 78 St 477-0595-000 C-2, RB RB 35 2236 S 78 St 477-0595-000 C-2, RB RB 36 2240 S 79 St 477-0595-000 C-2, RB RB 37 7726 W Lincoln Ave 477-0556-000 C-2, RB RB 38 7718 W Lincoln Ave 477-0556-000 C-2, RB RB 39 2233-35 S 77 St 477-0556-000 C-2, RB RB 40 2317 S 77 St 488-0046-000 C-2, RB RB 41 2232 S 77 St 477-0550-000 C-2, RB RB 42 2316 S 77 St 477-0550-000 C-2, RB RB 43 2255-57 S 76 St 477-06000 C-2, RB RB 44 2315 S 76 St 476-0660-000 C-2, RB RB 44 2315 S 76 St 476-0660-000 C-2, RB RB 44 2315 S 76 St 476-0660-000 C-2, RB RB	8	8733 W Lincoln Ave	487-0011-000	C-2, RB	C-2
11         8717 W Lincoln Ave         487-0014-000         C-2, RB         C-2           12         87** W Lincoln Ave         487-0017-001         C-2, RB         C-2           13         2319 S 86 St         487-0023-003         C-2, RB         RB           14         2317 S 85 St         487-0028-001         C-2, RB         RB           15         8516 W Lincoln Ave         478-0493-001         C-2, RB         RC           16         2316 S 85 St         487-0003-003         C-2, RB         RB           17         8416-18 W Lincoln Ave         478-0492-000         C-2, RB         C-2           18         2237-39 S 84 St         478-0492-000         C-2, RB         C-2           19         2315 S 84 St         487-0004-001         C-2, RB         RB           20         2316 S 84 St         488-0373-001         C-2, RB         RB           21         2319-21 S 83 St         488-0352-000         C-2, RB         RB           22         2312 S 83 St         488-0345-000         C-2, RB         RB           23         2322-24 S 83 St         488-0327-000         C-2, RB         RB           24         2321 S 82 St         488-0241-001         C-2, RB         RB <td>9</td> <td>8727 W Lincoln Ave</td> <td>487-0012-000</td> <td>C-2, RB</td> <td>C-2</td>	9	8727 W Lincoln Ave	487-0012-000	C-2, RB	C-2
12 87** W Lincoln Ave 487-0017-001 C-2, RB RB RB   13 2319 S 86 St 487-0023-003 C-2, RB RB   14 2317 S 85 St 487-0028-001 C-2, RB RB   15 8516 W Lincoln Ave 478-0493-001 C-2, RB RB   16 2316 S 85 St 487-0003-003 C-2, RB RB   17 8416-18 W Lincoln Ave 478-0490-000 C-2, RB C-2   18 2237-39 S 84 St 478-0492-000 C-2, RB C-2   19 2315 S 84 St 487-0004-001 C-2, RB RB   20 2316 S 84 St 487-0004-001 C-2, RB RB   20 2316 S 84 St 488-0373-001 C-2, RB RB   21 2319-21 S 83 St 488-0352-000 C-2, RB RB   22 2312 S 83 St 488-0345-000 C-2, RB RB   23 2322-24 S 83 St 488-0344-001 C-2, RB RB   24 2321 S 82 St 488-0344-001 C-2, RB RB   25 2318-20 S 82 St 488-0242-001 C-2, RB RB   26 2317 S 81 St 488-0242-001 C-2, RB RB   27 2234 S 81 St 488-0261-000 C-2, RB RB   28 2316 S 81 St 488-0261-000 C-2, RB RB   29 2237 S 80 St 477-0614-000 C-2, RB RB   29 2237 S 80 St 477-0614-000 C-2, RB RB   30 2323 S 80 St 477-0595-000 C-2, RB RB   31 2240 S 80 St 477-0595-000 C-2, RB RB   32 2233 S 79 St 477-0596-000 C-2, RB RB   33 2240 S 79 St 477-0596-000 C-2, RB RB   34 2241 S 78 St 477-0576-000 C-2, RB RB   35 2236 S 78 St 477-0576-000 C-2, RB RB   36 2240 S 78 ST 477-0576-000 C-2, RB RB   37 7726 W Lincoln Ave 477-0554-000 C-2, RB RB   38 7718 W Lincoln Ave 477-0553-000 C-2, RB RB   39 2233-35 S 77 St 477-0550-001 C-2, RB RB   40 22315 S 77 St 488-0025-000 C-2, RB RB   41 2232 S 77 St 488-0025-000 C-2, RB RB   42 2316 S 78 St 477-0550-001 C-2, RB RB   43 2255-57 S 76 St 477-0550-000 C-2, RB RB   44 2316 S 77 St 488-0025-000 C-2, RB RB   45 2256 S 76 St 476-0660-000 C-2, RB RB   46 2256 S 76 St 476-0660-000 C-2, RB RB   47 2256 S 76 St 476-0660-000 C-2, RB RB   48 2256 S 76 St 476-0660-000 C-2, RB RB   48 2256 S 76 St 476-0660-000 C-2, RB RB   48 2255-57 S 76 St 477-05000 C-2, RB RB   48 2255-57 S 76 St 477-05000 C-2, RB RB   48 2255-57 S 76 St 477-05000 C-2, RB RB   48 2255-57 S 76 St 477-05000 C-2, RB RB   48 2255-57 S 76 St 477-05000 C-2, RB RB   48 2255-57 S 76 St 477-05000 C-2, RB RB   48 2255-57 S 76 St 477-05000 C-2, RB RB   48 2255-57 S 76	10	8723 W Lincoln Ave	487-0013-000	C-2, RB	C-2
13	11	8717 W Lincoln Ave	487-0014-000	C-2, RB	C-2
14       2317 S 85 St       487-0028-001       C-2, RB       RB         15       8516 W Lincoln Ave       478-0493-001       C-2, RB       RC         16       2316 S 85 St       487-0003-003       C-2, RB       RB         17       8416-18 W Lincoln Ave       478-0490-000       C-2, RB       C-2         18       2237-39 S 84 St       478-0492-000       C-2, RB       C-2         19       2315 S 84 St       487-0004-001       C-2, RB       RB         20       2316 S 84 St       488-0352-000       C-2, RB       RB         21       2319-21 S 83 St       488-0345-000       C-2, RB       RB         22       2312 S 83 St       488-0345-000       C-2, RB       RB         23       2322-24 S 83 St       488-0344-001       C-2, RB       RB         24       2321 S 82 St       488-0327-000       C-2, RB       RB         25       2318-20 S 82 St       488-0261-000       C-2, RB       RB         26       2317 S 81 St       488-0261-000       C-2, RB       RB         27       2234 S 81 St       477-0614-000       C-2, RB       RB         28       2316 S 81 St       488-0218-000       C-2, RB       RB     <	12	87** W Lincoln Ave	487-0017-001	C-2, RB	C-2
15         8516 W Lincoln Ave         478-0493-001         C-2, RB         RB           16         2316 S 85 St         487-0003-003         C-2, RB         RB           17         8416-18 W Lincoln Ave         478-0490-000         C-2, RB         C-2           18         2237-39 S 84 St         478-0492-000         C-2, RB         C-2           19         2315 S 84 St         487-0004-001         C-2, RB         RB           20         2316 S 84 St         488-0373-001         C-2, RB         RB           21         2319-21 S 83 St         488-0352-000         C-2, RB         RB           21         2319-21 S 83 St         488-0345-000         C-2, RB         RB           23         2322-24 S 83 St         488-0344-001         C-2, RB         RB           23         2322-24 S 83 St         488-0344-001         C-2, RB         RB           24         2321 S 82 St         488-0341-000         C-2, RB         RB           25         2318-20 S 82 St         488-0241-000         C-2, RB         RB           26         2317 S 81 St         477-0614-000         C-2, RB         RB           27         2234 S 80 St         477-05900         C-2, RB         RB </td <td>13</td> <td>2319 S 86 St</td> <td>487-0023-003</td> <td>C-2, RB</td> <td>RB</td>	13	2319 S 86 St	487-0023-003	C-2, RB	RB
16       2316 S 85 St       487-0003-003       C-2, RB       RB         17       8416-18 W Lincoln Ave       478-0490-000       C-2, RB       C-2         18       2237-39 S 84 St       478-0492-000       C-2, RB       C-2         19       2315 S 84 St       487-0004-001       C-2, RB       RB         20       2316 S 84 St       488-0373-001       C-2, RB       RB         21       2319-21 S 83 St       488-0352-000       C-2, RB       RB         22       2312 S 83 St       488-0345-000       C-2, RB       RB         23       2322-24 S 83 St       488-0344-001       C-2, RB       RB         24       2321 S 82 St       488-0344-001       C-2, RB       RB         25       2318-20 S 82 St       488-0242-001       C-2, RB       RB         26       2317 S 81 St       488-0218-000       C-2, RB       RB         27       2234 S 81 St       488-0218-000       C-2, RB       RB         28       2316 S 81 St       477-0614-000       C-2, RB       RB         30       2323 S 80 St       477-0595-000       C-2, RB       RB         31       2240 S 79 St       477-0599-001       C-2, RB       RB	14	2317 S 85 St	487-0028-001	C-2, RB	RB
17       8416-18 W Lincoln Ave       478-0490-000       C-2, RB       C-2         18       2237-39 S 84 St       478-0492-000       C-2, RB       C-2         19       2315 S 84 St       487-0004-001       C-2, RB       RB         20       2316 S 84 St       488-0373-001       C-2, RB       RB         21       2319-21 S 83 St       488-0352-000       C-2, RB       RB         22       2312 S 83 St       488-0345-000       C-2, RB       RB         23       2322-24 S 83 St       488-0345-000       C-2, RB       RB         24       2321 S 82 St       488-0327-000       C-2, RB       RB         25       2318-20 S 82 St       488-0221-000       C-2, RB       RB         26       2317 S 81 St       488-0221-000       C-2, RB       RB         27       2234 S 81 St       477-0614-000       C-2, RB       RB         28       2316 S 81 St       477-0510-000       C-2, RB       RB         30       2323 S 80 St       477-0595-000       C-2, RB       RB         31       2240 S 80 St       477-0595-000       C-2, RB       RB         32       2233 S 79 St       477-0570-000       C-2, RB       RB	15	8516 W Lincoln Ave	478-0493-001	C-2, RB	RC
18       2237-39 S 84 St       478-0492-000       C-2, RB       C-2         19       2315 S 84 St       487-0004-001       C-2, RB       RB         20       2316 S 84 St       488-0373-001       C-2, RB       RB         21       2319-21 S 83 St       488-0352-000       C-2, RB       RB         22       2312 S 83 St       488-0345-000       C-2, RB       RB         23       2322-24 S 83 St       488-0344-001       C-2, RB       RB         24       2321 S 82 St       488-0327-000       C-2, RB       RB         25       2318-20 S 82 St       488-0327-000       C-2, RB       RB         26       2317 S 81 St       488-0242-001       C-2, RB       RB         27       2234 S 81 St       488-0261-000       C-2, RB       RB         28       2316 S 81 St       488-0218-000       C-2, RB       RB         29       2237 S 80 St       477-0614-000       C-2, RB       RB         30       2323 S 80 St       477-0595-000       C-2, RB       RB         31       2240 S 80 St       477-0595-000       C-2, RB       RB         32       2233 S 79 St       477-0579-001       C-2, RB       RB	16	2316 S 85 St	487-0003-003	C-2, RB	RB
18       2237-39 S 84 St       478-0492-000       C-2, RB       C-2         19       2315 S 84 St       487-0004-001       C-2, RB       RB         20       2316 S 84 St       488-0373-001       C-2, RB       RB         21       2319-21 S 83 St       488-0352-000       C-2, RB       RB         22       2312 S 83 St       488-0345-000       C-2, RB       RB         23       2322-24 S 83 St       488-0347-000       C-2, RB       RB         24       2321 S 82 St       488-0327-000       C-2, RB       RB         25       2318-20 S 82 St       488-0242-001       C-2, RB       RB         26       2317 S 81 St       488-0261-000       C-2, RB       RB         27       2234 S 81 St       488-0218-000       C-2, RB       RB         28       2316 S 81 St       488-0218-000       C-2, RB       RB         29       2237 S 80 St       477-0610-000       C-2, RB       RB         30       2323 S 80 St       477-0595-000       C-2, RB       RB         31       2240 S 80 St       477-0595-000       C-2, RB       RB         32       2233 S 79 St       477-0576-000       C-2, RB       RB	17	8416-18 W Lincoln Ave	478-0490-000	C-2, RB	C-2
20	18	2237-39 S 84 St	478-0492-000		C-2
21	19	2315 S 84 St	487-0004-001	C-2, RB	RB
22       2312 S 83 St       488-0345-000       C-2, RB       RB         23       2322-24 S 83 St       488-0344-001       C-2, RB       RB         24       2321 S 82 St       488-0327-000       C-2, RB       RB         25       2318-20 S 82 St       488-0242-001       C-2, RB       RB         26       2317 S 81 St       488-0242-000       C-2, RB       RB         27       2234 S 81 St       477-0614-000       C-2, RB       RB         28       2316 S 81 St       488-0218-000       C-2, RB       RB         29       2237 S 80 St       477-0610-000       C-2, RB       RB         30       2323 S 80 St       477-0836-000       C-2, RB       RB         31       2240 S 80 St       477-0595-000       C-2, RB       RB         32       2233 S 79 St       477-0591-000       C-2, RB       RB         33       2240 S 79 St       477-0579-001       C-2, RB       RB         34       2241 S 78 St       477-0576-000       C-2, RB       RB         35       2236 S 78 St       477-0557-000       C-2, RB       RB         36       2240 S 78 ST       477-0550-001       C-2, RB       RB <td< td=""><td>20</td><td>2316 S 84 St</td><td>488-0373-001</td><td>C-2, RB</td><td>RB</td></td<>	20	2316 S 84 St	488-0373-001	C-2, RB	RB
23       2322-24 S 83 St       488-0344-001       C-2, RB       RB         24       2321 S 82 St       488-0327-000       C-2, RB       RB         25       2318-20 S 82 St       488-0242-001       C-2, RB       RB         26       2317 S 81 St       488-0261-000       C-2, RB       RB         27       2234 S 81 St       477-0614-000       C-2, RB       RB         28       2316 S 81 St       488-0218-000       C-2, RB       RB         29       2237 S 80 St       477-0610-000       C-2, RB       RB         30       2323 S 80 St       477-0595-000       C-2, RB       RB         31       2240 S 80 St       477-0595-000       C-2, RB       RB         32       2233 S 79 St       477-0591-000       C-2, RB       RB         33       2240 S 79 St       477-0579-001       C-2, RB       RB         34       2241 S 78 St       477-0576-000       C-2, RB       RB         35       2236 S 78 St       477-0556-000       C-2, RB       RB         36       2240 S 77 St       477-0550-001       C-2, RB       RB         37       7726 W Lincoln Ave       477-0550-001       C-2, RB       RB	21	2319-21 S 83 St	488-0352-000	C-2, RB	RB
24       2321 S 82 St       488-0327-000       C-2, RB       RB         25       2318-20 S 82 St       488-0242-001       C-2, RB       RB         26       2317 S 81 St       488-0261-000       C-2, RB       RB         27       2234 S 81 St       477-0614-000       C-2, RB       RB         28       2316 S 81 St       488-0218-000       C-2, RB       RB         29       2237 S 80 St       477-0610-000       C-2, RB       RB         30       2323 S 80 St       477-0595-000       C-2, RB       RB         31       2240 S 80 St       477-0595-000       C-2, RB       RB         32       2233 S 79 St       477-0591-000       C-2, RB       RB         33       2240 S 79 St       477-0576-000       C-2, RB       RB         34       2241 S 78 St       477-0576-000       C-2, RB       RB         35       2236 S 78 St       477-0556-000       C-2, RB       RB         36       2240 S 78 ST       477-0554-000       C-2, RB       RB         37       7726 W Lincoln Ave       477-0550-001       C-2, RB       RB         39       2233-35 S 77 St       477-0550-001       C-2, RB       RB	22	2312 S 83 St	488-0345-000	C-2, RB	RB
25       2318-20 S 82 St       488-0242-001       C-2, RB       RB         26       2317 S 81 St       488-0261-000       C-2, RB       RB         27       2234 S 81 St       477-0614-000       C-2, RB       RB         28       2316 S 81 St       488-0218-000       C-2, RB       RB         29       2237 S 80 St       477-0610-000       C-2, RB       RB         30       2323 S 80 St       477-0836-000       C-2, RB       RB         31       2240 S 80 St       477-0595-000       C-2, RB       RB         32       2233 S 79 St       477-0591-000       C-2, RB       RB         33       2240 S 79 St       477-0579-001       C-2, RB       RB         34       2241 S 78 St       477-0576-000       C-2, RB       RB         35       2236 S 78 St       477-0557-000       C-2, RB       RB         36       2240 S 78 ST       477-0554-000       C-2, RB       RB         37       7726 W Lincoln Ave       477-0553-000       C-2, RB       RB         39       2233-35 S 77 St       477-0550-001       C-2, RB       RB         40       2317 S 77 St       488-0046-000       C-2, RB       RB	23	2322-24 S 83 St	488-0344-001	C-2, RB	RB
26       2317 S 81 St       488-0261-000       C-2, RB       RB         27       2234 S 81 St       477-0614-000       C-2, RB       RB         28       2316 S 81 St       488-0218-000       C-2, RB       RB         29       2237 S 80 St       477-0610-000       C-2, RB       RB         30       2323 S 80 St       477-0836-000       C-2, RB       RB         31       2240 S 80 St       477-0595-000       C-2, RB       RB         32       2233 S 79 St       477-0591-000       C-2, RB       RB         33       2240 S 79 St       477-0579-001       C-2, RB       RB         34       2241 S 78 St       477-0576-000       C-2, RB       RB         35       2236 S 78 St       477-0557-000       C-2, RB       RB         36       2240 S 78 ST       477-0556-000       C-2, RB       RB         37       7726 W Lincoln Ave       477-0554-000       C-2, RB       RB         38       7718 W Lincoln Ave       477-0550-001       C-2, RB       RB         40       2317 S 77 St       488-0046-000       C-2, RB       RB         41       2232 S 77 St       477-0540-000       C-2, RB       RB	24	2321 S 82 St	488-0327-000	C-2, RB	RB
27       2234 S 81 St       477-0614-000       C-2, RB       RB         28       2316 S 81 St       488-0218-000       C-2, RB       RB         29       2237 S 80 St       477-0610-000       C-2, RB       RB         30       2323 S 80 St       477-0836-000       C-2, RB       RB         31       2240 S 80 St       477-0595-000       C-2, RB       RB         32       2233 S 79 St       477-0591-000       C-2, RB       RB         33       2240 S 79 St       477-0579-001       C-2, RB       RB         34       2241 S 78 St       477-0576-000       C-2, RB       RB         35       2236 S 78 St       477-0557-000       C-2, RB       RB         36       2240 S 78 ST       477-0556-000       C-2, RB       RB         37       7726 W Lincoln Ave       477-0554-000       C-2, RB       RB         38       7718 W Lincoln Ave       477-0550-001       C-2, RB       RB         40       2317 S 77 St       488-0046-000       C-2, RB       RB         41       2232 S 77 St       477-0540-000       C-2, RB       RB         42       2316 S 77 St       488-0025-000       C-2, RB       RB	25	2318-20 S 82 St	488-0242-001	C-2, RB	RB
28       2316 S 81 St       488-0218-000       C-2, RB       RB         29       2237 S 80 St       477-0610-000       C-2, RB       RB         30       2323 S 80 St       477-0836-000       C-2, RB       RB         31       2240 S 80 St       477-0595-000       C-2, RB       RB         32       2233 S 79 St       477-0591-000       C-2, RB       RB         33       2240 S 79 St       477-0579-001       C-2, RB       RB         34       2241 S 78 St       477-0576-000       C-2, RB       RB         35       2236 S 78 St       477-0557-000       C-2, RB       RB         36       2240 S 78 ST       477-0556-000       C-2, RB       RB         37       7726 W Lincoln Ave       477-0554-000       C-2, RB       RB         38       7718 W Lincoln Ave       477-0553-000       C-2, RB       RB         39       2233-35 S 77 St       477-0550-001       C-2, RB       RB         40       2317 S 77 St       488-0046-000       C-2, RB       RB         41       2232 S 77 St       477-0540-000       C-2, RB       RB         42       2316 S 77 St       488-0025-000       C-2, RB       RB	26	2317 S 81 St	488-0261-000	C-2, RB	RB
29       2237 S 80 St       477-0610-000       C-2, RB       RB         30       2323 S 80 St       477-0836-000       C-2, RB       RB         31       2240 S 80 St       477-0595-000       C-2, RB       RB         32       2233 S 79 St       477-0591-000       C-2, RB       RB         33       2240 S 79 St       477-0579-001       C-2, RB       RB         34       2241 S 78 St       477-0576-000       C-2, RB       RB         35       2236 S 78 St       477-0557-000       C-2, RB       RB         36       2240 S 78 ST       477-0556-000       C-2, RB       RB         37       7726 W Lincoln Ave       477-0554-000       C-2, RB       RB         38       7718 W Lincoln Ave       477-0550-001       C-2, RB       RB         40       2317 S 77 St       488-0046-000       C-2, RB       RB         41       2232 S 77 St       477-0540-000       C-2, RB       RB         42       2316 S 77 St       488-0025-000       C-2, RB       RB         43       2255-57 S 76 St       477-0820-000       C-2, RB       RB         44       2315 S 76 St       476-0660-000       C-2, RB       RB <td>27</td> <td>2234 S 81 St</td> <td>477-0614-000</td> <td>C-2, RB</td> <td>RB</td>	27	2234 S 81 St	477-0614-000	C-2, RB	RB
30	28	2316 S 81 St	488-0218-000	C-2, RB	RB
31       2240 S 80 St       477-0595-000       C-2, RB       RB         32       2233 S 79 St       477-0591-000       C-2, RB       RB         33       2240 S 79 St       477-0579-001       C-2, RB       RB         34       2241 S 78 St       477-0576-000       C-2, RB       RB         35       2236 S 78 St       477-0557-000       C-2, RB       RB         36       2240 S 78 ST       477-0556-000       C-2, RB       RB         37       7726 W Lincoln Ave       477-0554-000       C-2, RB       RB         38       7718 W Lincoln Ave       477-0553-000       C-2, RB       RB         39       2233-35 S 77 St       477-0550-001       C-2, RB       RB         40       2317 S 77 St       488-0046-000       C-2, RB       RB         41       2232 S 77 St       477-0540-000       C-2, RB       RB         42       2316 S 77 St       488-0025-000       C-2, RB       RB         43       2255-57 S 76 St       477-0820-000       C-2, RB       RB         44       2315 S 76 St       488-0002-003       C-2, RB       RB         45       2256 S 76 St       476-0660-000       C-2, RB       RB <td>29</td> <td>2237 S 80 St</td> <td>477-0610-000</td> <td>C-2, RB</td> <td>RB</td>	29	2237 S 80 St	477-0610-000	C-2, RB	RB
32       2233 S 79 St       477-0591-000       C-2, RB       RB         33       2240 S 79 St       477-0579-001       C-2, RB       RB         34       2241 S 78 St       477-0576-000       C-2, RB       RB         35       2236 S 78 St       477-0557-000       C-2, RB       RB         36       2240 S 78 ST       477-0556-000       C-2, RB       RB         37       7726 W Lincoln Ave       477-0554-000       C-2, RB       RB         38       7718 W Lincoln Ave       477-0553-000       C-2, RB       RB         39       2233-35 S 77 St       477-0550-001       C-2, RB       RB         40       2317 S 77 St       488-0046-000       C-2, RB       RB         41       2232 S 77 St       477-0540-000       C-2, RB       RB         42       2316 S 77 St       488-0025-000       C-2, RB       RB         43       2255-57 S 76 St       477-0820-000       C-2, RB       RB         44       2315 S 76 St       488-0002-003       C-2, RB       RB         45       2256 S 76 St       476-0660-000       C-2, RB       RB	30	2323 S 80 St	477-0836-000	C-2, RB	RB
33	31	2240 S 80 St	477-0595-000	C-2, RB	RB
34       2241 S 78 St       477-0576-000       C-2, RB       RB         35       2236 S 78 St       477-0557-000       C-2, RB       RB         36       2240 S 78 ST       477-0556-000       C-2, RB       RB         37       7726 W Lincoln Ave       477-0554-000       C-2, RB       RB         38       7718 W Lincoln Ave       477-0553-000       C-2, RB       RB         39       2233-35 S 77 St       477-0550-001       C-2, RB       RB         40       2317 S 77 St       488-0046-000       C-2, RB       RB         41       2232 S 77 St       477-0540-000       C-2, RB       RB         42       2316 S 77 St       488-0025-000       C-2, RB       RB         43       2255-57 S 76 St       477-0820-000       C-2, RB       RB         44       2315 S 76 St       488-0002-003       C-2, RB       RB         44       2315 S 76 St       476-0660-000       C-2, RB       RB	32	2233 S 79 St	477-0591-000	C-2, RB	RB
35       2236 S 78 St       477-0557-000       C-2, RB       RB         36       2240 S 78 ST       477-0556-000       C-2, RB       RB         37       7726 W Lincoln Ave       477-0554-000       C-2, RB       RB         38       7718 W Lincoln Ave       477-0553-000       C-2, RB       RB         39       2233-35 S 77 St       477-0550-001       C-2, RB       RB         40       2317 S 77 St       488-0046-000       C-2, RB       RB         41       2232 S 77 St       477-0540-000       C-2, RB       RB         42       2316 S 77 St       488-0025-000       C-2, RB       RB         43       2255-57 S 76 St       477-0820-000       C-2, RB       RB         44       2315 S 76 St       488-0002-003       C-2, RB       C-2         45       2256 S 76 St       476-0660-000       C-2, RB       RB	33	2240 S 79 St	477-0579-001	C-2, RB	RB
36       2240 S 78 ST       477-0556-000       C-2, RB       RB         37       7726 W Lincoln Ave       477-0554-000       C-2, RB       RB         38       7718 W Lincoln Ave       477-0553-000       C-2, RB       RB         39       2233-35 S 77 St       477-0550-001       C-2, RB       RB         40       2317 S 77 St       488-0046-000       C-2, RB       RB         41       2232 S 77 St       477-0540-000       C-2, RB       RB         42       2316 S 77 St       488-0025-000       C-2, RB       RB         43       2255-57 S 76 St       477-0820-000       C-2, RB       RB         44       2315 S 76 St       488-0002-003       C-2, RB       C-2         45       2256 S 76 St       476-0660-000       C-2, RB       RB	34	2241 S 78 St	477-0576-000	C-2, RB	RB
37       7726 W Lincoln Ave       477-0554-000       C-2, RB       RB         38       7718 W Lincoln Ave       477-0553-000       C-2, RB       RB         39       2233-35 S 77 St       477-0550-001       C-2, RB       RB         40       2317 S 77 St       488-0046-000       C-2, RB       RB         41       2232 S 77 St       477-0540-000       C-2, RB       RB         42       2316 S 77 St       488-0025-000       C-2, RB       RB         43       2255-57 S 76 St       477-0820-000       C-2, RB       RB         44       2315 S 76 St       488-0002-003       C-2, RB       C-2         45       2256 S 76 St       476-0660-000       C-2, RB       RB	35	2236 S 78 St	477-0557-000	C-2, RB	RB
38       7718 W Lincoln Ave       477-0553-000       C-2, RB       RB         39       2233-35 S 77 St       477-0550-001       C-2, RB       RB         40       2317 S 77 St       488-0046-000       C-2, RB       RB         41       2232 S 77 St       477-0540-000       C-2, RB       RB         42       2316 S 77 St       488-0025-000       C-2, RB       RB         43       2255-57 S 76 St       477-0820-000       C-2, RB       RB         44       2315 S 76 St       488-0002-003       C-2, RB       C-2         45       2256 S 76 St       476-0660-000       C-2, RB       RB	36	2240 S 78 ST	477-0556-000	C-2, RB	RB
39	37	7726 W Lincoln Ave	477-0554-000	C-2, RB	RB
40       2317 S 77 St       488-0046-000       C-2, RB       RB         41       2232 S 77 St       477-0540-000       C-2, RB       RB         42       2316 S 77 St       488-0025-000       C-2, RB       RB         43       2255-57 S 76 St       477-0820-000       C-2, RB       RB         44       2315 S 76 St       488-0002-003       C-2, RB       C-2         45       2256 S 76 St       476-0660-000       C-2, RB       RB	38	7718 W Lincoln Ave	477-0553-000	C-2, RB	RB
41       2232 S 77 St       477-0540-000       C-2, RB       RB         42       2316 S 77 St       488-0025-000       C-2, RB       RB         43       2255-57 S 76 St       477-0820-000       C-2, RB       RB         44       2315 S 76 St       488-0002-003       C-2, RB       C-2         45       2256 S 76 St       476-0660-000       C-2, RB       RB	39	2233-35 S 77 St	477-0550-001	C-2, RB	RB
42       2316 S 77 St       488-0025-000       C-2, RB       RB         43       2255-57 S 76 St       477-0820-000       C-2, RB       RB         44       2315 S 76 St       488-0002-003       C-2, RB       C-2         45       2256 S 76 St       476-0660-000       C-2, RB       RB	40	2317 S 77 St	488-0046-000	C-2, RB	RB
43       2255-57 S 76 St       477-0820-000       C-2, RB       RB         44       2315 S 76 St       488-0002-003       C-2, RB       C-2         45       2256 S 76 St       476-0660-000       C-2, RB       RB	41	2232 S 77 St	477-0540-000	C-2, RB	RB
44 2315 S 76 St 488-0002-003 C-2, RB C-2 45 2256 S 76 St 476-0660-000 C-2, RB RB	42	2316 S 77 St	488-0025-000	C-2, RB	RB
45 2256 S 76 St 476-0660-000 C-2, RB RB	43	2255-57 S 76 St	477-0820-000	C-2, RB	RB
· ·	44	2315 S 76 St	488-0002-003	C-2, RB	C-2
46 7530 W Lincoln Ave 476-0659-000 C-2, RB C-2			476-0660-000		
	46	7530 W Lincoln Ave	476-0659-000	C-2, RB	C-2

Map ID	Address	Taxkey	<b>Existing Zoning</b>	<b>Proposed Zoning</b>
47	2316 S 76 St	489-0361-001	C-2, RB	RB
48	2257 S 75 St	476-0655-000	C-2, RB	RB
49	2321 S 75 St	489-0335-000	C-2, RB	RB
50	2318 S 75 St	489-0330-000	C-2, RB	RB
51	2319 S 74 St	489-0307-000	C-2, RB	RB
52	2318 S 74 St	489-0299-000	C-2, RB	RB
53	2323 S 73 St	489-0278-000	C-2, RB	RB
54	2318 S 73 St	489-0270-002	C-2, RB	RB
55	2319 S 72 St	489-0246-000	C-2, RB	RB
EG	2307-2353 S 60 St & 6021-	400 0004 004	C 2 DD	DC
56	6023 W Lincoln Ave	490-0001-001	C-2, RB	RC
57	5923 W Lincoln Ave	491-0148-000	C-2, RB	C-2
58	5909 W Lincoln Ave	491-0147-000	C-2, RB	C-2
59	5330 W Lincoln Ave	474-0012-000	C-2	M-1
60	5318 W Lincoln Ave	474-0011-001	M-1, C-2	M-1
61	5300 W Lincoln Ave	474-0010-002	M-1, C-2	M-1
62	52** W Lincoln Ave	474-0010-005	C-2	M-1
63	5132-5202 W Lincoln Ave	474-0008-003	M-1, C-2	M-1
64	5000-16 W Lincoln Ave	474-0007-003	M-1, C-2	M-1

## Nathan Hale

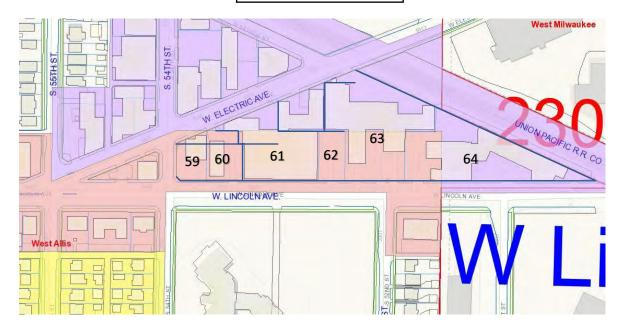






# 

# 51-5300 Block





# CITY OF WEST ALLIS NOTICE OF PUBLIC HEARING

Tuesday, October 18, 2022 7:00 p.m.

Megan A Kos 2319 S 72nd St West Allis, WI 53219

NOTICE IS HEREBY GIVEN that the Common Council of the City of West Allis will conduct a public hearing on Tuesday October 18, 2022, at 7:00 P.M., or soon thereafter in the Common Council Chambers of West Allis City Hall, 7525 W. Greenfield Avenue, West Allis, Wisconsin on the:

Ordinance to amend section 19.01, the Official West Allis Zoning Map, for certain properties along the W. Lincoln Ave. corridor in alignment with the 2040 Comprehensive Plan.

Additional project information, comments or questions or concerns can be addressed by emailing planning@westalliswi.gov or calling 414-302-8460.

You may express your opinion in writing to the <u>clerk@westalliswi.gov</u>, prior to the meeting, or in person at the public hearing at the above date, time and location.

Dated at West Allis, Wisconsin, this September 16 City Clerk PUBLISH: September 23, 2022 and September 30, 2022 O-2022-0145

#### NONDISCRIMINATION STATEMENT

The City of West Allis does not discriminate against individuals on the basis of race, color, religion, age, marital or veterans' status, sex, national origin, disability or any other legally protected status in the admission or access to, or treatment or employment in, its services, programs or activities.

#### AMERICANS WITH DISABILITIES ACT NOTICE

Upon reasonable notice, the City will furnish appropriate auxiliary aids and services, when necessary, to afford individuals with disabilities an equal opportunity to participate in and enjoy benefits of a service, program or activity provided by the City.

#### LIMITED ENGLISH PROFICIENCY STATEMENT

It is the policy of the City of West Allis to provide language access services to populations of persons with Limited English Proficiency (LEP) who are eligible to be served or likely to be directly affected by our programs. Such services will be focused on providing meaningful access to our programs, services and/or benefits



RE: Ordinance to amend section 19.01, the Official West Allis Zoning Map, for certain properties along the W. Lincoln Ave. corridor in alignment with the 2040 Comprehensive Plan

Dear property owner,

This letter is an invitation to attend the public hearing regarding rezoning properties along the Lincoln Ave corridor. Your property has been identified as a potential candidate for rezoning by the City of West Allis Common Council.

Most proposed rezonings will change a property's zoning from "split" (ex: C-2 commercial and RB residential) to the most appropriate district of the two. Properties directly along Lincoln Ave will typically be adjusted to solely a commercial district while properties that are not directly along Lincoln Ave will typically be adjusted to a residential-only district.

The proposed zoning changes are intended to:

- 1. Eliminate split zoning (where a single property is in multiple zoning districts) to avoid confusion
- 2. Align the corridor's zoning with the 2040 Comprehensive Plan and Future Land Use Map
- 3. Encourage more organized and consistent development
- 4. Guide future development towards the City's vision of a vibrant, active, commercial and residential mixed-use corridor

#### What this means for you

Zoning districts determine what uses are allowed and how a given property can be built upon. In most cases, rezoned properties will be unaffected. If rezoned, any existing uses will be allowed to continue to operate. Rezoning may impact what a property can be used for in the future and how new structures on the property can be built.

#### **Public Meeting Information**

**Location:** City Hall, 7525 W. Greenfield Ave.

**Date:** Tuesday, October 18

**Time:** 7:00 pm

If you have questions, please contact the Planning & Zoning office at <u>planning@westalliswi.gov</u>, or by calling Steve Schaer at (414) 302-8466 or Zac Roder at (414) 302-8465.

Steven J. Schaer, AICP


Manager, Planning & Zoning Office


# **Lincoln Ave Corridor Rezonings**


11601 W Lincoln Ave - 2606-10 S 117 St	Map ID	Address	Taxkey	Existing Zoning	
2005-105 T17 ST 2 9333 W Lincoln Ave 486-0012-001 RA-3, RC C-2 3 2213 S 93 St 479-0775-000 C-2, RB RB 4 2214 S 93 St 479-0802-000 C-2, RB RB 5 2215 S 92 St 479-096-000 C-2, RB RB 6 9121-27 W Lincoln Ave 487-0091-000 C-2, RB C-2 7 9105 W Lincoln Ave 487-0091-000 C-2, RB C-2 8 8733 W Lincoln Ave 487-0011-000 C-2, RB C-2 9 8727 W Lincoln Ave 487-0012-000 C-2, RB C-2 10 8723 W Lincoln Ave 487-0013-000 C-2, RB C-2 11 8717 W Lincoln Ave 487-0013-000 C-2, RB C-2 12 87** W Lincoln Ave 487-0017-001 C-2, RB C-2 13 2319 S 86 St 487-0023-003 C-2, RB RB 14 2317 S 85 St 487-0023-003 C-2, RB RB 15 8516 W Lincoln Ave 478-0493-001 C-2, RB RB 16 2316 S 85 St 487-003-003 C-2, RB RB 17 8416-18 W Lincoln Ave 478-0490-000 C-2, RB RB 18 2237-39 S 84 St 478-0492-000 C-2, RB RB 20 2316 S 84 St 487-0024-000 C-2, RB RB 21 2319-21 S 83 St 488-0352-000 C-2, RB RB 22 2312 S 83 St 488-0352-000 C-2, RB RB 23 2322-24 S 83 St 488-0352-000 C-2, RB RB 24 2321 S 82 St 488-0327-000 C-2, RB RB 25 2318-20 S 82 St 488-0345-000 C-2, RB RB 26 2317 S 81 St 488-0344-001 C-2, RB RB 27 2234 S 81 St 488-034-000 C-2, RB RB 28 2316 S 81 St 488-034-000 C-2, RB RB 29 2237 S 80 St 488-034-000 C-2, RB RB 20 2316 S 84 St 488-034-000 C-2, RB RB 21 2319-21 S 83 St 488-034-000 C-2, RB RB 24 2321 S 82 St 488-0327-000 C-2, RB RB 25 2318-20 S 82 St 488-0327-000 C-2, RB RB 26 2317 S 81 St 488-034-000 C-2, RB RB 27 2234 S 81 St 488-034-000 C-2, RB RB 28 236 S 81 St 488-034-000 C-2, RB RB 29 2237 S 80 St 477-0614-000 C-2, RB RB 30 2232 S 80 St 477-0636-000 C-2, RB RB 31 2240 S 80 St 477-0595-000 C-2, RB RB 32 2233 S 79 St 477-0556-000 C-2, RB RB 33 2240 S 78 St 477-0556-000 C-2, RB RB 34 2241 S 78 St 477-0556-000 C-2, RB RB 35 2236 S 76 St 477-0550-001 C-2, RB RB 36 2240 S 78 ST 477-0550-001 C-2, RB RB 37 7726 W Lincoln Ave 477-0550-000 C-2, RB RB 38 7718 W Lincoln Ave 477-0550-000 C-2, RB RB 39 2233-35 S 77 St 477-0550-000 C-2, RB RB 31 2240 S 78 St 477-0550-000 C-2, RB RB 31 2240 S 76 St 477-0550-000 C-2, RB RB 31 2255-57 S 76 St 477-0560-000 C-2, RB RB 34 2255-57 S 76 St	1	11601 W Lincoln Ave -	183 0000 003		PC
3	ı	2606-10 S 117 St	403-9999-002	NA-1, NA-3, NO	NO
4         2214 S 93 St         479-0802-000         C-2, RB         RB           5         2215 S 92 St         479-0796-000         C-2, RB         C-2           6         9121-27 W Lincoln Ave         487-0091-000         C-2, RB         C-2           7         9105 W Lincoln Ave         487-0011-000         C-2, RB         C-2           8         8733 W Lincoln Ave         487-0012-000         C-2, RB         C-2           9         8727 W Lincoln Ave         487-0013-000         C-2, RB         C-2           10         8723 W Lincoln Ave         487-0013-000         C-2, RB         C-2           11         8717 W Lincoln Ave         487-0014-000         C-2, RB         C-2           12         87** W Lincoln Ave         487-0023-003         C-2, RB         C-2           13         2319 S 86 St         487-0028-001         C-2, RB         RB           14         2317 S 85 St         487-0028-001         C-2, RB         RB           15         8516 W Lincoln Ave         478-0493-001         C-2, RB         RB           17         8416-18 W Lincoln Ave         478-0492-000         C-2, RB         RB           17         8416-18 W Lincoln Ave         478-0492-000		9333 W Lincoln Ave	486-0012-001	RA-3, RC	C-2
5         2215 S 92 St         479-0796-000         C-2, RB         RB           6         9121-27 W Lincoln Ave         487-0091-000         C-2, RB         C-2           7         9105 W Lincoln Ave         487-0010-000         C-2, RB         C-2           8         8733 W Lincoln Ave         487-0011-000         C-2, RB         C-2           9         8727 W Lincoln Ave         487-0013-000         C-2, RB         C-2           10         8723 W Lincoln Ave         487-0014-000         C-2, RB         C-2           11         8717 W Lincoln Ave         487-0014-000         C-2, RB         C-2           12         87** W Lincoln Ave         487-0023-003         C-2, RB         C-2           13         2319 S 86 St         487-0028-001         C-2, RB         RB           14         2317 S 85 St         487-0028-001         C-2, RB         RB           15         8516 W Lincoln Ave         478-0493-001         C-2, RB         RC           16         2316 S 85 St         487-0003-003         C-2, RB         RB           17         8416-18 W Lincoln Ave         478-0490-000         C-2, RB         C-2           18         22315 S 84 St         487-0001-000         C-2, RB	3	2213 S 93 St	479-0775-000	C-2, RB	RB
6 9121-27 W Lincoln Ave 487-0091-000 C-2, RB C-2 7 9105 W Lincoln Ave 487-0088-001 C-2, RB C-2 8 8733 W Lincoln Ave 487-0011-000 C-2, RB C-2 9 8727 W Lincoln Ave 487-0012-000 C-2, RB C-2 10 8723 W Lincoln Ave 487-0013-000 C-2, RB C-2 11 8717 W Lincoln Ave 487-0013-000 C-2, RB C-2 12 87** W Lincoln Ave 487-0017-001 C-2, RB C-2 13 2319 S 86 St 487-0023-003 C-2, RB RB 14 2317 S 85 St 487-0023-003 C-2, RB RB 15 8516 W Lincoln Ave 478-0493-001 C-2, RB RB 16 2316 S 85 St 487-003-003 C-2, RB RB 17 8416-18 W Lincoln Ave 478-0493-001 C-2, RB RB 17 8416-18 W Lincoln Ave 478-0490-000 C-2, RB RB 18 2237-39 S 84 St 478-0492-000 C-2, RB RB 20 2316 S 84 St 488-0373-001 C-2, RB RB 21 2319-21 S 83 St 488-0345-000 C-2, RB RB 22 2312 S 83 St 488-0345-000 C-2, RB RB 23 2322-24 S 83 St 488-0345-000 C-2, RB RB 24 2321 S 82 St 488-0344-001 C-2, RB RB 25 2318-20 S 82 St 488-0344-001 C-2, RB RB 26 2317 S 81 St 488-0241-000 C-2, RB RB 27 2234 S 81 St 488-0261-000 C-2, RB RB 28 2316 S 81 St 488-0261-000 C-2, RB RB 29 2237 S 80 St 477-0614-000 C-2, RB RB 29 2237 S 80 St 477-0636-000 C-2, RB RB 30 2323 S 80 St 477-0836-000 C-2, RB RB 31 2240 S 80 St 477-0836-000 C-2, RB RB 32 2233 S 79 St 477-0595-000 C-2, RB RB 33 2240 S 79 St 477-0595-000 C-2, RB RB 34 2241 S 78 St 477-0595-000 C-2, RB RB 35 2236 S 78 St 477-0595-000 C-2, RB RB 36 2240 S 79 St 477-0595-000 C-2, RB RB 37 7726 W Lincoln Ave 477-0554-000 C-2, RB RB 38 7718 W Lincoln Ave 477-0554-000 C-2, RB RB 39 2233 S S 77 St 477-0554-000 C-2, RB RB 40 2315 S 75 St 477-0540-000 C-2, RB RB 41 2232 S 77 St 477-0540-000 C-2, RB RB 42 2316 S 77 St 488-0025-000 C-2, RB RB 43 2255-57 S 76 St 477-0600-000 C-2, RB RB 44 2315 S 76 St 477-0600-000 C-2, RB RB 45 2256 S 76 St 477-0600-000 C-2, RB RB 46 2315 S 76 St 477-0600-000 C-2, RB RB 47 2236 S 77 St 477-0600-000 C-2, RB RB 48 2255-57 S 76 St 477-0600-000 C-2, RB RB 48 2255-57 S 76 St 477-0600-000 C-2, RB RB		2214 S 93 St	479-0802-000	C-2, RB	RB
7 9105 W Lincoln Ave 487-0088-001 C-2, RB C-2 8 8733 W Lincoln Ave 487-0011-000 C-2, RB C-2 9 8727 W Lincoln Ave 487-0013-000 C-2, RB C-2 10 8723 W Lincoln Ave 487-0013-000 C-2, RB C-2 11 8717 W Lincoln Ave 487-0013-000 C-2, RB C-2 12 87** W Lincoln Ave 487-0014-000 C-2, RB C-2 13 2319 S 86 St 487-0023-003 C-2, RB RB 14 2317 S 85 St 487-0028-001 C-2, RB RB 15 8516 W Lincoln Ave 478-0493-001 C-2, RB RB 16 2316 S 85 St 487-00208-001 C-2, RB RB 17 8416-18 W Lincoln Ave 478-0490-000 C-2, RB RB 18 2237-39 S 84 St 487-0004-001 C-2, RB RB 19 2315 S 84 St 487-0004-001 C-2, RB RB 20 2316 S 84 St 488-0373-001 C-2, RB RB 21 2319-21 S 83 St 488-0352-000 C-2, RB RB 22 2312 S 83 St 488-0352-000 C-2, RB RB 23 2322-24 S 83 St 488-0344-001 C-2, RB RB 24 2321 S 82 St 488-0344-001 C-2, RB RB 25 2318-20 S 82 St 488-0344-001 C-2, RB RB 26 2317 S 81 St 488-0344-001 C-2, RB RB 27 2234 S 81 St 488-0344-001 C-2, RB RB 28 23 2322-24 S 83 St 488-03404-001 C-2, RB RB 29 2312 S 82 St 488-0342-000 C-2, RB RB 20 2316 S 82 St 488-03404-001 C-2, RB RB 21 2319-21 S 83 St 488-0240-001 C-2, RB RB 22 2312 S 83 St 488-0344-001 C-2, RB RB 23 2322-24 S 83 St 488-0344-001 C-2, RB RB 24 2321 S 82 St 488-0344-001 C-2, RB RB 25 2318-20 S 82 St 488-0240-001 C-2, RB RB 26 2317 S 81 St 488-0240-001 C-2, RB RB 27 2234 S 81 St 488-0240-000 C-2, RB RB 28 2316 S 81 St 488-0240-000 C-2, RB RB 30 2323 S 80 St 477-0614-000 C-2, RB RB 31 2240 S 80 St 477-0595-000 C-2, RB RB 32 2233 S 80 St 477-0595-000 C-2, RB RB 33 2240 S 79 St 477-0595-000 C-2, RB RB 34 2241 S 78 St 477-0557-000 C-2, RB RB 35 2236 S 78 St 477-0557-000 C-2, RB RB 36 2240 S 78 ST 477-0556-000 C-2, RB RB 37 7726 W Lincoln Ave 477-0553-000 C-2, RB RB 38 7718 W Lincoln Ave 477-0550-000 C-2, RB RB 39 2233 S 80 St 477-0550-000 C-2, RB RB 40 2315 S 76 St 476-0660-000 C-2, RB RB 41 2232 S 77 St 488-0025-000 C-2, RB RB 42 2316 S 77 St 488-0025-000 C-2, RB RB 43 2255-57 S 76 St 476-0660-000 C-2, RB RB 44 2315 S 76 St 476-0660-000 C-2, RB RB	5	2215 S 92 St	479-0796-000	C-2, RB	RB
8 8733 W Lincoln Ave 487-0011-000 C-2, RB C-2 9 8727 W Lincoln Ave 487-0012-000 C-2, RB C-2 10 8723 W Lincoln Ave 487-0013-000 C-2, RB C-2 11 8717 W Lincoln Ave 487-0014-000 C-2, RB C-2 12 87** W Lincoln Ave 487-0014-001 C-2, RB C-2 13 2319 S 86 St 487-0028-003 C-2, RB RB 14 2317 S 85 St 487-0028-001 C-2, RB RB 15 8516 W Lincoln Ave 478-0493-001 C-2, RB RB 16 2316 S 85 St 487-0028-001 C-2, RB RB 17 8416-18 W Lincoln Ave 478-0493-001 C-2, RB RB 18 2237-39 S 84 St 487-0003-003 C-2, RB RB 19 2315 S 84 St 487-0004-000 C-2, RB C-2 19 2315 S 84 St 488-0492-000 C-2, RB RB 20 2316 S 84 St 488-0345-000 C-2, RB RB 21 2319-21 S 83 St 488-0345-000 C-2, RB RB 22 2312 S 83 St 488-0344-001 C-2, RB RB 23 2322-24 S 83 St 488-0344-001 C-2, RB RB 24 2321 S 82 St 488-0342-000 C-2, RB RB 25 2318-20 S 82 St 488-0342-000 C-2, RB RB 26 2317 S 81 St 488-0261-000 C-2, RB RB 27 2234 S 81 St 488-0261-000 C-2, RB RB 28 23 18 S 81 St 488-0261-000 C-2, RB RB 29 2237 S 80 St 477-0614-000 C-2, RB RB 30 2323 S 80 St 477-0614-000 C-2, RB RB 31 2240 S 80 St 477-0614-000 C-2, RB RB 32 2233 S 80 St 477-0614-000 C-2, RB RB 33 2220 S 82 St 488-0261-000 C-2, RB RB 34 2240 S 79 St 477-0595-000 C-2, RB RB 35 2233 S 79 St 477-0595-000 C-2, RB RB 36 2240 S 78 ST 477-0576-000 C-2, RB RB 37 7726 W Lincoln Ave 477-0556-000 C-2, RB RB 38 7718 W Lincoln Ave 477-0556-000 C-2, RB RB 39 2233-3 S 87 St 477-0556-000 C-2, RB RB 40 2317 S 77 St 488-0025-000 C-2, RB RB 41 2232 S 77 St 477-0550-000 C-2, RB RB 42 2231 S 77 St 488-0025-000 C-2, RB RB 43 2255-57 S 76 St 477-0550-000 C-2, RB RB 44 2315 S 76 St 477-0550-000 C-2, RB RB 45 2256 S 76 St 477-0560-000 C-2, RB RB 46 2255-57 S 76 St 477-0550-000 C-2, RB RB 47 2236 S 77 St 477-0550-000 C-2, RB RB 48 2255-57 S 76 St 477-0560-000 C-2, RB RB 48 2255-57 S 76 St 477-0560-000 C-2, RB RB 48 2255-57 S 76 St 477-0560-000 C-2, RB RB 49 2255-57 S 76 St 477-0560-000 C-2, RB RB 40 2316 S 77 St 488-0025-000 C-2, RB RB 41 2232 S 77 St 477-0560-000 C-2, RB RB 42 2316 S 77 St 488-0025-000 C-2, RB RB 43 2255-57 S 76 St 477-0560-000	6	9121-27 W Lincoln Ave	487-0091-000	C-2, RB	C-2
9 8727 W Lincoln Ave 487-0012-000 C-2, RB C-2 10 8723 W Lincoln Ave 487-0013-000 C-2, RB C-2 11 8717 W Lincoln Ave 487-0014-000 C-2, RB C-2 12 87** W Lincoln Ave 487-0017-001 C-2, RB C-2 13 2319 S 86 St 487-0023-003 C-2, RB RB 14 2317 S 85 St 487-0023-001 C-2, RB RB 15 8516 W Lincoln Ave 478-0493-001 C-2, RB RB 16 2316 S 85 St 487-0003-003 C-2, RB RB 17 8416-18 W Lincoln Ave 478-0493-001 C-2, RB RB 17 8416-18 W Lincoln Ave 478-0490-000 C-2, RB RB 19 2315 S 84 St 487-0004-001 C-2, RB RB 20 2316 S 84 St 488-0373-001 C-2, RB RB 21 2319-21 S 83 St 488-0352-000 C-2, RB RB 22 2312 S 83 St 488-0352-000 C-2, RB RB 23 2322-24 S 83 St 488-0352-000 C-2, RB RB 24 2321 S 82 St 488-0352-000 C-2, RB RB 25 2318-20 S 82 St 488-0327-000 C-2, RB RB 26 2317 S 81 St 488-0327-000 C-2, RB RB 27 2234 S 81 St 488-0327-000 C-2, RB RB 28 2318-20 S 82 St 488-0242-001 C-2, RB RB 29 2237 S 80 St 488-0242-001 C-2, RB RB 20 2316 S 81 St 488-0242-001 C-2, RB RB 21 2319-21 S 83 St 488-0242-001 C-2, RB RB 22 2312 S 83 St 488-0242-001 C-2, RB RB 23 2322-34 S 81 St 488-0240-000 C-2, RB RB 24 2321 S 81 St 488-0240-000 C-2, RB RB 25 2318-20 S 82 St 488-0240-000 C-2, RB RB 26 2317 S 81 St 488-0261-000 C-2, RB RB 27 2234 S 81 St 488-0261-000 C-2, RB RB 28 2316 S 81 St 488-0261-000 C-2, RB RB 29 2237 S 80 St 477-0610-000 C-2, RB RB 30 2323 S 80 St 477-0610-000 C-2, RB RB 31 2240 S 80 St 477-0690-000 C-2, RB RB 32 2223 S 79 St 477-0690-000 C-2, RB RB 33 2240 S 79 St 477-0590-000 C-2, RB RB 34 2241 S 78 St 477-0590-000 C-2, RB RB 35 2236 S 78 St 477-0590-000 C-2, RB RB 36 2240 S 79 St 477-0590-000 C-2, RB RB 37 7726 W Lincoln Ave 477-0550-000 C-2, RB RB 39 2233-S5 S 77 St 477-0550-000 C-2, RB RB 40 2315 S 76 St 478-0600-000 C-2, RB RB 41 2232 S 77 St 477-0560-000 C-2, RB RB 42 2316 S 77 St 477-0560-000 C-2, RB RB 43 2255-57 S 76 St 477-0600-000 C-2, RB RB 44 2315 S 76 St 478-0600-000 C-2, RB RB 44 2315 S 76 St 478-0600-000 C-2, RB RB 45 2256 S 76 St 476-0600-000 C-2, RB RB	7	9105 W Lincoln Ave	487-0088-001	C-2, RB	C-2
10 8723 W Lincoln Ave 487-0013-000 C-2, RB C-2 11 8717 W Lincoln Ave 487-0014-000 C-2, RB C-2 12 87** W Lincoln Ave 487-0017-001 C-2, RB C-2 13 2319 S 86 St 487-0023-003 C-2, RB RB 14 2317 S 85 St 487-0028-001 C-2, RB RB 15 8516 W Lincoln Ave 478-0493-001 C-2, RB RB 16 2316 S 85 St 487-003-003 C-2, RB RB 17 8416-18 W Lincoln Ave 478-0493-001 C-2, RB RB 17 8416-18 W Lincoln Ave 478-0493-000 C-2, RB C-2 18 2237-39 S 84 St 487-0004-000 C-2, RB RB 20 2316 S 84 St 487-0004-001 C-2, RB RB 21 2319-21 S 83 St 488-0352-000 C-2, RB RB 22 2312 S 83 St 488-0352-000 C-2, RB RB 23 2322-24 S 83 St 488-0345-000 C-2, RB RB 24 2321 S 82 St 488-0345-000 C-2, RB RB 25 2318-20 S 82 St 488-0345-000 C-2, RB RB 26 2317 S 81 St 488-0345-000 C-2, RB RB 27 2234 S 81 St 488-034001 C-2, RB RB 28 2316 S 81 St 488-0242-001 C-2, RB RB 29 2237 S 80 St 488-0242-001 C-2, RB RB 20 2316 S 84 St 488-0345-000 C-2, RB RB 21 2339-21 S 83 St 488-0345-000 C-2, RB RB 22 2318-20 S 82 St 488-0242-001 C-2, RB RB 23 2322-24 S 83 St 488-0242-001 C-2, RB RB 24 2321 S 83 St 488-0240-000 C-2, RB RB 25 2318-20 S 82 St 488-0240-000 C-2, RB RB 26 2317 S 81 St 488-0240-000 C-2, RB RB 27 2234 S 81 St 477-0614-000 C-2, RB RB 28 2316 S 81 St 488-0261-000 C-2, RB RB 30 2323 S 80 St 477-0610-000 C-2, RB RB 31 2240 S 80 St 477-0610-000 C-2, RB RB 32 2233 S 79 St 477-0610-000 C-2, RB RB 33 2240 S 79 St 477-06595-000 C-2, RB RB 34 2241 S 78 St 477-0595-000 C-2, RB RB 35 2236 S 78 St 477-0595-000 C-2, RB RB 36 2240 S 79 St 477-0595-000 C-2, RB RB 37 7726 W Lincoln Ave 477-0556-000 C-2, RB RB 38 7718 W Lincoln Ave 477-0556-000 C-2, RB RB 39 2233-35 S 77 St 477-0556-000 C-2, RB RB 40 2317 S 77 St 488-0026-000 C-2, RB RB 41 2232 S 77 St 477-0550-000 C-2, RB RB 42 2316 S 77 St 477-0550-000 C-2, RB RB 43 2255-57 S 76 St 477-06000 C-2, RB RB 44 2315 S 76 St 478-0660-000 C-2, RB RB 44 2315 S 76 St 478-0660-000 C-2, RB RB 44 2315 S 76 St 478-0660-000 C-2, RB RB 44 2316 S 77 St 488-0026-000 C-2, RB RB 44 2316 S 77 St 488-0026-000 C-2, RB RB	8	8733 W Lincoln Ave	487-0011-000	C-2, RB	C-2
11         8717 W Lincoln Ave         487-0014-000         C-2, RB         C-2           12         87** W Lincoln Ave         487-0017-001         C-2, RB         C-2           13         2319 S 86 St         487-0023-003         C-2, RB         RB           14         2317 S 85 St         487-0028-001         C-2, RB         RB           15         8516 W Lincoln Ave         478-0493-001         C-2, RB         RC           16         2316 S 85 St         487-0003-003         C-2, RB         RB           17         8416-18 W Lincoln Ave         478-0492-000         C-2, RB         C-2           18         2237-39 S 84 St         478-0492-000         C-2, RB         C-2           19         2315 S 84 St         487-0004-001         C-2, RB         RB           20         2316 S 84 St         488-0373-001         C-2, RB         RB           21         2319-21 S 83 St         488-0352-000         C-2, RB         RB           22         2312 S 83 St         488-0345-000         C-2, RB         RB           23         2322-24 S 83 St         488-0327-000         C-2, RB         RB           24         2321 S 82 St         488-0241-001         C-2, RB         RB <td>9</td> <td>8727 W Lincoln Ave</td> <td>487-0012-000</td> <td>C-2, RB</td> <td>C-2</td>	9	8727 W Lincoln Ave	487-0012-000	C-2, RB	C-2
12 87** W Lincoln Ave 487-0017-001 C-2, RB RB RB   13 2319 S 86 St 487-0023-003 C-2, RB RB   14 2317 S 85 St 487-0028-001 C-2, RB RB   15 8516 W Lincoln Ave 478-0493-001 C-2, RB RB   16 2316 S 85 St 487-0003-003 C-2, RB RB   17 8416-18 W Lincoln Ave 478-0490-000 C-2, RB C-2   18 2237-39 S 84 St 478-0492-000 C-2, RB C-2   19 2315 S 84 St 487-0004-001 C-2, RB RB   20 2316 S 84 St 487-0004-001 C-2, RB RB   20 2316 S 84 St 488-0373-001 C-2, RB RB   21 2319-21 S 83 St 488-0352-000 C-2, RB RB   22 2312 S 83 St 488-0345-000 C-2, RB RB   23 2322-24 S 83 St 488-0344-001 C-2, RB RB   24 2321 S 82 St 488-0344-001 C-2, RB RB   25 2318-20 S 82 St 488-0242-001 C-2, RB RB   26 2317 S 81 St 488-0242-001 C-2, RB RB   27 2234 S 81 St 488-0261-000 C-2, RB RB   28 2316 S 81 St 488-0261-000 C-2, RB RB   29 2237 S 80 St 477-0614-000 C-2, RB RB   29 2237 S 80 St 477-0614-000 C-2, RB RB   30 2323 S 80 St 477-0595-000 C-2, RB RB   31 2240 S 80 St 477-0595-000 C-2, RB RB   32 2233 S 79 St 477-0595-000 C-2, RB RB   33 2240 S 79 St 477-0576-000 C-2, RB RB   34 2241 S 78 St 477-0576-000 C-2, RB RB   35 2236 S 78 St 477-0579-001 C-2, RB RB   36 2240 S 78 ST 477-0576-000 C-2, RB RB   37 7726 W Lincoln Ave 477-0554-000 C-2, RB RB   38 7718 W Lincoln Ave 477-0553-000 C-2, RB RB   39 2233-35 S 77 St 477-0550-000 C-2, RB RB   40 22315 S 77 St 488-0025-000 C-2, RB RB   41 2232 S 77 St 488-0025-000 C-2, RB RB   42 2316 S 78 St 477-0550-001 C-2, RB RB   43 2255-57 S 76 St 477-0550-000 C-2, RB RB   44 2316 S 77 St 488-0025-000 C-2, RB RB   45 2256 S 76 St 476-0660-000 C-2, RB RB   46 2256 S 76 St 476-0660-000 C-2, RB RB   47 2256 S 76 St 476-0660-000 C-2, RB RB   48 2256 S 76 St 476-0660-000 C-2, RB RB   48 2256 S 76 St 476-0660-000 C-2, RB RB   48 2255-57 S 76 St 477-05000 C-2, RB RB   48 2255-57 S 76 St 477-05000 C-2, RB RB   48 2255-57 S 76 St 477-0560-000 C-2, RB RB   48 2255-57 S 76 St 477-0560-000 C-2, RB RB   48 2255-57 S 76 St 477-0560-000 C-2, RB RB   49 2255-57 S 76 St 477-0500-000 C-2, RB RB   40 2256 S 76 St 476-0660-000 C-2, RB RB   41	10	8723 W Lincoln Ave	487-0013-000	C-2, RB	C-2
13	11	8717 W Lincoln Ave	487-0014-000	C-2, RB	C-2
14       2317 S 85 St       487-0028-001       C-2, RB       RB         15       8516 W Lincoln Ave       478-0493-001       C-2, RB       RC         16       2316 S 85 St       487-0003-003       C-2, RB       RB         17       8416-18 W Lincoln Ave       478-0490-000       C-2, RB       C-2         18       2237-39 S 84 St       478-0492-000       C-2, RB       C-2         19       2315 S 84 St       487-0004-001       C-2, RB       RB         20       2316 S 84 St       488-0352-000       C-2, RB       RB         21       2319-21 S 83 St       488-0345-000       C-2, RB       RB         22       2312 S 83 St       488-0345-000       C-2, RB       RB         23       2322-24 S 83 St       488-0344-001       C-2, RB       RB         24       2321 S 82 St       488-0327-000       C-2, RB       RB         25       2318-20 S 82 St       488-0261-000       C-2, RB       RB         26       2317 S 81 St       488-0261-000       C-2, RB       RB         27       2234 S 81 St       477-0614-000       C-2, RB       RB         28       2316 S 81 St       488-0218-000       C-2, RB       RB     <	12	87** W Lincoln Ave	487-0017-001	C-2, RB	C-2
15         8516 W Lincoln Ave         478-0493-001         C-2, RB         RB           16         2316 S 85 St         487-0003-003         C-2, RB         RB           17         8416-18 W Lincoln Ave         478-0490-000         C-2, RB         C-2           18         2237-39 S 84 St         478-0492-000         C-2, RB         C-2           19         2315 S 84 St         487-0004-001         C-2, RB         RB           20         2316 S 84 St         488-0373-001         C-2, RB         RB           21         2319-21 S 83 St         488-0352-000         C-2, RB         RB           21         2319-21 S 83 St         488-0345-000         C-2, RB         RB           23         2322-24 S 83 St         488-0344-001         C-2, RB         RB           23         2322-24 S 83 St         488-0344-001         C-2, RB         RB           24         2321 S 82 St         488-0341-000         C-2, RB         RB           25         2318-20 S 82 St         488-0241-000         C-2, RB         RB           26         2317 S 81 St         477-0614-000         C-2, RB         RB           27         2234 S 80 St         477-05900         C-2, RB         RB </td <td>13</td> <td>2319 S 86 St</td> <td>487-0023-003</td> <td>C-2, RB</td> <td>RB</td>	13	2319 S 86 St	487-0023-003	C-2, RB	RB
16       2316 S 85 St       487-0003-003       C-2, RB       RB         17       8416-18 W Lincoln Ave       478-0490-000       C-2, RB       C-2         18       2237-39 S 84 St       478-0492-000       C-2, RB       C-2         19       2315 S 84 St       487-0004-001       C-2, RB       RB         20       2316 S 84 St       488-0373-001       C-2, RB       RB         21       2319-21 S 83 St       488-0352-000       C-2, RB       RB         22       2312 S 83 St       488-0345-000       C-2, RB       RB         23       2322-24 S 83 St       488-0344-001       C-2, RB       RB         24       2321 S 82 St       488-0344-001       C-2, RB       RB         25       2318-20 S 82 St       488-0242-001       C-2, RB       RB         26       2317 S 81 St       488-0218-000       C-2, RB       RB         27       2234 S 81 St       488-0218-000       C-2, RB       RB         28       2316 S 81 St       477-0614-000       C-2, RB       RB         30       2323 S 80 St       477-0595-000       C-2, RB       RB         31       2240 S 79 St       477-0599-001       C-2, RB       RB	14	2317 S 85 St	487-0028-001	C-2, RB	RB
17       8416-18 W Lincoln Ave       478-0490-000       C-2, RB       C-2         18       2237-39 S 84 St       478-0492-000       C-2, RB       C-2         19       2315 S 84 St       487-0004-001       C-2, RB       RB         20       2316 S 84 St       488-0373-001       C-2, RB       RB         21       2319-21 S 83 St       488-0352-000       C-2, RB       RB         22       2312 S 83 St       488-0345-000       C-2, RB       RB         23       2322-24 S 83 St       488-0345-000       C-2, RB       RB         24       2321 S 82 St       488-0327-000       C-2, RB       RB         25       2318-20 S 82 St       488-0221-000       C-2, RB       RB         26       2317 S 81 St       488-0221-000       C-2, RB       RB         27       2234 S 81 St       477-0614-000       C-2, RB       RB         28       2316 S 81 St       477-0510-000       C-2, RB       RB         30       2323 S 80 St       477-0595-000       C-2, RB       RB         31       2240 S 80 St       477-0595-000       C-2, RB       RB         32       2233 S 79 St       477-0570-000       C-2, RB       RB	15	8516 W Lincoln Ave	478-0493-001	C-2, RB	RC
18       2237-39 S 84 St       478-0492-000       C-2, RB       C-2         19       2315 S 84 St       487-0004-001       C-2, RB       RB         20       2316 S 84 St       488-0373-001       C-2, RB       RB         21       2319-21 S 83 St       488-0352-000       C-2, RB       RB         22       2312 S 83 St       488-0345-000       C-2, RB       RB         23       2322-24 S 83 St       488-0344-001       C-2, RB       RB         24       2321 S 82 St       488-0327-000       C-2, RB       RB         25       2318-20 S 82 St       488-0327-000       C-2, RB       RB         26       2317 S 81 St       488-0242-001       C-2, RB       RB         27       2234 S 81 St       488-0261-000       C-2, RB       RB         28       2316 S 81 St       488-0218-000       C-2, RB       RB         29       2237 S 80 St       477-0614-000       C-2, RB       RB         30       2323 S 80 St       477-0595-000       C-2, RB       RB         31       2240 S 80 St       477-0595-000       C-2, RB       RB         32       2233 S 79 St       477-0579-001       C-2, RB       RB	16	2316 S 85 St	487-0003-003	C-2, RB	RB
18       2237-39 S 84 St       478-0492-000       C-2, RB       C-2         19       2315 S 84 St       487-0004-001       C-2, RB       RB         20       2316 S 84 St       488-0373-001       C-2, RB       RB         21       2319-21 S 83 St       488-0352-000       C-2, RB       RB         22       2312 S 83 St       488-0345-000       C-2, RB       RB         23       2322-24 S 83 St       488-0347-000       C-2, RB       RB         24       2321 S 82 St       488-0327-000       C-2, RB       RB         25       2318-20 S 82 St       488-0242-001       C-2, RB       RB         26       2317 S 81 St       488-0261-000       C-2, RB       RB         27       2234 S 81 St       488-0218-000       C-2, RB       RB         28       2316 S 81 St       488-0218-000       C-2, RB       RB         29       2237 S 80 St       477-0610-000       C-2, RB       RB         30       2323 S 80 St       477-0595-000       C-2, RB       RB         31       2240 S 80 St       477-0595-000       C-2, RB       RB         32       2233 S 79 St       477-0576-000       C-2, RB       RB	17	8416-18 W Lincoln Ave	478-0490-000	C-2, RB	C-2
20	18	2237-39 S 84 St	478-0492-000		C-2
21	19	2315 S 84 St	487-0004-001	C-2, RB	RB
22       2312 S 83 St       488-0345-000       C-2, RB       RB         23       2322-24 S 83 St       488-0344-001       C-2, RB       RB         24       2321 S 82 St       488-0327-000       C-2, RB       RB         25       2318-20 S 82 St       488-0242-001       C-2, RB       RB         26       2317 S 81 St       488-0242-000       C-2, RB       RB         27       2234 S 81 St       477-0614-000       C-2, RB       RB         28       2316 S 81 St       488-0218-000       C-2, RB       RB         29       2237 S 80 St       477-0610-000       C-2, RB       RB         30       2323 S 80 St       477-0836-000       C-2, RB       RB         31       2240 S 80 St       477-0595-000       C-2, RB       RB         32       2233 S 79 St       477-0591-000       C-2, RB       RB         33       2240 S 79 St       477-0579-001       C-2, RB       RB         34       2241 S 78 St       477-0576-000       C-2, RB       RB         35       2236 S 78 St       477-0557-000       C-2, RB       RB         36       2240 S 78 ST       477-0550-001       C-2, RB       RB <td< td=""><td>20</td><td>2316 S 84 St</td><td>488-0373-001</td><td>C-2, RB</td><td>RB</td></td<>	20	2316 S 84 St	488-0373-001	C-2, RB	RB
23       2322-24 S 83 St       488-0344-001       C-2, RB       RB         24       2321 S 82 St       488-0327-000       C-2, RB       RB         25       2318-20 S 82 St       488-0242-001       C-2, RB       RB         26       2317 S 81 St       488-0261-000       C-2, RB       RB         27       2234 S 81 St       477-0614-000       C-2, RB       RB         28       2316 S 81 St       488-0218-000       C-2, RB       RB         29       2237 S 80 St       477-0610-000       C-2, RB       RB         30       2323 S 80 St       477-0595-000       C-2, RB       RB         31       2240 S 80 St       477-0595-000       C-2, RB       RB         32       2233 S 79 St       477-0591-000       C-2, RB       RB         33       2240 S 79 St       477-0579-001       C-2, RB       RB         34       2241 S 78 St       477-0576-000       C-2, RB       RB         35       2236 S 78 St       477-0556-000       C-2, RB       RB         36       2240 S 77 St       477-0550-001       C-2, RB       RB         37       7726 W Lincoln Ave       477-0550-001       C-2, RB       RB	21	2319-21 S 83 St	488-0352-000	C-2, RB	RB
24       2321 S 82 St       488-0327-000       C-2, RB       RB         25       2318-20 S 82 St       488-0242-001       C-2, RB       RB         26       2317 S 81 St       488-0261-000       C-2, RB       RB         27       2234 S 81 St       477-0614-000       C-2, RB       RB         28       2316 S 81 St       488-0218-000       C-2, RB       RB         29       2237 S 80 St       477-0610-000       C-2, RB       RB         30       2323 S 80 St       477-0595-000       C-2, RB       RB         31       2240 S 80 St       477-0595-000       C-2, RB       RB         32       2233 S 79 St       477-0591-000       C-2, RB       RB         33       2240 S 79 St       477-0576-000       C-2, RB       RB         34       2241 S 78 St       477-0576-000       C-2, RB       RB         35       2236 S 78 St       477-0556-000       C-2, RB       RB         36       2240 S 78 ST       477-0554-000       C-2, RB       RB         37       7726 W Lincoln Ave       477-0550-001       C-2, RB       RB         39       2233-35 S 77 St       477-0550-001       C-2, RB       RB	22	2312 S 83 St	488-0345-000	C-2, RB	RB
25       2318-20 S 82 St       488-0242-001       C-2, RB       RB         26       2317 S 81 St       488-0261-000       C-2, RB       RB         27       2234 S 81 St       477-0614-000       C-2, RB       RB         28       2316 S 81 St       488-0218-000       C-2, RB       RB         29       2237 S 80 St       477-0610-000       C-2, RB       RB         30       2323 S 80 St       477-0836-000       C-2, RB       RB         31       2240 S 80 St       477-0595-000       C-2, RB       RB         32       2233 S 79 St       477-0591-000       C-2, RB       RB         33       2240 S 79 St       477-0579-001       C-2, RB       RB         34       2241 S 78 St       477-0576-000       C-2, RB       RB         35       2236 S 78 St       477-0557-000       C-2, RB       RB         36       2240 S 78 ST       477-0554-000       C-2, RB       RB         37       7726 W Lincoln Ave       477-0553-000       C-2, RB       RB         39       2233-35 S 77 St       477-0550-001       C-2, RB       RB         40       2317 S 77 St       488-0046-000       C-2, RB       RB	23	2322-24 S 83 St	488-0344-001	C-2, RB	RB
26       2317 S 81 St       488-0261-000       C-2, RB       RB         27       2234 S 81 St       477-0614-000       C-2, RB       RB         28       2316 S 81 St       488-0218-000       C-2, RB       RB         29       2237 S 80 St       477-0610-000       C-2, RB       RB         30       2323 S 80 St       477-0836-000       C-2, RB       RB         31       2240 S 80 St       477-0595-000       C-2, RB       RB         32       2233 S 79 St       477-0591-000       C-2, RB       RB         33       2240 S 79 St       477-0579-001       C-2, RB       RB         34       2241 S 78 St       477-0576-000       C-2, RB       RB         35       2236 S 78 St       477-0557-000       C-2, RB       RB         36       2240 S 78 ST       477-0556-000       C-2, RB       RB         37       7726 W Lincoln Ave       477-0554-000       C-2, RB       RB         38       7718 W Lincoln Ave       477-0550-001       C-2, RB       RB         40       2317 S 77 St       488-0046-000       C-2, RB       RB         41       2232 S 77 St       477-0540-000       C-2, RB       RB	24	2321 S 82 St	488-0327-000	C-2, RB	RB
27       2234 S 81 St       477-0614-000       C-2, RB       RB         28       2316 S 81 St       488-0218-000       C-2, RB       RB         29       2237 S 80 St       477-0610-000       C-2, RB       RB         30       2323 S 80 St       477-0836-000       C-2, RB       RB         31       2240 S 80 St       477-0595-000       C-2, RB       RB         32       2233 S 79 St       477-0591-000       C-2, RB       RB         33       2240 S 79 St       477-0579-001       C-2, RB       RB         34       2241 S 78 St       477-0576-000       C-2, RB       RB         35       2236 S 78 St       477-0557-000       C-2, RB       RB         36       2240 S 78 ST       477-0556-000       C-2, RB       RB         37       7726 W Lincoln Ave       477-0554-000       C-2, RB       RB         38       7718 W Lincoln Ave       477-0550-001       C-2, RB       RB         40       2317 S 77 St       488-0046-000       C-2, RB       RB         41       2232 S 77 St       477-0540-000       C-2, RB       RB         42       2316 S 77 St       488-0025-000       C-2, RB       RB	25	2318-20 S 82 St	488-0242-001	C-2, RB	RB
28       2316 S 81 St       488-0218-000       C-2, RB       RB         29       2237 S 80 St       477-0610-000       C-2, RB       RB         30       2323 S 80 St       477-0836-000       C-2, RB       RB         31       2240 S 80 St       477-0595-000       C-2, RB       RB         32       2233 S 79 St       477-0591-000       C-2, RB       RB         33       2240 S 79 St       477-0579-001       C-2, RB       RB         34       2241 S 78 St       477-0576-000       C-2, RB       RB         35       2236 S 78 St       477-0557-000       C-2, RB       RB         36       2240 S 78 ST       477-0556-000       C-2, RB       RB         37       7726 W Lincoln Ave       477-0554-000       C-2, RB       RB         38       7718 W Lincoln Ave       477-0553-000       C-2, RB       RB         39       2233-35 S 77 St       477-0550-001       C-2, RB       RB         40       2317 S 77 St       488-0046-000       C-2, RB       RB         41       2232 S 77 St       477-0540-000       C-2, RB       RB         42       2316 S 77 St       488-0025-000       C-2, RB       RB	26	2317 S 81 St	488-0261-000	C-2, RB	RB
29       2237 S 80 St       477-0610-000       C-2, RB       RB         30       2323 S 80 St       477-0836-000       C-2, RB       RB         31       2240 S 80 St       477-0595-000       C-2, RB       RB         32       2233 S 79 St       477-0591-000       C-2, RB       RB         33       2240 S 79 St       477-0579-001       C-2, RB       RB         34       2241 S 78 St       477-0576-000       C-2, RB       RB         35       2236 S 78 St       477-0557-000       C-2, RB       RB         36       2240 S 78 ST       477-0556-000       C-2, RB       RB         37       7726 W Lincoln Ave       477-0554-000       C-2, RB       RB         38       7718 W Lincoln Ave       477-0550-001       C-2, RB       RB         40       2317 S 77 St       488-0046-000       C-2, RB       RB         41       2232 S 77 St       477-0540-000       C-2, RB       RB         42       2316 S 77 St       488-0025-000       C-2, RB       RB         43       2255-57 S 76 St       477-0820-000       C-2, RB       RB         44       2315 S 76 St       476-0660-000       C-2, RB       RB <td>27</td> <td>2234 S 81 St</td> <td>477-0614-000</td> <td>C-2, RB</td> <td>RB</td>	27	2234 S 81 St	477-0614-000	C-2, RB	RB
30	28	2316 S 81 St	488-0218-000	C-2, RB	RB
31       2240 S 80 St       477-0595-000       C-2, RB       RB         32       2233 S 79 St       477-0591-000       C-2, RB       RB         33       2240 S 79 St       477-0579-001       C-2, RB       RB         34       2241 S 78 St       477-0576-000       C-2, RB       RB         35       2236 S 78 St       477-0557-000       C-2, RB       RB         36       2240 S 78 ST       477-0556-000       C-2, RB       RB         37       7726 W Lincoln Ave       477-0554-000       C-2, RB       RB         38       7718 W Lincoln Ave       477-0553-000       C-2, RB       RB         39       2233-35 S 77 St       477-0550-001       C-2, RB       RB         40       2317 S 77 St       488-0046-000       C-2, RB       RB         41       2232 S 77 St       477-0540-000       C-2, RB       RB         42       2316 S 77 St       488-0025-000       C-2, RB       RB         43       2255-57 S 76 St       477-0820-000       C-2, RB       RB         44       2315 S 76 St       488-0002-003       C-2, RB       RB         45       2256 S 76 St       476-0660-000       C-2, RB       RB <td>29</td> <td>2237 S 80 St</td> <td>477-0610-000</td> <td>C-2, RB</td> <td>RB</td>	29	2237 S 80 St	477-0610-000	C-2, RB	RB
32       2233 S 79 St       477-0591-000       C-2, RB       RB         33       2240 S 79 St       477-0579-001       C-2, RB       RB         34       2241 S 78 St       477-0576-000       C-2, RB       RB         35       2236 S 78 St       477-0557-000       C-2, RB       RB         36       2240 S 78 ST       477-0556-000       C-2, RB       RB         37       7726 W Lincoln Ave       477-0554-000       C-2, RB       RB         38       7718 W Lincoln Ave       477-0553-000       C-2, RB       RB         39       2233-35 S 77 St       477-0550-001       C-2, RB       RB         40       2317 S 77 St       488-0046-000       C-2, RB       RB         41       2232 S 77 St       477-0540-000       C-2, RB       RB         42       2316 S 77 St       488-0025-000       C-2, RB       RB         43       2255-57 S 76 St       477-0820-000       C-2, RB       RB         44       2315 S 76 St       488-0002-003       C-2, RB       RB         45       2256 S 76 St       476-0660-000       C-2, RB       RB	30	2323 S 80 St	477-0836-000	C-2, RB	RB
33	31	2240 S 80 St	477-0595-000	C-2, RB	RB
34       2241 S 78 St       477-0576-000       C-2, RB       RB         35       2236 S 78 St       477-0557-000       C-2, RB       RB         36       2240 S 78 ST       477-0556-000       C-2, RB       RB         37       7726 W Lincoln Ave       477-0554-000       C-2, RB       RB         38       7718 W Lincoln Ave       477-0553-000       C-2, RB       RB         39       2233-35 S 77 St       477-0550-001       C-2, RB       RB         40       2317 S 77 St       488-0046-000       C-2, RB       RB         41       2232 S 77 St       477-0540-000       C-2, RB       RB         42       2316 S 77 St       488-0025-000       C-2, RB       RB         43       2255-57 S 76 St       477-0820-000       C-2, RB       RB         44       2315 S 76 St       488-0002-003       C-2, RB       RB         44       2315 S 76 St       476-0660-000       C-2, RB       RB	32	2233 S 79 St	477-0591-000	C-2, RB	RB
35       2236 S 78 St       477-0557-000       C-2, RB       RB         36       2240 S 78 ST       477-0556-000       C-2, RB       RB         37       7726 W Lincoln Ave       477-0554-000       C-2, RB       RB         38       7718 W Lincoln Ave       477-0553-000       C-2, RB       RB         39       2233-35 S 77 St       477-0550-001       C-2, RB       RB         40       2317 S 77 St       488-0046-000       C-2, RB       RB         41       2232 S 77 St       477-0540-000       C-2, RB       RB         42       2316 S 77 St       488-0025-000       C-2, RB       RB         43       2255-57 S 76 St       477-0820-000       C-2, RB       RB         44       2315 S 76 St       488-0002-003       C-2, RB       C-2         45       2256 S 76 St       476-0660-000       C-2, RB       RB	33	2240 S 79 St	477-0579-001	C-2, RB	RB
36       2240 S 78 ST       477-0556-000       C-2, RB       RB         37       7726 W Lincoln Ave       477-0554-000       C-2, RB       RB         38       7718 W Lincoln Ave       477-0553-000       C-2, RB       RB         39       2233-35 S 77 St       477-0550-001       C-2, RB       RB         40       2317 S 77 St       488-0046-000       C-2, RB       RB         41       2232 S 77 St       477-0540-000       C-2, RB       RB         42       2316 S 77 St       488-0025-000       C-2, RB       RB         43       2255-57 S 76 St       477-0820-000       C-2, RB       RB         44       2315 S 76 St       488-0002-003       C-2, RB       C-2         45       2256 S 76 St       476-0660-000       C-2, RB       RB	34	2241 S 78 St	477-0576-000	C-2, RB	RB
37       7726 W Lincoln Ave       477-0554-000       C-2, RB       RB         38       7718 W Lincoln Ave       477-0553-000       C-2, RB       RB         39       2233-35 S 77 St       477-0550-001       C-2, RB       RB         40       2317 S 77 St       488-0046-000       C-2, RB       RB         41       2232 S 77 St       477-0540-000       C-2, RB       RB         42       2316 S 77 St       488-0025-000       C-2, RB       RB         43       2255-57 S 76 St       477-0820-000       C-2, RB       RB         44       2315 S 76 St       488-0002-003       C-2, RB       C-2         45       2256 S 76 St       476-0660-000       C-2, RB       RB	35	2236 S 78 St	477-0557-000	C-2, RB	RB
38       7718 W Lincoln Ave       477-0553-000       C-2, RB       RB         39       2233-35 S 77 St       477-0550-001       C-2, RB       RB         40       2317 S 77 St       488-0046-000       C-2, RB       RB         41       2232 S 77 St       477-0540-000       C-2, RB       RB         42       2316 S 77 St       488-0025-000       C-2, RB       RB         43       2255-57 S 76 St       477-0820-000       C-2, RB       RB         44       2315 S 76 St       488-0002-003       C-2, RB       C-2         45       2256 S 76 St       476-0660-000       C-2, RB       RB	36	2240 S 78 ST	477-0556-000	C-2, RB	RB
39	37	7726 W Lincoln Ave	477-0554-000	C-2, RB	RB
40       2317 S 77 St       488-0046-000       C-2, RB       RB         41       2232 S 77 St       477-0540-000       C-2, RB       RB         42       2316 S 77 St       488-0025-000       C-2, RB       RB         43       2255-57 S 76 St       477-0820-000       C-2, RB       RB         44       2315 S 76 St       488-0002-003       C-2, RB       C-2         45       2256 S 76 St       476-0660-000       C-2, RB       RB	38	7718 W Lincoln Ave	477-0553-000	C-2, RB	RB
41       2232 S 77 St       477-0540-000       C-2, RB       RB         42       2316 S 77 St       488-0025-000       C-2, RB       RB         43       2255-57 S 76 St       477-0820-000       C-2, RB       RB         44       2315 S 76 St       488-0002-003       C-2, RB       C-2         45       2256 S 76 St       476-0660-000       C-2, RB       RB	39	2233-35 S 77 St	477-0550-001	C-2, RB	RB
42       2316 S 77 St       488-0025-000       C-2, RB       RB         43       2255-57 S 76 St       477-0820-000       C-2, RB       RB         44       2315 S 76 St       488-0002-003       C-2, RB       C-2         45       2256 S 76 St       476-0660-000       C-2, RB       RB	40	2317 S 77 St	488-0046-000	C-2, RB	RB
43       2255-57 S 76 St       477-0820-000       C-2, RB       RB         44       2315 S 76 St       488-0002-003       C-2, RB       C-2         45       2256 S 76 St       476-0660-000       C-2, RB       RB	41	2232 S 77 St	477-0540-000	C-2, RB	RB
44 2315 S 76 St 488-0002-003 C-2, RB C-2 45 2256 S 76 St 476-0660-000 C-2, RB RB	42	2316 S 77 St	488-0025-000	C-2, RB	RB
45 2256 S 76 St 476-0660-000 C-2, RB RB	43	2255-57 S 76 St	477-0820-000	C-2, RB	RB
· ·	44	2315 S 76 St	488-0002-003	C-2, RB	C-2
46 7530 W Lincoln Ave 476-0659-000 C-2, RB C-2			476-0660-000		
	46	7530 W Lincoln Ave	476-0659-000	C-2, RB	C-2

Map ID	Address	Taxkey	<b>Existing Zoning</b>	Proposed Zoning
47	2316 S 76 St	489-0361-001	C-2, RB	RB
48	2257 S 75 St	476-0655-000	C-2, RB	RB
49	2321 S 75 St	489-0335-000	C-2, RB	RB
50	2318 S 75 St	489-0330-000	C-2, RB	RB
51	2319 S 74 St	489-0307-000	C-2, RB	RB
52	2318 S 74 St	489-0299-000	C-2, RB	RB
53	2323 S 73 St	489-0278-000	C-2, RB	RB
54	2318 S 73 St	489-0270-002	C-2, RB	RB
55	2319 S 72 St	489-0246-000	C-2, RB	RB
EG	2307-2353 S 60 St & 6021-	400 0001 001		RC
56	6023 W Lincoln Ave	490-0001-001	C-2, RB	RC
57	5923 W Lincoln Ave	491-0148-000	C-2, RB	C-2
58	5909 W Lincoln Ave	491-0147-000	C-2, RB	C-2
59	5330 W Lincoln Ave	474-0012-000	C-2	M-1
60	5318 W Lincoln Ave	474-0011-001	M-1, C-2	M-1
61	5300 W Lincoln Ave	474-0010-002	M-1, C-2	M-1
62	52** W Lincoln Ave	474-0010-005	C-2	M-1
63	5132-5202 W Lincoln Ave	474-0008-003	M-1, C-2	M-1
64	5000-16 W Lincoln Ave	474-0007-003	M-1, C-2	M-1

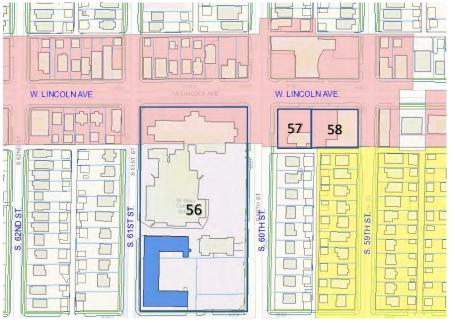
## Nathan Hale








# 59-6000 Block



# 51-5300 Block





# CITY OF WEST ALLIS NOTICE OF PUBLIC HEARING

Tuesday, October 18, 2022 7:00 p.m.

Church St Rita Cong 2318 S 61 St West Allis, WI 53219

NOTICE IS HEREBY GIVEN that the Common Council of the City of West Allis will conduct a public hearing on Tuesday October 18, 2022, at 7:00 P.M., or soon thereafter in the Common Council Chambers of West Allis City Hall, 7525 W. Greenfield Avenue, West Allis, Wisconsin on the:

Ordinance to amend section 19.01, the Official West Allis Zoning Map, for certain properties along the W. Lincoln Ave. corridor in alignment with the 2040 Comprehensive Plan.

Additional project information, comments or questions or concerns can be addressed by emailing planning@westalliswi.gov or calling 414-302-8460.

You may express your opinion in writing to the <u>clerk@westalliswi.gov</u>, prior to the meeting, or in person at the public hearing at the above date, time and location.

Dated at West Allis, Wisconsin, this September 16 City Clerk PUBLISH: September 23, 2022 and September 30, 2022 O-2022-0145

#### NONDISCRIMINATION STATEMENT

The City of West Allis does not discriminate against individuals on the basis of race, color, religion, age, marital or veterans' status, sex, national origin, disability or any other legally protected status in the admission or access to, or treatment or employment in, its services, programs or activities.

#### AMERICANS WITH DISABILITIES ACT NOTICE

Upon reasonable notice, the City will furnish appropriate auxiliary aids and services, when necessary, to afford individuals with disabilities an equal opportunity to participate in and enjoy benefits of a service, program or activity provided by the City.

#### LIMITED ENGLISH PROFICIENCY STATEMENT

It is the policy of the City of West Allis to provide language access services to populations of persons with Limited English Proficiency (LEP) who are eligible to be served or likely to be directly affected by our programs. Such services will be focused on providing meaningful access to our programs, services and/or benefits



RE: Ordinance to amend section 19.01, the Official West Allis Zoning Map, for certain properties along the W. Lincoln Ave. corridor in alignment with the 2040 Comprehensive Plan

Dear property owner,

This letter is an invitation to attend the public hearing regarding rezoning properties along the Lincoln Ave corridor. Your property has been identified as a potential candidate for rezoning by the City of West Allis Common Council.

Most proposed rezonings will change a property's zoning from "split" (ex: C-2 commercial and RB residential) to the most appropriate district of the two. Properties directly along Lincoln Ave will typically be adjusted to solely a commercial district while properties that are not directly along Lincoln Ave will typically be adjusted to a residential-only district.

The proposed zoning changes are intended to:

- 1. Eliminate split zoning (where a single property is in multiple zoning districts) to avoid confusion
- 2. Align the corridor's zoning with the 2040 Comprehensive Plan and Future Land Use Map
- 3. Encourage more organized and consistent development
- 4. Guide future development towards the City's vision of a vibrant, active, commercial and residential mixed-use corridor

#### What this means for you

Zoning districts determine what uses are allowed and how a given property can be built upon. In most cases, rezoned properties will be unaffected. If rezoned, any existing uses will be allowed to continue to operate. Rezoning may impact what a property can be used for in the future and how new structures on the property can be built.

#### **Public Meeting Information**

**Location:** City Hall, 7525 W. Greenfield Ave.

**Date:** Tuesday, October 18

**Time:** 7:00 pm

If you have questions, please contact the Planning & Zoning office at <u>planning@westalliswi.gov</u>, or by calling Steve Schaer at (414) 302-8466 or Zac Roder at (414) 302-8465.

Steven J. Schaer, AICP


Manager, Planning & Zoning Office


# **Lincoln Ave Corridor Rezonings**

11601 W Lincoln Ave - 2606-10 S 117 St	Map ID	Address	Taxkey	Existing Zoning	
2005-105 T17 ST 2 9333 W Lincoln Ave 486-0012-001 RA-3, RC C-2 3 2213 S 93 St 479-0775-000 C-2, RB RB 4 2214 S 93 St 479-0802-000 C-2, RB RB 5 2215 S 92 St 479-096-000 C-2, RB RB 6 9121-27 W Lincoln Ave 487-0091-000 C-2, RB C-2 7 9105 W Lincoln Ave 487-0091-000 C-2, RB C-2 8 8733 W Lincoln Ave 487-0011-000 C-2, RB C-2 9 8727 W Lincoln Ave 487-0012-000 C-2, RB C-2 10 8723 W Lincoln Ave 487-0013-000 C-2, RB C-2 11 8717 W Lincoln Ave 487-0013-000 C-2, RB C-2 12 87** W Lincoln Ave 487-0017-001 C-2, RB C-2 13 2319 S 86 St 487-0023-003 C-2, RB RB 14 2317 S 85 St 487-0023-003 C-2, RB RB 15 8516 W Lincoln Ave 478-0493-001 C-2, RB RB 16 2316 S 85 St 487-003-003 C-2, RB RB 17 8416-18 W Lincoln Ave 478-0490-000 C-2, RB RB 18 2237-39 S 84 St 478-0492-000 C-2, RB RB 20 2316 S 84 St 487-0024-000 C-2, RB RB 21 2319-21 S 83 St 488-0352-000 C-2, RB RB 22 2312 S 83 St 488-0352-000 C-2, RB RB 23 2322-24 S 83 St 488-0352-000 C-2, RB RB 24 2321 S 82 St 488-0327-000 C-2, RB RB 25 2318-20 S 82 St 488-0345-000 C-2, RB RB 26 2317 S 81 St 488-0344-001 C-2, RB RB 27 2234 S 81 St 488-034-000 C-2, RB RB 28 2316 S 81 St 488-034-000 C-2, RB RB 29 2237 S 80 St 488-034-000 C-2, RB RB 20 2316 S 84 St 488-034-000 C-2, RB RB 21 2319-21 S 83 St 488-034-000 C-2, RB RB 24 2321 S 82 St 488-0327-000 C-2, RB RB 25 2318-20 S 82 St 488-0327-000 C-2, RB RB 26 2317 S 81 St 488-034-000 C-2, RB RB 27 2234 S 81 St 488-034-000 C-2, RB RB 28 236 S 81 St 488-034-000 C-2, RB RB 29 2237 S 80 St 477-0614-000 C-2, RB RB 30 2232 S 80 St 477-0636-000 C-2, RB RB 31 2240 S 80 St 477-0595-000 C-2, RB RB 32 2233 S 79 St 477-0556-000 C-2, RB RB 33 2240 S 78 St 477-0556-000 C-2, RB RB 34 2241 S 78 St 477-0556-000 C-2, RB RB 35 2236 S 76 St 477-0550-001 C-2, RB RB 36 2240 S 78 ST 477-0550-001 C-2, RB RB 37 7726 W Lincoln Ave 477-0550-000 C-2, RB RB 38 7718 W Lincoln Ave 477-0550-000 C-2, RB RB 39 2233-35 S 77 St 477-0550-000 C-2, RB RB 31 2240 S 78 St 477-0550-000 C-2, RB RB 31 2240 S 76 St 477-0550-000 C-2, RB RB 31 2255-57 S 76 St 477-0560-000 C-2, RB RB 34 2255-57 S 76 St	1	11601 W Lincoln Ave -	183 0000 003		PC
3	ı	2606-10 S 117 St	403-9999-002	NA-1, NA-3, NO	NO
4         2214 S 93 St         479-0802-000         C-2, RB         RB           5         2215 S 92 St         479-0796-000         C-2, RB         C-2           6         9121-27 W Lincoln Ave         487-0091-000         C-2, RB         C-2           7         9105 W Lincoln Ave         487-0011-000         C-2, RB         C-2           8         8733 W Lincoln Ave         487-0012-000         C-2, RB         C-2           9         8727 W Lincoln Ave         487-0013-000         C-2, RB         C-2           10         8723 W Lincoln Ave         487-0013-000         C-2, RB         C-2           11         8717 W Lincoln Ave         487-0014-000         C-2, RB         C-2           12         87** W Lincoln Ave         487-0023-003         C-2, RB         C-2           13         2319 S 86 St         487-0028-001         C-2, RB         RB           14         2317 S 85 St         487-0028-001         C-2, RB         RB           15         8516 W Lincoln Ave         478-0493-001         C-2, RB         RB           17         8416-18 W Lincoln Ave         478-0492-000         C-2, RB         RB           17         8416-18 W Lincoln Ave         478-0492-000		9333 W Lincoln Ave	486-0012-001	RA-3, RC	C-2
5         2215 S 92 St         479-0796-000         C-2, RB         RB           6         9121-27 W Lincoln Ave         487-0091-000         C-2, RB         C-2           7         9105 W Lincoln Ave         487-0010-000         C-2, RB         C-2           8         8733 W Lincoln Ave         487-0011-000         C-2, RB         C-2           9         8727 W Lincoln Ave         487-0013-000         C-2, RB         C-2           10         8723 W Lincoln Ave         487-0014-000         C-2, RB         C-2           11         8717 W Lincoln Ave         487-0014-000         C-2, RB         C-2           12         87** W Lincoln Ave         487-0023-003         C-2, RB         C-2           13         2319 S 86 St         487-0028-001         C-2, RB         RB           14         2317 S 85 St         487-0028-001         C-2, RB         RB           15         8516 W Lincoln Ave         478-0493-001         C-2, RB         RC           16         2316 S 85 St         487-0003-003         C-2, RB         RB           17         8416-18 W Lincoln Ave         478-0490-000         C-2, RB         C-2           18         22315 S 84 St         487-0001-000         C-2, RB	3	2213 S 93 St	479-0775-000	C-2, RB	RB
6 9121-27 W Lincoln Ave 487-0091-000 C-2, RB C-2 7 9105 W Lincoln Ave 487-0088-001 C-2, RB C-2 8 8733 W Lincoln Ave 487-0011-000 C-2, RB C-2 9 8727 W Lincoln Ave 487-0012-000 C-2, RB C-2 10 8723 W Lincoln Ave 487-0013-000 C-2, RB C-2 11 8717 W Lincoln Ave 487-0013-000 C-2, RB C-2 12 87** W Lincoln Ave 487-0017-001 C-2, RB C-2 13 2319 S 86 St 487-0023-003 C-2, RB RB 14 2317 S 85 St 487-0023-003 C-2, RB RB 15 8516 W Lincoln Ave 478-0493-001 C-2, RB RB 16 2316 S 85 St 487-003-003 C-2, RB RB 17 8416-18 W Lincoln Ave 478-0493-001 C-2, RB RB 17 8416-18 W Lincoln Ave 478-0490-000 C-2, RB RB 18 2237-39 S 84 St 478-0492-000 C-2, RB RB 20 2316 S 84 St 488-0373-001 C-2, RB RB 21 2319-21 S 83 St 488-0345-000 C-2, RB RB 22 2312 S 83 St 488-0345-000 C-2, RB RB 23 2322-24 S 83 St 488-0345-000 C-2, RB RB 24 2321 S 82 St 488-0344-001 C-2, RB RB 25 2318-20 S 82 St 488-0344-001 C-2, RB RB 26 2317 S 81 St 488-0241-000 C-2, RB RB 27 2234 S 81 St 488-0261-000 C-2, RB RB 28 2316 S 81 St 488-0261-000 C-2, RB RB 29 2237 S 80 St 477-0614-000 C-2, RB RB 29 2237 S 80 St 477-0636-000 C-2, RB RB 30 2323 S 80 St 477-0836-000 C-2, RB RB 31 2240 S 80 St 477-0836-000 C-2, RB RB 32 2233 S 79 St 477-0595-000 C-2, RB RB 33 2240 S 79 St 477-0595-000 C-2, RB RB 34 2241 S 78 St 477-0595-000 C-2, RB RB 35 2236 S 78 St 477-0595-000 C-2, RB RB 36 2240 S 79 St 477-0595-000 C-2, RB RB 37 7726 W Lincoln Ave 477-0554-000 C-2, RB RB 38 7718 W Lincoln Ave 477-0554-000 C-2, RB RB 39 2233 S S 77 St 477-0554-000 C-2, RB RB 40 2315 S 75 St 477-0540-000 C-2, RB RB 41 2232 S 77 St 477-0540-000 C-2, RB RB 42 2316 S 77 St 488-0025-000 C-2, RB RB 43 2255-57 S 76 St 477-0600-000 C-2, RB RB 44 2315 S 76 St 477-0600-000 C-2, RB RB 45 2256 S 76 St 477-0600-000 C-2, RB RB 46 2315 S 76 St 477-0600-000 C-2, RB RB 47 2236 S 77 St 477-0600-000 C-2, RB RB 48 2255-57 S 76 St 477-0600-000 C-2, RB RB 48 2255-57 S 76 St 477-0600-000 C-2, RB RB		2214 S 93 St	479-0802-000	C-2, RB	RB
7 9105 W Lincoln Ave 487-0088-001 C-2, RB C-2 8 8733 W Lincoln Ave 487-0011-000 C-2, RB C-2 9 8727 W Lincoln Ave 487-0013-000 C-2, RB C-2 10 8723 W Lincoln Ave 487-0013-000 C-2, RB C-2 11 8717 W Lincoln Ave 487-0013-000 C-2, RB C-2 12 87** W Lincoln Ave 487-0014-000 C-2, RB C-2 13 2319 S 86 St 487-0023-003 C-2, RB RB 14 2317 S 85 St 487-0028-001 C-2, RB RB 15 8516 W Lincoln Ave 478-0493-001 C-2, RB RB 16 2316 S 85 St 487-00208-001 C-2, RB RB 17 8416-18 W Lincoln Ave 478-0490-000 C-2, RB RB 18 2237-39 S 84 St 487-0004-001 C-2, RB RB 19 2315 S 84 St 487-0004-001 C-2, RB RB 20 2316 S 84 St 488-0373-001 C-2, RB RB 21 2319-21 S 83 St 488-0352-000 C-2, RB RB 22 2312 S 83 St 488-0352-000 C-2, RB RB 23 2322-24 S 83 St 488-0344-001 C-2, RB RB 24 2321 S 82 St 488-0344-001 C-2, RB RB 25 2318-20 S 82 St 488-0344-001 C-2, RB RB 26 2317 S 81 St 488-0344-001 C-2, RB RB 27 2234 S 81 St 488-0344-001 C-2, RB RB 28 23 2322-24 S 83 St 488-03404-001 C-2, RB RB 29 2312 S 82 St 488-0342-000 C-2, RB RB 20 2316 S 82 St 488-03404-001 C-2, RB RB 21 2319-21 S 83 St 488-0240-001 C-2, RB RB 22 2312 S 83 St 488-0344-001 C-2, RB RB 23 2322-24 S 83 St 488-0344-001 C-2, RB RB 24 2321 S 82 St 488-0344-001 C-2, RB RB 25 2318-20 S 82 St 488-0240-001 C-2, RB RB 26 2317 S 81 St 488-0240-001 C-2, RB RB 27 2234 S 81 St 488-0240-000 C-2, RB RB 28 2316 S 81 St 488-0240-000 C-2, RB RB 30 2323 S 80 St 477-0614-000 C-2, RB RB 31 2240 S 80 St 477-0595-000 C-2, RB RB 32 2233 S 80 St 477-0595-000 C-2, RB RB 33 2240 S 79 St 477-0595-000 C-2, RB RB 34 2241 S 78 St 477-0557-000 C-2, RB RB 35 2236 S 78 St 477-0557-000 C-2, RB RB 36 2240 S 78 ST 477-0556-000 C-2, RB RB 37 7726 W Lincoln Ave 477-0553-000 C-2, RB RB 38 7718 W Lincoln Ave 477-0550-000 C-2, RB RB 39 2233 S 80 St 477-0550-000 C-2, RB RB 40 2315 S 76 St 476-0660-000 C-2, RB RB 41 2232 S 77 St 488-0025-000 C-2, RB RB 42 2316 S 77 St 488-0025-000 C-2, RB RB 43 2255-57 S 76 St 476-0660-000 C-2, RB RB 44 2315 S 76 St 476-0660-000 C-2, RB RB	5	2215 S 92 St	479-0796-000	C-2, RB	RB
8 8733 W Lincoln Ave 487-0011-000 C-2, RB C-2 9 8727 W Lincoln Ave 487-0012-000 C-2, RB C-2 10 8723 W Lincoln Ave 487-0013-000 C-2, RB C-2 11 8717 W Lincoln Ave 487-0014-000 C-2, RB C-2 12 87** W Lincoln Ave 487-0014-001 C-2, RB C-2 13 2319 S 86 St 487-0028-003 C-2, RB RB 14 2317 S 85 St 487-0028-001 C-2, RB RB 15 8516 W Lincoln Ave 478-0493-001 C-2, RB RB 16 2316 S 85 St 487-0028-001 C-2, RB RB 17 8416-18 W Lincoln Ave 478-0493-001 C-2, RB RB 18 2237-39 S 84 St 487-0003-003 C-2, RB RB 19 2315 S 84 St 487-0004-000 C-2, RB C-2 19 2315 S 84 St 488-0492-000 C-2, RB RB 20 2316 S 84 St 488-0345-000 C-2, RB RB 21 2319-21 S 83 St 488-0345-000 C-2, RB RB 22 2312 S 83 St 488-0344-001 C-2, RB RB 23 2322-24 S 83 St 488-0344-001 C-2, RB RB 24 2321 S 82 St 488-0342-000 C-2, RB RB 25 2318-20 S 82 St 488-0342-000 C-2, RB RB 26 2317 S 81 St 488-0261-000 C-2, RB RB 27 2234 S 81 St 488-0261-000 C-2, RB RB 28 23 18 S 81 St 488-0261-000 C-2, RB RB 29 2237 S 80 St 477-0614-000 C-2, RB RB 30 2323 S 80 St 477-0614-000 C-2, RB RB 31 2240 S 80 St 477-0614-000 C-2, RB RB 32 2233 S 80 St 477-0614-000 C-2, RB RB 33 2220 S 82 St 488-0261-000 C-2, RB RB 34 2240 S 79 St 477-0595-000 C-2, RB RB 35 2233 S 79 St 477-0595-000 C-2, RB RB 36 2240 S 78 ST 477-0576-000 C-2, RB RB 37 7726 W Lincoln Ave 477-0556-000 C-2, RB RB 38 7718 W Lincoln Ave 477-0556-000 C-2, RB RB 39 2233-3 S 87 St 477-0556-000 C-2, RB RB 40 2317 S 77 St 488-0025-000 C-2, RB RB 41 2232 S 77 St 477-0550-000 C-2, RB RB 42 2231 S 77 St 488-0025-000 C-2, RB RB 43 2255-57 S 76 St 477-0550-000 C-2, RB RB 44 2315 S 76 St 477-0550-000 C-2, RB RB 45 2256 S 76 St 477-0560-000 C-2, RB RB 46 2255-57 S 76 St 477-0550-000 C-2, RB RB 47 2236 S 77 St 477-0550-000 C-2, RB RB 48 2255-57 S 76 St 477-0560-000 C-2, RB RB 48 2255-57 S 76 St 477-0560-000 C-2, RB RB 48 2255-57 S 76 St 477-0560-000 C-2, RB RB 49 2255-57 S 76 St 477-0560-000 C-2, RB RB 40 2316 S 77 St 488-0025-000 C-2, RB RB 41 2232 S 77 St 477-0560-000 C-2, RB RB 42 2316 S 77 St 488-0025-000 C-2, RB RB 43 2255-57 S 76 St 477-0560-000	6	9121-27 W Lincoln Ave	487-0091-000	C-2, RB	C-2
9 8727 W Lincoln Ave 487-0012-000 C-2, RB C-2 10 8723 W Lincoln Ave 487-0013-000 C-2, RB C-2 11 8717 W Lincoln Ave 487-0014-000 C-2, RB C-2 12 87** W Lincoln Ave 487-0017-001 C-2, RB C-2 13 2319 S 86 St 487-0023-003 C-2, RB RB 14 2317 S 85 St 487-0023-001 C-2, RB RB 15 8516 W Lincoln Ave 478-0493-001 C-2, RB RB 16 2316 S 85 St 487-0003-003 C-2, RB RB 17 8416-18 W Lincoln Ave 478-0493-001 C-2, RB RB 17 8416-18 W Lincoln Ave 478-0490-000 C-2, RB RB 19 2315 S 84 St 487-0004-001 C-2, RB RB 20 2316 S 84 St 488-0373-001 C-2, RB RB 21 2319-21 S 83 St 488-0352-000 C-2, RB RB 22 2312 S 83 St 488-0352-000 C-2, RB RB 23 2322-24 S 83 St 488-0352-000 C-2, RB RB 24 2321 S 82 St 488-0352-000 C-2, RB RB 25 2318-20 S 82 St 488-0327-000 C-2, RB RB 26 2317 S 81 St 488-0327-000 C-2, RB RB 27 2234 S 81 St 488-0327-000 C-2, RB RB 28 2318-20 S 82 St 488-0242-001 C-2, RB RB 29 2237 S 80 St 488-0242-001 C-2, RB RB 20 2316 S 81 St 488-0242-001 C-2, RB RB 21 2319-21 S 83 St 488-0242-001 C-2, RB RB 22 2312 S 83 St 488-0242-001 C-2, RB RB 23 2322-34 S 81 St 488-0240-000 C-2, RB RB 24 2321 S 81 St 488-0240-000 C-2, RB RB 25 2318-20 S 82 St 488-0240-000 C-2, RB RB 26 2317 S 81 St 488-0261-000 C-2, RB RB 27 2234 S 81 St 488-0261-000 C-2, RB RB 28 2316 S 81 St 488-0261-000 C-2, RB RB 29 2237 S 80 St 477-0610-000 C-2, RB RB 30 2323 S 80 St 477-0610-000 C-2, RB RB 31 2240 S 80 St 477-0690-000 C-2, RB RB 32 2223 S 79 St 477-0690-000 C-2, RB RB 33 2240 S 79 St 477-0590-000 C-2, RB RB 34 2241 S 78 St 477-0590-000 C-2, RB RB 35 2236 S 78 St 477-0590-000 C-2, RB RB 36 2240 S 79 St 477-0590-000 C-2, RB RB 37 7726 W Lincoln Ave 477-0550-000 C-2, RB RB 39 2233-S5 S 77 St 477-0550-000 C-2, RB RB 40 2315 S 76 St 478-0600-000 C-2, RB RB 41 2232 S 77 St 477-0560-000 C-2, RB RB 42 2316 S 77 St 477-0560-000 C-2, RB RB 43 2255-57 S 76 St 477-0600-000 C-2, RB RB 44 2315 S 76 St 478-0600-000 C-2, RB RB 44 2315 S 76 St 478-0600-000 C-2, RB RB 45 2256 S 76 St 476-0600-000 C-2, RB RB	7	9105 W Lincoln Ave	487-0088-001	C-2, RB	C-2
10 8723 W Lincoln Ave 487-0013-000 C-2, RB C-2 11 8717 W Lincoln Ave 487-0014-000 C-2, RB C-2 12 87** W Lincoln Ave 487-0017-001 C-2, RB C-2 13 2319 S 86 St 487-0023-003 C-2, RB RB 14 2317 S 85 St 487-0028-001 C-2, RB RB 15 8516 W Lincoln Ave 478-0493-001 C-2, RB RB 16 2316 S 85 St 487-003-003 C-2, RB RB 17 8416-18 W Lincoln Ave 478-0493-001 C-2, RB RB 17 8416-18 W Lincoln Ave 478-0493-000 C-2, RB C-2 18 2237-39 S 84 St 487-0004-000 C-2, RB RB 20 2316 S 84 St 487-0004-001 C-2, RB RB 21 2319-21 S 83 St 488-0352-000 C-2, RB RB 22 2312 S 83 St 488-0352-000 C-2, RB RB 23 2322-24 S 83 St 488-0345-000 C-2, RB RB 24 2321 S 82 St 488-0345-000 C-2, RB RB 25 2318-20 S 82 St 488-0345-000 C-2, RB RB 26 2317 S 81 St 488-0345-000 C-2, RB RB 27 2234 S 81 St 488-034001 C-2, RB RB 28 2316 S 81 St 488-0242-001 C-2, RB RB 29 2237 S 80 St 488-0242-001 C-2, RB RB 20 2316 S 84 St 488-0345-000 C-2, RB RB 21 2339-21 S 83 St 488-0345-000 C-2, RB RB 22 2318-20 S 82 St 488-0242-001 C-2, RB RB 23 2322-24 S 83 St 488-0242-001 C-2, RB RB 24 2321 S 83 St 488-0240-000 C-2, RB RB 25 2318-20 S 82 St 488-0240-000 C-2, RB RB 26 2317 S 81 St 488-0240-000 C-2, RB RB 27 2234 S 81 St 477-0614-000 C-2, RB RB 28 2316 S 81 St 488-0261-000 C-2, RB RB 30 2323 S 80 St 477-0610-000 C-2, RB RB 31 2240 S 80 St 477-0610-000 C-2, RB RB 32 2233 S 79 St 477-0610-000 C-2, RB RB 33 2240 S 79 St 477-06595-000 C-2, RB RB 34 2241 S 78 St 477-0595-000 C-2, RB RB 35 2236 S 78 St 477-0595-000 C-2, RB RB 36 2240 S 79 St 477-0595-000 C-2, RB RB 37 7726 W Lincoln Ave 477-0556-000 C-2, RB RB 38 7718 W Lincoln Ave 477-0556-000 C-2, RB RB 39 2233-35 S 77 St 477-0556-000 C-2, RB RB 40 2317 S 77 St 488-0026-000 C-2, RB RB 41 2232 S 77 St 477-0550-000 C-2, RB RB 42 2316 S 77 St 477-0550-000 C-2, RB RB 43 2255-57 S 76 St 477-06000 C-2, RB RB 44 2315 S 76 St 478-0660-000 C-2, RB RB 44 2315 S 76 St 478-0660-000 C-2, RB RB 44 2315 S 76 St 478-0660-000 C-2, RB RB 44 2316 S 77 St 488-0026-000 C-2, RB RB 44 2316 S 77 St 488-0026-000 C-2, RB RB	8	8733 W Lincoln Ave	487-0011-000	C-2, RB	C-2
11         8717 W Lincoln Ave         487-0014-000         C-2, RB         C-2           12         87** W Lincoln Ave         487-0017-001         C-2, RB         C-2           13         2319 S 86 St         487-0023-003         C-2, RB         RB           14         2317 S 85 St         487-0028-001         C-2, RB         RB           15         8516 W Lincoln Ave         478-0493-001         C-2, RB         RC           16         2316 S 85 St         487-0003-003         C-2, RB         RB           17         8416-18 W Lincoln Ave         478-0492-000         C-2, RB         C-2           18         2237-39 S 84 St         478-0492-000         C-2, RB         C-2           19         2315 S 84 St         487-0004-001         C-2, RB         RB           20         2316 S 84 St         488-0373-001         C-2, RB         RB           21         2319-21 S 83 St         488-0352-000         C-2, RB         RB           22         2312 S 83 St         488-0345-000         C-2, RB         RB           23         2322-24 S 83 St         488-0327-000         C-2, RB         RB           24         2321 S 82 St         488-0241-001         C-2, RB         RB <td>9</td> <td>8727 W Lincoln Ave</td> <td>487-0012-000</td> <td>C-2, RB</td> <td>C-2</td>	9	8727 W Lincoln Ave	487-0012-000	C-2, RB	C-2
12 87** W Lincoln Ave 487-0017-001 C-2, RB RB RB   13 2319 S 86 St 487-0023-003 C-2, RB RB   14 2317 S 85 St 487-0028-001 C-2, RB RB   15 8516 W Lincoln Ave 478-0493-001 C-2, RB RB   16 2316 S 85 St 487-0003-003 C-2, RB RB   17 8416-18 W Lincoln Ave 478-0490-000 C-2, RB C-2   18 2237-39 S 84 St 478-0492-000 C-2, RB C-2   19 2315 S 84 St 487-0004-001 C-2, RB RB   20 2316 S 84 St 487-0004-001 C-2, RB RB   20 2316 S 84 St 488-0373-001 C-2, RB RB   21 2319-21 S 83 St 488-0352-000 C-2, RB RB   22 2312 S 83 St 488-0345-000 C-2, RB RB   23 2322-24 S 83 St 488-0344-001 C-2, RB RB   24 2321 S 82 St 488-0344-001 C-2, RB RB   25 2318-20 S 82 St 488-0242-001 C-2, RB RB   26 2317 S 81 St 488-0242-001 C-2, RB RB   27 2234 S 81 St 488-0261-000 C-2, RB RB   28 2316 S 81 St 488-0261-000 C-2, RB RB   29 2237 S 80 St 477-0614-000 C-2, RB RB   29 2237 S 80 St 477-0614-000 C-2, RB RB   30 2323 S 80 St 477-0595-000 C-2, RB RB   31 2240 S 80 St 477-0595-000 C-2, RB RB   32 2233 S 79 St 477-0595-000 C-2, RB RB   33 2240 S 79 St 477-0576-000 C-2, RB RB   34 2241 S 78 St 477-0576-000 C-2, RB RB   35 2236 S 78 St 477-0579-001 C-2, RB RB   36 2240 S 78 ST 477-0576-000 C-2, RB RB   37 7726 W Lincoln Ave 477-0554-000 C-2, RB RB   38 7718 W Lincoln Ave 477-0553-000 C-2, RB RB   39 2233-35 S 77 St 477-0550-000 C-2, RB RB   40 22315 S 77 St 488-0025-000 C-2, RB RB   41 2232 S 77 St 488-0025-000 C-2, RB RB   42 2316 S 78 St 477-0550-001 C-2, RB RB   43 2255-57 S 76 St 477-0550-000 C-2, RB RB   44 2316 S 77 St 488-0025-000 C-2, RB RB   45 2256 S 76 St 476-0660-000 C-2, RB RB   46 2256 S 76 St 476-0660-000 C-2, RB RB   47 2256 S 76 St 476-0660-000 C-2, RB RB   48 2256 S 76 St 476-0660-000 C-2, RB RB   48 2256 S 76 St 476-0660-000 C-2, RB RB   48 2255-57 S 76 St 477-05000 C-2, RB RB   48 2255-57 S 76 St 477-05000 C-2, RB RB   48 2255-57 S 76 St 477-0560-000 C-2, RB RB   48 2255-57 S 76 St 477-0560-000 C-2, RB RB   48 2255-57 S 76 St 477-0560-000 C-2, RB RB   49 2255-57 S 76 St 477-0500-000 C-2, RB RB   40 2256 S 76 St 476-0660-000 C-2, RB RB   41	10	8723 W Lincoln Ave	487-0013-000	C-2, RB	C-2
13	11	8717 W Lincoln Ave	487-0014-000	C-2, RB	C-2
14       2317 S 85 St       487-0028-001       C-2, RB       RB         15       8516 W Lincoln Ave       478-0493-001       C-2, RB       RC         16       2316 S 85 St       487-0003-003       C-2, RB       RB         17       8416-18 W Lincoln Ave       478-0490-000       C-2, RB       C-2         18       2237-39 S 84 St       478-0492-000       C-2, RB       C-2         19       2315 S 84 St       487-0004-001       C-2, RB       RB         20       2316 S 84 St       488-0352-000       C-2, RB       RB         21       2319-21 S 83 St       488-0345-000       C-2, RB       RB         22       2312 S 83 St       488-0345-000       C-2, RB       RB         23       2322-24 S 83 St       488-0344-001       C-2, RB       RB         24       2321 S 82 St       488-0327-000       C-2, RB       RB         25       2318-20 S 82 St       488-0261-000       C-2, RB       RB         26       2317 S 81 St       488-0261-000       C-2, RB       RB         27       2234 S 81 St       477-0614-000       C-2, RB       RB         28       2316 S 81 St       488-0218-000       C-2, RB       RB     <	12	87** W Lincoln Ave	487-0017-001	C-2, RB	C-2
15         8516 W Lincoln Ave         478-0493-001         C-2, RB         RB           16         2316 S 85 St         487-0003-003         C-2, RB         RB           17         8416-18 W Lincoln Ave         478-0490-000         C-2, RB         C-2           18         2237-39 S 84 St         478-0492-000         C-2, RB         C-2           19         2315 S 84 St         487-0004-001         C-2, RB         RB           20         2316 S 84 St         488-0373-001         C-2, RB         RB           21         2319-21 S 83 St         488-0352-000         C-2, RB         RB           21         2319-21 S 83 St         488-0345-000         C-2, RB         RB           23         2322-24 S 83 St         488-0344-001         C-2, RB         RB           23         2322-24 S 83 St         488-0344-001         C-2, RB         RB           24         2321 S 82 St         488-0341-000         C-2, RB         RB           25         2318-20 S 82 St         488-0241-000         C-2, RB         RB           26         2317 S 81 St         477-0614-000         C-2, RB         RB           27         2234 S 80 St         477-05900         C-2, RB         RB </td <td>13</td> <td>2319 S 86 St</td> <td>487-0023-003</td> <td>C-2, RB</td> <td>RB</td>	13	2319 S 86 St	487-0023-003	C-2, RB	RB
16       2316 S 85 St       487-0003-003       C-2, RB       RB         17       8416-18 W Lincoln Ave       478-0490-000       C-2, RB       C-2         18       2237-39 S 84 St       478-0492-000       C-2, RB       C-2         19       2315 S 84 St       487-0004-001       C-2, RB       RB         20       2316 S 84 St       488-0373-001       C-2, RB       RB         21       2319-21 S 83 St       488-0352-000       C-2, RB       RB         22       2312 S 83 St       488-0345-000       C-2, RB       RB         23       2322-24 S 83 St       488-0344-001       C-2, RB       RB         24       2321 S 82 St       488-0344-001       C-2, RB       RB         25       2318-20 S 82 St       488-0242-001       C-2, RB       RB         26       2317 S 81 St       488-0218-000       C-2, RB       RB         27       2234 S 81 St       488-0218-000       C-2, RB       RB         28       2316 S 81 St       477-0614-000       C-2, RB       RB         30       2323 S 80 St       477-0595-000       C-2, RB       RB         31       2240 S 79 St       477-0599-001       C-2, RB       RB	14	2317 S 85 St	487-0028-001	C-2, RB	RB
17       8416-18 W Lincoln Ave       478-0490-000       C-2, RB       C-2         18       2237-39 S 84 St       478-0492-000       C-2, RB       C-2         19       2315 S 84 St       487-0004-001       C-2, RB       RB         20       2316 S 84 St       488-0373-001       C-2, RB       RB         21       2319-21 S 83 St       488-0352-000       C-2, RB       RB         22       2312 S 83 St       488-0345-000       C-2, RB       RB         23       2322-24 S 83 St       488-0345-000       C-2, RB       RB         24       2321 S 82 St       488-0327-000       C-2, RB       RB         25       2318-20 S 82 St       488-0221-000       C-2, RB       RB         26       2317 S 81 St       488-0221-000       C-2, RB       RB         27       2234 S 81 St       477-0614-000       C-2, RB       RB         28       2316 S 81 St       477-0510-000       C-2, RB       RB         30       2323 S 80 St       477-0595-000       C-2, RB       RB         31       2240 S 80 St       477-0595-000       C-2, RB       RB         32       2233 S 79 St       477-0570-000       C-2, RB       RB	15	8516 W Lincoln Ave	478-0493-001	C-2, RB	RC
18       2237-39 S 84 St       478-0492-000       C-2, RB       C-2         19       2315 S 84 St       487-0004-001       C-2, RB       RB         20       2316 S 84 St       488-0373-001       C-2, RB       RB         21       2319-21 S 83 St       488-0352-000       C-2, RB       RB         22       2312 S 83 St       488-0345-000       C-2, RB       RB         23       2322-24 S 83 St       488-0344-001       C-2, RB       RB         24       2321 S 82 St       488-0327-000       C-2, RB       RB         25       2318-20 S 82 St       488-0327-000       C-2, RB       RB         26       2317 S 81 St       488-0242-001       C-2, RB       RB         27       2234 S 81 St       488-0261-000       C-2, RB       RB         28       2316 S 81 St       488-0218-000       C-2, RB       RB         29       2237 S 80 St       477-0614-000       C-2, RB       RB         30       2323 S 80 St       477-0595-000       C-2, RB       RB         31       2240 S 80 St       477-0595-000       C-2, RB       RB         32       2233 S 79 St       477-0579-001       C-2, RB       RB	16	2316 S 85 St	487-0003-003	C-2, RB	RB
18       2237-39 S 84 St       478-0492-000       C-2, RB       C-2         19       2315 S 84 St       487-0004-001       C-2, RB       RB         20       2316 S 84 St       488-0373-001       C-2, RB       RB         21       2319-21 S 83 St       488-0352-000       C-2, RB       RB         22       2312 S 83 St       488-0345-000       C-2, RB       RB         23       2322-24 S 83 St       488-0347-000       C-2, RB       RB         24       2321 S 82 St       488-0327-000       C-2, RB       RB         25       2318-20 S 82 St       488-0242-001       C-2, RB       RB         26       2317 S 81 St       488-0261-000       C-2, RB       RB         27       2234 S 81 St       488-0218-000       C-2, RB       RB         28       2316 S 81 St       488-0218-000       C-2, RB       RB         29       2237 S 80 St       477-0610-000       C-2, RB       RB         30       2323 S 80 St       477-0595-000       C-2, RB       RB         31       2240 S 80 St       477-0595-000       C-2, RB       RB         32       2233 S 79 St       477-0576-000       C-2, RB       RB	17	8416-18 W Lincoln Ave	478-0490-000	C-2, RB	C-2
20	18	2237-39 S 84 St	478-0492-000		C-2
21	19	2315 S 84 St	487-0004-001	C-2, RB	RB
22       2312 S 83 St       488-0345-000       C-2, RB       RB         23       2322-24 S 83 St       488-0344-001       C-2, RB       RB         24       2321 S 82 St       488-0327-000       C-2, RB       RB         25       2318-20 S 82 St       488-0242-001       C-2, RB       RB         26       2317 S 81 St       488-0242-000       C-2, RB       RB         27       2234 S 81 St       477-0614-000       C-2, RB       RB         28       2316 S 81 St       488-0218-000       C-2, RB       RB         29       2237 S 80 St       477-0610-000       C-2, RB       RB         30       2323 S 80 St       477-0836-000       C-2, RB       RB         31       2240 S 80 St       477-0595-000       C-2, RB       RB         32       2233 S 79 St       477-0591-000       C-2, RB       RB         33       2240 S 79 St       477-0579-001       C-2, RB       RB         34       2241 S 78 St       477-0576-000       C-2, RB       RB         35       2236 S 78 St       477-0557-000       C-2, RB       RB         36       2240 S 78 ST       477-0550-001       C-2, RB       RB <td< td=""><td>20</td><td>2316 S 84 St</td><td>488-0373-001</td><td>C-2, RB</td><td>RB</td></td<>	20	2316 S 84 St	488-0373-001	C-2, RB	RB
23       2322-24 S 83 St       488-0344-001       C-2, RB       RB         24       2321 S 82 St       488-0327-000       C-2, RB       RB         25       2318-20 S 82 St       488-0242-001       C-2, RB       RB         26       2317 S 81 St       488-0261-000       C-2, RB       RB         27       2234 S 81 St       477-0614-000       C-2, RB       RB         28       2316 S 81 St       488-0218-000       C-2, RB       RB         29       2237 S 80 St       477-0610-000       C-2, RB       RB         30       2323 S 80 St       477-0595-000       C-2, RB       RB         31       2240 S 80 St       477-0595-000       C-2, RB       RB         32       2233 S 79 St       477-0591-000       C-2, RB       RB         33       2240 S 79 St       477-0579-001       C-2, RB       RB         34       2241 S 78 St       477-0576-000       C-2, RB       RB         35       2236 S 78 St       477-0556-000       C-2, RB       RB         36       2240 S 77 St       477-0550-001       C-2, RB       RB         37       7726 W Lincoln Ave       477-0550-001       C-2, RB       RB	21	2319-21 S 83 St	488-0352-000	C-2, RB	RB
24       2321 S 82 St       488-0327-000       C-2, RB       RB         25       2318-20 S 82 St       488-0242-001       C-2, RB       RB         26       2317 S 81 St       488-0261-000       C-2, RB       RB         27       2234 S 81 St       477-0614-000       C-2, RB       RB         28       2316 S 81 St       488-0218-000       C-2, RB       RB         29       2237 S 80 St       477-0610-000       C-2, RB       RB         30       2323 S 80 St       477-0595-000       C-2, RB       RB         31       2240 S 80 St       477-0595-000       C-2, RB       RB         32       2233 S 79 St       477-0591-000       C-2, RB       RB         33       2240 S 79 St       477-0576-000       C-2, RB       RB         34       2241 S 78 St       477-0576-000       C-2, RB       RB         35       2236 S 78 St       477-0556-000       C-2, RB       RB         36       2240 S 78 ST       477-0554-000       C-2, RB       RB         37       7726 W Lincoln Ave       477-0550-001       C-2, RB       RB         39       2233-35 S 77 St       477-0550-001       C-2, RB       RB	22	2312 S 83 St	488-0345-000	C-2, RB	RB
25       2318-20 S 82 St       488-0242-001       C-2, RB       RB         26       2317 S 81 St       488-0261-000       C-2, RB       RB         27       2234 S 81 St       477-0614-000       C-2, RB       RB         28       2316 S 81 St       488-0218-000       C-2, RB       RB         29       2237 S 80 St       477-0610-000       C-2, RB       RB         30       2323 S 80 St       477-0836-000       C-2, RB       RB         31       2240 S 80 St       477-0595-000       C-2, RB       RB         32       2233 S 79 St       477-0591-000       C-2, RB       RB         33       2240 S 79 St       477-0579-001       C-2, RB       RB         34       2241 S 78 St       477-0576-000       C-2, RB       RB         35       2236 S 78 St       477-0557-000       C-2, RB       RB         36       2240 S 78 ST       477-0554-000       C-2, RB       RB         37       7726 W Lincoln Ave       477-0553-000       C-2, RB       RB         39       2233-35 S 77 St       477-0550-001       C-2, RB       RB         40       2317 S 77 St       488-0046-000       C-2, RB       RB	23	2322-24 S 83 St	488-0344-001	C-2, RB	RB
26       2317 S 81 St       488-0261-000       C-2, RB       RB         27       2234 S 81 St       477-0614-000       C-2, RB       RB         28       2316 S 81 St       488-0218-000       C-2, RB       RB         29       2237 S 80 St       477-0610-000       C-2, RB       RB         30       2323 S 80 St       477-0836-000       C-2, RB       RB         31       2240 S 80 St       477-0595-000       C-2, RB       RB         32       2233 S 79 St       477-0591-000       C-2, RB       RB         33       2240 S 79 St       477-0579-001       C-2, RB       RB         34       2241 S 78 St       477-0576-000       C-2, RB       RB         35       2236 S 78 St       477-0557-000       C-2, RB       RB         36       2240 S 78 ST       477-0556-000       C-2, RB       RB         37       7726 W Lincoln Ave       477-0554-000       C-2, RB       RB         38       7718 W Lincoln Ave       477-0550-001       C-2, RB       RB         40       2317 S 77 St       488-0046-000       C-2, RB       RB         41       2232 S 77 St       477-0540-000       C-2, RB       RB	24	2321 S 82 St	488-0327-000	C-2, RB	RB
27       2234 S 81 St       477-0614-000       C-2, RB       RB         28       2316 S 81 St       488-0218-000       C-2, RB       RB         29       2237 S 80 St       477-0610-000       C-2, RB       RB         30       2323 S 80 St       477-0836-000       C-2, RB       RB         31       2240 S 80 St       477-0595-000       C-2, RB       RB         32       2233 S 79 St       477-0591-000       C-2, RB       RB         33       2240 S 79 St       477-0579-001       C-2, RB       RB         34       2241 S 78 St       477-0576-000       C-2, RB       RB         35       2236 S 78 St       477-0557-000       C-2, RB       RB         36       2240 S 78 ST       477-0556-000       C-2, RB       RB         37       7726 W Lincoln Ave       477-0554-000       C-2, RB       RB         38       7718 W Lincoln Ave       477-0550-001       C-2, RB       RB         40       2317 S 77 St       488-0046-000       C-2, RB       RB         41       2232 S 77 St       477-0540-000       C-2, RB       RB         42       2316 S 77 St       488-0025-000       C-2, RB       RB	25	2318-20 S 82 St	488-0242-001	C-2, RB	RB
28       2316 S 81 St       488-0218-000       C-2, RB       RB         29       2237 S 80 St       477-0610-000       C-2, RB       RB         30       2323 S 80 St       477-0836-000       C-2, RB       RB         31       2240 S 80 St       477-0595-000       C-2, RB       RB         32       2233 S 79 St       477-0591-000       C-2, RB       RB         33       2240 S 79 St       477-0579-001       C-2, RB       RB         34       2241 S 78 St       477-0576-000       C-2, RB       RB         35       2236 S 78 St       477-0557-000       C-2, RB       RB         36       2240 S 78 ST       477-0556-000       C-2, RB       RB         37       7726 W Lincoln Ave       477-0554-000       C-2, RB       RB         38       7718 W Lincoln Ave       477-0553-000       C-2, RB       RB         39       2233-35 S 77 St       477-0550-001       C-2, RB       RB         40       2317 S 77 St       488-0046-000       C-2, RB       RB         41       2232 S 77 St       477-0540-000       C-2, RB       RB         42       2316 S 77 St       488-0025-000       C-2, RB       RB	26	2317 S 81 St	488-0261-000	C-2, RB	RB
29       2237 S 80 St       477-0610-000       C-2, RB       RB         30       2323 S 80 St       477-0836-000       C-2, RB       RB         31       2240 S 80 St       477-0595-000       C-2, RB       RB         32       2233 S 79 St       477-0591-000       C-2, RB       RB         33       2240 S 79 St       477-0579-001       C-2, RB       RB         34       2241 S 78 St       477-0576-000       C-2, RB       RB         35       2236 S 78 St       477-0557-000       C-2, RB       RB         36       2240 S 78 ST       477-0556-000       C-2, RB       RB         37       7726 W Lincoln Ave       477-0554-000       C-2, RB       RB         38       7718 W Lincoln Ave       477-0550-001       C-2, RB       RB         40       2317 S 77 St       488-0046-000       C-2, RB       RB         41       2232 S 77 St       477-0540-000       C-2, RB       RB         42       2316 S 77 St       488-0025-000       C-2, RB       RB         43       2255-57 S 76 St       477-0820-000       C-2, RB       RB         44       2315 S 76 St       476-0660-000       C-2, RB       RB <td>27</td> <td>2234 S 81 St</td> <td>477-0614-000</td> <td>C-2, RB</td> <td>RB</td>	27	2234 S 81 St	477-0614-000	C-2, RB	RB
30	28	2316 S 81 St	488-0218-000	C-2, RB	RB
31       2240 S 80 St       477-0595-000       C-2, RB       RB         32       2233 S 79 St       477-0591-000       C-2, RB       RB         33       2240 S 79 St       477-0579-001       C-2, RB       RB         34       2241 S 78 St       477-0576-000       C-2, RB       RB         35       2236 S 78 St       477-0557-000       C-2, RB       RB         36       2240 S 78 ST       477-0556-000       C-2, RB       RB         37       7726 W Lincoln Ave       477-0554-000       C-2, RB       RB         38       7718 W Lincoln Ave       477-0553-000       C-2, RB       RB         39       2233-35 S 77 St       477-0550-001       C-2, RB       RB         40       2317 S 77 St       488-0046-000       C-2, RB       RB         41       2232 S 77 St       477-0540-000       C-2, RB       RB         42       2316 S 77 St       488-0025-000       C-2, RB       RB         43       2255-57 S 76 St       477-0820-000       C-2, RB       RB         44       2315 S 76 St       488-0002-003       C-2, RB       RB         45       2256 S 76 St       476-0660-000       C-2, RB       RB <td>29</td> <td>2237 S 80 St</td> <td>477-0610-000</td> <td>C-2, RB</td> <td>RB</td>	29	2237 S 80 St	477-0610-000	C-2, RB	RB
32       2233 S 79 St       477-0591-000       C-2, RB       RB         33       2240 S 79 St       477-0579-001       C-2, RB       RB         34       2241 S 78 St       477-0576-000       C-2, RB       RB         35       2236 S 78 St       477-0557-000       C-2, RB       RB         36       2240 S 78 ST       477-0556-000       C-2, RB       RB         37       7726 W Lincoln Ave       477-0554-000       C-2, RB       RB         38       7718 W Lincoln Ave       477-0553-000       C-2, RB       RB         39       2233-35 S 77 St       477-0550-001       C-2, RB       RB         40       2317 S 77 St       488-0046-000       C-2, RB       RB         41       2232 S 77 St       477-0540-000       C-2, RB       RB         42       2316 S 77 St       488-0025-000       C-2, RB       RB         43       2255-57 S 76 St       477-0820-000       C-2, RB       RB         44       2315 S 76 St       488-0002-003       C-2, RB       RB         45       2256 S 76 St       476-0660-000       C-2, RB       RB	30	2323 S 80 St	477-0836-000	C-2, RB	RB
33	31	2240 S 80 St	477-0595-000	C-2, RB	RB
34       2241 S 78 St       477-0576-000       C-2, RB       RB         35       2236 S 78 St       477-0557-000       C-2, RB       RB         36       2240 S 78 ST       477-0556-000       C-2, RB       RB         37       7726 W Lincoln Ave       477-0554-000       C-2, RB       RB         38       7718 W Lincoln Ave       477-0553-000       C-2, RB       RB         39       2233-35 S 77 St       477-0550-001       C-2, RB       RB         40       2317 S 77 St       488-0046-000       C-2, RB       RB         41       2232 S 77 St       477-0540-000       C-2, RB       RB         42       2316 S 77 St       488-0025-000       C-2, RB       RB         43       2255-57 S 76 St       477-0820-000       C-2, RB       RB         44       2315 S 76 St       488-0002-003       C-2, RB       RB         44       2315 S 76 St       476-0660-000       C-2, RB       RB	32	2233 S 79 St	477-0591-000	C-2, RB	RB
35       2236 S 78 St       477-0557-000       C-2, RB       RB         36       2240 S 78 ST       477-0556-000       C-2, RB       RB         37       7726 W Lincoln Ave       477-0554-000       C-2, RB       RB         38       7718 W Lincoln Ave       477-0553-000       C-2, RB       RB         39       2233-35 S 77 St       477-0550-001       C-2, RB       RB         40       2317 S 77 St       488-0046-000       C-2, RB       RB         41       2232 S 77 St       477-0540-000       C-2, RB       RB         42       2316 S 77 St       488-0025-000       C-2, RB       RB         43       2255-57 S 76 St       477-0820-000       C-2, RB       RB         44       2315 S 76 St       488-0002-003       C-2, RB       C-2         45       2256 S 76 St       476-0660-000       C-2, RB       RB	33	2240 S 79 St	477-0579-001	C-2, RB	RB
36       2240 S 78 ST       477-0556-000       C-2, RB       RB         37       7726 W Lincoln Ave       477-0554-000       C-2, RB       RB         38       7718 W Lincoln Ave       477-0553-000       C-2, RB       RB         39       2233-35 S 77 St       477-0550-001       C-2, RB       RB         40       2317 S 77 St       488-0046-000       C-2, RB       RB         41       2232 S 77 St       477-0540-000       C-2, RB       RB         42       2316 S 77 St       488-0025-000       C-2, RB       RB         43       2255-57 S 76 St       477-0820-000       C-2, RB       RB         44       2315 S 76 St       488-0002-003       C-2, RB       C-2         45       2256 S 76 St       476-0660-000       C-2, RB       RB	34	2241 S 78 St	477-0576-000	C-2, RB	RB
37       7726 W Lincoln Ave       477-0554-000       C-2, RB       RB         38       7718 W Lincoln Ave       477-0553-000       C-2, RB       RB         39       2233-35 S 77 St       477-0550-001       C-2, RB       RB         40       2317 S 77 St       488-0046-000       C-2, RB       RB         41       2232 S 77 St       477-0540-000       C-2, RB       RB         42       2316 S 77 St       488-0025-000       C-2, RB       RB         43       2255-57 S 76 St       477-0820-000       C-2, RB       RB         44       2315 S 76 St       488-0002-003       C-2, RB       C-2         45       2256 S 76 St       476-0660-000       C-2, RB       RB	35	2236 S 78 St	477-0557-000	C-2, RB	RB
38       7718 W Lincoln Ave       477-0553-000       C-2, RB       RB         39       2233-35 S 77 St       477-0550-001       C-2, RB       RB         40       2317 S 77 St       488-0046-000       C-2, RB       RB         41       2232 S 77 St       477-0540-000       C-2, RB       RB         42       2316 S 77 St       488-0025-000       C-2, RB       RB         43       2255-57 S 76 St       477-0820-000       C-2, RB       RB         44       2315 S 76 St       488-0002-003       C-2, RB       C-2         45       2256 S 76 St       476-0660-000       C-2, RB       RB	36	2240 S 78 ST	477-0556-000	C-2, RB	RB
39	37	7726 W Lincoln Ave	477-0554-000	C-2, RB	RB
40       2317 S 77 St       488-0046-000       C-2, RB       RB         41       2232 S 77 St       477-0540-000       C-2, RB       RB         42       2316 S 77 St       488-0025-000       C-2, RB       RB         43       2255-57 S 76 St       477-0820-000       C-2, RB       RB         44       2315 S 76 St       488-0002-003       C-2, RB       C-2         45       2256 S 76 St       476-0660-000       C-2, RB       RB	38	7718 W Lincoln Ave	477-0553-000	C-2, RB	RB
41       2232 S 77 St       477-0540-000       C-2, RB       RB         42       2316 S 77 St       488-0025-000       C-2, RB       RB         43       2255-57 S 76 St       477-0820-000       C-2, RB       RB         44       2315 S 76 St       488-0002-003       C-2, RB       C-2         45       2256 S 76 St       476-0660-000       C-2, RB       RB	39	2233-35 S 77 St	477-0550-001	C-2, RB	RB
42       2316 S 77 St       488-0025-000       C-2, RB       RB         43       2255-57 S 76 St       477-0820-000       C-2, RB       RB         44       2315 S 76 St       488-0002-003       C-2, RB       C-2         45       2256 S 76 St       476-0660-000       C-2, RB       RB	40	2317 S 77 St	488-0046-000	C-2, RB	RB
43       2255-57 S 76 St       477-0820-000       C-2, RB       RB         44       2315 S 76 St       488-0002-003       C-2, RB       C-2         45       2256 S 76 St       476-0660-000       C-2, RB       RB	41	2232 S 77 St	477-0540-000	C-2, RB	RB
44 2315 S 76 St 488-0002-003 C-2, RB C-2 45 2256 S 76 St 476-0660-000 C-2, RB RB	42	2316 S 77 St	488-0025-000	C-2, RB	RB
45 2256 S 76 St 476-0660-000 C-2, RB RB	43	2255-57 S 76 St	477-0820-000	C-2, RB	RB
· ·	44	2315 S 76 St	488-0002-003	C-2, RB	C-2
46 7530 W Lincoln Ave 476-0659-000 C-2, RB C-2			476-0660-000		
	46	7530 W Lincoln Ave	476-0659-000	C-2, RB	C-2

Map ID	Address	Taxkey	<b>Existing Zoning</b>	Proposed Zoning
47	2316 S 76 St	489-0361-001	C-2, RB	RB
48	2257 S 75 St	476-0655-000	C-2, RB	RB
49	2321 S 75 St	489-0335-000	C-2, RB	RB
50	2318 S 75 St	489-0330-000	C-2, RB	RB
51	2319 S 74 St	489-0307-000	C-2, RB	RB
52	2318 S 74 St	489-0299-000	C-2, RB	RB
53	2323 S 73 St	489-0278-000	C-2, RB	RB
54	2318 S 73 St	489-0270-002	C-2, RB	RB
55	2319 S 72 St	489-0246-000	C-2, RB	RB
EG	2307-2353 S 60 St & 6021-	400 0001 001		RC
56	6023 W Lincoln Ave	490-0001-001	C-2, RB	RC
57	5923 W Lincoln Ave	491-0148-000	C-2, RB	C-2
58	5909 W Lincoln Ave	491-0147-000	C-2, RB	C-2
59	5330 W Lincoln Ave	474-0012-000	C-2	M-1
60	5318 W Lincoln Ave	474-0011-001	M-1, C-2	M-1
61	5300 W Lincoln Ave	474-0010-002	M-1, C-2	M-1
62	52** W Lincoln Ave	474-0010-005	C-2	M-1
63	5132-5202 W Lincoln Ave	474-0008-003	M-1, C-2	M-1
64	5000-16 W Lincoln Ave	474-0007-003	M-1, C-2	M-1

## Nathan Hale








# S9-6000 Block W LINCOLNAVE W LINCOLNAVE S7 58

# 51-5300 Block





# CITY OF WEST ALLIS NOTICE OF PUBLIC HEARING

Tuesday, October 18, 2022 7:00 p.m.

Satpal Kaleka 7723 W Terrace Dr Franklin, WI 53132

NOTICE IS HEREBY GIVEN that the Common Council of the City of West Allis will conduct a public hearing on Tuesday October 18, 2022, at 7:00 P.M., or soon thereafter in the Common Council Chambers of West Allis City Hall, 7525 W. Greenfield Avenue, West Allis, Wisconsin on the:

Ordinance to amend section 19.01, the Official West Allis Zoning Map, for certain properties along the W. Lincoln Ave. corridor in alignment with the 2040 Comprehensive Plan.

Additional project information, comments or questions or concerns can be addressed by emailing planning@westalliswi.gov or calling 414-302-8460.

You may express your opinion in writing to the <u>clerk@westalliswi.gov</u>, prior to the meeting, or in person at the public hearing at the above date, time and location.

Dated at West Allis, Wisconsin, this September 16 City Clerk PUBLISH: September 23, 2022 and September 30, 2022 O-2022-0145

#### NONDISCRIMINATION STATEMENT

The City of West Allis does not discriminate against individuals on the basis of race, color, religion, age, marital or veterans' status, sex, national origin, disability or any other legally protected status in the admission or access to, or treatment or employment in, its services, programs or activities.

#### AMERICANS WITH DISABILITIES ACT NOTICE

Upon reasonable notice, the City will furnish appropriate auxiliary aids and services, when necessary, to afford individuals with disabilities an equal opportunity to participate in and enjoy benefits of a service, program or activity provided by the City.

#### LIMITED ENGLISH PROFICIENCY STATEMENT

It is the policy of the City of West Allis to provide language access services to populations of persons with Limited English Proficiency (LEP) who are eligible to be served or likely to be directly affected by our programs. Such services will be focused on providing meaningful access to our programs, services and/or benefits



RE: Ordinance to amend section 19.01, the Official West Allis Zoning Map, for certain properties along the W. Lincoln Ave. corridor in alignment with the 2040 Comprehensive Plan

Dear property owner,

This letter is an invitation to attend the public hearing regarding rezoning properties along the Lincoln Ave corridor. Your property has been identified as a potential candidate for rezoning by the City of West Allis Common Council.

Most proposed rezonings will change a property's zoning from "split" (ex: C-2 commercial and RB residential) to the most appropriate district of the two. Properties directly along Lincoln Ave will typically be adjusted to solely a commercial district while properties that are not directly along Lincoln Ave will typically be adjusted to a residential-only district.

The proposed zoning changes are intended to:

- 1. Eliminate split zoning (where a single property is in multiple zoning districts) to avoid confusion
- 2. Align the corridor's zoning with the 2040 Comprehensive Plan and Future Land Use Map
- 3. Encourage more organized and consistent development
- 4. Guide future development towards the City's vision of a vibrant, active, commercial and residential mixed-use corridor

#### What this means for you

Zoning districts determine what uses are allowed and how a given property can be built upon. In most cases, rezoned properties will be unaffected. If rezoned, any existing uses will be allowed to continue to operate. Rezoning may impact what a property can be used for in the future and how new structures on the property can be built.

#### **Public Meeting Information**

**Location:** City Hall, 7525 W. Greenfield Ave.

**Date:** Tuesday, October 18

**Time:** 7:00 pm

If you have questions, please contact the Planning & Zoning office at <u>planning@westalliswi.gov</u>, or by calling Steve Schaer at (414) 302-8466 or Zac Roder at (414) 302-8465.

Steven J. Schaer, AICP

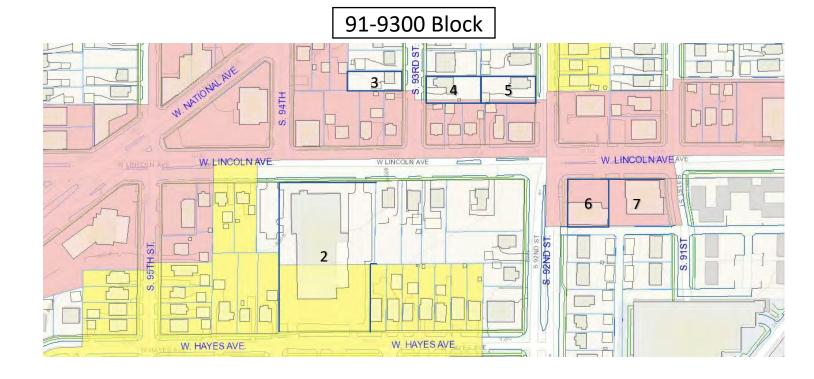
Manager, Planning & Zoning Office

	LIIICOIII A	C Communic	ixczoiiiig.	•
Map ID	Address	Taxkey	<b>Existing Zoning</b>	Proposed Zoning
1	11601 W Lincoln Ave - 2606-10 S 117 St	483-9999-002	RA-1, RA-3, RC	RC
2	9333 W Lincoln Ave	486-0012-001	RA-3, RC	C-2
3	2213 S 93 St	479-0775-000	C-2, RB	RB
4	2214 S 93 St	479-0802-000	C-2, RB	RB
5	2215 S 92 St	479-0796-000	C-2, RB	RB
6	9121-27 W Lincoln Ave	487-0091-000	C-2, RB	C-2
7	9105 W Lincoln Ave	487-0088-001	C-2, RB	C-2
8	8733 W Lincoln Ave	487-0011-000	C-2, RB	C-2
9	8727 W Lincoln Ave	487-0012-000	C-2, RB	C-2
10	8723 W Lincoln Ave	487-0013-000	C-2, RB	C-2
11	8717 W Lincoln Ave	487-0014-000	C-2, RB	C-2
12	87** W Lincoln Ave	487-0017-001	C-2, RB	C-2
13	2319 S 86 St	487-0023-003	C-2, RB	RB
14	2317 S 85 St	487-0028-001	C-2, RB	RB
15	8516 W Lincoln Ave	478-0493-001	C-2, RB	RC
16	2316 S 85 St	487-0003-003	C-2, RB	RB
17	8416-18 W Lincoln Ave	478-0490-000	C-2, RB	C-2
18	2237-39 S 84 St	478-0492-000	C-2, RB	C-2
19	2315 S 84 St	487-0004-001	C-2, RB	RB
20	2316 S 84 St	488-0373-001	C-2, RB	RB
21	2319-21 S 83 St	488-0352-000	C-2, RB	RB
22	2312 S 83 St	488-0345-000	C-2, RB	RB
23	2322-24 S 83 St	488-0344-001	C-2, RB	RB
24	2321 S 82 St	488-0327-000	C-2, RB	RB
25	2318-20 S 82 St	488-0242-001	C-2, RB	RB
26	2317 S 81 St	488-0261-000	C-2, RB	RB
27	2234 S 81 St	477-0614-000	C-2, RB	RB
28	2316 S 81 St	488-0218-000	C-2, RB	RB
29	2237 S 80 St	477-0610-000	C-2, RB	RB
30	2323 S 80 St	477-0836-000	C-2, RB	RB
31	2240 S 80 St	477-0595-000	C-2, RB	RB
32	2233 S 79 St	477-0591-000	C-2, RB	RB
33	2240 S 79 St	477-0579-001	C-2, RB	RB
34	2241 S 78 St	477-0576-000	C-2, RB	RB
35	2236 S 78 St	477-0557-000	C-2, RB	RB
36	2240 S 78 ST	477-0556-000	C-2, RB	RB
37	7726 W Lincoln Ave	477-0554-000	C-2, RB	RB
38	7718 W Lincoln Ave	477-0553-000	C-2, RB	RB
39	2233-35 S 77 St	477-0550-001	C-2, RB	RB
40	2317 S 77 St	488-0046-000	C-2, RB	RB
41	2232 S 77 St	477-0540-000	C-2, RB	RB
42	2316 S 77 St	488-0025-000	C-2, RB	RB
43	2255-57 S 76 St	477-0820-000	C-2, RB	RB
44	2315 S 76 St	488-0002-003	C-2, RB	C-2
45	2256 S 76 St	476-0660-000	C-2, RB	RB
46	7530 W Lincoln Ave	476-0659-000	C-2, RB	C-2

Map ID	Address	Taxkey	<b>Existing Zoning</b>	<b>Proposed Zoning</b>
47	2316 S 76 St	489-0361-001	C-2, RB	RB
48	2257 S 75 St	476-0655-000	C-2, RB	RB
49	2321 S 75 St	489-0335-000	C-2, RB	RB
50	2318 S 75 St	489-0330-000	C-2, RB	RB
51	2319 S 74 St	489-0307-000	C-2, RB	RB
52	2318 S 74 St	489-0299-000	C-2, RB	RB
53	2323 S 73 St	489-0278-000	C-2, RB	RB
54	2318 S 73 St	489-0270-002	C-2, RB	RB
55	2319 S 72 St	489-0246-000	C-2, RB	RB
EG	2307-2353 S 60 St & 6021-	400 0004 004	C 2 DD	DC
56	6023 W Lincoln Ave	490-0001-001	C-2, RB	RC
57	5923 W Lincoln Ave	491-0148-000	C-2, RB	C-2
58	5909 W Lincoln Ave	491-0147-000	C-2, RB	C-2
59	5330 W Lincoln Ave	474-0012-000	C-2	M-1
60	5318 W Lincoln Ave	474-0011-001	M-1, C-2	M-1
61	5300 W Lincoln Ave	474-0010-002	M-1, C-2	M-1
62	52** W Lincoln Ave	474-0010-005	C-2	M-1
63	5132-5202 W Lincoln Ave	474-0008-003	M-1, C-2	M-1
64	5000-16 W Lincoln Ave	474-0007-003	M-1, C-2	M-1

## Nathan Hale








# 

## 51-5300 Block





# CITY OF WEST ALLIS NOTICE OF PUBLIC HEARING

Tuesday, October 18, 2022 7:00 p.m.

5909 W Lincoln LLC 5909 W Lincoln Ave West Allis, WI 53219

NOTICE IS HEREBY GIVEN that the Common Council of the City of West Allis will conduct a public hearing on Tuesday October 18, 2022, at 7:00 P.M., or soon thereafter in the Common Council Chambers of West Allis City Hall, 7525 W. Greenfield Avenue, West Allis, Wisconsin on the:

Ordinance to amend section 19.01, the Official West Allis Zoning Map, for certain properties along the W. Lincoln Ave. corridor in alignment with the 2040 Comprehensive Plan.

Additional project information, comments or questions or concerns can be addressed by emailing planning@westalliswi.gov or calling 414-302-8460.

You may express your opinion in writing to the <u>clerk@westalliswi.gov</u>, prior to the meeting, or in person at the public hearing at the above date, time and location.

Dated at West Allis, Wisconsin, this September 16 City Clerk PUBLISH: September 23, 2022 and September 30, 2022 O-2022-0145

#### NONDISCRIMINATION STATEMENT

The City of West Allis does not discriminate against individuals on the basis of race, color, religion, age, marital or veterans' status, sex, national origin, disability or any other legally protected status in the admission or access to, or treatment or employment in, its services, programs or activities.

#### AMERICANS WITH DISABILITIES ACT NOTICE

Upon reasonable notice, the City will furnish appropriate auxiliary aids and services, when necessary, to afford individuals with disabilities an equal opportunity to participate in and enjoy benefits of a service, program or activity provided by the City.

#### LIMITED ENGLISH PROFICIENCY STATEMENT

It is the policy of the City of West Allis to provide language access services to populations of persons with Limited English Proficiency (LEP) who are eligible to be served or likely to be directly affected by our programs. Such services will be focused on providing meaningful access to our programs, services and/or benefits



September 16, 2022

RE: Ordinance to amend section 19.01, the Official West Allis Zoning Map, for certain properties along the W. Lincoln Ave. corridor in alignment with the 2040 Comprehensive Plan

Dear property owner,

This letter is an invitation to attend the public hearing regarding rezoning properties along the Lincoln Ave corridor. Your property has been identified as a potential candidate for rezoning by the City of West Allis Common Council.

Most proposed rezonings will change a property's zoning from "split" (ex: C-2 commercial and RB residential) to the most appropriate district of the two. Properties directly along Lincoln Ave will typically be adjusted to solely a commercial district while properties that are not directly along Lincoln Ave will typically be adjusted to a residential-only district.

The proposed zoning changes are intended to:

- 1. Eliminate split zoning (where a single property is in multiple zoning districts) to avoid confusion
- 2. Align the corridor's zoning with the 2040 Comprehensive Plan and Future Land Use Map
- 3. Encourage more organized and consistent development
- 4. Guide future development towards the City's vision of a vibrant, active, commercial and residential mixed-use corridor

#### What this means for you

Zoning districts determine what uses are allowed and how a given property can be built upon. In most cases, rezoned properties will be unaffected. If rezoned, any existing uses will be allowed to continue to operate. Rezoning may impact what a property can be used for in the future and how new structures on the property can be built.

#### **Public Meeting Information**

Location: City Hall, 7525 W. Greenfield Ave.

**Date:** Tuesday, October 18

**Time:** 7:00 pm

If you have questions, please contact the Planning & Zoning office at <u>planning@westalliswi.gov</u>, or by calling Steve Schaer at (414) 302-8466 or Zac Roder at (414) 302-8465.

Steven J. Schaer, AICP

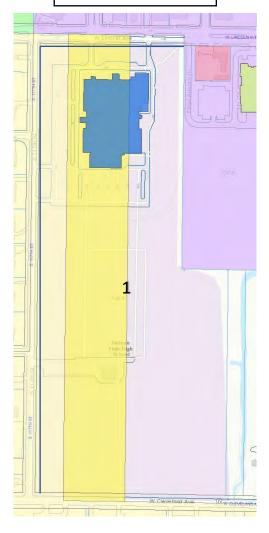
Manager, Planning & Zoning Office


City of West Allis


Map ID	Address	Taxkey	Existing Zoning	
1	11601 W Lincoln Ave -	483-9999-002	RA-1, RA-3, RC	RC
	2606-10 S 117 St			
2	9333 W Lincoln Ave	486-0012-001	RA-3, RC	C-2
3	2213 S 93 St	479-0775-000	C-2, RB	RB
4	2214 S 93 St	479-0802-000	C-2, RB	RB
5	2215 S 92 St	479-0796-000	C-2, RB	RB
6	9121-27 W Lincoln Ave	487-0091-000	C-2, RB	C-2
7	9105 W Lincoln Ave	487-0088-001	C-2, RB	C-2
8	8733 W Lincoln Ave	487-0011-000	C-2, RB	C-2
9	8727 W Lincoln Ave	487-0012-000	C-2, RB	C-2
10	8723 W Lincoln Ave	487-0013-000	C-2, RB	C-2
11	8717 W Lincoln Ave	487-0014-000	C-2, RB	C-2
12	87** W Lincoln Ave	487-0017-001	C-2, RB	C-2
13	2319 S 86 St	487-0023-003	C-2, RB	RB
14	2317 S 85 St	487-0028-001	C-2, RB	RB
15	8516 W Lincoln Ave	478-0493-001	C-2, RB	RC
16	2316 S 85 St	487-0003-003	C-2, RB	RB
17	8416-18 W Lincoln Ave	478-0490-000	C-2, RB	C-2
18	2237-39 S 84 St	478-0492-000	C-2, RB	C-2
19	2315 S 84 St	487-0004-001	C-2, RB	RB
20	2316 S 84 St	488-0373-001	C-2, RB	RB
21	2319-21 S 83 St	488-0352-000	C-2, RB	RB
22	2312 S 83 St	488-0345-000	C-2, RB	RB
23	2322-24 S 83 St	488-0344-001	C-2, RB	RB
24	2321 S 82 St	488-0327-000	C-2, RB	RB
25	2318-20 S 82 St	488-0242-001	C-2, RB	RB
26	2317 S 81 St	488-0261-000	C-2, RB	RB
27	2234 S 81 St	477-0614-000	C-2, RB	RB
28	2316 S 81 St	488-0218-000	C-2, RB	RB
29	2237 S 80 St	477-0610-000	C-2, RB	RB
30	2323 S 80 St	477-0836-000	C-2, RB	RB
31	2240 S 80 St	477-0595-000	C-2, RB	RB
32	2233 S 79 St	477-0591-000	C-2, RB	RB
33	2240 S 79 St	477-0579-001	C-2, RB	RB
34	2241 S 78 St	477-0576-000	C-2, RB	RB
35	2236 S 78 St	477-0557-000	C-2, RB	RB
36	2240 S 78 ST	477-0556-000	C-2, RB	RB
37	7726 W Lincoln Ave	477-0554-000	C-2, RB	RB
38	7718 W Lincoln Ave	477-0553-000	C-2, RB	RB
39	2233-35 S 77 St	477-0550-001	C-2, RB	RB
40	2317 S 77 St	488-0046-000	C-2, RB	RB
41	2232 S 77 St	477-0540-000	C-2, RB	RB
42	2316 S 77 St	488-0025-000	C-2, RB	RB
43	2255-57 S 76 St	477-0820-000	C-2, RB	RB
44	2315 S 76 St	488-0002-003	C-2, RB	C-2
45	2256 S 76 St	476-0660-000	C-2, RB	RB
46	7530 W Lincoln Ave	476-0659-000	C-2, RB	C-2

Map ID	Address	Taxkey	<b>Existing Zoning</b>	Proposed Zoning
47	2316 S 76 St	489-0361-001	C-2, RB	RB
48	2257 S 75 St	476-0655-000	C-2, RB	RB
49	2321 S 75 St	489-0335-000	C-2, RB	RB
50	2318 S 75 St	489-0330-000	C-2, RB	RB
51	2319 S 74 St	489-0307-000	C-2, RB	RB
52	2318 S 74 St	489-0299-000	C-2, RB	RB
53	2323 S 73 St	489-0278-000	C-2, RB	RB
54	2318 S 73 St	489-0270-002	C-2, RB	RB
55	2319 S 72 St	489-0246-000	C-2, RB	RB
EG	2307-2353 S 60 St & 6021-	490-0001-001		RC
56	6023 W Lincoln Ave	490-0001-001	C-2, RB	RC
57	5923 W Lincoln Ave	491-0148-000	C-2, RB	C-2
58	5909 W Lincoln Ave	491-0147-000	C-2, RB	C-2
59	5330 W Lincoln Ave	474-0012-000	C-2	M-1
60	5318 W Lincoln Ave	474-0011-001	M-1, C-2	M-1
61	5300 W Lincoln Ave	474-0010-002	M-1, C-2	M-1
62	52** W Lincoln Ave	474-0010-005	C-2	M-1
63	5132-5202 W Lincoln Ave	474-0008-003	M-1, C-2	M-1
64	5000-16 W Lincoln Ave	474-0007-003	M-1, C-2	M-1

## Nathan Hale








# 59-6000 Block W. LINCOLNAVE WE LINCOLNAVE ST 58 ST 58

## 51-5300 Block





# CITY OF WEST ALLIS NOTICE OF PUBLIC HEARING

Tuesday, October 18, 2022 7:00 p.m.

Formella Investments LLC 2189 S 81 St West Allis, WI 53219

NOTICE IS HEREBY GIVEN that the Common Council of the City of West Allis will conduct a public hearing on Tuesday October 18, 2022, at 7:00 P.M., or soon thereafter in the Common Council Chambers of West Allis City Hall, 7525 W. Greenfield Avenue, West Allis, Wisconsin on the:

Ordinance to amend section 19.01, the Official West Allis Zoning Map, for certain properties along the W. Lincoln Ave. corridor in alignment with the 2040 Comprehensive Plan.

Additional project information, comments or questions or concerns can be addressed by emailing planning@westalliswi.gov or calling 414-302-8460.

You may express your opinion in writing to the <u>clerk@westalliswi.gov</u>, prior to the meeting, or in person at the public hearing at the above date, time and location.

Dated at West Allis, Wisconsin, this September 16 City Clerk PUBLISH: September 23, 2022 and September 30, 2022 O-2022-0145

#### NONDISCRIMINATION STATEMENT

The City of West Allis does not discriminate against individuals on the basis of race, color, religion, age, marital or veterans' status, sex, national origin, disability or any other legally protected status in the admission or access to, or treatment or employment in, its services, programs or activities.

#### AMERICANS WITH DISABILITIES ACT NOTICE

Upon reasonable notice, the City will furnish appropriate auxiliary aids and services, when necessary, to afford individuals with disabilities an equal opportunity to participate in and enjoy benefits of a service, program or activity provided by the City.

#### LIMITED ENGLISH PROFICIENCY STATEMENT

It is the policy of the City of West Allis to provide language access services to populations of persons with Limited English Proficiency (LEP) who are eligible to be served or likely to be directly affected by our programs. Such services will be focused on providing meaningful access to our programs, services and/or benefits



September 16, 2022

RE: Ordinance to amend section 19.01, the Official West Allis Zoning Map, for certain properties along the W. Lincoln Ave. corridor in alignment with the 2040 Comprehensive Plan

Dear property owner,

This letter is an invitation to attend the public hearing regarding rezoning properties along the Lincoln Ave corridor. Your property has been identified as a potential candidate for rezoning by the City of West Allis Common Council.

Most proposed rezonings will change a property's zoning from "split" (ex: C-2 commercial and RB residential) to the most appropriate district of the two. Properties directly along Lincoln Ave will typically be adjusted to solely a commercial district while properties that are not directly along Lincoln Ave will typically be adjusted to a residential-only district.

The proposed zoning changes are intended to:

- 1. Eliminate split zoning (where a single property is in multiple zoning districts) to avoid confusion
- 2. Align the corridor's zoning with the 2040 Comprehensive Plan and Future Land Use Map
- 3. Encourage more organized and consistent development
- 4. Guide future development towards the City's vision of a vibrant, active, commercial and residential mixed-use corridor

#### What this means for you

Zoning districts determine what uses are allowed and how a given property can be built upon. In most cases, rezoned properties will be unaffected. If rezoned, any existing uses will be allowed to continue to operate. Rezoning may impact what a property can be used for in the future and how new structures on the property can be built.

#### **Public Meeting Information**

**Location:** City Hall, 7525 W. Greenfield Ave.

**Date:** Tuesday, October 18

**Time:** 7:00 pm

If you have questions, please contact the Planning & Zoning office at <u>planning@westalliswi.gov</u>, or by calling Steve Schaer at (414) 302-8466 or Zac Roder at (414) 302-8465.

Steven J. Schaer, AICP


Manager, Planning & Zoning Office

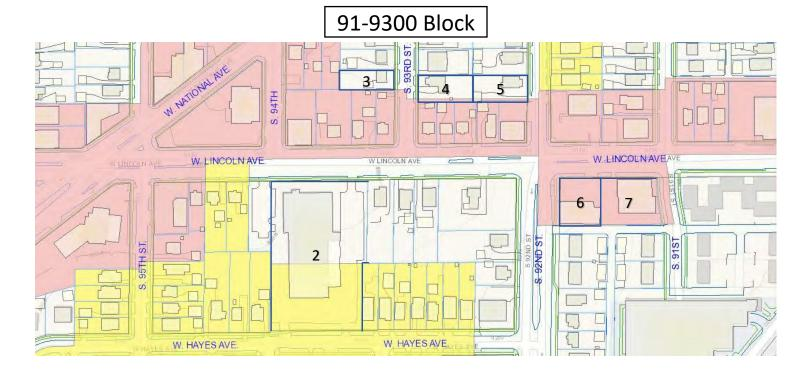
City of West Allis

11601 W Lincoln Ave - 2606-10 S 117 St	Map ID	Address	Taxkey	Existing Zoning	
2005-105 T17 ST 2 9333 W Lincoln Ave 486-0012-001 RA-3, RC C-2 3 2213 S 93 St 479-0775-000 C-2, RB RB 4 2214 S 93 St 479-0802-000 C-2, RB RB 5 2215 S 92 St 479-096-000 C-2, RB RB 6 9121-27 W Lincoln Ave 487-0091-000 C-2, RB C-2 7 9105 W Lincoln Ave 487-0091-000 C-2, RB C-2 8 8733 W Lincoln Ave 487-0011-000 C-2, RB C-2 9 8727 W Lincoln Ave 487-0012-000 C-2, RB C-2 10 8723 W Lincoln Ave 487-0013-000 C-2, RB C-2 11 8717 W Lincoln Ave 487-0013-000 C-2, RB C-2 12 87** W Lincoln Ave 487-0017-001 C-2, RB C-2 13 2319 S 86 St 487-0023-003 C-2, RB RB 14 2317 S 85 St 487-0023-003 C-2, RB RB 15 8516 W Lincoln Ave 478-0493-001 C-2, RB RB 16 2316 S 85 St 487-003-003 C-2, RB RB 17 8416-18 W Lincoln Ave 478-0490-000 C-2, RB RB 18 2237-39 S 84 St 478-0492-000 C-2, RB RB 20 2316 S 84 St 487-0024-000 C-2, RB RB 21 2319-21 S 83 St 488-0352-000 C-2, RB RB 22 2312 S 83 St 488-0352-000 C-2, RB RB 23 2322-24 S 83 St 488-0352-000 C-2, RB RB 24 2321 S 82 St 488-0327-000 C-2, RB RB 25 2318-20 S 82 St 488-0345-000 C-2, RB RB 26 2317 S 81 St 488-0344-001 C-2, RB RB 27 2234 S 81 St 488-034-000 C-2, RB RB 28 2316 S 81 St 488-034-000 C-2, RB RB 29 2237 S 80 St 488-034-000 C-2, RB RB 20 2316 S 84 St 488-034-000 C-2, RB RB 21 2319-21 S 83 St 488-034-000 C-2, RB RB 24 2321 S 82 St 488-0327-000 C-2, RB RB 25 2318-20 S 82 St 488-0327-000 C-2, RB RB 26 2317 S 81 St 488-034-000 C-2, RB RB 27 2234 S 81 St 488-034-000 C-2, RB RB 28 236 S 81 St 488-034-000 C-2, RB RB 29 2237 S 80 St 477-0614-000 C-2, RB RB 30 2232 S 80 St 477-0636-000 C-2, RB RB 31 2240 S 80 St 477-0656-000 C-2, RB RB 32 2233 S 79 St 477-0559-000 C-2, RB RB 33 2240 S 78 St 477-0559-000 C-2, RB RB 34 2241 S 78 St 477-0559-000 C-2, RB RB 35 2236 S 78 St 477-0550-001 C-2, RB RB 36 2240 S 78 ST 477-0550-000 C-2, RB RB 37 7726 W Lincoln Ave 477-0550-000 C-2, RB RB 38 7718 W Lincoln Ave 477-0550-000 C-2, RB RB 39 2233-35 S 77 St 477-0550-000 C-2, RB RB 31 2240 S 78 St 477-0550-000 C-2, RB RB 31 2240 S 76 St 477-0550-000 C-2, RB RB 31 2255-57 S 76 St 477-0560-000 C-2, RB RB 34 2255-57 S 76 St	1	11601 W Lincoln Ave -	183 0000 003		PC
3	ı	2606-10 S 117 St	403-9999-002	NA-1, NA-3, NO	NO
4         2214 S 93 St         479-0802-000         C-2, RB         RB           5         2215 S 92 St         479-0796-000         C-2, RB         C-2           6         9121-27 W Lincoln Ave         487-0091-000         C-2, RB         C-2           7         9105 W Lincoln Ave         487-0011-000         C-2, RB         C-2           8         8733 W Lincoln Ave         487-0012-000         C-2, RB         C-2           9         8727 W Lincoln Ave         487-0013-000         C-2, RB         C-2           10         8723 W Lincoln Ave         487-0013-000         C-2, RB         C-2           11         8717 W Lincoln Ave         487-0014-000         C-2, RB         C-2           12         87** W Lincoln Ave         487-0023-003         C-2, RB         C-2           13         2319 S 86 St         487-0028-001         C-2, RB         RB           14         2317 S 85 St         487-0028-001         C-2, RB         RB           15         8516 W Lincoln Ave         478-0493-001         C-2, RB         RB           17         8416-18 W Lincoln Ave         478-0492-000         C-2, RB         RB           17         8416-18 W Lincoln Ave         478-0492-000		9333 W Lincoln Ave	486-0012-001	RA-3, RC	C-2
5         2215 S 92 St         479-0796-000         C-2, RB         RB           6         9121-27 W Lincoln Ave         487-0091-000         C-2, RB         C-2           7         9105 W Lincoln Ave         487-0010-000         C-2, RB         C-2           8         8733 W Lincoln Ave         487-0011-000         C-2, RB         C-2           9         8727 W Lincoln Ave         487-0013-000         C-2, RB         C-2           10         8723 W Lincoln Ave         487-0014-000         C-2, RB         C-2           11         8717 W Lincoln Ave         487-0014-000         C-2, RB         C-2           12         87** W Lincoln Ave         487-0023-003         C-2, RB         C-2           13         2319 S 86 St         487-0028-001         C-2, RB         RB           14         2317 S 85 St         487-0028-001         C-2, RB         RB           15         8516 W Lincoln Ave         478-0493-001         C-2, RB         RC           16         2316 S 85 St         487-0003-003         C-2, RB         RB           17         8416-18 W Lincoln Ave         478-0490-000         C-2, RB         C-2           18         22315 S 84 St         487-0001-000         C-2, RB	3	2213 S 93 St	479-0775-000	C-2, RB	RB
6 9121-27 W Lincoln Ave 487-0091-000 C-2, RB C-2 7 9105 W Lincoln Ave 487-0088-001 C-2, RB C-2 8 8733 W Lincoln Ave 487-0011-000 C-2, RB C-2 9 8727 W Lincoln Ave 487-0012-000 C-2, RB C-2 10 8723 W Lincoln Ave 487-0013-000 C-2, RB C-2 11 8717 W Lincoln Ave 487-0013-000 C-2, RB C-2 12 87** W Lincoln Ave 487-0017-001 C-2, RB C-2 13 2319 S 86 St 487-0023-003 C-2, RB RB 14 2317 S 85 St 487-0023-003 C-2, RB RB 15 8516 W Lincoln Ave 478-0493-001 C-2, RB RB 16 2316 S 85 St 487-003-003 C-2, RB RB 17 8416-18 W Lincoln Ave 478-0493-001 C-2, RB RB 17 8416-18 W Lincoln Ave 478-0490-000 C-2, RB RB 18 2237-39 S 84 St 478-0492-000 C-2, RB RB 20 2316 S 84 St 488-0373-001 C-2, RB RB 21 2319-21 S 83 St 488-0345-000 C-2, RB RB 22 2312 S 83 St 488-0345-000 C-2, RB RB 23 2322-24 S 83 St 488-0345-000 C-2, RB RB 24 2321 S 82 St 488-0344-001 C-2, RB RB 25 2318-20 S 82 St 488-0344-001 C-2, RB RB 26 2317 S 81 St 488-0241-000 C-2, RB RB 27 2234 S 81 St 488-0261-000 C-2, RB RB 28 2316 S 81 St 488-0261-000 C-2, RB RB 29 2237 S 80 St 477-0614-000 C-2, RB RB 29 2237 S 80 St 477-0636-000 C-2, RB RB 30 2323 S 80 St 477-0836-000 C-2, RB RB 31 2240 S 80 St 477-0836-000 C-2, RB RB 32 2233 S 79 St 477-0536-000 C-2, RB RB 33 2240 S 79 St 477-0556-000 C-2, RB RB 34 2241 S 78 St 477-0556-000 C-2, RB RB 35 2236 S 78 St 477-0556-000 C-2, RB RB 36 2240 S 79 St 477-0556-000 C-2, RB RB 37 7726 W Lincoln Ave 477-0554-000 C-2, RB RB 38 7718 W Lincoln Ave 477-0554-000 C-2, RB RB 39 2233-35 S 77 St 477-0550-001 C-2, RB RB 40 2315 S 76 St 477-0560-000 C-2, RB RB 41 2232 S 77 St 477-0560-000 C-2, RB RB 42 2316 S 77 St 488-0025-000 C-2, RB RB 43 2255-57 S 76 St 477-0560-000 C-2, RB RB 44 2315 S 76 St 477-0600-000 C-2, RB RB 45 256 S 76 St 477-0600-000 C-2, RB RB 46 2315 S 76 St 477-0600-000 C-2, RB RB 47 25266 S 76 St 477-0600-000 C-2, RB RB		2214 S 93 St	479-0802-000	C-2, RB	RB
7 9105 W Lincoln Ave 487-0088-001 C-2, RB C-2 8 8733 W Lincoln Ave 487-0011-000 C-2, RB C-2 9 8727 W Lincoln Ave 487-0013-000 C-2, RB C-2 10 8723 W Lincoln Ave 487-0013-000 C-2, RB C-2 11 8717 W Lincoln Ave 487-0013-000 C-2, RB C-2 12 87** W Lincoln Ave 487-0014-000 C-2, RB C-2 13 2319 S 86 St 487-0023-003 C-2, RB RB 14 2317 S 85 St 487-0028-001 C-2, RB RB 15 8516 W Lincoln Ave 478-0493-001 C-2, RB RB 16 2316 S 85 St 487-00208-001 C-2, RB RB 17 8416-18 W Lincoln Ave 478-0490-000 C-2, RB RB 18 2237-39 S 84 St 478-0490-000 C-2, RB RB 19 2315 S 84 St 487-0004-001 C-2, RB RB 20 2316 S 84 St 488-0373-001 C-2, RB RB 21 2319-21 S 83 St 488-0352-000 C-2, RB RB 22 2312 S 83 St 488-0352-000 C-2, RB RB 23 2322-24 S 83 St 488-0344-001 C-2, RB RB 24 2321 S 82 St 488-0344-001 C-2, RB RB 25 2318-20 S 82 St 488-0344-001 C-2, RB RB 26 2317 S 81 St 488-0344-001 C-2, RB RB 27 2234 S 81 St 488-0344-001 C-2, RB RB 28 23 2322-24 S 83 St 488-03404-001 C-2, RB RB 29 2312 S 82 St 488-0342-000 C-2, RB RB 20 2316 S 82 St 488-03404-001 C-2, RB RB 21 2319-21 S 83 St 488-0240-001 C-2, RB RB 22 2312 S 83 St 488-0344-001 C-2, RB RB 23 2322-24 S 83 St 488-0344-001 C-2, RB RB 24 2321 S 82 St 488-0344-001 C-2, RB RB 25 2318-20 S 82 St 488-0240-001 C-2, RB RB 26 2317 S 81 St 488-0240-001 C-2, RB RB 27 2234 S 81 St 488-0240-000 C-2, RB RB 28 2316 S 81 St 488-0240-000 C-2, RB RB 30 2323 S 80 St 477-0614-000 C-2, RB RB 31 2240 S 80 St 477-0595-000 C-2, RB RB 32 2233 S 80 St 477-0595-000 C-2, RB RB 33 2240 S 79 St 477-0595-000 C-2, RB RB 34 2241 S 78 St 477-0557-000 C-2, RB RB 35 2236 S 78 St 477-0557-000 C-2, RB RB 36 2240 S 78 ST 477-0556-000 C-2, RB RB 37 7726 W Lincoln Ave 477-0553-000 C-2, RB RB 38 7718 W Lincoln Ave 477-0550-000 C-2, RB RB 39 2233 S 80 St 477-0550-000 C-2, RB RB 40 2315 S 76 St 476-0660-000 C-2, RB RB 41 2232 S 77 St 488-0025-000 C-2, RB RB 42 2316 S 77 St 488-0025-000 C-2, RB RB 43 2255-57 S 76 St 476-0660-000 C-2, RB RB 44 2315 S 76 St 476-0660-000 C-2, RB RB	5	2215 S 92 St	479-0796-000	C-2, RB	RB
8 8733 W Lincoln Ave 487-0011-000 C-2, RB C-2 9 8727 W Lincoln Ave 487-0012-000 C-2, RB C-2 10 8723 W Lincoln Ave 487-0013-000 C-2, RB C-2 11 8717 W Lincoln Ave 487-0014-000 C-2, RB C-2 12 87** W Lincoln Ave 487-0014-001 C-2, RB C-2 13 2319 S 86 St 487-0028-003 C-2, RB RB 14 2317 S 85 St 487-0028-001 C-2, RB RB 15 8516 W Lincoln Ave 478-0493-001 C-2, RB RB 16 2316 S 85 St 487-0028-001 C-2, RB RB 17 8416-18 W Lincoln Ave 478-0493-001 C-2, RB RB 18 C-2 19 2315 S 84 St 487-0003-003 C-2, RB RB 19 2315 S 84 St 487-0004-000 C-2, RB C-2 19 2315 S 84 St 488-0492-000 C-2, RB RB 20 2316 S 84 St 488-0345-000 C-2, RB RB 21 2319-21 S 83 St 488-0345-000 C-2, RB RB 22 2312 S 83 St 488-0344-001 C-2, RB RB 23 2322-24 S 83 St 488-0344-001 C-2, RB RB 24 2321 S 82 St 488-0345-000 C-2, RB RB 25 2318-20 S 82 St 488-0342-000 C-2, RB RB 26 2317 S 81 St 488-0261-000 C-2, RB RB 27 2234 S 81 St 488-0261-000 C-2, RB RB 28 23 18 S 81 St 488-0261-000 C-2, RB RB 29 2237 S 80 St 477-0614-000 C-2, RB RB 30 2323 S 80 St 477-0614-000 C-2, RB RB 31 2240 S 80 St 477-0614-000 C-2, RB RB 32 2233 S 80 St 477-0614-000 C-2, RB RB 33 22240 S 79 St 477-0595-000 C-2, RB RB 34 2241 S 78 St 477-0595-000 C-2, RB RB 35 2236 S 78 St 477-0596-000 C-2, RB RB 36 2240 S 78 ST 477-0559-000 C-2, RB RB 37 7726 W Lincoln Ave 477-0556-000 C-2, RB RB 38 7718 W Lincoln Ave 477-0556-000 C-2, RB RB 39 2233-3 S 87 St 477-0556-000 C-2, RB RB 30 2233 S 77 St 477-0556-000 C-2, RB RB 31 2240 S 78 ST 477-0556-000 C-2, RB RB 32 2231 S 77 St 488-0025-000 C-2, RB RB 34 2241 S 78 St 477-0556-000 C-2, RB RB 35 2236 S 77 St 477-0550-000 C-2, RB RB 36 2236 S 77 St 477-0550-000 C-2, RB RB 37 7726 W Lincoln Ave 477-0550-000 C-2, RB RB 38 7718 W Lincoln Ave 477-0550-000 C-2, RB RB 44 2315 S 76 St 477-0640-000 C-2, RB RB 45 2255-57 S 76 St 477-0660-000 C-2, RB RB 46 2255-57 S 76 St 477-0660-000 C-2, RB RB 47 2255-57 S 76 St 477-0560-000 C-2, RB RB 48 2255-57 S 76 St 478-0020-000 C-2, RB RB 48 2255-57 S 76 St 476-0660-000 C-2, RB RB	6	9121-27 W Lincoln Ave	487-0091-000	C-2, RB	C-2
9 8727 W Lincoln Ave 487-0012-000 C-2, RB C-2 10 8723 W Lincoln Ave 487-0013-000 C-2, RB C-2 11 8717 W Lincoln Ave 487-0014-000 C-2, RB C-2 12 87** W Lincoln Ave 487-0017-001 C-2, RB C-2 13 2319 S 86 St 487-0023-003 C-2, RB RB 14 2317 S 85 St 487-0023-001 C-2, RB RB 15 8516 W Lincoln Ave 478-0493-001 C-2, RB RB 16 2316 S 85 St 487-0003-003 C-2, RB RB 17 8416-18 W Lincoln Ave 478-0493-001 C-2, RB RB 17 8416-18 W Lincoln Ave 478-0490-000 C-2, RB RB 19 2315 S 84 St 487-0004-001 C-2, RB RB 20 2316 S 84 St 488-0373-001 C-2, RB RB 21 2319-21 S 83 St 488-0352-000 C-2, RB RB 22 2312 S 83 St 488-0352-000 C-2, RB RB 23 2322-24 S 83 St 488-0352-000 C-2, RB RB 24 2321 S 82 St 488-0352-000 C-2, RB RB 25 2318-20 S 82 St 488-0327-000 C-2, RB RB 26 2317 S 81 St 488-0327-000 C-2, RB RB 27 2234 S 81 St 488-0327-000 C-2, RB RB 28 2318-20 S 82 St 488-0242-001 C-2, RB RB 29 2237 S 80 St 488-0242-001 C-2, RB RB 20 2316 S 81 St 488-0242-001 C-2, RB RB 21 2319-21 S 83 St 488-0242-001 C-2, RB RB 22 2312 S 83 St 488-0242-001 C-2, RB RB 23 2322-34 S 81 St 488-0240-000 C-2, RB RB 24 2321 S 81 St 488-0240-000 C-2, RB RB 25 2318-20 S 82 St 488-0240-000 C-2, RB RB 26 2317 S 81 St 488-0261-000 C-2, RB RB 27 2234 S 81 St 488-0261-000 C-2, RB RB 28 2316 S 81 St 488-0261-000 C-2, RB RB 29 2237 S 80 St 477-0610-000 C-2, RB RB 30 2323 S 80 St 477-0610-000 C-2, RB RB 31 2240 S 80 St 477-0690-000 C-2, RB RB 32 2223 S 79 St 477-0690-000 C-2, RB RB 33 2240 S 79 St 477-0590-000 C-2, RB RB 34 2241 S 78 St 477-0590-000 C-2, RB RB 35 2236 S 78 St 477-0590-000 C-2, RB RB 36 2240 S 79 St 477-0590-000 C-2, RB RB 37 7726 W Lincoln Ave 477-0550-000 C-2, RB RB 39 2233-S5 S 77 St 477-0550-000 C-2, RB RB 40 2315 S 76 St 478-0600-000 C-2, RB RB 41 2232 S 77 St 477-0560-000 C-2, RB RB 42 2316 S 77 St 477-0560-000 C-2, RB RB 43 2255-57 S 76 St 477-0600-000 C-2, RB RB 44 2315 S 76 St 478-0600-000 C-2, RB RB 44 2315 S 76 St 478-0600-000 C-2, RB RB 45 2256 S 76 St 476-0600-000 C-2, RB RB	7	9105 W Lincoln Ave	487-0088-001	C-2, RB	C-2
10 8723 W Lincoln Ave 487-0013-000 C-2, RB C-2 11 8717 W Lincoln Ave 487-0014-000 C-2, RB C-2 12 87** W Lincoln Ave 487-0017-001 C-2, RB C-2 13 2319 S 86 St 487-0023-003 C-2, RB RB 14 2317 S 85 St 487-0028-001 C-2, RB RB 15 8516 W Lincoln Ave 478-0493-001 C-2, RB RB 16 2316 S 85 St 487-003-003 C-2, RB RB 17 8416-18 W Lincoln Ave 478-0493-001 C-2, RB RB 17 8416-18 W Lincoln Ave 478-0493-000 C-2, RB C-2 18 2237-39 S 84 St 487-0004-000 C-2, RB RB 20 2316 S 84 St 487-0004-001 C-2, RB RB 21 2319-21 S 83 St 488-0352-000 C-2, RB RB 22 2312 S 83 St 488-0352-000 C-2, RB RB 23 2322-24 S 83 St 488-0345-000 C-2, RB RB 24 2321 S 82 St 488-0345-000 C-2, RB RB 25 2318-20 S 82 St 488-0345-000 C-2, RB RB 26 2317 S 81 St 488-0345-000 C-2, RB RB 27 2234 S 81 St 488-034001 C-2, RB RB 28 2316 S 81 St 488-0242-001 C-2, RB RB 29 2237 S 80 St 488-0242-001 C-2, RB RB 20 2316 S 84 St 488-0345-000 C-2, RB RB 21 2339-21 S 83 St 488-0345-000 C-2, RB RB 22 2318-20 S 82 St 488-0242-001 C-2, RB RB 23 2322-24 S 83 St 488-0242-001 C-2, RB RB 24 2321 S 83 St 488-0240-000 C-2, RB RB 25 2318-20 S 82 St 488-0240-000 C-2, RB RB 26 2317 S 81 St 488-0240-000 C-2, RB RB 27 2234 S 81 St 477-0614-000 C-2, RB RB 28 2316 S 81 St 488-0261-000 C-2, RB RB 30 2323 S 80 St 477-0610-000 C-2, RB RB 31 2240 S 80 St 477-0610-000 C-2, RB RB 32 2233 S 79 St 477-0610-000 C-2, RB RB 33 2240 S 79 St 477-06595-000 C-2, RB RB 34 2241 S 78 St 477-0595-000 C-2, RB RB 35 2236 S 78 St 477-0595-000 C-2, RB RB 36 2240 S 79 St 477-0595-000 C-2, RB RB 37 7726 W Lincoln Ave 477-0556-000 C-2, RB RB 39 2233-35 S 77 St 477-0556-000 C-2, RB RB 30 2233-35 S 77 St 477-0556-000 C-2, RB RB 31 7718 W Lincoln Ave 477-0556-000 C-2, RB RB 34 2241 S 78 St 477-0556-000 C-2, RB RB 35 2236 S 76 St 477-0550-000 C-2, RB RB 36 2240 S 78 ST 477-0556-000 C-2, RB RB 37 7726 W Lincoln Ave 477-0556-000 C-2, RB RB 38 7718 W Lincoln Ave 477-0556-000 C-2, RB RB 39 2233-35 S 77 St 477-0560-000 C-2, RB RB 40 2317 S 77 St 488-0002-000 C-2, RB RB 41 2232 S 77 St 478-0000 C-2, RB RB 42 2236 S 76 St 478-00000 C-2	8	8733 W Lincoln Ave	487-0011-000	C-2, RB	C-2
11         8717 W Lincoln Ave         487-0014-000         C-2, RB         C-2           12         87** W Lincoln Ave         487-0017-001         C-2, RB         C-2           13         2319 S 86 St         487-0023-003         C-2, RB         RB           14         2317 S 85 St         487-0028-001         C-2, RB         RB           15         8516 W Lincoln Ave         478-0493-001         C-2, RB         RC           16         2316 S 85 St         487-0003-003         C-2, RB         RB           17         8416-18 W Lincoln Ave         478-0492-000         C-2, RB         C-2           18         2237-39 S 84 St         478-0492-000         C-2, RB         C-2           19         2315 S 84 St         487-0004-001         C-2, RB         RB           20         2316 S 84 St         488-0373-001         C-2, RB         RB           21         2319-21 S 83 St         488-0352-000         C-2, RB         RB           22         2312 S 83 St         488-0345-000         C-2, RB         RB           23         2322-24 S 83 St         488-0327-000         C-2, RB         RB           24         2321 S 82 St         488-0241-001         C-2, RB         RB <td>9</td> <td>8727 W Lincoln Ave</td> <td>487-0012-000</td> <td>C-2, RB</td> <td>C-2</td>	9	8727 W Lincoln Ave	487-0012-000	C-2, RB	C-2
12 87** W Lincoln Ave 487-0017-001 C-2, RB RB RB   13 2319 S 86 St 487-0023-003 C-2, RB RB   14 2317 S 85 St 487-0028-001 C-2, RB RB   15 8516 W Lincoln Ave 478-0493-001 C-2, RB RB   16 2316 S 85 St 487-0003-003 C-2, RB RB   17 8416-18 W Lincoln Ave 478-0490-000 C-2, RB C-2   18 2237-39 S 84 St 478-0492-000 C-2, RB C-2   19 2315 S 84 St 487-0004-001 C-2, RB RB   20 2316 S 84 St 487-0004-001 C-2, RB RB   20 2316 S 84 St 488-0373-001 C-2, RB RB   21 2319-21 S 83 St 488-0352-000 C-2, RB RB   22 2312 S 83 St 488-0345-000 C-2, RB RB   23 2322-24 S 83 St 488-0344-001 C-2, RB RB   24 2321 S 82 St 488-0344-001 C-2, RB RB   25 2318-20 S 82 St 488-0242-001 C-2, RB RB   26 2317 S 81 St 488-0242-001 C-2, RB RB   27 2234 S 81 St 488-0261-000 C-2, RB RB   28 2316 S 81 St 488-0261-000 C-2, RB RB   29 2237 S 80 St 477-0614-000 C-2, RB RB   29 2237 S 80 St 477-0614-000 C-2, RB RB   30 2323 S 80 St 477-0595-000 C-2, RB RB   31 2240 S 80 St 477-0595-000 C-2, RB RB   32 2233 S 79 St 477-0596-000 C-2, RB RB   33 2240 S 79 St 477-0576-000 C-2, RB RB   34 2241 S 78 St 477-0576-000 C-2, RB RB   35 2236 S 78 St 477-0579-001 C-2, RB RB   36 2240 S 78 ST 477-0576-000 C-2, RB RB   37 7726 W Lincoln Ave 477-0554-000 C-2, RB RB   38 7718 W Lincoln Ave 477-0553-000 C-2, RB RB   39 2233-35 S 77 St 477-0550-000 C-2, RB RB   40 22315 S 77 St 488-0025-000 C-2, RB RB   41 2232 S 77 St 488-0025-000 C-2, RB RB   42 2316 S 78 St 477-0550-001 C-2, RB RB   43 2255-57 S 76 St 477-0550-000 C-2, RB RB   44 2316 S 77 St 488-0025-000 C-2, RB RB   45 2256 S 76 St 476-0660-000 C-2, RB RB   46 2256 S 76 St 476-0660-000 C-2, RB RB   47 2256 S 76 St 476-0660-000 C-2, RB RB   48 2256 S 76 St 476-0660-000 C-2, RB RB   48 2256 S 76 St 476-0660-000 C-2, RB RB   48 2255-57 S 76 St 477-05000 C-2, RB RB   48 2255-57 S 76 St 477-05000 C-2, RB RB   48 2255-57 S 76 St 477-05000 C-2, RB RB   48 2255-57 S 76 St 477-05000 C-2, RB RB   48 2255-57 S 76 St 477-05000 C-2, RB RB   48 2255-57 S 76 St 477-05000 C-2, RB RB   48 2255-57 S 76 St 477-05000 C-2, RB RB   48 2255-57 S 76	10	8723 W Lincoln Ave	487-0013-000	C-2, RB	C-2
13	11	8717 W Lincoln Ave	487-0014-000	C-2, RB	C-2
14       2317 S 85 St       487-0028-001       C-2, RB       RB         15       8516 W Lincoln Ave       478-0493-001       C-2, RB       RC         16       2316 S 85 St       487-0003-003       C-2, RB       RB         17       8416-18 W Lincoln Ave       478-0490-000       C-2, RB       C-2         18       2237-39 S 84 St       478-0492-000       C-2, RB       C-2         19       2315 S 84 St       487-0004-001       C-2, RB       RB         20       2316 S 84 St       488-0352-000       C-2, RB       RB         21       2319-21 S 83 St       488-0345-000       C-2, RB       RB         22       2312 S 83 St       488-0345-000       C-2, RB       RB         23       2322-24 S 83 St       488-0344-001       C-2, RB       RB         24       2321 S 82 St       488-0327-000       C-2, RB       RB         25       2318-20 S 82 St       488-0261-000       C-2, RB       RB         26       2317 S 81 St       488-0218-000       C-2, RB       RB         27       2234 S 81 St       477-0614-000       C-2, RB       RB         28       2316 S 81 St       477-05900       C-2, RB       RB <td>12</td> <td>87** W Lincoln Ave</td> <td>487-0017-001</td> <td>C-2, RB</td> <td>C-2</td>	12	87** W Lincoln Ave	487-0017-001	C-2, RB	C-2
15         8516 W Lincoln Ave         478-0493-001         C-2, RB         RB           16         2316 S 85 St         487-0003-003         C-2, RB         RB           17         8416-18 W Lincoln Ave         478-0490-000         C-2, RB         C-2           18         2237-39 S 84 St         478-0492-000         C-2, RB         C-2           19         2315 S 84 St         487-0004-001         C-2, RB         RB           20         2316 S 84 St         488-0373-001         C-2, RB         RB           21         2319-21 S 83 St         488-0352-000         C-2, RB         RB           21         2319-21 S 83 St         488-0345-000         C-2, RB         RB           23         2322-24 S 83 St         488-0344-001         C-2, RB         RB           23         2322-24 S 83 St         488-0344-001         C-2, RB         RB           24         2321 S 82 St         488-0341-000         C-2, RB         RB           25         2318-20 S 82 St         488-0241-000         C-2, RB         RB           26         2317 S 81 St         477-0614-000         C-2, RB         RB           27         2234 S 80 St         477-05900         C-2, RB         RB </td <td>13</td> <td>2319 S 86 St</td> <td>487-0023-003</td> <td>C-2, RB</td> <td>RB</td>	13	2319 S 86 St	487-0023-003	C-2, RB	RB
16       2316 S 85 St       487-0003-003       C-2, RB       RB         17       8416-18 W Lincoln Ave       478-0490-000       C-2, RB       C-2         18       2237-39 S 84 St       478-0492-000       C-2, RB       C-2         19       2315 S 84 St       487-0004-001       C-2, RB       RB         20       2316 S 84 St       488-0373-001       C-2, RB       RB         21       2319-21 S 83 St       488-0352-000       C-2, RB       RB         22       2312 S 83 St       488-0345-000       C-2, RB       RB         23       2322-24 S 83 St       488-0344-001       C-2, RB       RB         24       2321 S 82 St       488-0344-001       C-2, RB       RB         25       2318-20 S 82 St       488-0242-001       C-2, RB       RB         26       2317 S 81 St       488-0218-000       C-2, RB       RB         27       2234 S 81 St       488-0218-000       C-2, RB       RB         28       2316 S 81 St       477-0614-000       C-2, RB       RB         30       2323 S 80 St       477-0595-000       C-2, RB       RB         31       2240 S 79 St       477-0599-001       C-2, RB       RB	14	2317 S 85 St	487-0028-001	C-2, RB	RB
17       8416-18 W Lincoln Ave       478-0490-000       C-2, RB       C-2         18       2237-39 S 84 St       478-0492-000       C-2, RB       C-2         19       2315 S 84 St       487-0004-001       C-2, RB       RB         20       2316 S 84 St       488-0373-001       C-2, RB       RB         21       2319-21 S 83 St       488-0352-000       C-2, RB       RB         22       2312 S 83 St       488-0345-000       C-2, RB       RB         23       2322-24 S 83 St       488-0345-000       C-2, RB       RB         24       2321 S 82 St       488-0327-000       C-2, RB       RB         25       2318-20 S 82 St       488-0221-000       C-2, RB       RB         26       2317 S 81 St       488-0221-000       C-2, RB       RB         27       2234 S 81 St       477-0614-000       C-2, RB       RB         28       2316 S 81 St       477-0510-000       C-2, RB       RB         30       2323 S 80 St       477-0595-000       C-2, RB       RB         31       2240 S 80 St       477-0595-000       C-2, RB       RB         32       2233 S 79 St       477-0570-000       C-2, RB       RB	15	8516 W Lincoln Ave	478-0493-001	C-2, RB	RC
18       2237-39 S 84 St       478-0492-000       C-2, RB       C-2         19       2315 S 84 St       487-0004-001       C-2, RB       RB         20       2316 S 84 St       488-0373-001       C-2, RB       RB         21       2319-21 S 83 St       488-0352-000       C-2, RB       RB         22       2312 S 83 St       488-0345-000       C-2, RB       RB         23       2322-24 S 83 St       488-0344-001       C-2, RB       RB         24       2321 S 82 St       488-0327-000       C-2, RB       RB         25       2318-20 S 82 St       488-0327-000       C-2, RB       RB         26       2317 S 81 St       488-0242-001       C-2, RB       RB         27       2234 S 81 St       488-0261-000       C-2, RB       RB         28       2316 S 81 St       488-0218-000       C-2, RB       RB         29       2237 S 80 St       477-0614-000       C-2, RB       RB         30       2323 S 80 St       477-0595-000       C-2, RB       RB         31       2240 S 80 St       477-0595-000       C-2, RB       RB         32       2233 S 79 St       477-0579-001       C-2, RB       RB	16	2316 S 85 St	487-0003-003	C-2, RB	RB
18       2237-39 S 84 St       478-0492-000       C-2, RB       C-2         19       2315 S 84 St       487-0004-001       C-2, RB       RB         20       2316 S 84 St       488-0373-001       C-2, RB       RB         21       2319-21 S 83 St       488-0352-000       C-2, RB       RB         22       2312 S 83 St       488-0345-000       C-2, RB       RB         23       2322-24 S 83 St       488-0347-000       C-2, RB       RB         24       2321 S 82 St       488-0327-000       C-2, RB       RB         25       2318-20 S 82 St       488-0242-001       C-2, RB       RB         26       2317 S 81 St       488-0261-000       C-2, RB       RB         27       2234 S 81 St       488-0218-000       C-2, RB       RB         28       2316 S 81 St       488-0218-000       C-2, RB       RB         29       2237 S 80 St       477-0610-000       C-2, RB       RB         30       2323 S 80 St       477-0595-000       C-2, RB       RB         31       2240 S 80 St       477-0595-000       C-2, RB       RB         32       2233 S 79 St       477-0576-000       C-2, RB       RB	17	8416-18 W Lincoln Ave	478-0490-000	C-2, RB	C-2
20	18	2237-39 S 84 St	478-0492-000		C-2
21	19	2315 S 84 St	487-0004-001	C-2, RB	RB
22       2312 S 83 St       488-0345-000       C-2, RB       RB         23       2322-24 S 83 St       488-0344-001       C-2, RB       RB         24       2321 S 82 St       488-0327-000       C-2, RB       RB         25       2318-20 S 82 St       488-0242-001       C-2, RB       RB         26       2317 S 81 St       488-0242-000       C-2, RB       RB         27       2234 S 81 St       477-0614-000       C-2, RB       RB         28       2316 S 81 St       488-0218-000       C-2, RB       RB         29       2237 S 80 St       477-0610-000       C-2, RB       RB         30       2323 S 80 St       477-0836-000       C-2, RB       RB         31       2240 S 80 St       477-0595-000       C-2, RB       RB         32       2233 S 79 St       477-0591-000       C-2, RB       RB         33       2240 S 79 St       477-0579-001       C-2, RB       RB         34       2241 S 78 St       477-0557-000       C-2, RB       RB         35       2236 S 78 St       477-0556-000       C-2, RB       RB         36       2240 S 78 ST       477-0550-001       C-2, RB       RB <td< td=""><td>20</td><td>2316 S 84 St</td><td>488-0373-001</td><td>C-2, RB</td><td>RB</td></td<>	20	2316 S 84 St	488-0373-001	C-2, RB	RB
23       2322-24 S 83 St       488-0344-001       C-2, RB       RB         24       2321 S 82 St       488-0327-000       C-2, RB       RB         25       2318-20 S 82 St       488-0242-001       C-2, RB       RB         26       2317 S 81 St       488-0261-000       C-2, RB       RB         27       2234 S 81 St       477-0614-000       C-2, RB       RB         28       2316 S 81 St       488-0218-000       C-2, RB       RB         29       2237 S 80 St       477-0610-000       C-2, RB       RB         30       2323 S 80 St       477-0595-000       C-2, RB       RB         31       2240 S 80 St       477-0595-000       C-2, RB       RB         32       2233 S 79 St       477-0591-000       C-2, RB       RB         33       2240 S 79 St       477-0579-001       C-2, RB       RB         34       2241 S 78 St       477-0576-000       C-2, RB       RB         35       2236 S 78 St       477-0556-000       C-2, RB       RB         36       2240 S 77 St       477-0550-001       C-2, RB       RB         37       7726 W Lincoln Ave       477-0550-001       C-2, RB       RB	21	2319-21 S 83 St	488-0352-000	C-2, RB	RB
24       2321 S 82 St       488-0327-000       C-2, RB       RB         25       2318-20 S 82 St       488-0242-001       C-2, RB       RB         26       2317 S 81 St       488-0261-000       C-2, RB       RB         27       2234 S 81 St       477-0614-000       C-2, RB       RB         28       2316 S 81 St       488-0218-000       C-2, RB       RB         29       2237 S 80 St       477-0610-000       C-2, RB       RB         30       2323 S 80 St       477-0595-000       C-2, RB       RB         31       2240 S 80 St       477-0595-000       C-2, RB       RB         32       2233 S 79 St       477-0591-000       C-2, RB       RB         33       2240 S 79 St       477-0576-000       C-2, RB       RB         34       2241 S 78 St       477-0576-000       C-2, RB       RB         35       2236 S 78 St       477-0556-000       C-2, RB       RB         36       2240 S 78 ST       477-0554-000       C-2, RB       RB         37       7726 W Lincoln Ave       477-0550-001       C-2, RB       RB         39       2233-35 S 77 St       477-0550-001       C-2, RB       RB	22	2312 S 83 St	488-0345-000	C-2, RB	RB
25       2318-20 S 82 St       488-0242-001       C-2, RB       RB         26       2317 S 81 St       488-0261-000       C-2, RB       RB         27       2234 S 81 St       477-0614-000       C-2, RB       RB         28       2316 S 81 St       488-0218-000       C-2, RB       RB         29       2237 S 80 St       477-0610-000       C-2, RB       RB         30       2323 S 80 St       477-0836-000       C-2, RB       RB         31       2240 S 80 St       477-0595-000       C-2, RB       RB         32       2233 S 79 St       477-0591-000       C-2, RB       RB         33       2240 S 79 St       477-0579-001       C-2, RB       RB         34       2241 S 78 St       477-0576-000       C-2, RB       RB         35       2236 S 78 St       477-0557-000       C-2, RB       RB         36       2240 S 78 ST       477-0554-000       C-2, RB       RB         37       7726 W Lincoln Ave       477-0553-000       C-2, RB       RB         39       2233-35 S 77 St       477-0550-001       C-2, RB       RB         40       2317 S 77 St       488-0046-000       C-2, RB       RB	23	2322-24 S 83 St	488-0344-001	C-2, RB	RB
26       2317 S 81 St       488-0261-000       C-2, RB       RB         27       2234 S 81 St       477-0614-000       C-2, RB       RB         28       2316 S 81 St       488-0218-000       C-2, RB       RB         29       2237 S 80 St       477-0610-000       C-2, RB       RB         30       2323 S 80 St       477-0836-000       C-2, RB       RB         31       2240 S 80 St       477-0595-000       C-2, RB       RB         32       2233 S 79 St       477-0591-000       C-2, RB       RB         33       2240 S 79 St       477-0579-001       C-2, RB       RB         34       2241 S 78 St       477-0576-000       C-2, RB       RB         35       2236 S 78 St       477-0557-000       C-2, RB       RB         36       2240 S 78 ST       477-0556-000       C-2, RB       RB         37       7726 W Lincoln Ave       477-0554-000       C-2, RB       RB         38       7718 W Lincoln Ave       477-0550-001       C-2, RB       RB         40       2317 S 77 St       488-0046-000       C-2, RB       RB         41       2232 S 77 St       477-0540-000       C-2, RB       RB	24	2321 S 82 St	488-0327-000	C-2, RB	RB
27       2234 S 81 St       477-0614-000       C-2, RB       RB         28       2316 S 81 St       488-0218-000       C-2, RB       RB         29       2237 S 80 St       477-0610-000       C-2, RB       RB         30       2323 S 80 St       477-0836-000       C-2, RB       RB         31       2240 S 80 St       477-0595-000       C-2, RB       RB         32       2233 S 79 St       477-0591-000       C-2, RB       RB         33       2240 S 79 St       477-0579-001       C-2, RB       RB         34       2241 S 78 St       477-0576-000       C-2, RB       RB         35       2236 S 78 St       477-0557-000       C-2, RB       RB         36       2240 S 78 ST       477-0556-000       C-2, RB       RB         37       7726 W Lincoln Ave       477-0554-000       C-2, RB       RB         38       7718 W Lincoln Ave       477-0550-001       C-2, RB       RB         40       2317 S 77 St       488-0046-000       C-2, RB       RB         41       2232 S 77 St       477-0540-000       C-2, RB       RB         42       2316 S 77 St       488-0025-000       C-2, RB       RB	25	2318-20 S 82 St	488-0242-001	C-2, RB	RB
28       2316 S 81 St       488-0218-000       C-2, RB       RB         29       2237 S 80 St       477-0610-000       C-2, RB       RB         30       2323 S 80 St       477-0836-000       C-2, RB       RB         31       2240 S 80 St       477-0595-000       C-2, RB       RB         32       2233 S 79 St       477-0591-000       C-2, RB       RB         33       2240 S 79 St       477-0579-001       C-2, RB       RB         34       2241 S 78 St       477-0576-000       C-2, RB       RB         35       2236 S 78 St       477-0557-000       C-2, RB       RB         36       2240 S 78 ST       477-0556-000       C-2, RB       RB         37       7726 W Lincoln Ave       477-0554-000       C-2, RB       RB         38       7718 W Lincoln Ave       477-0553-000       C-2, RB       RB         39       2233-35 S 77 St       477-0550-001       C-2, RB       RB         40       2317 S 77 St       488-0046-000       C-2, RB       RB         41       2232 S 77 St       477-0540-000       C-2, RB       RB         42       2316 S 77 St       488-0025-000       C-2, RB       RB	26	2317 S 81 St	488-0261-000	C-2, RB	RB
29       2237 S 80 St       477-0610-000       C-2, RB       RB         30       2323 S 80 St       477-0836-000       C-2, RB       RB         31       2240 S 80 St       477-0595-000       C-2, RB       RB         32       2233 S 79 St       477-0591-000       C-2, RB       RB         33       2240 S 79 St       477-0579-001       C-2, RB       RB         34       2241 S 78 St       477-0576-000       C-2, RB       RB         35       2236 S 78 St       477-0557-000       C-2, RB       RB         36       2240 S 78 ST       477-0556-000       C-2, RB       RB         37       7726 W Lincoln Ave       477-0554-000       C-2, RB       RB         38       7718 W Lincoln Ave       477-0550-001       C-2, RB       RB         40       2317 S 77 St       488-0046-000       C-2, RB       RB         41       2232 S 77 St       477-0540-000       C-2, RB       RB         42       2316 S 77 St       488-0025-000       C-2, RB       RB         43       2255-57 S 76 St       477-0820-000       C-2, RB       RB         44       2315 S 76 St       476-0660-000       C-2, RB       RB <td>27</td> <td>2234 S 81 St</td> <td>477-0614-000</td> <td>C-2, RB</td> <td>RB</td>	27	2234 S 81 St	477-0614-000	C-2, RB	RB
30	28	2316 S 81 St	488-0218-000	C-2, RB	RB
31       2240 S 80 St       477-0595-000       C-2, RB       RB         32       2233 S 79 St       477-0591-000       C-2, RB       RB         33       2240 S 79 St       477-0579-001       C-2, RB       RB         34       2241 S 78 St       477-0576-000       C-2, RB       RB         35       2236 S 78 St       477-0557-000       C-2, RB       RB         36       2240 S 78 ST       477-0556-000       C-2, RB       RB         37       7726 W Lincoln Ave       477-0554-000       C-2, RB       RB         38       7718 W Lincoln Ave       477-0553-000       C-2, RB       RB         39       2233-35 S 77 St       477-0550-001       C-2, RB       RB         40       2317 S 77 St       488-0046-000       C-2, RB       RB         41       2232 S 77 St       477-0540-000       C-2, RB       RB         42       2316 S 77 St       488-0025-000       C-2, RB       RB         43       2255-57 S 76 St       477-0820-000       C-2, RB       RB         44       2315 S 76 St       488-0002-003       C-2, RB       RB         45       2256 S 76 St       476-0660-000       C-2, RB       RB <td>29</td> <td>2237 S 80 St</td> <td>477-0610-000</td> <td>C-2, RB</td> <td>RB</td>	29	2237 S 80 St	477-0610-000	C-2, RB	RB
32       2233 S 79 St       477-0591-000       C-2, RB       RB         33       2240 S 79 St       477-0579-001       C-2, RB       RB         34       2241 S 78 St       477-0576-000       C-2, RB       RB         35       2236 S 78 St       477-0557-000       C-2, RB       RB         36       2240 S 78 ST       477-0556-000       C-2, RB       RB         37       7726 W Lincoln Ave       477-0554-000       C-2, RB       RB         38       7718 W Lincoln Ave       477-0553-000       C-2, RB       RB         39       2233-35 S 77 St       477-0550-001       C-2, RB       RB         40       2317 S 77 St       488-0046-000       C-2, RB       RB         41       2232 S 77 St       477-0540-000       C-2, RB       RB         42       2316 S 77 St       488-0025-000       C-2, RB       RB         43       2255-57 S 76 St       477-0820-000       C-2, RB       RB         44       2315 S 76 St       488-0002-003       C-2, RB       RB         45       2256 S 76 St       476-0660-000       C-2, RB       RB	30	2323 S 80 St	477-0836-000	C-2, RB	RB
33	31	2240 S 80 St	477-0595-000	C-2, RB	RB
34       2241 S 78 St       477-0576-000       C-2, RB       RB         35       2236 S 78 St       477-0557-000       C-2, RB       RB         36       2240 S 78 ST       477-0556-000       C-2, RB       RB         37       7726 W Lincoln Ave       477-0554-000       C-2, RB       RB         38       7718 W Lincoln Ave       477-0553-000       C-2, RB       RB         39       2233-35 S 77 St       477-0550-001       C-2, RB       RB         40       2317 S 77 St       488-0046-000       C-2, RB       RB         41       2232 S 77 St       477-0540-000       C-2, RB       RB         42       2316 S 77 St       488-0025-000       C-2, RB       RB         43       2255-57 S 76 St       477-0820-000       C-2, RB       RB         44       2315 S 76 St       488-0002-003       C-2, RB       RB         44       2315 S 76 St       476-0660-000       C-2, RB       RB	32	2233 S 79 St	477-0591-000	C-2, RB	RB
35       2236 S 78 St       477-0557-000       C-2, RB       RB         36       2240 S 78 ST       477-0556-000       C-2, RB       RB         37       7726 W Lincoln Ave       477-0554-000       C-2, RB       RB         38       7718 W Lincoln Ave       477-0553-000       C-2, RB       RB         39       2233-35 S 77 St       477-0550-001       C-2, RB       RB         40       2317 S 77 St       488-0046-000       C-2, RB       RB         41       2232 S 77 St       477-0540-000       C-2, RB       RB         42       2316 S 77 St       488-0025-000       C-2, RB       RB         43       2255-57 S 76 St       477-0820-000       C-2, RB       RB         44       2315 S 76 St       488-0002-003       C-2, RB       C-2         45       2256 S 76 St       476-0660-000       C-2, RB       RB	33	2240 S 79 St	477-0579-001	C-2, RB	RB
36       2240 S 78 ST       477-0556-000       C-2, RB       RB         37       7726 W Lincoln Ave       477-0554-000       C-2, RB       RB         38       7718 W Lincoln Ave       477-0553-000       C-2, RB       RB         39       2233-35 S 77 St       477-0550-001       C-2, RB       RB         40       2317 S 77 St       488-0046-000       C-2, RB       RB         41       2232 S 77 St       477-0540-000       C-2, RB       RB         42       2316 S 77 St       488-0025-000       C-2, RB       RB         43       2255-57 S 76 St       477-0820-000       C-2, RB       RB         44       2315 S 76 St       488-0002-003       C-2, RB       C-2         45       2256 S 76 St       476-0660-000       C-2, RB       RB	34	2241 S 78 St	477-0576-000	C-2, RB	RB
37       7726 W Lincoln Ave       477-0554-000       C-2, RB       RB         38       7718 W Lincoln Ave       477-0553-000       C-2, RB       RB         39       2233-35 S 77 St       477-0550-001       C-2, RB       RB         40       2317 S 77 St       488-0046-000       C-2, RB       RB         41       2232 S 77 St       477-0540-000       C-2, RB       RB         42       2316 S 77 St       488-0025-000       C-2, RB       RB         43       2255-57 S 76 St       477-0820-000       C-2, RB       RB         44       2315 S 76 St       488-0002-003       C-2, RB       C-2         45       2256 S 76 St       476-0660-000       C-2, RB       RB	35	2236 S 78 St	477-0557-000	C-2, RB	RB
38       7718 W Lincoln Ave       477-0553-000       C-2, RB       RB         39       2233-35 S 77 St       477-0550-001       C-2, RB       RB         40       2317 S 77 St       488-0046-000       C-2, RB       RB         41       2232 S 77 St       477-0540-000       C-2, RB       RB         42       2316 S 77 St       488-0025-000       C-2, RB       RB         43       2255-57 S 76 St       477-0820-000       C-2, RB       RB         44       2315 S 76 St       488-0002-003       C-2, RB       C-2         45       2256 S 76 St       476-0660-000       C-2, RB       RB	36	2240 S 78 ST	477-0556-000	C-2, RB	RB
39	37	7726 W Lincoln Ave	477-0554-000	C-2, RB	RB
40       2317 S 77 St       488-0046-000       C-2, RB       RB         41       2232 S 77 St       477-0540-000       C-2, RB       RB         42       2316 S 77 St       488-0025-000       C-2, RB       RB         43       2255-57 S 76 St       477-0820-000       C-2, RB       RB         44       2315 S 76 St       488-0002-003       C-2, RB       C-2         45       2256 S 76 St       476-0660-000       C-2, RB       RB	38	7718 W Lincoln Ave	477-0553-000	C-2, RB	RB
41       2232 S 77 St       477-0540-000       C-2, RB       RB         42       2316 S 77 St       488-0025-000       C-2, RB       RB         43       2255-57 S 76 St       477-0820-000       C-2, RB       RB         44       2315 S 76 St       488-0002-003       C-2, RB       C-2         45       2256 S 76 St       476-0660-000       C-2, RB       RB	39	2233-35 S 77 St	477-0550-001	C-2, RB	RB
42       2316 S 77 St       488-0025-000       C-2, RB       RB         43       2255-57 S 76 St       477-0820-000       C-2, RB       RB         44       2315 S 76 St       488-0002-003       C-2, RB       C-2         45       2256 S 76 St       476-0660-000       C-2, RB       RB	40	2317 S 77 St	488-0046-000	C-2, RB	RB
43       2255-57 S 76 St       477-0820-000       C-2, RB       RB         44       2315 S 76 St       488-0002-003       C-2, RB       C-2         45       2256 S 76 St       476-0660-000       C-2, RB       RB	41	2232 S 77 St	477-0540-000	C-2, RB	RB
44 2315 S 76 St 488-0002-003 C-2, RB C-2 45 2256 S 76 St 476-0660-000 C-2, RB RB	42	2316 S 77 St	488-0025-000	C-2, RB	RB
45 2256 S 76 St 476-0660-000 C-2, RB RB	43	2255-57 S 76 St	477-0820-000	C-2, RB	RB
· ·	44	2315 S 76 St	488-0002-003	C-2, RB	C-2
46 7530 W Lincoln Ave 476-0659-000 C-2, RB C-2			476-0660-000		
	46	7530 W Lincoln Ave	476-0659-000	C-2, RB	C-2

Map ID	Address	Taxkey	<b>Existing Zoning</b>	<b>Proposed Zoning</b>
47	2316 S 76 St	489-0361-001	C-2, RB	RB
48	2257 S 75 St	476-0655-000	C-2, RB	RB
49	2321 S 75 St	489-0335-000	C-2, RB	RB
50	2318 S 75 St	489-0330-000	C-2, RB	RB
51	2319 S 74 St	489-0307-000	C-2, RB	RB
52	2318 S 74 St	489-0299-000	C-2, RB	RB
53	2323 S 73 St	489-0278-000	C-2, RB	RB
54	2318 S 73 St	489-0270-002	C-2, RB	RB
55	2319 S 72 St	489-0246-000	C-2, RB	RB
EG	2307-2353 S 60 St & 6021-	400 0004 004	C 2 DD	DC
56	6023 W Lincoln Ave	490-0001-001	C-2, RB	RC
57	5923 W Lincoln Ave	491-0148-000	C-2, RB	C-2
58	5909 W Lincoln Ave	491-0147-000	C-2, RB	C-2
59	5330 W Lincoln Ave	474-0012-000	C-2	M-1
60	5318 W Lincoln Ave	474-0011-001	M-1, C-2	M-1
61	5300 W Lincoln Ave	474-0010-002	M-1, C-2	M-1
62	52** W Lincoln Ave	474-0010-005	C-2	M-1
63	5132-5202 W Lincoln Ave	474-0008-003	M-1, C-2	M-1
64	5000-16 W Lincoln Ave	474-0007-003	M-1, C-2	M-1

## Nathan Hale








# 

## 51-5300 Block





# CITY OF WEST ALLIS NOTICE OF PUBLIC HEARING

Tuesday, October 18, 2022 7:00 p.m.

Accurate Auto Alignment 5318 W Lincoln Ave West Allis, WI 53219

NOTICE IS HEREBY GIVEN that the Common Council of the City of West Allis will conduct a public hearing on Tuesday October 18, 2022, at 7:00 P.M., or soon thereafter in the Common Council Chambers of West Allis City Hall, 7525 W. Greenfield Avenue, West Allis, Wisconsin on the:

Ordinance to amend section 19.01, the Official West Allis Zoning Map, for certain properties along the W. Lincoln Ave. corridor in alignment with the 2040 Comprehensive Plan.

Additional project information, comments or questions or concerns can be addressed by emailing <a href="mailto:planning@westalliswi.gov">planning@westalliswi.gov</a> or calling 414-302-8460.

You may express your opinion in writing to the <u>clerk@westalliswi.gov</u>, prior to the meeting, or in person at the public hearing at the above date, time and location.

Dated at West Allis, Wisconsin, this September 16 City Clerk PUBLISH: September 23, 2022 and September 30, 2022 O-2022-0145

#### NONDISCRIMINATION STATEMENT

The City of West Allis does not discriminate against individuals on the basis of race, color, religion, age, marital or veterans' status, sex, national origin, disability or any other legally protected status in the admission or access to, or treatment or employment in, its services, programs or activities.

#### AMERICANS WITH DISABILITIES ACT NOTICE

Upon reasonable notice, the City will furnish appropriate auxiliary aids and services, when necessary, to afford individuals with disabilities an equal opportunity to participate in and enjoy benefits of a service, program or activity provided by the City.

#### LIMITED ENGLISH PROFICIENCY STATEMENT

It is the policy of the City of West Allis to provide language access services to populations of persons with Limited English Proficiency (LEP) who are eligible to be served or likely to be directly affected by our programs. Such services will be focused on providing meaningful access to our programs, services and/or benefits



September 16, 2022

RE: Ordinance to amend section 19.01, the Official West Allis Zoning Map, for certain properties along the W. Lincoln Ave. corridor in alignment with the 2040 Comprehensive Plan

Dear property owner,

This letter is an invitation to attend the public hearing regarding rezoning properties along the Lincoln Ave corridor. Your property has been identified as a potential candidate for rezoning by the City of West Allis Common Council.

Most proposed rezonings will change a property's zoning from "split" (ex: C-2 commercial and RB residential) to the most appropriate district of the two. Properties directly along Lincoln Ave will typically be adjusted to solely a commercial district while properties that are not directly along Lincoln Ave will typically be adjusted to a residential-only district.

The proposed zoning changes are intended to:

- 1. Eliminate split zoning (where a single property is in multiple zoning districts) to avoid confusion
- 2. Align the corridor's zoning with the 2040 Comprehensive Plan and Future Land Use Map
- 3. Encourage more organized and consistent development
- 4. Guide future development towards the City's vision of a vibrant, active, commercial and residential mixed-use corridor

#### What this means for you

Zoning districts determine what uses are allowed and how a given property can be built upon. In most cases, rezoned properties will be unaffected. If rezoned, any existing uses will be allowed to continue to operate. Rezoning may impact what a property can be used for in the future and how new structures on the property can be built.

#### **Public Meeting Information**

Location: City Hall, 7525 W. Greenfield Ave.

Date: Tuesday, October 18

**Time:** 7:00 pm

If you have questions, please contact the Planning & Zoning office at <u>planning@westalliswi.gov</u>, or by calling Steve Schaer at (414) 302-8466 or Zac Roder at (414) 302-8465.

Steven J. Schaer, AICP


Manager, Planning & Zoning Office


City of West Allis

	LIIICOIII A	C Communic	ixczoiiiig.	•
Map ID	Address	Taxkey	<b>Existing Zoning</b>	Proposed Zoning
1	11601 W Lincoln Ave - 2606-10 S 117 St	483-9999-002	RA-1, RA-3, RC	RC
2	9333 W Lincoln Ave	486-0012-001	RA-3, RC	C-2
3	2213 S 93 St	479-0775-000	C-2, RB	RB
4	2214 S 93 St	479-0802-000	C-2, RB	RB
5	2215 S 92 St	479-0796-000	C-2, RB	RB
6	9121-27 W Lincoln Ave	487-0091-000	C-2, RB	C-2
7	9105 W Lincoln Ave	487-0088-001	C-2, RB	C-2
8	8733 W Lincoln Ave	487-0011-000	C-2, RB	C-2
9	8727 W Lincoln Ave	487-0012-000	C-2, RB	C-2
10	8723 W Lincoln Ave	487-0013-000	C-2, RB	C-2
11	8717 W Lincoln Ave	487-0014-000	C-2, RB	C-2
12	87** W Lincoln Ave	487-0017-001	C-2, RB	C-2
13	2319 S 86 St	487-0023-003	C-2, RB	RB
14	2317 S 85 St	487-0028-001	C-2, RB	RB
15	8516 W Lincoln Ave	478-0493-001	C-2, RB	RC
16	2316 S 85 St	487-0003-003	C-2, RB	RB
17	8416-18 W Lincoln Ave	478-0490-000	C-2, RB	C-2
18	2237-39 S 84 St	478-0492-000	C-2, RB	C-2
19	2315 S 84 St	487-0004-001	C-2, RB	RB
20	2316 S 84 St	488-0373-001	C-2, RB	RB
21	2319-21 S 83 St	488-0352-000	C-2, RB	RB
22	2312 S 83 St	488-0345-000	C-2, RB	RB
23	2322-24 S 83 St	488-0344-001	C-2, RB	RB
24	2321 S 82 St	488-0327-000	C-2, RB	RB
25	2318-20 S 82 St	488-0242-001	C-2, RB	RB
26	2317 S 81 St	488-0261-000	C-2, RB	RB
27	2234 S 81 St	477-0614-000	C-2, RB	RB
28	2316 S 81 St	488-0218-000	C-2, RB	RB
29	2237 S 80 St	477-0610-000	C-2, RB	RB
30	2323 S 80 St	477-0836-000	C-2, RB	RB
31	2240 S 80 St	477-0595-000	C-2, RB	RB
32	2233 S 79 St	477-0591-000	C-2, RB	RB
33	2240 S 79 St	477-0579-001	C-2, RB	RB
34	2241 S 78 St	477-0576-000	C-2, RB	RB
35	2236 S 78 St	477-0557-000	C-2, RB	RB
36	2240 S 78 ST	477-0556-000	C-2, RB	RB
37	7726 W Lincoln Ave	477-0554-000	C-2, RB	RB
38	7718 W Lincoln Ave	477-0553-000	C-2, RB	RB
39	2233-35 S 77 St	477-0550-001	C-2, RB	RB
40	2317 S 77 St	488-0046-000	C-2, RB	RB
41	2232 S 77 St	477-0540-000	C-2, RB	RB
42	2316 S 77 St	488-0025-000	C-2, RB	RB
43	2255-57 S 76 St	477-0820-000	C-2, RB	RB
44	2315 S 76 St	488-0002-003	C-2, RB	C-2
45	2256 S 76 St	476-0660-000	C-2, RB	RB
46	7530 W Lincoln Ave	476-0659-000	C-2, RB	C-2

Map ID	Address	Taxkey	<b>Existing Zoning</b>	<b>Proposed Zoning</b>
47	2316 S 76 St	489-0361-001	C-2, RB	RB
48	2257 S 75 St	476-0655-000	C-2, RB	RB
49	2321 S 75 St	489-0335-000	C-2, RB	RB
50	2318 S 75 St	489-0330-000	C-2, RB	RB
51	2319 S 74 St	489-0307-000	C-2, RB	RB
52	2318 S 74 St	489-0299-000	C-2, RB	RB
53	2323 S 73 St	489-0278-000	C-2, RB	RB
54	2318 S 73 St	489-0270-002	C-2, RB	RB
55	2319 S 72 St	489-0246-000	C-2, RB	RB
EG	2307-2353 S 60 St & 6021-	400 0004 004	C 2 DD	DC.
56	6023 W Lincoln Ave	490-0001-001	C-2, RB	RC
57	5923 W Lincoln Ave	491-0148-000	C-2, RB	C-2
58	5909 W Lincoln Ave	491-0147-000	C-2, RB	C-2
59	5330 W Lincoln Ave	474-0012-000	C-2	M-1
60	5318 W Lincoln Ave	474-0011-001	M-1, C-2	M-1
61	5300 W Lincoln Ave	474-0010-002	M-1, C-2	M-1
62	52** W Lincoln Ave	474-0010-005	C-2	M-1
63	5132-5202 W Lincoln Ave	474-0008-003	M-1, C-2	M-1
64	5000-16 W Lincoln Ave	474-0007-003	M-1, C-2	M-1

## Nathan Hale








# 

## 51-5300 Block





# CITY OF WEST ALLIS NOTICE OF PUBLIC HEARING

Tuesday, October 18, 2022 7:00 p.m.

MJOB Properties, LLC 5300 W Lincoln Ave West Allis, WI 53219

NOTICE IS HEREBY GIVEN that the Common Council of the City of West Allis will conduct a public hearing on Tuesday October 18, 2022, at 7:00 P.M., or soon thereafter in the Common Council Chambers of West Allis City Hall, 7525 W. Greenfield Avenue, West Allis, Wisconsin on the:

Ordinance to amend section 19.01, the Official West Allis Zoning Map, for certain properties along the W. Lincoln Ave. corridor in alignment with the 2040 Comprehensive Plan.

Additional project information, comments or questions or concerns can be addressed by emailing <a href="mailto:planning@westalliswi.gov">planning@westalliswi.gov</a> or calling 414-302-8460.

You may express your opinion in writing to the <u>clerk@westalliswi.gov</u>, prior to the meeting, or in person at the public hearing at the above date, time and location.

Dated at West Allis, Wisconsin, this September 16 City Clerk PUBLISH: September 23, 2022 and September 30, 2022 O-2022-0145

#### NONDISCRIMINATION STATEMENT

The City of West Allis does not discriminate against individuals on the basis of race, color, religion, age, marital or veterans' status, sex, national origin, disability or any other legally protected status in the admission or access to, or treatment or employment in, its services, programs or activities.

#### AMERICANS WITH DISABILITIES ACT NOTICE

Upon reasonable notice, the City will furnish appropriate auxiliary aids and services, when necessary, to afford individuals with disabilities an equal opportunity to participate in and enjoy benefits of a service, program or activity provided by the City.

#### LIMITED ENGLISH PROFICIENCY STATEMENT

It is the policy of the City of West Allis to provide language access services to populations of persons with Limited English Proficiency (LEP) who are eligible to be served or likely to be directly affected by our programs. Such services will be focused on providing meaningful access to our programs, services and/or benefits



September 16, 2022

RE: Ordinance to amend section 19.01, the Official West Allis Zoning Map, for certain properties along the W. Lincoln Ave. corridor in alignment with the 2040 Comprehensive Plan

Dear property owner,

This letter is an invitation to attend the public hearing regarding rezoning properties along the Lincoln Ave corridor. Your property has been identified as a potential candidate for rezoning by the City of West Allis Common Council.

Most proposed rezonings will change a property's zoning from "split" (ex: C-2 commercial and RB residential) to the most appropriate district of the two. Properties directly along Lincoln Ave will typically be adjusted to solely a commercial district while properties that are not directly along Lincoln Ave will typically be adjusted to a residential-only district.

The proposed zoning changes are intended to:

- 1. Eliminate split zoning (where a single property is in multiple zoning districts) to avoid confusion
- 2. Align the corridor's zoning with the 2040 Comprehensive Plan and Future Land Use Map
- 3. Encourage more organized and consistent development
- 4. Guide future development towards the City's vision of a vibrant, active, commercial and residential mixed-use corridor

#### What this means for you

Zoning districts determine what uses are allowed and how a given property can be built upon. In most cases, rezoned properties will be unaffected. If rezoned, any existing uses will be allowed to continue to operate. Rezoning may impact what a property can be used for in the future and how new structures on the property can be built.

#### **Public Meeting Information**

**Location:** City Hall, 7525 W. Greenfield Ave.

**Date:** Tuesday, October 18

**Time:** 7:00 pm

If you have questions, please contact the Planning & Zoning office at <u>planning@westalliswi.gov</u>, or by calling Steve Schaer at (414) 302-8466 or Zac Roder at (414) 302-8465.

Steven J. Schaer, AICP


Manager, Planning & Zoning Office

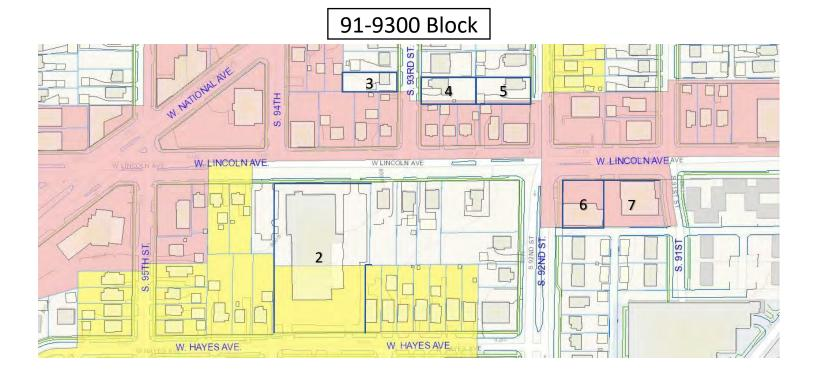
City of West Allis

11601 W Lincoln Ave - 2606-10 S 117 St	Map ID	Address	Taxkey	Existing Zoning	
2005-105 T17 ST 2 9333 W Lincoln Ave 486-0012-001 RA-3, RC C-2 3 2213 S 93 St 479-0775-000 C-2, RB RB 4 2214 S 93 St 479-0802-000 C-2, RB RB 5 2215 S 92 St 479-096-000 C-2, RB RB 6 9121-27 W Lincoln Ave 487-0091-000 C-2, RB C-2 7 9105 W Lincoln Ave 487-0091-000 C-2, RB C-2 8 8733 W Lincoln Ave 487-0011-000 C-2, RB C-2 9 8727 W Lincoln Ave 487-0012-000 C-2, RB C-2 10 8723 W Lincoln Ave 487-0013-000 C-2, RB C-2 11 8717 W Lincoln Ave 487-0013-000 C-2, RB C-2 12 87** W Lincoln Ave 487-0017-001 C-2, RB C-2 13 2319 S 86 St 487-0023-003 C-2, RB RB 14 2317 S 85 St 487-0023-003 C-2, RB RB 15 8516 W Lincoln Ave 478-0493-001 C-2, RB RB 16 2316 S 85 St 487-003-003 C-2, RB RB 17 8416-18 W Lincoln Ave 478-0490-000 C-2, RB RB 18 2237-39 S 84 St 478-0492-000 C-2, RB RB 20 2316 S 84 St 487-0024-000 C-2, RB RB 21 2319-21 S 83 St 488-0352-000 C-2, RB RB 22 2312 S 83 St 488-0352-000 C-2, RB RB 23 2322-24 S 83 St 488-0352-000 C-2, RB RB 24 2321 S 82 St 488-0327-000 C-2, RB RB 25 2318-20 S 82 St 488-0345-000 C-2, RB RB 26 2317 S 81 St 488-0344-001 C-2, RB RB 27 2234 S 81 St 488-034-000 C-2, RB RB 28 2316 S 81 St 488-034-000 C-2, RB RB 29 2237 S 80 St 488-034-000 C-2, RB RB 20 2316 S 84 St 488-034-000 C-2, RB RB 21 2319-21 S 83 St 488-034-000 C-2, RB RB 24 2321 S 82 St 488-0327-000 C-2, RB RB 25 2318-20 S 82 St 488-0327-000 C-2, RB RB 26 2317 S 81 St 488-034-000 C-2, RB RB 27 2234 S 81 St 488-034-000 C-2, RB RB 28 236 S 81 St 488-034-000 C-2, RB RB 29 2237 S 80 St 477-0614-000 C-2, RB RB 30 2232 S 80 St 477-0636-000 C-2, RB RB 31 2240 S 80 St 477-0656-000 C-2, RB RB 32 2233 S 79 St 477-0559-000 C-2, RB RB 33 2240 S 78 St 477-0559-000 C-2, RB RB 34 2241 S 78 St 477-0559-000 C-2, RB RB 35 2236 S 78 St 477-0550-001 C-2, RB RB 36 2240 S 78 ST 477-0550-000 C-2, RB RB 37 7726 W Lincoln Ave 477-0550-000 C-2, RB RB 38 7718 W Lincoln Ave 477-0550-000 C-2, RB RB 39 2233-35 S 77 St 477-0550-000 C-2, RB RB 31 2240 S 78 St 477-0550-000 C-2, RB RB 31 2240 S 76 St 477-0550-000 C-2, RB RB 31 2255-57 S 76 St 477-0560-000 C-2, RB RB 34 2255-57 S 76 St	1	11601 W Lincoln Ave -	183 0000 003		PC
3	ı	2606-10 S 117 St	403-9999-002	NA-1, NA-3, NO	NO
4         2214 S 93 St         479-0802-000         C-2, RB         RB           5         2215 S 92 St         479-0796-000         C-2, RB         C-2           6         9121-27 W Lincoln Ave         487-0091-000         C-2, RB         C-2           7         9105 W Lincoln Ave         487-0011-000         C-2, RB         C-2           8         8733 W Lincoln Ave         487-0012-000         C-2, RB         C-2           9         8727 W Lincoln Ave         487-0013-000         C-2, RB         C-2           10         8723 W Lincoln Ave         487-0013-000         C-2, RB         C-2           11         8717 W Lincoln Ave         487-0014-000         C-2, RB         C-2           12         87** W Lincoln Ave         487-0023-003         C-2, RB         C-2           13         2319 S 86 St         487-0028-001         C-2, RB         RB           14         2317 S 85 St         487-0028-001         C-2, RB         RB           15         8516 W Lincoln Ave         478-0493-001         C-2, RB         RB           17         8416-18 W Lincoln Ave         478-0492-000         C-2, RB         RB           17         8416-18 W Lincoln Ave         478-0492-000		9333 W Lincoln Ave	486-0012-001	RA-3, RC	C-2
5         2215 S 92 St         479-0796-000         C-2, RB         RB           6         9121-27 W Lincoln Ave         487-0091-000         C-2, RB         C-2           7         9105 W Lincoln Ave         487-0010-000         C-2, RB         C-2           8         8733 W Lincoln Ave         487-0011-000         C-2, RB         C-2           9         8727 W Lincoln Ave         487-0013-000         C-2, RB         C-2           10         8723 W Lincoln Ave         487-0014-000         C-2, RB         C-2           11         8717 W Lincoln Ave         487-0014-000         C-2, RB         C-2           12         87** W Lincoln Ave         487-0023-003         C-2, RB         C-2           13         2319 S 86 St         487-0028-001         C-2, RB         RB           14         2317 S 85 St         487-0028-001         C-2, RB         RB           15         8516 W Lincoln Ave         478-0493-001         C-2, RB         RC           16         2316 S 85 St         487-0003-003         C-2, RB         RB           17         8416-18 W Lincoln Ave         478-0490-000         C-2, RB         C-2           18         22315 S 84 St         487-0001-000         C-2, RB	3	2213 S 93 St	479-0775-000	C-2, RB	RB
6 9121-27 W Lincoln Ave 487-0091-000 C-2, RB C-2 7 9105 W Lincoln Ave 487-0088-001 C-2, RB C-2 8 8733 W Lincoln Ave 487-0011-000 C-2, RB C-2 9 8727 W Lincoln Ave 487-0012-000 C-2, RB C-2 10 8723 W Lincoln Ave 487-0013-000 C-2, RB C-2 11 8717 W Lincoln Ave 487-0013-000 C-2, RB C-2 12 87** W Lincoln Ave 487-0017-001 C-2, RB C-2 13 2319 S 86 St 487-0023-003 C-2, RB RB 14 2317 S 85 St 487-0023-003 C-2, RB RB 15 8516 W Lincoln Ave 478-0493-001 C-2, RB RB 16 2316 S 85 St 487-003-003 C-2, RB RB 17 8416-18 W Lincoln Ave 478-0493-001 C-2, RB RB 17 8416-18 W Lincoln Ave 478-0490-000 C-2, RB RB 18 2237-39 S 84 St 478-0492-000 C-2, RB RB 20 2316 S 84 St 488-0373-001 C-2, RB RB 21 2319-21 S 83 St 488-0345-000 C-2, RB RB 22 2312 S 83 St 488-0345-000 C-2, RB RB 23 2322-24 S 83 St 488-0345-000 C-2, RB RB 24 2321 S 82 St 488-0344-001 C-2, RB RB 25 2318-20 S 82 St 488-0344-001 C-2, RB RB 26 2317 S 81 St 488-0241-000 C-2, RB RB 27 2234 S 81 St 488-0261-000 C-2, RB RB 28 2316 S 81 St 488-0261-000 C-2, RB RB 29 2237 S 80 St 477-0614-000 C-2, RB RB 29 2237 S 80 St 477-0636-000 C-2, RB RB 30 2323 S 80 St 477-0836-000 C-2, RB RB 31 2240 S 80 St 477-0836-000 C-2, RB RB 32 2233 S 79 St 477-0536-000 C-2, RB RB 33 2240 S 79 St 477-0556-000 C-2, RB RB 34 2241 S 78 St 477-0556-000 C-2, RB RB 35 2236 S 78 St 477-0556-000 C-2, RB RB 36 2240 S 79 St 477-0556-000 C-2, RB RB 37 7726 W Lincoln Ave 477-0554-000 C-2, RB RB 38 7718 W Lincoln Ave 477-0554-000 C-2, RB RB 39 2233-35 S 77 St 477-0550-001 C-2, RB RB 40 2315 S 76 St 477-0560-000 C-2, RB RB 41 2232 S 77 St 477-0560-000 C-2, RB RB 42 2316 S 77 St 488-0025-000 C-2, RB RB 43 2255-57 S 76 St 477-0560-000 C-2, RB RB 44 2315 S 76 St 477-0600-000 C-2, RB RB 45 256 S 76 St 477-0600-000 C-2, RB RB 46 2315 S 76 St 477-0600-000 C-2, RB RB 47 25266 S 76 St 477-0600-000 C-2, RB RB		2214 S 93 St	479-0802-000	C-2, RB	RB
7 9105 W Lincoln Ave 487-0088-001 C-2, RB C-2 8 8733 W Lincoln Ave 487-0011-000 C-2, RB C-2 9 8727 W Lincoln Ave 487-0013-000 C-2, RB C-2 10 8723 W Lincoln Ave 487-0013-000 C-2, RB C-2 11 8717 W Lincoln Ave 487-0013-000 C-2, RB C-2 12 87** W Lincoln Ave 487-0014-000 C-2, RB C-2 13 2319 S 86 St 487-0023-003 C-2, RB RB 14 2317 S 85 St 487-0028-001 C-2, RB RB 15 8516 W Lincoln Ave 478-0493-001 C-2, RB RB 16 2316 S 85 St 487-00208-001 C-2, RB RB 17 8416-18 W Lincoln Ave 478-0490-000 C-2, RB RB 18 2237-39 S 84 St 478-0490-000 C-2, RB RB 19 2315 S 84 St 487-0004-001 C-2, RB RB 20 2316 S 84 St 488-0373-001 C-2, RB RB 21 2319-21 S 83 St 488-0352-000 C-2, RB RB 22 2312 S 83 St 488-0352-000 C-2, RB RB 23 2322-24 S 83 St 488-0344-001 C-2, RB RB 24 2321 S 82 St 488-0344-001 C-2, RB RB 25 2318-20 S 82 St 488-0344-001 C-2, RB RB 26 2317 S 81 St 488-0344-001 C-2, RB RB 27 2234 S 81 St 488-0344-001 C-2, RB RB 28 23 2322-24 S 83 St 488-03404-001 C-2, RB RB 29 2312 S 82 St 488-0342-000 C-2, RB RB 20 2316 S 82 St 488-03404-001 C-2, RB RB 21 2319-21 S 83 St 488-0240-001 C-2, RB RB 22 2312 S 83 St 488-0344-001 C-2, RB RB 23 2322-24 S 83 St 488-0344-001 C-2, RB RB 24 2321 S 82 St 488-0344-001 C-2, RB RB 25 2318-20 S 82 St 488-0240-001 C-2, RB RB 26 2317 S 81 St 488-0240-001 C-2, RB RB 27 2234 S 81 St 488-0240-000 C-2, RB RB 28 2316 S 81 St 488-0240-000 C-2, RB RB 30 2323 S 80 St 477-0614-000 C-2, RB RB 31 2240 S 80 St 477-0595-000 C-2, RB RB 32 2233 S 80 St 477-0595-000 C-2, RB RB 33 2240 S 79 St 477-0595-000 C-2, RB RB 34 2241 S 78 St 477-0557-000 C-2, RB RB 35 2236 S 78 St 477-0557-000 C-2, RB RB 36 2240 S 78 ST 477-0556-000 C-2, RB RB 37 7726 W Lincoln Ave 477-0553-000 C-2, RB RB 38 7718 W Lincoln Ave 477-0550-000 C-2, RB RB 39 2233 S 80 St 477-0550-000 C-2, RB RB 40 2315 S 76 St 476-0660-000 C-2, RB RB 41 2232 S 77 St 488-0025-000 C-2, RB RB 42 2316 S 77 St 488-0025-000 C-2, RB RB 43 2255-57 S 76 St 476-0660-000 C-2, RB RB 44 2315 S 76 St 476-0660-000 C-2, RB RB	5	2215 S 92 St	479-0796-000	C-2, RB	RB
8 8733 W Lincoln Ave 487-0011-000 C-2, RB C-2 9 8727 W Lincoln Ave 487-0012-000 C-2, RB C-2 10 8723 W Lincoln Ave 487-0013-000 C-2, RB C-2 11 8717 W Lincoln Ave 487-0014-000 C-2, RB C-2 12 87** W Lincoln Ave 487-0014-001 C-2, RB C-2 13 2319 S 86 St 487-0028-003 C-2, RB RB 14 2317 S 85 St 487-0028-001 C-2, RB RB 15 8516 W Lincoln Ave 478-0493-001 C-2, RB RB 16 2316 S 85 St 487-0028-001 C-2, RB RB 17 8416-18 W Lincoln Ave 478-0493-001 C-2, RB RB 18 C-2 19 2315 S 84 St 487-0003-003 C-2, RB RB 19 2315 S 84 St 487-0004-000 C-2, RB C-2 19 2315 S 84 St 488-0492-000 C-2, RB RB 20 2316 S 84 St 488-0345-000 C-2, RB RB 21 2319-21 S 83 St 488-0345-000 C-2, RB RB 22 2312 S 83 St 488-0344-001 C-2, RB RB 23 2322-24 S 83 St 488-0344-001 C-2, RB RB 24 2321 S 82 St 488-0345-000 C-2, RB RB 25 2318-20 S 82 St 488-0342-000 C-2, RB RB 26 2317 S 81 St 488-0261-000 C-2, RB RB 27 2234 S 81 St 488-0261-000 C-2, RB RB 28 23 18 S 81 St 488-0261-000 C-2, RB RB 29 2237 S 80 St 477-0614-000 C-2, RB RB 30 2323 S 80 St 477-0614-000 C-2, RB RB 31 2240 S 80 St 477-0614-000 C-2, RB RB 32 2233 S 80 St 477-0614-000 C-2, RB RB 33 22240 S 79 St 477-0595-000 C-2, RB RB 34 2241 S 78 St 477-0595-000 C-2, RB RB 35 2236 S 78 St 477-0596-000 C-2, RB RB 36 2240 S 78 ST 477-0559-000 C-2, RB RB 37 7726 W Lincoln Ave 477-0556-000 C-2, RB RB 38 7718 W Lincoln Ave 477-0556-000 C-2, RB RB 39 2233-3 S 87 St 477-0556-000 C-2, RB RB 30 2233 S 77 St 477-0556-000 C-2, RB RB 31 2240 S 78 ST 477-0556-000 C-2, RB RB 32 2231 S 77 St 488-0025-000 C-2, RB RB 34 2241 S 78 St 477-0556-000 C-2, RB RB 35 2236 S 77 St 477-0550-000 C-2, RB RB 36 2236 S 77 St 477-0550-000 C-2, RB RB 37 7726 W Lincoln Ave 477-0550-000 C-2, RB RB 38 7718 W Lincoln Ave 477-0550-000 C-2, RB RB 44 2315 S 76 St 477-0640-000 C-2, RB RB 45 2255-57 S 76 St 477-0660-000 C-2, RB RB 46 2255-57 S 76 St 477-0660-000 C-2, RB RB 47 2255-57 S 76 St 477-0560-000 C-2, RB RB 48 2255-57 S 76 St 478-0020-000 C-2, RB RB 48 2255-57 S 76 St 476-0660-000 C-2, RB RB	6	9121-27 W Lincoln Ave	487-0091-000	C-2, RB	C-2
9 8727 W Lincoln Ave 487-0012-000 C-2, RB C-2 10 8723 W Lincoln Ave 487-0013-000 C-2, RB C-2 11 8717 W Lincoln Ave 487-0014-000 C-2, RB C-2 12 87** W Lincoln Ave 487-0017-001 C-2, RB C-2 13 2319 S 86 St 487-0023-003 C-2, RB RB 14 2317 S 85 St 487-0023-001 C-2, RB RB 15 8516 W Lincoln Ave 478-0493-001 C-2, RB RB 16 2316 S 85 St 487-0003-003 C-2, RB RB 17 8416-18 W Lincoln Ave 478-0493-001 C-2, RB RB 17 8416-18 W Lincoln Ave 478-0490-000 C-2, RB RB 19 2315 S 84 St 487-0004-001 C-2, RB RB 20 2316 S 84 St 488-0373-001 C-2, RB RB 21 2319-21 S 83 St 488-0352-000 C-2, RB RB 22 2312 S 83 St 488-0352-000 C-2, RB RB 23 2322-24 S 83 St 488-0352-000 C-2, RB RB 24 2321 S 82 St 488-0352-000 C-2, RB RB 25 2318-20 S 82 St 488-0327-000 C-2, RB RB 26 2317 S 81 St 488-0327-000 C-2, RB RB 27 2234 S 81 St 488-0327-000 C-2, RB RB 28 2318-20 S 82 St 488-0242-001 C-2, RB RB 29 2237 S 80 St 488-0242-001 C-2, RB RB 20 2316 S 81 St 488-0242-001 C-2, RB RB 21 2319-21 S 83 St 488-0242-001 C-2, RB RB 22 2312 S 83 St 488-0242-001 C-2, RB RB 23 2322-34 S 81 St 488-0240-000 C-2, RB RB 24 2321 S 81 St 488-0240-000 C-2, RB RB 25 2318-20 S 82 St 488-0240-000 C-2, RB RB 26 2317 S 81 St 488-0261-000 C-2, RB RB 27 2234 S 81 St 488-0261-000 C-2, RB RB 28 2316 S 81 St 488-0261-000 C-2, RB RB 29 2237 S 80 St 477-0610-000 C-2, RB RB 30 2323 S 80 St 477-0610-000 C-2, RB RB 31 2240 S 80 St 477-0690-000 C-2, RB RB 32 2223 S 79 St 477-0690-000 C-2, RB RB 33 2240 S 79 St 477-0590-000 C-2, RB RB 34 2241 S 78 St 477-0590-000 C-2, RB RB 35 2236 S 78 St 477-0590-000 C-2, RB RB 36 2240 S 79 St 477-0590-000 C-2, RB RB 37 7726 W Lincoln Ave 477-0550-000 C-2, RB RB 39 2233-S5 S 77 St 477-0550-000 C-2, RB RB 40 2315 S 76 St 478-0600-000 C-2, RB RB 41 2232 S 77 St 477-0560-000 C-2, RB RB 42 2316 S 77 St 477-0560-000 C-2, RB RB 43 2255-57 S 76 St 477-0600-000 C-2, RB RB 44 2315 S 76 St 478-0600-000 C-2, RB RB 44 2315 S 76 St 478-0600-000 C-2, RB RB 45 2256 S 76 St 476-0600-000 C-2, RB RB	7	9105 W Lincoln Ave	487-0088-001	C-2, RB	C-2
10 8723 W Lincoln Ave 487-0013-000 C-2, RB C-2 11 8717 W Lincoln Ave 487-0014-000 C-2, RB C-2 12 87** W Lincoln Ave 487-0017-001 C-2, RB C-2 13 2319 S 86 St 487-0023-003 C-2, RB RB 14 2317 S 85 St 487-0028-001 C-2, RB RB 15 8516 W Lincoln Ave 478-0493-001 C-2, RB RB 16 2316 S 85 St 487-003-003 C-2, RB RB 17 8416-18 W Lincoln Ave 478-0493-001 C-2, RB RB 17 8416-18 W Lincoln Ave 478-0493-000 C-2, RB C-2 18 2237-39 S 84 St 487-0004-000 C-2, RB RB 20 2316 S 84 St 487-0004-001 C-2, RB RB 21 2319-21 S 83 St 488-0352-000 C-2, RB RB 22 2312 S 83 St 488-0352-000 C-2, RB RB 23 2322-24 S 83 St 488-0345-000 C-2, RB RB 24 2321 S 82 St 488-0345-000 C-2, RB RB 25 2318-20 S 82 St 488-0345-000 C-2, RB RB 26 2317 S 81 St 488-0345-000 C-2, RB RB 27 2234 S 81 St 488-034001 C-2, RB RB 28 2316 S 81 St 488-0242-001 C-2, RB RB 29 2237 S 80 St 488-0242-001 C-2, RB RB 20 2316 S 84 St 488-0345-000 C-2, RB RB 21 2339-21 S 83 St 488-0345-000 C-2, RB RB 22 2318-20 S 82 St 488-0242-001 C-2, RB RB 23 2322-24 S 83 St 488-0242-001 C-2, RB RB 24 2321 S 83 St 488-0240-000 C-2, RB RB 25 2318-20 S 82 St 488-0240-000 C-2, RB RB 26 2317 S 81 St 488-0240-000 C-2, RB RB 27 2234 S 81 St 477-0614-000 C-2, RB RB 28 2316 S 81 St 488-0261-000 C-2, RB RB 30 2323 S 80 St 477-0610-000 C-2, RB RB 31 2240 S 80 St 477-0610-000 C-2, RB RB 32 2233 S 79 St 477-0610-000 C-2, RB RB 33 2240 S 79 St 477-06595-000 C-2, RB RB 34 2241 S 78 St 477-0595-000 C-2, RB RB 35 2236 S 78 St 477-0595-000 C-2, RB RB 36 2240 S 79 St 477-0595-000 C-2, RB RB 37 7726 W Lincoln Ave 477-0556-000 C-2, RB RB 39 2233-35 S 77 St 477-0556-000 C-2, RB RB 30 2233-35 S 77 St 477-0556-000 C-2, RB RB 31 7718 W Lincoln Ave 477-0556-000 C-2, RB RB 34 2241 S 78 St 477-0556-000 C-2, RB RB 35 2236 S 76 St 477-0550-000 C-2, RB RB 36 2240 S 78 ST 477-0556-000 C-2, RB RB 37 7726 W Lincoln Ave 477-0556-000 C-2, RB RB 38 7718 W Lincoln Ave 477-0556-000 C-2, RB RB 39 2233-35 S 77 St 477-0560-000 C-2, RB RB 40 2317 S 77 St 488-0002-000 C-2, RB RB 41 2232 S 77 St 478-0000 C-2, RB RB 42 2236 S 76 St 478-00000 C-2	8	8733 W Lincoln Ave	487-0011-000	C-2, RB	C-2
11         8717 W Lincoln Ave         487-0014-000         C-2, RB         C-2           12         87** W Lincoln Ave         487-0017-001         C-2, RB         C-2           13         2319 S 86 St         487-0023-003         C-2, RB         RB           14         2317 S 85 St         487-0028-001         C-2, RB         RB           15         8516 W Lincoln Ave         478-0493-001         C-2, RB         RC           16         2316 S 85 St         487-0003-003         C-2, RB         RB           17         8416-18 W Lincoln Ave         478-0492-000         C-2, RB         C-2           18         2237-39 S 84 St         478-0492-000         C-2, RB         C-2           19         2315 S 84 St         487-0004-001         C-2, RB         RB           20         2316 S 84 St         488-0373-001         C-2, RB         RB           21         2319-21 S 83 St         488-0352-000         C-2, RB         RB           22         2312 S 83 St         488-0345-000         C-2, RB         RB           23         2322-24 S 83 St         488-0327-000         C-2, RB         RB           24         2321 S 82 St         488-0241-001         C-2, RB         RB <td>9</td> <td>8727 W Lincoln Ave</td> <td>487-0012-000</td> <td>C-2, RB</td> <td>C-2</td>	9	8727 W Lincoln Ave	487-0012-000	C-2, RB	C-2
12 87** W Lincoln Ave 487-0017-001 C-2, RB RB RB   13 2319 S 86 St 487-0023-003 C-2, RB RB   14 2317 S 85 St 487-0028-001 C-2, RB RB   15 8516 W Lincoln Ave 478-0493-001 C-2, RB RB   16 2316 S 85 St 487-0003-003 C-2, RB RB   17 8416-18 W Lincoln Ave 478-0490-000 C-2, RB C-2   18 2237-39 S 84 St 478-0492-000 C-2, RB C-2   19 2315 S 84 St 487-0004-001 C-2, RB RB   20 2316 S 84 St 487-0004-001 C-2, RB RB   20 2316 S 84 St 488-0373-001 C-2, RB RB   21 2319-21 S 83 St 488-0352-000 C-2, RB RB   22 2312 S 83 St 488-0345-000 C-2, RB RB   23 2322-24 S 83 St 488-0344-001 C-2, RB RB   24 2321 S 82 St 488-0344-001 C-2, RB RB   25 2318-20 S 82 St 488-0242-001 C-2, RB RB   26 2317 S 81 St 488-0242-001 C-2, RB RB   27 2234 S 81 St 488-0261-000 C-2, RB RB   28 2316 S 81 St 488-0261-000 C-2, RB RB   29 2237 S 80 St 477-0614-000 C-2, RB RB   29 2237 S 80 St 477-0614-000 C-2, RB RB   30 2323 S 80 St 477-0595-000 C-2, RB RB   31 2240 S 80 St 477-0595-000 C-2, RB RB   32 2233 S 79 St 477-0596-000 C-2, RB RB   33 2240 S 79 St 477-0576-000 C-2, RB RB   34 2241 S 78 St 477-0576-000 C-2, RB RB   35 2236 S 78 St 477-0579-001 C-2, RB RB   36 2240 S 78 ST 477-0576-000 C-2, RB RB   37 7726 W Lincoln Ave 477-0554-000 C-2, RB RB   38 7718 W Lincoln Ave 477-0553-000 C-2, RB RB   39 2233-35 S 77 St 477-0550-000 C-2, RB RB   40 22315 S 77 St 488-0025-000 C-2, RB RB   41 2232 S 77 St 488-0025-000 C-2, RB RB   42 2316 S 78 St 477-0550-001 C-2, RB RB   43 2255-57 S 76 St 477-0550-000 C-2, RB RB   44 2316 S 77 St 488-0025-000 C-2, RB RB   45 2256 S 76 St 476-0660-000 C-2, RB RB   46 2256 S 76 St 476-0660-000 C-2, RB RB   47 2256 S 76 St 476-0660-000 C-2, RB RB   48 2256 S 76 St 476-0660-000 C-2, RB RB   48 2256 S 76 St 476-0660-000 C-2, RB RB   48 2255-57 S 76 St 477-05000 C-2, RB RB   48 2255-57 S 76 St 477-05000 C-2, RB RB   48 2255-57 S 76 St 477-05000 C-2, RB RB   48 2255-57 S 76 St 477-05000 C-2, RB RB   48 2255-57 S 76 St 477-05000 C-2, RB RB   48 2255-57 S 76 St 477-05000 C-2, RB RB   48 2255-57 S 76 St 477-05000 C-2, RB RB   48 2255-57 S 76	10	8723 W Lincoln Ave	487-0013-000	C-2, RB	C-2
13	11	8717 W Lincoln Ave	487-0014-000	C-2, RB	C-2
14       2317 S 85 St       487-0028-001       C-2, RB       RB         15       8516 W Lincoln Ave       478-0493-001       C-2, RB       RC         16       2316 S 85 St       487-0003-003       C-2, RB       RB         17       8416-18 W Lincoln Ave       478-0490-000       C-2, RB       C-2         18       2237-39 S 84 St       478-0492-000       C-2, RB       C-2         19       2315 S 84 St       487-0004-001       C-2, RB       RB         20       2316 S 84 St       488-0352-000       C-2, RB       RB         21       2319-21 S 83 St       488-0345-000       C-2, RB       RB         22       2312 S 83 St       488-0345-000       C-2, RB       RB         23       2322-24 S 83 St       488-0344-001       C-2, RB       RB         24       2321 S 82 St       488-0327-000       C-2, RB       RB         25       2318-20 S 82 St       488-0261-000       C-2, RB       RB         26       2317 S 81 St       488-0218-000       C-2, RB       RB         27       2234 S 81 St       477-0614-000       C-2, RB       RB         28       2316 S 81 St       477-05900       C-2, RB       RB <td>12</td> <td>87** W Lincoln Ave</td> <td>487-0017-001</td> <td>C-2, RB</td> <td>C-2</td>	12	87** W Lincoln Ave	487-0017-001	C-2, RB	C-2
15         8516 W Lincoln Ave         478-0493-001         C-2, RB         RB           16         2316 S 85 St         487-0003-003         C-2, RB         RB           17         8416-18 W Lincoln Ave         478-0490-000         C-2, RB         C-2           18         2237-39 S 84 St         478-0492-000         C-2, RB         C-2           19         2315 S 84 St         487-0004-001         C-2, RB         RB           20         2316 S 84 St         488-0373-001         C-2, RB         RB           21         2319-21 S 83 St         488-0352-000         C-2, RB         RB           21         2319-21 S 83 St         488-0345-000         C-2, RB         RB           23         2322-24 S 83 St         488-0344-001         C-2, RB         RB           23         2322-24 S 83 St         488-0344-001         C-2, RB         RB           24         2321 S 82 St         488-0341-000         C-2, RB         RB           25         2318-20 S 82 St         488-0241-000         C-2, RB         RB           26         2317 S 81 St         477-0614-000         C-2, RB         RB           27         2234 S 80 St         477-05900         C-2, RB         RB </td <td>13</td> <td>2319 S 86 St</td> <td>487-0023-003</td> <td>C-2, RB</td> <td>RB</td>	13	2319 S 86 St	487-0023-003	C-2, RB	RB
16       2316 S 85 St       487-0003-003       C-2, RB       RB         17       8416-18 W Lincoln Ave       478-0490-000       C-2, RB       C-2         18       2237-39 S 84 St       478-0492-000       C-2, RB       C-2         19       2315 S 84 St       487-0004-001       C-2, RB       RB         20       2316 S 84 St       488-0373-001       C-2, RB       RB         21       2319-21 S 83 St       488-0352-000       C-2, RB       RB         22       2312 S 83 St       488-0345-000       C-2, RB       RB         23       2322-24 S 83 St       488-0344-001       C-2, RB       RB         24       2321 S 82 St       488-0344-001       C-2, RB       RB         25       2318-20 S 82 St       488-0242-001       C-2, RB       RB         26       2317 S 81 St       488-0218-000       C-2, RB       RB         27       2234 S 81 St       488-0218-000       C-2, RB       RB         28       2316 S 81 St       477-0614-000       C-2, RB       RB         30       2323 S 80 St       477-0595-000       C-2, RB       RB         31       2240 S 79 St       477-0599-001       C-2, RB       RB	14	2317 S 85 St	487-0028-001	C-2, RB	RB
17       8416-18 W Lincoln Ave       478-0490-000       C-2, RB       C-2         18       2237-39 S 84 St       478-0492-000       C-2, RB       C-2         19       2315 S 84 St       487-0004-001       C-2, RB       RB         20       2316 S 84 St       488-0373-001       C-2, RB       RB         21       2319-21 S 83 St       488-0352-000       C-2, RB       RB         22       2312 S 83 St       488-0345-000       C-2, RB       RB         23       2322-24 S 83 St       488-0345-000       C-2, RB       RB         24       2321 S 82 St       488-0327-000       C-2, RB       RB         25       2318-20 S 82 St       488-0221-000       C-2, RB       RB         26       2317 S 81 St       488-0221-000       C-2, RB       RB         27       2234 S 81 St       477-0614-000       C-2, RB       RB         28       2316 S 81 St       477-0510-000       C-2, RB       RB         30       2323 S 80 St       477-0595-000       C-2, RB       RB         31       2240 S 80 St       477-0595-000       C-2, RB       RB         32       2233 S 79 St       477-0570-000       C-2, RB       RB	15	8516 W Lincoln Ave	478-0493-001	C-2, RB	RC
18       2237-39 S 84 St       478-0492-000       C-2, RB       C-2         19       2315 S 84 St       487-0004-001       C-2, RB       RB         20       2316 S 84 St       488-0373-001       C-2, RB       RB         21       2319-21 S 83 St       488-0352-000       C-2, RB       RB         22       2312 S 83 St       488-0345-000       C-2, RB       RB         23       2322-24 S 83 St       488-0344-001       C-2, RB       RB         24       2321 S 82 St       488-0327-000       C-2, RB       RB         25       2318-20 S 82 St       488-0327-000       C-2, RB       RB         26       2317 S 81 St       488-0242-001       C-2, RB       RB         27       2234 S 81 St       488-0261-000       C-2, RB       RB         28       2316 S 81 St       488-0218-000       C-2, RB       RB         29       2237 S 80 St       477-0614-000       C-2, RB       RB         30       2323 S 80 St       477-0595-000       C-2, RB       RB         31       2240 S 80 St       477-0595-000       C-2, RB       RB         32       2233 S 79 St       477-0579-001       C-2, RB       RB	16	2316 S 85 St	487-0003-003	C-2, RB	RB
18       2237-39 S 84 St       478-0492-000       C-2, RB       C-2         19       2315 S 84 St       487-0004-001       C-2, RB       RB         20       2316 S 84 St       488-0373-001       C-2, RB       RB         21       2319-21 S 83 St       488-0352-000       C-2, RB       RB         22       2312 S 83 St       488-0345-000       C-2, RB       RB         23       2322-24 S 83 St       488-0347-000       C-2, RB       RB         24       2321 S 82 St       488-0327-000       C-2, RB       RB         25       2318-20 S 82 St       488-0242-001       C-2, RB       RB         26       2317 S 81 St       488-0261-000       C-2, RB       RB         27       2234 S 81 St       488-0218-000       C-2, RB       RB         28       2316 S 81 St       488-0218-000       C-2, RB       RB         29       2237 S 80 St       477-0610-000       C-2, RB       RB         30       2323 S 80 St       477-0595-000       C-2, RB       RB         31       2240 S 80 St       477-0595-000       C-2, RB       RB         32       2233 S 79 St       477-0576-000       C-2, RB       RB	17	8416-18 W Lincoln Ave	478-0490-000	C-2, RB	C-2
20	18	2237-39 S 84 St	478-0492-000		C-2
21	19	2315 S 84 St	487-0004-001	C-2, RB	RB
22       2312 S 83 St       488-0345-000       C-2, RB       RB         23       2322-24 S 83 St       488-0344-001       C-2, RB       RB         24       2321 S 82 St       488-0327-000       C-2, RB       RB         25       2318-20 S 82 St       488-0242-001       C-2, RB       RB         26       2317 S 81 St       488-0242-000       C-2, RB       RB         27       2234 S 81 St       477-0614-000       C-2, RB       RB         28       2316 S 81 St       488-0218-000       C-2, RB       RB         29       2237 S 80 St       477-0610-000       C-2, RB       RB         30       2323 S 80 St       477-0836-000       C-2, RB       RB         31       2240 S 80 St       477-0595-000       C-2, RB       RB         32       2233 S 79 St       477-0591-000       C-2, RB       RB         33       2240 S 79 St       477-0579-001       C-2, RB       RB         34       2241 S 78 St       477-0557-000       C-2, RB       RB         35       2236 S 78 St       477-0556-000       C-2, RB       RB         36       2240 S 78 ST       477-0550-001       C-2, RB       RB <td< td=""><td>20</td><td>2316 S 84 St</td><td>488-0373-001</td><td>C-2, RB</td><td>RB</td></td<>	20	2316 S 84 St	488-0373-001	C-2, RB	RB
23       2322-24 S 83 St       488-0344-001       C-2, RB       RB         24       2321 S 82 St       488-0327-000       C-2, RB       RB         25       2318-20 S 82 St       488-0242-001       C-2, RB       RB         26       2317 S 81 St       488-0261-000       C-2, RB       RB         27       2234 S 81 St       477-0614-000       C-2, RB       RB         28       2316 S 81 St       488-0218-000       C-2, RB       RB         29       2237 S 80 St       477-0610-000       C-2, RB       RB         30       2323 S 80 St       477-0595-000       C-2, RB       RB         31       2240 S 80 St       477-0595-000       C-2, RB       RB         32       2233 S 79 St       477-0591-000       C-2, RB       RB         33       2240 S 79 St       477-0579-001       C-2, RB       RB         34       2241 S 78 St       477-0576-000       C-2, RB       RB         35       2236 S 78 St       477-0556-000       C-2, RB       RB         36       2240 S 77 St       477-0550-001       C-2, RB       RB         37       7726 W Lincoln Ave       477-0550-001       C-2, RB       RB	21	2319-21 S 83 St	488-0352-000	C-2, RB	RB
24       2321 S 82 St       488-0327-000       C-2, RB       RB         25       2318-20 S 82 St       488-0242-001       C-2, RB       RB         26       2317 S 81 St       488-0261-000       C-2, RB       RB         27       2234 S 81 St       477-0614-000       C-2, RB       RB         28       2316 S 81 St       488-0218-000       C-2, RB       RB         29       2237 S 80 St       477-0610-000       C-2, RB       RB         30       2323 S 80 St       477-0595-000       C-2, RB       RB         31       2240 S 80 St       477-0595-000       C-2, RB       RB         32       2233 S 79 St       477-0591-000       C-2, RB       RB         33       2240 S 79 St       477-0576-000       C-2, RB       RB         34       2241 S 78 St       477-0576-000       C-2, RB       RB         35       2236 S 78 St       477-0556-000       C-2, RB       RB         36       2240 S 78 ST       477-0554-000       C-2, RB       RB         37       7726 W Lincoln Ave       477-0550-001       C-2, RB       RB         39       2233-35 S 77 St       477-0550-001       C-2, RB       RB	22	2312 S 83 St	488-0345-000	C-2, RB	RB
25       2318-20 S 82 St       488-0242-001       C-2, RB       RB         26       2317 S 81 St       488-0261-000       C-2, RB       RB         27       2234 S 81 St       477-0614-000       C-2, RB       RB         28       2316 S 81 St       488-0218-000       C-2, RB       RB         29       2237 S 80 St       477-0610-000       C-2, RB       RB         30       2323 S 80 St       477-0836-000       C-2, RB       RB         31       2240 S 80 St       477-0595-000       C-2, RB       RB         32       2233 S 79 St       477-0591-000       C-2, RB       RB         33       2240 S 79 St       477-0579-001       C-2, RB       RB         34       2241 S 78 St       477-0576-000       C-2, RB       RB         35       2236 S 78 St       477-0557-000       C-2, RB       RB         36       2240 S 78 ST       477-0554-000       C-2, RB       RB         37       7726 W Lincoln Ave       477-0553-000       C-2, RB       RB         39       2233-35 S 77 St       477-0550-001       C-2, RB       RB         40       2317 S 77 St       488-0046-000       C-2, RB       RB	23	2322-24 S 83 St	488-0344-001	C-2, RB	RB
26       2317 S 81 St       488-0261-000       C-2, RB       RB         27       2234 S 81 St       477-0614-000       C-2, RB       RB         28       2316 S 81 St       488-0218-000       C-2, RB       RB         29       2237 S 80 St       477-0610-000       C-2, RB       RB         30       2323 S 80 St       477-0836-000       C-2, RB       RB         31       2240 S 80 St       477-0595-000       C-2, RB       RB         32       2233 S 79 St       477-0591-000       C-2, RB       RB         33       2240 S 79 St       477-0579-001       C-2, RB       RB         34       2241 S 78 St       477-0576-000       C-2, RB       RB         35       2236 S 78 St       477-0557-000       C-2, RB       RB         36       2240 S 78 ST       477-0556-000       C-2, RB       RB         37       7726 W Lincoln Ave       477-0554-000       C-2, RB       RB         38       7718 W Lincoln Ave       477-0550-001       C-2, RB       RB         40       2317 S 77 St       488-0046-000       C-2, RB       RB         41       2232 S 77 St       477-0540-000       C-2, RB       RB	24	2321 S 82 St	488-0327-000	C-2, RB	RB
27       2234 S 81 St       477-0614-000       C-2, RB       RB         28       2316 S 81 St       488-0218-000       C-2, RB       RB         29       2237 S 80 St       477-0610-000       C-2, RB       RB         30       2323 S 80 St       477-0836-000       C-2, RB       RB         31       2240 S 80 St       477-0595-000       C-2, RB       RB         32       2233 S 79 St       477-0591-000       C-2, RB       RB         33       2240 S 79 St       477-0579-001       C-2, RB       RB         34       2241 S 78 St       477-0576-000       C-2, RB       RB         35       2236 S 78 St       477-0557-000       C-2, RB       RB         36       2240 S 78 ST       477-0556-000       C-2, RB       RB         37       7726 W Lincoln Ave       477-0554-000       C-2, RB       RB         38       7718 W Lincoln Ave       477-0550-001       C-2, RB       RB         40       2317 S 77 St       488-0046-000       C-2, RB       RB         41       2232 S 77 St       477-0540-000       C-2, RB       RB         42       2316 S 77 St       488-0025-000       C-2, RB       RB	25	2318-20 S 82 St	488-0242-001	C-2, RB	RB
28       2316 S 81 St       488-0218-000       C-2, RB       RB         29       2237 S 80 St       477-0610-000       C-2, RB       RB         30       2323 S 80 St       477-0836-000       C-2, RB       RB         31       2240 S 80 St       477-0595-000       C-2, RB       RB         32       2233 S 79 St       477-0591-000       C-2, RB       RB         33       2240 S 79 St       477-0579-001       C-2, RB       RB         34       2241 S 78 St       477-0576-000       C-2, RB       RB         35       2236 S 78 St       477-0557-000       C-2, RB       RB         36       2240 S 78 ST       477-0556-000       C-2, RB       RB         37       7726 W Lincoln Ave       477-0554-000       C-2, RB       RB         38       7718 W Lincoln Ave       477-0553-000       C-2, RB       RB         39       2233-35 S 77 St       477-0550-001       C-2, RB       RB         40       2317 S 77 St       488-0046-000       C-2, RB       RB         41       2232 S 77 St       477-0540-000       C-2, RB       RB         42       2316 S 77 St       488-0025-000       C-2, RB       RB	26	2317 S 81 St	488-0261-000	C-2, RB	RB
29       2237 S 80 St       477-0610-000       C-2, RB       RB         30       2323 S 80 St       477-0836-000       C-2, RB       RB         31       2240 S 80 St       477-0595-000       C-2, RB       RB         32       2233 S 79 St       477-0591-000       C-2, RB       RB         33       2240 S 79 St       477-0579-001       C-2, RB       RB         34       2241 S 78 St       477-0576-000       C-2, RB       RB         35       2236 S 78 St       477-0557-000       C-2, RB       RB         36       2240 S 78 ST       477-0556-000       C-2, RB       RB         37       7726 W Lincoln Ave       477-0554-000       C-2, RB       RB         38       7718 W Lincoln Ave       477-0550-001       C-2, RB       RB         40       2317 S 77 St       488-0046-000       C-2, RB       RB         41       2232 S 77 St       477-0540-000       C-2, RB       RB         42       2316 S 77 St       488-0025-000       C-2, RB       RB         43       2255-57 S 76 St       477-0820-000       C-2, RB       RB         44       2315 S 76 St       476-0660-000       C-2, RB       RB <td>27</td> <td>2234 S 81 St</td> <td>477-0614-000</td> <td>C-2, RB</td> <td>RB</td>	27	2234 S 81 St	477-0614-000	C-2, RB	RB
30	28	2316 S 81 St	488-0218-000	C-2, RB	RB
31       2240 S 80 St       477-0595-000       C-2, RB       RB         32       2233 S 79 St       477-0591-000       C-2, RB       RB         33       2240 S 79 St       477-0579-001       C-2, RB       RB         34       2241 S 78 St       477-0576-000       C-2, RB       RB         35       2236 S 78 St       477-0557-000       C-2, RB       RB         36       2240 S 78 ST       477-0556-000       C-2, RB       RB         37       7726 W Lincoln Ave       477-0554-000       C-2, RB       RB         38       7718 W Lincoln Ave       477-0553-000       C-2, RB       RB         39       2233-35 S 77 St       477-0550-001       C-2, RB       RB         40       2317 S 77 St       488-0046-000       C-2, RB       RB         41       2232 S 77 St       477-0540-000       C-2, RB       RB         42       2316 S 77 St       488-0025-000       C-2, RB       RB         43       2255-57 S 76 St       477-0820-000       C-2, RB       RB         44       2315 S 76 St       488-0002-003       C-2, RB       RB         45       2256 S 76 St       476-0660-000       C-2, RB       RB <td>29</td> <td>2237 S 80 St</td> <td>477-0610-000</td> <td>C-2, RB</td> <td>RB</td>	29	2237 S 80 St	477-0610-000	C-2, RB	RB
32       2233 S 79 St       477-0591-000       C-2, RB       RB         33       2240 S 79 St       477-0579-001       C-2, RB       RB         34       2241 S 78 St       477-0576-000       C-2, RB       RB         35       2236 S 78 St       477-0557-000       C-2, RB       RB         36       2240 S 78 ST       477-0556-000       C-2, RB       RB         37       7726 W Lincoln Ave       477-0554-000       C-2, RB       RB         38       7718 W Lincoln Ave       477-0553-000       C-2, RB       RB         39       2233-35 S 77 St       477-0550-001       C-2, RB       RB         40       2317 S 77 St       488-0046-000       C-2, RB       RB         41       2232 S 77 St       477-0540-000       C-2, RB       RB         42       2316 S 77 St       488-0025-000       C-2, RB       RB         43       2255-57 S 76 St       477-0820-000       C-2, RB       RB         44       2315 S 76 St       488-0002-003       C-2, RB       RB         45       2256 S 76 St       476-0660-000       C-2, RB       RB	30	2323 S 80 St	477-0836-000	C-2, RB	RB
33	31	2240 S 80 St	477-0595-000	C-2, RB	RB
34       2241 S 78 St       477-0576-000       C-2, RB       RB         35       2236 S 78 St       477-0557-000       C-2, RB       RB         36       2240 S 78 ST       477-0556-000       C-2, RB       RB         37       7726 W Lincoln Ave       477-0554-000       C-2, RB       RB         38       7718 W Lincoln Ave       477-0553-000       C-2, RB       RB         39       2233-35 S 77 St       477-0550-001       C-2, RB       RB         40       2317 S 77 St       488-0046-000       C-2, RB       RB         41       2232 S 77 St       477-0540-000       C-2, RB       RB         42       2316 S 77 St       488-0025-000       C-2, RB       RB         43       2255-57 S 76 St       477-0820-000       C-2, RB       RB         44       2315 S 76 St       488-0002-003       C-2, RB       RB         44       2315 S 76 St       476-0660-000       C-2, RB       RB	32	2233 S 79 St	477-0591-000	C-2, RB	RB
35       2236 S 78 St       477-0557-000       C-2, RB       RB         36       2240 S 78 ST       477-0556-000       C-2, RB       RB         37       7726 W Lincoln Ave       477-0554-000       C-2, RB       RB         38       7718 W Lincoln Ave       477-0553-000       C-2, RB       RB         39       2233-35 S 77 St       477-0550-001       C-2, RB       RB         40       2317 S 77 St       488-0046-000       C-2, RB       RB         41       2232 S 77 St       477-0540-000       C-2, RB       RB         42       2316 S 77 St       488-0025-000       C-2, RB       RB         43       2255-57 S 76 St       477-0820-000       C-2, RB       RB         44       2315 S 76 St       488-0002-003       C-2, RB       C-2         45       2256 S 76 St       476-0660-000       C-2, RB       RB	33	2240 S 79 St	477-0579-001	C-2, RB	RB
36       2240 S 78 ST       477-0556-000       C-2, RB       RB         37       7726 W Lincoln Ave       477-0554-000       C-2, RB       RB         38       7718 W Lincoln Ave       477-0553-000       C-2, RB       RB         39       2233-35 S 77 St       477-0550-001       C-2, RB       RB         40       2317 S 77 St       488-0046-000       C-2, RB       RB         41       2232 S 77 St       477-0540-000       C-2, RB       RB         42       2316 S 77 St       488-0025-000       C-2, RB       RB         43       2255-57 S 76 St       477-0820-000       C-2, RB       RB         44       2315 S 76 St       488-0002-003       C-2, RB       C-2         45       2256 S 76 St       476-0660-000       C-2, RB       RB	34	2241 S 78 St	477-0576-000	C-2, RB	RB
37       7726 W Lincoln Ave       477-0554-000       C-2, RB       RB         38       7718 W Lincoln Ave       477-0553-000       C-2, RB       RB         39       2233-35 S 77 St       477-0550-001       C-2, RB       RB         40       2317 S 77 St       488-0046-000       C-2, RB       RB         41       2232 S 77 St       477-0540-000       C-2, RB       RB         42       2316 S 77 St       488-0025-000       C-2, RB       RB         43       2255-57 S 76 St       477-0820-000       C-2, RB       RB         44       2315 S 76 St       488-0002-003       C-2, RB       C-2         45       2256 S 76 St       476-0660-000       C-2, RB       RB	35	2236 S 78 St	477-0557-000	C-2, RB	RB
38       7718 W Lincoln Ave       477-0553-000       C-2, RB       RB         39       2233-35 S 77 St       477-0550-001       C-2, RB       RB         40       2317 S 77 St       488-0046-000       C-2, RB       RB         41       2232 S 77 St       477-0540-000       C-2, RB       RB         42       2316 S 77 St       488-0025-000       C-2, RB       RB         43       2255-57 S 76 St       477-0820-000       C-2, RB       RB         44       2315 S 76 St       488-0002-003       C-2, RB       C-2         45       2256 S 76 St       476-0660-000       C-2, RB       RB	36	2240 S 78 ST	477-0556-000	C-2, RB	RB
39	37	7726 W Lincoln Ave	477-0554-000	C-2, RB	RB
40       2317 S 77 St       488-0046-000       C-2, RB       RB         41       2232 S 77 St       477-0540-000       C-2, RB       RB         42       2316 S 77 St       488-0025-000       C-2, RB       RB         43       2255-57 S 76 St       477-0820-000       C-2, RB       RB         44       2315 S 76 St       488-0002-003       C-2, RB       C-2         45       2256 S 76 St       476-0660-000       C-2, RB       RB	38	7718 W Lincoln Ave	477-0553-000	C-2, RB	RB
41       2232 S 77 St       477-0540-000       C-2, RB       RB         42       2316 S 77 St       488-0025-000       C-2, RB       RB         43       2255-57 S 76 St       477-0820-000       C-2, RB       RB         44       2315 S 76 St       488-0002-003       C-2, RB       C-2         45       2256 S 76 St       476-0660-000       C-2, RB       RB	39	2233-35 S 77 St	477-0550-001	C-2, RB	RB
42       2316 S 77 St       488-0025-000       C-2, RB       RB         43       2255-57 S 76 St       477-0820-000       C-2, RB       RB         44       2315 S 76 St       488-0002-003       C-2, RB       C-2         45       2256 S 76 St       476-0660-000       C-2, RB       RB	40	2317 S 77 St	488-0046-000	C-2, RB	RB
43       2255-57 S 76 St       477-0820-000       C-2, RB       RB         44       2315 S 76 St       488-0002-003       C-2, RB       C-2         45       2256 S 76 St       476-0660-000       C-2, RB       RB	41	2232 S 77 St	477-0540-000	C-2, RB	RB
44 2315 S 76 St 488-0002-003 C-2, RB C-2 45 2256 S 76 St 476-0660-000 C-2, RB RB	42	2316 S 77 St	488-0025-000	C-2, RB	RB
45 2256 S 76 St 476-0660-000 C-2, RB RB	43	2255-57 S 76 St	477-0820-000	C-2, RB	RB
· ·	44	2315 S 76 St	488-0002-003	C-2, RB	C-2
46 7530 W Lincoln Ave 476-0659-000 C-2, RB C-2			476-0660-000		
	46	7530 W Lincoln Ave	476-0659-000	C-2, RB	C-2

Map ID	Address	Taxkey	<b>Existing Zoning</b>	Proposed Zoning
47	2316 S 76 St	489-0361-001	C-2, RB	RB
48	2257 S 75 St	476-0655-000	C-2, RB	RB
49	2321 S 75 St	489-0335-000	C-2, RB	RB
50	2318 S 75 St	489-0330-000	C-2, RB	RB
51	2319 S 74 St	489-0307-000	C-2, RB	RB
52	2318 S 74 St	489-0299-000	C-2, RB	RB
53	2323 S 73 St	489-0278-000	C-2, RB	RB
54	2318 S 73 St	489-0270-002	C-2, RB	RB
55	2319 S 72 St	489-0246-000	C-2, RB	RB
EG	2307-2353 S 60 St & 6021-	490-0001-001		RC
56	6023 W Lincoln Ave	490-0001-001	C-2, RB	RC
57	5923 W Lincoln Ave	491-0148-000	C-2, RB	C-2
58	5909 W Lincoln Ave	491-0147-000	C-2, RB	C-2
59	5330 W Lincoln Ave	474-0012-000	C-2	M-1
60	5318 W Lincoln Ave	474-0011-001	M-1, C-2	M-1
61	5300 W Lincoln Ave	474-0010-002	M-1, C-2	M-1
62	52** W Lincoln Ave	474-0010-005	C-2	M-1
63	5132-5202 W Lincoln Ave	474-0008-003	M-1, C-2	M-1
64	5000-16 W Lincoln Ave	474-0007-003	M-1, C-2	M-1

## Nathan Hale








# 59-6000 Block W. LINCOLNAVE ST 588 ST 588

## 51-5300 Block





# CITY OF WEST ALLIS NOTICE OF PUBLIC HEARING

Tuesday, October 18, 2022 7:00 p.m.

Grebe's Bakeries Inc 5132 W Lincoln Ave West Allis, WI 53219

NOTICE IS HEREBY GIVEN that the Common Council of the City of West Allis will conduct a public hearing on Tuesday October 18, 2022, at 7:00 P.M., or soon thereafter in the Common Council Chambers of West Allis City Hall, 7525 W. Greenfield Avenue, West Allis, Wisconsin on the:

Ordinance to amend section 19.01, the Official West Allis Zoning Map, for certain properties along the W. Lincoln Ave. corridor in alignment with the 2040 Comprehensive Plan.

Additional project information, comments or questions or concerns can be addressed by emailing <a href="mailto:planning@westalliswi.gov">planning@westalliswi.gov</a> or calling 414-302-8460.

You may express your opinion in writing to the <u>clerk@westalliswi.gov</u>, prior to the meeting, or in person at the public hearing at the above date, time and location.

Dated at West Allis, Wisconsin, this September 16 City Clerk PUBLISH: September 23, 2022 and September 30, 2022 O-2022-0145

#### NONDISCRIMINATION STATEMENT

The City of West Allis does not discriminate against individuals on the basis of race, color, religion, age, marital or veterans' status, sex, national origin, disability or any other legally protected status in the admission or access to, or treatment or employment in, its services, programs or activities.

#### AMERICANS WITH DISABILITIES ACT NOTICE

Upon reasonable notice, the City will furnish appropriate auxiliary aids and services, when necessary, to afford individuals with disabilities an equal opportunity to participate in and enjoy benefits of a service, program or activity provided by the City.

#### LIMITED ENGLISH PROFICIENCY STATEMENT

It is the policy of the City of West Allis to provide language access services to populations of persons with Limited English Proficiency (LEP) who are eligible to be served or likely to be directly affected by our programs. Such services will be focused on providing meaningful access to our programs, services and/or benefits



September 16, 2022

RE: Ordinance to amend section 19.01, the Official West Allis Zoning Map, for certain properties along the W. Lincoln Ave. corridor in alignment with the 2040 Comprehensive Plan

Dear property owner,

This letter is an invitation to attend the public hearing regarding rezoning properties along the Lincoln Ave corridor. Your property has been identified as a potential candidate for rezoning by the City of West Allis Common Council.

Most proposed rezonings will change a property's zoning from "split" (ex: C-2 commercial and RB residential) to the most appropriate district of the two. Properties directly along Lincoln Ave will typically be adjusted to solely a commercial district while properties that are not directly along Lincoln Ave will typically be adjusted to a residential-only district.

The proposed zoning changes are intended to:

- 1. Eliminate split zoning (where a single property is in multiple zoning districts) to avoid confusion
- 2. Align the corridor's zoning with the 2040 Comprehensive Plan and Future Land Use Map
- 3. Encourage more organized and consistent development
- 4. Guide future development towards the City's vision of a vibrant, active, commercial and residential mixed-use corridor

#### What this means for you

Zoning districts determine what uses are allowed and how a given property can be built upon. In most cases, rezoned properties will be unaffected. If rezoned, any existing uses will be allowed to continue to operate. Rezoning may impact what a property can be used for in the future and how new structures on the property can be built.

#### **Public Meeting Information**

Location: City Hall, 7525 W. Greenfield Ave.

**Date:** Tuesday, October 18

**Time:** 7:00 pm

If you have questions, please contact the Planning & Zoning office at <u>planning@westalliswi.gov</u>, or by calling Steve Schaer at (414) 302-8466 or Zac Roder at (414) 302-8465.

Steven J. Schaer, AICP


Manager, Planning & Zoning Office


City of West Allis

11601 W Lincoln Ave - 2606-10 S 117 St	Map ID	Address	Taxkey	Existing Zoning	
2005-105 T17 ST 2 9333 W Lincoln Ave 486-0012-001 RA-3, RC C-2 3 2213 S 93 St 479-0775-000 C-2, RB RB 4 2214 S 93 St 479-0802-000 C-2, RB RB 5 2215 S 92 St 479-096-000 C-2, RB RB 6 9121-27 W Lincoln Ave 487-0091-000 C-2, RB C-2 7 9105 W Lincoln Ave 487-0091-000 C-2, RB C-2 8 8733 W Lincoln Ave 487-0011-000 C-2, RB C-2 9 8727 W Lincoln Ave 487-0012-000 C-2, RB C-2 10 8723 W Lincoln Ave 487-0013-000 C-2, RB C-2 11 8717 W Lincoln Ave 487-0013-000 C-2, RB C-2 12 87** W Lincoln Ave 487-0017-001 C-2, RB C-2 13 2319 S 86 St 487-0023-003 C-2, RB RB 14 2317 S 85 St 487-0023-003 C-2, RB RB 15 8516 W Lincoln Ave 478-0493-001 C-2, RB RB 16 2316 S 85 St 487-003-003 C-2, RB RB 17 8416-18 W Lincoln Ave 478-0490-000 C-2, RB RB 18 2237-39 S 84 St 478-0492-000 C-2, RB RB 20 2316 S 84 St 487-0024-000 C-2, RB RB 21 2319-21 S 83 St 488-0352-000 C-2, RB RB 22 2312 S 83 St 488-0352-000 C-2, RB RB 23 2322-24 S 83 St 488-0352-000 C-2, RB RB 24 2321 S 82 St 488-0327-000 C-2, RB RB 25 2318-20 S 82 St 488-0345-000 C-2, RB RB 26 2317 S 81 St 488-0344-001 C-2, RB RB 27 2234 S 81 St 488-034-000 C-2, RB RB 28 2316 S 81 St 488-034-000 C-2, RB RB 29 2237 S 80 St 488-034-000 C-2, RB RB 20 2316 S 84 St 488-034-000 C-2, RB RB 21 2319-21 S 83 St 488-034-000 C-2, RB RB 24 2321 S 82 St 488-0327-000 C-2, RB RB 25 2318-20 S 82 St 488-0327-000 C-2, RB RB 26 2317 S 81 St 488-034-000 C-2, RB RB 27 2234 S 81 St 488-034-000 C-2, RB RB 28 236 S 81 St 488-034-000 C-2, RB RB 29 2237 S 80 St 477-0614-000 C-2, RB RB 30 2232 S 80 St 477-0636-000 C-2, RB RB 31 2240 S 80 St 477-0656-000 C-2, RB RB 32 2233 S 79 St 477-0559-000 C-2, RB RB 33 2240 S 78 St 477-0559-000 C-2, RB RB 34 2241 S 78 St 477-0559-000 C-2, RB RB 35 2236 S 78 St 477-0550-001 C-2, RB RB 36 2240 S 78 ST 477-0550-000 C-2, RB RB 37 7726 W Lincoln Ave 477-0550-000 C-2, RB RB 38 7718 W Lincoln Ave 477-0550-000 C-2, RB RB 39 2233-35 S 77 St 477-0550-000 C-2, RB RB 31 2240 S 78 St 477-0550-000 C-2, RB RB 31 2240 S 76 St 477-0550-000 C-2, RB RB 31 2255-57 S 76 St 477-0560-000 C-2, RB RB 34 2255-57 S 76 St	1	11601 W Lincoln Ave -	183 0000 003		PC
3	ı	2606-10 S 117 St	403-9999-002	NA-1, NA-3, NO	NO
4         2214 S 93 St         479-0802-000         C-2, RB         RB           5         2215 S 92 St         479-0796-000         C-2, RB         C-2           6         9121-27 W Lincoln Ave         487-0091-000         C-2, RB         C-2           7         9105 W Lincoln Ave         487-0011-000         C-2, RB         C-2           8         8733 W Lincoln Ave         487-0012-000         C-2, RB         C-2           9         8727 W Lincoln Ave         487-0013-000         C-2, RB         C-2           10         8723 W Lincoln Ave         487-0013-000         C-2, RB         C-2           11         8717 W Lincoln Ave         487-0014-000         C-2, RB         C-2           12         87** W Lincoln Ave         487-0023-003         C-2, RB         C-2           13         2319 S 86 St         487-0028-001         C-2, RB         RB           14         2317 S 85 St         487-0028-001         C-2, RB         RB           15         8516 W Lincoln Ave         478-0493-001         C-2, RB         RB           17         8416-18 W Lincoln Ave         478-0492-000         C-2, RB         RB           17         8416-18 W Lincoln Ave         478-0492-000		9333 W Lincoln Ave	486-0012-001	RA-3, RC	C-2
5         2215 S 92 St         479-0796-000         C-2, RB         RB           6         9121-27 W Lincoln Ave         487-0091-000         C-2, RB         C-2           7         9105 W Lincoln Ave         487-0010-000         C-2, RB         C-2           8         8733 W Lincoln Ave         487-0011-000         C-2, RB         C-2           9         8727 W Lincoln Ave         487-0013-000         C-2, RB         C-2           10         8723 W Lincoln Ave         487-0014-000         C-2, RB         C-2           11         8717 W Lincoln Ave         487-0014-000         C-2, RB         C-2           12         87** W Lincoln Ave         487-0023-003         C-2, RB         C-2           13         2319 S 86 St         487-0028-001         C-2, RB         RB           14         2317 S 85 St         487-0028-001         C-2, RB         RB           15         8516 W Lincoln Ave         478-0493-001         C-2, RB         RC           16         2316 S 85 St         487-0003-003         C-2, RB         RB           17         8416-18 W Lincoln Ave         478-0490-000         C-2, RB         C-2           18         22315 S 84 St         487-0001-000         C-2, RB	3	2213 S 93 St	479-0775-000	C-2, RB	RB
6 9121-27 W Lincoln Ave 487-0091-000 C-2, RB C-2 7 9105 W Lincoln Ave 487-0088-001 C-2, RB C-2 8 8733 W Lincoln Ave 487-0011-000 C-2, RB C-2 9 8727 W Lincoln Ave 487-0012-000 C-2, RB C-2 10 8723 W Lincoln Ave 487-0013-000 C-2, RB C-2 11 8717 W Lincoln Ave 487-0013-000 C-2, RB C-2 12 87** W Lincoln Ave 487-0017-001 C-2, RB C-2 13 2319 S 86 St 487-0023-003 C-2, RB RB 14 2317 S 85 St 487-0023-003 C-2, RB RB 15 8516 W Lincoln Ave 478-0493-001 C-2, RB RB 16 2316 S 85 St 487-003-003 C-2, RB RB 17 8416-18 W Lincoln Ave 478-0493-001 C-2, RB RB 17 8416-18 W Lincoln Ave 478-0490-000 C-2, RB RB 18 2237-39 S 84 St 478-0492-000 C-2, RB RB 20 2316 S 84 St 488-0373-001 C-2, RB RB 21 2319-21 S 83 St 488-0345-000 C-2, RB RB 22 2312 S 83 St 488-0345-000 C-2, RB RB 23 2322-24 S 83 St 488-0345-000 C-2, RB RB 24 2321 S 82 St 488-0344-001 C-2, RB RB 25 2318-20 S 82 St 488-0344-001 C-2, RB RB 26 2317 S 81 St 488-0241-000 C-2, RB RB 27 2234 S 81 St 488-0261-000 C-2, RB RB 28 2316 S 81 St 488-0261-000 C-2, RB RB 29 2237 S 80 St 477-0614-000 C-2, RB RB 29 2237 S 80 St 477-0636-000 C-2, RB RB 30 2323 S 80 St 477-0836-000 C-2, RB RB 31 2240 S 80 St 477-0836-000 C-2, RB RB 32 2233 S 79 St 477-0536-000 C-2, RB RB 33 2240 S 79 St 477-0556-000 C-2, RB RB 34 2241 S 78 St 477-0556-000 C-2, RB RB 35 2236 S 78 St 477-0556-000 C-2, RB RB 36 2240 S 79 St 477-0556-000 C-2, RB RB 37 7726 W Lincoln Ave 477-0554-000 C-2, RB RB 38 7718 W Lincoln Ave 477-0554-000 C-2, RB RB 39 2233-35 S 77 St 477-0550-001 C-2, RB RB 40 2315 S 76 St 477-0560-000 C-2, RB RB 41 2232 S 77 St 477-0560-000 C-2, RB RB 42 2316 S 77 St 488-0025-000 C-2, RB RB 43 2255-57 S 76 St 477-0560-000 C-2, RB RB 44 2315 S 76 St 477-0600-000 C-2, RB RB 45 256 S 76 St 477-0600-000 C-2, RB RB 46 2315 S 76 St 477-0600-000 C-2, RB RB 47 25266 S 76 St 477-0600-000 C-2, RB RB		2214 S 93 St	479-0802-000	C-2, RB	RB
7 9105 W Lincoln Ave 487-0088-001 C-2, RB C-2 8 8733 W Lincoln Ave 487-0011-000 C-2, RB C-2 9 8727 W Lincoln Ave 487-0013-000 C-2, RB C-2 10 8723 W Lincoln Ave 487-0013-000 C-2, RB C-2 11 8717 W Lincoln Ave 487-0013-000 C-2, RB C-2 12 87** W Lincoln Ave 487-0014-000 C-2, RB C-2 13 2319 S 86 St 487-0023-003 C-2, RB RB 14 2317 S 85 St 487-0028-001 C-2, RB RB 15 8516 W Lincoln Ave 478-0493-001 C-2, RB RB 16 2316 S 85 St 487-00208-001 C-2, RB RB 17 8416-18 W Lincoln Ave 478-0490-000 C-2, RB RB 18 2237-39 S 84 St 478-0490-000 C-2, RB RB 19 2315 S 84 St 487-0004-001 C-2, RB RB 20 2316 S 84 St 488-0373-001 C-2, RB RB 21 2319-21 S 83 St 488-0352-000 C-2, RB RB 22 2312 S 83 St 488-0352-000 C-2, RB RB 23 2322-24 S 83 St 488-0344-001 C-2, RB RB 24 2321 S 82 St 488-0344-001 C-2, RB RB 25 2318-20 S 82 St 488-0344-001 C-2, RB RB 26 2317 S 81 St 488-0344-001 C-2, RB RB 27 2234 S 81 St 488-0344-001 C-2, RB RB 28 23 2322-24 S 83 St 488-03404-001 C-2, RB RB 29 2312 S 82 St 488-0342-000 C-2, RB RB 20 2316 S 82 St 488-03404-001 C-2, RB RB 21 2319-21 S 83 St 488-0240-001 C-2, RB RB 22 2312 S 83 St 488-0344-001 C-2, RB RB 23 2322-24 S 83 St 488-0344-001 C-2, RB RB 24 2321 S 82 St 488-0344-001 C-2, RB RB 25 2318-20 S 82 St 488-0240-001 C-2, RB RB 26 2317 S 81 St 488-0240-001 C-2, RB RB 27 2234 S 81 St 488-0240-000 C-2, RB RB 28 2316 S 81 St 488-0240-000 C-2, RB RB 30 2323 S 80 St 477-0614-000 C-2, RB RB 31 2240 S 80 St 477-0595-000 C-2, RB RB 32 2233 S 80 St 477-0595-000 C-2, RB RB 33 2240 S 79 St 477-0595-000 C-2, RB RB 34 2241 S 78 St 477-0557-000 C-2, RB RB 35 2236 S 78 St 477-0557-000 C-2, RB RB 36 2240 S 78 ST 477-0556-000 C-2, RB RB 37 7726 W Lincoln Ave 477-0553-000 C-2, RB RB 38 7718 W Lincoln Ave 477-0550-000 C-2, RB RB 39 2233 S 80 St 477-0550-000 C-2, RB RB 40 2315 S 76 St 476-0660-000 C-2, RB RB 41 2232 S 77 St 488-0025-000 C-2, RB RB 42 2316 S 77 St 488-0025-000 C-2, RB RB 43 2255-57 S 76 St 476-0660-000 C-2, RB RB 44 2315 S 76 St 476-0660-000 C-2, RB RB	5	2215 S 92 St	479-0796-000	C-2, RB	RB
8 8733 W Lincoln Ave 487-0011-000 C-2, RB C-2 9 8727 W Lincoln Ave 487-0012-000 C-2, RB C-2 10 8723 W Lincoln Ave 487-0013-000 C-2, RB C-2 11 8717 W Lincoln Ave 487-0014-000 C-2, RB C-2 12 87** W Lincoln Ave 487-0014-001 C-2, RB C-2 13 2319 S 86 St 487-0028-003 C-2, RB RB 14 2317 S 85 St 487-0028-001 C-2, RB RB 15 8516 W Lincoln Ave 478-0493-001 C-2, RB RB 16 2316 S 85 St 487-0028-001 C-2, RB RB 17 8416-18 W Lincoln Ave 478-0493-001 C-2, RB RB 18 C-2 19 2315 S 84 St 487-0003-003 C-2, RB RB 19 2315 S 84 St 487-0004-000 C-2, RB C-2 19 2315 S 84 St 488-0492-000 C-2, RB RB 20 2316 S 84 St 488-0345-000 C-2, RB RB 21 2319-21 S 83 St 488-0345-000 C-2, RB RB 22 2312 S 83 St 488-0344-001 C-2, RB RB 23 2322-24 S 83 St 488-0344-001 C-2, RB RB 24 2321 S 82 St 488-0345-000 C-2, RB RB 25 2318-20 S 82 St 488-0342-000 C-2, RB RB 26 2317 S 81 St 488-0261-000 C-2, RB RB 27 2234 S 81 St 488-0261-000 C-2, RB RB 28 23 18 S 81 St 488-0261-000 C-2, RB RB 29 2237 S 80 St 477-0614-000 C-2, RB RB 30 2323 S 80 St 477-0614-000 C-2, RB RB 31 2240 S 80 St 477-0614-000 C-2, RB RB 32 2233 S 80 St 477-0614-000 C-2, RB RB 33 22240 S 79 St 477-0595-000 C-2, RB RB 34 2241 S 78 St 477-0595-000 C-2, RB RB 35 2236 S 78 St 477-0596-000 C-2, RB RB 36 2240 S 78 ST 477-0559-000 C-2, RB RB 37 7726 W Lincoln Ave 477-0556-000 C-2, RB RB 38 7718 W Lincoln Ave 477-0556-000 C-2, RB RB 39 2233-3 S 87 St 477-0556-000 C-2, RB RB 30 2233 S 77 St 477-0556-000 C-2, RB RB 31 2240 S 78 ST 477-0556-000 C-2, RB RB 32 2231 S 77 St 488-0025-000 C-2, RB RB 34 2241 S 78 St 477-0556-000 C-2, RB RB 35 2236 S 77 St 477-0550-000 C-2, RB RB 36 2236 S 77 St 477-0550-000 C-2, RB RB 37 7726 W Lincoln Ave 477-0550-000 C-2, RB RB 38 7718 W Lincoln Ave 477-0550-000 C-2, RB RB 44 2315 S 76 St 477-0640-000 C-2, RB RB 45 2255-57 S 76 St 477-0660-000 C-2, RB RB 46 2255-57 S 76 St 477-0660-000 C-2, RB RB 47 2255-57 S 76 St 477-0560-000 C-2, RB RB 48 2255-57 S 76 St 478-0020-000 C-2, RB RB 48 2255-57 S 76 St 476-0660-000 C-2, RB RB	6	9121-27 W Lincoln Ave	487-0091-000	C-2, RB	C-2
9 8727 W Lincoln Ave 487-0012-000 C-2, RB C-2 10 8723 W Lincoln Ave 487-0013-000 C-2, RB C-2 11 8717 W Lincoln Ave 487-0014-000 C-2, RB C-2 12 87** W Lincoln Ave 487-0017-001 C-2, RB C-2 13 2319 S 86 St 487-0023-003 C-2, RB RB 14 2317 S 85 St 487-0023-001 C-2, RB RB 15 8516 W Lincoln Ave 478-0493-001 C-2, RB RB 16 2316 S 85 St 487-0003-003 C-2, RB RB 17 8416-18 W Lincoln Ave 478-0493-001 C-2, RB RB 17 8416-18 W Lincoln Ave 478-0490-000 C-2, RB RB 19 2315 S 84 St 487-0004-001 C-2, RB RB 20 2316 S 84 St 488-0373-001 C-2, RB RB 21 2319-21 S 83 St 488-0352-000 C-2, RB RB 22 2312 S 83 St 488-0352-000 C-2, RB RB 23 2322-24 S 83 St 488-0352-000 C-2, RB RB 24 2321 S 82 St 488-0352-000 C-2, RB RB 25 2318-20 S 82 St 488-0327-000 C-2, RB RB 26 2317 S 81 St 488-0327-000 C-2, RB RB 27 2234 S 81 St 488-0327-000 C-2, RB RB 28 2318-20 S 82 St 488-0242-001 C-2, RB RB 29 2237 S 80 St 488-0242-001 C-2, RB RB 20 2316 S 81 St 488-0242-001 C-2, RB RB 21 2319-21 S 83 St 488-0242-001 C-2, RB RB 22 2312 S 83 St 488-0242-001 C-2, RB RB 23 2322-34 S 81 St 488-0240-000 C-2, RB RB 24 2321 S 81 St 488-0240-000 C-2, RB RB 25 2318-20 S 82 St 488-0240-000 C-2, RB RB 26 2317 S 81 St 488-0261-000 C-2, RB RB 27 2234 S 81 St 488-0261-000 C-2, RB RB 28 2316 S 81 St 488-0261-000 C-2, RB RB 29 2237 S 80 St 477-0610-000 C-2, RB RB 30 2323 S 80 St 477-0610-000 C-2, RB RB 31 2240 S 80 St 477-0690-000 C-2, RB RB 32 2223 S 79 St 477-0690-000 C-2, RB RB 33 2240 S 79 St 477-0590-000 C-2, RB RB 34 2241 S 78 St 477-0590-000 C-2, RB RB 35 2236 S 78 St 477-0590-000 C-2, RB RB 36 2240 S 79 St 477-0590-000 C-2, RB RB 37 7726 W Lincoln Ave 477-0550-000 C-2, RB RB 39 2233-S5 S 77 St 477-0550-000 C-2, RB RB 40 2315 S 76 St 478-0600-000 C-2, RB RB 41 2232 S 77 St 477-0560-000 C-2, RB RB 42 2316 S 77 St 477-0560-000 C-2, RB RB 43 2255-57 S 76 St 477-0600-000 C-2, RB RB 44 2315 S 76 St 478-0600-000 C-2, RB RB 44 2315 S 76 St 478-0600-000 C-2, RB RB 45 2256 S 76 St 476-0600-000 C-2, RB RB	7	9105 W Lincoln Ave	487-0088-001	C-2, RB	C-2
10 8723 W Lincoln Ave 487-0013-000 C-2, RB C-2 11 8717 W Lincoln Ave 487-0014-000 C-2, RB C-2 12 87** W Lincoln Ave 487-0017-001 C-2, RB C-2 13 2319 S 86 St 487-0023-003 C-2, RB RB 14 2317 S 85 St 487-0028-001 C-2, RB RB 15 8516 W Lincoln Ave 478-0493-001 C-2, RB RB 16 2316 S 85 St 487-003-003 C-2, RB RB 17 8416-18 W Lincoln Ave 478-0493-001 C-2, RB RB 17 8416-18 W Lincoln Ave 478-0493-000 C-2, RB C-2 18 2237-39 S 84 St 487-0004-000 C-2, RB RB 20 2316 S 84 St 487-0004-001 C-2, RB RB 21 2319-21 S 83 St 488-0352-000 C-2, RB RB 22 2312 S 83 St 488-0352-000 C-2, RB RB 23 2322-24 S 83 St 488-0345-000 C-2, RB RB 24 2321 S 82 St 488-0345-000 C-2, RB RB 25 2318-20 S 82 St 488-0345-000 C-2, RB RB 26 2317 S 81 St 488-0345-000 C-2, RB RB 27 2234 S 81 St 488-034001 C-2, RB RB 28 2316 S 81 St 488-0242-001 C-2, RB RB 29 2237 S 80 St 488-0242-001 C-2, RB RB 20 2316 S 84 St 488-0345-000 C-2, RB RB 21 2339-21 S 83 St 488-0345-000 C-2, RB RB 22 2318-20 S 82 St 488-0242-001 C-2, RB RB 23 2322-24 S 83 St 488-0242-001 C-2, RB RB 24 2321 S 83 St 488-0240-000 C-2, RB RB 25 2318-20 S 82 St 488-0240-000 C-2, RB RB 26 2317 S 81 St 488-0240-000 C-2, RB RB 27 2234 S 81 St 477-0614-000 C-2, RB RB 28 2316 S 81 St 488-0261-000 C-2, RB RB 30 2323 S 80 St 477-0610-000 C-2, RB RB 31 2240 S 80 St 477-0610-000 C-2, RB RB 32 2233 S 79 St 477-0610-000 C-2, RB RB 33 2240 S 79 St 477-06595-000 C-2, RB RB 34 2241 S 78 St 477-0595-000 C-2, RB RB 35 2236 S 78 St 477-0595-000 C-2, RB RB 36 2240 S 79 St 477-0595-000 C-2, RB RB 37 7726 W Lincoln Ave 477-0556-000 C-2, RB RB 39 2233-35 S 77 St 477-0556-000 C-2, RB RB 30 2233-35 S 77 St 477-0556-000 C-2, RB RB 31 7718 W Lincoln Ave 477-0556-000 C-2, RB RB 34 2241 S 78 St 477-0556-000 C-2, RB RB 35 2236 S 76 St 477-0550-000 C-2, RB RB 36 2240 S 78 ST 477-0556-000 C-2, RB RB 37 7726 W Lincoln Ave 477-0556-000 C-2, RB RB 38 7718 W Lincoln Ave 477-0556-000 C-2, RB RB 39 2233-35 S 77 St 477-0560-000 C-2, RB RB 40 2317 S 77 St 488-0002-000 C-2, RB RB 41 2232 S 77 St 478-0000 C-2, RB RB 42 2236 S 76 St 478-00000 C-2	8	8733 W Lincoln Ave	487-0011-000	C-2, RB	C-2
11         8717 W Lincoln Ave         487-0014-000         C-2, RB         C-2           12         87** W Lincoln Ave         487-0017-001         C-2, RB         C-2           13         2319 S 86 St         487-0023-003         C-2, RB         RB           14         2317 S 85 St         487-0028-001         C-2, RB         RB           15         8516 W Lincoln Ave         478-0493-001         C-2, RB         RC           16         2316 S 85 St         487-0003-003         C-2, RB         RB           17         8416-18 W Lincoln Ave         478-0492-000         C-2, RB         C-2           18         2237-39 S 84 St         478-0492-000         C-2, RB         C-2           19         2315 S 84 St         487-0004-001         C-2, RB         RB           20         2316 S 84 St         488-0373-001         C-2, RB         RB           21         2319-21 S 83 St         488-0352-000         C-2, RB         RB           22         2312 S 83 St         488-0345-000         C-2, RB         RB           23         2322-24 S 83 St         488-0327-000         C-2, RB         RB           24         2321 S 82 St         488-0241-001         C-2, RB         RB <td>9</td> <td>8727 W Lincoln Ave</td> <td>487-0012-000</td> <td>C-2, RB</td> <td>C-2</td>	9	8727 W Lincoln Ave	487-0012-000	C-2, RB	C-2
12 87** W Lincoln Ave 487-0017-001 C-2, RB RB RB   13 2319 S 86 St 487-0023-003 C-2, RB RB   14 2317 S 85 St 487-0028-001 C-2, RB RB   15 8516 W Lincoln Ave 478-0493-001 C-2, RB RB   16 2316 S 85 St 487-0003-003 C-2, RB RB   17 8416-18 W Lincoln Ave 478-0490-000 C-2, RB C-2   18 2237-39 S 84 St 478-0492-000 C-2, RB C-2   19 2315 S 84 St 487-0004-001 C-2, RB RB   20 2316 S 84 St 487-0004-001 C-2, RB RB   20 2316 S 84 St 488-0373-001 C-2, RB RB   21 2319-21 S 83 St 488-0352-000 C-2, RB RB   22 2312 S 83 St 488-0345-000 C-2, RB RB   23 2322-24 S 83 St 488-0344-001 C-2, RB RB   24 2321 S 82 St 488-0344-001 C-2, RB RB   25 2318-20 S 82 St 488-0242-001 C-2, RB RB   26 2317 S 81 St 488-0242-001 C-2, RB RB   27 2234 S 81 St 488-0261-000 C-2, RB RB   28 2316 S 81 St 488-0261-000 C-2, RB RB   29 2237 S 80 St 477-0614-000 C-2, RB RB   29 2237 S 80 St 477-0614-000 C-2, RB RB   30 2323 S 80 St 477-0595-000 C-2, RB RB   31 2240 S 80 St 477-0595-000 C-2, RB RB   32 2233 S 79 St 477-0596-000 C-2, RB RB   33 2240 S 79 St 477-0576-000 C-2, RB RB   34 2241 S 78 St 477-0576-000 C-2, RB RB   35 2236 S 78 St 477-0579-001 C-2, RB RB   36 2240 S 78 ST 477-0576-000 C-2, RB RB   37 7726 W Lincoln Ave 477-0554-000 C-2, RB RB   38 7718 W Lincoln Ave 477-0553-000 C-2, RB RB   39 2233-35 S 77 St 477-0550-000 C-2, RB RB   40 22315 S 77 St 488-0025-000 C-2, RB RB   41 2232 S 77 St 488-0025-000 C-2, RB RB   42 2316 S 78 St 477-0550-001 C-2, RB RB   43 2255-57 S 76 St 477-0550-000 C-2, RB RB   44 2316 S 77 St 488-0025-000 C-2, RB RB   45 2256 S 76 St 476-0660-000 C-2, RB RB   46 2256 S 76 St 476-0660-000 C-2, RB RB   47 2256 S 76 St 476-0660-000 C-2, RB RB   48 2256 S 76 St 476-0660-000 C-2, RB RB   48 2256 S 76 St 476-0660-000 C-2, RB RB   48 2255-57 S 76 St 477-05000 C-2, RB RB   48 2255-57 S 76 St 477-05000 C-2, RB RB   48 2255-57 S 76 St 477-05000 C-2, RB RB   48 2255-57 S 76 St 477-05000 C-2, RB RB   48 2255-57 S 76 St 477-05000 C-2, RB RB   48 2255-57 S 76 St 477-05000 C-2, RB RB   48 2255-57 S 76 St 477-05000 C-2, RB RB   48 2255-57 S 76	10	8723 W Lincoln Ave	487-0013-000	C-2, RB	C-2
13	11	8717 W Lincoln Ave	487-0014-000	C-2, RB	C-2
14       2317 S 85 St       487-0028-001       C-2, RB       RB         15       8516 W Lincoln Ave       478-0493-001       C-2, RB       RC         16       2316 S 85 St       487-0003-003       C-2, RB       RB         17       8416-18 W Lincoln Ave       478-0490-000       C-2, RB       C-2         18       2237-39 S 84 St       478-0492-000       C-2, RB       C-2         19       2315 S 84 St       487-0004-001       C-2, RB       RB         20       2316 S 84 St       488-0352-000       C-2, RB       RB         21       2319-21 S 83 St       488-0345-000       C-2, RB       RB         22       2312 S 83 St       488-0345-000       C-2, RB       RB         23       2322-24 S 83 St       488-0344-001       C-2, RB       RB         24       2321 S 82 St       488-0327-000       C-2, RB       RB         25       2318-20 S 82 St       488-0261-000       C-2, RB       RB         26       2317 S 81 St       488-0218-000       C-2, RB       RB         27       2234 S 81 St       477-0614-000       C-2, RB       RB         28       2316 S 81 St       477-05900       C-2, RB       RB <td>12</td> <td>87** W Lincoln Ave</td> <td>487-0017-001</td> <td>C-2, RB</td> <td>C-2</td>	12	87** W Lincoln Ave	487-0017-001	C-2, RB	C-2
15         8516 W Lincoln Ave         478-0493-001         C-2, RB         RB           16         2316 S 85 St         487-0003-003         C-2, RB         RB           17         8416-18 W Lincoln Ave         478-0490-000         C-2, RB         C-2           18         2237-39 S 84 St         478-0492-000         C-2, RB         C-2           19         2315 S 84 St         487-0004-001         C-2, RB         RB           20         2316 S 84 St         488-0373-001         C-2, RB         RB           21         2319-21 S 83 St         488-0352-000         C-2, RB         RB           21         2319-21 S 83 St         488-0345-000         C-2, RB         RB           23         2322-24 S 83 St         488-0344-001         C-2, RB         RB           23         2322-24 S 83 St         488-0344-001         C-2, RB         RB           24         2321 S 82 St         488-0341-000         C-2, RB         RB           25         2318-20 S 82 St         488-0241-000         C-2, RB         RB           26         2317 S 81 St         477-0614-000         C-2, RB         RB           27         2234 S 80 St         477-05900         C-2, RB         RB </td <td>13</td> <td>2319 S 86 St</td> <td>487-0023-003</td> <td>C-2, RB</td> <td>RB</td>	13	2319 S 86 St	487-0023-003	C-2, RB	RB
16       2316 S 85 St       487-0003-003       C-2, RB       RB         17       8416-18 W Lincoln Ave       478-0490-000       C-2, RB       C-2         18       2237-39 S 84 St       478-0492-000       C-2, RB       C-2         19       2315 S 84 St       487-0004-001       C-2, RB       RB         20       2316 S 84 St       488-0373-001       C-2, RB       RB         21       2319-21 S 83 St       488-0352-000       C-2, RB       RB         22       2312 S 83 St       488-0345-000       C-2, RB       RB         23       2322-24 S 83 St       488-0344-001       C-2, RB       RB         24       2321 S 82 St       488-0344-001       C-2, RB       RB         25       2318-20 S 82 St       488-0242-001       C-2, RB       RB         26       2317 S 81 St       488-0218-000       C-2, RB       RB         27       2234 S 81 St       488-0218-000       C-2, RB       RB         28       2316 S 81 St       477-0614-000       C-2, RB       RB         30       2323 S 80 St       477-0595-000       C-2, RB       RB         31       2240 S 79 St       477-0599-001       C-2, RB       RB	14	2317 S 85 St	487-0028-001	C-2, RB	RB
17       8416-18 W Lincoln Ave       478-0490-000       C-2, RB       C-2         18       2237-39 S 84 St       478-0492-000       C-2, RB       C-2         19       2315 S 84 St       487-0004-001       C-2, RB       RB         20       2316 S 84 St       488-0373-001       C-2, RB       RB         21       2319-21 S 83 St       488-0352-000       C-2, RB       RB         22       2312 S 83 St       488-0345-000       C-2, RB       RB         23       2322-24 S 83 St       488-0345-000       C-2, RB       RB         24       2321 S 82 St       488-0327-000       C-2, RB       RB         25       2318-20 S 82 St       488-0221-000       C-2, RB       RB         26       2317 S 81 St       488-0221-000       C-2, RB       RB         27       2234 S 81 St       477-0614-000       C-2, RB       RB         28       2316 S 81 St       477-0510-000       C-2, RB       RB         30       2323 S 80 St       477-0595-000       C-2, RB       RB         31       2240 S 80 St       477-0595-000       C-2, RB       RB         32       2233 S 79 St       477-0570-000       C-2, RB       RB	15	8516 W Lincoln Ave	478-0493-001	C-2, RB	RC
18       2237-39 S 84 St       478-0492-000       C-2, RB       C-2         19       2315 S 84 St       487-0004-001       C-2, RB       RB         20       2316 S 84 St       488-0373-001       C-2, RB       RB         21       2319-21 S 83 St       488-0352-000       C-2, RB       RB         22       2312 S 83 St       488-0345-000       C-2, RB       RB         23       2322-24 S 83 St       488-0344-001       C-2, RB       RB         24       2321 S 82 St       488-0327-000       C-2, RB       RB         25       2318-20 S 82 St       488-0327-000       C-2, RB       RB         26       2317 S 81 St       488-0242-001       C-2, RB       RB         27       2234 S 81 St       488-0261-000       C-2, RB       RB         28       2316 S 81 St       488-0218-000       C-2, RB       RB         29       2237 S 80 St       477-0614-000       C-2, RB       RB         30       2323 S 80 St       477-0595-000       C-2, RB       RB         31       2240 S 80 St       477-0595-000       C-2, RB       RB         32       2233 S 79 St       477-0579-001       C-2, RB       RB	16	2316 S 85 St	487-0003-003	C-2, RB	RB
18       2237-39 S 84 St       478-0492-000       C-2, RB       C-2         19       2315 S 84 St       487-0004-001       C-2, RB       RB         20       2316 S 84 St       488-0373-001       C-2, RB       RB         21       2319-21 S 83 St       488-0352-000       C-2, RB       RB         22       2312 S 83 St       488-0345-000       C-2, RB       RB         23       2322-24 S 83 St       488-0347-000       C-2, RB       RB         24       2321 S 82 St       488-0327-000       C-2, RB       RB         25       2318-20 S 82 St       488-0242-001       C-2, RB       RB         26       2317 S 81 St       488-0261-000       C-2, RB       RB         27       2234 S 81 St       488-0218-000       C-2, RB       RB         28       2316 S 81 St       488-0218-000       C-2, RB       RB         29       2237 S 80 St       477-0610-000       C-2, RB       RB         30       2323 S 80 St       477-0595-000       C-2, RB       RB         31       2240 S 80 St       477-0595-000       C-2, RB       RB         32       2233 S 79 St       477-0576-000       C-2, RB       RB	17	8416-18 W Lincoln Ave	478-0490-000	C-2, RB	C-2
20	18	2237-39 S 84 St	478-0492-000		C-2
21	19	2315 S 84 St	487-0004-001	C-2, RB	RB
22       2312 S 83 St       488-0345-000       C-2, RB       RB         23       2322-24 S 83 St       488-0344-001       C-2, RB       RB         24       2321 S 82 St       488-0327-000       C-2, RB       RB         25       2318-20 S 82 St       488-0242-001       C-2, RB       RB         26       2317 S 81 St       488-0242-000       C-2, RB       RB         27       2234 S 81 St       477-0614-000       C-2, RB       RB         28       2316 S 81 St       488-0218-000       C-2, RB       RB         29       2237 S 80 St       477-0610-000       C-2, RB       RB         30       2323 S 80 St       477-0836-000       C-2, RB       RB         31       2240 S 80 St       477-0595-000       C-2, RB       RB         32       2233 S 79 St       477-0591-000       C-2, RB       RB         33       2240 S 79 St       477-0579-001       C-2, RB       RB         34       2241 S 78 St       477-0557-000       C-2, RB       RB         35       2236 S 78 St       477-0556-000       C-2, RB       RB         36       2240 S 78 ST       477-0550-001       C-2, RB       RB <td< td=""><td>20</td><td>2316 S 84 St</td><td>488-0373-001</td><td>C-2, RB</td><td>RB</td></td<>	20	2316 S 84 St	488-0373-001	C-2, RB	RB
23       2322-24 S 83 St       488-0344-001       C-2, RB       RB         24       2321 S 82 St       488-0327-000       C-2, RB       RB         25       2318-20 S 82 St       488-0242-001       C-2, RB       RB         26       2317 S 81 St       488-0261-000       C-2, RB       RB         27       2234 S 81 St       477-0614-000       C-2, RB       RB         28       2316 S 81 St       488-0218-000       C-2, RB       RB         29       2237 S 80 St       477-0610-000       C-2, RB       RB         30       2323 S 80 St       477-0595-000       C-2, RB       RB         31       2240 S 80 St       477-0595-000       C-2, RB       RB         32       2233 S 79 St       477-0591-000       C-2, RB       RB         33       2240 S 79 St       477-0579-001       C-2, RB       RB         34       2241 S 78 St       477-0576-000       C-2, RB       RB         35       2236 S 78 St       477-0556-000       C-2, RB       RB         36       2240 S 77 St       477-0550-001       C-2, RB       RB         37       7726 W Lincoln Ave       477-0550-001       C-2, RB       RB	21	2319-21 S 83 St	488-0352-000	C-2, RB	RB
24       2321 S 82 St       488-0327-000       C-2, RB       RB         25       2318-20 S 82 St       488-0242-001       C-2, RB       RB         26       2317 S 81 St       488-0261-000       C-2, RB       RB         27       2234 S 81 St       477-0614-000       C-2, RB       RB         28       2316 S 81 St       488-0218-000       C-2, RB       RB         29       2237 S 80 St       477-0610-000       C-2, RB       RB         30       2323 S 80 St       477-0595-000       C-2, RB       RB         31       2240 S 80 St       477-0595-000       C-2, RB       RB         32       2233 S 79 St       477-0591-000       C-2, RB       RB         33       2240 S 79 St       477-0576-000       C-2, RB       RB         34       2241 S 78 St       477-0576-000       C-2, RB       RB         35       2236 S 78 St       477-0556-000       C-2, RB       RB         36       2240 S 78 ST       477-0554-000       C-2, RB       RB         37       7726 W Lincoln Ave       477-0550-001       C-2, RB       RB         39       2233-35 S 77 St       477-0550-001       C-2, RB       RB	22	2312 S 83 St	488-0345-000	C-2, RB	RB
25       2318-20 S 82 St       488-0242-001       C-2, RB       RB         26       2317 S 81 St       488-0261-000       C-2, RB       RB         27       2234 S 81 St       477-0614-000       C-2, RB       RB         28       2316 S 81 St       488-0218-000       C-2, RB       RB         29       2237 S 80 St       477-0610-000       C-2, RB       RB         30       2323 S 80 St       477-0836-000       C-2, RB       RB         31       2240 S 80 St       477-0595-000       C-2, RB       RB         32       2233 S 79 St       477-0591-000       C-2, RB       RB         33       2240 S 79 St       477-0579-001       C-2, RB       RB         34       2241 S 78 St       477-0576-000       C-2, RB       RB         35       2236 S 78 St       477-0557-000       C-2, RB       RB         36       2240 S 78 ST       477-0554-000       C-2, RB       RB         37       7726 W Lincoln Ave       477-0553-000       C-2, RB       RB         39       2233-35 S 77 St       477-0550-001       C-2, RB       RB         40       2317 S 77 St       488-0046-000       C-2, RB       RB	23	2322-24 S 83 St	488-0344-001	C-2, RB	RB
26       2317 S 81 St       488-0261-000       C-2, RB       RB         27       2234 S 81 St       477-0614-000       C-2, RB       RB         28       2316 S 81 St       488-0218-000       C-2, RB       RB         29       2237 S 80 St       477-0610-000       C-2, RB       RB         30       2323 S 80 St       477-0836-000       C-2, RB       RB         31       2240 S 80 St       477-0595-000       C-2, RB       RB         32       2233 S 79 St       477-0591-000       C-2, RB       RB         33       2240 S 79 St       477-0579-001       C-2, RB       RB         34       2241 S 78 St       477-0576-000       C-2, RB       RB         35       2236 S 78 St       477-0557-000       C-2, RB       RB         36       2240 S 78 ST       477-0556-000       C-2, RB       RB         37       7726 W Lincoln Ave       477-0554-000       C-2, RB       RB         38       7718 W Lincoln Ave       477-0550-001       C-2, RB       RB         40       2317 S 77 St       488-0046-000       C-2, RB       RB         41       2232 S 77 St       477-0540-000       C-2, RB       RB	24	2321 S 82 St	488-0327-000	C-2, RB	RB
27       2234 S 81 St       477-0614-000       C-2, RB       RB         28       2316 S 81 St       488-0218-000       C-2, RB       RB         29       2237 S 80 St       477-0610-000       C-2, RB       RB         30       2323 S 80 St       477-0836-000       C-2, RB       RB         31       2240 S 80 St       477-0595-000       C-2, RB       RB         32       2233 S 79 St       477-0591-000       C-2, RB       RB         33       2240 S 79 St       477-0579-001       C-2, RB       RB         34       2241 S 78 St       477-0576-000       C-2, RB       RB         35       2236 S 78 St       477-0557-000       C-2, RB       RB         36       2240 S 78 ST       477-0556-000       C-2, RB       RB         37       7726 W Lincoln Ave       477-0554-000       C-2, RB       RB         38       7718 W Lincoln Ave       477-0550-001       C-2, RB       RB         40       2317 S 77 St       488-0046-000       C-2, RB       RB         41       2232 S 77 St       477-0540-000       C-2, RB       RB         42       2316 S 77 St       488-0025-000       C-2, RB       RB	25	2318-20 S 82 St	488-0242-001	C-2, RB	RB
28       2316 S 81 St       488-0218-000       C-2, RB       RB         29       2237 S 80 St       477-0610-000       C-2, RB       RB         30       2323 S 80 St       477-0836-000       C-2, RB       RB         31       2240 S 80 St       477-0595-000       C-2, RB       RB         32       2233 S 79 St       477-0591-000       C-2, RB       RB         33       2240 S 79 St       477-0579-001       C-2, RB       RB         34       2241 S 78 St       477-0576-000       C-2, RB       RB         35       2236 S 78 St       477-0557-000       C-2, RB       RB         36       2240 S 78 ST       477-0556-000       C-2, RB       RB         37       7726 W Lincoln Ave       477-0554-000       C-2, RB       RB         38       7718 W Lincoln Ave       477-0553-000       C-2, RB       RB         39       2233-35 S 77 St       477-0550-001       C-2, RB       RB         40       2317 S 77 St       488-0046-000       C-2, RB       RB         41       2232 S 77 St       477-0540-000       C-2, RB       RB         42       2316 S 77 St       488-0025-000       C-2, RB       RB	26	2317 S 81 St	488-0261-000	C-2, RB	RB
29       2237 S 80 St       477-0610-000       C-2, RB       RB         30       2323 S 80 St       477-0836-000       C-2, RB       RB         31       2240 S 80 St       477-0595-000       C-2, RB       RB         32       2233 S 79 St       477-0591-000       C-2, RB       RB         33       2240 S 79 St       477-0579-001       C-2, RB       RB         34       2241 S 78 St       477-0576-000       C-2, RB       RB         35       2236 S 78 St       477-0557-000       C-2, RB       RB         36       2240 S 78 ST       477-0556-000       C-2, RB       RB         37       7726 W Lincoln Ave       477-0554-000       C-2, RB       RB         38       7718 W Lincoln Ave       477-0553-000       C-2, RB       RB         40       2317 S 77 St       488-0046-000       C-2, RB       RB         41       2232 S 77 St       477-0540-000       C-2, RB       RB         42       2316 S 77 St       488-0025-000       C-2, RB       RB         43       2255-57 S 76 St       477-0820-000       C-2, RB       RB         44       2315 S 76 St       476-0660-000       C-2, RB       RB <td>27</td> <td>2234 S 81 St</td> <td>477-0614-000</td> <td>C-2, RB</td> <td>RB</td>	27	2234 S 81 St	477-0614-000	C-2, RB	RB
30	28	2316 S 81 St	488-0218-000	C-2, RB	RB
31       2240 S 80 St       477-0595-000       C-2, RB       RB         32       2233 S 79 St       477-0591-000       C-2, RB       RB         33       2240 S 79 St       477-0579-001       C-2, RB       RB         34       2241 S 78 St       477-0576-000       C-2, RB       RB         35       2236 S 78 St       477-0557-000       C-2, RB       RB         36       2240 S 78 ST       477-0556-000       C-2, RB       RB         37       7726 W Lincoln Ave       477-0554-000       C-2, RB       RB         38       7718 W Lincoln Ave       477-0553-000       C-2, RB       RB         39       2233-35 S 77 St       477-0550-001       C-2, RB       RB         40       2317 S 77 St       488-0046-000       C-2, RB       RB         41       2232 S 77 St       477-0540-000       C-2, RB       RB         42       2316 S 77 St       488-0025-000       C-2, RB       RB         43       2255-57 S 76 St       477-0820-000       C-2, RB       RB         44       2315 S 76 St       488-0002-003       C-2, RB       RB         45       2256 S 76 St       476-0660-000       C-2, RB       RB <td>29</td> <td>2237 S 80 St</td> <td>477-0610-000</td> <td>C-2, RB</td> <td>RB</td>	29	2237 S 80 St	477-0610-000	C-2, RB	RB
32       2233 S 79 St       477-0591-000       C-2, RB       RB         33       2240 S 79 St       477-0579-001       C-2, RB       RB         34       2241 S 78 St       477-0576-000       C-2, RB       RB         35       2236 S 78 St       477-0557-000       C-2, RB       RB         36       2240 S 78 ST       477-0556-000       C-2, RB       RB         37       7726 W Lincoln Ave       477-0554-000       C-2, RB       RB         38       7718 W Lincoln Ave       477-0553-000       C-2, RB       RB         39       2233-35 S 77 St       477-0550-001       C-2, RB       RB         40       2317 S 77 St       488-0046-000       C-2, RB       RB         41       2232 S 77 St       477-0540-000       C-2, RB       RB         42       2316 S 77 St       488-0025-000       C-2, RB       RB         43       2255-57 S 76 St       477-0820-000       C-2, RB       RB         44       2315 S 76 St       488-0002-003       C-2, RB       RB         45       2256 S 76 St       476-0660-000       C-2, RB       RB	30	2323 S 80 St	477-0836-000	C-2, RB	RB
33	31	2240 S 80 St	477-0595-000	C-2, RB	RB
34       2241 S 78 St       477-0576-000       C-2, RB       RB         35       2236 S 78 St       477-0557-000       C-2, RB       RB         36       2240 S 78 ST       477-0556-000       C-2, RB       RB         37       7726 W Lincoln Ave       477-0554-000       C-2, RB       RB         38       7718 W Lincoln Ave       477-0553-000       C-2, RB       RB         39       2233-35 S 77 St       477-0550-001       C-2, RB       RB         40       2317 S 77 St       488-0046-000       C-2, RB       RB         41       2232 S 77 St       477-0540-000       C-2, RB       RB         42       2316 S 77 St       488-0025-000       C-2, RB       RB         43       2255-57 S 76 St       477-0820-000       C-2, RB       RB         44       2315 S 76 St       488-0002-003       C-2, RB       RB         44       2315 S 76 St       476-0660-000       C-2, RB       RB	32	2233 S 79 St	477-0591-000	C-2, RB	RB
35       2236 S 78 St       477-0557-000       C-2, RB       RB         36       2240 S 78 ST       477-0556-000       C-2, RB       RB         37       7726 W Lincoln Ave       477-0554-000       C-2, RB       RB         38       7718 W Lincoln Ave       477-0553-000       C-2, RB       RB         39       2233-35 S 77 St       477-0550-001       C-2, RB       RB         40       2317 S 77 St       488-0046-000       C-2, RB       RB         41       2232 S 77 St       477-0540-000       C-2, RB       RB         42       2316 S 77 St       488-0025-000       C-2, RB       RB         43       2255-57 S 76 St       477-0820-000       C-2, RB       RB         44       2315 S 76 St       488-0002-003       C-2, RB       C-2         45       2256 S 76 St       476-0660-000       C-2, RB       RB	33	2240 S 79 St	477-0579-001	C-2, RB	RB
36       2240 S 78 ST       477-0556-000       C-2, RB       RB         37       7726 W Lincoln Ave       477-0554-000       C-2, RB       RB         38       7718 W Lincoln Ave       477-0553-000       C-2, RB       RB         39       2233-35 S 77 St       477-0550-001       C-2, RB       RB         40       2317 S 77 St       488-0046-000       C-2, RB       RB         41       2232 S 77 St       477-0540-000       C-2, RB       RB         42       2316 S 77 St       488-0025-000       C-2, RB       RB         43       2255-57 S 76 St       477-0820-000       C-2, RB       RB         44       2315 S 76 St       488-0002-003       C-2, RB       C-2         45       2256 S 76 St       476-0660-000       C-2, RB       RB	34	2241 S 78 St	477-0576-000	C-2, RB	RB
37       7726 W Lincoln Ave       477-0554-000       C-2, RB       RB         38       7718 W Lincoln Ave       477-0553-000       C-2, RB       RB         39       2233-35 S 77 St       477-0550-001       C-2, RB       RB         40       2317 S 77 St       488-0046-000       C-2, RB       RB         41       2232 S 77 St       477-0540-000       C-2, RB       RB         42       2316 S 77 St       488-0025-000       C-2, RB       RB         43       2255-57 S 76 St       477-0820-000       C-2, RB       RB         44       2315 S 76 St       488-0002-003       C-2, RB       C-2         45       2256 S 76 St       476-0660-000       C-2, RB       RB	35	2236 S 78 St	477-0557-000	C-2, RB	RB
38       7718 W Lincoln Ave       477-0553-000       C-2, RB       RB         39       2233-35 S 77 St       477-0550-001       C-2, RB       RB         40       2317 S 77 St       488-0046-000       C-2, RB       RB         41       2232 S 77 St       477-0540-000       C-2, RB       RB         42       2316 S 77 St       488-0025-000       C-2, RB       RB         43       2255-57 S 76 St       477-0820-000       C-2, RB       RB         44       2315 S 76 St       488-0002-003       C-2, RB       C-2         45       2256 S 76 St       476-0660-000       C-2, RB       RB	36	2240 S 78 ST	477-0556-000	C-2, RB	RB
39	37	7726 W Lincoln Ave	477-0554-000	C-2, RB	RB
40       2317 S 77 St       488-0046-000       C-2, RB       RB         41       2232 S 77 St       477-0540-000       C-2, RB       RB         42       2316 S 77 St       488-0025-000       C-2, RB       RB         43       2255-57 S 76 St       477-0820-000       C-2, RB       RB         44       2315 S 76 St       488-0002-003       C-2, RB       C-2         45       2256 S 76 St       476-0660-000       C-2, RB       RB	38	7718 W Lincoln Ave	477-0553-000	C-2, RB	RB
41       2232 S 77 St       477-0540-000       C-2, RB       RB         42       2316 S 77 St       488-0025-000       C-2, RB       RB         43       2255-57 S 76 St       477-0820-000       C-2, RB       RB         44       2315 S 76 St       488-0002-003       C-2, RB       C-2         45       2256 S 76 St       476-0660-000       C-2, RB       RB	39	2233-35 S 77 St	477-0550-001	C-2, RB	RB
42       2316 S 77 St       488-0025-000       C-2, RB       RB         43       2255-57 S 76 St       477-0820-000       C-2, RB       RB         44       2315 S 76 St       488-0002-003       C-2, RB       C-2         45       2256 S 76 St       476-0660-000       C-2, RB       RB	40	2317 S 77 St	488-0046-000	C-2, RB	RB
43       2255-57 S 76 St       477-0820-000       C-2, RB       RB         44       2315 S 76 St       488-0002-003       C-2, RB       C-2         45       2256 S 76 St       476-0660-000       C-2, RB       RB	41	2232 S 77 St	477-0540-000	C-2, RB	RB
44 2315 S 76 St 488-0002-003 C-2, RB C-2 45 2256 S 76 St 476-0660-000 C-2, RB RB	42	2316 S 77 St	488-0025-000	C-2, RB	RB
45 2256 S 76 St 476-0660-000 C-2, RB RB	43	2255-57 S 76 St	477-0820-000	C-2, RB	RB
· ·	44	2315 S 76 St	488-0002-003	C-2, RB	C-2
46 7530 W Lincoln Ave 476-0659-000 C-2, RB C-2			476-0660-000		
	46	7530 W Lincoln Ave	476-0659-000	C-2, RB	C-2

Map ID	Address	Taxkey	<b>Existing Zoning</b>	Proposed Zoning
47	2316 S 76 St	489-0361-001	C-2, RB	RB
48	2257 S 75 St	476-0655-000	C-2, RB	RB
49	2321 S 75 St	489-0335-000	C-2, RB	RB
50	2318 S 75 St	489-0330-000	C-2, RB	RB
51	2319 S 74 St	489-0307-000	C-2, RB	RB
52	2318 S 74 St	489-0299-000	C-2, RB	RB
53	2323 S 73 St	489-0278-000	C-2, RB	RB
54	2318 S 73 St	489-0270-002	C-2, RB	RB
55	2319 S 72 St	489-0246-000	C-2, RB	RB
EG	2307-2353 S 60 St & 6021-	490-0001-001		RC
56	6023 W Lincoln Ave	490-0001-001	C-2, RB	RC
57	5923 W Lincoln Ave	491-0148-000	C-2, RB	C-2
58	5909 W Lincoln Ave	491-0147-000	C-2, RB	C-2
59	5330 W Lincoln Ave	474-0012-000	C-2	M-1
60	5318 W Lincoln Ave	474-0011-001	M-1, C-2	M-1
61	5300 W Lincoln Ave	474-0010-002	M-1, C-2	M-1
62	52** W Lincoln Ave	474-0010-005	C-2	M-1
63	5132-5202 W Lincoln Ave	474-0008-003	M-1, C-2	M-1
64	5000-16 W Lincoln Ave	474-0007-003	M-1, C-2	M-1

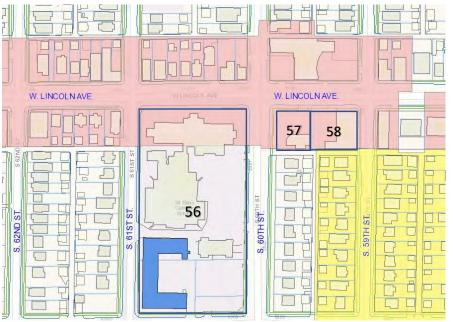
# Nathan Hale



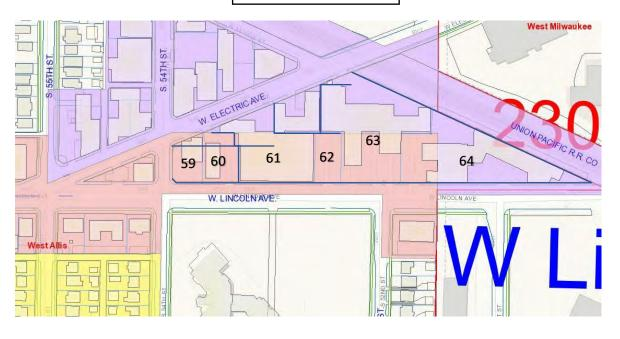




# 59-6000 Block



# 51-5300 Block





# CITY OF WEST ALLIS NOTICE OF PUBLIC HEARING

Tuesday, October 18, 2022 7:00 p.m.

MABF Lincoln 50, LLC 12325 W Mcshane Rd Franklin, WI 53132

NOTICE IS HEREBY GIVEN that the Common Council of the City of West Allis will conduct a public hearing on Tuesday October 18, 2022, at 7:00 P.M., or soon thereafter in the Common Council Chambers of West Allis City Hall, 7525 W. Greenfield Avenue, West Allis, Wisconsin on the:

Ordinance to amend section 19.01, the Official West Allis Zoning Map, for certain properties along the W. Lincoln Ave. corridor in alignment with the 2040 Comprehensive Plan.

Additional project information, comments or questions or concerns can be addressed by emailing planning@westalliswi.gov or calling 414-302-8460.

You may express your opinion in writing to the <u>clerk@westalliswi.gov</u>, prior to the meeting, or in person at the public hearing at the above date, time and location.

Dated at West Allis, Wisconsin, this September 16 City Clerk PUBLISH: September 23, 2022 and September 30, 2022 O-2022-0145

### NONDISCRIMINATION STATEMENT

The City of West Allis does not discriminate against individuals on the basis of race, color, religion, age, marital or veterans' status, sex, national origin, disability or any other legally protected status in the admission or access to, or treatment or employment in, its services, programs or activities.

### AMERICANS WITH DISABILITIES ACT NOTICE

Upon reasonable notice, the City will furnish appropriate auxiliary aids and services, when necessary, to afford individuals with disabilities an equal opportunity to participate in and enjoy benefits of a service, program or activity provided by the City.

# LIMITED ENGLISH PROFICIENCY STATEMENT

It is the policy of the City of West Allis to provide language access services to populations of persons with Limited English Proficiency (LEP) who are eligible to be served or likely to be directly affected by our programs. Such services will be focused on providing meaningful access to our programs, services and/or benefits



September 16, 2022

RE: Ordinance to amend section 19.01, the Official West Allis Zoning Map, for certain properties along the W. Lincoln Ave. corridor in alignment with the 2040 Comprehensive Plan

Dear property owner,

This letter is an invitation to attend the public hearing regarding rezoning properties along the Lincoln Ave corridor. Your property has been identified as a potential candidate for rezoning by the City of West Allis Common Council.

Most proposed rezonings will change a property's zoning from "split" (ex: C-2 commercial and RB residential) to the most appropriate district of the two. Properties directly along Lincoln Ave will typically be adjusted to solely a commercial district while properties that are not directly along Lincoln Ave will typically be adjusted to a residential-only district.

The proposed zoning changes are intended to:

- 1. Eliminate split zoning (where a single property is in multiple zoning districts) to avoid confusion
- 2. Align the corridor's zoning with the 2040 Comprehensive Plan and Future Land Use Map
- 3. Encourage more organized and consistent development
- 4. Guide future development towards the City's vision of a vibrant, active, commercial and residential mixed-use corridor

# What this means for you

Zoning districts determine what uses are allowed and how a given property can be built upon. In most cases, rezoned properties will be unaffected. If rezoned, any existing uses will be allowed to continue to operate. Rezoning may impact what a property can be used for in the future and how new structures on the property can be built.

### **Public Meeting Information**

Location: City Hall, 7525 W. Greenfield Ave.

**Date:** Tuesday, October 18

**Time:** 7:00 pm

If you have questions, please contact the Planning & Zoning office at <u>planning@westalliswi.gov</u>, or by calling Steve Schaer at (414) 302-8466 or Zac Roder at (414) 302-8465.

Steven J. Schaer, AICP

Manager, Planning & Zoning Office


City of West Allis


# **Lincoln Ave Corridor Rezonings**

	LIIICOIII A	C Communic	inczonnig.	•
Map ID	Address	Taxkey	<b>Existing Zoning</b>	Proposed Zoning
1	11601 W Lincoln Ave - 2606-10 S 117 St	483-9999-002	RA-1, RA-3, RC	RC
2	9333 W Lincoln Ave	486-0012-001	RA-3, RC	C-2
3	2213 S 93 St	479-0775-000	C-2, RB	RB
4	2214 S 93 St	479-0802-000	C-2, RB	RB
5	2215 S 92 St	479-0796-000	C-2, RB	RB
6	9121-27 W Lincoln Ave	487-0091-000	C-2, RB	C-2
7	9105 W Lincoln Ave	487-0088-001	C-2, RB	C-2
8	8733 W Lincoln Ave	487-0011-000	C-2, RB	C-2
9	8727 W Lincoln Ave	487-0012-000	C-2, RB	C-2
10	8723 W Lincoln Ave	487-0013-000	C-2, RB	C-2
11	8717 W Lincoln Ave	487-0014-000	C-2, RB	C-2
12	87** W Lincoln Ave	487-0017-001	C-2, RB	C-2
13	2319 S 86 St	487-0023-003	C-2, RB	RB
14	2317 S 85 St	487-0028-001	C-2, RB	RB
15	8516 W Lincoln Ave	478-0493-001	C-2, RB	RC
16	2316 S 85 St	487-0003-003	C-2, RB	RB
17	8416-18 W Lincoln Ave	478-0490-000	C-2, RB	C-2
18	2237-39 S 84 St	478-0492-000	C-2, RB	C-2
19	2315 S 84 St	487-0004-001	C-2, RB	RB
20	2316 S 84 St	488-0373-001	C-2, RB	RB
21	2319-21 S 83 St	488-0352-000	C-2, RB	RB
22	2312 S 83 St	488-0345-000	C-2, RB	RB
23	2322-24 S 83 St	488-0344-001	C-2, RB	RB
24	2321 S 82 St	488-0327-000	C-2, RB	RB
25	2318-20 S 82 St	488-0242-001	C-2, RB	RB
26	2317 S 81 St	488-0261-000	C-2, RB	RB
27	2234 S 81 St	477-0614-000	C-2, RB	RB
28	2316 S 81 St	488-0218-000	C-2, RB	RB
29	2237 S 80 St	477-0610-000	C-2, RB	RB
30	2323 S 80 St	477-0836-000	C-2, RB	RB
31	2240 S 80 St	477-0595-000	C-2, RB	RB
32	2233 S 79 St	477-0591-000	C-2, RB	RB
33	2240 S 79 St	477-0579-001	C-2, RB	RB
34	2241 S 78 St	477-0576-000	C-2, RB	RB
35	2236 S 78 St	477-0557-000	C-2, RB	RB
36	2240 S 78 ST	477-0556-000	C-2, RB	RB
37	7726 W Lincoln Ave	477-0554-000	C-2, RB	RB
38	7718 W Lincoln Ave	477-0553-000	C-2, RB	RB
39	2233-35 S 77 St	477-0550-001	C-2, RB	RB
40	2317 S 77 St	488-0046-000	C-2, RB	RB
41	2232 S 77 St	477-0540-000	C-2, RB	RB
42	2316 S 77 St	488-0025-000	C-2, RB	RB
43	2255-57 S 76 St	477-0820-000	C-2, RB	RB
44	2315 S 76 St	488-0002-003	C-2, RB	C-2
45	2256 S 76 St	476-0660-000	C-2, RB	RB
46	7530 W Lincoln Ave	476-0659-000	C-2, RB	C-2

Map ID	Address	Taxkey	<b>Existing Zoning</b>	<b>Proposed Zoning</b>
47	2316 S 76 St	489-0361-001	C-2, RB	RB
48	2257 S 75 St	476-0655-000	C-2, RB	RB
49	2321 S 75 St	489-0335-000	C-2, RB	RB
50	2318 S 75 St	489-0330-000	C-2, RB	RB
51	2319 S 74 St	489-0307-000	C-2, RB	RB
52	2318 S 74 St	489-0299-000	C-2, RB	RB
53	2323 S 73 St	489-0278-000	C-2, RB	RB
54	2318 S 73 St	489-0270-002	C-2, RB	RB
55	2319 S 72 St	489-0246-000	C-2, RB	RB
56	2307-2353 S 60 St & 6021- 6023 W Lincoln Ave	490-0001-001	C-2, RB	RC
57	5923 W Lincoln Ave	491-0148-000	C-2, RB	C-2
58	5909 W Lincoln Ave	491-0147-000	C-2, RB	C-2
59	5330 W Lincoln Ave	474-0012-000	C-2	M-1
60	5318 W Lincoln Ave	474-0011-001	M-1, C-2	M-1
61	5300 W Lincoln Ave	474-0010-002	M-1, C-2	M-1
62	52** W Lincoln Ave	474-0010-005	C-2	M-1
63	5132-5202 W Lincoln Ave	474-0008-003	M-1, C-2	M-1
64	5000-16 W Lincoln Ave	474-0007-003	M-1, C-2	M-1

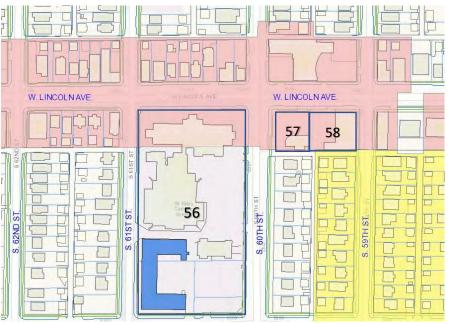
# Nathan Hale








# 59-6000 Block



# 51-5300 Block



Property Owner Name	Property Owner Mailing	Property Owner CSV
Sch Dist of Wa Wm Et Al	1205 S 70 St	West Allis, WI 53214
Theresa A Imp	2213 S 93 St	West Allis, WI 53227
Jennifer Jungwirth	2214 S 93 St	West Allis, WI 53227 West Allis, WI 53227
Devin and Kelsey Hawthor		Milwaukee, WI 53221
West Allis Investmt Prop L	•	Milwaukee, WI 53218
Slick & Buck Associates, L		West Bend, WI 53090
Angela and Anthony Hart		West Allis, WI 53227
•		•
Dale and Mary Kochanik		West Allis, WI 53227
Bobby and David Reiswitz Richard D Tolson	8717 W Lincoln Ave	West Allis, WI 53227 West Allis, WI 53227
		·
Jeffrey T Anderson and Ke Genevieve Weston	2317 S 85th St	Milwaukee, WI 53213 West Allis, WI 53227
Bolton Ida Gail Trust	2316 S 85 St	•
Juan Gabriel Rivera		West Allis, WI 53227
•	8416 W Lincoln Ave 2484 S 18th St	West Allis, WI 53227
Ninoshka Marie Rivera		Milwaukee, WI 53215
Diane and Lee Berge	2239 S 84 St	West Allis, WI 53227
Carol and Robert Doll	965 Weston Hills Dr	Brookfield, WI 53045
2453 N. 17th St. LLC	103 Shepard Ct	Mukwonago, WI 53149
Niko Karampelas	3200 S Eldorado Dr	New Berlin, WI 53151
Jane and Peter Breitlow	2312 S 83 St	West Allis, WI 53219
Keith and Suzanne Bierle		New Berlin, WI 53151
Legacy Real Estate Invest		Racine, WI 53406
Julie A Lorscheter	6531 W Verona Ct	Milwaukee, WI 53219
Michael E Macaluso	2317 S 81 St	West Allis, WI 53219
•	-	Cudahy, WI 53110
James High and Christie R		West Allis, WI 53219
Aaron Bahr and Shannon		West Allis, WI 53219
Phillip W Renner	9727 S Shepard Hills Cir	Oak Creek, WI 53154
Morgan Kruger and Brian Z		West Allis, WI 53219
Ashley Miner	2233 S 79 St	West Allis, WI 53219
Michael C Paprocki	2240 S 79 St	West Allis, WI 53219
Jennifer Kaja	2241 S 78 St	West Allis, WI 53219
Dawn and Dennis Fleury	2236 S 78 St	West Allis, WI 53219
Annaliza A Torres	2240 S 78 St	West Allis, WI 53219
Jesus A Montes	7726 W Lincoln Ave	West Allis, WI 53219
Diane M Kronenberg	7718 W Lincoln Ave	West Allis, WI 53219
Melissa M Steffin	W195 S7695 W Lyn Dr	Muskego, WI 53150
Mark and Melanie Dufek	N8011 Lac La Belle Dr	Oconomowoc, WI 53066
Matthew Kerhin, Emele Lo		West Allis, WI 53219
Natalee and Thomas Weg		West Allis, WI 53219
Craig L Podlesnik	2105 La Vela Cir	Brookfield, WI 53005
Mac Services Inc	2315 S 76 St	West Allis, WI 53219
Patrick and Ronald Scheul	-	Grafton, WI 53024
Hoss Bros LLC	2601 Morningside Dr	Eau Claire, WI 54703
lan S Anderson	2316 S 76th St	West Allis, WI 53219
Terry Flechner, II	2257 S 75th St	West Allis, WI 53219
Donna Simon	2321 S 75 St	West Allis, WI 53219
Erin L Beeman	2318 S 75 St	West Allis, WI 53219

Pamela A Stardy	2319 S 74 St	West Allis, WI 53219
Burkard Barbara A Trust	3750 S Massachusetts Av	Milwaukee, WI 53220
Shari L Fritsch	2323 S 73 St	West Allis, WI 53219
Olga Santana	2318 S 73 St	West Allis, WI 53219
Megan A Kos	2319 S 72nd St	West Allis, WI 53219
Church St Rita Cong	2318 S 61 St	West Allis, WI 53219
Satpal Kaleka	7723 W Terrace Dr	Franklin, WI 53132
5909 W Lincoln LLC	5909 W Lincoln Ave	West Allis, WI 53219
Formella Investments LLC	2189 S 81 St	West Allis, WI 53219
Accurate Auto Alignment	5318 W Lincoln Ave	West Allis, WI 53219
MJOB Properties, LLC	5300 W Lincoln Ave	West Allis, WI 53219
Grebe's Bakeries Inc	5132 W Lincoln Ave	West Allis, WI 53219
MABF Lincoln 50, LLC	12325 W Mcshane Rd	Franklin, WI 53132

Note 1 Note 2

Regarding the property located at: 11601 W Lincoln Ave - 2606-10 S 117 St, 9333 W Lincoln Ave, 87\*\*

Regarding the property located at: 2215 S 92 St

Regarding the property located at: 9121-27 W Lincoln Ave Regarding the property located at: 9105 W Lincoln Ave

Regarding the property located at: 2319 S 86 St

Regarding the property located at: 8416-18 W Lincoln Ave

Regarding the property located at: 2315 S 84 St Regarding the property located at: 2316 S 84 St Regarding the property located at: 2319-21 S 83 St

Regarding the property located at: 2322-24 S 83 St Regarding the property located at: 2321 S 82 St Regarding the property located at: 2318-20 S 82 St

Regarding the property located at: 2234 S 81 St

Regarding the property located at: 2323 S 80 St

Regarding the property located at: 2233-35 S 77 St Regarding the property located at: 2317 S 77 St

Regarding the property located at: 2255-57 S 76 St

Regarding the property located at: 2256 S 76 St

Regarding the property located at: 7530 W Lincoln Ave

Regarding the property located at: 2318 S 74 St

Regarding the property located at: 2307-2353 S 60 ST & 6021-6023 W LINCOLN AVE

Regarding the property located at: 5923 W LINCOLN AVE

Regarding the property located at: 5330 W LINCOLN AVE

Regarding the property located at: 5300 W LINCOLN AVE, 52\*\* W LINCOLN AVE

Regarding the property located at: 5000-16 W LINCOLN AVE

W Lincoln Ave, 8516 W Lincoln Ave

# CITY OF WEST ALLIS ORDINANCE O-2022-0145

# ORDINANCE TO AMEND SECTION 19.01, THE OFFICIAL WEST ALLIS ZONING MAP, FOR CERTAIN PROPERTIES ALONG THE W. BELOIT ROAD AND W. LINCOLN AVENUE CORRIDOR IN ALIGNMENT WITH THE 2040 COMPREHENSIVE PLAN

**WHEREAS,** for the purpose of promoting the health, safety, morals or the general welfare of the community, the council may divide the City into districts of such number, shape, and area as may be deemed best suited to carry out the purposes of Wis. Stat. 62.23; and

**WHEREAS**, the council finds that the amendments within this ordinance shall be in accordance with the comprehensive plan; and

**WHEREAS**, the amendments within this ordinance have been submitted to the city plan commission for recommendation and report, published as a class 2 notice, and the subject of a public hearing;

**NOW THEREFORE**, the common council of the City of West Allis do ordain as follows:

The zoning map is hereby amended to rezone the subject properties (inclusive of adjacent right-of-way), along portions of West Beloit Road and West Lincoln Avenue in alignment with the 2040 comprehensive plan. The subject properties are described in Exhibit A.

**SECTION 1:** <u>AMENDMENT</u> "19.01 Zoning Map" of the City Of West Allis Municipal Code is hereby *amended* as follows:

### AMENDMENT

19.01 Zoning Map

The locations and boundaries of the zoning districts in the City are established and set forth on the Official Zoning Map. The map may be amended by the common council pursuant to <u>Wis. Stat. 62.23</u>. The current Official Zoning Map shall be kept on file in the office of the City Clerk and shall be available for inspection by the public during normal City Hall hours of operation. Unless otherwise indicated in relation to established lines, points or features, the zoning district boundary lines on the Official Zoning Map are the City limit lines; center lines of streets, highways, alleys or railroad right-of-way, existing or extended; and, tract or lot lines, existing or extended.

Official West Allis Zoning Map (link)
Effective August 5 October 21, 2022

Page 1 779

**SECTION 2: EFFECTIVE DATE** This Ordinance shall be in full force and effect on October 21, 2022.

# PASSED AND ADOPTED BY THE CITY OF WEST ALLIS COUNCIL

	AYE	NAY	ABSENT	ABSTAIN
Ald. Angelito Tenorio				
Ald. Vince Vitale				
Ald. Tracy Stefanski				
Ald. Marty Weigel				
Ald. Suzzette Grisham				
Ald. Danna Kuehn				
Ald. Thomas Lajsic				
Ald. Dan Roadt				
Ald. Rosalie Reinke				
Ald. Kevin Haass				
Attest		Presid	ing Officer	
Rebecca Grill, City Clerk, City Of			evine, Mayor, City	y Of West
West Allis		Allis		

Page 2 780

# **EXHIBIT A**

# **Beloit Rd Corridor Rezonings**

	Deloit R	a Corrido	Rezoning	5
MapID	Address	Taxkey	<b>Existing Zoning</b>	<b>Proposed Zoning</b>
1	2568 S 76 St	488-0512-003	C-3, RB	C-3
2	7528 W Beloit Rd	488-0512-004	C-3, RB	C-3
3	6901 W Beloit Rd	489-0037-000	C-2, RB	C-2
4	2377 S 69 St	489-0040-000	C-2, RB	RB
5	6855-57 W Beloit Rd	489-0073-000	C-2, RB	C-2
6	6851 W Beloit Rd	489-0072-000	C-2, RB	C-2
7	6841-43 W Beloit Rd	489-0071-000	C-2, RB	C-2
8	2364 S 79 St	489-0074-000	C-2, RB	RB
9	6833-35 W Beloit Rd	489-0070-000	C-2, RB	C-2
10	6819 W Beloit Rd	489-0004-000	C-2, RB	C-2
11	68** W Beloit Rd	489-0003-000	C-2, RB	C-2
12	68** W Beloit Rd	489-0002-000	C-2, RB	C-2
13	6801-03 W Beloit Rd	489-0001-000	C-2, RB	C-2
14	2339-41 S 68 St	489-0005-000	C-2, RB	RB
15	6750 W Monona Pl	490-0395-000	C-2, RB	RB
16	2239 S 66 St	475-0536-000	C-2	RB
17	2245 S 66 St	475-0537-000	C-2	RB
18	2249 S 66 St	475-0538-000	C-2, RB	RB
19	2253 S 66 St	475-0539-000	C-2, RB	RB
20	2257-59 S 66 St	475-0540-000	C-2, RB	RB
21	2224 S 66 St	475-0529-000	C-2	RB
22	2230-32 S 66 St	475-0528-000	C-2, RB	RB
23	2234 S 66 St	475-0527-000	C-2, RB	RB
24	2240-42 S 66 St	475-0526-000	C-2, RB	RB
25	2213 S 65 St	475-0508-000	C-2, RB	RB
26	2219 S 65 St	475-0509-000	C-2, RB	RB
27	2225-27 S 65 St	475-0510-000	C-2, RB	RB
28	2200-02 S 65 St	475-0496-000	C-2, RB	RB
29	2206-08 S 65 St	475-0495-000	C-2, RB	RB
30	2169 S 64 St	475-0503-000	C-2, RB	RB
31	2177 S 64 St	475-0504-000	C-2, RB	RB
32	2152 S 64 St	475-0450-000	C-2, RB	RB
33	2158 S 64 St	475-0451-000	C-2, RB	RB
34	2164-66 S 64 St	475-0452-000	C-2, RB	RB
35	2139 S 63 St	475-0425-000	C-2, RB	RB
36	2145 S 63 St	475-0426-000	C-2, RB	RB
37	2151-53 S 63 St	475-0427-000	C-2, RB	RB
38	2122 S 63 St	475-0417-000	C-2, RB	RB
39	2130 S 63 St	475-0416-000	C-2, RB	RB
40	2134 S 63 St	475-0415-000	C-2, RB	RB
41	2105 S 62 St	475-0394-000	C-2, RB	RB
42	2111 S 62 St	475-0395-000	C-2, RB	RB
43	2115 S 62 St	475-0396-000	C-2, RB	RB
44	2121 S 62 St	475-0397-000	C-2, RB	RB
45	1948 S 59 St	455-0103-000	C-2, RB	RB
46	1952-54 S 59 St	455-0104-000	C-2, RB	RB
47	1956 S 59 St	455-0105-000	C-2, RB	RB

MapID	Address	Taxkey	<b>Existing Zoning</b>	<b>Proposed Zoning</b>
48	1962 S 59 St	455-0106-000	C-2, RB	RB
49	1752 S 58 St	438-0754-000	C-2, RB	RB
50	1754-56 S 58 St	438-0753-000	C-2, RB	RB
51	5728 W Beloit Rd	455-0043-000	C-2, RB	C-2
52	5722-24 W Beloit Rd	455-0042-001	C-2, RB	C-2
53	5716-18 W Beloit Rd	455-0041-001	C-2, RB	C-2
54	5712 W Beloit Rd	455-0040-000	C-2, RB	C-2
55	1739 S 57 St	438-0748-000	C-2, RB	RB
56	1743-45 S 57 St	438-0749-000	C-2, RB	RB
57	1749-51 S 57 St	438-0750-000	C-2, RB	RB
58	1753-55 S 57 St	438-0751-000	C-2, RB	RB
59	1811-13 S 56 St	455-0036-000	RB	C-2
60	1734 S 56 St	455-0015-002	C-2, RB	RB
61	5525 W Beloit Rd	455-0015-001	C-2, RB	C-2
62	1738-40 S 56 St	455-0016-000	C-2, RB	RB
63	1744 S 56 ST	455-0017-001	C-2, RB	RB
64	1748-50 S 56 St	455-0017-002	C-2, RB	RB
65	1812 S 56 St	455-0020-000	C-2, RB	RB

# **Lincoln Ave Corridor Rezonings**

	Lilicolli Av	C Communic	i NGZOIIIIIg.	3
Map ID	Address	Taxkey	<b>Existing Zoning</b>	Proposed Zoning
1	11601 W Lincoln Ave - 2606-10 S 117 St	483-9999-002	RA-1, RA-3, RC	RC
2	9333 W Lincoln Ave	486-0012-001	RA-3, RC	C-2
3	2213 S 93 St	479-0775-000	C-2, RB	RB
4	2214 S 93 St	479-0802-000	C-2, RB	RB
5	2215 S 92 St	479-0796-000	C-2, RB	RB
6	9121-27 W Lincoln Ave	487-0091-000	C-2, RB	C-2
7	9105 W Lincoln Ave	487-0088-001	C-2, RB	C-2
8	8733 W Lincoln Ave	487-0011-000	C-2, RB	C-2
9	8727 W Lincoln Ave	487-0012-000	C-2, RB	C-2
10	8723 W Lincoln Ave	487-0013-000	C-2, RB	C-2
11	8717 W Lincoln Ave	487-0014-000	C-2, RB	C-2
12	87** W Lincoln Ave	487-0017-001	C-2, RB	C-2
13	2319 S 86 St	487-0023-003	C-2, RB	RB
14	2317 S 85 St	487-0028-001	C-2, RB	RB
15	8516 W Lincoln Ave	478-0493-001	C-2, RB	RC
16	2316 S 85 St	487-0003-003	C-2, RB	RB
17	8416-18 W Lincoln Ave	478-0490-000	C-2, RB	C-2
18	2237-39 S 84 St	478-0492-000	C-2, RB	C-2
19	2315 S 84 St	487-0004-001	C-2, RB	RB
20	2316 S 84 St	488-0373-001	C-2, RB	RB
21	2319-21 S 83 St	488-0352-000	C-2, RB	RB
22	2312 S 83 St	488-0345-000	C-2, RB	RB
23	2322-24 S 83 St	488-0344-001	C-2, RB	RB
24	2321 S 82 St	488-0327-000	C-2, RB	RB
25	2318-20 S 82 St	488-0242-001	C-2, RB	RB
26	2317 S 81 St	488-0261-000	C-2, RB	RB
27	2234 S 81 St	477-0614-000	C-2, RB	RB
28	2316 S 81 St	488-0218-000	C-2, RB	RB
29	2237 S 80 St	477-0610-000	C-2, RB	RB
30	2323 S 80 St	477-0836-000	C-2, RB	RB
31	2240 S 80 St	477-0595-000	C-2, RB	RB
32	2233 S 79 St	477-0591-000	C-2, RB	RB
33	2240 S 79 St	477-0579-001	C-2, RB	RB
34	2241 S 78 St	477-0576-000	C-2, RB	RB
35	2236 S 78 St	477-0557-000	C-2, RB	RB
36	2240 S 78 ST	477-0556-000	C-2, RB	RB
37	7726 W Lincoln Ave	477-0554-000	C-2, RB	RB
38	7718 W Lincoln Ave	477-0553-000	C-2, RB	RB
39	2233-35 S 77 St	477-0550-001	C-2, RB	RB
40	2317 S 77 St	488-0046-000	C-2, RB	RB
41	2232 S 77 St	477-0540-000	C-2, RB	RB
42	2316 S 77 St	488-0025-000	C-2, RB	RB
43	2255-57 S 76 St	477-0820-000	C-2, RB	RB
44	2315 S 76 St	488-0002-003	C-2, RB	C-2
45	2256 S 76 St	476-0660-000	C-2, RB	RB
46	7530 W Lincoln Ave	476-0659-000	C-2, RB	C-2

Map ID	Address	Taxkey	<b>Existing Zoning</b>	Proposed Zoning
47	2316 S 76 St	489-0361-001	C-2, RB	RB
48	2257 S 75 St	476-0655-000	C-2, RB	RB
49	2321 S 75 St	489-0335-000	C-2, RB	RB
50	2318 S 75 St	489-0330-000	C-2, RB	RB
51	2319 S 74 St	489-0307-000	C-2, RB	RB
52	2318 S 74 St	489-0299-000	C-2, RB	RB
53	2323 S 73 St	489-0278-000	C-2, RB	RB
54	2318 S 73 St	489-0270-002	C-2, RB	RB
55	2319 S 72 St	489-0246-000	C-2, RB	RB
56	2307-2353 S 60 St & 6021-	490-0001-001	C-2, RB	RC
50	6023 W Lincoln Ave	490-0001-001	C-2, RD	KC
57	5923 W Lincoln Ave	491-0148-000	C-2, RB	C-2
58	5909 W Lincoln Ave	491-0147-000	C-2, RB	C-2
59	5330 W Lincoln Ave	474-0012-000	C-2	M-1
60	5318 W Lincoln Ave	474-0011-001	M-1, C-2	M-1
61	5300 W Lincoln Ave	474-0010-002	M-1, C-2	M-1
62	52** W Lincoln Ave	474-0010-005	C-2	M-1
63	5132-5202 W Lincoln Ave	474-0008-003	M-1, C-2	M-1
64	5000-16 W Lincoln Ave	474-0007-003	M-1, C-2	M-1

# CITY OF WEST ALLIS ORDINANCE O-2022-0150

# ORDINANCE TO ADOPT PARKING RESTRICTIONS ON THE WEST SIDE OF THE 1400 BLOCK OF S. 92ND STREET FROM 200' SOUTH OF W. GREENFIELD AVENUE TO W. ORCHARD STREET

### **AMENDING SECTION 10.10**

**WHEREAS,** Wis. Stat. 349.13(1e)(a) allows the City to prohibit, limit the time of or otherwise restrict the stopping, standing or parking of vehicles beyond the prohibitions, limitations or restrictions imposed by Wis. Stat. Ch. 346;

**NOW THEREFORE**, the common council of the City of West Allis do ordain as follows:

The west side of the 1400 Block of South 92nd Street, from 200' south of West Greenfield Avenue to West Orchard Street shall be one-hour parking.

**SECTION 1:** <u>AMENDMENT</u> "10.10 Parking Restrictions On Streets, Alleys, Municipal Parking Lots And Sidewalks" of the City Of West Allis Municipal Code is hereby *amended* as follows:

### AMENDMENT

10.10 Parking Restrictions On Streets, Alleys, Municipal Parking Lots And Sidewalks

- 1. All enactments of the Common Council prohibiting parking of vehicles on designated streets, or parts thereof, or prescribing parking time limits or the manner of parking vehicles thereon, are incorporated into this Chapter by reference thereto, and shall be as effective as if fully set forth herein. The City Clerk shall keep a separate record of all such enactments, including any amendments or additions thereto.
- 2. Wis. Stat. 346.51 to 346.55, and any future amendment thereto, is hereby adopted as though fully set forth herein.
- 3. The Director of Public Works, by written order, may establish temporary no parking regulations on any street or municipal parking lot within the City, when, in the judgment of the Director, road construction, water main break or other similar condition requires such regulations for the safe movement of vehicular traffic. Any such regulation shall not be effective unless official traffic signs or markers have been placed stating the particular prohibition. The Director shall, as soon as practicable, notify the Chief of Police, or his designee, of any such regulation. Temporary parking regulations, established pursuant to this subsection, shall supersede any other parking restriction which may be in conflict.

Page 1 785

**SECTION 2: EFFECTIVE DATE** This Ordinance shall be in full force and effect on and after the required approval and publication according to law.

# PASSED AND ADOPTED BY THE CITY OF WEST ALLIS COUNCIL

	AYE	NAY	ABSENT	ABSTAIN
Ald. Angelito Tenorio				
Ald. Vince Vitale				
Ald. Tracy Stefanski				
Ald. Marty Weigel				
Ald. Suzzette Grisham				
Ald. Danna Kuehn				
Ald. Thomas Lajsic				
Ald. Dan Roadt				
Ald. Rosalie Reinke				
Ald. Kevin Haass				
Attest		Presidi	ng Officer	
Rebecca Grill, City Clerk, City Of		Dan De	vine, Mayor, Cit	y Of West
West Allis		Allis	•	

Page 2 786

# CITY OF WEST ALLIS RESOLUTION R-2022-0734

RESOLUTION APPROVING A CERTIFIED SURVEY MAP TO SPLIT THE EXISTING LOT LOCATED AT 10230-10288 W. NATIONAL AVE. INTO 2 LOTS, SUBMITTED BY PATRICK SHAY D/B/A ADVANCED BUILDING CORPORATION. (TAX KEY NO. 485-9990-011)

**WHEREAS**, Patrick Shay submitted a Certified Survey Map to split an existing lot of record located at 10230-10288 W. National Ave. (Tax Key No. 485-9990-011); and,

**WHEREAS**, with the grant of this Resolution, the Common Council grants approval to record the map and its documents with the Milwaukee County Register of Deeds Office.

**NOW THEREFORE,** BE IT RESOLVED by the Common Council of the City of West Allis, Wisconsin, that the Certified Survey Map being a redivision of Parcel 1 of CSM 2013, being a part of the Southwest 1/4 of the Northwest 1/4 of Section 8, Town 6 North, Range 21 East, in the City of West Allis, Milwaukee County, Wisconsin.

**SECTION 1:** <u>ADOPTION</u> "R-2022-0734" of the City Of West Allis Municipal Resolutions is hereby *added* as follows:

ADOPTION

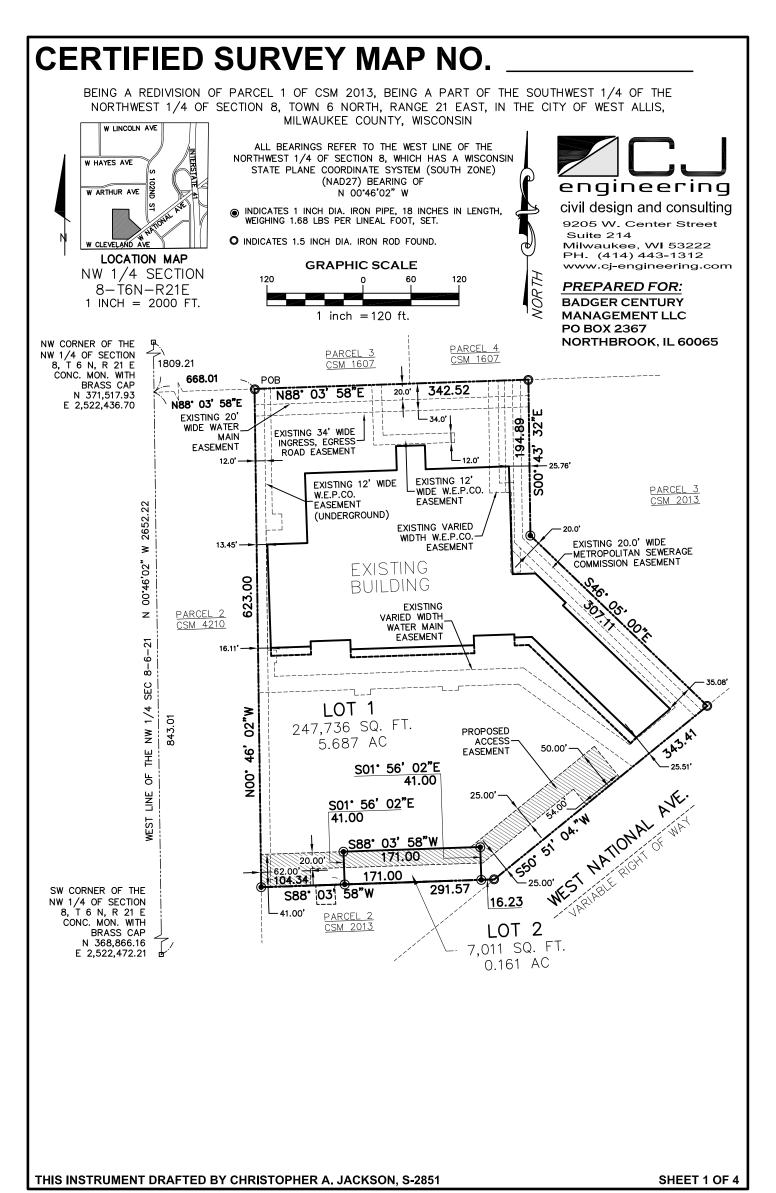
R-2022-0734(Added)

Page 1 787

# PASSED AND ADOPTED BY THE CITY OF WEST ALLIS COUNCIL

	AYE	NAY	ABSENT	ABSTAIN
Ald. Angelito Tenorio				
Ald. Vince Vitale				
Ald. Tracy Stefanski				
Ald. Marty Weigel				
Ald. Suzzette Grisham				
Ald. Danna Kuehn				
Ald. Thomas Lajsic				
Ald. Dan Roadt				
Ald. Rosalie Reinke				
Ald. Kevin Haass				
Attest		Presidi	ng Officer	
Dahasa Crill City Clark City Of		Don Do	vina Massa Cit	of West
Rebecca Grill, City Clerk, City Of West Allis		Dan De Allis	vine, Mayor, City	y OI west

Page 2 788



# CERTIFIED SURVEY MAP NO. BEING A REDIVISION OF PARCEL 1 OF CSM 2013, BEING A PART OF THE SOUTHWEST 1/4 OF THE NORTHWEST 1/4 OF SECTION 8, TOWN 6 NORTH, RANGE 21 EAST, IN THE CITY OF WEST ALLIS, MILWAUKEE COUNTY, WISCONSIN SURVEYOR'S CERTIFICATE STATE OF WISCONSIN) SS I, CHRISTOPHER A. JACKSON, A REGISTERED LAND SURVEYOR, HEREBY CERTIFY: THAT I HAVE SURVEYED, DIVIDED AND MAPPED A REDIVISION OF PARCEL 1 OF CSM 2013, BEING A PART OF OF THE SOUTHWEST 1/4 OF THE NORTHWEST 1/4 OF SECTION 8, TOWN 6 NORTH, RANGE 21 EAST, IN THE CITY OF WEST ALLIS, MILWAUKEE COUNTY, WISCONSIN. SAID LANDS CONTAINING 254,747 S.F. (5.848 ACRES) MORE OR LESS THAT I HAVE MADE SUCH SURVEY AND MAP BY THE DIRECTION OF BADGER CENTURY MANAGEMENT, LLC, OWNER OF SAID LAND. THAT SUCH MAP IS A CORRECT REPRESENTATION OF ALL EXTERIOR BOUNDARIES OF THE LAND SURVEYED AND THE DIVISION THEREOF MADE. THAT I HAVE FULLY COMPLIED WITH THE PROVISIONS OF CHAPTER 236,34 OF THE STATUTES OF THE STATE OF WISCONSIN, THE CITY OF WEST ALLIS AND THE COUNTY OF MILWAUKEE. DATED THIS \_\_\_\_\_ DAY OF \_\_\_\_\_\_\_\_\_, 2022. CHRISTOPHER A. JACKSON, P.L.S. REGISTERED LAND SURVEYOR, S-2851

THIS INSTRUMENT DRAFTED BY CHRISTOPHER A. JACKSON, S-2851

STATE OF WISCONSIN

CERTIFIED SURVEY MAP NO
BEING A REDIVISION OF PARCEL 1 OF CSM 2013, BEING A PART OF THE SOUTHWEST 1/4 OF THE NORTHWEST 1/4 OF SECTION 8, TOWN 6 NORTH, RANGE 21 EAST, IN THE CITY OF WEST ALLIS, MILWAUKEE COUNTY, WISCONSIN
CORPORATE OWNER'S CERTIFICATE
BADGER CENTURY MANAGEMENT, LLC, A LIMITED LIABILITY CORPORATION ORGANIZED UNDER THE LAWS OF THE STATE OF WISCONSIN AS OWNER, DOES HEREBY CERTIFY THAT SAID COMPANY CAUSED THE LAND DESCRIBED ON THIS MAP TO BE SURVEYED, MAPPED AND DIVIDED AS REPRESENTED ON THIS MAP IN ACCORDANCE WITH THE REQUIREMENTS OF CHAPTER 236 OF STATUTES OF THE STATE OF WISCONSIN. I ALSO CERTIFY THAT THIS CERTIFIED SURVEY MAP IS REQUIRED TO BE SUBMITTED TO THE CITY OF WEST ALLIS AND THE COUNTY OF MILWAUKEE.
DATED THISDAY OF, 2022.
DAVID ISRAEL, AUTHORIZED SIGNATORE BADGER CENTURY MANAGEMENT, LLC
STATE OF WISCONSIN) SS WAUKESHA COUNTY)
PERSONALLY CAME BEFORE ME THISDAY OF, 20, THE ABOVE DAVID ISRAEL, AUTHORIZED SIGNATORE OF BADGER CENTURY MANAGEMENT, LLC. ME KNOWN TO BE THE PERSONS WHO EXECUTED THE FOREGOING INSTRUMENT AND ACKNOWLEDGED THE SAME.
NOTARY PUBLIC, STATE OF WISCONSIN MY COMMISSION EXPIRES

NORTHWEST 1/4 OF SECTION	8, TOWN 6 NORTH, RANGE 21 EAST, IN THE CITY OF WEST ALLIS, MILWAUKEE COUNTY, WISCONSIN
COMMON COUNCIL APPRO	DVAL
	TIED SURVEY MAP WHICH HAS BEEN FILED FOR APPROVAL AS REQUIRED UTES, IS HEREBY APPROVED THIS DAY OF, 2022.
AN DEVINE -MAYOR ITY OF WEST ALLIS	REBECCA GRILL—CITY CLERK CITY OF WEST ALLIS
CITY CLERK CERTIFICATE	TIEN THAT I AM THE DULY ELECTED QUALIFIED AND ACTING CITY OF EDV
F THE CITY OF WEST ALLIS, WISCO	TIFY THAT I AM THE DULY ELECTED, QUALIFIED AND ACTING CITY CLERK DNSIN, AND THAT THE FOREGOING IS A TRUE AND CORRECT COPY OF A MON COUNCIL OF THE CITY OF WEST ALLIS, WISCONSIN ON THISDAY
EBECCA GRILL-CITY CLERK TY OF WEST ALLIS	
CITY TREASURER CERTIFI	
REASURER OF THE CITY OF WEST	RTIFY THAT I AM THE DULY ELECTED, QUALIFIED AND ACTING CITY ALLIS, WISCONSIN, CERTIFY THAT IN ACCORDANCE WITH THE RECORDS ID TAXES OF UNPAID SPECIAL ASSESSMENTS AS OF, 2022 IN THIS CERTIFIED SURVEY MAP.
ORRINE ZURAD-CITY TREASURER ITY OF WEST ALLIS	

9/30/22, 12:35 PM about:blank



City Clerk

clerk@westalliswi.gov

September 20, 2022

Jessica Nankin West Allis 1359 S 76 St Apt 1 West Allis, WI 53214

RE: Operator's License Application Review

Dear Jessica;

Your application for an Operator's/Bartender License is scheduled for a televised hearing before the License and Health Committee on: October 4, 2022 at 7:00 pm in Room 128 at City of West Allis, City Hall, 7525 W. Greenfield Avenue, West Allis.

The reason for the hearing is based upon information from your background check relating to conviction(s) for a felony, misdemeanor, or other offense; and/or habitual law offenses. The circumstances of the offenses substantially relate to the operation of a licensed premise because the conduct demonstrates irresponsible or illegal use of alcohol and/or drugs and/or noncompliance with licensing rules and regulations.

You are allowed to show competent evidence of rehabilitation and fitness to engage in the operation of a premises licensed to serve alcohol (Wis. Stat. §111.335(4)(c)1.b.)\* See page 2 for additional information.

If you fail to appear you waive your opportunity to be heard to present your evidence of rehabilitation and your license application could be denied. If your license is denied, you will have to wait six months from the date of denial to reapply.

Please park in the parking lot on the south side of the building. Room 128 is the first room on your right when you enter the building. The Art Gallery is located in the lower level through glass doors.

If you have questions, please email clerk@westalliswi.gov.

9/30/22, 12:35 PM about:blank

### Pursuant to Wisconsin Statute Section 111.335(4)(d)1, competent evidence of rehabilitation may include:

- · A certified copy of a federal department of defense form showing honorable discharge or similar cessation of military service
- · A copy of local, state, or federal release documents showing completion of probation, extended supervision, or parole
- Evidence that at least one year has lapsed since release from local, state, or federal custody without a new offense and compliance with terms of supervision

### An applicant may also provide information regarding:

- Evidence of the nature and seriousness of the offense
- The circumstances relative to the offense, including mitigating or social conditions
- The age of the applicant at the time of the offense
- The length of time that has lapsed since the offense
- · Letters of reference
- Any other relevant evidence of rehabilitation and present fitness.



City Clerk clerk@westalliswi.gov

October 13, 2022

Jessica Nankin West Allis 1359 S 76 St Apt 1 West Allis, WI 53214

RE: Operator's License Application Review

Dear Jessica;

Your application for an Operator's/Bartender License is scheduled for a televised hearing before the License and Health Committee on: October 18, 2022 at 6:00 pm in Room 128 at City of West Allis, City Hall, 7525 W. Greenfield Avenue, West Allis.

The reason for the hearing is based upon information from your background check relating to conviction(s) for a felony, misdemeanor, or other offense; and/or habitual law offenses. The circumstances of the offenses substantially relate to the operation of a licensed premise because the conduct demonstrates irresponsible or illegal use of alcohol and/or drugs and/or noncompliance with licensing rules and regulations.

You are allowed to show competent evidence of rehabilitation and fitness to engage in the operation of a premises licensed to serve alcohol (Wis. Stat. §111.335(4)(c)1.b.)\* See page 2 for additional information.

If you fail to appear you waive your opportunity to be heard to present your evidence of rehabilitation and your license application could be denied. If your license is denied, you will have to wait six months from the date of denial to reapply.

Please park in the parking lot on the south side of the building. Room 128 is the first room on your right when you enter the building. The Art Gallery is located in the lower level through glass doors.

If you have questions, please email <u>clerk@westalliswi.gov</u>.

Pursuant to Wisconsin Statute Section 111.335(4)(d)1, competent evidence of rehabilitation may include:

- · A certified copy of a federal department of defense form showing honorable discharge or similar cessation of military service
- A copy of local, state, or federal release documents showing completion of probation, extended supervision, or parole
- Evidence that at least one year has lapsed since release from local, state, or federal custody without a new offense and compliance with terms of supervision

### An applicant may also provide information regarding:

- Evidence of the nature and seriousness of the offense
- The circumstances relative to the offense, including mitigating or social conditions
- The age of the applicant at the time of the offense
- The length of time that has lapsed since the offense
- · Letters of reference
- Any other relevant evidence of rehabilitation and present fitness.



City Clerk clerk@westalliswi.gov

October 13, 2022

Carvelle Coleman

11020 W Wildwood LN APT E107 Milwaukee, Wi 53227

RE: Operator's License Application Review

Dear Carvelle:

Your application for an Operator's/Bartender License is scheduled for a televised hearing before the License and Health Committee on: October 18, 2022 at 6:00 pm in Room 128 at City of West Allis, City Hall, 7525 W. Greenfield Avenue, West Allis.

The reason for the hearing is based upon information from your background check relating to conviction(s) for a felony, misdemeanor, or other offense; and/or habitual law offenses. The circumstances of the offenses substantially relate to the operation of a licensed premise because the conduct demonstrates irresponsible or illegal use of alcohol and/or drugs and/or noncompliance with licensing rules and regulations.

You are allowed to show competent evidence of rehabilitation and fitness to engage in the operation of a premises licensed to serve alcohol (Wis. Stat. §111.335(4)(c)1.b.)\* See page 2 for additional information.

If you fail to appear you waive your opportunity to be heard to present your evidence of rehabilitation and your license application could be denied. If your license is denied, you will have to wait six months from the date of denial to reapply.

Please park in the parking lot on the south side of the building. Room 128 is the first room on your right when you enter the building. The Art Gallery is located in the lower level through glass doors.

If you have questions, please email <u>clerk@westalliswi.gov</u>.

Pursuant to Wisconsin Statute Section 111.335(4)(d)1, competent evidence of rehabilitation may include:

- · A certified copy of a federal department of defense form showing honorable discharge or similar cessation of military service
- A copy of local, state, or federal release documents showing completion of probation, extended supervision, or parole
- Evidence that at least one year has lapsed since release from local, state, or federal custody without a new offense and compliance with terms of supervision

### An applicant may also provide information regarding:

- Evidence of the nature and seriousness of the offense
- The circumstances relative to the offense, including mitigating or social conditions
- The age of the applicant at the time of the offense
- The length of time that has lapsed since the offense
- · Letters of reference
- Any other relevant evidence of rehabilitation and present fitness.



October 13, 2022

Dawn Boneck

W127S6823 Jaeger Pl Muskego, WI 53150

RE: Operator's License Application Review

Dear Dawn;

Your application for an Operator's/Bartender License is scheduled for a televised hearing before the License and Health Committee on: October 18, 2022 at 6:00 pm in Room 128 at City of West Allis, City Hall, 7525 W. Greenfield Avenue, West Allis.

The reason for the hearing is based upon information from your background check relating to conviction(s) for a felony, misdemeanor, or other offense; and/or habitual law offenses. The circumstances of the offenses substantially relate to the operation of a licensed premise because the conduct demonstrates irresponsible or illegal use of alcohol and/or drugs and/or noncompliance with licensing rules and regulations.

You are allowed to show competent evidence of rehabilitation and fitness to engage in the operation of a premises licensed to serve alcohol (Wis. Stat. §111.335(4)(c)1.b.)\* See page 2 for additional information.

If you fail to appear you waive your opportunity to be heard to present your evidence of rehabilitation and your license application could be denied. If your license is denied, you will have to wait six months from the date of denial to reapply.

Please park in the parking lot on the south side of the building. Room 128 is the first room on your right when you enter the building. The Art Gallery is located in the lower level through glass doors.

If you have questions, please email clerk@westalliswi.gov.

Pursuant to Wisconsin Statute Section 111.335(4)(d)1, competent evidence of rehabilitation may include:

- · A certified copy of a federal department of defense form showing honorable discharge or similar cessation of military service
- A copy of local, state, or federal release documents showing completion of probation, extended supervision, or parole
- Evidence that at least one year has lapsed since release from local, state, or federal custody without a new offense and compliance with terms of supervision

#### An applicant may also provide information regarding:

- Evidence of the nature and seriousness of the offense
- The circumstances relative to the offense, including mitigating or social conditions
- The age of the applicant at the time of the offense
- The length of time that has lapsed since the offense
- · Letters of reference
- Any other relevant evidence of rehabilitation and present fitness.



October 13, 2022

Abimael Torres Garcia

2070 S 13 St Milwaukee, WI 53204

RE: Operator's License Application Review

Dear Abimael;

Your application for an Operator's/Bartender License is scheduled for a televised hearing before the License and Health Committee on: October 18, 2022 at 6:00 pm in Room 128 at City of West Allis, City Hall, 7525 W. Greenfield Avenue, West Allis.

The reason for the hearing is based upon information from your background check relating to conviction(s) for a felony, misdemeanor, or other offense; and/or habitual law offenses. The circumstances of the offenses substantially relate to the operation of a licensed premise because the conduct demonstrates irresponsible or illegal use of alcohol and/or drugs and/or noncompliance with licensing rules and regulations.

You are allowed to show competent evidence of rehabilitation and fitness to engage in the operation of a premises licensed to serve alcohol (Wis. Stat. §111.335(4)(c)1.b.)\* See page 2 for additional information.

If you fail to appear you waive your opportunity to be heard to present your evidence of rehabilitation and your license application could be denied. If your license is denied, you will have to wait six months from the date of denial to reapply.

Please park in the parking lot on the south side of the building. Room 128 is the first room on your right when you enter the building. The Art Gallery is located in the lower level through glass doors.

If you have questions, please email clerk@westalliswi.gov.

Pursuant to Wisconsin Statute Section 111.335(4)(d)1, competent evidence of rehabilitation may include:

- · A certified copy of a federal department of defense form showing honorable discharge or similar cessation of military service
- A copy of local, state, or federal release documents showing completion of probation, extended supervision, or parole
- Evidence that at least one year has lapsed since release from local, state, or federal custody without a new offense and compliance with terms of supervision

#### An applicant may also provide information regarding:

- Evidence of the nature and seriousness of the offense
- The circumstances relative to the offense, including mitigating or social conditions
- The age of the applicant at the time of the offense
- The length of time that has lapsed since the offense
- · Letters of reference
- Any other relevant evidence of rehabilitation and present fitness.

### NEW LIQUOR LICENSE APPLICATION FOR LH COMMITTEE REVIEW

**Record #**ALC-22-205

Agent's Full Name
Frank Zoboroski

License TypeLegal NameClass B TavernHayKar Z LLC

DBA/Trade/Business Name Business Address

Brass Boar's Den 7127 W. National Avenue

**Entertainment** 

DJs, Acoustic Bands, Dart Boards, Amusement Machines

**Premise Description** 

Stored - Behind bar area and in basement Sold/Consumed - Bar area and patio Alcohol Beverage Receipts Kept - In Office

**HOURS OF OPERATION** 

Sunday Thursday

6:00AM - 2:00AM 6:00AM - 2:00AM

Monday Friday

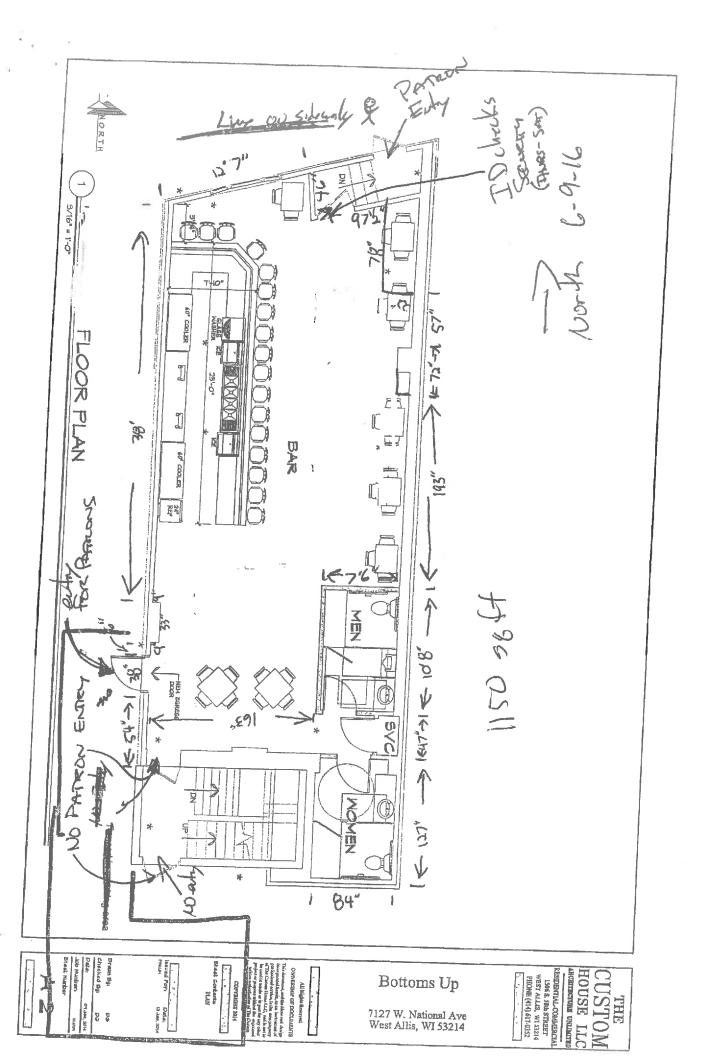
6:00AM - 2:00AM 6:00AM - 2:30AM

Tuesday Saturday

6:00AM - 2:00AM 6:00AM - 2:30AM

Wednesday

6:00AM - 2:00AM





October 13, 2022

John Mackowski 11904 W GREENFIELD AVE WEST ALLIS, WI 53214-2159

RE:	Class B Tavern License Application Review for Brass Boar's Den at 7127 W.
Nation	Ι Δνε

Dear John:

Your application for the above license(s) is scheduled for a televised hearing before the License and Health Committee on: October 18, 2022 at 6:00 pm in Room 128 at City of West Allis, City Hall, 7525 W. Greenfield Avenue, West Allis.

If you fail to appear your application could be denied. If your license is denied, you will have to wait six months from the date of denial to reapply.

Please park in the parking lot on the south side of the building. Room 128 is the first room on your right when you enter the building. The Art Gallery is located in the lower level through glass doors.

If you have questions, please email <u>clerk@westalliswi.gov</u>.



## NEW LIQUOR LICENSE APPLICATION SUMMARY FOR LICENSE & HEALTH COMMITTEE REVIEW

Record #: Agent's Full Name:

JASMEET KANG

License Type: Legal Name:

Class A Beer BADGER STATE PETROLEUM INC.

DBA/Trade/Business Name: Business Address:

OKLAHOMA BP 10731 W. OKLAHOMA AVE.

**Entertainment:** Premise Description:

No BEER COOLER

**Hours of Operation:** 

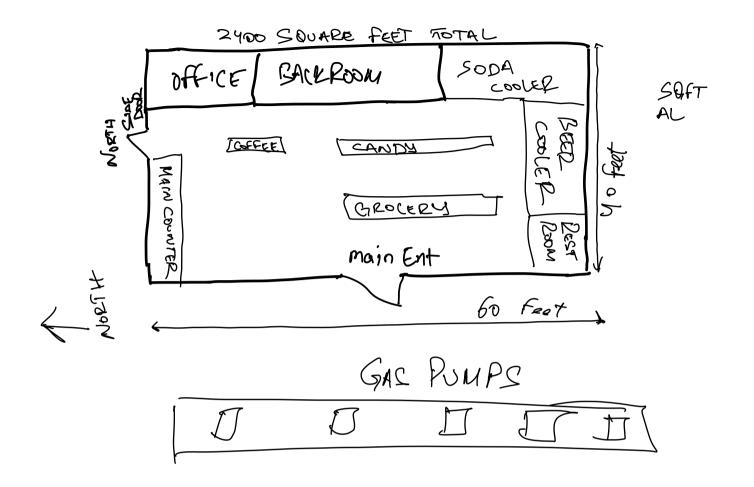
**Sunday**: 6:00AM - 10:00PM

**Monday**: 5:00AM - 11:00PM **Thursday**: 5:00AM - 11:00PM

**Tuesday**: 5:00AM - 11:00PM **Friday**: 5:00AM - 11:00PM

**Wednesday**: 5:00AM - 11:00PM **Saturday**: 6:00AM - 10:00PM

Legal Notice Published On: Date Applied:
October 7, 2022 October 1, 2022





October 13, 2022

Jasmeet Kang 10731 W. Oklahoma Ave. West Allis, WI 53227

## RE: Class A Beer License Application Review for OKLAHOMA BP at 10731 W. OKLAHOMA AVE.

Dear Jasmeet:

Your application for the above license(s) is scheduled for a televised hearing before the License and Health Committee on: October 18, 2022 at 6:00 pm in Room 128 at City of West Allis, City Hall, 7525 W. Greenfield Avenue, West Allis.

If you fail to appear your application could be denied. If your license is denied, you will have to wait six months from the date of denial to reapply.

Please park in the parking lot on the south side of the building. Room 128 is the first room on your right when you enter the building. The Art Gallery is located in the lower level through glass doors.

If you have questions, please email <u>clerk@westalliswi.gov</u>.



# NEW LIQUOR LICENSE APPLICATION SUMMARY FOR LICENSE & HEALTH COMMITTEE REVIEW

Record #: Agent's Full Name:

Asia Beckum

License Type: Legal Name:

Class B Tavern The Fan Zone Inc.

DBA/Trade/Business Name: Business Address:

FAN ZONE SPORTS BAR 6741 W LINCOLN AVENUE

**Premise Description:** 

Entertainment:

Alcohol will be stored on the main bar when

you walk into the location and there are two

locked storages in the back of the

establishment when alcohol will be stored.

**Hours of Operation:** 

**Sunday**: 6:00AM-2:00AM

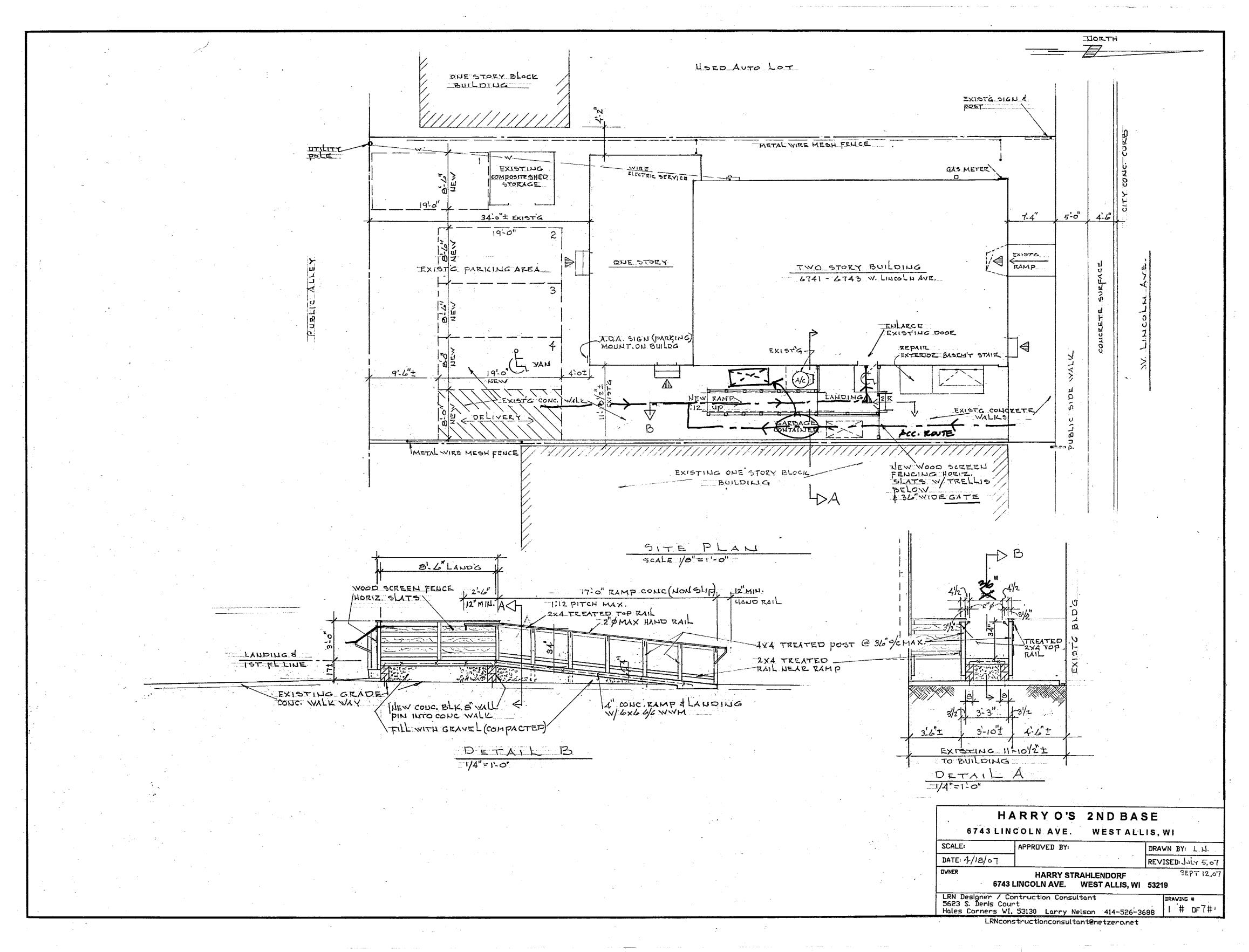
**Monday**: 6:00AM-2:00AM **Thursday**: 6:00AM-2:00AM

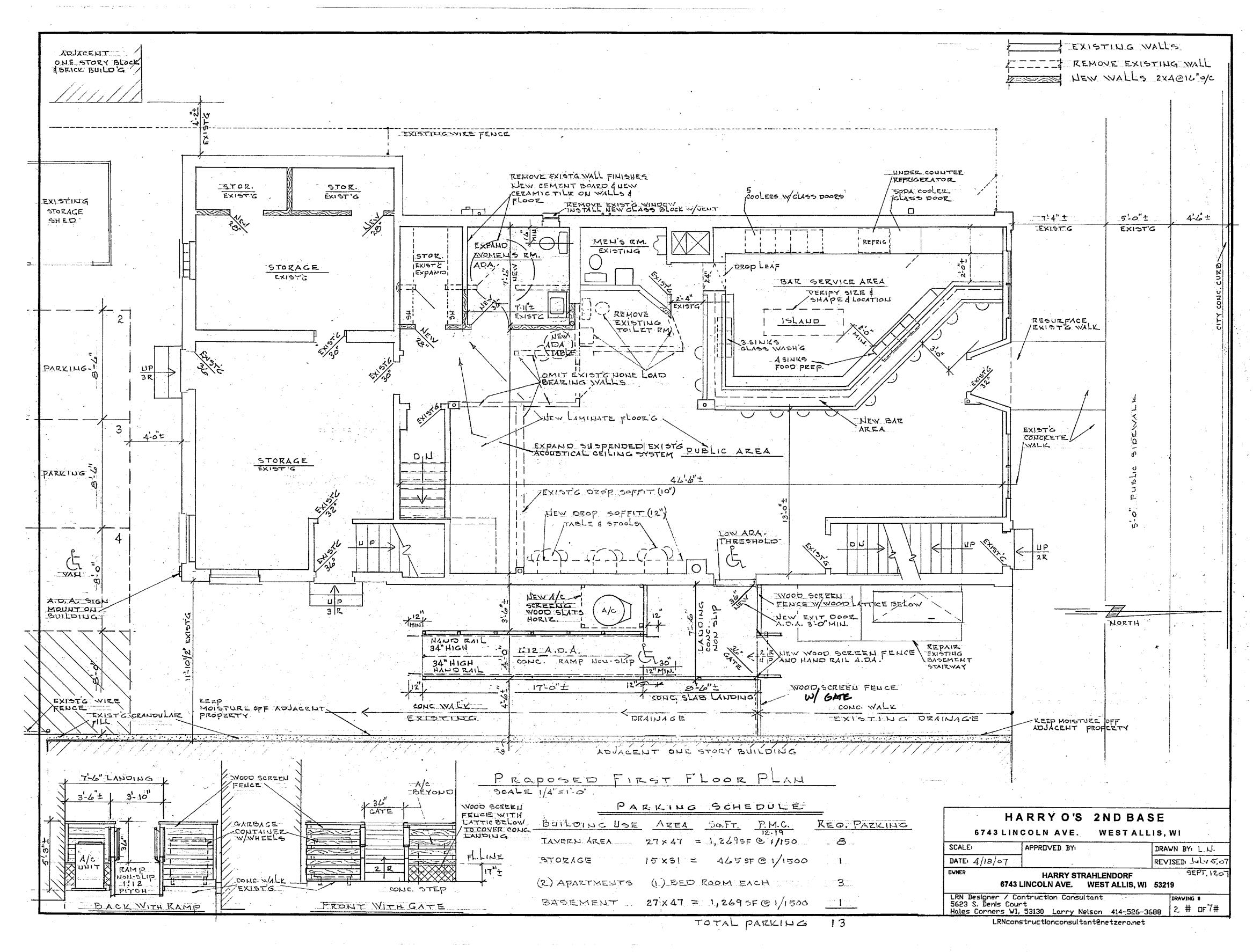
**Tuesday**: 6:00AM-2:00AM **Friday**: 6:00AM-2:30AM

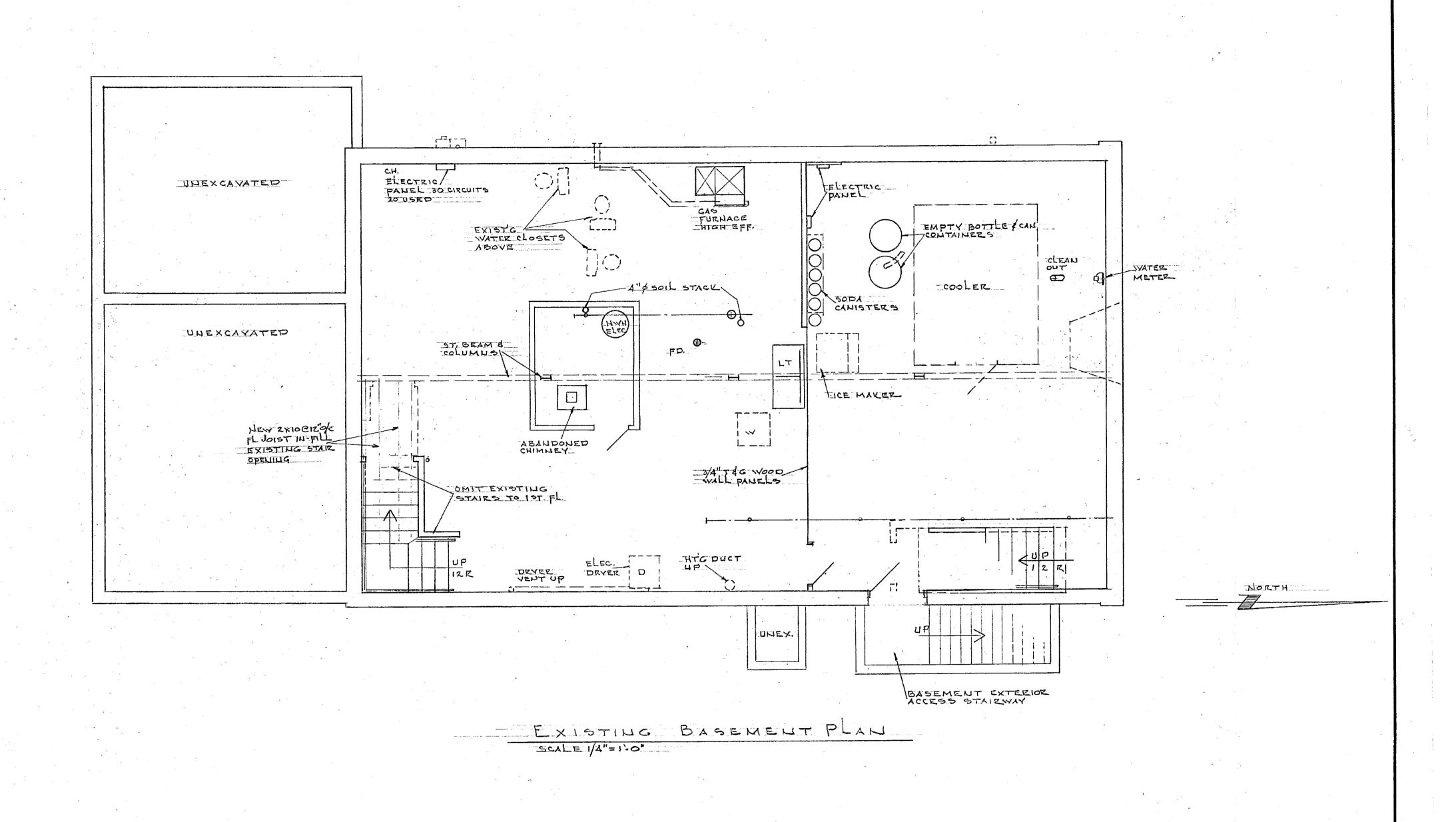
Wednesday: 6:00AM-2:00AM Saturday: 6:00AM-2:30AM

Legal Notice Published On: Date Applied:

October 7, 2022 September 29, 2022







LRNconstructionconsultant@netzero.net

DRAWN BY L. N

DRAVING # 3 # DF7#

815

REVISED:

HARRY O'S 2ND BASE

HARRY STRAHLENDORF 6743 LINCOLN AVE. WEST ALLIS, WI 53219

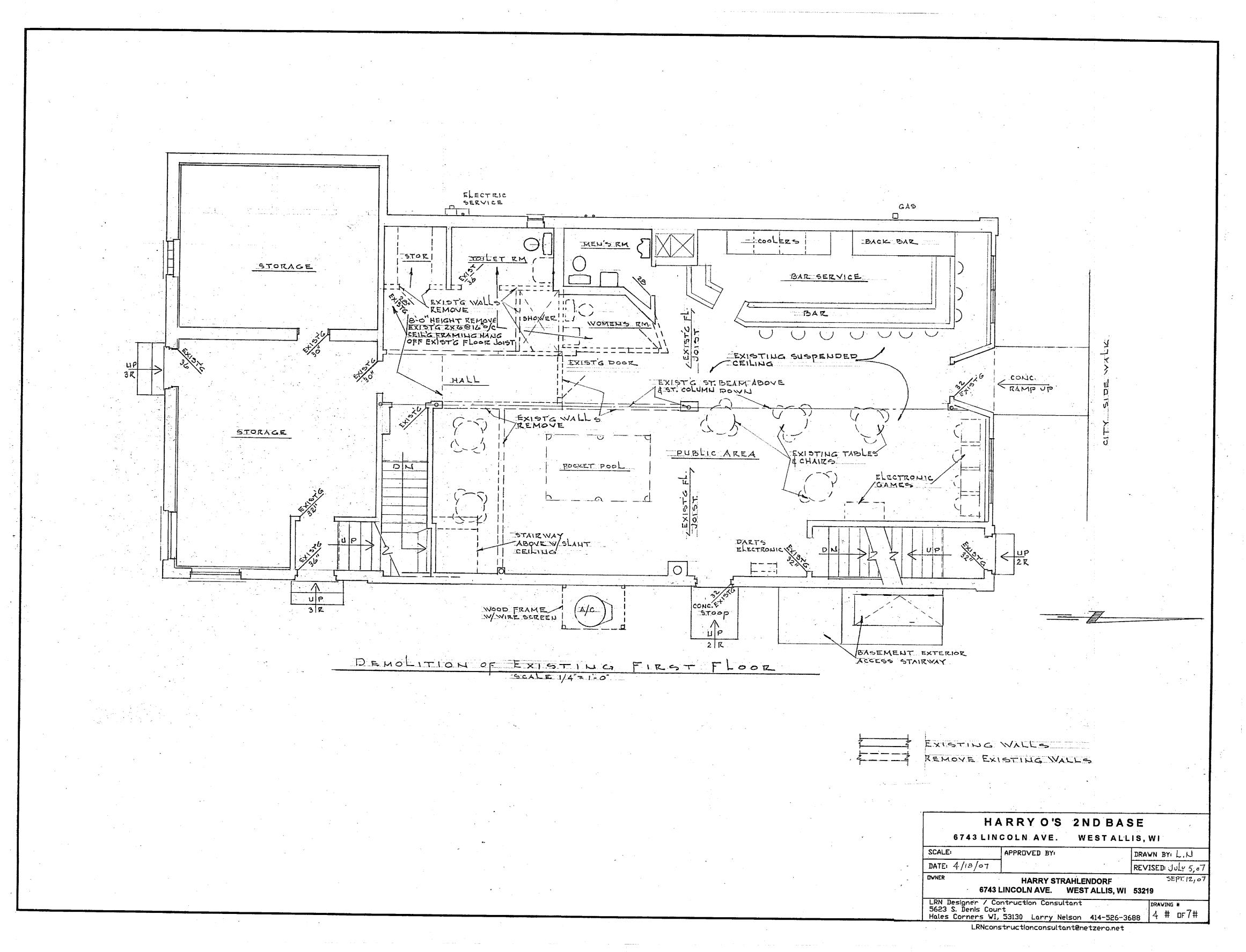
6743 LINCOLN AVE. WEST ALLIS, WI

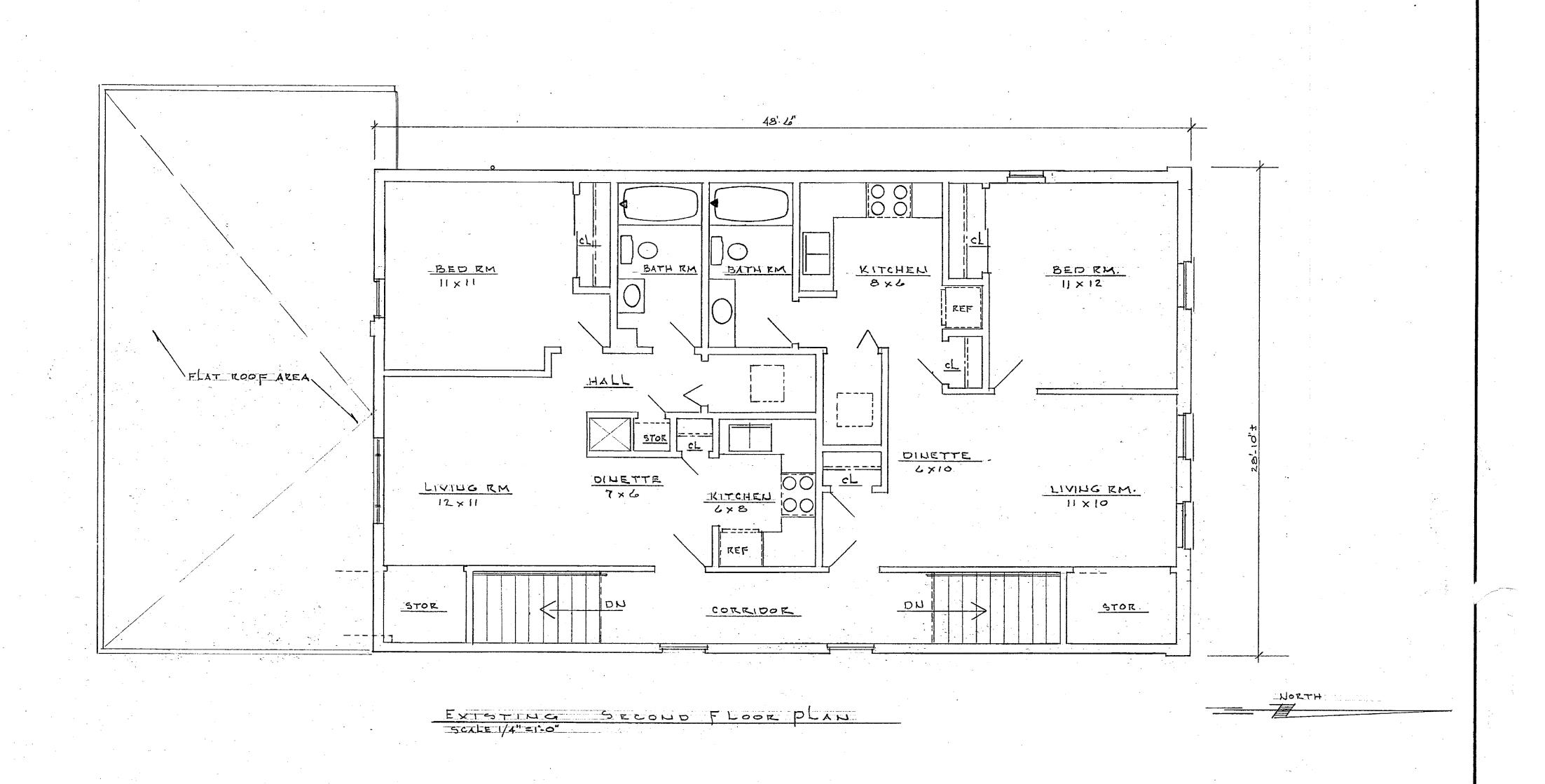
APPROVED BY

LRN Designer / Contruction Consultant 5623 S. Denis Court Hales Corners WI, 53130 Larry Nelson 414-526-3688

SCALE

DATE: 4/18/07





HARRY O'S 2ND BASE

6743 LINCOLN AVE. WEST ALLIS, WI

SCALE: APPROVED BY: DRAWN BY: L. L.

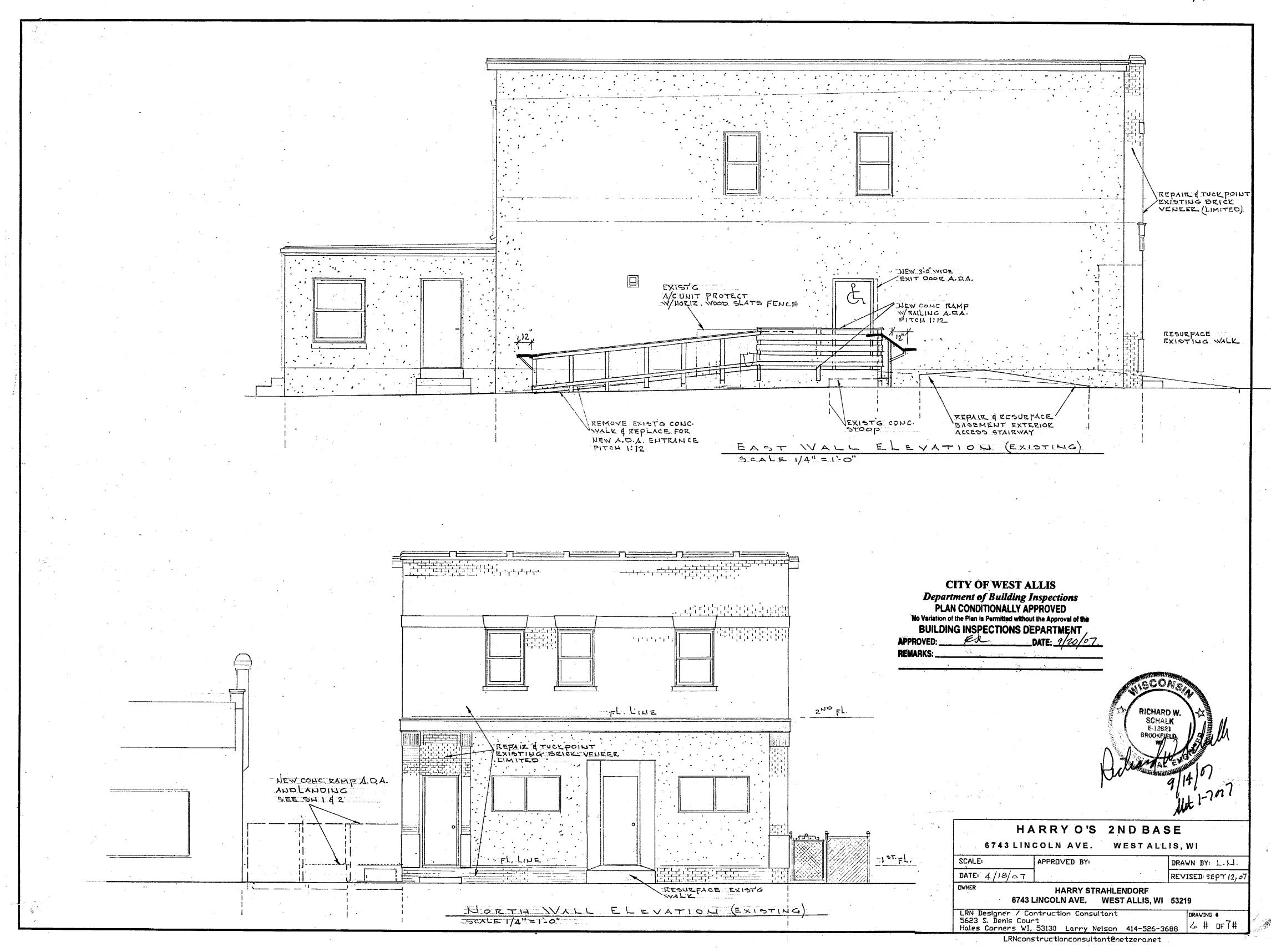
DATE: 4/18/07 REVISED:

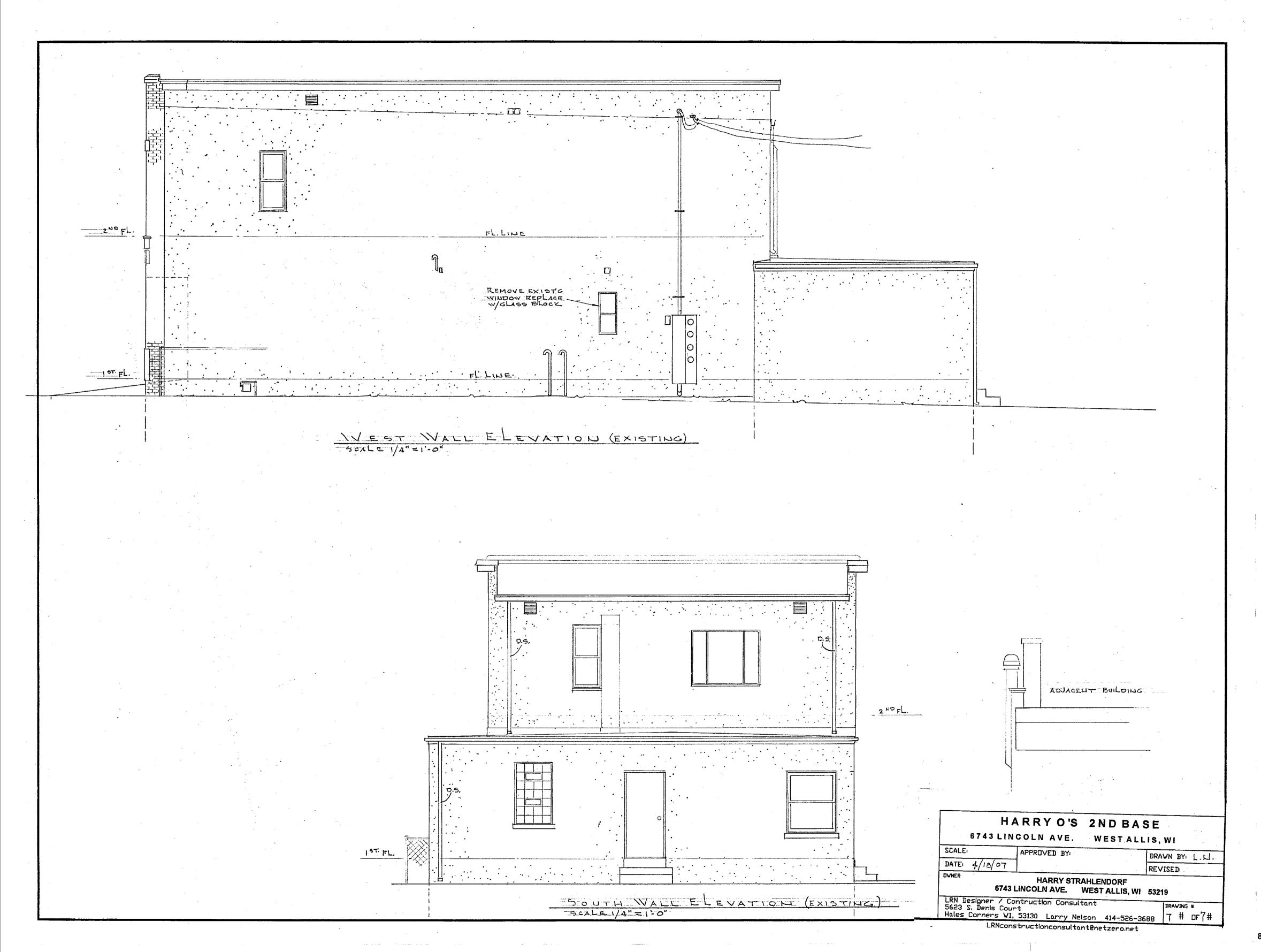
OWNER HARRY STRAHLENDORF

6743 LINCOLN AVE. WEST ALLIS, WI 53219

LRN Designer / Contruction Consultant
5623 S. Denis Court
Hales Corners WI, 53130 Larry Nelson 414-526-3688 5 # OF 7#

LRNconstructionconsultant@netzero.net







October 13, 2022

Asia Beckum 8610 N 51st Street Milwaukee, WI 53223

## RE: Class B Tavern License Application Review for FAN ZONE SPORTS BAR at 6741 W LINCOLN AVENUE

Dear Asia:

Your application for the above license(s) is scheduled for a televised hearing before the License and Health Committee on: October 18, 2022 at 6:00 pm in Room 128 at City of West Allis, City Hall, 7525 W. Greenfield Avenue, West Allis.

If you fail to appear your application could be denied. If your license is denied, you will have to wait six months from the date of denial to reapply.

Please park in the parking lot on the south side of the building. Room 128 is the first room on your right when you enter the building. The Art Gallery is located in the lower level through glass doors.

If you have questions, please email <u>clerk@westalliswi.gov</u>.